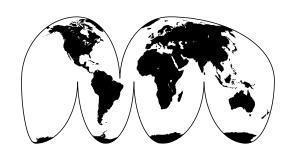
WORLDMARK ENCYCLOPEDIA OF THE NATIONS, TWELFTH EDITION



Volume 2 **AFRICA**





Worldmark Encyclopedia of the Nations, Twelfth Edition

Timothy L. Gall and Jeneen M. Hobby, Editors

Project Editor Mary Rose Bonk

Editorial Jennifer Greve, Kimberly Lewis, Kate Potthoff

© 2007 Thomson Gale, a part of The Thomson Corporation.

Gale and DesignTM and Thomson LearningTM are trademarks used herein under license.

For more information, contact Thomson Gale 27500 Drake Rd. Farmington Hills, MI 48331–3535 Or you can visit our Internet site at http://www.gale.com

ALL RIGHTS RESERVED.

No part of this work covered by the copyright hereon may be reproduced or used in any form or by any means—graphic, electronic, or mechanical, including photocopying, recording, taping, Web distribution, or information storage retrieval systems—without the written permission of the publisher.

Imaging Christine O'Bryan

Product DesignPamela Galbreath

This publication is a creative work fully protected by all applicable copyright laws, as well as by misappropriation, trade, secret, unfair competition, and other applicable laws. The authors and editors of this work have added value to the underlying factual material herein through one or more of the following: unique and original selection, coordination, expression, arrangement, and classification of the information.

For permission to use material from this product, submit your request via Web at http://www.gale-edit.com/permissions, or you may download our Permissions Request form and submit your request by fax or mail to:

Permissions
Thomson Gale
27500 Drake Rd.
Farmington Hills, MI 48331–3535
Permissions Hotline:
248–699–8006 or 800–877–4253, ext. 8006
Fax: 248–699–8074 or 800–762–4058

Manufacturing Rita Wimberly

Since this page cannot legibly accommodate all copyright notices, the acknowledgments constitute an extension of the copyright notice.

While every effort has been made to ensure the reliability of the information presented in this publication, Thomson Gale does not guarantee the accuracy of the data contained herein. Thomson Gale accepts no payment for listing; and inclusion in the publication of any organization, agency, institution, publication, service, or individual does not imply endorsement of the editors or publisher. Errors brought to the attention of the publisher and verified to the satisfaction of the publisher will be corrected in future editions.

ISBN 1-4144-1089-1 (set) ISBN 1-4144-1090-5 (v.1) ISBN 1-4144-1091-3 (v.2) ISBN 1-4144-1092-1 (v.3) ISBN 1-4144-1093-X (v.4) ISBN 1-4144-1094-8 (v.5) ISSN 1531-1635 (set)

This title is also available as an e-book ISBN 1-4144-1113-8 Contact your Gale sales representative for ordering information.

Printed in the United States of America 10 9 8 7 6 5 4 3 2 1

CONTENTS

For Conversion Tables, Abbreviations and Acronyms, Glossaries, World Tables, notes to previous editions, and other supplementary materials, see Volume 1.

Reader's Guide	vi	Libya	387
Guide to Country Articles	xvi	Madagascar	
Algeria	1	Malawi	417
Angola	.21	Mali	431
Benin	.35	Mauritania	
Botswana	.49	Mauritius	
Burkina Faso	.63	Morocco	
Burundi	.77	Mozambique	
Cameroon	.91	Namibia	
Cape Verde1	07	Niger	
Central African Republic1	17	Nigeria	
Chad1	31	Rwanda	
Comoros1	45		
Congo, Democratic Republic of the1	55	São Tomé and Príncipe	
Congo, Republic of the1	73	Senegal	
Côte d'Ivoire1	87	Seychelles	
Djibouti	205	Sierra Leone	
Égypt2	215	Somalia	615
Equatorial Guinea2		South Africa	629
Eritrea2	245	Sudan	65
Ethiopia2	257	Swaziland	667
French African Dependencies	273	Tanzania	679
Gabon2	275	Togo	695
Gambia, The2	289	Tunisia	709
Ghana2	299	Uganda	725
Guinea3	317	United Kingdom African	
Guinea-Bissau3	333	Dependencies	741
Kenya	343	Zambia	743
Lesotho3	361	Zimbabwe	759
Liberia	373	Index of Countries	777

READER'S GUIDE

GENERAL NOTE: The Twelfth Edition of *Worldmark Encyclopedia of the Nations* (WEN) is comprised of five volumes. Volume 1 is dedicated to the United Nations and its related agencies. Volumes 2 through 5, "Africa," "Americas," "Asia and Oceania," and "Europe," contain entries on the countries of the world.

Reflecting the ever-changing status of the world geopolitical situation, the Twelfth Edition includes entries for 194 countries, one more than the previous edition. This reflects the 2006 decision of Montenegro to dissolve its relationship with Serbia to become an independent nation in its own right. Seven entries describe dependencies. This edition no longer includes volume 6, which was entitled *World Leaders*.

Some notable changes in previous editions include the Eleventh Edition's inclusion of an entry on East Timor, coverage of the aftermath of the terrorist attacks of 11 September 2001, and the expansion of the European Union and the North Atlantic Treaty Organization (NATO). Changes in the Tenth Edition included recording of the change in status for Macau; as of December 1999 Macau came under Chinese authority, and thus Macau was incorporated into the China entry (previously it was described under Portuguese Asian Dependency). Similarly, the entry for United Kingdom Asian Dependency (Hong Kong) was eliminated with the Ninth Edition; as of 1997 Hong Kong came under Chinese authority and, like Macau, is described in that country's entry. Also with the Tenth Edition, the introduction of the euro as currency in the nations of the European Union was noted. The Eighth Edition of this encyclopedia (1995) reported on the dramatic changes in the world in the early 1990s, including the dissolution of the USSR, Czechoslovakia, and Yugoslavia; the unification of Germany; the unification of Yemen; and the independence of Eritrea. These changes resulted in twenty-five new country articles. Whereas the First Edition of the Worldmark Encyclopedia of the Nations, in one volume, contained 119 articles, the present Twelfth Edition now contains 201.

In compiling data for incorporation into the *Worldmark Encyclopedia of the Nations*, substantial efforts were made to enlist the assistance of the government of every nation in the world, as well as of all pertinent UN agencies, who cooperated by supplying data and by revising and updating materials relevant to their sphere of interest. Material received from official sources was reviewed and critically assessed by the editors as part of the process of incorporation. Materials and publications of the UN family and of intergovernmental and nongovernmental organizations throughout the world provided a major fund of geographic, demographic, economic, and social data.

In compiling historical, economic, and political data, primary materials generated by governments and international agencies were supplemented by data gathered from numerous other sources including newspapers (most notably *The European*, the *Financial Times*, the *New York Times*, and the *Wall Street Journal*); periodicals (most notably *Current History, Elections Today, The Economist*, the *Far Eastern Economic Review, Foreign Affairs*, and *World Press Review*); and thousands of World Wide Web sites hosted by government agencies and embassies.

The reader's attention is directed to the Glossary of Special Terms for explanations of key terms and concepts essential to a fuller understanding of the text.

COUNTRY NAMES: Country names are reported (as appropriate) in three forms: the short-form name (generally conformed to the U.S. Central Intelligence Agency's *World Factbook 2006*), as commonly used in the text; the English version of the official name (generally conformed to the United Nations list of country names); and the official name in the national language(s). When necessary, textual usages of some short-form names have been rectified, usually through the substitution of an acronym for the official name, in order to strike a better balance between official usages and universal terminology. Thus the following short-form names have been adopted throughout (except in historical context to preserve accuracy): DROC (Democratic Republic of the Congo—known as Zaire prior to the Ninth Edition); ROC (Republic of the Congo); FRG (Federal Republic of Germany); North Korea: DPRK (Democratic People's Republic of Korea); and South Korea: ROK (Republic of Korea). In addition, Vietnam has replaced Viet Nam to reflect common usage.

MAPS: Spellings on the individual country maps reflect national usages and recognized transliteration practice. To clarify national boundaries and landforms, dark shading has been applied to waters, and lighter shading to lands not within that nation's jurisdiction. Cross-hatching has been used to designate certain disputed areas. Rivers that run dry during certain times of the year are indicated by dashed instead of solid lines.

FLAGS AND NATIONAL EMBLEMS: All depictions of flags, flag designations, and national emblems have been reviewed and, where necessary, corrected or changed to reflect their official usage as of 2006. In general, the term "national flag" denotes the civil flag of the nation.

CURRENCY: In most cases, currency conversion factors cited in the Twelfth Edition are as of the first quarter of 2006.

WEIGHTS AND MEASURES: The general world trend toward adoption of the metric system is acknowledged through the use of metric units and their nonmetric (customary or imperial) equivalents throughout the text. The two exceptions to this practice involve territorial sea limits, which are reported in nautical miles, and various production data, for which (unless otherwise stated) units of measure reflect the system in use by the country in question. All tons are metric tons (again, unless otherwise indicated), reflecting the practice of the UN in its statistical reporting.

HOLIDAYS: Except where noted, all holidays listed are official public holidays, on which government offices are closed that would normally be open. Transliterations of names of Muslim holidays have been standardized. For a fuller discussion on these points, and for a description of religious holidays and their origins and meanings, see the Glossary of Religious Holidays in this volume.

GEOGRAPHIC INFORMATION: To update the sections on Location, Size, and Extent; Topography, Climate, Flora and Fauna, and Environment, the following print publications (and their publishers) were used: Geo-Data: The World Geographical Encyclopedia (Gale Group), World Development Indicators 2005 (The World Bank), and World Resources (Oxford University Press). Additional data was acquired from these websites: Library of Congress, Country Studies: Country Profiles (http://lcweb2.loc.gov/frd/cs/profiles.html); Ramsar Convention on Wetlands (http://www.ramsar.org); UNESCO World Heritage Centre (http://www.whc.unesco.org); United Nations Environment Programme (http://www.unep.org); Weather Channel: Averages and Records (http://www.weather.com/common/home/climatology.html); World Conservation Union: Species Survival Commission (http://www.iucn.org/themes/ssc); World Factbook 2006 (https://www.cia.gov/cia/publications/factbook).

POPULATION DATA: Data for the four rubrics describing population (Population, Migration, Ethnic Groups, Languages) were compiled from numerous publications of the U.S. Department of State, the World Bank, the United Nations, and the Organization for Economic Co-Operation and Development (OECD), specifically its publication *Trends in International Migration*. Also consulted were *The State of the World's Refugees* (Oxford University Press) and *International Committee of the Red Cross Annual Report* (International Committee of the Red Cross)

RELIGIONS: Data for this section were compiled in large part from the 2005 International Religious Freedom Report released by the Bureau of Democracy, Human Rights, and Labor, U.S. Department of State. This is an annual report to Congress compiled in compliance with Section 102(b) of the International Religious Freedom Act (IRFA) of 1998. The 2005 Report covers the period from 1 July 2004 to 30 June 2005 and includes the work of hundreds of State Department, Foreign Service, and other U.S. government employees. The authors gathered information throughout this period from a variety of sources, including government and religious officials, nongovernmental organizations, journalists, human rights monitors, religious groups, and academics.

TRANSPORTATION: Sources consulted for updated information on transportation include publications of the American Automobile Manufacturers Association, the International Road Transport Union, specifically its publication *World Transport Data*, and the *World Factbook 2006*.

HISTORY: In writing the History rubric, a variety of news and background information sources on each country were used. Full country profiles—including information on the history, economy, political institutions, and foreign relations on most nations of the world—are provided by the U.S. Library of Congress and by the U.S. Department of State; similar formats are published by the BBC News International version and The Economist's Country Briefings feature. In consulting news sources for up-to-date information on events, only reported facts (not editorials) were used. The New York Times and the Washington Post are more comprehensive than the Wall Street Journal, whose focus is placed on financial and business news. While the website of the United Nations was used extensively in compiling Volume 1 "United Nations," of the World-mark Encyclopedia of the Nations, its coverage of such problems as politics in the Middle East and global terrorism pertained to and supported the updating of history rubrics of a number of countries. Other organizations that publish journals or studies on global current events, foreign policy, international relations, and human rights include Amnesty International; Human Rights Watch; Foreign Affairs, published by the Council on Foreign Relations; and Great Decisions, published by the Foreign Policy Association. In addition, the

official websites of each nation were consulted critically for information that could be gleaned from a state's view of its own history and place in the world.

GOVERNMENT: The Government rubric is constructed by outlining the institutions of government as they were formed throughout a nation's modern history, up to those existing under the present constitution. *Countries of the World and Their Leaders Yearbook 2006* (Thomson Gale) outlines the form of government and provides information on political conditions.

The U.S. Library of Congress and the U.S. Department of State chronicle constitutional changes and also provide information on the form of government. Electionworld and the *World Factbook 2006* provide information on officeholders in place at the time of publication. The *BBC News International* "Country Profiles" cover current leaders and their political parties, and *The Economist* is comprehensive in its coverage of political structures and political forces in place and at work in the nations it profiles. The official government websites of individual nations were also consulted.

POLITICAL PARTIES: Countries of the World and Their Leaders Yearbook 2006 not only lists the political parties present in each nation, but provides additional information on the political parties in its "History" and "Government and Political Conditions" sections. The Economist also has sections in its country briefings labeled "political structure" and "political forces," which describe the political climate of each nation the magazine profiles. In addition, The Economist provides a brief history of the nation, which often includes the history of political parties. Editors reviewed the profiles of selected nations prepared by the U.S. Library of Congress, which include comprehensive coverage of politics and political parties. The World Factbook 2006 was consulted for a list of political parties, and often, their leaders. The website, Electionworld.org, describes the major political parties and their leaders, and also lists minor and defunct parties. Political Resources on the Net, a website, compiles links to a variety of sites useful to the researcher with a critical eye.

LOCAL GOVERNMENT: Countries of the World and Their Leaders Yearbook 2006 lists the administrative subdivisions in each nation of the world; as does the U.S. State Department in its Background Notes, and the U.S. Central Intelligence Agency in its World Factbook 2006. The Economist was consulted for a description of regional legislatures. The U.S. Library of Congress "Country Profiles" briefings describe administrative divisions and provincial and local government.

JUDICIAL SYSTEM: Countries of the World and Their Leaders Yearbook 2006, Background Notes, and the World Factbook 2006 all provided basic information on each nation's judicial system. The Economist was consulted for a description of the legal systems of each nation it profiles. The U.S. Library of Congress "Country Profiles" briefings provided more in-depth detail about judicial power and structure in the nations it profiles. Jurist, a web-based legal news and real-time legal research service based out of the University of Pittsburgh School of Law in Pittsburgh, Pennsylvania, was consulted as well for concise information on each nation it profiles.

ARMED FORCES: Statistical data on armed forces was compiled from the *World Factbook 2006*, *The Military Balance* (The International Institute for Strategic Studies), the *SIPRI Yearbook* (Stockholm International Peace Research Institute), and other print and online sources including *Current World Nuclear Arsenals* maintained by the Center for Defense Information.

INTERNATIONAL COOPERATION: This section was updated using data provided by news agencies and the following websites: *World Factbook 2006* (https://www.cia.gov/cia/publications/factbook) and *Background Notes* (http://www.state.gov/r/pa/ei/bgn).

ECONOMY: In addition to numerous official online sources, data on the economies of the world were compiled from the most recent editions of the following U.S. government publications: *National Trade Estimate on Foreign Trade Barriers, Country Commercial Guides*, and *Economic Policy and Trade Practices. The Economist* was consulted for detailed information on economic structures and select indicators in its "Country Profiles" archive; it also included economic and political forecasts for the nations it profiled. The U.S. Library of Congress "Country Profiles" provided a brief historical overview of the economies of the countries it profiled, in addition to detailing the current state of various sectors of those economies. *The Index of Economic Freedom* (Heritage Foundation) was also consulted for its measurement of independent variables into broad factors of economic freedom.

INCOME: Statistics on national income were obtained from sources published by the United Nations, The World Bank, and the U.S. Central Intelligence Agency (CIA). CIA figures are for gross domestic product (GDP), defined as the value of all final goods and services produced within a nation in a given year. In most cases, CIA figures are given in purchasing power parity terms.

LABOR: Labor statistics were compiled from *World Employment* and *Yearbook of Labour Statistics* (International Labour Office—ILO) and the ILO's website *Child Labor Statistics by Country* (http://www.ilo.org/public/english/standards/ipec/simpoc/countries.htm); the World Bank publication *World Development Indicators 2004*; and the U.S. State Department's *Human Rights Reports 2005*.

AGRICULTURE, FISHING AND FORESTRY: In addition to government sources, statistical data for these sections was compiled from the following yearbooks published by the Food and Agriculture Organization of the United Nations: *Trade; Fishery Statistics: Commodities; Fisheries; Production; Agriculture;* and *Forest Products.*

MINING: Data on mining and minerals production came from various online sources and from statistics compiled by the Minerals Information office of the U.S. Geological Survey, U.S. Department of the Interior, including Volume III of the *Minerals Yearbook*. This volume of the *Minerals Yearbook* is published both electronically on the Internet and in various print formats available from the U.S. Government Printing Office Superintendent of Documents. The *Yearbook* provides an annual review of mineral production and trade and of mineral-related government and industry developments in more than 175 countries.

ENERGY AND POWER: Key sources consulted include *Country Analysis Briefs* (U.S. Energy Information Administration, U.S. Department of Energy), *Key World Energy Statistics* (International Energy Agency), and *World Development Indicators* (The World Bank).

INDUSTRY: The primary source material for the Industry rubric was the U.S. State Department's *Country Commercial Guides*, which provide a comprehensive look at countries' commercial environments, using economic, political, and market analysis. *Background Notes* were consulted for the information on the industrial history and climate of each country profiled. Also useful was information contained in the "Country Profiles" published by the U.S. Library of Congress. The *World Factbook 2006* provides a list of key economic indicators. *The Economist* and, to a lesser extent, *BBC News* were useful in providing background material for the Industry rubric.

SCIENCE AND TECHNOLOGY: The following print sources were consulted: *The Nature Yearbook of Science and Technology* (Palgrave Macmillan Publishers Ltd.); *NIRA's World Directory of Think Tanks* (National Institute for Research Advancement); in addition, the following websites were accessed: *International Science and Technology Activity* (maintained by Industry Canada, Government of Canada); *Economics Departments, Institutes, and Research Centers in the World* (maintained by the Department of Economics, University of Connecticut); *Science and Technology Statistics* (maintained by UNESCO Institute for Statistics); *World Development Indicators* (maintained by The World Bank); and *Annual Statistics* (patent and trademark information, maintained by the World Intellectual Property Organization).

DOMESTIC TRADE: Source material for the Domestic Trade rubric came from the U.S. State Department's *Country Commercial Guides, Background Notes*, and the United Nations publication, *International Trade Statistics Yearbook*. Also used was information contained in the "Country Profiles" published by the U.S. Library of Congress. *The Economist* and, to a lesser extent, the *BBC* were consulted in providing background material for the Domestic Trade rubric. The World Bank's service "Doing Business" database and the U.S. Commercial Service's "Buy USA" website were consulted for information on conducting business in a nation, which included business hours and business regulations. Finally, most nations' government websites provided information on domestic trade.

FOREIGN TRADE: Sources consulted included 2005 International Trade Statistics Yearbook (Department of Economic and Social Affairs, Statistics Division, United Nations) and Direction of Trade Statistics (Real Sector Division, IMF Statistics Department, International Monetary Fund). The U.S. Department of State's Country Commercial Guides and Background Notes were also used. The Economist and the World Factbook 2006 were consulted in listing import and export partners and key products traded. Various UN bodies—such as UNCTAD and UNESCO—provided up-to-date trade statistics.

BALANCE OF PAYMENTS: Balance of payments tables were computed from the International Monetary Fund's Balance of Payments Statistics Yearbook. In some cases, totals are provided even though not all components of those totals have been reported by the government of the country. Accordingly, in some instances numbers in the columns may not add to the total. Supplementing the IMF's Balance of Payments Statistics Yearbook were The Economist's "Country Briefings," the World Factbook 2006, and information taken from the U.S. State Department, in particular, the Country Commercial Guides. "Country Profiles" from the U.S. Library of Congress were also used. Also consulted was the United Nations publication National Accounts Statistics: Main Aggregates and Detailed Tables.

BANKING AND SECURITIES: Statistical data on securities listings and market activity was compiled in part from *Emerging Stock Markets Factbook*, 2005 (Standard and Poor's) as well as from the websites *Country*

Forecasts (www.countrywatch.com) and International Banking Statistics (www.bis.org/statistics/bankstats. htm). Various websites specific to the individual countries of the world were also consulted.

INSURANCE: Primary sources for information on insurance include the online resources of the Insurance Information Institute, Rowbotham and Co. LLP., PricewaterhouseCoopers, the Swiss Reinsurance-Company, and J. Zakhour & Co., as well as numerous national websites dealing with insurance.

PUBLIC FINANCE: In addition to official government websites, analytical reports from the U.S. Department of Commerce, and news reports, the following publications were consulted for standardized statistical data: *World Factbook* 2006, *International Financial Statistics Yearbook*, 2002 (International Monetary Fund), and *Government Finance Statistics Yearbook*, 2002 (International Monetary Fund).

TAXATION: Information on Taxation was compiled from country data sheets published by international accounting firms (Deloitte and Ernst & Young). Addition information was obtained from the U.S. Commerce Department and the government websites of the countries of the world.

CUSTOMS AND DUTIES: Information on Customs and Duties was compiled from country data sheets published by the accounting firms of Deloitte and Ernst & Young. Additional information was obtained from the U.S. Commerce Department, the World Trade Organization and the government website of the countries of the world.

FOREIGN INVESTMENT: Source material for the Foreign Investment rubric included the U.S. State Department's Country Commercial Guides, which provided a comprehensive analysis of the foreign direct investment environments of the countries of the world, as did the World Bank publication, A Better Investment Climate for Everyone. The International Monetary Fund's publications International Financial Statistics Yearbook and Balance of Payments Statistics Yearbook, and the U.S. State Department's Background Notes were consulted for the information on foreign direct investment. Also used was information contained in the "Country Profiles" published by the U.S. Library of Congress. The Economist was consulted in providing basic FDI figures and other relevant data.

ECONOMIC DEVELOPMENT: Source material for the Economic Development rubric included the U.S. State Department's *Country Commercial Guides* and *Background Notes. The Economist* was consulted for economic and political forecasts for selected nations. The U.S. Library of Congress "Country Profiles" provided a brief historical overview of the economies of the countries profiled, in addition to detailing the current state of various sectors of those economies. The *Index of Economic Freedom* was also consulted for its broad description of economic freedom and development. Information on foreign aid was taken from the print publications and websites of the International Monetary Fund, World Bank, and the United States Agency for International Development (USAID).

SOCIAL DEVELOPMENT: Publications consulted in the preparation of this rubric include 2005 Country Reports on Human Rights Practice (http://www.state.gov/g/drl/rls/hrrpt/2005/index.htm), International Save the Children Alliance Annual Report 2004 (Cambridge House), The State of the World's Children (Oxford University Press), and the World Development Report (Oxford University Press). Additional information was obtained from country-specific websites and general news publications.

HEALTH: Statistical sources consulted include *Country Health Briefing Papers* (a series of reports produced by IHSD Limited and DFID Health Systems Resource Centre for the United Kingdom Department for International Development); *Health Care Systems in Transition* (European Observatory on Health Care Systems, World Health Organization Regional Office for Europe); *Health in the Americas*, Volume II (Pan American Health Organization, World Health Organization) as well as numerous websites on the individual nations of the world. In addition, country-specific health profiles published by the World Health Organization and the World Bank were consulted.

HOUSING: The latest government population and housing census information available was used for each country through access of official government websites. Also of use was the World Bank publication World Development Indicators 2005. Topics accessed on the World Bank's website included Countries and Regions, Urban Development, and Housing and Land. Other websites consulted included Habitat for Humanity (http://www.habitat.org), United Nations Human Settlements Programme (http://unhabitat.org) and the U.S. Agency for International Development (USAID—http://www.usaid.gov). USAID topics accessed included Locations and Urban Programs).

EDUCATION: Data on Education was obtained from various UNESCO publications including *World Education Report, Global Education Digest, Education for All Global Monitoring Report 2005*, and the UNESCO *Statistical Yearbook*. Also consulted was *EdStats* compiled by the World Bank (http://devdata.world-bank.org/edstats/), the *World Factbook 2006* (https://www.cia.gov/cia/publications/factbook), the UNESCO

website's Country and Regional Profiles (http://www.uis.unesco.org/profiles/), and World Data on Education (International Bureau of Education).

LIBRARIES AND MUSEUMS: Some information concerning libraries and museums was accessed through official government websites of various countries when links were available to tourism, education, and/or cultural ministries or departments. In addition, the following websites were consulted: American Library Association (http://www.ala.org); International Federation of Library Associations and Institutions (http://www.ifla.org); Museums of the World (http://www.museum.com); and United Nations Educational, Scientific, and Cultural Organization (http://www.unesco.org).

MEDIA: Primary sources for this section include the annual *Editor & Publisher* publication *International Year Book*, online data provided by UNESCO, and the media sections of the "Country Profiles" featured on the website of *BBC News*. The UNESCO profiles provide key statistics and indicators on education, science and technology, and culture and communication. In addition, government and other websites related to the countries of the world were consulted. Additional sources consulted include the publications *World Development Indicators 2005* (World Bank), *World Media Handbook* (United Nations), *World Factbook 2006*, and 2005 *Country Reports on Human Rights Practices*.

ORGANIZATIONS: Lists of member countries were obtained through the official websites of a variety of prominent international organizations and associations, such as the International Federation of Red Cross and Red Crescent Societies, Amnesty International, Kiwanis International, the World Alliance of YMCAs, the World Organization of the Scout Movement, etc. *Associations Unlimited* (Thomson Gale) was also consulted.

TOURISM, TRAVEL, AND RECREATION: Statistical sources consulted include *Yearbook of Tourism Statistics*, both published by the World Tourism Organization. Tourism websites of the individual countries were also consulted, as well as the United Nations publication *Schedule of Daily Substinence Allowance Rates* and the U.S. Department of State per diem travel allowances published online at www.state.gov/r/pa/ei/bgn.

FAMOUS PERSONS: Entries are based on information available through March 2006. Where a person noted in one country is known to have been born in another, the country (or, in some cases, city) of birth follows the personal name in parentheses.

DEPENDENCIES: Source material for the Dependencies rubric was taken from *Background Notes* and from the website of the United Nations. The Library of Congress's "Country Profiles" archive provided upto-date information on dependencies. *The Economist* and the website of *BBC News* were also consulted, as was *Countries of the World and Their Leaders Yearbook 2006*.

BIBLIOGRAPHY: Bibliographical listings at the end of country articles are provided as a guide to further reading on the country in question and are not intended as a comprehensive listing of references used in research for the article. Effort was made to provide a broad sampling of works on major subjects and topics as covered by the article; the bibliographies provide, wherever possible, introductory and general works for use by students and general readers, as well as classical studies, recent contributions, and other works regarded as seminal by area specialists. The country article bibliographies were supplemented with information obtained from a search conducted in July 2006. An extensive bibliography listing key references related to the facts in this encyclopedia follows. However, it is not a complete listing since many fact sheets, brochures, World Wide Websites, and other informational materials were not included due to space limitations.

PRINT PUBLICATIONS CONSULTED

African Development Indicators. Washington, D.C.: The World Bank, 1996.

Asia and the Pacific...A Tax Tour, Chicago: Arthur Anderson & Co., 1986.

Balance of Payments Statistics Yearbook. Washington, D.C.: International Monetary Fund, 2004.

A Better Investment Climate for Everyone. Washington, D.C.: World Bank, 2005.

BP Statistical Review of World Energy. London: BP Exploration Operating Company Ltd, June 2005.

Caribbean Basin...a Tax Tour, Chicago: Arthur Anderson & Co., 1985.

Central Intelligence Agency. World Factbook 2006. Washington, D.C.: U.S. Government Printing Office, 2006.

Compendium of Tourism Statistics (1999–2003), Madrid: World Tourism Organization, 2005.

Direction of Trade Statistics. Washington, D.C.: International Monetary Fund, quarterly.

Editor & Publisher International Yearbook, New York: Editor & Publisher, 2005.

Ellicott, Karen. Countries of the World and Their Leaders Yearbook 2006. Farmington Hills: Thomson Gale, 2005.

Emerging Stock Markets Factbook 2000. Washington, D.C.: International Finance Corporation, 2002.

Entering the 21st Century: World Development Report 1999/2000. New York: Oxford University Press, 2000.

Food and Agriculture Organization of the United Nations. *FAO Statistical Yearbook*. New York: United Nations, 2004.

- ——. FAO Yearbook: Fishery Statistics. New York: United Nations, 2002.
- ——. FAO Yearbook: Forest Products. New York: United Nations, 1999.
- ——. FAO Yearbook: Production. New York: United Nations, 1995.
- -----. FAO Yearbook: Trade. New York: United Nations, 1999.

Global Development Finance. Washington, D.C.: The World Bank, 2005.

Global Education Digest. Montreal: UNESCO Publishing, 2005.

Government Finance Statistics Yearbook. Washington, D.C.: International Monetary Fund, 2002.

Handbook of International Trade and Developmental Statistics. New York: United Nations, 1995.

Handbook of Statistics. New York: United Nations, 2005.

Health in the Americas. Washington, D.C.: World Health Organization, 2002.

Historical Statistics 1960-1993. Paris: Organization for Economic Co-Operation and Development, 1995.

Insurance in the Arab World: Facts and Figures. Beirut: J. Zakhour & Co., undated.

International Committee of the Red Cross. ICRC Annual Report 2005. Geneva: ICRC Publications, 2006.

International Financial Statistics Yearbook. Washington, D.C.: International Monetary Fund, 2004.

International Institute for Strategic Studies. *The Military Balance 2003/2004*. London: Oxford University Press, 2004.

International Save the Children Alliance Annual Report 2004, London: Cambridge House, 2005.

International Trade Statistics Yearbook. New York: United Nations, 2003.

Insurance in the Arab World: Facts and Figures. Beirut: J. Zakhour & Co., undated.

The International Insurance Fact Book, New York: Insurance Information Institute, 2005.

Key World Energy Statistics. Paris: International Energy Agency, 2005.

Little Data Book. Washington, D.C.: The World Bank, 2000.

Making Decisions on Public Health: A Review of Eight Countries. Geneva: World Health Organization, 2004.

McCoy, John F., ed. *Geo-Data: The World Geographical Encyclopedia, 3rd ed.* Farmington Hills, MI: Gale Group, 2003.

McDevitt, Thomas M. World Population Profile. Washington, D.C.: U.S. Government Printing Office, 1996.

National Accounts for OECD Countries, Main Aggregates, Volume I, 1993–2004. Paris: Organization for Economic Cooperation and Development, 2006.

National Accounts Statistics: Main Aggregates and Detailed Tables. New York: United Nations, 1993.

Nuclear Power Reactors in the World. Vienna: International Atomic Energy Agency, 1996.

Organization for Economic Co-operation and Development (OECD). *Economies at a Glance*. Paris: OECD, 1996.

——. Revenue Statistics of OECD Member Countries 1965–1992. Paris: OECD, 1993.

Population and Vital Statistics Report, January 2006. New York: United Nations, 2006.

Schedule of Daily Subsistence Allowance Rates. New York: United Nations, 1999.

Science & Engineering Indicators 1996. Washington, D.C.: National Science Foundation, 1996.

Sivard, Ruth Leger. World Military and Social Expenditures. Washington, D.C.: World Priorities, Inc., 1996.

Sources and Methods: Labour Statistics. Geneva: International Labour Office, 1996.

The State of the World's Children 1996. New York: Oxford University Press, 1996.

The State of the World's Refugees: The Challenge of Protection. New York: Penguin Books, 1993.

The State of the World's Refugees: In Search of Solutions. New York: Oxford University Press, 1995.

Stockholm International Peace Research Institute. SIPRI Yearbook 2005: Armaments, Disarmament and International Security. London: Oxford University Press, 2005.

Supplement to the 2002 Government Finance Statistics Yearbook, Washington, D.C.: International Monetary Fund, 2002.

Tax Guide to the Americas, Chicago: Arthur Anderson & Co., 1991.

Tourism Market Trends: Africa, Madrid: World Tourism Organization, 1999.

Tourism Market Trends: Americas, Madrid: World Tourism Organization, 1999.

Tourism Market Trends: East Asia & the Pacific, Madrid: World Tourism Organization, 1999.

Tourism Market Trends: Europe, Madrid: World Tourism Organization, 1999.

Tourism Market Trends: Middle East, Madrid: World Tourism Organization, 1999.

Tourism Market Trends: South Asia, Madrid: World Tourism Organization, 1999.

Trends in International Migration 2004. Paris: Organization for Economic Co-Operation and Development, 2005

UNESCO. Statistical Yearbook. Lanham, Md.: UNESCO Publishing and Bernan Press, 1999.

U.S. Agency for International Development, Bureau for Management, Office of Budget. U.S. Overseas Loans and Grants and Assistance from International Organizations (The Greenbook). Washington, D.C.: U.S. Government Printing Office, 2004.

U.S. Department of the Interior, U.S. Geological Survey. *Mineral Industries of Africa and the Middle East*. Washington, D.C.: U.S. Government Printing Office, 2003.

—. Mineral Industries of Asia and the Pacific. Washington, D.C.: U.S. Government Printing Office, 2002.

— Mineral Industries of Europe and Central Eurasia. Washington, D.C.: U.S. Government Printing Office, 2002.

——. Mineral Industries of Latin America and Canada. Washington, D.C.: U.S. Government Printing Office, 2003.

—. Minerals Yearbook, Vol. III, International. Washington, D.C.: U.S. Government Printing Office, 2003.

Working Time Laws: A Global Perspective. Geneva: International Labour Office, 2005.

World Bank Atlas. Washington, D.C.: The World Bank, 2004.

World Data on Education. Paris: International Bureau of Education, 2000.

World Development Indicators 2005. Washington D.C.: The World Bank, 2005.

World Development Report 1990: Poverty. New York: Oxford University Press, 1990.

World Development Report 1995: Workers in an Integrating World. New York: Oxford University Press, 1995.

World Development Report 1996: From Plan to Market. New York: Oxford University Press, 1996.

World Development Report 2003: Sustainable Development in a Dynamic World. Washington, D.C.: World Bank, 2003.

World Development Report 2006: Equity and Development. Washington, D.C.: World Bank, 2005.

World Education Report. Paris: UNESCO Publishing, 1998.

World Employment. Geneva: International Labour Office, 1995.

The World Health Report: Make Every Mother and Child Count. Geneva: World Health Organization, 2005. World Health Statistics 2006. Geneva: World Health Organization, 2006.

World Insurance in 2002: High Premium Growth in Non-Life Insurance. Zurich: Swiss Reinsurance Company, 2002

World Media Handbook. New York: United Nations, 1992-94.

World Migration Report. New York: United Nations, 2000.

World Motor Vehicle Data. Washington, D.C.: American Automobile Manufacturers Association, 1997.

World Population Projections to 2150. New York: United Nations, 1998.

World Population Prospects: 2004. New York: United Nations, 2005.

World Resources Institute; United Nations Environment Programme; United Nations Development Programme; World Bank. *World Resources* 1998–99. New York: Oxford University Press, 1998.

World Transport Data, Geneva: International Road Transport Union, 1985.

World Urbanization Prospects. New York: United Nations, 2004.

Worldwide Corporate Tax Guide. New York: Ernst & Young, 2005.

Yearbook of Labour Statistics 2005. Geneva: International Labour Office, 2005.

Yearbook of Tourism Statistics (1999-2003), Madrid: World Tourism Organization, 2005.

WEBSITES CONSULTED

In the course of preparing this twelfth edition hundreds of websites were consulted including the official website of each country of the world and those of various non-governmental organizations worldwide. Of special significance are the websites listed below. These sites were accessed in 2005 and 2006 for information relevant to the rubrics listed above.

American Library Association. http://www.ala.org

Amnesty International. http://www.amnesty.org/.

Asia Insurance Review. http://www.asiainsurancereview.com/home.asp

BBC News. Country Profiles. http://news.bbc.co.uk/2/hi/country_profiles/default.stm

Central Intelligence Agency. *The World Factbook*, 2006. http://www.cia.gov/cia/publications/factbook/index.html

Council on Foreign Relations. http://www.foreignaffairs.org/.

Country Forecasts. http://www.countrywatch.com

Country Overviews. http://www.developmentgateway.org.

The Economist. http://www.economist.com/countries/index.cfm.

Electionworld. http://www.electionworld.org.

Energy Information Administration. Country Analysis Briefs, 2005. http://www.eia.doe.gov/emeu/cabs/

Foreign Policy Association. http://www.fpa.org/.

Growth Competitiveness Index Rankings. http://www.weforum.org.

Habitat for Humanity. http://www.habitat.org

Human Rights Library. http://www1.umn.edu

Human Rights Watch. http://www.hrw.org/.

Index of Economic Freedom. http://www.heritage.org.

Insurance Information Institute. *International Insurance Factbook 2005*. http://www.internationalinsurance.org/international/toc/

International Banking Statistics. http://www.bis.org/statistics/bankstats.htm

International Federation of Library Associations and Institutions. http://www.ifla.org

International Labour Organization, Bureau of Statistics. http://www.ilo.org/public/english/bureau/stat/index.htm

International Monetary Fund. http://www.imf.org/.

International Research Services. Insurance Services Network, Inc. Country Profiles. http://www.isn-inc.com/countries/

Jurist World Law. http://jurist.law.pitt.edu/world/index.htm.

Latin Business Chronicle. http://www.latinbusinesschronicle.com.

Minerals Information Office, U.S. Geological Survey, U.S. Department of the Interior. http://minerals.usgs.gov/minerals/pubs/country/

Museums of the World. http://www.museum.com

New York Times. http://www.nytimes.com/pages/world/index.html.

Patent Applications by Country. http://www.wipo.int/ipstats/en/statistics/patents/.

Permanent Missions to the United Nations. http://www.asiasource.org.

Political Resources on the Net. http://www.politicalresources.net.

PricewaterhouseCoopers. *European Insurance Digest March* 2005. http://www.pwc.com/extweb/pwcpublications.nsf/docid/e48ebe381887a5c885256fac004d16b5

Ramsar Convention on Wetlands. http://www.ramsar.org.

Rowbotham and Co. LLP. Country Profiles. http://www.rowbotham.com/countrypage.htm

TradePort. http://www.tradeport.org.

United Nations. http://www.un.org/.

United Nations Conference on Trade and Development (UNCTAD). UNCTAD Global Surveys: Foreign Direct Investment Prospects Promising for 2005-2008. http://www.unctad.org.

United Nations Educational, Scientific, and Cultural Organization (UNESCO). http://www.unesco.org.

- ——. Education for All Global Monitoring Report 2005. http://www.efareport.unesco.org/
- ——. Statistics on Research and Development. http://www.uis.unesco.org.
- ----. World Heritage Centre. http://www.whc.unesco.org.

United Nations Environment Programme. http://www.unep.org.

United Nations Food and Agricultural Organization. Country Proflies. http://www.fao.org/countryprofiles/inventory.asp?lang=en.

United Nations Human Settlements Programme (UN-HABITAT). http://unhabitat.org.

United Nations Statistics Division. http://unstats.un.org/unsd/default.htm.

U.S. Agency for International Development. http://www.usaid.gov.

U.S. Commercial Service. http://www.buyusa.gov/home/.

U.S. Department of State. *Background Notes*. http://www.state.gov/r/pa/ei/bgn.

- ——. Country Commercial Guides. http://www.state.gov/e/eb/rls/rpts/ccg/.
- ——. Human Rights Reports, 2005. http://www.state.gov/g/drl/rls/hrrpt/2005
- ——. Refugee Magazine 2004 Year in Review. http://www.unhcr.ch.

——. 2005 Country Reports on Human Rights Practices. http://www.state.gov/g/drl/rls/hrrpt/2005/index. htm.

U.S. Library of Congress. http://lcweb2.loc.gov/frd/cs/profiles.html

The Wall Street Journal. http://online.wsj.com/public/us.

The Washington Post. http://www.washpost.com/index.shtml.

The Weather Channel. "Averages and Records." http://www.weather.com/common/home/climatology.html The World Bank. http://worldbank.org.

- ——. *Doing Business* database. http://www.doingbusiness.org.
- ——. *EdStats*. http://devdata.worldbank.org/edstats/td61pop.asp?define=pre

The World Conservation Union: Species Survival Commission. http://www.iucn.org/themes/ssc.

World Development Indicators, Country Overviews. http://www.developmentgateway.org

World Health Organization. Country Immunization Profile. http://www.nt.who.int/immunization_monitoring/en/globalsummary/countryprofileselect.cfm.

World Population Prospects (by country). http://esa.un.org/unpp/p2k0data.asp.

World Investment Report (UN). www.unctad.org.

GUIDE TO COUNTRY ARTICLES

All information contained within a country article is uniformly keyed by means of small superior numerals to the left of the subject headings. A heading such as "Population," for example, carries the same key numeral (6) in every article. Thus, to find information about the population of Albania, consult the table of contents for the page number where the Albania article begins and look for section 6 thereunder. Introductory matter for each nation includes coat of arms, capital, flag (descriptions given from hoist to fly or from top to bottom), anthem, monetary unit, weights and measures, holidays, and time zone.

Agriculture

Armed forces

Animal husbandry

SECTION HEADINGS IN NUMERICAL ORDER

1	Location, size, and extent
2	Topography
3	Climate
4	Flora and fauna
5	Environment
6	Population
7	Migration
8	Ethnic groups
9	Languages
10	Religions
11	Transportation
12	History
13	Government
14	Political parties
15	Local government
16	Judicial system
17	Armed forces
18	International cooperation
19	Economy
20	Income
21	Labor
22	Agriculture
23	Animal husbandry
24	Fishing

Location, size, and extent

32	Balance of payments
33	Banking and securities
34	Insurance
35	Public finance
36	Taxation
37	Customs and duties
38	Foreign investment
39	Economic development
40	Social development
41	Health
42	Housing
43	Education
44	Libraries and museums
45	Media
46	Organizations
47	Tourism, travel, and
	recreation
48	Famous persons
49	Dependencies

Bibliography

fl.—flourished

Energy and power

Domestic trade

Foreign trade

Science and technology

Industry

29

30

Balance of payments Banking and securities Bibliography ities Climate Customs and duties Dependencies Domestic trade Economic development Economy Education t Energy and power

Economic development	39
Economy	19
Education	43
Energy and power	27
Environment	5
Ethnic groups	8
Famous persons	48
Fishing	24
Flora and fauna	4
Foreign investment	38
Foreign trade	31
Forestry	25
Government	13
Health	41
History	12
Housing	42

industry	28
Insurance	34
International cooperation	18
Judical system	16
Labor	21
Languages	9
Libraries and museums	44
Local government	15
Location, size, and extent	1
Media	45
Migration	7
Mining	26
Organizations	46
Political parties	14
Population	6
Public finance	35
Religions	10
Science and technology	29
Social development	40
Taxation	36
Topography	2
Tourism, travel, and	
recreation	47
Transportation	11
-	

20

28

FREQUENTLY USED ABBREVIATIONS AND ACRONYMS

ad—Anno Domini
ам—before noon
b.—born
вс—Before Christ
c—Celsius
c.—circa (about)
cm—centimeter(s)
Co.—company
Corp.—corporation
cu ft—cubic foot, feet
cu m—cubic meter(s)
d.—died
E-east
e—evening
e.g.—exempli gratia
(for example)
ed.—edition, editor
est.—estimated
et al.—et alii (and others)
etc.—et cetera (and so on)
F—Fahrenheit

25

26

Forestry

Mining

FRG—Federal Republic of Germany ft-foot, feet ft3-cubic foot, feet GATT—General Agreement on Tariffs and Trade GDP—gross domestic products gm—gram GMT—Greenwich Mean Time GNP—gross national product GRT—gross registered tons ha—hectares i.e.-id est (that is) in—inch(es) kg-kilogram(s) km-kilometer(s) kw-kilowatt(s) kwh-kilowatt-hour(s) lb—pound(s) m-meter(s); morning

m3-cubic meter(s) rev. ed.-revised edition mi-mile(s) s—south Mt.-mount sq-square Mw-megawatt(s) St.—saint UK—United Kingdom N-north UN-United Nations n.d.-no date NA-not available US-United States USSR-Union of Soviet oz—ounce(s) Socialist Republics рм-after noon r.—reigned

SECTION HEADINGS IN ALPHABETICAL ORDER

22

23

17

32

33

50

3

37

49

30

Income

Industry

A fiscal split year is indicated by a stroke (e.g. 1998/99). For acronyms of UN agencies and their intergovernmental organizations, as well as other abbreviations used in text, see the United Nations volume. A dollar sign (\$) stands for us\$ unless otherwise indicated. Note that 1 billion = 1,000 million.





ALGERIA

Democratic and Popular Republic of Algeria Al-Jumhuriyah al-Jaza'iriyah ad-Dimuqratiyah ash-Sha'biyah

CAPITAL: Algiers (Alger)

FLAG: The national flag consists of two equal vertical stripes, one green and one white, with a red crescent enclosing a five-pointed red star in the center.

ANTHEM: Kassaman (We Pledge).

MONETARY UNIT: The Algerian dinar (DA) is a paper currency of 100 centimes. There are coins of 1, 2, 5, 10, and 50 centimes and 1, 5 and 10 dinars, and notes of 10, 20, 50, 100, and 200 dinars. DA1 = \$0.01395 (or \$1 = DA71.67) as of 2005.

WEIGHTS AND MEASURES: The metric system is the legal standard.

HOLIDAYS: New Year's Day, 1 January; Labor Day, 1 May; Overthrow of Ben Bella, 19 June; Independence Day, 5 July; Revolution Day, 1 November. Muslim religious holidays include 'Id al-Fitr, 'Id al-'Adha', 1st of Muharram (Muslim New Year), and Milad an-Nabi. Christians observe their own religious holidays.

TIME: GMT.

¹LOCATION, SIZE, AND EXTENT

Situated in northwestern Africa along the Mediterranean Sea, Algeria is the second-largest country on the continent. Comparatively, it is slightly less than 3.5 times the size of Texas, with a total area of 2,381,740 sq km (919,595 sq mi). Extending about 2,400 km (1,500 mi) E-w and 2,100 km (1,300 mi) N-s, Algeria is bounded on the N by the Mediterranean Sea, on the E by Tunisia and Libya, on the sE by Niger, on the sw by Mali, on the w by Mauritania, and on the w and Nw by the Western Sahara and Morocco; the total boundary length is 6,343 km (3,933 mi). Land boundary and claims disputes with Libya were unresolved as of late 2002.

Algeria's capital city, Algiers, is located on the northern boundary of the country on the Mediterranean Sea.

²TOPOGRAPHY

The parallel mountain ranges of the Tell or Maritime Atlas, comprising coastal massifs and northern inland ranges, and the Saharan Atlas divide Algeria into three basic longitudinal zones running generally east-west: the Mediterranean zone or Tell; the High Plateaus, including the regions of Great and Small Kabilia; and the Sahara Desert, accounting for at least 80% of Algeria's total land area. About half of Algeria is 900 m (3,000 ft) or more above sea level, and about 70% of the area is from 760 to 1,680 m (2,500 to 5,500 ft) in elevation. The highest point is Mount Tahat (3,003 m/9,852 ft), in the Ahaggar Range of the Sahara.

Only the main rivers of the Tell have water all year round, and even then the summer flow is small. None of the rivers are navigable. The mountainous areas of the High Plateaus are poorly watered; most of the rivers and streams (oueds) flow irregularly, since they depend for water upon an erratic rainfall. In the High Plateaus are many salt marshes and dry or shallow salt lakes (sebkhas or shotts). Farther south, the land becomes increasingly arid, merging into the completely dry desert.

Algeria lies on the African Tectonic Plate. Northwestern Algeria is a seismically active area. Earthquakes on 10 October 1980 in a rural area southwest of Algiers left over 2,500 persons dead and almost 100,000 homeless.

³CLIMATE

Northern Algeria lies within the temperate zone, and its climate is similar to that of other Mediterranean countries, although the diversity of the relief provides sharp contrasts in temperature. The coastal region has a pleasant climate, with winter temperatures averaging from 10° to 12°C (50° to 54°F) and average summer temperatures ranging from 24° to 26°C (75° to 79°F). Rainfall in this region is abundant—38 to 69 cm (15 to 27 in) per year, and up to 100 cm (40 in) in the eastern part—except in the area around Oran (Ouahran), where mountains form a barrier against rain-carrying winds. When heavy rains fall (often more than 3.8 cm/1.5 in within 24 hours), they flood large areas and then evaporate so quickly that they are of little help in cultivation.

Farther inland, the climate changes; winters average 4° to 6°C (39° to 43°F), with considerable frost and occasional snow on the massifs; summers average 26° to 28°C (79° to 82°F). In this region, prevailing winds are westerly and northerly in winter and easterly and northeasterly in summer, resulting in a general increase in precipitation from September to December and a decrease from January to August; there is little or no rainfall in the summer months.

In the Sahara Desert, temperatures range from -10° to 34°C (14° to 93°F), with extreme highs of 49°C (120°F). There are daily variations of more than 44°C (80° F). Winds are frequent and violent. Rainfall is irregular and unevenly distributed.

⁴FLORA AND FAUNA

Characteristic trees of northern Algeria are the olive and the cork oak. The mountain regions contain large forests of evergreens (Aleppo pine, juniper, and evergreen oak) and some deciduous trees; the forests are inhabited by boars and jackals, about all that remain of the many wild animals once common. Fig, eucalyptus, agave, and various palm trees grow in the warmer areas. Esparto grass, alfa, and drinn are common in the semiarid regions. On the coastal plain, the grape vine is indigenous.

Vegetation in the Sahara is sparse and widely scattered. Animal life is varied but scarce. Camels are used extensively. Other mammals are jackals, jerboas, and rabbits. The desert also abounds with poisonous and nonpoisonous snakes, scorpions, and numerous insects.

⁵ENVIRONMENT

Algeria's principal environmental problem is encroachment of the desert onto the fertile northern section of the country. Soil erosion from overgrazing adds to the effect. To impede desertification, the government in 1975 began a project to erect a "green wall" of trees and vegetation 1,500 km (930 mi) long and 20 km (12 mi) wide along the northern fringes of the Sahara. The annual cost of this 20-year afforestation project was about \$100 million. In 2000, about 0.9% of the land was forested. As of 2003, about 5% of the total land area was protected. The country has two Ramsar sites: Karavasta Lagoon and Butrint.

Other significant environmental problems include water shortages and pollution. The small amount of water available in Algeria is threatened by regular droughts. The problem is further complicated by lack of sewage control and pollutants from the oil industry, as well as other industrial effluents. The Mediterranean Sea has also been contaminated by the oil industry, fertilizer runoff, and soil erosion.

As of 2002, there were at least 92 species of mammals, 183 species of birds, and over 3,000 species of higher plants. According to a 2006 report issued by the International Union for Conservation of Nature and Natural Resources (IUCN), the number of threatened species included 12 types of mammals, 11 species of birds, 2 types of reptiles, 1 species of amphibian, 10 species of fish, and 2 species of plants. Endangered species include the Barbary hyena, Barbary leopard, Barbary macaque, the Algerian nuthatch, the North African fire salamander, the African lion, the common otter, and the Mediterranean monk seal. The red gazelle and the Sahara oryx were listed as extinct as of 1994.

⁶POPULATION

The population of Algeria in 2005 was estimated by the United Nations (UN) at 32,814,000, which placed it at number 35 in population among the 193 nations of the world. In 2005, approximately 5% of the population was over 65 years of age, with another 31% of the population under 15 years of age. There were 102 males for every 100 females in the country. According to the UN, the annual population rate of change for 2005–2010 was expected to be 1.5%. which the government feels is too high. The government has placed emphasis on reproductive health, with a resulting decline in fertility rates from 4.7 births per woman in 1990 to 3.6 in 2005, due in part to increased use of contraceptives. The projected pop-

ulation for the year 2025 was 40,604,000. The population density was 14 per sq km (36 per sq mi).

The UN estimated that 49% of the population lived in urban areas in 2005, and that urban areas were growing at an annual rate of 2.45%. The capital city, Algiers (Alger), had a population of 3,060,000 in that year. Other large cities and their estimated populations include Batna, 948,000; Oran, 794,200; and Constantine (Qacentina), 688,100.

The population is concentrated in the cultivated areas of the northern Tell region near the Mediterranean coast. More than 90% of the populace lives in approximately one-eighth of the country. The plateau and desert regions are sparsely populated.

⁷MIGRATION

In 1962, some 180,000 Algerian refugees were repatriated from Tunisia and Morocco; after independence was declared in July 1962, about 650,000 French Algerians and more than 200,000 harkis (Algerian Muslims who fought on the French side during the war of independence and chose to retain French citizenship) emigrated to France. The exodus reduced the French population from about 10% of the total in 1961 to less than 1% in 1981. There were around 24,000 displaced persons from Mali and Niger located in the southern Algerian region of Tamanrasset, Adrar, and Illizi. In 1995, the United Nations High Commissioner for Refugees (UN-HCR) started the repatriation of the Tuareg refugees back to Mali and Niger. Repatriation was complete as of June 1998, benefiting some 6,302 Malians and 3,259 Nigerians. At the closing of the refugee camps, some 200 residual refugees remained. As of May 1997, there were an estimated 4,000 Palestinians that were well integrated in Algerian society. As a result of the war between the Polisario guerrillas and Morocco over the Western Sahara, about 150,000 Sahrawi refugees fled to Algeria. In November 2005, the UN Office for the Coordination of Human Affairs reported that 165,000 refugees from Western Sahara have remained in the region of Tindouf in southwestern Algeria since 1999. In 2003, there were approximately one million internally displaced persons (IDP) within the country. As of 2004, there were 169,500 refugees remaining in Algeria. In 2004, the main countries in which over 9,700 Algerians sought asylum were France, Spain, the United Kingdom, Switzerland, Belgium and Germany.

The estimated net migration rate for Algeria for 2005 was -0.37 migrants per 1,000 population. The government views the migration levels as satisfactory.

⁸ETHNIC GROUPS

The population consists almost entirely of Arabs. They are primarily of Berber origin, particularly in the Kabilia and Aurès areas and in the Sahara oases, or admixtures of Berbers with invaders from earlier periods. The Berbers, who resemble the Mediterranean subrace of Southern Europe, are descendants of the original inhabitants of Algeria and are divided into many subgroups. They account for 99% of the population. The Kabyles (Kaba'il), mostly farmers, live in the compact mountainous section in the northern part of the country between Algiers and Constantine. The Chaouia (Shawiyyah) live in the Aurès Mountains of the northeast. The Mzab, or Mozabites, include sedentary date growers in



LOCATION: 18°57′ to 37°5′ n; 8°44′ w to 12° E. BOUNDARY LENGTHS: Mediterranean coastline, 1,104 kilometers (686 miles); Tunisia, 958 kilometers (595 miles); Libya, 982 kilometers (610 miles); Niger, 956 kilometers (594 miles); Mali, 1,376 kilometers (855 miles); Mauritania, 463 kilometers (288 miles); Morocco, 1,637 kilometers (1,017 miles). TERRITORIAL SEA LIMIT: 12 miles.

the Ued Mzab oases. Desert groups include the Tuareg, Tuat, and Wargla (Ouargla).

Europeans are of French, Corsican, Spanish, Italian, and Maltese ancestry. Algeria's European population was estimated at less than 1% of the population in 2005. About half the Jews in Algeria were descended from converted Berbers, and the remainder were mainly descendants of Spanish Jews. Within a month after Algeria became independent, about 70,000 Jews emigrated to France and

10,000 to Israel. Almost all the rest left Algeria during the next seven years; fewer than 100 Jews remained as of 1998, and virtually all synagogues had been converted to mosques.

⁹LANGUAGES

The official and majority language is Arabic, with many variations and dialects, but many Algerians also speak French; "Arabization" has been encouraged by the government. About one-fifth of the

population speaks a wide variety of Berber dialects, particularly in Kabilia, in the Aurès, and in smaller, relatively protected areas in the mountains and the Sahara. Berber is a distinct branch of the Hamitic language group; dialects vary from district to district. In antiquity, the Numidians wrote Berber in script form.

¹⁰RELIGIONS

About 99% of the population adheres to the practice of Islam, which is named in the constitution as the state religion. Except for a small minority of Kharijites (Ibadhis) in the Mzab region, most Muslims are adherents of the Maliki rite of the Sunni sect, with a few Hanafi adherents. The law prohibits assembling for purposes of practicing any faith other than Islam. However, there are Roman Catholic churches that conduct services without government interference. Non-Muslims usually congregate in private homes for worship services. Proselytizing of non-Muslim faiths is and the importation of non-Muslim religious materials are legally prohibited. In practice, however, the government does not actively interfere in religious conversions. Foreigners who practice non-Muslim faiths are generally shown a greater degree of social tolerance than non-Muslim citizens.

The number of non-Muslim residents has been estimated as being less than 5,000. Many non-Muslims have fled the country because of the civil war and acts of terrorism by Islamic extremists. The number of Christians and Jews is thus significantly lower than in the early 1990s. The largest non-Muslim groups are Methodists and Evangelists, followed by Roman Catholics and Seventh-Day Adventists.

¹¹TRANSPORTATION

In 2004, Algeria's nationally owned railroad had about 3,973 km (2,471 mi) of track, which consisted of 2,888 km (1,796 mi) of standard gauge right of way (283 km electrified), and 1,085 km (675 mi) of narrow gauge track. The system consists principally of a main east–west line linked with the railways of Tunisia and Morocco and of lines serving the mining regions of Béchar (formerly Colomb Béchar); the esparto grass country on the High Plateaus; the date-producing areas of Biskra, Touggourt, and Tebessa; and the main port cities.

Roads are most adequate in the Tell zone, but in the mountainous and rural areas, they are relatively poor. In 2002 there were 104,000 km (64,625 mi) of roads, of which about 71,656 km (44,527 mi) were paved, including 640 km (398 mi) of expressways. In 2003, there were 372,300 passenger cars and 528,000 commercial vehicles. The French colonial administration built a good road system, partly for military purposes, which after independence was allowed to deteriorate to some extent; however, new roads have been built linking the Sahara oil fields with the coast. Algeria's portion of the trans-Saharan highway, formally known as the Road of African Unity, stretching about 420 km (260 mi) from Hassi Marroket to the Niger border south of Tamanrasset, was completed in 1985.

Algiers is the principal seaport. Other significant ports are Arzew, Bejaïa (Bougie), Skikda (a large gas-exporting center also known as Philippeville), Oran, Annaba, Ghazaouet, and Mostaganem. Algeria's merchant fleet numbered 56 ships of 1,000 GRT or over, totaling 837,676 GRT as of 2005

An extensive air service used an estimated 137 airports and airstrips in 2004. As of 2005, a total of 52 had paved runways, and there was one heliport. The main international airport, H. Boumediene Airport, is about 20 km (12 mi) from Algiers. Constantine, Annaba, Tilimsen (Tlemcen), and Oran have smaller modern airports that can accommodate jet aircraft. Air Algérie, the national airline, provides international service. In 2003, a total of about 3.293 million passengers were carried on domestic and international flights.

¹²HISTORY

Before the period of recorded history, the North African coastal area now known as Algeria was inhabited by Berber tribal groups, from whom many present-day Algerians are descended. Phoenician sailors established coastal settlements, and after the 8th century BC, the territory was controlled by Carthage. Roman dominance dates from the fall of Carthage in 146 BC. Completely annexed in AD 40, the region, known as Numidia, became a center of Roman culture. Christianity flourished, as did agriculture and commerce; Numidian wheat and olives were shipped to Rome. By the mid-3rd century there were some 20 Numidian bishops. Despite the prosperity of the Roman cities and the cereal-growing countryside, there were frequent Berber revolts. The Roman influence gradually declined, especially after the Vandal invasion of 430–31. The Byzantine conquered eastern Numidia in the 6th century.

After the Arab conquest began in 637, the area was known as Al-Maghrib al-Awsat, or the Middle West and continued for a century. The Berbers accepted Islam but preserved their own traditional political and social institutions, in effect absorbing the invaders. Arabs from the east attacked in the 11th century. These newcomers, unlike their predecessors, were nomadic herders rather than farmers; they destroyed many of the towns and farms and reinforced a more pastoral type of economy. Almoravids from Morocco also took possession of part of the region in the 11th century, and they were succeeded by Almohads a century later. Although these and other dynasties and individuals united the territory and consolidated it with Morocco and Spain, local rulers retained considerable autonomy. Meanwhile, seafaring and piracy became important.

Spain conquered part of the coast in the early 16th century, and Algerians asked the aid of 'Aruj, known as Barbarossa, a Turkish pirate. He expelled the Spaniards from some of their coastal footholds, made himself sultan, and conquered additional territory. The area of Barbarossa's control was extended by his brother, Khayr ad-Din, also called Barbarossa, who placed his territory under the suzerainty of the Ottoman sultan in Constantinople. Until 1587, Algiers was governed by beylerbeys; from 1587 to 1659, by pashas, who were appointed for three-year terms; and after 1659, by aghas and finally by deys (28 deys in all, 14 of whom were assassinated). Other parts of what is now called Algeria were ruled either by Turkish officials or by local chieftains. Spain held a small area around Oran until 1708 and controlled it again from 1732 to 1791.

Algiers became increasingly independent of Constantinople and, joining with other states of the Barbary Coast, thrived on piracy. At this time, it had diplomatic and trade relations with

many European countries, including France. But with the defeat (though not suppression) of the Barbary pirates by US and European fleets during 1815–16, and with the growing European interest in acquiring overseas colonies, Algiers was seen as a possible addition to either the British or the French empire. In 1830, the French took over the principal ports; they gradually subjugated the Berbers, annexed the northern regions, and set up a system of fortified posts. Thereafter, sporadic revolts broke out, notably the guerrilla war from 1830 to 1847, led by the legendary hero, Abd al-Qadir, and the Kabyle rebellion in 1871. Other sections, however, remained independent of France until the first decade of the 20th century.

Al-Jazair, as it was called in Arabic, became, in French, Algérie, a name that France applied to the territory for the first time in 1839. In 1848, northern Algeria was proclaimed an integral part of France and was organized into three provinces. Following the Franco-Prussian War of 1870–71, large numbers of Alsatians and other French colonizers settled the most fertile confiscated lands, as did other Europeans at the invitation of France. Muslims had no political rights except for limited participation in local financial delegations.

Following World War I, France took the first steps toward making all Algeria an integral part of France. In 1919, voting rights were given to a few Muslims, based on education and military service qualifications. French citizenship had previously been open to Muslims who renounced their Koranic status.

During World War II, in exchange for loyalty to France, many Muslims hoped for political concessions, and moderates believed that France might be persuaded to grant Algeria a separate status while retaining close diplomatic, economic, and defense ties. In 1957, all Muslims became French subjects, but about nine million Muslims and 500,000 Europeans voted on separate electoral rolls for a joint assembly. Unsuccessful in obtaining further reforms and faring poorly in several apparently rigged elections, the moderate Muslim nationalist group led by Ferhat Abbas was greatly weakened.

The war in Algeria toppled several French governments before causing the demise of the Fourth Republic in May 1958. Gen. Charles de Gaulle was then brought to power by French rightists and military groups in Algeria. To their surprise, however, he pursued a policy of preparing for Algerian independence. He offered self-determination to Algeria in September 1958. Referendums in France and Algeria on 8 April and 1 July 1962 approved a settlement, and independence was formally proclaimed on 3 July, despite a program of counterterrorism by the French Secret Army Organization in Algeria. Meanwhile, younger nationalists had formed what would become known as the National Liberation Front (Front de Libération Nationale-FLN), and a guerrilla war was launched on 1 November 1954. The FLN's National Liberation Army (Armée de Libération Nationale-ALN) perpetrated acts of terrorism and sabotage throughout Algeria and gained increasing mass support. Eventually, France was forced to maintain at least 450,000 troops in Algeria. During the hostilities, the French army completely cleared many rural areas of their civilian populations and evacuated some two million Muslims to armycontrolled regroupment centers or new large villages. Although the army gradually eliminated the power of the FLN to carry out

large-scale attacks, the latter continued its terrorist acts against the French army, French settlers, and pro-French Muslims. Terrorist activities, mainly as a result of factional disputes, also were carried on by Algerian Muslims in France. During more than seven years of civil war, well over one million Muslim guerrillas and civilians and 10,000 French soldiers lost their lives.

With independence achieved, a seven-man Political Bureau, set up as the policy-making body of the FLN, took over effective control of the country on 5 August 1962. Ahmed Ben Bella became the first premier, and Ferhat Abbas was chosen speaker of the Assembly. The Assembly adopted a constitution, which was endorsed by referendum in September 1963.

Elected president in October, Ben Bella began to nationalize foreign-owned land and industry. Opposition to his authoritarian regime led to an outbreak of armed revolts in the Kabilia and Biskra areas in July 1964 and to open attacks on the regime by leading political figures. On 19 June 1965, the Ben Bella government was overthrown in a bloodless coup directed by Col. Houari Boumedienne, first deputy premier and defense minister. The 1963 constitution was suspended, and a revolutionary council headed by Boumedienne took power. The new government shifted to a gradualist approach to national development, with deliberate economic planning and an emphasis on financial stability. During the 1970s, the council nationalized the oil industry and initiated agrarian reforms. Boumedienne ruled by decree until June 1976, when a national referendum approved a Socialist constitution providing for a one-party state with a strong presidential system and an elected National Assembly. Boumedienne was elected president in December 1976 but died two years later.

The FLN Central Committee, with strong army backing, chose Col. Chadli Bendjedid as the party's leader, and his presidential candidacy was ratified by the electorate on 7 February 1979. He was reelected without opposition in January 1984 for a second five-year term. After a period of maintaining continuity with the previous regime, the Bendjedid government moved toward more moderate policies, expanding powers for the provinces and state enterprises and attempting to revitalize the FLN and government agencies. In foreign affairs, Algeria reduced its earlier support for liberation groups around the globe and for hard-line nonaligned positions. It patched up its dispute with Morocco over the Western Sahara and sharply reduced its aid to the Polisario. Algeria played a key role in helping the United States resolve the hostage crisis in 1981 and worked hard for the Arab Maghreb Union, a planned EC for North Africa. Serious internal trouble developed in 1988 when young Algerians rioted over high prices, unemployment, and the dictatorship of an aging, inept, and corrupt revolutionary regime. Shocked by the 500 deaths in the streets, Bendjedid moved to liberalize his government. Political parties were allowed to form outside the FLN and the prime minister and cabinet were made responsible to the National Assembly. He won a third term in 1989, supported by 81% of the electorate.

Burdened by heavy debts and low oil prices, Bendjedid was obliged to pursue austere economic policies and to abandon socialism for the free market—actions which further inflamed his opposition, now led by the Islamic Salvation Front (FIS). In 1989, the party won 55% of urban election seats while the FLN maintained power in the countryside. Elections to the National Assem-

bly, postponed six months, were held in December 1991 under relatively free conditions. FIS candidates won 188 out of 231 contested seats, needing only 28 more places in a second vote to control the 430-member Assembly. The FLN won only 16 seats.

The army intervened, arresting FIS leaders and postponing indefinitely the second stage vote. Bendjedid resigned under pressure from the army and Mohammed Boudiaf, a hero of the revolution, returned from exile to lead the High State Council which the army established. A harsh crackdown on Islamists began; the FIS was banned and its local councils were closed. As acts of terrorism continued by both sides in 1992 and 1993, the regime declared a state of emergency, set up special security courts and arrested more than 5,000 persons. Boudiaf was assassinated in June 1992 to be replaced by Ali Kafi with Redha Malek as prime minister in August 1993. In January 1994, Defense Minister Liamine Zeroual was named president and the five-man presidential council was abolished.

Zeroual released two top FIS leaders in September 1994 and began a dialogue with the FIS. After six weeks of apparently half-hearted talks, Zeroual ended the dialogue and called for new presidential elections. Opposition parties—including the FLN, the FIS, and other Islamist groups—met in late 1994 and early 1995 under the auspices of the Sant' Egidio Roman Catholic community in Italy to produce a national contract to end the violence through a transitional government that would include all parties. Zeroual rejected the meeting as foreign interference in Algeria's internal affairs and condemned the contract that it produced. He continued to attempt dialogue with the legalized opposition parties with no results.

While parties accounting for nearly 80% of the vote in the 1991 parliamentary elections were excluded from participating, Zeroual did have three opponents for the presidency in the November 1995 elections. The elections went ahead as scheduled. Despite widespread calls for boycotts and threats of violence, the government claimed 75% of registered voters participated in the election, which gave Zeroual the office of presidency with 61% of the votes. Opposition groups disputed the turnout figures.

Zeroual's first objective after election was the passing of a new constitution greatly expanding presidential powers. The referendum approving the new constitution was passed with nearly 80% of the registered voters participating and 86% approving the new constitution. While there were widespread electoral irregularities, the vote was generally viewed as reflecting Algeria's weariness with civil war (which, as of 2003, had claimed approximately 100,000–120,000 lives since 1992) and a willingness to give the government the power to end it. At the very least, the elections showed that few of Algeria's registered voters respected the boycott calls made by opposition parties, even when those calls were backed up with threats of violence.

However, the elections did not stop the cycles of violence. When the government thought it had effectively stopped the terror campaign, the Ramadan of 1997 (the traditional high point of terrorist activity) was the bloodiest ever, with daily reports of bombings and massacres.

Despite the violence and instability, Zeroual continued to hold elections as he reshaped Algeria's government. In June 1997, parliamentary elections were held. Thirty-nine political parties registered for the elections with over 7,000 candidates contesting for

the 280 seats in the National People's Assembly. Violence continued throughout the campaigning. The result of the election was a victory for pro-government parties. However, though the FIS and other religious parties were barred from participating, two other more moderate Islamist parties won more than 100 seats and received over 20% of the votes cast. Regional and municipal council elections were held in October 1997, with the RND (Rassemblement national pour la démocratie or National Democratic Rally) winning more than half of the seats.

In September 1998 President Zeroual gave a surprise address announcing that he would step down from power in February 1999, two years before his term was to expire. The decision was most likely due to infighting in the regime, which had become increasingly public. Forty-seven candidates presented themselves for election, but only seven made it to the final list, with Abdelaziz Bouteflika quickly emerging as the leading candidate. Tarnishing the results of the election, four of the candidates officially withdrew from the contest two days before the 15 April election day claiming massive fraud in favor of Bouteflika in the forming of election lists. They were joined the following day by the other two candidates. The fraud claims were rejected by the minister of the interior and the election went ahead with Bouteflika as the single candidate.

Following his election victory, Bouteflika instituted dialogue with opposition groups and at the end of 1999 moved against corruption. Within weeks of his election, Bouteflika announced a "Civil Concord Plan" based upon a 1997 truce between the military and the FIS's Islamic Salvation Army (AIS). In September 1999, a referendum was held on the plan, which was approved by more than 98% of the voters; voter turnout was over 85% nationwide, but was below 50% in eastern regions of the country, which are dominated by the opposition. The plan included an amnesty for those Islamists who renounced violence; up to 5,500 rebels participated in the amnesty, and the AIS formally disbanded in 2000. Those guilty of murder, rape, or the placing of bombs were to be prosecuted; however, the death penalty would not be used, and no prison sentence would be longer than 20 years. The plan was supported by the FIS; however, violence continued, and was still ongoing as of March 2003.

In April 2001, a Berber youth taken into custody by the police was killed, sparking months of demonstrations and rioting in the northeastern region of Kabylie. More than 90 people died in the unrest, which also spread beyond Kabylie. The Berber protesters' complaints went beyond the act of police brutality, addressing concerns of ethnic discrimination, corruption, housing shortages, unemployment, repression, and violence. In May, the mainly Berber party, the Rally for Culture and Democracy, withdrew from the government in protest against the government's handling of the unrest. In October, Bouteflika agreed to a constitutional amendment granting national recognition to the Berber language, Tamazight. However, the language would not be granted "official" status, like Arabic.

In the aftermath of the 11 September 2001 terrorist attacks on the United States, the United States called upon all states to implement counterterrorism measures. Algeria pledged its support for the Bush administration's campaign against terrorism, and sent the United States a list of 350 Islamic extremists known to be living abroad who may have had contacts with Osama bin Laden's al-

Qaeda network. Bouteflika made two official state visits to President Bush in 2001, the first such visits by an Algerian president in 15 years. In return for Algeria's aid, the Bush administration agreed to ease restrictions on arms sales to Algeria.

In parliamentary elections held on 30 May 2002, the FLN won 199 of 389 seats in the National Assembly; it was one of 23 parties participating. Four parties, including two Berber parties, boycotted the elections, which were marred by violence and low voter turnout (47%).

On 3 March 2003, French president Jacques Chirac visited Algiers, the first state visit by a French president since Algeria won independence in 1962. Chirac stated that the two countries could not forget the brutal war for independence that had created "countless victims, tore families apart, and shattered destinies and dreams." He laid flowers at a monument for Algerians who fought the French during the war, which was regarded as an act of reconciliation. Chirac also called on the government to use dialogue to end the Islamic insurgency ongoing since 1992.

On 21 May 2003 an earthquake, which measured 6.7 on the Richter scale, struck along Algeria's northern coast. The worst hit areas were east of Algiers. More than 2,200 people were killed, over 9,000 were injured, and over 1,000 people were missing, while 51,000 were made homeless in the Algeria's most devastating quake in more than 20 years. On 27 May an aftershock of a magnitude of 5.8 was centered just a few miles away from the epicenter of the May 21 earthquake. Buildings damaged earlier fell down and survivors accused the government of a slow response and of turning a blind eye to shoddy construction in a quake-prone area. President Bouteflika was pelted with debris as he attempted to tour damaged villages.

Under Bouteflika the security situation in Algeria improved noticeably. However, terrorism was not totally eliminated. Terrorist incidents still occurred, particularly in the provinces of Boumerdes, Tizi-Ouzou, and in the remote southern areas of the country. An estimated 50–60 Algerians were killed monthly in the early 2000s, down from a high of 1,200 or more in the mid-1990s. In a landslide victory Bouteflika was reelected to a second term in April 2004. Promising to devote himself to seeking "true national reconciliation," the government promised the Berber leaders more investment in the Kabylia region and greater recognition of the Tamazight language.

Algeria assumed a two-year seat on the UN Security Council in January 2004.

In January 2005, the arrest of rebel Armed Islamic Group (GIA) head Nourredine Boudiafi was announced. His deputy was killed. It was declared that the group was virtually dismantled. GIA was an Islamic extremist group that since 1992 aimed to overthrow the secular government and replace it with an Islamic state. In August 1992, GIA's founder, Mansouri Miliani, was arrested for his role in the attack on Algiers airport. He was executed in May 1993. GIA's violent terrorist campaigns were aimed at entire villages, journalists and foreign residents. Between 1992 and 1998, GIA violence was responsible for some 100,000 deaths, averaging 1,200 per month, leading to a civil war. Killings continued at a rate of 300 civilians per month well into 2002; more than 100 expatriates were killed since 1993. In March 2005 a government-commissioned report stated that security forces were accountable for

the disappearances of more than 6,000 people during the 1990s civil conflict.

Since 1976 Algeria has supported the exiled Sahrawi Polisario Front (Polisario) in the Western Sahara and rejects Moroccan administration of Western Sahara. Algeria experiences continuing border disputes with Libya and Morocco and incursions from armed bandits of the Sahel region who destabilize southern Algerian towns. Algeria and Morocco each accuse the other of harboring militants, smuggling arms, and have imposed visa requirements on each other that Morocco lifted in mid-2004; Algeria has not reciprocated the gesture.

¹³GOVERNMENT

Algerian voters approved a new constitution in 1996 that strengthened the role of the already-dominant executive. Under the constitution, a second legislative body called the Council of the Nations (Senate) would join the already existent National People's Assembly, or Al-Majlis Ech-Chaabi Al-Watani. The number of seats in the National People's Assembly was changed from 380 seats to 389 seats in the 2002 elections; members are elected by popular vote to serve five-year terms. In the Council of Nations (Senate) with 144 seats; one-third of the members of the Council are appointed by the president, two-thirds are elected by indirect vote (local and regional government); members serve six-year terms. The constitution requires half the Council to be renewed every three years. This body must approve, by a three-fourths vote, any legislation proceeding from the National Assembly. The president is elected for a five-year term, renewable once. A second round is held if no candidate obtains a simple majority in the first round.

Since the annulment of the 1991 election, the military has been the ultimate power in Algeria. In 1994 it appointed a retired general, Liamine Zeroual, to the presidency. In somewhat irregular elections, Zeroual was elected with 61% of the vote over three other candidates. In 1998, Zeroual announced he would step down as president before his term ended. Abdelaziz Bouteflika won the presidential election of April 1999. He was the lone candidate after all of his rivals pulled out on the eve of the poll, protesting massive fraud.

Elections for the National Assembly were held in June 1997, with pro-government parties winning 57% of the 380 seats. Moderate Islamic parties won over 100 seats, with the rest of the seats going to independent candidates and an ethnic Berber party. Several opposition parties, including the FIS, were barred from participating. Regional and municipal council elections were held in October 1997, with the government's RND winning more than half of the seats.

Elections for the National Assembly were next held on 30 May 2002. The FLN took 199 of the now 389 seats; the National Democratic Rally, Bouteflika's party, took 48 seats; Islah, the Movement for National Reform took 43 seats; the Movement for a Peaceful Society won 38 seats; the socialist Worker's Party won 21 seats; and smaller parties and independents took the remaining 40 seats. Again, the FIS was banned from participating. In local elections held 10 October 2002, the FLN won a majority of town councils and provincial assemblies.

On 8 April 2004 a presidential election took place. The election was democratically waged throughout for the first time since independence. Incumbent president, Bouteflika, competed against

five other candidates. Although the Opposition candidates complained of some discrepancies and unfair media coverage, the election was considered the most untainted in Algerian history. Bouteflika was reelected in the first round of the election with 84.99% of the vote. Just over 58% of Algerians eligible to vote participated in the election.

¹⁴POLITICAL PARTIES

One of the earliest active figures in the struggle for Algerian self-determination was Messali Hadj, who in 1925 formed the Star of North Africa (Étoile Nord Africaine) movement among Algerian workers and intellectuals in Paris and in 1937 founded the Algerian People's Party (Parti Populaire Algérien—PPA). Banned in 1939, the PPA operated illegally and militantly under the Vichy regime, with strong support from students and workers.

In 1944, Ferhat Abbas formed the Friends of the Manifesto and of Liberty (Amis du Manifeste et de la Liberté—AML), a moderate reform group that was later transformed into the Democratic Union of the Algerian Manifesto (Union Démocratique du Manifeste Algérien—UDMA). In 1946, some AML members joined the PPA and, under Messali Hadj's leadership, formed a legal front organization, the Movement for the Triumph of Democratic Liberties (Mouvement pour le Triomphe des Libertés Démocratiques—MTLD). On a program favoring "the return of the Algerian people to national sovereignty," the MTLD won 5 of the 15 elected seats in the National Assembly elections of 1 November 1946; in 1948, however, the MTLD lost all its seats and was reduced to semi-illegality. Two years later, it was suppressed by the police.

In 1951, an Algerian Front was formed by the MTLD, the UDMA, the Algerian Communist Party, and the Society of 'Ulema, a political-cultural organization. Policy differences in the following years resulted in the creation of three groups: supporters of Messali Hadj; centrists, who hoped to obtain constitutional advances by cooperating with the French administration; and a militant group who proposed violent action. By 1954 there was an open split. The centrist majority repudiated Messali Hadj's leadership. An activist group of nine members formerly associated with an MTLD splinter group calling for armed rebellion then established the Revolutionary Committee for Unity and Action (Comité Révolutionnaire d'Unité et d'Action—CRUA) with headquarters in Cairo, divided Algeria into six military zones and appointed commanders for each, and launched a war with France on 1 November 1954.

Shortly thereafter, the CRUA changed its name to the National Liberation Front (Front de Libération Nationale—FLN), and its forces became known as the National Liberation Army. The FLN was an amalgamation of various nationalist tendencies in Algeria. Its membership gradually incorporated most members of the former MTLD, most members of the UDMA, and members of the Society of 'Ulema, as well as former independents and young people with no previous political allegiance. Its goal was the complete independence of Algeria, and it appeared to have the support of the great majority of Muslims. After Messali Hadj broke with the FLN, he formed the National Algerian Movement (Mouvement National Algérien—MNA), supported mainly by Algerians in France. The MNA attacked both the FLN and the war through acts of terrorism in France, but became almost completely without influence following Messali's imprisonment.

In August 1956, an FLN congress established an embryo parliament, the 34-member National Committee of the Algerian Revolution, enlarged in 1957 by 20 more members to a total of about 50, and a 5-member executive body, the Executive and Coordinating Committee, enlarged in Cairo in 1957 by additional members. In September 1958, a provisional government was established with Ferhat Abbas as president and with headquarters in Cairo and Tunis. (Benyoussef Ben Khedda succeeded Abbas as premier in August 1961.) President de Gaulle in effect recognized the FLN as the only political organization that had the authority to speak for the Muslims during peace negotiations with the French government. During this period, French expatriates in Algeria organized the Secret Army Organization, which violently opposed Algerian independence.

After independence, differences of opinion arose among the members of the Political Bureau, the FLN's policy-making body, regarding the organization of the FLN. While Ben Bella envisaged the creation of an elite party, Mohammed Khider (assassinated in Spain in January 1967) sought to create a broader mass party. The FLN mobilized popular political participation by forming mass organizations for peasants, youth, guerrilla veterans, and women. It organized itself into departmental federations, sections, and cells, staffed largely by former guerrillas (mujahedin). In April 1964, the first congress of the FLN adopted the Charter of Algiers, a guideline for government policy that provided for a wide range of agricultural, industrial, and social reforms. The FLN's National Charter of April 1976 outlined a plan for creating a Socialist system commensurate with Islamic principles. A new National Charter adopted in January 1986 de-emphasized Socialism and placed greater stress on Islam. The chief organs of the FLN are the Central Committee, the highest policy-making body of both the FLN and the nation, the Political Bureau and the Secretariat. The Islamic Salvation Front is an umbrella organization of groups, which support a government guided by Islamic law. In September 1989 the government approved a multiparty system, and by 31 December 1990, over 30 legal political parties existed, including Islamic Salvation Front (FIS), National Liberation Front (FLN), and Socialist Forces Front (FFS).

With the annulment of elections, several parties, notably the FIS, were outlawed. The main parties that participated in the June 1997 elections included the official government party known as the National Democratic Rally (Rassemblement national pour la démocratie—RND); the Movement for a Peaceful Society (formerly Hamas); Ennahda (a moderate Islamic party); two ethnic-Berber parties, the Socialist Forces Front and the Rally for Culture and Democracy; and the FLN.

Twenty-three parties participated in the May 2002 parliamentary elections. Two Berber parties boycotted the elections, including the Rally for Culture and Democracy and the Socialist Forces Front. The FLN took a majority of seats in the National Assembly. Also winning seats were Islah, the National Democratic Rally, the Movement for a Peaceful Society, the Workers' Party, the Algerian National Front, the Islamic Renaissance Movement, the Party of Algerian Renewal, and the Movement of National Understanding. Independents won 29 of 389 seats.

In June 2003, the leader of the outlawed Islamic Salvation Front (FIS) Abassi Madani and his deputy Ali Belhadj were freed after serving 12-year sentences.

¹⁵LOCAL GOVERNMENT

In 1969, a governorate of 48 provinces (*wilayats*) system replaced the departments that had been established by the French. Each wilaya has its own elected people's assembly, executive council, and appointed governor (*wali*), who is responsible to the Ministry of the Interior. The 48 wilayats have subdivisions called *da'iraats* (districts), which are further subdivided into 1,541 communes. The commune is the basic collective unit, governed by an assembly elected for four years. Winning a majority of local council and assembly seats in the 10 October 2002 elections was the FLN, taking control of 668 communes and 43 of the country's 48 cities. The National Democratic Rally lost its previously held majority, taking control of 171 communes. The Socialist Forces Front won 65 communes and independents took control of 77. Islamic parties declined in popularity overall.

¹⁶JUDICIAL SYSTEM

After independence in 1962, Algeria's judicial system was reorganized. The former French magistrates were replaced by Algerians and the judiciary was extended into regions of the country previously ignored.

The judicial system now includes civil and military courts. Within each wilayat is a court of first instance for civil and some criminal cases. At the head of the system is the Supreme Court. The Special Court of State Security was abolished in 1995.

The constitution guarantees independence of the judiciary. However, executive branch decrees have restricted some of the judiciary's authority. Judges are appointed by the executive branch without legislative approval, and the government can remove judges at will. A judge's term is 10 years.

Algeria's present legal codes, adopted in 1963, are based on the laws of Islam and of other Northern African and Socialist states, as well as on French laws. Efforts were made to harmonize the laws and legal procedures with those of the Maghreb nations. A first plan for judicial reorganization was approved in 1965; this was followed in 1966 with the beginning of large-scale structural reforms. A new civil code was promulgated in 1975 and a new penal code in 1982.

In civilian courts, Shariah (Islamic law) is applied in resolving social issues. Defendants in civilian courts are afforded a wide range of procedural protections including a public trial, right to counsel, right to confront witnesses, and right of appeal.

Military courts have jurisdiction in cases involving military personnel and have heard some cases in which civilians are charged with security-related and terrorism offenses.

The Constitutional Council reviews the constitutionality of treaties, laws, and regulations. The Constitutional Council is not part of the judiciary but it has the authority to nullify unconstitutional laws. The constitution prohibits torture and other cruel, inhuman, or degrading treatment. The constitution prohibits arbitrary arrest and detention. In criminal cases, the suspect must be charged or released within 48 hours of incommunicado detention. However, the 1992 Antiterrorist Law provides up to 12 days of prearraignment detention.

President Bouteflika announced a major reorganization of the judiciary in August 2000. He changed approximately 80% of the heads of the 187 lower courts and all but three of the presidents of

the 37 higher-level courts. By the end of 2001, women sat at the head of 26 courts.

¹⁷ARMED FORCES

Six months of military service is compulsory for males. Algeria's armed forces in 2005 totaled 137,500 active personnel. The Army had 120,000 officers and men, plus reserves of up to 150,000. Weaponry included 920 main battle tanks, 139 reconnaissance vehicles, 1,084 armored infantry fighting vehicles, 910 armored personnel carriers, and 1,019 artillery pieces. The Navy had an estimated 7,500 active personnel. Major naval units included 2 tactical submarines, 3 frigates, 6 corvettes, 24 patrol/coastal vessels, 3 amphibious landing craft and 3 logistics/support ships. The Air Force had an estimated 10,000 active members. Equipment included 178 combat capable aircraft, including 88 fighter aircraft and 72 fighter ground attack aircraft, and 33 attack helicopters. Algerian paramilitary forces totaled an estimated 181,200 personnel, including 20,000 gendarmerie, 16,000 national security forces and 1,200 Republican Guards. Algeria's defense budget was \$2.87 billion in 2005.

¹⁸INTERNATIONAL COOPERATION

Algeria was admitted to the United Nations on 8 October 1962 and is a member of ECA and all the nonregional specialized agencies, such as the ICAO, IFC, FAO, IAEA, ILO, IMF, UNESCO, UNHCR, UNIDO, WHO, and the World Bank. Algeria is an observer in the WTO and was a temporary member of the UN Security Council until December 2005. Algeria also participates in the African Development Bank, G-77, G-15, G-24, League of Arab States, African Union, the Organization of the Islamic Conference (OIC), the Arab Maghreb Union, the New Partnership for Africa's Development (NEPAD), OAPEC, and OPEC. The country is a partner in the OSCE. Algeria is a member of the Nonaligned Movement and the Organization for the Prohibition of Chemical Weapons. In cooperation on environmental issues, Algeria participates in the Basel Convention, Convention on Biological Diversity, Ramsar, CITES, the Kyoto Protocol, MARPOL, the Montréal Protocol, and the UN conventions of the Law of the Sea, Climate Change, and Desertification.

¹⁹ECONOMY

Saharan oil and natural gas have been important export items since 1959, and they now dominate Algeria's economy, accounting for over 96% of total export value, 60% of government revenue, and 30% of GDP. Algeria is the largest supplier of natural gas to the EU. During the late 1970s, as oil prices rose, real economic growth topped 20% annually, with the manufacturing sector averaging about 15%; during 1980-81, however, the rate dropped to 7-8% because of the weakening oil market, and a decline of 5% was registered in 1982, followed by an average annual growth rate of 4.5% during 1983-86. Because of the weak oil market, growth continued to fall, to 3.4% in 1989, 1.1% in 1990, and negative growth in 1994 of -1.1%. Debt restructuring accomplished in 1994 and 1995 allowed increased imports and restored economic growth to an estimated 3% per year. The real growth rate in 1998 was 3.2%, and was estimated at 6.1% in 2004. It was expected to reach 6.9% in 2005. These healthy growth rates in the early 21st century were driven by real export growth, based on expanding

crude oil production, although government consumption played a role. As of 2005 Algeria had a large trade surplus, high foreign exchange reserves, and had reduced its foreign debt.

Although 14% of Algerians make their living directly from the soil, agriculture produces only about 10–11% of Algeria's GDP in an average year, and 9% in drought years, and meets only a small portion of the country's needs. The government targeted agricultural development as a priority in the late 1990s, but drought in 1997 dimmed agricultural prospects. However, good rains in 2002 produced a stronger performance for cereals in terms of real growth.

Before independence, the Algerian economy was almost completely dependent on the Europeans, who employed more than 90% of those working in industry and commerce, accounted for about 90% of gross business earnings, and provided some 90% of the country's private investment. The exodus of most Europeans in 1962 temporarily disrupted Algeria's economic life. The FLN governments established a Socialist economy by nationalizing the mining industry and creating state farms and state-owned industries on abandoned farms and on expropriated French landholdings. The nationalization with compensation of all foreign-owned companies was completed in 1974, although certain companies operating in partnership with Algerian state enterprises were allowed to continue. In the 1980s, decentralization was emphasized, with over 90 state corporations split into 300 specialized units. It was announced in 1987 that these enterprises would adopt their own annual plans, decide on the prices of their products, and invest their profits freely. In 1990 the money and credit law opened the way for substantial international participation in Algeria's economy. The 1993 investment code opened up Algeria to foreign investment, and investment promotion agencies were created in 1995 in order to stimulate the economy. Since then, Algeria has taken steps to liberalize foreign trade, the price structure, and foreign exchange system, and to reevaluate the public sector while encouraging the private sector and competition.

The dramatic decline in oil prices in 1985–86 affected Algeria at a time when it also faced a heavy foreign debt burden. The Algerian government thus attempted to diversify the economy and privatize business. In the late 1990s and into the 2000s, challenges to the Algerian economy included civil strife, inefficient agricultural methods, and an unemployment rate of 25.4% in 2004 (and possibly as high as 50% for those under the age of 30) that extended into the ranks of professionals, engineers, and highly trained workers. Although the government remains committed to greater economic deregulation and will continue to solicit foreign investment in such sectors as telecommunications, water, and power, the hydrocarbons sector remained the engine of GDP growth in 2005–06. With average crude oil prices rising during that period, Algeria was able to increase its export earnings and trade surplus.

²⁰INCOME

The US Central Intelligence Agency (CIA) reports that in 2005 Algeria's gross domestic product (GDP) was estimated at \$237.0 billion. The CIA defines GDP as the value of all final goods and services produced within a nation in a given year and computed on the basis of purchasing power parity (PPP) rather than value as measured on the basis of the rate of exchange based on current dollars. The per capita GDP was estimated at \$7,300. The annual

growth rate of GDP was estimated at 7.1%. The average inflation rate in 2005 was 4.7%. It was estimated that agriculture accounted for 10% of GDP, industry 59.5%, and services 30.5%.

According to the World Bank, in 2003 remittances from citizens working abroad totaled \$1.090 billion or about \$34 per capita and accounted for approximately 1.6% of GDP. Foreign aid receipts amounted to \$232 million or about \$7 per capita and accounted for approximately 0.4% of the gross national income (GNI).

The World Bank reports that in 2003 household consumption in Algeria totaled \$27.37 billion or about \$861 per capita based on a GDP of \$68.0 billion, measured in current dollars rather than PPP. Household consumption includes expenditures of individuals, households, and nongovernmental organizations on goods and services, excluding purchases of dwellings. It was estimated that for the period 1990 to 2003 household consumption grew at an average annual rate of 0.7%. It was estimated that in 1999 about 23% of the population had incomes below the poverty line.

²¹LABOR

In 2005, the estimated workforce stood at 10.15 million. The government employed around 32% of the labor force in 2003, with agriculture accounting for 14%, industry 13.4%, construction and public works 10%, trade 14.6%, and other occupations 16%. An estimated 22.5% of the workforce was unemployed in 2005.

Algerian law permits collective bargaining for all unions. While there is no legal restrictions on a worker's right to join a union, government approval is required by those workers seeking to form a union. Approximately two-thirds of Algerian workers were unionized as of 2005. Minimum wages are set by the government with the advice of the General Union of Algerian Workers (Union Générale des Travailleurs Algériens-UGTA). The standard workweek is 37.5 hours, and those employees who worked past the standard workweek were subject to recieving "time-and-a-half" or "double-time," on whether they worked during a holiday, a weekend, or on a normal work day. As of 2005, the minimum wage was around \$138 per month. This amount does not provide a family with a decent standard of living. Health and safety regulations are also specified by law, but enforcement is irregular. The minimum age for employment is 16 years. However, child labor remains a problem in agriculture and in the informal economy. UNICEF last reported in 2003, that around 3% of Algerian children worked in some capacity.

²²AGRICULTURE

Although almost 24% of the population is engaged in agriculture (including subsistence farming), only 3.5% of Algeria's land is cultivated. The soil is poor and subject to erosion, and the water supply is generally irregular and insufficient; about one-quarter of northern Algeria is completely unproductive. Agriculture contributed 13% to GDP in 2004.

Before independence, European-owned agriculture accounted for about two-thirds of vegetable production and employed about 800,000 farm laborers, 700,000 of them Muslims. Most Muslimowned farms were small—10 hectares (25 acres) or less—and were located mainly in marginal areas on the interior plains and on mountain slopes. The Muslim sector, comprising the bulk of the agricultural population, accounted for only one-third of vegetable production but nearly all the livestock raising.

Within six months after independence was declared, at least half the European-owned land had been vacated. Algerian peasants soon began to work on these abandoned farms under a self-management system. During the 1960s, the government established more than 2,300 state farms on expropriated French landholdings; by the end of the decade, these farms accounted for two-thirds of total agricultural production and employed about 500,000 workers. In July 1971, President Boumedienne announced an agrarian program providing for the breakup of large Algerian-owned farms and their reorganization into cooperatives. The first stage of the plan, the registration of land ownership, began in March 1972. In the second stage, many absentee landlords were forced to hand over part of their land to the state. By July 1973, of a total of 5 million hectares (12.4 million acres) of public land, 1 million hectares (2.5 million acres) of cultivable land had been redistributed to 54,000 families of landless peasants (fellahin), and 1,348 cooperatives had been created. By 1980, the number of cooperatives had increased to about 6,000; in the early 1980s, however, the government split large cooperatives into smaller units to improve efficiency. In 1982-83, about 450,000 hectares (1.1 million acres) of land previously nationalized were returned to private ownership, mostly in plots of 10 hectares (25 acres) or less. In 1987, a further breakup of large state-owned farms into private cooperatives was implemented. Long-term leases of land to cooperatives were begun. Farmers were given autonomy in production and investment decisions, including the right to keep profits. The National Union of Algerian Peasants, established in March 1973, played a leading role in the land reform program and has about 1.2 million members. By 1995, most of the cooperatives had been dispersed because of internal disputes and land was divided into individual plots. The government does not officially endorse this development, which compels farmers to sell their output on the black market. The Ministry of Agriculture is considering land privatization as a way to stimulate private investment.

Government policy aims at increased use of fertilizers and improved seeds, conversion of vineyards to the production of cereals and other staple foods, and achievement of self-sufficiency in food production. The main agricultural products continue to be wheat, barley, pulses, fresh vegetables, dates, table and wine grapes, figs, olives, and citrus. Grain and pulse production varies significantly and depends upon the frequency and amount of rainfall during the growing season. Estimated agricultural output in 2004 included 2,600,000 tons of wheat; 1,314,000 tons of barley; 1,800,000 tons of potatoes; 815,000 tons of tomatoes; 360,000 tons of oranges; 275,000 tons of grapes; and 450,000 tons of dates. In 2002, nearly 7.6 million tons of cereals were imported. Modest agricultural productivity growth along with rapid population increase makes Algeria one of the world's largest agricultural import markets; imports of food and agricultural products amount to about \$3 billion per year. Food and agricultural products accounted for over 22% of all imports in 2004.

²³ANIMAL HUSBANDRY

Algeria has 31,800 hectares (78,600 acres) of permanent pastures and grazing land, 13% of the country's total area. About half of the livestock is owned by only 5% of the herdsmen. In 2004 there were an estimated 18,700,000 sheep, 3,200,000 goats, 1,560,000 head of cattle, 245,000 camels, 170,000 donkeys, 44,000 horses, and 43,000

mules. There were also 125 million chickens. Algeria is self-sufficient in poultry meat and eggs, but must import all inputs (chicks, hatching eggs, feed, veterinary products, equipment). Algeria has a severe shortage of milk, meat, and cheese and must therefore rely on imports. Algeria produces about one billion liters of milk annually, while consumption amounts to three billion liters.

²⁴FISHING

Fishing is fairly extensive along the coast, but the industry is relatively undeveloped. Sardines, bogue, mackerel, anchovies, and shellfish are caught. The 2003 catch was 142,000 tons, 54% sardines.

²⁵FORESTRY

Only 1.6% of the land area is forested. The mountain ranges contain dense forests of evergreens (evergreen oak, Aleppo pine, and cedar) and deciduous trees, whereas the warmer regions contain large numbers of fruit and palm trees. Algeria is an important producer of cork; other forestry products are firewood, charcoal, and wood for industrial use. Roundwood production was estimated at 7.5 million cu m (94.7 million cu ft) in 2003.

Two-thirds of the French-planted forests in eastern Algeria were burned by French forces during the 1954–62 war. Reforestation was begun on 12,100 hectares (30,000 acres) of unused land in the semiarid region in 1960. By 1964, 25 million trees had been planted: eucalyptus in clay soils, Aleppo pine in calcareous regions, and olive trees. Current reforestation projects include the planting of a "green wall" across Algeria from the Moroccan to the Tunisian frontier to halt the encroachment of the Sahara. During the first half of the 1980s, reforestation proceeded at a rate of 52,000 hectares (128,000 acres) per year, but from 1984 to 1994, deforestation averaged about 45,000 hectares (111,200 acres) per year, so that Algeria now has 10% less forested land than in 1979.

²⁶MINING

In 2000, the government proposed allowing foreign investors to develop mineral deposits held by the national mining companies. The national geologic and mineral research office has identified many mineral deposits. However, they were located in remote areas that lacked infrastructure or government funding for development. With Algeria's proximity to Europe, its major minerals customer, the country's base and precious metals are of interest to foreign investors. Guerrilla activity, though, remains a significant deterrent.

Algeria's phosphate deposits at Djebel Onk, in the northeast, are among the largest in the world, covering about 2,072 sq km (800 sq mi), with an output of 905,000 metric tons in 2003, down from 1.16 million tons in 1998. There are deposits of high-grade iron ore at Ouenza, near the Tunisian border. Production totaled 1.378 million metric tons in 2003; half is exported. Among other mineral production in 2003, zinc concentrate output was 2,796 metric tons, down from 10,452 metric tons in 2000; bentonite, 25,346 metric tons in 2003, up from 22,708 metric in 2000; lead concentrate, 1,105 metric tons in 2002, the last year for which there is any data, according to the US Geological Survey, and up from 818 metric tons in 2000; mercury, 175,00 kg in 2003, down from 215,625 kg, in 2000; crude barite, 45,649 metric tons in 2003, down from 51,925 metric tons in 2000; salt (brine and sea salt),

183,000 metric tons in 2003, up from 182,000 metric tons in 2000; hydraulic lime, estimated at 100,000 metric tons in 2003, up from an estimated 96,000 metric tons, in 2000. Marble, silver, kaolin, sulfur, fuller's earth, and strontium are also mined.

²⁷ENERGY AND POWER

Algeria is an important producer and exporter of oil and gas and supplies a significant portion of Europe's energy requirements. Natural gas and petroleum dominate the economy; in 2003, estimated exports of hydrocarbons were valued at more than 90% of total exports, and around 30% of gross domestic product (GDP). In the 1950s, natural gas was found in the east, near the Libyan border, and at Hassi R'Mel in the Sahara. Algeria's proven natural gas reserves are among the world's largest, totaling an estimated 4.5 5 trillion cu m (160.4 trillion cu ft) as of end 2004. Algeria produced 82 billion cu m (2.9 trillion cu ft) of natural gas in 2004. A 500-km (310-mi) main pipeline connecting Hassi R'Mel to Arzew (between Oran and Mostaganem) was opened in 1961, and branch lines to Oran and Algiers were completed four years later. Since then, six other pipelines have been constructed, including the first trans-Mediterranean gas pipeline (Transmed) to Europe via Sicily, built at a cost of \$3 billion. The Transmed consists of three segments, linking Algeria, 550 km (342 mi); Tunisia, 370 km (230 mi); and the Mediterranean to Sicily, 154 km (96 mi) underwater. In 2001, Algeria's total LNG export capacity amounted to over 6 billion cu m (212 billion cu ft) per year. The \$2.3-billion Gazoduc Maghreb-Europe pipeline to Spain and Portugal via Morocco began operating in November 1996. Total dry exports of natural gas amounted to 2,066.28 billion cu ft in 2002. Algeria's total natural gas export capacity as of 2001 was 57 billion cu m (2 trillion cu ft).

Oil was discovered at Edjeleh and Hassi Messaoud in 1956 and at Al-Gassi in 1959; by 1969, the Franco-Algeria Cooperative Association (ASCOOP), a petroleum development company, had discovered eight major fields. Proven reserves of crude oil amounted to 11.8 billion barrels as of end 2004; crude oil production averaged 1,933,000 barrels per day in 2004. There are four main pipelines linking the wellheads in the eastern Sahara with Algerian ports and a fifth with the Tunisian port of Sekhira; there are also several branch pipelines. In late 2002, Algeria's total refinery capacity was 450,000 barrels per day. There were four gas liquefaction plants in 2000, three at Arzew and one at Skikda, all operating well below capacity because of disrepair and lack of funds for spare parts. In 2000 Algeria was the world's second-largest exporter of liquefied natural gas (LNG); its exports, which went mainly to Western Europe, accounted for 19% of the world's total.

The Société Nationale pour la Recherche, la Production, le Transport, la Transformation et la Commercialisation des Hydrocarbons (Sonatrach), founded in 1964 as the state-owned petroleum company, handles the distribution and transport of oil. On 24 February 1971, President Boumedienne announced the Algerian takeover of controlling interest in all French oil company subsidiaries and the nationalization of all pipelines and natural gas deposits. Holdings of all other foreign petroleum interests in Algeria were nationalized by the end of 1971. Subsequent agreements have generally treated foreign companies as minority partners in Algerian state enterprises. Contracts for sales of natural gas to Western Europe and the United States increased spectacularly

in the 1970s but decreased in the 1980s as world energy prices fell, pushing Algeria into severe debt. By 1991, Sonatrach was reversing its monopolistic policy, and forming joint ventures for new exploration contracts. The company planned to invest \$20 billion through 2004 to develop Algeria's oil and gas fields, focusing on wet gas field development, enhanced oil recovery techniques, pipeline expansion, exploration, and dry gas field development. In April 2000 Sonatrach announced a \$500 million joint venture with Amerada Hess to develop the el-Gassi, el-Agreb, and Zotti oilfields, with the goal of increasing production to 45,000 barrels per day by the end of 2003.

In 2002, net electricity generation was 25.992 billion kWh, of which 95.6% came from fossil fuels, and the rest from hydropower. In the same year, consumption of electricity totaled 24.151 billion kWh. Total capacity in 2002 was 6.4 million kW.

In 1996, Algeria signed a nuclear cooperative agreement with China, which built the two nuclear reactors in Algeria. Algeria claims that these reactors are for research and the peaceful exploitation of nuclear power. Algeria has signed a cooperative agreement with the International Atomic Energy Agency and has opened its reactor facilities to agency inspectors.

²⁸INDUSTRY

The industries of Algeria, which traditionally have been concentrated around Algiers and Oran, have included carpet mills, cement factories, chemical plants, automobile assembly plants, food-processing installations, oil refineries, soap factories, and textile plants. Other major industries have produced bricks and tiles, rolled steel, farm machinery, electrical supplies, machine tools, phosphates, sulfuric acid, paper and cartons, matches, and tobacco products.

Before independence, industry made significant gains. New enterprises were developed in food processing and packaging, textiles, leather, chemicals, metalworking, building materials, and farm machinery. A new large steel plant was built at Annaba, a petroleum refinery at Algiers, a petrochemical complex at Arzew, and a phosphate production center at Djebel Onk, near the Tunisian border. Other industries were set up to produce automobiles, tractors, cement, rubber tires, and ammonia.

French firms were nationalized after independence, between 1962 and 1974. The government put great emphasis on the development of the hydrocarbons sector, including the building of refineries and natural gas liquefaction plants. Algeria contains an estimated 11.8 billion barrels of proven oil reserves, but analysts consider Algeria to be underexplored. As of 2005, Algeria had four oil refineries with a capacity of 450,000 barrels per day. Algeria's crude oil production in 2004 was 1.23 million barrels per day. Algeria is a member of the Organization of the Petroleum Exporting Countries (OPEC), and its crude oil production quota was set at 862,000 barrels per day as of November 2004. Algeria has been pressing to have its OPEC quota raised, as its production capacity is increasing rapidly.

The government has encouraged diversification away from Algeria's heavy reliance on hydrocarbons, although those efforts have not been entirely successful, especially given the increase in oil and natural gas export revenues since 1999. Algeria is considered to be underexplored, and significant oil and natural gas discoveries have been made in recent years, which have increased Al-

geria's proven oil reserves to 11.8 billion barrels, placing it 14th in the world in total oil reserves. Algeria's proven natural gas reserves were 160 trillion cu ft in 2005, the eighth-largest in the world. The state-owned hydrocarbons company, Sonatrach, invested nearly \$20 billion between 1996 and 2000 on new pipelines and extensions. The company's Trans-Maghreb pipeline opened in 1996, supplying Spain and Portugal with natural gas, and Sonatrach substantially increased the capacity of its Trans-Med gas pipeline to Italy. In 2001, Sonatrach undertook a feasibility study on another natural gas pipeline under the Mediterranean to Sicily, the Italian mainland, and southern France; the project could come onstream by 2008. The Medgaz natural gas pipeline, to be completed in 2008, will link Beni Saf, Algeria, to Almeria, Spain. As of 2005, there was also the possibility of a Trans-Saharan natural gas pipeline, running from Nigeria, across the Sahara, and on to Algeria and the Mediterranean coast. In 1998, Sonatrach issued bonds for the first time, showing the regime's loosening hold on the staterun enterprise. Algeria's oil and natural gas industries increasingly are becoming more open to foreign investors.

The textile and leather industry declined 14.7% in 2001, and 27 state-owned textile companies had gone out of business since 1996, resulting in a loss of 22,000 jobs. Textile manufacturer Group Texmaco, however, was successful as of 2002. It accounted for 30% of the market and had 18,000 employees, although it was operating at 20% capacity in 2002. The textile industry by 2005 was faced with competition from Asia, particularly China.

As of 2004, industry accounted for about 57.4% of the nation's GDP. The hydrocarbons sector (mostly petroleum and natural gas) alone accounted for 30% of GDP in 2005 and over 96% of export revenues. Algerian industry has been in the process of a structural transformation as it moves from a socialist, government-controlled economy to a free-market economy. Consequently, industrial production has fallen as inefficient plants are closed and large oversized industries are scaled back. As of 2002, of the 1,270 state-owned companies, 53% were considered sound after substantial restructuring, 30% were functioning but in poor financial shape, and the remaining 18% were bankrupt or nearly so (approximately 230 companies). The government has spent \$15 billion to restructure industry in the early 2000s. By 2004, the estimated industrial production growth rate stood at 6%.

²⁹SCIENCE AND TECHNOLOGY

Since independence, Algeria has made major technological advances, especially in the steel and petrochemical industries. However, Algeria still has a severe shortage of skilled workers and is heavily dependent on foreign technologies. Scientific training is principally conducted at the Hovari Boumedienne University of Sciences and Technology, founded at Algiers in 1974; the Oran University of Sciences and Technology, founded in 1975; the universities of Annaba (founded in 1975), Blida (founded in 1981), Boumerdes (founded in 1981), Constantine (founded in 1969), Oran Es-senia (founded in 1965), and Tlemcen (founded in 1974); and the Ferhat Abbas-Setif University of Setif (founded in 1978). In 1987–97, science and engineering students accounted for 58% of college and university enrollments. The government's National Bureau of Scientific Research operates 18 research centers in biology; anthropology; oceanography and fisheries; astronomy, astro-

physics, and geophysics; renewable energy; arid zones; technology transfer; and other fields.

In 2002, Algeria's high technology exports totaled \$21 million, 4% of the nation's manufactured exports.

³⁰DOMESTIC TRADE

European trading firms formerly played a major role in the economy; however, many Europeans, fearful of eventual Muslim control, sold their holdings or gave them up in 1961–62. After independence, about one-half of the country's shops closed down, and in 1963, state agencies began taking over nearly all wholesaling and marketing operations. Since 1996, the Algerian government has prioritized the privatization of state-owned enterprises.

The principal cities of the north are the largest trade centers. While most trade is done on a cash or credit basis, some bartering still goes on among the rural dwellers and in the Muslim quarters of cities. In the mountain regions there are local market days or special local fairs for the exchange of products during different seasons.

Normal business hours are 8 Am to noon and 2 or 2:30 to 5:30 or 6 PM, Saturday—Wednesday, and 8 Am to noon on Thursday. Banks are generally open from 9 AM to 3 PM, Monday to Thursday, but some banks close for lunch. Shopping is normally carried out from 8AM to 12 PM and 2 to 6 PM, Saturday to Thursday. Ramadan hours are shorter.

³¹FOREIGN TRADE

Crude oil and natural gas account for nearly all of Algeria's export value; industrial equipment and semifinished goods and food-stuffs, especially wheat, dominate the country's imports. Surpluses accrued with the oil and gas price increases beginning in the mid-1970s and continuing through 1985, with the exception of 1978. In 1986, however, because of a severe drop in oil prices, Algeria experienced the first trade deficit since 1978 and the largest ever. The 1986 collapse of oil prices drove the government to implement decentralizing IMF programs in order to stabilize the economy. Algeria was able to register a trade surplus during most of the nineties, except during 1994, after a season of political turmoil. On 30 April 1998, the Algerian government chose not to re-sub-

(In millions of US dollars)					
Country	Exports	Imports	Balance		
World	24,611.5	13,532.6	11,078.9		
United States	4,899.6	708.6	4,191.0		
Italy-San Marino-Holy See	4,717.6	1,273.2	3,444.4		
France-Monaco	3,107.9	3,233.4	-125.		
Spain	2,993.0	742.4	2,250.		
Netherlands	1,693.5	217.7	1,475.		
Canada	1,393.6	304.3	1,089.		
Brazil	1,122.7	180.0	942.		
Turkey	1,063.9	437.8	626.		
Belgium	706.5	311.3	395.		
Portugal	541.4		541.		

 ${\color{red} \textbf{SOURCE:}}~2003~International~Trade~Statistics~Yearbook,~\text{New York:}~United~Nations,~2004.$

scribe to IMF structural programs. Coupled with low oil prices, this move brought about diminished export revenues, threatening a trade deficit. Rising oil prices during 1999 brought back a trade surplus. Higher oil prices during 2005–06 also increased export earnings and the trade surplus. Average crude oil prices increased by one-third in 2004. Coupled with higher crude production, total export earnings rose to \$34.2 billion in 2004, while the trade surplus increased to \$16.3 billion.

The majority of Algeria's foreign trade continues to be with the European Union (EU) and the United States. The major exports in 2003 included hydrocarbons (98.1% of all exports), semifinished goods (1.3%), and raw materials (0.2%). The major imports were capital goods (28.8% of all imports), food (17.9%), and semifinished goods (15.2%). Algeria's leading markets in 2004 were the United States (21.1% of all exports), Italy (16.1%), and France (10.6%). Algeria's leading suppliers in 2004 were France (32.3% of all imports), Italy (8.8%), and Germany (6.4%).

³²BALANCE OF PAYMENTS

Algeria long had a current-accounts deficit, which before independence was covered by the French government. While the departure of Europeans after independence contributed to a more equitable balance of trade (Europeans had been the chief consumers of foreign goods), it also caused a heavy withdrawal of capital and a decrease in French aid, resulting in a continued deterioration of Algeria's payments position. However, with the continued growth of the petroleum sector, Algeria recorded substantial payments surpluses during the 1970s. In 1986, the fall of oil prices brought about a large deficit and an economic restructuring through the IMF that was intended to help service the country's debt and begin government privatization. In 1991, many import restrictions were abolished, although foreign exchange and external credit access were still restricted. By 1996, Algeria promulgated a liberalized trade regime in which nearly all export restrictions were removed and foreign investment was encouraged.

Debt rescheduling by the Paris Club and other lenders allowed the Bank of Algeria in the late 1990s to increase its reserves of hard currency. Algeria must increase its nonhydrocarbon exports, however, in order to generate enough foreign exchange so that when oil prices are low, it will be able to pay for necessary imports and to service its external debt, which stood at \$24.7 billion in 2001. The external debt was estimated at \$21.9 billion in 2004.

Average crude oil prices increased by one-third in 2004; combined with higher crude production in Algeria, export earnings rose to \$34.2 billion, while the trade surplus increased to \$16.3 billion. In 2005–06, the outlook for the current account remained strong. Algeria's current-account surplus was forecast to be 18.8% of GDP by the end of 2007. From 2000–04, the current account balance averaged 13% of GDP.

³³BANKING AND SECURITIES

The Central Bank of Algeria, created in December 1962, was the sole bank of issue at that time. Following the separation of the French and Algerian treasuries in late 1962, the Directorate of Treasury and Credit was established as the government's fiscal agent. The state also established cooperative banks. It wasn't until 1996 that private companies were permitted to set up moneychanging shops following a directive issued by the Central Bank

initiating open market operations. This opened a field previously restricted to state-owned banks. Bank base interest rates officially fell from 18.5 to 15% during 1996, according to the prime minister, Ahmed Ouyahia. In 1998, local commercial banks cut interest rates on loans to between 10% and 12.5%, down from a range of 18.5–23.5% in 1996. The Bank of Algeria's primary method of financial control was to limit lending, and interest rate cuts were aimed at encouraging growth.

Foreign banks ceased operations after the nationalization of banks in 1963 and were absorbed by three government-owned banks including the Foreign Bank of Algeria, the National Bank of Algeria, and the People's Credit of Algeria. There were also four government banks for financing economic development and a savings institution that offered housing loans. These included the Algerian Development Bank, the Agricultural Bank for Rural Development, and the Maghreb Bank for Investment and Commerce.

In 1997, the banking industry of Algeria included one Central Bank (Banque d'Algerie), six state-owned banks, one public development bank and one private bank (Union Bank, concentrating on merchant banking since 1995). In 1998, five new private banks opened, including one US-based bank.

The International Monetary Fund reports that in 2001, currency and demand deposits—an aggregate commonly known as M1—were equal to \$16.0 billion. In that same year, M2—an aggregate equal to M1 plus savings deposits, small time deposits, and money market mutual funds—was \$26.9 billion. The money market rate, the rate at which financial institutions lend to one another in the short term, was 3.35%. The discount rate, the interest rate at which the central bank lends to financial institutions in the short term, was 6%.

The Algiers stock exchange was opened in July 1999. With only three companies listed (a food processing company, a pharmaceutical company, and a hotel) the exchange was in its early stages. Bonds issued in 1998 by Sonatrach, the national oil company, were rated in the Algiers stock exchange on 18 October 1999.

³⁴INSURANCE

In 1966, a state monopoly based on the Algerian Company of Insurance (ACI), and the Algerian Insurance of Reinsurance Fund (AIRF), replaced foreign insurance companies. Ten Algerian insurance companies were operating in 2003: the Compagnie Algérienne d'Assurances, the Compagnie Algérienne des Assurances Transports, the Compagnie Centrale de Réassurance, the Agricultural Mutual Fund, the Algerian Fund Insurance for Workers in Education and Culture, the CAGEX Insurance Company, and Guarantee for Exports and the Société Nationale d'Assurances. In 1998, Trust-Algeria, the International Company of Insurance and Reinsurance, and Algerian Insurance were approved as Algerian Insurance Companies. In 2001 (the latest year for which data was available), the state insurer, Société Algérienne d'Assurance (SAA) was the top nonlife and life insurer, with gross written premiums of \$81.3 million and \$6.4 million, respectively. In 2003, total direct premiums written came to \$399 million, of which nonlife premiums totaled \$384 million.

The government sponsors an export credit insurance agency, managed by the Algerian Export Management Company, that is financed by 10% of a tax on imported luxury goods. This has been set up to aid the growth of nonhydrocarbon exports.

35 PUBLIC FINANCE

Algeria's fiscal year coincides with the calendar year. Government expenditures increased rapidly from independence until 1986, when IMF adjustment plans attempted to curb spending. Government expenditures have continued to rise, despite austerity measures and the spread of liberalization to the economy. Instead of gaining funds from the sale of state-run industry, the government has had to foreclose companies for a lack of investors. About 60% of total government revenue came from the petroleum and natural gas industries, which are still state-operated.

The US Central Intelligence Agency (CIA) estimated that in 2005 Algeria's central government took in revenues of approximately \$42 billion and had expenditures of \$30.7 billion. Revenues minus expenditures totaled approximately \$11.3 billion. Public debt in 2005 amounted to 14.8% of GDP. Total external debt was \$21.54 billion.

The International Monetary Fund (IMF) reported that in 2002, the most recent year for which it had data, budgetary central government revenues in billions of dinars were 1,603.2 and expenditures were 1,550.6. The value of revenues in millions of US dollars was \$20, based on a official exchange rate for 2002 of 79.682 as reported by the IMF.

³⁶TAXATION

The most important sources of government revenue have been oil and gas royalties. Algeria's tax system has been streamlined through the replacement of a number of different taxes by a value-added tax, a personal income tax, and a corporate profits tax. The corporation tax was 45% on distributed profits and 20% on reinvested earnings. Many fiscal advantages have been granted to developing and expanding industries, especially to private investment. For established domestic industry and commerce there is a tax on production (a single tax that was passed on to the consumer) and a tax on industrial and commercial activities.

Algeria's 1993 investment code offered foreign investment companies a three-year exemption from VAT, a property tax abatement, lower customs duties, and a two to five year exemption from corporate income taxes. The tax break was meant to stimulate investment in Algeria's export market. After 1993, foreign workers whose monthly salaries exceeded \$1,333 per month paid a 20% income tax, instead of one up to 70%.

³⁷CUSTOMS AND DUTIES

A customs union between Algeria and France allows regulations applicable in the metropole to apply also in Algeria, making Algeria a de facto adherent of GATT. By a special agreement with the European Union (EU), Algerian industrial products are granted duty-free entry into the EU market and agricultural products get seasonal tariff reductions, while Algeria gives reciprocal treatment to EU imports. Algeria has also concluded preferential customs agreements with Tunisia and Morocco and is a founding member of the Arab Maghreb Union (UMA), a trade union composed of Algeria, Libya, Mauritania, Morocco, and Tunisia. The UMA intended to create a free trade zone, but this had not yet come to fruition.

Goods from France are admitted at a preferential rate; secondly, goods from other European Union countries; and thirdly, goods

from countries that grant Algeria most-favored-nation treatment which are subject to a basic standard tariff. Tariffs on imports ranged from 3–40% in 1998, in addition to a value-added tax (VAT) of 17% on most products, although for some products the VAT is 7%. Some imports are also eligible for the Taxe Spécifique Additionnelle, ranging from 20–110% and generally applied to luxury goods. As part of its application to join the World Trade Organization, Algeria lowered its rates to bring them within acceptable WTO levels. The government has further abolished the required import licenses. The only imports subject to restriction are firearms, explosives, narcotics, and pork products. Pharmaceuticals marketed in their country of origin may be freely imported.

³⁸FOREIGN INVESTMENT

Under investment codes issued in 1983 and 1986, Algeria's foreign investment regime was quite restrictive. Foreign investment was permitted only in joint ventures with state-owned companies, although repatriation of profits was guaranteed. The economy's main hydrocarbon sector and many others were off limits.

The money and credit law of March 1990 allowed majority foreign-owned joint ventures in almost all sectors except the hydrocarbon sector, electricity production, railroad transport, and telecommunications. The law provided for the safe transfer of capital and terms for international arbitration. The hydrocarbon law of November 1991 allowed foreign firms to exploit existing oil fields in partnership with the state oil firm. The Investment Code of October 1993 did not distinguish between investments made by foreigners or Algerians and granted new investors limited tax exemptions and reductions in duty on imported goods.

In 1995, the Algerian government set up the National Agency of Investment Development (Agence de Promotion, de Soutien, et de Suivi des Investissements—APSI) and regional investment promotion agencies to serve as a network of regional one-stop shops to eliminate layers of bureaucracy for investors. In 1996, APSI approved 50 foreign investment projects, including American (2), French (16), Italian (11), Spanish (8), and German (4) investors. As of 2002, 20 foreign-owned businesses had been established and the government set a goal to double this number.

In 1997, foreign direct investment (FDI) was \$260 million and from 1998 to 2000 averaged \$482 million. In 2000, the German firm Henkel acquired 60% of the state detergent and cleaning products firm, ENAD, and an Egyptian company bought a second GSM mobile phone license. In 2001, FDI more than doubled to \$1.196 billion thanks mainly to the privatization and sale of one major state enterprise, the El Hadjar steel complex, SIDER, to the Indian steel firm ISPAT, which acquired 70% ownership. In August 2001, the government reorganized the public sector companies to facilitate investment. The 11 sectoral holding companies into which state economic enterprises (EPEs) had been organized in 1996 were replaced with 28 shareholding management companies and the National Privatization Council was renamed the State Shareholding Council. All sectors were opened to foreign investment in 2001, including the hydrocarbon sector, in which the government put exploratory contracts for particular blocks up for

By 2003, 30 foreign oil and gas companies were working in exploration in Algeria. In 2005, the Algerian parliament adopted a new law to further liberalize the hydrocarbons sector. The law

separates the commercial role of Sonatrach, the state-owned hydrocarbons company, from its previous regulatory and procure-ment/contracting functions. Sonatrach is now compelled to bid on domestic projects alongside foreign firms: it will no longer be an automatic partner in all projects.

Algeria's stock exchange, established in 1999, remains rudimentary, with only four companies listed as of 2005. As part of the government's ambitious privatization program, 11 other state-owned companies are expected to trade on the stock exchange in the near future.

The total value of investment declarations in 2004 was \$3.5 billion, of which \$2 billion was in nonhydrocarbons areas. There were 105 foreign investment projects in 2004, of which 40 were partnership projects and the rest 100% foreign-owned. Hydrocarbons FDI registered \$1.8 billion in 2003, up from \$671 million in 1999. This amount represented 10% of all FDI inflows in Africa (excluding South Africa).

³⁹ECONOMIC DEVELOPMENT

Following independence, Algeria adopted an economic policy favoring a socialist organization of society. Under the Charter of Algiers, the basis of Algerian policy was that the workers themselves were responsible for management, while ownership of the property was maintained by the state. The first stage of development, covering 1967–69, set up a basis for expansion of industry, improvement of agriculture, and training of personnel.

The second four-year plan (1974–77) established a heavy industrial base for the economy and largely completed agricultural reforms. The period 1978–79 was used to consolidate economic gains. In 1979, the government decided to limit oil and gas exports and to decentralize industry away from Algiers in order to build up the country's less developed regions. The new five-year plan for 1980–84 switched the emphasis from heavy to light industry and to neglected social areas, especially housing. The second five-year plan (1985–89) emphasized agriculture and water supply in order to reduce the chronic food deficit, but industry (32%) and social infrastructure (27%) were allotted the largest shares of the proposed total investment. By 1999, the government defined broader national economic policy objectives for diversification and development.

In the early 1980s, Algeria said it would allocate 1% of its gross domestic product (GDP) to aid Third World countries, with about 80% going to other African countries, but Algeria has been chiefly a recipient of aid.

In 1995, Algeria signed a three-year program for debt rescheduling with the International Monetary Fund (IMF), and rescheduled \$13 billion of debt with the Paris Club. These programs resulted in an improved balance of trade, lowered government expenditures, and a government surplus. The government did not renew its programs with the IMF in 1998, saddling the economy with a total debt in 1998 that amounted to \$31 million, and capital expenditures reaching almost 10% of the GDP.

Trade surpluses in the early 2000s led to improvements in Algeria's level of foreign debt. The stock of debt was reduced to \$22.5 billion, or 43% of GDP, by the end of 2001, and to \$21.9 billion in 2004. In fact, in the early 1990s, Algeria's foreign debt was equivalent to 72% of GDP and servicing it absorbed a similar proportion of export revenue. By 2004, foreign debt had dropped to about

one-third that level. Foreign exchange reserves amounted to \$36 billion, triple the stock from 2000. The government adopted a fiscal stimulus plan covering the period 2001–04. By 2005, Algeria's fiscal account was healthy, and was expected to record an average surplus of 11.7% of GDP over 2006–07. Inflation was projected to remain modest (the inflation rate averaged 2.6% over the period 2000–04).

In 2002, Algeria entered into an Association Agreement with the European Union (EU). Continuing privatization and economic and trade liberalization have been key structural reforms. Another long-term priority is addressing the high rate of unemployment. The government in 2005 had increased spending on labor-intensive housing, road, and water projects. In September 2004 the government announced a \$50 billion capital spending package covering the period 2005–09. The country is not free of the violence of the mid-1990s, however, with struggle continuing between Islamists and the army, which controls the government. In October 2005, President Bouteflika's Charter on Peace and National Reconciliation was approved in a referendum, giving Islamist rebels an amnesty and releasing imprisoned opposition party leaders. But it is unclear how effective it will be at healing Algeria's wounds.

⁴⁰SOCIAL DEVELOPMENT

A social insurance system for old age, disability, sickness and death cover all employees and self-employed persons. The program is financed with contributions from employees and employers. Retirement is set at age 60 for men and age 55 for women and veterans, with early retirement available for those in arduous work, mothers, and the disabled. Work injury benefits are available to all employed individuals including technical students, voluntary social security administrators, those undergoing rehabilitation, students, and certain prisoners. Only salaried workers are entitled to unemployment benefits. The law also provides for an employment related family allowance funded by the government and the employer.

The Family Code, based on Islamic principles, effectively treats women as legal minors for life, under the authority of the father, husband, or other male head of the family. The code permits polygamy and proscribes marriage between a Muslim woman and a non-Muslim man while allowing a Muslim man to marry outside the faith. In a court of law, a woman's testimony is not considered as equal to a man's, and women do not have full legal guardianship of their children, requiring the father to sign all official documents.

Women are allowed to work but constitute only 19% of the work force. Traditional Islamic views of the role of women still dominate keeping most women from seeking jobs outside the home. The labor laws prohibit sexual discrimination in the workplace, but this is not enforced. Spousal abuse is a common problem especially in rural areas. Spousal rape is not prohibited by law, and it accounts for an estimated 27% of domestic abuse. Many of the abused women are uneducated and illiterate.

The human rights record remains poor and includes extrajudicial killings, torture, and failure to control abuses by security personnel, including massacres of suspected Islamic militants. In 2004, terrorists also committed numerous abuses in the continuing insurgency. Ethnic tensions between the Arabs and the Ber-

bers, who were the original inhabitants of Algeria, continued. The government created the High Commission for Berber Affairs, which protects and promotes Berber language and culture.

⁴¹HEALTH

The Ministry of Health has overall responsibility for the health sector, although the Ministry of Defense runs some military hospitals. In 1990, Algeria had 284 hospitals with 60,124 beds (2.4 per 1,000 people; as of 1999 this ratio had declined to an estimated 2.1). There were also 1,309 health centers, 510 polyclinics, and 475 maternity hospitals (64 privately owned) in 1990. In 2004 medical personnel numbered 84.6 doctors and 297.8 nurses per 100,000 people. Health care expenditure was estimated at 3.6% of GDP.

Free medical care was introduced in 1974 under a Social Security system that reimburses 80% of private consultations and prescription drugs.

The principal health problems have been tuberculosis, malaria, trachoma, and malnutrition. By 1999, the incidence of tuberculosis was 45 in 100,000. In 2005, the average life expectancy was 73 years, which represented a steady increase. Infant mortality in 2005 was 31 per 1,000 live births. The government is interested in creating public awareness of birth control. As of 2003 an estimated 51% of women ages 15 to 49 were using some form of contraceptive. The total fertility rate decreased to 3.2 in 2000 from 5.0 in 1987. Malnutrition was present in an estimated 18% of all children under the age of five according to the most recent figures available as of 2000. The HIV prevalence among adults in 2004 was only 0.7 per 100 adults. As of 2004, there were approximately 9,100 people living with HIV/AIDS in the country.

Algeria's immunization rates as of 1999 for one-year-old children were: diphtheria, pertussis, and tetanus, 83%; and measles, 83%. In 2000, 94% of the population had access to adequate sanitation.

Algeria's government has developed plans to boost domestic production of pharmaceuticals as well as to remedy a serious shortage of dentists and pharmacists.

⁴²HOUSING

The need for adequate housing has been a pressing problem for Algeria for several decades. In 1964, the Ministry for Housing and Construction was created to aid in reconstruction and upgrading of damaged and substandard dwellings. The government's 1965 financial reform provided for regularization of ownership and collection of rents from some 500,000 nationalized or sequestered apartments and houses in the major cities. Migration to the coastal cities during the 1960s and 1970s aggravated the housing problem, and in the 1974-77 development plan the government took steps to curb the flow. The 1980-84 plan called for the construction of 450,000 new housing units; the building effort failed to meet the target because of shortages of construction materials. In 1982, the government committed more than \$1.5 billion to prefabricated housing, some of it as part of a program to build "model villages" for workers on state farms or in state-owned enterprises. In 1998, the World Bank offered the nation a loan of us\$150 million for a 10-year program to improve and create low-income urban housing, thus eliminating urban slums.

Despite all these efforts, 2003 reports indicated that the country still needed 1.5 million to 2 million housing units. The average oc-

cupancy rate was at about 7.5 persons per household; with one report indicating that 52% of all households included 15 to 20 members. About half of all housing units are individual houses, with the remaining housing falling into three categories: traditional houses called *haouches*, flats or apartments, and shacks or other marginal arrangements. In 2000, about 94% of the population had access to improved water sources; 73% had access to improved sanitation systems. The government announced plans to built one million new homes by the end of 2009, but observers were skeptical that this plan could be achieved.

⁴³EDUCATION

Education in Algeria largely continues to follow the pattern laid down during the French administration, but its scope has been greatly extended. Public primary and secondary schools were unified in 1976 and private schools were abolished. Expenditure on education was estimated at 6% of GDP in 1999. The government has given priority to teacher training, technical and scientific programs, as well as adult literary classes.

About 4.2% of all children were involved in preprimary education programs in 2001. The compulsory education program last for 12 years, with most students beginning at age six. Basic education consists of a nine-year program. Students may then choose to continue in general secondary or technical school programs, with each involving three years of study. Education is compulsory through secondary school. Primary school enrollment in 2003 was estimated at about 95%; 96% for boys and 94% for girls. The same year, secondary school enrollment was about 67%; 65% for boys and 69% for girls. It is estimated that about 95% of all students complete their primary education. About 79% progress to secondary levels. The pupil to teacher ratio for primary school was at about 28:1 in 2003. The academic year goes from September to June. The public schools are regulated jointly by the Ministry of Education and the Ministry of Religious Affairs and the study of Islam is a required part of the curriculum. Arabic is the official language although French and Berber are also in widespread

The adult literacy rate for 2004 was estimated at about 69.8%, with 79.5% for males and 60.1% for females. In January 2006, there were over 50 universities and other institutes of higher learning. The University of Algiers (founded in 1909), its affiliated institutes, and other regional universities enrolled 267,142 students in 1996. The universities provide a varied program of instruction that stresses development-related subjects. Many technical colleges also are in operation. Approximately 21% of the adult population were enrolled in tertiary programs in 2003. The National Conference of Universities was created in 2000 to serve as a coordinating body for higher education.

⁴⁴LIBRARIES AND MUSEUMS

The largest libraries in Algeria are those of the University of Algiers (over 800,000 volumes) and the National Library (founded in 1835, over 950,000 volumes). In 2005, the National Library (Bibliothèque nationale d'Algérie) had seven annex locations to supplement its main location in Algiers. There also exist several sizeable university collections, including the University of Constantine (208,000 volumes), the University de Mentouri (240,000 volumes), and the University d'Oran Es-Senia (200,000 volumes).

Other collections of size are the Municipal Library in Constantine (25,000 volumes) and the Aubert Library in Oran (26,000 volumes). The Pasteur Institute in Algiers has a special library of over 47,000 volumes, and the Institute of National Studies in Tiaret has a library of 25,000 volumes.

Museums of importance in Algiers include the Bardo National Museum of Prehistory and Ethnography (1928), the National Museum of Fine Arts of Algiers (1930), the National Museum of Antiquities and Islamic Art (1897), and the Museum of the Revolution (1968) with a collection of memorabilia celebrating Algeria's long-fought war of independence against France. Various regional museums are located at Constantine, El Biar (west of Algiers), Oran, Sétif, and Skikda. There is a fine antiquities museum in Cherchell, a decorative arts museum in Ghardaia Oasis, and a botanical garden in Beni-Abbes. The situation of many of Algeria's cultural treasures has been in doubt because of ongoing anti-Western civil terrorism.

⁴⁵MEDIA

In 2003, there were an estimated 69 mainline telephones for every 1,000 people; about 727,000 people were on a waiting list for telephone service installation. The same year, there were approximately 46 mobile phones in use for every 1,000 people. Satellite, cable, and radiotelephone services link Algeria with most other parts of the world.

As of 1999, President Bouteflika has maintained that the media should ultimately be at the service of the state. As such, radio and television remain primarily under government control. Censorship is not considered a rule of law, but jail terms and fines are enforced against those issuing any statements defaming the president, the army, or other government officials.

The country's independent media includes about 43 publications. The seven largest papers had substantial circulations in 2004: *El-Khabar* (circulation 530,000), *Quotidien d'Oran* (195,000), *Liberte* (120,000), *El-Watan* (70,000), *L'Expression* (29,000), *Djazair News* (20,000) and *Chorouk El-Youmi* (9,000). There are two stateowned French-speaking papers, *El-Moudjahid* and *Horizons*, and two state-owned Arab speaking papers, *El-Chaab* and *El-Massa*.

Algeria has approximately 25 radio stations and 46 television stations. Satellite dish antennas are widespread and millions of citizens have access to European and Middle Eastern broadcast stations. In 2003, there were an estimated 244 radios and 114 television sets for every 1,000 people. The Algerian Press Service (APS) and the Algerian News Agency (ANA) are the primary news services.

In 2004 the country had about 897 Internet hosts. In 2003, there were 7.7 personal computers for every 1,000 people and 16 of every 1,000 people had access to the Internet.

⁴⁶ORGANIZATIONS

There are foreign and domestic chambers of commerce, industry, and agriculture in the major cities and the country has a national committee of the International Chamber of Commerce. The African Federation of Mines, Energy, Chemical and Allied Trade Unions is an organization of labor unions, seeking to advance the trade union movement by facilitating communication and cooperation among members and representing the interests of members before business organizations and government

agencies. The leading trade union, Union Générale des Travailleurs Algériens (UGTA), sponsors many organizations in Algeria. The "professional trade sectors" affiliated with the UGTA include food, agriculture, construction, teachers, energy, finance, information sciences, light and heavy industry, health social security, and telecommunications. There are some national associations for medical professionals, such as the Algerian Association of Medical Physicists.

The National Union of Algerian Youth (UNJA) was originally established by the National Liberation Front (FLN) in 1969 as the youth wing of the FLN. Since then UNJA has broadened its youth representation and the Algerian National Youth Forum (FNJA) was established to represent other political tendencies. The National Union of Algerian Students (UNEA) and the National League of Algerian Students (LNEA) are active groups of university students. The Government's Ministry of Youth and Sports was established in 1998 and there are other national associations as well. Other youth NGOs in Algeria include the Federation of Algerian Youth Hostels and the Union of Youth of Seguia El Hamra Río Oro. A scouting movement (Scouts Muslmans Algériens/Algerian Muslim Scouts) is also present.

Red Cross and Red Crescent societies, including one for youth, are active. There is an organization of Amnesty International represented within the country. There are chapters of the Lions Club and Kiwanis International. The Society of St. Vincent De Paul also has members in Algeria.

Learned societies are active in such fields as anthropology, archaeology, geography, history, and various branches of medicine.

⁴⁷TOURISM, TRAVEL, AND RECREATION

Visitors need a valid passport and a visa. There are no required vaccinations, although inoculations against typhoid, tetanus, and rabies are recommended. Vaccination against yellow fever is required of those coming from an infected area.

Among popular tourist attractions are the Casbah and Court of the Great Mosque in Algiers, as well as the excellent Mediterranean beaches, Atlas Mountains resorts, and tours of the Sahara Desert. The government has encouraged tourism as an increasingly important source of foreign exchange. In 2003, there were 1,166,287 visitor arrivals. The majority of foreign tourists were from France and Tunisia, with over 192,000 visitor arrivals from those countries. Receipts from tourism came to \$161 million.

The most popular Algerian sport is football (soccer), which is played throughout the country by professionals and amateurs alike. Tennis is widely played as well.

⁴⁸FAMOUS ALGERIANS

The most famous Algerian of antiquity was St. Augustine (Aurelius Augustinus, 354–430), a Church father and theologian who was born in eastern Numidia. An important 19th-century figure was Abd-el-Kader ('Abd al-Kadir bin-Muhyi ad-Din al-Hasani, 1808–73), emir of Mascara, who led the resistance against the French invaders from 1830 to 1847. Two early figures in the drive for Algerian independence were Messali Hadj (1898?–1974), who organized several political movements, and Ferhat Abbas (1900–86), who led the first provisional government and was elected first speaker of the National Assembly in 1962. Other important na-

tionalist leaders include Ahmed Ben Bella (b.1916), a founder of the FLN and the first premier of independent Algeria, who, after becoming president in 1963, was overthrown and imprisoned for 15 years (until 1980); Belkacem Krim (1922–70), political leader in Kabilia; Benyoussef Ben Khedda (1922–67), head of the provisional government in 1961–62; and Houari Boumedienne (Muhammad Boukharrouba, 1927–78), who overthrew Ben Bella in 1965 and became president in 1976. Boumedienne's successor as president and FLN leader was Col. Chadli Bendjedid (b.1929).

Two renowned French Algerian writers were playwright Jules Roy (1907–2000) and novelist, playwright, and essayist Albert Camus (1913–60), winner of the Nobel Prize for literature in 1957. Frantz Fanon (b.Martinique, 1925–61), a psychiatrist, writer, and revolutionary, was a leading analyst of colonialism.

⁴⁹DEPENDENCIES

Algeria has no territories or colonies.

⁵⁰BIBLIOGRAPHY

Benjamin, Roger. *Renoir and Algeria*. New Haven: Yale University Press, 2003.

Heggory, Alf Andrew, and Philip Naylor Chiviges. *The Historical Dictionary of Algeria*. 2nd ed. Metuchen, N.J.: Scarecrow Press, 1994.

Hourani, Albert Habib. *A History of the Arab Peoples*. Cambridge, Mass.: Belknap Press of Harvard University Press, 2002.

McDougall, James (ed.). *Nation, Society and Culture in North Africa*. London: Frank Cass Publishers, 2003.

MacMaster, Neil. Colonial Migrants and Racism: Algerians in France, 1900–62. New York: St. Martin's Press, 1997.

Malley, Robert. The Call from Algeria: Third Worldism, Revolution, and the Turn to Islam. Berkeley: University of California Press, 1996.

Roberts, Hugh. *Battlefield Algeria 1988–2002: Studies in a Broken Polity*. London: Verso, 2002.

Ruedy, John. *Modern Algeria: the Origins and Development of a Nation*. Bloomington: Indiana University Press, 2005.

Stora, Benjamin. *Algeria*, 1830–2000: A Short History. Ithaca: Cornell University Press, 2001.

Zeilig, Leo and David Seddon. *A Political and Economic Dictionary of Africa*. Philadelphia: Routledge/Taylor and Francis, 2005.





ANGOLA

Republic of Angola República de Angola

CAPITAL: Luanda

FLAG: The upper half is red, the lower half black; in the center, a five-pointed yellow star and half a yellow cogwheel are crossed by a yellow machete.

ANTHEM: Angola Avanti.

MONETARY UNIT: The Angolan escudo (AE) was the national currency until 1977, when the kwanza (Kw) of 100 lwei replaced it. There are coins of 50 lwei and 1, 2, 5, 10, and 20 kwanza, and notes of 20, 50, 100, 500, and 1,000 kwanza. Kw1 = \$0.01129 (or \$1 = Kw88.6) as of 2005.

WEIGHTS AND MEASURES: The metric system is used.

HOLIDAYS: New Year's Day, 1 January; Anniversary of Outbreak of Anti-Portuguese Struggle, 4 February; Victory Day, 27 March; Youth Day, 14 April; Workers' Day, 1 May; Armed Forces Day, 1 August; National Heroes' Day, 17 September; Independence Day, 11 November; Pioneers' Day, 1 December; Anniversary of the Foundation of the MPLA, 10 December; Family Day, 25 December.

TIME: 1 PM = noon GMT.

¹LOCATION, SIZE, AND EXTENT

Angola is located on the west coast of Africa, south of the equator. Angola is slightly less than twice the size of Texas, with a total area of 1,246,700 sq km (481,353 sq mi), including the exclave of Cabinda (7,270 sq km/2,810 sq mi), which is surrounded by the Democratic Republic of the Congo (DROC—formerly Zaire) and the Republic of the Congo (ROC). Angola proper extends 1,758 km (1,092 mi) se-nw and 1,491 km (926 mi) ne-sw; Cabinda extends 166 km (103 mi) nne-ssw and 62 km (39 mi) ese-wnw. Angola proper is bounded on the n and ne by the DROC, on the se by Zambia, on the s by Namibia (South West Africa), and on the w by the Atlantic Ocean. Its total boundary length, including Cabinda's, is 5,198 km (3,233 mi).

²TOPOGRAPHY

Topographically, Angola consists mainly of broad tablelands above 1,000 m (3,300 ft) in altitude; a high plateau (planalto) in the center and south ranges up to 2,400 m (7,900 ft). The highest point in Angola is Mt. Moco, at 2,620 m (8,596 ft), in the Huambo region; other major peaks are Mt. Mejo (2,583 m/8,474 ft), in the Benguela region, and Mt. Vavéle (2,479 m/8,133 ft), in Cuanza Sul.

Rivers are numerous, but few are navigable. There are three types of rivers in Angola: constantly fed rivers (such as the Zaire River), seasonally fed rivers, and temporary rivers and streams. Only the Cuanza, in central Angola, and the Zaire, in the north, are navigable by boats of significant size.

³CLIMATE

Angola's climate varies considerably from the coast to the central plateau and even between the north coast and the south coast. The north, from Cabinda to Ambriz, has a damp, tropical climate. The zone that begins a little to the north of Luanda and extends to

Namibe, the Malanje region, and the eastern strip have a moderate tropical climate. Damp conditions prevail south of Namibe, dry conditions in the central plateau zone, and a desert climate in the southern strip between the plateau and the frontier with Namibia. There are two seasons: a dry, cool season from June to late September, and a rainy, hot season from October to April or May. The average temperature is 20°C (68°F); temperatures are warmer along the coast and cooler on the central plateau. The Benguela Current makes the coastal regions arid or semiarid. The annual rainfall is only 5 cm (2 in) at Namibe, 34 cm (13 in) at Luanda, and as high as 150 cm (59 in) in the northeast.

⁴FLORA AND FAUNA

Thick forests (especially in Cabinda and in the Uíge area in the north) cover the wet regions, and in the drier areas there is a thinner savanna vegetation. Fauna includes the lion, impala, hyena, hippopotamus, rhinoceros, and elephant. There are thousands of types of birds and a wide variety of insects.

⁵ENVIRONMENT

Long-standing environmental problems in Angola have been aggravated by a 30-year war. The main problems are land abuse, desertification, loss of forests, and impure water. The productivity of the land is continually threatened by drought and soil erosion, which contributes to water pollution and deposits silt in rivers and dams.

The cutting of tropical rain forests for international timber sale and domestic use as fuel contributes to the destruction of the land. Angola's forests and woodland declined 3.1% between 1983 and 1993. Between 1990–2000, a further decline of 0.2% was reported. In 2003, about 6.6% of the total land area was protected, including the Quicama National Park. In 2002, improved water sources

22 Angola

were available to 70% of the urban population and 40% of rural dwellers.

Endangered species in Angola include the black-faced impala, three species of turtle (green, olive ridley, and leatherback), the giant sable antelope, the African slender-snouted (or long-snouted) crocodile, the African elephant, Vernay's climbing monkey, and the black rhinoceros. According to a 2006 report issued by the International Union for Conservation of Nature and Natural Resources (IUCN), the number of threatened species included 11 types of mammals, 20 species of birds, 4 types of reptiles, 9 species of fish, 5 types of mollusks, and 26 species of plants.

⁶POPULATION

The population of Angola in 2005 was estimated by the United Nations (UN) at 15,375,000, which placed it at number 61 in population among the 193 nations of the world. In 2005, approximately 2% of the population was over 65 years of age, with another 46% of the population under 15 years of age. There were 97 males for every 100 females in the country. According to the UN, the annual population rate of change for 2005–2010 was expected to be 2.6%. This relatively high rate, which the government viewed as satisfactory, is due in part to the low rate of contraceptive use (about 4.5%) in country. The projected population for the year 2025 was 25,876,000. The population density was 12 per sq km (32 per sq mi).

The UN estimated that 33% of the population lived in urban areas in 2005, and that urban areas were growing at an annual rate of 4.92%. The capital city, Luanda, had a population of 2,623,000 in that year. Other principal cities are Huambo (population about 400,000), Benguela, Lobito, Cabinda, Malanje, and Lubango (population about 136,000).

The prevalence of HIV/AIDS has had a significant impact on the population of Angola. The UN estimated that 5.5% of adults between the ages of 15–49 were living with HIV/AIDS in 2001, and that the number was increasing rapidly. In addition, years of civil conflict have had significant impact on the populace, including the creation of one million internally displaced persons and refugees. Life expectancy in Angola is an average of 41 years.

⁷MIGRATION

From the 1960s until the mid-1990s, Angola was ravaged by civil war, with terrible effects on the Angolan population and social structure. Although fighting stopped in 1994, at the beginning of 1997 there were still an estimated 200,000 Angolan refugees in the Democratic Republic of the Congo (DROC); 96,000 Angolan refugees in Zambia; 12,000 refugees in the Republic of the Congo; 1,000 refugees in Namibia; and 15,000 Angolan refugees in 15 other countries. As of May 1997, there were still 1.2 million Angolans displaced within their country as a result of the civil war. By June 1996, 74,000 Angolan refugees had returned to their country. However, with an upsurge in the fighting again between May 1998 and June 1999, some 100,000 refugees fled the country once again. The Angolan repatriation operation of the United Nations High Commissioner for Refugees (UNHCR) was suspended in September 1998. However, by June 2002 UNHCR had directly repatriated 45,000 Angolans and another 124,000 had returned on, their own. By October 2005 another 40,000 Angolans were repatriated from Zambia. This was more than half the total Angolan refugee

population living in camps and settlements in Zambia and more than double the number that returned from Zambia in 2004, the UN reports. Besides Zambia major countries of asylum for Angolans in 2004 were the Democratic Republic of the Congo, Namibia, and South Africa.

In 2003, there were 450,000 internally displaced persons (IDP) within the country. Despite internal conflict, Angola still hosted some 105,145 refugees as of 2004. In 2005, the net migration rate was estimated as 0.28 migrants per 1,000 population. The government views the migration levels as satisfactory.

⁸ETHNIC GROUPS

The overwhelming majority of the population is Bantu, divided into a number of ethnolinguistic groupings. The main ones are the Ovimbundu, constituting some 37% of the population in 2005, the Kimbundu, totaling 25% of the population, and the Bakongo with 13%.

The mestiço (mixed European and Native African) make up about 2% of the population. Since the mestiços are generally better educated than the black population, they exercise influence in government disproportionate to their numbers. Europeans, mostly of Portuguese extraction, constitute 1% of the population; other varied groups account for the remaining 22%.

⁹LANGUAGES

Portuguese is the official language, although Bantu and other African languages (and their dialects) are used at the local level.

¹⁰RELIGIONS

Christianity is the primary religion, with Roman Catholicism being the largest denomination. An estimated five million people are Roman Catholic. About 3–5 million people are of Protestant denominations; the largest of which include Methodists, Baptists, Congregationalists (United Church of Christ), and Assemblies of God. Almost half the population (47%) follow African traditional beliefs either exclusively or in conjunction with other faiths. The largest syncretic religious group is the Kimbanguist Church, whose followers believe that the mid-20th century Congolese pastor Joseph Kimbangu was a prophet. Communities in rural areas of the country practice animism and other indigenous religions. There is also a small Islamic community. There are very few declared atheists in the country.

The constitution provides for freedom of religion and this right is generally respected in practice. However, there is still a colonial-era law in effect banning non-Christian religions. Though this law has generally not been enforced, the minister of justice announced in 2004 that the law could be enforced against religious groups linked to public disturbances or acts of terrorism. Religious groups with a outreach for political and social change include the Inter-Church Committee for Peace in Angola and the Catholic Pro-Peace movement.

¹¹TRANSPORTATION

According to Portuguese estimates, there were 72,323 km (44,939 mi) of roads at the time of independence (1975), of which only 8,371 km (5,201 mi) were paved, all-weather highways. In the mid-1980s, these figures had increased to perhaps 80,000 km (50,000 mi), but by 2002 had fallen back to 76,626 km (47,615 mi),

Angola 23



LOCATION: Angola proper: 5°49′ to 18°3′ s; 11°40′ to 24°5′ E. Cabinda: 4°21′ to 5°46′ s; 12°2′ to 13°5′ E. BOUNDARY LENGTHS: Democratic Rep. of the Congo, 2,291 kilometers (1,423 miles); Zambia, 1,110 kilometers (690 miles); Namibia, 1,376 kilometers (855 miles); Atlantic coastline, 1,600 kilometers (995 miles). Cabinda: Democratic Rep. of the Congo, 220 kilometers (136 miles); Republic of the Congo, 201 kilometers (125 miles). TERRITORIAL SEA LIMIT: 20 miles.

of which 19,156 km (11,904 mi) were paved. In 2003, there were 40,000 passenger cars and 63,400 commercial vehicles.

The rail network had a total extension in 2004 of 2,761 km (1,717 mi), of which 2,638 km (1,641 mi) were 1.067-m and 123 km (76.5 mi) were 0.600-m (narrow) gauge track. There was lim-

ited trackage in use because land mines were still in place from the civil war. There are three main railway lines, the Luando, Namibe, and Benguela railways, all of which experienced service disruptions as a result of the civil war. The Luanda railway connects the national capital with the provincial capital of Malanje in the north.

The Namibe railway, which theoretically runs from Angola's port of Namibe to the provincial capital of Menongue in the south, formerly hauled an average of six million tons of iron ore a year from the Kassinga mines. The Benguela railway was formerly the main exit route for DROC and Zambian copper, extending through the country from the port of Benguela to the border with the DROC. As of 1991, service had resumed between Lobito and Huambo. By mid-1992, normal passenger traffic resumed from Lobito to Ganda. East of Ganda, however, the route was still severely damaged, with at least 75 bridges in serious disrepair. The Southern African Development Coordination Conference could not obtain the estimated \$600 million in funds needed to repair the entire line, so a modest partial repair of the section from Lobito to Kuito was approved, for an estimated cost of \$17 million. Angola has 1,300 km of navigable waterways. The merchant marine had 4 ships of 1,000 GRT or over in 2005, totaling 26,123 GRT.

Angola had an estimated total of 43 airports as of 2004, of which 31 had paved runways as of 2005. There is an international airport at Luanda. International and domestic services are maintained by Transportes Aéreos de Angola (TAAG), Air France, Air Namibe, Sabena, South African Airways, TAP (Portugal) and several regional carriers. In 2003, domestic and international carriers carried 198,000 passengers. There are airstrips for domestic transport at Benguela, Cabinda, Huambo, Namibe, and Catumbela (near Lobito).

¹²HISTORY

Angola was inhabited first by people of the Khoisan group (Bushmen), and then by various Bantu peoples from farther north as well as east between 1300 and 1600. By the 15th century, several African kingdoms had developed in the area; the most notable included the kingdoms of the Kongo and Mbundu peoples. The Portuguese arrived on the coast in the late 15th century, and Luanda was founded as a trading settlement in 1575. The Portuguese developed trade with African nations, particularly with the Mbundu, whose ruler was called the ngola (from which the name of Angola comes). The slave trade assumed paramount importance during the 17th century, when slaves were carried to Portuguese plantations in Brazil. From the late 16th through the mid-19th century, Angola may have provided the New World with as many as two million slaves.

Slavery was formally abolished (with a 20-year grace period) in 1836, although under Portuguese rule forced labor was common until the early 1950s. Trade in other commodities was needed to replace the slave trade; hence, between 1870 and 1903 the Portuguese claimed control over more and more of the interior of the country. To strengthen their control, the Portuguese began building the Benguela railway in 1902. European domination continued until 1951, when Angola's status changed into an overseas province of Portugal. Increasing numbers of Portuguese settlers came to Angola, and by 1960 there were about 160,000 Europeans in the country.

Organized armed resistance to Portuguese rule began on 4 February 1961, when urban partisans of the Popular Movement for the Liberation of Angola (MPLA) attacked the São Paulo fortress and police headquarters in Luanda. Within six weeks, the war had been extended to the north by the rural guerrillas of another organization, the Union of Angolan Peoples, which later became the

National Front for the Liberation of Angola (FNLA). The FNLA, headed by Holden Roberto, set up a revolutionary governmentin-exile in Zaire on 3 April 1962. A third movement, the National Union for the Total Independence of Angola (UNITA), headed by Jonas Savimbi, came into being as the consequence of a split in the government-in-exile, of which Savimbi had been foreign minister. All three movements were divided by ideology, ethnic considerations, and personal rivalries; they were also active militarily in 1974 when the Portuguese decided to put an end to their African empire after the coup in Portugal on 25 April. After negotiations with FNLA, MPLA, and UNITA leaders, the Portuguese agreed on 15 January 1975 to grant complete independence to Angola on 11 November 1975. The agreement also established a coalition government headed by a three-man presidential council including MPLA leader António Agostinho Neto, Roberto, and Savimbi. As independence day approached, however, the coalition government fell apart; mediation attempts by other African countries failed.

Thus, at the dawn of Angola's independence, each of three rival organizations had its own army and sphere of influence. The FNLA primarily represented the Kongo people; it was based in Zaire and it received financial support mainly from China and the United States. Together UNITA and the FNLA established the Popular Democratic Republic of Angola (with its capital at Huambo); this was sustained with US funds, South African troops, and some white mercenaries (mostly former commandos in the Portuguese armed forces). UNITA had the support of the Ovimbundu, the largest ethnic group in Angola. The MPLA, a Marxistoriented party, drew social support from mestiços in Luanda and other urban areas and from the Mbundu people. It received military as well as financial assistance from the USSR and from some 15,000 Cuban soldiers. The MPLA and Cuban forces soon seized the initiative, and by mid-February 1976 the FNLA and UNITA strongholds had fallen. On 11 February, the OAU formally recognized the MPLA government in Luanda as the legitimate government of Angola. South African troops subsequently withdrew, but the Cuban forces remained to consolidate the MPLA's control over the country and provide technical assistance. By 1982 there were 18,000 Cuban troops in Angola, with the number reportedly rising to 25,000 during the first half of 1983 and to 30,000 in late 1986.

A coup attempt on 27 May 1977 by an MPLA faction opposed to the Cuban involvement was suppressed and followed by a massive purge of the party. Activist groups were reined in, and the organization became more centralized. Meanwhile, UNITA, which had never been rooted out of southern Angola, began to regroup. Despite the Cuban troops and Soviet-bloc military assistance, the MPLA government remained vulnerable to the UNITA insurgency, operating from the southern Angolan countryside and from Namibia. Implicated in this conflict was the government of South Africa, whose continual incursions into southern Angola in the late 1970s and early 1980s were aimed chiefly at the forces of the South West Africa People's Organization (SWAPO), who were using Angola as a base in their bid to force South Africa to give up Namibia. By 1983, South African soldiers were said to be permanently stationed in southern Angola; in December, South Africa launched a major offensive in the region. In addition to harassing SWAPO, South Africa was continuing to provide supplies to UNI-

TA. The Angolan government resisted efforts by the United States to secure the withdrawal of Cuban troops in return for Namibian independence and a South African pullback.

Under an agreement brokered by the United States, South African troops withdrew from southern Angola in 1985 but continued to raid SWAPO bases there and to supply military aid to UNITA, including air support. In 1986, the United States sent about \$15 million in military aid to UNITA, reportedly through Zaire.

Fighting escalated in 1987 and 1988 even as negotiations for a settlement progressed. An Angolan settlement became entangled with the resolution of civil war in and the independence of Namibia. A controversial battle at Cuito Cuanavale in 1988, at which South African and Angolan/Cuban forces were stalemated, led to a South African willingness to agree to end its involvement in Angola and eventually to withdraw from Namibia. Included in the settlement was the Cuban commitment to a phased withdrawal of its military forces from Angola by mid-1991.

Those two agreements, signed on 22 December 1988 in New York by Angola, South Africa, and Cuba, also included a pledge that the signatories would not permit their territories to be used "by any state, organization, or person in connection with any acts of war, aggression, or violence against the territorial integrity...of any state of southwestern Africa." This meant that South Africa would be prohibited from aiding UNITA and Angola would remove the ANC's training bases.

All the major parties had been brought to the conclusion that a settlement was better than a prolongation of the fighting. The Soviet Union wanted to disentangle itself from Angola. The administration of US president Ronald Reagan wanted to take the lead in a successful resolution, and its Assistant Secretary of State for African Affairs, Chester A. Crocker, took the lead in the negotiations.

But as settlement in Namibia was moving forward, it proved much harder to bring the Angolan government and UNITA to terms. At a summit at Gbadolite involving 19 African leaders, MPLA Leader José Edvardo dos Santos and Savimbi shook hands publicly and endorsed the "Gbadolite Declaration" (cease-fire and reconciliation plan) on 22 June 1989. But from the start, the terms were disputed and swiftly unraveled. The parties returned to the battlefield.

Yet, the powers began to scale back their support. The relaxation of cold war tensions provided the basis for contacts between the warring parties. Progress moved in fits and starts and in April 1991, Savimbi and dos Santos initialed an agreement that led to the establishment of a UN-supervised cease-fire and a process of national reconciliation.

Tension increased when UNITA took de facto control of several provinces, and its generals were withdrawn from the officially "merged" national army. Fighting broke out in Luanda in October and more than 1,000 were killed in a week. UNITA gained control of 75% of the country. Its refusal to accept UN-brokered cease-fire terms agreed to by the government in May led to a Security Council resolution on 1 June 1993, condemning unanimously UNITA for endangering the peace process and to US recognition of the Angolan government on 19 May. In 1994, it was estimated that 1,000 were dying every day in the fighting.

On 20 November 1994, the Lusaka Protocol was signed, promising a new, if tenuous, era of peace in Angola. The third peace effort between the opposing groups, it was the first to guaran-

tee a share of power to UNITA and the first to be supported by over 6,000 armed UN peacekeepers. Demobilizations of fighters were suspended and renewed as new offensives broke out and were halted. In 1995, the international community imposed sanctions against UNITA, though several governments have violated them, including African countries serving as arms transshipment points. In September 1995, the United States pledged \$190 million to support Angolan reconstruction and development at the Brussels Roundtable.

In June 1997, the government and UNITA found themselves involved on opposite sides of the Zaire civil war (now the Democratic Republic of the Congo—DROC). UNITA supported its ally, President Mobutu Sese Seko, while the government backed Laurent Kabila. Following Kabila's victory in May 1997, and subsequent to the 1998 invasion of DROC by Rwanda and Uganda, dos Santos joined other SADC leaders in providing military support to the Kabila government. By July 1999, all sides at war had signed the Lusaka Accords leading to an eventual withdrawal of most foreign troops by 2003.

In Angola, full-scale war resumed as the government launched offensives in December 1998, and again in March 1999. In February 1999, the UN Security Council voted to end its peacekeeping operations after Secretary-General Kofi Annan declared there was no longer any hope of carrying out the 1994 Lusaka peace agreement. In August 1999, the Office for Coordination of Human Affairs estimated 2.6 million persons were internally displaced in Angola. The following month, Human Rights Watch released a 200-page report detailing how the UN deliberately overlooked evidence showing rearmament and retraining of soldiers by both sides in breach of the 1994 accords. In October 1999, UNITA's main headquarters at Bailundo and Andulo had fallen, and in February 2000, the Fowler report was issued on strengthening UN sanctions against UNITA.

In February 2002, prospects for peace changed dramatically when the army announced that it had killed Savimbi in an attack in southeastern Angola. In addition, the death from illness of Savimbi's second-in-command, General Antonio, further weakened UNITA's military capacity. In March 2002 UNITA commanders issued a joint communiqué with the Angolan army (FAA) confirming a cessation of hostilities and reiterating unequivocal support for a political settlement based on the 1994 Lusaka Peace Accord. A peace accord between the government and UNITA followed in April.

As disarmament, demobilization and reintegration of the armed forces, the repatriation of refugees, and the arduous task of rebuilding the country got underway, dos Santos said he would not seek reelection in the elections scheduled for late 2003–early 2004. However, his departure depended on a successor who could be trusted not to prosecute him for human rights abuses and large-scale diversion of state funds. He may choose a hardliner to succeed him, who will permit dos Santos to run a shadow government. Yet another option for dos Santos would be to remain in power—for one extra term, or for as long as possible. To seek either option, he could cite difficulties arising from Angola's tortuous postwar reconstruction, the demilitarization of society, and the integration of former militias into the national army. The next elections were scheduled for September 2006.

¹³GOVERNMENT

The constitution of 1975, amended in 1976 and 1980, was promulgated and revised by the MPLA. The president of the republic is both chief of state and head of government. He appoints and leads the council of ministers. In 1980, a 223-member National People's Assembly, indirectly elected, replaced the Council of the Revolution as the supreme organ of the state. In January 1987, the Assembly was enlarged to 289 members, and later reduced to 220. In 2006, there were 220 members elected by proportional vote to four-year terms.

A transitional government was established in December 1992 dominated by the MPLA. UNITA held six cabinet posts, and four other parties were also represented. In 1997, the MPLA and UNITA reached an agreement that allowed UNITA to participate in a Government of National Unity and Reconciliation. With the ruling party's approval, UNITA would nominate candidates for four ministerial positions: Trade, Geology and Mines, Health, and Hotels and Tourism. UNITA members would also occupy a number of deputy ministerial, governor, deputy governor, and ambassadorial posts. In early 1997, 70 elected UNITA deputies assumed their seats in the National Assembly, and Jonas Savimbi assumed the role of special advisor to President José Eduardo dos Santos.

The resumption of war in 1998 all but doomed this arrangement, and rendered the National Assembly nominally functional. In reality, it had little independence and did not have oversight over presidential appointments or the ability to initiate legislation. In 1999, dos Santos abolished the post of prime minister, vesting these powers in the director of his own office. He also created a parallel ministry of defense within the presidency.

The civil war officially ended in August 2002, after Jonas Savimbi died in a gun duel with government forces in February and UNITA signed a cease-fire agreement in April. In December 2002, Fernando da Piedade Dias dos Santos Nando was appointed prime minister, though the position had very little real power. Elections were slated for 2006, but they were likely to be constrained by the poor state of roads and railways. A postponement was likely to allow more progress on the clearing of land mines, infrastructure development, and the return and resettlement of refugees.

¹⁴POLITICAL PARTIES

Until 1974, the Portuguese suppressed movements and political parties that stood for self-determination and independence. The three leading political organizations at independence were the Popular Movement for the Liberation of Angola (Movimento Popular de Libertação de Angola—MPLA), founded in 1956; the National Front for the Liberation of Angola (Frente Nacional de Libertação de Angola—FNLA), founded in 1962; and the National Union for the Total Independence of Angola (União Nacional para a Indepêndencia Total de Angola—UNITA), founded in 1966. The victory of the MPLA and Cuban forces brought recognition to the MPLA government by the OAU and by most non-African countries. The MPLA-Workers' Party (MPLA-Partido de Trabalho, or MPLA-PT), a Marxist-Leninist vanguard party, was created in December 1977. UNITA remained in de facto control of part of the country, while the remnants of the FNLA continued

low-level guerrilla activity in the northwest, as did the Front for the Liberation of the Cabinda Enclave.

Some 18 parties and 11 presidential candidates contested the 1992 elections. In the presidential contest, the MPLA's Dos Santos won 49.6% of the presidential vote and UNITA's Savimbi got 40.1%, requiring a runoff. Though international observers considered the elections reasonably free and fair, Savimbi repudiated the results and refused to participate in a second round. The contest was regarded as generally free and fair however; the MPLA won 54% of the votes and 129 seats, while UNITA took 34% of the votes and 70 seats. Also represented were the Angolan Democratic Forum (FDA), the Democratic Renewal Party (PRD), and the Angola Youth Worker, Peasant Alliance Party (PAJOCA). Separatist groups in Cabinda, such as the Frente Nacional de Libertação do Enclave de Cabinda (FLEC) and the National Union for the Liberation of Cabinda (UNLC) did not take part in the national elections. They continue to wage a low-level armed struggle for the independence of oil-rich Cabinda province.

Opposition parties are extremely weak and fractured, many with little apparent influence in the National Assembly. Some—the UNITA Renovada is one example—have formed working relationships with the MPLA. Such arrangements could well strengthen the ruling party's hands vis-a-vis small splinter groups; but they could also create opportunities for new opposition parties to spring up and find their feet. New elections were expected in September 2006.

¹⁵LOCAL GOVERNMENT

Angola consists of 18 provinces. Cabinda is separated from the others. The provinces are divided into districts and communes. The communes are led by commissioners who are appointed by the president on the recommendation of the MPLA-PT.

Provincial legislatures consisting of 55–85 members were created in 1980. In 1986, these legislatures were expanded up to 100 members each. In the 1992 elections, MPLA carried 14 of the provinces to UNITA's four. The civil war severely disrupted the performance of local government, and for many years, severed ties between Luanda and the outlying provinces.

¹⁶JUDICIAL SYSTEM

The legal system is based on Portuguese civil law system and customary law, recently modified to accommodate political pluralism and increased use of free markets. Prior to independence, Portuguese civil and military law was applied by municipal courts, labor courts, ordinary courts, and administrative tribunals; final appeal was to the Metropolitan High Court in Lisbon. A 1978 law declared that people's courts with working class representatives would be courts of first instance. It also made provisions for criminal, police, and labor courts with lay judges whose voices would be equal to those of professional judges.

The judicial system includes municipal and provincial courts at the trial level and a Supreme Court at the appellate level. Municipal court judges are usually laymen. In theory, the Ministry of Justice administers provincial courts located in each of the 18 provincial capitals. The Supreme Court nominates provincial court judges. The judge of the provincial court, along with two laymen, acts as a jury.

In 1991, the constitution was amended to guarantee an independent judiciary. In practice, however, the president appoints the 16 Supreme Court judges for life upon recommendation of an association of magistrates, and he appoints the attorney general. Confirmation by the General Assembly is not required.

Several issues confront the legal system. Many of the seats on the Supreme Court remain vacant, and a Constitutional Court, authorized by law in 1992, has not yet been established. In addition, the courts were crippled by the war and are perceived as ineffective and untrustworthy by the few who have access to it. The system lacks the resources and independence to play an effective role and the legal framework is obsolete. Much of the criminal and commercial code reflects the colonial era with modifications from the Marxist era.

¹⁷ARMED FORCES

Defense responsibilities are vested in the Armed Popular Forces for the Liberation of Angola (Forças Amadas Populares de Libertação de Angola—FAPLA), which as of 2005, had 108,400 active personnel, divided into the Army, Navy, Air Force/Air Defense Force, and territorial troops (a militia). In 2005, FAPLA had a total of 90,000 active personnel of which the Army had 100,000 members, whose major equipment included over 300 main battle tanks, 600 reconnaissance vehicles, over 250 armored infantry fighting vehicles, 170 armored personnel carriers and more than 1,396 artillery pieces. The Navy had an estimated 2,400 personnel whose major naval units consisted of nine patrol/coastal vessels. The Air Force /Air Defense Forces had 6,000 personnel and 90 combat capable aircraft, including 22 fighters, 59 fighter ground attack aircraft and 16 attack helicopters. The defense budget in 2005 totaled \$1.16 billion.

¹⁸INTERNATIONAL COOPERATION

Angola, a United Nations member since 1 December 1976, participates in ECA and all the nonregional specialized agencies such as FAO, IAEA, IMF, ILO, UNESCO, UNIDO, WHO, and IFC; the nation is a member of the WTO (1996) and the World Bank. Angola also participates in the African Development Bank, G-77, the ACP Group, Interpol, the New Partnership for Africa's Development (NEPAD), and the African Union. It is one of 14 countries in the SADC. Angola has observer status in the OAS and CEMA. It is also a participant of COMESA. As a result of offshore oil discoveries in the Gulf of Guinea, Angola has recently strengthened cooperation with Equatorial Guinea and São Tomé and Principe. Angola promotes the revival of the Community of Portuguese-Speaking Countries (CPLP). Angola is part of the Nonaligned Movement. In environmental cooperation, Angola is part of the Convention on Biological Diversity, the Montréal Protocol, MAR-POL, and the UN conventions on the Law of the Sea, Climate Change, and Desertification.

¹⁹ECONOMY

Angola is a potentially rich country of abundant natural resources, a surplus-producing agricultural sector, and a sizable manufacturing potential. This promise has remained unfulfilled due to the effects of the war for independence and a 27-year-long civil war that only ended in April 2002 when the army signed a peace agreement with the UNITA rebels. With the end of the war Angola has be-

gan to score astounding economic growth rates. In 2004 Angola's GDP grew by 12.2% and in 2005 the growth rate was 19.1%. This growth is expected to continue with heavy flow of foreign direct investments into the oil and mining sectors.

Having both temperate and tropical zones, Angola had the potential for producing a wide variety of agricultural products. Prior to the outbreak of hostilities, Angola produced major surpluses of coffee, sisal, cotton, and maize. Cassava was the staple food crop and the leader, though consumed almost entirely domestically, in terms of volume of agricultural output. The civil war resulted in famine conditions in many parts of Angola, especially during the 1990s. Although the civil war ended in 2002, farmers have been reluctant to return to their farms, and the country is littered with land mines. As such, food must be imported.

Petroleum production and diamond mining have led Angola's industrial sector. Economists estimated that Angola's alluvial reserves of diamonds totaled between 40 and 130 million carats. In addition, there were untapped diamond reserves in volcanic pipes called kimberlites. Angola's six known kimberlite pipes, among the ten largest on earth, held an estimated 180 million carats worth several billion dollars. Diamond production (official and unofficial) was estimated to be worth \$1 billion per year in 2002.

The petroleum sector benefited from major investments, totaling over \$2 billion since 1987, and from a relative immunity from the civil war. Producing around 980,000 barrels a day in 2004, up from 950,000 barrels a day in 2002, Angola was the second-largest oil producer in sub-Saharan Africa. Crude oil accounted for 90% of total exports, more than 80% of government revenues, and 45% of the country's GDP. Known recoverable reserves were estimated to total several billion barrels, but Angola was not a member of OPEC at the time. In 2000, Angola was one of three countries to receive the largest amount of global and US foreign investment to the sub-Saharan region (the other two were Nigeria and South Africa). Inflation, always a problem, ran at approximately 44% in 2004 down from a high of 150% in 2001. The IMF was critical of the government's economic policy on a number of aspects, such as persistent opacity and uncertainty in the government's accounts, lack of progress on structural reforms, failure to implement policies to deal with systematically with poverty, and corruption in the management of oil revenues. The IMF recommended a slate of reforms, such as increasing foreign exchange reserves and encouraging a more transparent accounting of government spending. In 2005 the IMF gave some credit to the government's handling of the economy, particularly the sustained progress in lowering inflation and improved transparency in government financial accounting.

²⁰INCOME

The US Central Intelligence Agency (CIA) reports that in 2005 Angola's gross domestic product (GDP) was estimated at \$27.7 billion. The CIA defines GDP as the value of all final goods and services produced within a nation in a given year and computed on the basis of purchasing power parity (PPP) rather than value as measured on the basis of the rate of exchange based on current dollars. The per capita GDP was estimated at \$2,500. The annual growth rate of GDP was estimated at 14.1%. It was estimated that

agriculture accounted for 8% of GDP, industry 67%, and services 25%.

Foreign aid receipts amounted to \$499 million or about \$37 per capita and accounted for approximately 4.6% of the gross national income (GNI).

The World Bank reports that in 1990 household consumption in Angola totaled \$3.67 billion or about \$272 per capita based on a GDP of \$13.8 billion, measured in current dollars rather than PPP. Household consumption includes expenditures of individuals, households, and nongovernmental organizations on goods and services, excluding purchases of dwellings. It was estimated that for the period 1980 to 1990 household consumption grew at an average annual rate of -0.1%. It was estimated that in 2003 about 70% of the population had incomes below the poverty line.

²¹LABOR

In 2005, the Angolan workforce was estimated at 5.58 million. As of 2003, around 85% of the workforce was still engaged in agriculture, while the industry and services sectors together accounted for the remaining 15%. More recent employment figures are not currently available. In 2001, it was estimated that more than half of the population was unemployed or underemployed.

The 1991 constitution recognizes the right for Angolans to form unions, bargain collectively, and to strike. However, these rights are not respected in practice. While strikes are permitted by law, lockouts and the occupation of places of employment by workers are prohibited. Non-striking workers are also protected under the law. Armed forces personnel, firefighters, prison workers and police are prohibited from striking. Compulsory labor by children is also prohibited.

The government has established a 40-hour workweek, along with minimum health and safety standards, including 26 hours of rest per week. However, inadequate resources have prevented the government from enforcing these standards. The minimum working age is 14, but the government has been unable to enforce this standard. Although the legal minimum wage in 2005 was \$60 per month, most wage earners must hold a second job, or rely on the informal economy, subsistance agriculture, or income from abroad in order to survive.

²²AGRICULTURE

Agriculture has long been the backbone of the Angolan economy. Even though an abundance of arable land is available, only about 2.6% is cultivated. Agriculture engages about 85% of the population but accounts for 9% of GDP. Diverse climatic conditions favor a wide variety of crops, and there is also considerable irrigation potential. Coffee, primarily of the robust variety, at one time made Angola the world's fourth-largest producer, but during the civil war almost all the main plantations were abandoned, and crop disease set in. Moreover, the widespread use of landmines has discouraged farmers from venturing into their fields.

Marketed cash crops in 2004 included 1,250 tons of coffee (down from 225,000 tons in 1972), 4,400 tons of cotton (48,000 in 1972), and 500 tons of sisal. The principal food crops are cassava, with an estimated 5,600,000 tons in 2004, corn, 510,000 tons, and sweet potatoes, 430,000 tons. Other 2004 estimated yields included bananas, 300,000 tons; citrus fruits, 78,000 tons; millet, 96,000 tons;

dry beans, 66,000 tons; potatoes, 27,000 tons; sugar cane, 360,000 tons; rice, 16,000 tons; and peanuts (in shell), 30,000 tons.

²³ANIMAL HUSBANDRY

Lack of a pastoral tradition among northern Angolans, abundance of the tsetse fly in many regions, and the poor quality of natural pastures are some of the factors most frequently cited to explain the lag in animal husbandry in Portuguese Angola. What little there was of the livestock industry was virtually destroyed in the 1975–76 civil war.

Estimated livestock in 2004 included cattle, 4,150,000 head; goats, 2,050,000; hogs, 780,000; and sheep, 340,000. There were 6.8 million chickens. Livestock products included an estimated 85,000 tons of beef and veal and 195,000 tons of milk in 2004. Honey production totaled 23,000 tons in 2004 from 1.1 million beehives.

²⁴FISHING

Fresh fish, fishmeal, dried fish, and fish oil are produced for the domestic market and for export. During 1975–76, some of the processing plants were destroyed, and most of the modern fishing boats departed with refugees. In 2003, the Angolan catch was 211,539 tons (up from 122,781 tons in 1995), 95% from marine fishing. Exports of fish products in 2003 totaled \$8.9 million. Some of the Spanish, Japanese, and Italian vessels fishing under license also pay in kind. About 13% of the 2003 catch consisted of cunene horse mackerel.

²⁵FORESTRY

About 18.4% of the country is classified as forest and woodland. Angola's large timber resources include the great Maiombe tropical rain forest in Cabinda. In addition, eucalyptus, pine, and cypress plantations cover 140,000 hectares (346,000 acres). In 2003, roundwood production was estimated at 4,518,000 cu m, and exports amounted to 1,000 cu m.

²⁶MINING

Diamonds are an important source of revenues to Angola, and are only second to petroleum. Petroleum accounted for more than 90% of exports by value (\$7.56 billion) while diamonds followed at \$638 million or 7.6% of the value of exports in 2002. Official reported diamond production in 2003 was 5 million carats, up from 5.022 million carats in 2002. However, that total does not include smuggled production. Sociedade Miniera de Catoca Ltd (SMC) is Angola's leading producer of diamonds, with an annual production of around 2.8 million carats from its Catoca kimberlite pipe. Reserves in the Catoca kimberlite were estimated to be at 189.3 million carats. SMC is a joint venture of Empressa Nacional de Diamantes de Angola (Endiama), the state-owned diamond mining company and the Joint Stock Company Almazy Rossii-Sakha (Russia), Odebrecht Mining Services Inc. (Brazil), and the Leviev Group (Israel).

Large iron ore deposits have been discovered in many areas. The deposits at Kassinga, with an estimated reserve of one billion tons of high-grade hematite iron ore, annually yielded millions of tons of ore exports before the civil war halted mining in 1975. Ferrangol, the state iron ore mining company, produced a slight quantity of ore in 1988; it has shown no output since. The mines

in Lunda Norte and Lunda Sul provinces, previously controlled by UNITA rebel forces, were opened to foreign companies for exploration and development in 1996, and an Endiama-De Beers venture announced the discovery of 17 new kimberlites there in 2000. These areas contributed about \$400 million to the annual \$1.1 billion value of diamond production. SDM, an Endiama-Australian-Odebrecht venture formed in 1995 to mine alluvial diamonds in the Cuango River Valley, near Luzamba, produced 210,000 carats of high-quality diamonds in 2000 and 185,000 carats in 1999. Other such ventures saw their operations frequently suspended because of security problems. A feasibility study of the proposed Camafuca kimberlite estimated 23.24 million carats of diamonds valued at \$109 per carat.

Salt production has remained steady at an estimated 30,000 metric tons annually from 1999 through 2003. Clay, granite, marble, and crushed stone were also reportedly mined throughout the country. The country is also rich in nickel, platinum-group metals, magnetite, copper, phosphates, gypsum, uranium, gold, asphalt, and feldspar, but areas have been off-limits to exploration during the civil war.

²⁷ENERGY AND POWER

Angola has extensive hydroelectric power resources that far exceed its present needs. The Cambambe Dam, on the Cuanza River, provides Luanda's industries with cheap power. Two dams on the Catumbela River produce power for the Lobito and Benguela areas. Matala Dam in southern Cunene provides power to Lubango and Namibe. The Ruacaná Falls Dam, near the Namibian border, was completed in the late 1970s, but the power station is in Namibia. A 52 million kW hydroelectric station on the Cuanza River at Kapanda was tentatively scheduled to have begun production in early 2003. As of late 2002, only three of the country's six dams (Cambambe, Biopo, and Matala) were operational; \$200 million has been allocated to repair the remaining dams, which suffered major damage in the civil war. In 2002, electricity generation was 1.728 billion kWh, of which 34.5% came from fossil fuels and 65.5% from hydropower. In the same year, consumption of electricity totaled 1.607 billion kWh. Total capacity in 2002 was 0.635 million kW.

Crude oil, in the production of which Angola ranks second in sub-Saharan Africa, has been Angola's chief export since 1973; it is also the leading source of government revenue, accounting for \$2.9 billion in exports in 1994, or 95% of the total. As of end 2004, Angola had proven oil reserves of 8.8 billion barrels. Oil reserves are along the Atlantic coast, mostly offshore Cabinda and the northern border area between Quinzau and Soyo. In 1999, several oil companies were engaged in production, of which the largest was a subsidiary of Chevron, Cabinda Gulf Oil Company. This firm has a 49/51% participation agreement with Sonangol, the state oil company. Other firms included Fina Petróleos de Angola (a Belgian subsidiary), Elf Aquitaine, and Texaco. In 2004, crude oil production averaged 991,000 barrels per day. ExxonMobil subsidiary Esso began development of a section of the Xikomba offshore oilfield in August 2002. Development was planned for a new 200,000 barrel per day refinery in the city of Lobito, on the coast.

Gross natural gas production totaled 296.65 billion cu ft in 2002. Total natural gas reserves were estimated at 45 billion cu m (1.6 trillion cu ft) as of 2002. Domestic demand for refined petro-

leum products is expected to increase as the economy gradually rebuilds following the end of the civil war. As of 2002, Sonangol and Chevron Texaco had joined forces in a \$2 billion project to develop liquefied natural gas from natural gas in Angola's offshore fields. Production was slated to begin in 2007.

²⁸INDUSTRY

In its pre-1975 prime, the Angolan industrial sector centered on petroleum refining and machinery, construction inputs, food processing, electrical products, chemicals, steel, and vehicle assembly. As a consequence of the civil war, Angola's industrial sector started operating at a fraction of prewar levels.

Industrial production during the 1990s included food processing and the production of textiles, soap, shoes, matches, paint, plastic bottles, and glues. In 1993, industrial production also included 9,000 tons of crude steel, 250,000 tons of cement, and 9 million barrels of refined petroleum products. Heavy industry for that year (cement, steel, oil refining, vehicle assembly, and tire production) accounted for about 15% of Angola's manufacturing output. Angola is now an importer of machinery, vehicles, and spare parts.

Angola is the second-largest oil producer in sub-Saharan Africa, behind Nigeria. In 2004, the petroleum industry accounted for about half of the GDP and over 90% of export revenues. Sonangol is the state-owned oil company, which controls exploration and production, although foreign companies participate in joint ventures and production sharing agreements. Oil production was expected to surpass 1 million barrels per day in 2003 but this target had not been achieved by 2004. However, with the coming online of new oil drilling platforms such as the Kizomba B platform owned by ExxonMobil and the Dalia platform owned by Total, the 1 million barrels per day should be surpassed in 2006. It is expected that by 2007 Angola will be producing 2 million barrels per day. Angola has one oil refinery in Luanda, with a crude oil processing capacity of 39,000 barrels per day, but is planning to build a 200,000-barrels per day refinery in Lobito. Angolan oil exports to Asia are growing, and China's oil imports from Angola grew by more than 400% in 2001. The government stated in 2003 that foreign oil companies would invest \$25 billion in Angola over a five-year period, by building offshore production ships and a liquefied natural gas plant, among other projects. Many of these investments, such as ExxonMobil's Kizomba B have already begun to produce oil.

The diamond mining industry also plays an important role in Angola's economy, but during the 27-year-old civil war, many of the gemstones had been sold on the black market and were referred to as "conflict diamonds" because the parties in the civil war used the sale of them to fund their military campaigns. Since the civil war ended in 2002, Angola began to restructure its diamond sector. The government in 2003 ended the four-year-old monopoly of the state-controlled diamond marketing company, Ascorp, which was controlled by the state diamond company Endiama. Ascorp now competes with other private companies to buy diamonds from miners and small producers. The government also planned to build a new diamond cutting factory, to create an industry of diamond cutting in Angola.

The Economist Intelligence Unit, quoting a new report published in June 2005 by a Canadian nongovernmental group, Part-

nership Africa Canada, highlighted the fact that, although some \$900 million-worth of diamonds will be mined in 2005, relatively little of the revenue will be spent on development in the diamond areas or will benefit the poor. The report said that 145 diamond licenses had been granted in 2004, often through nontransparent processes, of which nine were already operational, around ten were in the process of starting up and the remainder were vacant and were steadily being recolonised by *garimpeiros* (artisanal miners). The report also highlighted a number of problem areas in the sector, saying that transparency is lacking not only in published tax data but also in the 10% revenue allocation due to the diamond-producing provinces.

²⁹SCIENCE AND TECHNOLOGY

Security considerations and a severe shortage of skilled personnel have limited Angola's development of its extensive mineral reserves and abundant fertile land. Angola's research institutes include the Cotton Scientific Research Center in Catete, the Agronomic Research Institute in Huambo (founded in 1962), the Institute for Veterinary Research in Lubango (founded in 1965), the Angola Medical Research Institute in Luanda (Founded in 1955), and the Angolan Directorate of Geological and Mining Services in Luanda (founded in 1914). The University Agostinho Neto (founded in 1963) has faculties of sciences, agriculture, medicine, and engineering, and the National Center of Scientific Investigation. In 1987–97, science and engineering students accounted for 24% of college and university enrollments. The National Museum of Natural History and the National Anthropology Museum are located in Luanda.

³⁰DOMESTIC TRADE

Practically all domestic trade was in Portuguese hands before independence, when state people's stores and consumer cooperatives were established in the cities. Over half of Angolan consumer goods were still imported from Portugal in 1998. The Angolan domestic economy faced sporadic fighting during the late 1990s despite the 1994 peace accord, inhibiting domestic commerce. The rural population was displaced—first by the war for independence that started in 1961, and then by the civil war that started after independence was gained in 1975—and has not been able to fully return to agricultural production. Imports were strictly controlled due to a lack of foreign exchange, and barter was common. Though a privatization program has been in effect, there are very few groups or individuals in the private sector with the finances and/or administrative abilities to purchase and effectively run larger public corporations.

³¹FOREIGN TRADE

Crude petroleum and products top the commodities export list for Angola (89%), while only accounting for a small percentage of the world's exportation. Diamonds and other precious and semiprecious stones are the second-largest export, and shellfish exports follow. A small amount of natural and manufactured gas is also exported from Angola. As of 1999, the United States was buying up to 75% of Angola's crude oil production. Since then China has entered the picture as a second major trading partner for Angola.

Balance of Payments – Angola (2002) (In millions of US dollars)				
Current Account		-150.1		
Balance on goods	4,567.8			
Imports	-3,760.1			
Exports	8,327.9			
Balance on services	-3,115.2			
Balance on income	-1,634.6			
Current transfers	32.0			
Capital Account		18.3		
Financial Account		-356.7		
Direct investment abroad	-28.7			
Direct investment in Angola	1,672.1			
Portfolio investment assets				
Portfolio investment liabilities				
Financial derivatives				
Other investment assets	-1,321.0			
Other investment liabilities	-679.1			
Net Errors and Omissions		150.5		
Reserves and Related Items		356.3		
() data not available or not signific	ant.			
SOURCE: Balance of Payment Statist International Monetary Fund, 2004.		DC:		

In 2004, the United States bought 40% of Angola's crude oil while China bought 30%, Taiwan 8%, and France 7%.

³²BALANCE OF PAYMENTS

Oil exports produced substantial trade surpluses during the late 1970s and early 1980s. Despite this positive cash flow, Angola in 1979 began to request lines of credit in order to finance its reconstruction projects. By 1991 the government's economic policies encouraged neither private investment or non-oil exports. Furthermore, poor monetary policy created price distortions, which exacerbated a trade deficit and rapidly diminished agricultural exports. The results of the end of the 27-year-old civil war in 2002 on trade had yet to be assessed as of 2005.

The US Central Intelligence Agency (CIA) reported that in 2004 the purchasing power parity of Angola's exports was \$12.8 billion while imports totaled \$4.9 billion resulting in a trade surplus of \$7.9 billion. With high prices of crude oil, the Economist Intelligence Unit predicts sustained trade surpluses in the near future.

33BANKING AND SECURITIES

In 1976, the government nationalized the two major banks, the Bank of Angola and the Commercial Bank of Angola (renamed the People's Bank of Angola). The Bank of Angola became the central bank, renamed the National Bank of Angola (Banco National de Angola-BNA). In 1996, this bank transferred its commercial accounts to the Caixa de Credito Agro-Pecuaria e Pescas (CAP) in order to function more as a regulatory organization for other state-owned banks. CAP, established in 1991, was owned by the Ministry of Finance and used to finance government activities. It has had liquidity problems in recent years, making it unable to clear checks at times, so some businesses refuse to accept CAP checks.

Banco de Comercio e Industria (The Bank of Commercial and Industrial Commerce-BCI) was a semiprivate bank, but was oc-

casionally restricted to government financing. The government owns about 40% of the BCI's shares.

The opening in mid-November 1996 of the Banco Africano de Investimento (BAI) was Angola's first private bank launched since it gained independence in 1975, and Angola's only investment bank. Other major banks included Banco de Poupanca e Credito (BPC), serving primarily the trade sector and construction; and Banco Fomento Exterior and Banco Totta e Azores, both Portuguese commercial banks.

The International Monetary Fund reports that in 2001, currency and demand deposits—an aggregate commonly known as M1—were equal to \$648.2 million. In that same year, M2—an aggregate equal to M1 plus savings deposits, small time deposits, and money market mutual funds—was \$1.9 billion. The discount rate, the interest rate at which the central bank lends to financial institutions in the short term, was 150%.

There were no securities exchanges in 2000.

³⁴INSURANCE

The conflicts that began in the mid-1970s greatly shook the insurance industry, which was nationalized in 1978. At that time, the National Insurance and Reinsurance Co. of Angola was created. All private company policies were declared null and void except for life insurance.

³⁵PUBLIC FINANCE

Liberal monetary policies financed large public sector deficits, which led to high inflation and price distortions. Military expenditures consumed an enormous portion of the national budget. Since the 1970s, Angola has relied heavily on oil exports for revenue. However, revenues from oil sales went down as the result of a fall in the international price of oil in the late 1990s. Until 1991, Angola had a Soviet-style, centrally planned economy. The government planned privatization for the 1990s, but most companies remain state-run as of 2000, including the major energy companies and the diamond distributor.

The US Central Intelligence Agency (CIA) estimated that in 2005 Angola's central government took in revenues of approximately \$8.5 billion and had expenditures of \$10 billion. Revenues minus expenditures totaled approximately -\$1.5 billion. Public debt in 2005 amounted to 40.9% of GDP. Total external debt was \$9.879 billion.

³⁶TAXATION

The ordinary corporate tax is 35%, with a reduced rate of 20% for agricultural and forestry enterprises. Various corporate tax exemptions and reductions, and exemptions from real estate taxes on land and buildings are offered by the government as investment incentives.

Income tax for individuals ranges from 1–40% for employees, and 3–60% for self-employed professionals. Also levied are inheritance and gift taxes, and a payroll tax for social security.

The main indirect tax is a manufacturer's sales tax with rates ranging from 5–50% on 100 listed products.

³⁷CUSTOMS AND DUTIES

Both specific and ad valorem duties are levied; but, as a member of the World Trade Organization, Angola is reviewing the

need for reductions in tariffs and nontariff barriers. Specific duties are assessed by weight. Additional taxes are levied on luxury items and preferential treatment is accorded to goods from Portugal, Mozambique, Guinea-Bissau, Cape Verde, and São Tomé and Princípe. All imports require a license and are handled by one of several state companies. Most exports are similarly handled by state agencies.

³⁸FOREIGN INVESTMENT

In spite of the civil war and the socialist legacy, sizable investments in the petroleum sector were made during the 1990s. In 1994, Texaco announced plans for a five-year, \$600 million investment in its Angolan oil exploration and production efforts aimed at increasing the company's Angolan oil output by 50%. Approximately 15 foreign companies, including Chevron, Texaco, ExxonMobil, and Occidental, had invested more than \$8 billion in Angola as of 1997. Elf Oil and Chevron both had major investments underway. In 1999, the Angolan government issued three new licenses to oil drilling companies in order to conduct exploration in ultra-deep water. By 2005, ExxonMobil's Kizomba B deep water platform had begun the production of oil. Total was also in the process of completing its Dalia platform and other oil companies were in the process of construction of new platforms.

Countering the illegal trade in diamonds, De Beers, in a 1991 agreement with the government diamond company Endiama, invested in new diamond exploration. A UN sanction on the purchase of black market diamonds has been hard to enforce and corruption in the diamond business continued as of 2005.

In spite of a 27-year civil war (1975 to 2002), an investment climate characterized by corruption, ineffective governance, arbitrary decision making, a deteriorating infrastructure, kidnappings for ransom targeted at foreigners in the Cabinda enclave, socialist suspicions about free markets, openly solicited bribes, no capital market or stock exchange, scarce skilled labor, and scarcer foreign exchange, Angola ranked second in the world in 2000 (after Lesotho) in foreign investment as a percent of GDP. The statistic is a result of both Angola's small economy and substantial investments in its oil sector that continued despite the civil war. With the war over and a semblance of peace and normalcy back to Angola, more investments should be forthcoming both in the oil and gas industries as well as the diamond mining sector.

On the basis of joint ventures (JVs) or production sharing contracts (PSCs), at least \$8 billion (\$1 billion a year average) was invested by foreign oil companies from 1990 to 1997 with the state oil company, Sonangol, which dominates both upstream and downstream operations. The main foreign operators upstream were Energy Africa (South Africa), Agip (Italy; now ENI-Agip), Elf (France; now TotalFinaElf), Chevron and Texaco (United States; now ChevronTexaco). About 30 other foreign companies have substantial interests in upstream enterprises. Petrofina of Belgium is both a major producer and a major downstream partner with Sonangol. Downstream operations are hampered by poor infrastructure and a small domestic market.

From 1998 to 2001, reported foreign direct investment (FDI) totaled about \$5.6 billion, averaging about \$1.2 billion a year from 1997 to 2001. This performance was driven by giant class offshore discoveries, particularly in 1999 when FDI peaked at close to \$2.5 billion. Between 2000 and 2004 annual FDI flows averaged \$2.05

billion with a peak in 2003 of \$3.5 billion. With a combination of Diamond and oil reserves, Angola is expected to become one of the largest destination for FDI inflows in Africa.

FDI outflows are insignificant. FDI inward stock grew steadily from \$1 billion in 1990 to \$2.9 billion in 1995, and in 2002 it rose to \$11.4 billion. In 1999, the Angolan government issued three new licenses to oil drilling companies in order to conduct exploration in deep-water, including ExxonMobil, the major investor in the offshore Kizomba field that began operations in August 2002. The only substantial FDI outside the oil sector before 2002 was a \$36 million Coca-Cola bottling plant in 2000, 45% of which was bought in 2001 by SAB Miller of South Africa, which in 2003 was considering adding a brewery.

Before the peace accords of April 2002, there had been three other peace agreements, starting with the Lusaka Protocol of 1994, which had had virtually no effect. However, with the death of UNITA leader, Jonas Savimbi, in February 2002, Angola finally seemed to be able to move past the civil war. In September 2002, IDAS Resources, a subsidiary of London-based American Mineral Fields, Ltd., was granted the first clearance for diamond mining in 27 years. Under the contract, IDAS holds 51%; the state diamond company Endiama, 36%; and private investors 13%.

A 1991 agreement between Endiama and De Beers for diamond exploration was moribund because the territory was under the control of UNITA, which used smuggled diamonds to finance its operations. In 1998 the UN Security Council imposed an embargo on diamonds from areas controlled by UNITA. A report in 2000 implicated De Beers in the purchase of "blood diamonds," prompting the company to alter its policy of buying up diamonds to uphold the world price to a world certification system. In 2000, Angola set up ASCORP, a state-controlled company in partnership with Lev Leviev (Russian/Israeli diamond manufacturer), and established a monopoly on certified diamond buying. De Beers' plans to build a \$30 million diamond processing facility in Luanda did not come to fruition, but in April 2003 the newly established National Private Investment Agency (ANIP) announced it was seeking funding for a diamond cutting and polishing factory in Luanda.

Before peace in 2002, the foreign investment regime as laid out in the foreign investment law of 1994 and administered by the Foreign Investment Institute (IIE) stood little chance of implementation. In February 2003, a new law on private investment and a companion law on tax incentives for private capital were passed, forming a new agency, the National Private Investment Agency (ANIP), for their implementation. As under the old regime, foreign companies are guaranteed national treatment, the right to repatriate profits, and the right to indemnification for property nationalized or expropriated. Added are incentives for private investment and provisions for streamlining the approval process. New investments receive up to 15 years exemption from industrial taxes and smaller investments, \$50,000 to \$250,000, are exempted from all customs duties. By law, approval requests for investments less than \$5 million must be processed in 15 days and requests for larger investments, in 30 days. Despite the reforms, serious obstacles remain: poor infrastructure, a small market, single-entry visas, and registration costs that range from \$20,000 to \$60,000 for foreign corporations.

³⁹ECONOMIC DEVELOPMENT

In March 2003, the South Africa-Angola Chamber of Commerce (SAACC) was established with the potential of channeling considerable investment from South Africa. In 2003, major South African investors included the construction company Grinaker-LTA, Investec Bank, Securicor Gray and the Shoprite Supermarket chain. In May 2003, TotalFinaElf announced a major offshore oil discovery and awarded contracts totaling \$780 million to the French oil services company, Technip, for its development. Since then to 2005, a number of other partnerships have also been announced, which should see a large increase in diamond prospecting. For example in 2005 De Beers signed a prospecting agreement. On 22 June 2005, Russia's Technopromexport signed a \$112 million contract to build a new, 260-MW generating unit at the Capanda dam near the northern town of Malange. The project will be financed with a ten-year, \$225 million loan from a consortium of Russian banks, led by the Russian Regional Unified Bank. As well as this contract, two other contracts relating to the supply of equipment and the completion of civil engineering works have been signed with Brazil's Odebrecht. By 2005 the government of Angola was involved in diversifying the economy by continued attraction of foreign investors to partner with local private firms and government owned companies.

With the exception of the petroleum industry and possibly the fishing industry, economic development in Angola depended upon a political settlement of the civil war, which came in 2002. The diamond industry was no exception to this rule. In 1997, the Angolan state diamond enterprise, Endiama, provided for the establishment of a UNITA-backed mining company, SGM. Although the government initially granted SGM the right to prospect, UNITA claimed that the government was attempting to gain control over its mining operations. The continuation of the Angolan civil war began shortly thereafter (1998), with diamonds acting as the UNITA rebels' main source of income. The termination of the UN mission to Angola in early 1999 spelled disaster for any form of economic growth during the following years.

In 2000, Angola entered into a Staff-Monitored Program (SMP) with the International Monetary Fund (IMF). Although the program lapsed in 2001, the IMF remained engaged in the country. The World Bank prepared a Transitional Support Strategy (TSS) as a short- to medium-term plan for involvement in Angola. In 2002, the IMF reported that \$900 million had disappeared from government finances in 2001. That amount was greater than the value of humanitarian assistance sent to Angola in 2002. In all, over \$4 billion was unaccounted for from 1997–2005. These difficulties notwithstanding, the IMF in 2005 concluded that oil and diamonds will continue to form the backbone of Angola's economy for the unforeseeable future.

⁴⁰SOCIAL DEVELOPMENT

Until recently, social services for Africans were almost entirely the responsibility of the various tribal groups. The Roman Catholic Church also played an integral part in the administration of welfare, health, and educational programs. A number of international

nongovernmental organizations have also gotten involved, particularly in the provision of health care.

Although women's rights are protected in the constitution, in practice there is discrimination in the workplace and in the home, and most women hold low-paid jobs. Spousal abuse against women is widespread. Credible evidence suggests that the majority of homicides against women were a result of a domestic dispute. Women and children are also at high risk for mutilation from land mines, due to foraging in the fields for food and firewood. Children are recruited to fight in both the government and UNITA forces. There were an estimated 1,500 children living on the street in Luanda in 2004, many of them engaging in prostitution. Angola's government has a poor human rights record. Security forces have reportedly been responsible for torture, beatings, rapes, and disappearances and prison conditions are life-threatening.

⁴¹HEALTH

Angola lies in the yellow fever endemic zone. Cholera incidence is high. Only a small fraction of the population receives even rudimentary medical attention. As of 2004, the ratio of physicians per population was estimated at 7.7 per 100,000 people. In 2005, average life expectancy was estimated at only 38.43 years, one of the lowest in the world. That year infant mortality was estimated at 187.49 per 1,000 live births, the highest in the world. The incidence of tuberculosis in 1999 was 271 per 100,000 people. Immunization rates for one-year-old children in 1999 were estimated at 22% for diphtheria, pertussis, and tetanus and 46% for measles. Malnutrition affected an estimated 53% of children under five years of age as of 1999. From 1975 to 1992, there were 300,000 civil war-related deaths. The overall death rate was estimated at 24 per 1,000 in 2002. The HIV/AIDS prevalence was 3.90 per 100 adults in 2003. As of 2004, there were approximately 240,000 people living with HIV/AIDS in the country. There were an estimated 21,000 deaths from AIDS in 2003.

In 2000, 38% of the population had access to safe drinking water and 44% had adequate sanitation.

⁴²HOUSING

Decades of war and lack of appropriate economic and legal reforms have posed a serious housing problem in Angola. During the war for independence, a majority of the Portuguese residents abandoned homes that were then confiscated by the government. In fact, all urban land is considered to be property of the State. But management and administration of dwellings is under the control of provincial governments and leasing or other housing and property regulations are ambiguous or nonexistent. As a result, a UN report indicated that about 90% of urban residents live in settlements without a clearly defined legal status.

Most people live in multi-family dwellings that were constructed in the 1960s and have since deteriorated to the point that basic utilities are limited or unavailable. Housing shortages have led to urban slum developments. These are most prominent in Luanda, where about four million people are living in a city designed for about 700,000.

Over the years, the government has made some efforts to ease the situation. The most recent has included government-sponsored housing construction projects. In April 2003, 331 houses were completed in Kilamba-Kiaxi. At least 65 of them were given to government employees and other civil servants.

⁴³EDUCATION

In 1999 the adult illiteracy rate was estimated at 42%. Education is compulsory for children between the ages of six and ten. As of 2001, the basic educational program consisted of a primary education system lasting for six years and a secondary education system divided into two cycles of three years each. There are also three-year vocational and four-year technical programs available for secondary students. In 2000, about 61% of eligible children were enrolled in primary school. Similar figures for secondary students were unavailable. The pupil to teacher ratio for primary school was at about 42:1 in 2003. The ratio for secondary school was about 18:1.

While Portuguese was the language of instruction in earlier times, the vernacular is more commonly used now. The academic year runs from October to July. The Ministry of Education oversees the national public programs. The government spends and estimated 2.8% of the GDP on education.

The University Agostinho Neto in Luanda was established in 1963 and has a faculty for science, engineering, law, medicine, economics, and agriculture. In 2001, all higher-level institutions had about 8,000 students and 800 faculty members.

⁴⁴LIBRARIES AND MUSEUMS

The National Library of Angola, founded in Luanda in 1969, had 84,000 volumes in 2002 and the library of the University of Luanda (1963) had 75,000 volumes. The Municipal Library in Luanda has more than 30,000 volumes. Additional libraries of note are the Geological and Mining Services Directorate Library (1914) in Luanda (40,000 volumes) and the National Historical Center Library (1982) with 12,000 volumes located in Luanda.

The Angola Museum (which contains Angola's historical archives), the Coffee Museum, Museum of Geology, National Museum of Natural History, National Museum of Archaeology, Central Museum of the Armed Forces, and National Museum of Anthropology are all located in Luanda. There are regional museums in Namibe, Huambo, Lobito, Lumbango, and Uíge. The Museum of Chitato, located in Dundo, houses a distinctive ethnographic collection featuring the art of the local Chokue people, recordings of local folk music, and a photographic collection dating to the 1880s. The Municipal Museum of New Lisbon houses a collection of traditional and modern African sculpture. Elinga Teatro is gaining popularity as a modern urban art gallery and theater in Mutamba.

⁴⁵MEDIA

Telephone service is primarily limited to government and business use. In 2003, there were an estimated seven mainline telephones for every 1,000 people; about 240,300 people were on a waiting list for telephone service installation. The same year, there were approximately nine mobile phones in use for every 1,000 people.

Most of the media is controlled by the state. Rádio Nacional de Angola broadcasts in Portuguese, English, French, Spanish, and major local languages; government-owned, it is the only station with the capacity to broadcast nationwide. In 2004, there were five commercial radio stations, including the Catholic Church's Ra-

dio Ecclesia and Radio Lac Luanda. The primary news agency is the Angola Press. The only television station was the government Angola Public Television (TPA), which broadcasts in Luanda and most provincial capitals. In 2003, there were an estimated 78 radios and 52 television sets for every 1,000 people.

In 2005, the only national daily newspaper was the government-owned *Jornal de Angola* (circulation in 2000 was 41,000). There were at least seven private weekly publications with circulation in the low thousands.

In 2003 the country had about 17 Internet hosts. The same year, there were 1.9 personal computers for every 1,000 people and 3 of every 1,000 people had access to the Internet.

Though a constitution provides for basic freedom of speech and press, the government is said to restrict these freedoms in practice. Journalists are intimidated into practicing self-censorship, and the government tightly restricts the main newspapers, television stations, and radio broadcasts.

⁴⁶ORGANIZATIONS

Organizations established by the MPLA include the Organization of Angolan Women, the Medical Assistance Service, and the Centers for Revolutionary Instruction. There are professional associations for a variety of fields.

The Angolan National Youth Council, founded in 1991, serves as a major nongovernmental organization representing the opinions and concerns of the nation's youth. The Association of Students of Higher Education (AEES: Associazao dos Estudiantes de Educacao Superior) and the National Union of Angolan Students (UNEA) have been major student movements. A scouting organization (Associação de Escuteros de Angola) is also present. There are branches of the YMCA and YWCA present. There are a few sports associations.

Angolan Action For Development (A.A.D.), the Angolan Women's Organization, and the League Of Angolan Women (LIMA) are groups focusing on the political, social, and developmental issues and concerns of women. There are associations for professional women in the fields of journalism, law, and law enforcement.

Africare—Angola provides aid to the rural population. The ACM - YMCA of Kuanza Sul offers assistance to displaced persons within the country. There are active chapters of the Red Cross, Caritas, and UNICEF.

⁴⁷TOURISM, TRAVEL, AND RECREATION

Tourism was an important activity until 1972, when the guerrilla war and the subsequent civil war led to a precipitous drop in the number of tourists and hence of tourist revenues. Throughout

the late 1990s, a yo-yo effect seemed to hit the tourist industry. In 1996, only about 21,000 visitors came to the country. In 1997, the number jumped to 45,000 and increased to 52,000 the following year. In 2003, the number of visitors again jumped to 106,625. Tourism receipts totaled approximately \$71 million. A valid passport, visa, and International Certificate of Vaccination against yellow fever and cholera are required.

The US Department of State estimated the daily cost of staying in Luanda at \$289 in 2005. Staying in rural areas would cost much less.

⁴⁸FAMOUS ANGOLANS

António Agostinho Neto (1922–79), a poet and physician who served as the president of MPLA (1962–79) and president of Angola (1975–79), was Angola's dominant political figure. José Eduardo dos Santos (b.1942) succeeded Neto in both these posts. Jonas Malheiro Savimbi (1934–2002), the son of a pastor, founded UNITA in 1966.

⁴⁹DEPENDENCIES

Angola has no territories or colonies.

⁵⁰BIBLIOGRAPHY

Brittain, Victoria. *The Death of Dignity: Angola's Civil War*. Chicago: Pluto Press, 1998.

Ciment, James. Angola and Mozambique: Postcolonial Wars in Southern Africa. New York: Facts on File, 1997.

Hodges, Tony. *Angola: Anatomy of an Oil State*. Bloomington: Indiana University Press, 2004.

James, W. Martin. *Historical Dictionary of Angola*. Lanham, Md.: Scarecrow Press, 2004.

——. *Historical Dictionary of Angola* [computer file], 2nd ed. Boulder, Colo.: netLibrary, Inc., 2000.

Kreike, Emmanuel. *Re-creating Eden: Land Use, Environment, and Society in Southern Angola and Northern Namibia*. Portsmouth, N.H.: Heinemann, 2004.

McElrath, Karen (ed.). *HIV and AIDS: A Global View*. Westport, Conn.: Greenwood Press, 2002.

Rotberg, Robert I. Ending Autocracy, Enabling Democracy: The Tribulations of Southern Africa, 1960–2000. Cambridge, Mass.: World Peace Foundation, 2002.

Zeilig, Leo and David Seddon. *A Political and Economic Dictionary of Africa*. Philadelphia: Routledge/Taylor and Francis, 2005.





Republic of Benin République du Bénin



CAPITAL: Porto-Novo

FLAG: Two equal horizontal bands of yellow (top) and red with a vertical green band on the hoist side.

ANTHEM: L'Aube Nouvelle (The New Dawn).

MONETARY UNIT: The Communauté Financière Africaine franc (CFA Fr), which was originally pegged to the French franc, has been pegged to the euro since January 1999 with a rate of 655.957 CFA francs to 1 euro. The CFA franc has coins of 1, 2, 5, 10, 25, 50, 100, and 500 CFA francs, and notes of 50, 100, 500, 1,000, 5,000, and 10,000 CFA francs. CFA Fr1 = \$0.00208 (or \$1 = CFA Fr480.56) as of 2005.

WEIGHTS AND MEASURES: The metric system is the legal standard.

HOLIDAYS: New Year's Day, 1 January; Anniversary of Mercenary Attack on Cotonou, 16 January; Labor Day, 1 May; Independence Day, 1 August; Armed Forces Day, 26 October; National Day, 30 November; Harvest Day, 31 December. Most religious holidays have been abolished, but Good Friday, Easter Monday, Christmas, 'Id al-Fitr, and Id al-'Adha' remain public holidays.

TIME: 1 PM = noon GMT.

¹LOCATION, SIZE, AND EXTENT

The People's Republic of Benin (formerly Dahomey) is situated in West Africa on the northern coast of the Gulf of Guinea, and has an area of 112,620 sq km (43,483 sq mi), extending 665 km (413 mi) N-s and 333 km (207 mi) E-w. Comparatively, the area occupied by Benin is slightly smaller than the state of Pennsylvania. Roughly wedge-shaped, Benin is bounded on the N by Niger, on the E by Nigeria, on the S by the Gulf of Guinea (Atlantic Ocean), on the W by Togo, and on the NW by Burkina Faso, with a total boundary length of 1,989 km (1,233 mi). The capital city of Benin, Porto-Novo, is located in the southeastern corner of the country.

²TOPOGRAPHY

Difficult to access because of sandbanks, the coast has no natural harbors, river mouths, or islands. Behind the coastline is a network of lagoons, from that of Grand Popo on the Togo border (navigable at all seasons) and joined to Lake Ahémé, to that of Porto-Novo on the east, into which flows Benin's longest river, the Ouémé, navigable for some 200 km (125 mi) of its total of 459 km (285 mi). Besides the Ouémé, the only other major river in the south is the Kouffo, which flows into Lake Ahémé. Lake Ahémé is the largest lake in the country with an area of 100 sq km (39 sq mi). The Mono, serving from Parahoué to Grand Popo as the boundary with Togo, is navigable for 100 km (62 mi) but subject to torrential floods in the rainy season. Benin's northern rivers, the Mékrou, Alibori, and Sota, which are tributaries of the Niger, and the Pandjari, a tributary of the Volta, are torrential and broken by rocks.

North of the narrow belt of coastal sand is a region of lateritic clay, the main oil palm area, intersected by a marshy depression between Allada and Abomey that stretches east to the Nigerian frontier. North of the hills of Dassa, the height ranges from

60 to 150 m (200–500 ft), broken only by the Atakora Mountains (Chaine de L'Atakoria), stretching in a southwesterly direction into Togo.

³CLIMATE

South of Savalou, especially in the west, the climate is typically equatorial—hot and humid, with a long dry season from December to March, in which the dry harmattan blows in a northeasterly to southwesterly direction. Temperatures range between 22°C (72°F) and 35°C (95°F), with the average 27°C (81°F). The great rains fall from March to July; there is a short dry season from July to September and a short wet season from mid-September to mid-November. In the southwest, average rainfall is considerably lower and the dry season longer: at Grand Popo, for example, average rainfall is about 82 cm (32 in) as compared with about 127 cm (50 in) in Porto-Novo and Cotonou. Northern Benin has only one wet season (May to September, with most rain in August) and a hot dry season in which the harmattan blows for three or four months. Temperatures range from a maximum of 40°C (104°F) in January to a minimum of 13°C (56°F) in June.

Although rainfall, which is highest in central Benin (135 cm/53 in), decreases as one moves northward, it remains high (97 cm/38 in) in most of northern Benin. In the southwest region, average rainfall drops to 82 cm (32 in) per year. This region is sometimes referred to as the "Benin window." The uncharacteristically low level of precipitation here is attributed to the destruction of native rain forest, which in turn caused a decrease in the evaporation of moisture into the air, resulting in fewer convection rains.

⁴FLORA AND FAUNA

Apart from small isolated patches, little true forest remains. The coconut plantations of the coastal strip give way to oil palms and

ronier palms growing as far north as Abomey; these are in turn succeeded by savanna woodland, in which the vegetation of the Guinea forest and the vegetation of the southern Sudan are intermingled, and then by characteristic Sudanic savanna. Trees include coconut, oil palm, ronier palm, ebony, shea nut, kapok, fromager, and Senegal mahogany.

Among the mammals in Benin are the elephant, lion, panther, monkey, and wild pig, as well as many kinds of antelope. Crocodiles and many species of snakes (including python, puff adder, and mamba) are widely distributed. Partridge, guinea fowl, and wild duck, as well as many kinds of tropical birds, are common. Insects include varieties of tsetse fly and other vectors of epidemic disease.

⁵ENVIRONMENT

Benin has two national parks and several game reserves. In addition, the government has set aside 5,900 hectares (14,580 acres) for nurseries to foster reforestation. As of 2000, 6.9% of Benin's natural areas were protected. Among the government organizations with responsibility for the environment are the National Commission for Combating Pollution and for the Protection and Improvement of the Environment, which is under the Ministry of Public Health, and the Ministry of Rural Development and Cooperative Action.

The main environmental issues facing the people of Benin are desertification, deforestation, wildlife endangerment, and water pollution. The spread of the desert into agricultural lands in the north is accelerated by regular droughts. Benin has also lost 59% of its forests from uncontrolled agricultural practices and fires. Between 1983 and 1993 alone, forest and woodland was reduced by 12%. For the period between 1990–1995, deforestation occurred at an average rate of 1.25% per year. Benin has 10.3 cu km of renewable water resources. About 74% of the city dwellers and 55% of rural residents have access to safe drinking water.

Factors which contribute to the endangerment of the wildlife in Benin are the same as those which threaten the forests. As of 2002, there were at least 188 species of mammals, 112 species of birds, and over 2,500 species of plants. According to a 2006 report issued by the International Union for Conservation of Nature and Natural Resources (IUCN), the number of threatened species included 6 types of mammals, 2 species of birds, 1 type of reptile, 8 species of fish, and 14 species of plants. Threatened species include the cheetah, the sandbar shark, the green turtle, and the roan antelope.

⁶POPULATION

The population of Benin in 2005 was estimated by the United Nations (UN) at 8,439,000, which placed it at number 89 in population among the 193 nations of the world. In 2005, approximately 3% of the population was over 65 years of age, with another 44% of the population under 15 years of age. There were 102 males for every 100 females in the country. According to the UN, the annual population rate of change for 2005–2010 was expected to be 2.9%. The government has been encouraged by international organizations to implement programs to reduce population growth and to prevent the spread of HIV/AIDS. The number of AIDS orphans grew from 22,000 in 1999 to 34,000 in 2003. The projected popula-

tion for the year 2025 was 14,254,000. The population density was 75 per sq km (194 per sq mi).

The UN estimated that 40% of the population lived in urban areas in 2005, and that urban areas were growing at an annual rate of 4.11%. The capital city, Porto-Novo, had a population of 238,000 in that year. Cotonou, the administrative and economic center and port, had a population of about 734,600. Other important towns are Abomey, Ouidah, and Parakou.

⁷MIGRATION

Seasonal labor migration to both Nigeria and Ghana is considerable and of long duration, but estimates of its extent are not available. In 1995, there were 70,000 refugees from Togo in Benin. In June 1998, Benin and Burkina Faso became the first African countries to take in refugees approved by United Nations High Commissioner for Refugees (UNHCR) for resettlement. The total number of migrants living in Benin in 2000 was 101,000.

The total number of refugees living in Benin in 2004 was 5,855. The net migration rate for 2005 was estimated as zero. Worker remittances totaled \$101 million in 2003.

⁸ETHNIC GROUPS

The population of Benin is 99% African. However, even though several of the larger groups in southern Benin are culturally and socially closely related, Benin is not ethnically or linguistically homogeneous, and there is a particularly marked division between the peoples of the south and those of the north. The largest ethnic group is that of the Fon or Dahomeyans (about 25%), the closely related Adja (about 6%), and the Aizo (about 5%), who live in the south of the country and are predominantly farmers. The Goun (about 11%), who are related to the Adja, are concentrated around Porto-Novo. The Bariba (about 12%) are the dominant people in northeast Benin. The Yoruba (more than 12%), essentially a farming people, came from Nigeria and are settled along the southeastern boundary of the country. In the northeast, the Somba (more than 4%) subdivide into a number of distinct groups. The Fulani (about 6%), traditionally nomadic herders, gradually are becoming sedentary. Other groups include the Holli, the Dendi, the Mina, and the Pilapila (or Yowa). The remaining 1% of the population is largely European, numbering about 5,500 in 2005.

⁹LANGUAGES

The official language is French. However, many African languages are spoken. Fon and Yoruba are the most important in southern Benin. In the north there are at least six major tribal languages, including Bariba (a subgroup of the Voltaic group in which the Mossi language is most important) and Fulani.

¹⁰RELIGIONS

An estimated 50% of the population follow traditional African religions. Even some who identify themselves as Christian or Muslim are likely to observe some traditional indigenous customs as well. The most common indigenous religion is Vodoun. Vodoun spread to the Americas with slavery and later became a source for African-inspired religions such as Santeria (in the Spanish-speaking Caribbean), voodoo (in Haiti), and Candomble (in Brazil).

The Vodoun religion is based on a belief in one supreme being who rules over a number of lesser deities, spirits, and saints.

About 30% of the population are nominally Christian, with a majority belonging to the Roman Catholic church. Other denominations include Methodists, Baptist, Assemblies of God, Jehovah's Witnesses, The Church of Jesus Christ of the Latter Day Saints, Celestial Christians, Seventh-Day Adventists, Rosicrucians, the Unification Church, Eckankar, and the Baha'i faith. About 20% of the population are Sunni Muslim.

The constitution provides for freedom of religion and this right is generally respected in practice. There is no state sponsored religion. Certain Christian and Muslim holidays are officially observed, along with one traditional indigenous holiday. An Ecumenical Day is celebrated in Ouidah each year on the first Wednesday of May.

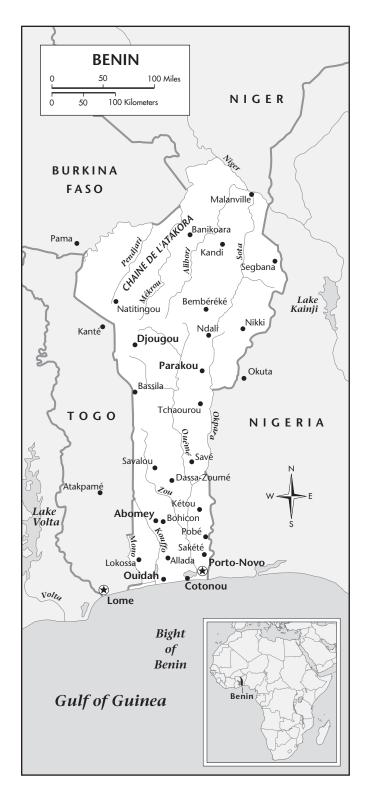
¹¹TRANSPORTATION

In 2004, Benin had 578 km (359 mi) of narrow-gauge railroad. The Benin-Niger Joint Railway and Transport Organization, a public corporation, operates the passenger and freight railroad. The main line runs north from Cotonou to Parakou, with a branch to Segboroué in the west. The eastern line runs from Cotonou to Porto-Novo and Pobé.

Of Benin's 6,787 km (4,217 mi) of roads (excluding tracks) in 2002, only about 1,357 km (843 mi) are paved. The major roads are the coastal highway linking Benin with Lagos in Nigeria and Lomé in Togo; the road from Cotonou to Parakou (terminus of the railroad) and its extension via Kandi to Malanville on the Niger River; and the road north from Tchaourou that links Benin with Burkina Faso. In 2003, Benin had about 9,400 passenger cars and 14,900 commercial vehicles.

As of 2004, Benin had only 150 km of navigable waterways, which consisted of its portion of the River Niger, which forms the country's northern border. Regular transportation services from Parakou to Malanville and thence to Niamey (in Niger), either by road or, in the season when the Niger River is navigable, by river steamer, are important for the movement of produce to and from Niger via Cotonou, Benin's one port. Until 1965, the port was serviced by a wharf built in 1891. In 1965, a new deepwater port, constructed with French and European Development Fund assistance and capable of handling 1 million tons annually, was opened. In the mid-1980s, the port was expanded to handle 3 million tons a year. Landlocked Niger has a free zone in the port area of Cotonou. Because of overcrowded conditions at the port of Lagos, Cotonou has served as a relief channel for goods destined for Nigeria. It also serves as the chief port for Niger. There is boat traffic on the lagoons between Porto-Novo and Lagos, Nigeria, as well as on the rivers. Benin has no merchant marine.

In 2004, there were five airports, only one of which (as of 2005) had a paved runway, Cadjehoun Airport. Located at Cotonou, Cadjehoun Airport, has direct international jet service to Accra, Niamey, Monrovia, Lagos, Ouagadougou, Lomé, and Douala, as well as connections to other West African cities. Direct services also link Cotonou to Paris. International airlines include UTA and Air Afrique. There is a major airport at Parakou, and airfields of lesser importance at Natitingou, Kandi, and Abomey. Transports Aériens du Bénin (TAB), offering domestic services to Parakou, Natitingou, Djougou, Savé, and Kandi, and abroad to Lagos,



LOCATION: 0°47′° to 3°47′ E; 6°15′ to 12°25′ N. BOUNDARY LENGTHS: Niger, 190 kilometers (118 miles); Nigeria, 750 kilometers (466 miles); Atlantic coastline, 125 kilometers (78 miles); Togo, 620 kilometers (385 miles); Burkina Faso, 270 kilometers (168 miles). TERRITORIAL SEA LIMIT: 200 miles.

Lomé, Ouagadougou, and Niamey, was founded in 1978. Benin also has a share in Air Afrique. In 2003, a total of about 46,000 passengers flew on domestic and international flights.

¹²HISTORY

Benin (formerly Dahomey) has no geographical or historical unity and owes its frontiers to Anglo-French rivalry in the late-19th-century partition of Africa. This is especially marked in northern Benin, whose affinities are rather with the neighboring countries of West Africa than with the peoples of the south. Southern Benin has some historical unity, owing to the existence there of several kingdoms, all traditionally related and peopled by Fon and Adja (related to the Ewe of southern Togo and southeastern Ghana). Traditionally, the kingdoms of Allada, Abomey (or Dahomey), and Adjatché (later Porto-Novo) were founded when two brothers of the king of Allada created new states, respectively, north and southeast of Allada. Abomey conquered Allada in 1724, seized the port of Ouidah in 1727, and became a famous slave-trading kingdom. At this time, women soldiers ("Amazons") were recruited by Abomey for regular service.

The Portuguese—the first Europeans to establish trading posts on the West African coast-founded the trading post of Porto-Novo on what is now the Benin coast. They were followed by English, Dutch, Spanish, and French traders as the slave trade developed. The French established posts at Ouidah and Savé in the middle of the 17th century, and the English and Portuguese also built forts nearby in the early 18th century. The Portuguese fort at Ouidah, which remained Portuguese territory until 1961, was built in 1727. French, English, and Portuguese coastal trade continued, and as Yoruba power weakened, Abomey continually raided the Yoruba and westward toward the Ashanti. Prisoners seized in these campaigns were sacrificed or exported as slaves until the latter half of the 19th century. European traders were closely controlled by the yevogan of Ouidah, the Abomey functionary stationed there, and subjected to substantial levies. It was not until the mid-19th century, with the gradual replacement of the slave trade by trade in palm oil, that European activity brought forth new developments. In 1857, the French established themselves in Grand Popo. In 1868, the French made a treaty with the king of Abomey by which they were permitted to establish a trading post at Cotonou. The British meanwhile established themselves in Lagos, which they annexed in 1861 in order to eliminate the slave trade. Anglo-French rivalry in Porto-Novo, in which successive local kings took different sides, eventually ended with a French protectorate there (1882) and British posts at various points farther west, which were abandoned by the Anglo-French agreements of 1888-89. But Abomey remained outside French control, and its levies on European trade became increasingly irksome. War between Abomey and Porto-Novo broke out in 1889 over France's rights of sovereignty to Cotonou, and Béhanzin, who succeeded to the throne of Abomey in that year, attacked the French posts there. His forces included some 2,000 Amazons. Béhanzin next attacked Porto-Novo and Grand Popo in 1891. In 1893, a French expeditionary force commanded by Dodds took Abomey, and a French protectorate was declared. Renewed hostilities were followed by Béhanzin's surrender to the French in 1894. (He died in exile in Martinique in 1906). His successor, his brother Agoli Agbo, was exiled in 1899 for misadministration, and the kingdom of Abomey finally came to an end.

From 1892 to 1898, the territory took its modern shape with the exploration and extension of French control in the north. The construction of the railroad to the north was begun in 1900. Dahom-

ey became a component colony of the federation of French West Africa in 1904. In 1946, under the new French constitution, it was given a deputy and two senators in the French parliament, and an elected Territorial Assembly with substantial control of the budget. Under the reforms of 1956–57, the powers of the Territorial Assembly were extended, and a Council of Government elected by the Assembly was given executive control of most territorial matters. Universal adult suffrage and a single electorate were established at the same time. In September 1958, the territory accepted the French constitution proposed by General de Gaulle's government and opted for the status of an autonomous republic within the French Community, as provided by the new constitution.

On 4 December 1958, the Territorial Assembly became a national constituent assembly and the Republic of Dahomey was proclaimed a member of the French Community. On 14 February 1959, a constitution was adopted; the first Legislative Assembly was elected on 3 April. Hubert Maga, chairman of the Dahomeyan Democratic Rally, was named prime minister on 18 May 1959. On 1 August 1960, Dahomey proclaimed its complete independence, and on 25 November a new constitution, calling for a strong unitary state, was adopted. Other constitutions were adopted in 1963, 1965, 1968, and 1990.

After independence, the country suffered from extreme political instability, with military coups in 1963, 1965 (twice), 1967, 1969, and 1972. The numerous and often ingenious efforts at constitutional government, including, from 1970–72, a three-man presidential council with a rotating chairman, failed for a number of reasons. The major ones were regionalism, especially the north–south differences, and the country's poor economy; unemployment was high for the relatively large number of educated Beninese, and economic growth minimal.

The coup on 26 October 1972 established Maj. Mathieu Kérékou as the leader of a military regime. It represented a clear break with all earlier Dahomeyan administrations, introducing revolutionary changes in the political and economic life of the country. In late 1974, President Kérékou said that the national revolution would follow a Marxist-Leninist course, and the state sector was rapidly expanded by nationalization. As of 1 December 1975, the country's name was changed to the People's Republic of Benin by presidential proclamation.

On 16 January 1977, about 100 persons, including 27 Africans and 62 European mercenaries, made a poorly organized assault on Cotonou. After directing small-arms fire on the presidential palace, they departed three hours later on the DC-8 jet on which they had arrived. The government blamed "international imperialism" in general and France, Morocco, and Gabon in particular. Until 1990, the government routinely dealt with political opponents by incarcerating them—often without trial.

In 1979, a National Revolutionary Assembly was elected from the single list of candidates offered by the Party of the People's Revolution of Benin, the only legal political organization. This body elected Kérékou to a new term as president in 1980. In that year, in the course of an official visit to Libya, he converted to the Islamic faith in the presence of the Libyan leader, Col. Mu'ammar al-Qadhafi, and accordingly took the first name Ahmed. During the visit the two countries signed a major bilateral cooperation agreement.

In February 1990, after weeks of unrest and economic disorder, Kérékou convened a National Conference of Active Forces of the Nation to discuss Benin's future. The National Conference—the first of its kind in Africa—became a public critique of Kérékou's 17 years of rule. On 2 December 1990, a new constitution was adopted by popular referendum, and Kérékou was forced to turn over power to a transitional government. Presidential and parliamentary elections were held on 10 March 1991, and runoffs on 24 March resulting in a victory by Prime Minister Nicephore Soglo. The conferees also changed the name of the country to the Republic of Benin. Referred to popularly as a "civilian coup", Benin's National Conference spawned several similar conferences throughout the continent.

Following a period of considerable tension between the executive branch and the legislature, and in the wake of protests caused by the devaluation of the CFA currency, a second National Convention of Forces of Change was held, and calls were issued for new elections to be administered by a national electoral commission. After some delay, elections were held on 28 March 1995 and were considered to be generally free and fair, although the Constitutional Court heard complaints of irregularities in April and invalidated 13 seats. New elections for those seats were scheduled for May, amid opposition complaints that Soglo's dominance of the PRB would again lead to irregularities. After the squabbling, the PRB did in fact emerge with a plurality, holding 20 seats along with 13 held by parties aligned with Soglo and the PRB. In the presidential elections that followed in 1996, Soglo was defeated by his old rival Kérékou, who won the runoff garnering 52.49% of the vote to Soglo's 47.51%. In sum, the 1990s proved quite remarkable for Benin with two transfers of presidential and legislative power freely and fairly at the ballot box, one of which marked the first successful transfer of power in Africa from a dictator to a democratically elected leader.

In the new millennium, Benin held fresh rounds of elections for president and parliament. In presidential elections on 4 and 22 March 2001, Kérékou received 45.4% of the vote to Soglo's 27.1. Adrien Houngbedji, president of the National Assembly, won 12.6%, and Bruno Amoussou, who was minister of state to Kérékou, received 8.6% of the vote. Following the first round, Soglo and Houngbedji withdrew from the second round, charging electoral fraud. Nine members of the National Autonomous Electoral Commission (CENA) and the Constitutional Court resigned after severe criticism that the election results they authorized were false. In the second round of voting, Kérékou won a landslide victory, taking 84.1% of the vote to Amoussou's 15.9%.

In December 2002 the country launched its decentralization program as three million people went to the polls to elect mayors and municipal councilors, who were previously appointed by the government. They were the first municipal and communal elections since the end of one-party rule in 1990. Soglo was elected mayor of Cotonou by its council in February 2003, and Houngbedji was elected mayor of Porto Novo. On 30 March 2003, legislative elections were won by the Presidential Movement, which took 52 of the 83 seats in the National Assembly.

As March 2006 approached, Benin once again was caught up in the fever of an election campaign. Having confirmed that he would step down after his term, President Kérékou put an end to the national debate over a constitutional review that potentially

would have removed the upper age limit of 70 and allowed him to run for a third consecutive term. However, the sharp divisions in the Parliament and indeed all over the country triggered by this prospect as well as the practical difficulties of budgeting for a national referendum, caused Kérékou, who was 72 to take a decision to stand down. Former president, Niéphore Soglo, also exceeding the 70-year age limit for candidates, was ineligible to run.

Leading candidates to replace Mr. Kérékou included Bruno Amoussou of the governing coalition, Union du Bénin (UBF); Adrien Houngbédji of the PRD, and Antoine Idji Kolawolé of MADEP, who was also president of the National Assembly. Daniel Wawéma of Fard-Alafia, the leading political party in the north was also considered a front-runner. Despite his decision to step down, President Kérékou failed to endorse any candidate by early 2006.

¹³GOVERNMENT

Maj. Mathieu Kérékou assumed the presidency after the military coup of October 1972 and ruled essentially by decree. In 1973, the National Council of the Revolution, headed by President Kérékou, became the ruling authority. The country's name was changed to the People's Republic of Benin in December 1975. The council disbanded itself in 1979 in accordance with a fundamental law it issued in 1977. The supreme authority of the state became the 336-member National Revolutionary Assembly (NRA), elected from a single list in November 1979 and June 1984. In 1984, this body was reduced to 196 members. The NRA elected the incumbent president, Mathieu Kérékou, as president on 5 February 1980 and reelected him on 31 July 1984. On 29 July 1988, the cabinet was restructured. Cabinet ministers, as well as six prefects (provincial governors) made up the National Executive Council.

The 1990 constitution enshrined multiparty elections, a unitary republic, and changed the country's name to The Republic of Benin. The 1990 constitution stipulates that the president is elected by popular vote for a five-year term, reelectable only once. A directly elected National Assembly of 83 seats elected by direct universal suffrage (at age 18) has a maximum term of four years.

¹⁴POLITICAL PARTIES

The political evolution of Benin since the end of World War II (1939–45) was largely outside the main currents of French West African politics and determined mainly by local factors. The leading political figures in the 1950s and 1960s were Sourou Apithy and Justin Ahomadegbé in the south and Hubert Maga in the north.

As a result of the first Legislative Assembly elections in April 1959, Apithy's Dahomeyan Republican Party (Parti Républicain du Dahomey—PRD) obtained 28 seats; Maga's Dahomeyan Democratic Rally (Rassemblement Démocratique Dahoméen—RDD), 22; and Ahomadegbé's Dahomey Democratic Union (Union Démocratique Dahoméenne—UDD), 20. A coalition of the three parties took office, with Maga as prime minister. In November 1960, after losing a vote of confidence, the UDD ministers resigned, and the PRD and RDD united first in the Dahomeyan Nationalist Party (Parti des Nationalistes de Dahomey) and then in the Dahomeyan Unity Party (Parti Dahoméen de l'Unité—PDU), again under Maga as prime minister. At the end of 1960, the PDU's single list of candidates won overwhelmingly over the

UDD and thereby gained complete control of the executive and the legislature. In 1961, the UDD was banned, and Dahomey became a one-party state.

After the fall of the Maga government in October 1963, the PDU was disbanded and replaced by the Dahomeyan Democratic Party (Parti Démocratique Dahoméen), which was in turn dissolved following the 1965 military coup. The Union for Dahomeyan Renewal (Union pour le Renouveau du Dahomey) was later formed, but it was dissolved after the military coup of December 1969.

The Kérékou regime, which took power in 1972, appeared at first to be unwilling to return to party government, but following the adoption of a Marxist-Leninist policy in 1974, the government formed a political organization as the basis of a one-party state. This organization, which became known as the Party of the People's Revolution of Benin (Parti de la Révolution Populaire du Benin—PRPB), was the sole legal party until 1990. An illegal opposition group, the Front for the Liberation and Rehabilitation of Dahomey, was reportedly responsible for the 1977 coup attempt. The three major political and regional leaders—Maga, Apithy, and Ahomadegbé—remained under house arrest in Benin until 1981, when they were allowed to leave the country. In 1986, President Kérékou began to modify his Marxism-Leninism and, by December 1989, the ideology was officially abandoned.

The 1990 multiparty general elections produced a National Assembly in which the largest bloc of votes (12 of 64) were held by a Coalition of Democratic Forces (RFD), made up of The Forces of Progress (UDFP), the Movement for Democracy and Social Progress (MDPS), and the Union for Liberty and Development (ULD). This group was renamed the Union Pour le Triomphe du Renouveau Democratique (UTRD-Union for the Triumph of Democratic Renewal) in March 1992. At its peak, it could count on 34 deputy votes. It was replaced on 30 October 1993 by the African Assembly for Progress (RAP) and was composed of 11 parties and associations. The second-largest bloc, with nine seats, was the Alliance of the National Party for Democracy and Development (PNDD) and the Démocratic Renewal Party (PRD). Kérékou's PRPB was reduced to one of a number of opposition groups, although it was popular in the armed forces.

The National Convention for the Forces of Change, formed in February 1993, was an alliance of opposition groups. The Communist Party of Benin was registered in October 1993. In 1994 the Party for the Renaissance of Benin (PRB) was founded by then-President Soglo's wife. Soglo, who had previously aligned himself with no party, was quickly elected head of the party. In the 1995 legislative elections, the PRB emerged with the largest bloc of seats (20) in the newly expanded National Assembly—now made up of 84 seats. Parties closely allied with the PRB won an additional 13 seats. The remainder was split among 25 smaller parties, with the largest opposition bloc being the PRD, which won 19 seats. Kérékou's newly formed Action for Renewal and Development (FARD-ALAFIA) took 10 seats; PSD, 7; Our Common Cause, 3; Liberal Democrats, 3; Communist Party, 2; Alliance Chameleon, 1; RDP, 1; Alliance for Democracy and Progress, 1; and others, 16.

The March 1999 elections produced 70% turnover in the National Assembly where opposition party candidates held a slim majority. Overall, they took 42 of 83 seats, leaving 41 seats to be shared among pro-Kérékou parties. Adrien Houngbedji (PRD) became president of the National Assembly. In November 1999,

the Ministry of the Interior registered Benin's 118th party, the PRD-Arc-en-ciel, which was led by Kamarou Fassassi, formerly campaign director for Houngbedji. Soglo made his comeback as the PRB presidential candidate in 2001. His party won 27 seats in the March 1999 elections. Also winning seats were the PRD, 11; FARD, 10; PSD, 9; African Movement for Democracy and Progress (MADEP), 6. Eleven other parties took the remaining seats.

In the 30 March 2003 legislative elections the Presidential Movement comprising the UBF, MADEP, FC, IDP, and four small parties won 52 of the 83 seats in the National Assembly. Opposition parties including the PRB, PRD, E'toile, and 5 other small parties took the remaining 31 seats. President Kérékou, as head of the Presidential Movement, declared that he would not run for reelection in March 2006. Legislative elections were due in March 2007.

¹⁵LOCAL GOVERNMENT

The country is divided into 12 provinces for administrative purposes, and these in turn are divided into districts. There are elected provincial, district, commune, town, and village councils. Benin must place greater emphasis on local government capacity, including more collaboration among the local governments and civil society to formulate, implement, and enforce policy decisions, and to help education and health providers involve communities and their residents in decision-making.

Benin has been slow to decentralize. In December 2002, the country held its first municipal and communal elections since the end of one-party rule in 1990. However, central government has resisted devolution of budget authority to the communes and several mayors were removed by municipal councils allegedly for mismanagement.

¹⁶JUDICIAL SYSTEM

The legal system in Benin was formerly based on French and customary law. However, on 4 September 1981, Kérékou announced the creation of people's courts presided over by a Central People's Court that would control all judicial activities under the supervision of the executive and legislature. Each district has a court with the power to try cases, and each province has a court that acts as an appeals and assizes court. At the lowest level, each commune, village, and city ward has its own court.

The 1990 constitution provided for establishment of a new Constitutional Court responsible for judicial review of the constitutionality of legislation and for deciding disputes between the president and the National Assembly. This court began functioning in 1993. It also established a High Court of Justice to be responsible for hearing charges of crimes against the nation committed by the president or other government officials. However, the highest court for nonconstitutional judicial review under the new constitution was the Supreme Court. In general, the judiciary retains its independence from the government.

Human and civil rights are also enshrined in the constitution. Citizens have the right to a fair public trial, and criminal defendants enjoy the presumption of innocence, the right to counsel, and the rights to confront witnesses and have access to government-held evidence. The members of the military may be tried in case of minor offenses at military disciplinary councils. These councils have no power to try civilians.

The constitution also prohibits arbitrary interference with privacy, family, home, and correspondence. Police need a judicial warrant before entering a private home. Although these basic procedural rights are respected, the judiciary in Benin is curtailed by executive powers, is inefficient, and susceptible to corruption at all levels.

¹⁷ARMED FORCES

In 2005, Benin's armed forces had 4,550 active personnel. The Army of 4,300 members included 3 infantry battalions. Equipment included 18 light tanks and 16 artillery pieces. There were 150 personnel in the Air Force, whose major equipment included 13 transports, and one utility and two support helicopters. There were no combat aircraft. The Navy numbered an estimated 100 personnel with one patrol boat. A paramilitary gendarmerie totaled 2,500. The defense budget in 2005 totaled \$70.8 million.

¹⁸INTERNATIONAL COOPERATION

Benin was admitted to UN membership on 20 September 1960, and is a member of ECA and several nonregional specialized agencies. The country joined the WTO on 22 February 1996. It is a member of the African Development Bank, the ACP Group, the West African Economic and Monetary Union, ECOWAS, the Organization of the Islamic Conference (OIC), the New Partnership for Africa's Development (NEPAD), G-77, and the African Union. The nation is part of the Franc Zone and the Community of Sahel and Saharan States (CENSAD).

Benin has joined with Côte d'Ivoire, Niger, Burkina Faso, and Togo in the Conseil d'Entente, a loose grouping of like-minded states with a common loan guarantee fund. Benin, as a member of the Niger Basin Authority, cooperates with other riparian states of the Niger River in planning the further use and development of the river for fishing, transportation, flood control, and hydroelectricity. The Organization Commune Bénin-Niger regulates common problems of transportation and communications. Benin became a member of the Association of African Petroleum Producers in 1987. The country is part of the Nonaligned Movement and the Organization for the Prohibition of Chemical Weapons.

In environmental cooperation, Benin is part of the Basel Convention, the Convention on Biological Diversity, Ramsar, CITES, the Kyoto Protocol, the Montréal Protocol, MARPOL, the Nuclear Test Ban Treaty, and the UN Conventions on the Law of the Sea, Climate Change, and Desertification.

¹⁹ECONOMY

Benin's economy is recovering from the economic problems that led to the collapse of the socialist government in power between 1974 and 1989. However, as of 2005, the West African nation remained severely underdeveloped. Although the country's economic output grew by an average of 5% between 1999 and 2005, rapid increases in population offset those gains. The government was expected to continue efforts to privatize telecommunications, water, electricity, and agricultural companies that had been publicly owned through the former socialist economy.

Much of Benin's fate also is influenced by the much larger Nigerian economy, where trade barriers ban a growing list of imports from Benin and other nations. This effect has caused Benin's GDP to fluctuate between recovery and decline. Benin's debt situation

has been eased due to measures undertaken by the Paris Club and other creditors, and the IMF agreed in late 2005 to provide 100% debt relief to Benin under its Multilateral Debt Relief Initiative.

Agriculture is the most important sector in the Benin economy, accounting for 33.9% of GDP in 2004. About 90% of this output is produced on family farms using low-technology inputs and focusing primarily on domestically consumed crops, such as cashews, corn, sorghum, millet, paddy rice, pineapples, cassava, yams, and beans. Typically, Benin is self-sufficient in food. Cotton, palm oil, and peanuts are grown and exchanged for cash. However, the reliance on agriculture has kept much of Benin's population in poverty; about one-third of the population lived below the poverty line, according to a US Central Intelligence Agency (CIA) assessment in 2005.

Benin's livestock population increased an estimated 40% during the late 1980s and early 1990s, though it still does not satisfy local demand. Wood production for local fuel consumption also falls behind national demand. The fishing sector, made up of artisanal fishers, has overfished the stock and is in decline.

Benin's mineral resources are limited. Limestone, marble, and petroleum reserves are exploited commercially. Gold is produced at the artisanal level. Phosphates, chromium, rutile, and iron ore have been located in the north but remain undeveloped resources.

In January 1994 France devalued the CFA franc, causing its value to drop in half overnight. The devaluation was designed to encourage new investment, particularly in the export sectors of the economy, and discourage the use of hard currency reserves to buy products that could be grown domestically. In the short term, the move left the economy reeling and provoked anger and confusion among the population. Price-gouging by local merchants and a sharp rise in inflation to 55% led the government to impose temporary price controls on existing stocks of imports. By 2001, however, inflation was back down to 3% and was estimated at 3.2% in 2005. Real GDP growth was estimated at 4.2% in 2005.

²⁰INCOME

The US Central Intelligence Agency (CIA) reports that in 2005 Benin's gross domestic product (GDP) was estimated at \$8.7 billion. The CIA defines GDP as the value of all final goods and services produced within a nation in a given year and computed on the basis of purchasing power parity (PPP) rather than value as measured on the basis of the rate of exchange based on current dollars. The per capita GDP was estimated at \$1,200. The annual growth rate of GDP was estimated at 4.2%. The average inflation rate in 2005 was 3.2%. It was estimated that agriculture accounted for 33.9% of GDP, industry 13.6%, and services 52.5%.

According to the World Bank, in 2003 remittances from citizens working abroad totaled \$84 million or about \$12 per capita and accounted for approximately 2.4% of GDP. Foreign aid receipts amounted to \$294 million or about \$44 per capita and accounted for approximately 8.5% of the gross national income (GNI).

The World Bank reports that in 2003 household consumption in Benin totaled \$2.80 billion or about \$417 per capita based on a GDP of \$3.6 billion, measured in current dollars rather than PPP. Household consumption includes expenditures of individuals, households, and nongovernmental organizations on goods and services, excluding purchases of dwellings. It was estimated that

for the period 1990 to 2003 household consumption grew at an average annual rate of 4.1%. In 2001 it was estimated that approximately 52% of household consumption was spent on food, 15% on fuel, 5% on health care, and 3% on education. It was estimated that in 2001 about 33% of the population had incomes below the poverty line.

²¹LABOR

The total labor force was about two million in 1999 (the latest year for which data was available) of which 56% were primarily engaged in agriculture. Less than 2% of the labor force is salaried. There is a great disparity between the income of the wage earner and that of the uneducated traditional laborer, whose yearly income is less than the average monthly income of the salaried worker.

Trade union activity is concentrated in urban areas and particularly in the south, where most wage and salaried workers are employed. The constitution gives workers the right to organize, join unions, meet, and strike. As of 2005, around 75% of government workers were unionized, but the percentage is much smaller in the private sector.

The fundamental labor legislation provides for collective agreements between employers and workers, for the fixing of minimum wages by the government on the advice of advisory committees, and for a 40- to 46-hour basic workweek, with a 24 hour rest period per week. Domestic and agricultural workers generally work more than 70 hours per week. The legislation also provides for paid annual leave and for family allowances for children. These arrangements affect only the small proportion of the total labor force that is in wage-paid employment. Although health and safety standards have been established, enforcement has been ineffective. The minimum wage was about \$50 per month in 2005, but was only enough to provide rudimentary food and shelter for a family. Most workers earn more than the minimum wage by engaging in subsistence farming or informal sector trade. Although the labor code prohibits employment for children under age 14, child labor remains a huge problem. A 2000 study shows that an estimated 75% of apprentices working as seamstresses, hairdressers, carpenters, and mechanics were under the legal employment age.

²²AGRICULTURE

Benin is predominantly an agricultural country. About 51% of the economically active population was engaged in the agricultural sector in 2003, which accounted for 36% of GDP that year. Small, independent farmers produce 90% of agricultural output, but only about 17% of the total area is cultivated, much of it in the form of collective farms since 1975. The agricultural sector is plagued by a lack of infrastructure, poor utilization of rural credit, and inefficient and insufficient use of fertilizer, insecticides, and seeds. Smuggling of crops for export or the domestic black market results in understating of crop figures. An estimated 20% of output is informally traded with Nigeria. The main food crops are manioc, vams, corn, sorghum, beans, rice, sweet potatoes, pawpaws, guavas, bananas, and coconuts. Production estimates for the main food crops for 2004 were yams, 2,500,000 tons; manioc, 4,000,000 tons; corn, 803,000 tons; sorghum, 190,000 tons; rice, 70,000 tons; dry beans, 105,000 tons; sweet potatoes, 75,000 tons; and millet,

40,000 tons. Benin is self-sufficient in food crops, given favorable weather conditions.

Palm products were long Benin's principal export crop, but cotton has increased in importance, with production increasing since 1981. Despite improved production, however, cotton storage and ginning capacity are still insufficient. Production of most cash crops fell between the 1970s and 1980s because of drought and state mismanagement. Cotton is grown on some 175,000 hectares (432,400 acres), and the crop is managed by the National Agricultural Society for Cotton. Cotton production was 150,000 tons in 2004, down from 175,000 tons in 1999. Peanut production has also recently become important; in 1999, 121,000 tons of shelled groundnuts were produced from 145,000 hectares (359,000 acres). These statistics are distorted by the smuggling of cash crops to and from Nigeria, depending on which country's prices are more attractive. Some 400,000 hectares (990,000 acres) of natural palms are exploited, and there are 30,000 hectares (74,000 acres) of palm plantations, the largest of which is managed by SOBEPALH, a government enterprise producing palm oil and cottonseed oil. Palm oil production was 13,500 tons in 2004 and palm kernel output was 22,000 tons. Other crops with their 2004 production figures were cashews, 10,000 tons; bananas, 13,000 tons; mangoes, 12,000 tons; and coconuts, 20,000 tons.

²³ANIMAL HUSBANDRY

In 2004 there were an estimated 1,745,000 head of cattle; 700,000 sheep; 1,350,000 goats; 309,000 hogs; and 13 million chickens. Most of Benin's cattle are in the north beyond the main trypanosomiasis (sleeping sickness) zone inhabited by the tsetse fly, but there is also a small hardy type in the lagoon area. Horses are rare owing to the ravages of trypanosomiasis. Poultry are mainly confined to the south of the country.

Estimated output of livestock products in 2004 included 21,100 tons of beef and veal; 6,800 tons of sheep and goat meat; and 3,900 tons of pork. Although the livestock population had increased by 40% in the 1990s, Benin still imports substantial amounts of meat and poultry to meet local demand.

²⁴FISHING

Ocean fishing, which had been carried on largely by Ghanaian fishermen, is gaining importance at Cotonou (where a fishing port was opened in 1971) and other coastal centers. Under an agreement with the Senegal government, Senegalese fishermen introduced deep-sea-fishing methods to the Beninese, and a national fishing company was established as a joint venture with Libya. Exports of fish commodities amounted to nearly \$1.9 million in 2003. Lagoon and river fishing remain of primary importance; of an estimated catch of 41,900 tons in 2003, 30,000 tons were from inland waters. The production of fish steadily declined during the 1980s due to over fishing and ecological degradation, but started increasing by the mid-1990s. In 2003, fishery products accounted for 2.8% of agricultural exports.

²⁵FORESTRY

There are about 3.4 million hectares (nearly 8.4 million acres) classified as forest and woodland, about 31% of the total land area. Most forests are in northern Benin, and exploitation is subject to public control. Timber production is small. Firewood, charcoal,

and building wood for local use are the most important forest products. In 2003, 494,000 cu m (17.4 million cu ft) of roundwood were produced, down from 6.2 million cu m (218 million cu ft) in 2000. However, the value of forest product exports increased from \$1.18 billion in 2000 to \$8.59 billion in 2003. American Peace Corps volunteers have assisted with the development of the forestry sector, with special attention on the dilemma between ecological balance and fuelwood production.

²⁶MINING

With the exception of oil, Benin was relatively poor in mineral resources, all of which belonged to the government. Sedimentary phosphate deposits were located along the Mekrou River in the north. There was low-grade iron ore at Loumbou-Loumbou and Madekali, in the Borgou district, where surveys discovered resources of more than 500 million tons. Development of the hydroelectric power station was seen as a key factor in the future potential development of the iron ore and phosphate deposits. Limestone was quarried for use in cement plants. There was potential for small-scale gold mining in the Atacora gold zone, in the northwest. Other mineral resources included chromium, rutile, and diamonds; small quantities of industrial diamonds were exported. In 2004, the country produced 250,000 metric tons of hydraulic cement, 21,000 metric tons of clay, 20 kg of gold, and 29,000 cubic meters of gravel.

²⁷ENERGY AND POWER

Production from the Sémé offshore oil field began in October 1982 by Saga Petroleum, a Norwegian firm working under a service contract. The field yielded 1.35 million barrels of oil in 1991. In 1990, Benin exported an estimated 1.27 million barrels of crude oil. In 1986, the contract was transferred to Pan Ocean Oil (Panoco), a Swiss-based US firm, but loans to Benin from international development agencies were frozen because the company could not furnish satisfactory financial and capability statements; it withdrew, forcing Benin to take over oil production. Reserves, which were estimated at 44 million barrels, were considered sufficient to meet domestic needs, but there is currently no refinery in Benin; consequently, refined petroleum products have to be re-imported. In 2002, imports of refined petroleum products amounted to 12,600 barrels per day.

Electrical generating capacity in 2002, totaled 0.122 million kW. Total domestic power output in that same year was 0.055 billion kWh, of which hydropower accounted for 0.002 billion kWh and fossil fuels for the rest. Electricity consumption in 2002 was 0.488 billion kWh. An agreement was signed with Togo and Ghana in 1967 under which Benin receives low-cost electric power from the Akosombo Dam on the Volta River in Ghana. Total electricity imports for 2002 were estimated at 0.4370 billion kWh. Togo and Benin are constructing a dam on the Mono River, along the Togo border, that will feed a power station to supply the southern regions of both countries.

²⁸INDUSTRY

Benin's industrial sector accounted for 13.6% of GDP in 2005. Industrial activity centers primarily on construction materials, chemical production, textiles, and the processing of agricultural products. Enterprises such as the Onigbolo cement factory and the Savé sugar refinery have characterized Benin's industrial sector.

Production of crude steel ceased in 1993. Production of crude oil began in 1982 but ceased in the 1990s. The Sémé oil field near Cotonou was shut down in 1998, but there were plans to redevelop it. Exploration of oil is ongoing. Benin imports refined petroleum from Nigeria, and is involved in a planned \$500 million West African natural gas pipeline that will run 385 miles between Nigeria and Côte d'Ivoire. Gas delivery from the pipeline was expected to begin in 2005. Although work began at the pipeline's final terminus in late 2005, political questions about multinational oil companies' roles in the project have raised new concerns.

A textile factory at Parakout was revitalized with financing from the West African Development Bank. Benin's industrial electricity needs are met by hydroelectric power from Akosombo dam in Ghana and the Nangbeto dam on the Mono River in Togo. The Société Beninoise d'Electricité et d'Eau (SBEE) controls most electrical production within Benin (which is minimal), and the Communauté Electrique du Benin (CEB) imports the electricity from Ghana through Togo.

Together with other countries belonging to the West African Economic and Monetary Union (WAEMU), Benin adopted the common external tariff in 2000, which was designed to encourage domestic production. Revenues from the cotton sector are substantial, comprising 90% of Benin's foreign currency earnings.

Although the cotton industry remains state-owned, Benin has privatized its cement, textile, tobacco, and public transportation enterprises in recent years, in addition to breweries. Efforts to privatize SONAPRA, Benin's state-owned cotton enterprise, were scheduled to be completed in mid-2004. However, delays have prevented that from occurring.

²⁹SCIENCE AND TECHNOLOGY

Much of the scientific and technical research conducted in Benin is directed toward agriculture and is supported by France. The Benin Office of Mines, which is attached to the Ministry of Industry, Trade, and Tourism, is located at Cotonou; the Institute of Applied Research, founded in 1942, is at Porto-Novo. The National University of Benin in Cotonou has faculties of scientific and technical studies, health sciences, and agriculture. In 1987–97, science and engineering students accounted for 18% of college and university enrollments.

³⁰DOMESTIC TRADE

Despite the economy's reliance on subsistence agriculture, Benin has developed into a West African trading center. Except in Cotonou and Porto-Novo, retailers deal in a wide variety of goods rather than specializing in a few products. In the two larger towns, some shops specialize in such lines as dry goods, foodstuffs, and hardware. In the smaller towns, bazaars and individual merchants and peddlers deal in locally grown products and a few imported items. Domestic trade is generally on a cash basis, but in the countryside barter is common. Advertising is not widely used.

Many small business are privately owned by Beninese residents, but a number of enterprises are held by foreigners, particularly French nationals. Since 2001, there has been a somewhat reluctant effort on behalf of the government for greater privatization of industries such as telecommunications, utilities, and agriculture.

Principal Trading Partners – Benin (2002)				
(In millions of US dollars)				
Country	Exports	Imports	Balance	
World	304.0	727.0	-423.0	
Nigeria	67.6	27.8	39.8	
India	43.3	14.1	29.2	
Ghana	26.5	40.4	-13.9	
Indonesia	24.1	5.2	18.9	
China	16.9	46.7	-29.8	
Italy-San Marino-Holy See	12.8	23.5	-10.7	
Pakistan	12.8	0.8	12.0	
Thailand	12.6	20.4	-7.8	

(...) data not available or not significant.

France-Monaco

SOURCE: 2003 International Trade Statistics Yearbook, New York: United Nations, 2004.

119

9.0

174.3

-162 4

9.0

Business hours are from 9:30 AM to 1 PM and from 4 to 7 PM Monday through Friday, from 3 to 7 PM on Saturday, and from 9 to 11 AM on Sunday. Banks are open on weekdays from 8 to 11 AM and 3 to 5 PM Monday through Friday.

³¹FOREIGN TRADE

Benin consistently runs a trade deficit. The leading exports are cotton, uranium and thorium ores, cottonseeds, and cigarettes. Leading imports are foodstuffs, petroleum products, beverages, tobacco, capital goods, and light consumer products.

As of 2004, Benin's main trading partners for exports were: China (29.5%), India (18.8%), Ghana (6.4%), Niger (6%), Indonesia (4.3%) and Nigeria (4.3%). Benin imports products primar-

Balance of Payments – Benin (2001) (In millions of US dollars)			
Balance on goods	-179.5		
Imports	-553.0		
Exports	373.5		
Balance on services	-44.8		
Balance on income	-13.5		
Current transfers	77.3		
Capital Account		70.	
Financial Account		40.	
Direct investment abroad	-2.3		
Direct investment in Benin	43.9		
Portfolio investment assets	3.1		
Portfolio investment liabilities	-0.4		
Financial derivatives	-0.2		
Other investment assets	-34.4		
Other investment liabilities	30.8		
Net Errors and Omissions		3.0	
Reserves and Related Items		46.	
() data not available or not significar	nt.		

ily from China (32.2%), France (13%), Thailand (6.7%), and Côte d'Ivoire (5.3%).

³²BALANCE OF PAYMENTS

Large annual transfers from the French government and other sources are necessary for Benin to offset its chronic trade deficit. As producer prices declined in the late 1980s, Benin's export revenues fell sharply. By 1989 and 1990, foreign aid matched export earnings. Benin's current account deteriorated sharply from the years of high prices for crude oil exports, and since oil production slowed down in the 1990s. A growing dependence on imports also increased the deficit, but official statistics do not include substantial amounts of informal trade flows to neighboring countries.

Benin accepted an IMF structural adjustment program in the early 1990s. The IMF formula called for modest real GDP growth, reducing public sector employment, improving tax collection and privatizing of public-sector enterprises. In addition, Benin's government initiated tariff reforms and lifted price controls. While debt cancellations by the United States and France helped bring the debt-service ratio down to 7.0%, Benin still has a serious debt problem that has only partially been resolved.

The US Central Intelligence Agency (CIA) reported that in 2005 the Benin's exports were \$826.2 million while imports totaled \$1.043 billion resulting in a trade deficit of \$155.1 million.

³³BANKING AND SECURITIES

In 1959, the Central Bank of the West African States (Banque Centrale des États de l'Afrique de l'Ouest-BCEAO) succeeded the Currency Board of French West Africa and Togo as the bank of issue for the former French West African territories. In 1962, it was reorganized as the joint note-issue bank, and in 2000 included Benin, Burkina Faso, Côte d'Ivoire, Guinea-Bissau, Mali, Niger, Senegal, and Togo. BCEAO notes, known as CFA francs, are unreservedly guaranteed by France. Foreign exchange receipts of the member states go into the franc area's exchange pool, which in turn covers their foreign exchange requirements.

In December 1974, the government nationalized the banking sector, amalgamating the three main commercial banks into the Commercial Bank of Benin. There is also the Benin Development Bank. Other commercial banks include the Bank of Africa Benin, Banque Internationale du Benin, Ecobank-Benin, the Financial Bank, Equibail-Benin, Credit du Benin, Continental Bank Benin, and Credit Promotional Benin.

The International Monetary Fund reports that in 2001, currency and demand deposits—an aggregate commonly known as M1—were equal to \$548.1 million. In that same year, M2—an aggregate equal to M1 plus savings deposits, small time deposits, and money market mutual funds—was \$734.7 million. The money market rate, the rate at which financial institutions lend to one another in the short term, was 4.95%. The discount rate, the interest rate at which the central bank lends to financial institutions in the short term, was 6.5%.

There is no securities market in Benin.

³⁴INSURANCE

Insurance companies were nationalized in 1974, and the National Society of Insurance and Reinsurance (SONAR) is the state agency.

³⁵PUBLIC FINANCE

Benin has both an ordinary and a development budget. High personnel costs have been a continuing problem in Benin, which has a surfeit of civil servants. Many government-backed enterprises are near bankruptcy and some are barely functioning. The fiscal year follows the calendar year. Most investment expenditure is financed by foreign loans and grants. During the 1980s, the external debt nearly tripled, and stood at \$909 million by 1988. In 1989, the government rescheduled its arrears through the Paris Club. Since 1991 Benin has been implementing a structural adjustment program supported by the World Bank. The program calls for reduced fiscal expenditures, deregulation of trade, and the privatization of money losing state-owned enterprises. Economic aid amounted to \$265 million in 2003, although Benin was eligible to receive debt relief under the Heavily Indebted Poor Countries (HIPC) initiative.

The US Central Intelligence Agency (CIA) estimated that in 2005 Benin's central government took in revenues of approximately \$766.8 million and had expenditures of \$1 billion. Revenues minus expenditures totaled approximately -\$250.2 million. Total external debt was \$1.6 billion.

³⁶TAXATION

Indirect taxes provide almost 60% of government revenues, and direct taxes, about 25%. The corporate tax rate had been reduced to 35% from 38% in 2003. The top marginal rate for personal income tax was reported to have increased to 60% in 2003, from 35%, although the marginal rate for the average taxpayer was 6%.

A value-added tax (VAT) with a standard rate of 18% was introduced in 1991. In 2003, an estimated three-fourths of VAT collected was collected on imports, despite the fact that most imports, including those pursuant to all government contracts and most investments, are exempt from VAT. There is also a 1% community solidarity levy.

³⁷CUSTOMS AND DUTIES

Benin enacted a common external tariff, which has eliminated most nontariff trade barriers. A fiscal import duty has rates of: 0%; 5%; 10%; 15%; and 20% according to tariff class. Port security is an issue of pressing concern, with theft as a major problem. Bonded warehouses are available, but difficult to come by. A port police was established in 1999 to combat the crime problems, but it has had little impact on the situation.

³⁸FOREIGN INVESTMENT

With government privatization of the nationalized industrial sector well under way, the 1980s–90s were a period of considerable investment activity in Benin. In the financial sector, Rasmal Finance, a Swiss banking interest backed by American Express and Citicorp; Ecobank, based in Togo and correspondent for the Midland Bank; the Bank of Africa, a Malian financial interest; and the

Banque Internationale de Bénin, a Nigerian consortium, have operated in Benin since 1989.

Rothmans-UK invested in the formerly state-run cigarette factory. An American private investor has entered the steel industry, manufacturing reinforcing bars and roofing materials. While current oil reserves are negligible, investments in further exploration possibilities offshore have been considerable. Formerly state-owned cement, auto parts, and stationery supply operations have also been privatized. La Beninoise (brewery) brought us\$13.7 million; Sotraz (public transportation), brought us\$73,752. In terms of legislation, Benin adopted an investment code in 1990 designed to attract private sector investment. The Beninese government requires that nationals partly own privatized companies.

Other arenas of interest to foreign investors are the potential for building apparel factors in Benin and investments in tourism. A Chinese-European joint venture was reportedly considering plans for an apparel factory in Seme. Tourism investment has been increasing, with plans to establish a tourism investment zone along the country's breathtakingly beautiful coastline. Bidders were sought in 2004 for the Benin Marina Hotel, which previously had been managed by Sheraton.

Foreign direct investment (FDI) in Benin has been steadily increasing since Benin's transition to a democratic government in the early 1990s. According to the UN Conference on Trade and Development, FDI averaged \$39 million between 1985 and 1995. Since then, it has risen from \$44 million in 2001 to \$60 million in 2004. Benin reported holdings of \$291 million in FDI stocks in 2004, accounting for about 7% of its GDP.

³⁹ECONOMIC DEVELOPMENT

Benin's economic development goals rest on the government's ability to carry out privatization schemes mapped out initially in 2001. Although progress has been slow in some sectors, privatization efforts are ongoing in telecommunications, water, electricity, and agriculture.

Economic development was conducted within the context of a 2000–2004 International Monetary Fund (IMF) Poverty Reduction and Growth Facility (PRGF), and the Heavily Indebted Poor Countries (HIPC) Initiative with the IMF and the World Bank. The devaluation of the CFA (Communauté Financière Africaine) franc, the local currency, in 1994, made imports more expensive and brought the CFA Fr closer in value to the Nigerian currency. This was meant to inhibit imports while stimulating local production and raw material exports, but little progress was made in these areas by 2003.

While privatization efforts were mixed, an IMF assessment completed in 2004 noted Benin's willingness to shift its macroeconomic policies to comply with market-oriented reforms. Foreign investment in the country remains relatively strong, and the receipt of a B+ rating by Standard & Poor's was expected to encourage more private sector interest.

The economy has grown steadily in the early 21st century and most social indicators of standard of living have shown improvement. Nevertheless, a high incidence of poverty, a continued reliance on agriculture and political resistance to structural reforms may continue to hinder growth for the long term.

⁴⁰SOCIAL DEVELOPMENT

A social insurance system provides benefits to employed persons with a special system for public employees. The first law was established in 1970, and was updated in 2003. It is funded by contributions from employees and employers. It provides pensions for old age, disability, and survivorship. Maternity benefits, worker's compensation, and a family allowance program, financed entirely by employers, are also offered. The majority of the population, however, are self-employed or work in the agricultural sector and fall outside the scope of these programs.

Although the law provides for equality for women, they are victims of discrimination in most areas of society. Domestic violence and spousal abuse are common and the police generally hesitate to interfere.

Although outlawed in 2003, female circumcision, also known as female genital mutilation, is still widely practiced in Benin. This practice is both physically and psychologically harmful to girls and women, and in some cases may cause death. Some traditional practices inflict hardship and violence on children, and child labor remains a serious problem. In 2004, trafficking of women and children continued to be widespread.

Human rights are somewhat protected in Benin. Reports of killings and beatings by police, arbitrary arrests and detentions continue. Prison conditions continue to be harsh.

⁴¹HEALTH

Most serious epidemic diseases have been brought under control by mobile health units and other facilities. Yaws has been almost totally eradicated in the northern part of the country. Sleeping sickness (trypanosomiasis) has also been greatly reduced in the north and yellow fever has all but disappeared. Meningitis, once endemic in the north, now appears only sporadically and measures against tuberculosis have been intensified. In 2002, 203 new cases of cholera were reported. Malnutrition was prevalent in an estimated 25% of children under five years old. Access to safe water had improved to 63% by 2000 (between 1990 and 1995, only 20% had access to safe water), but only 23% of the population had adequate sanitation. Estimated average life expectancy in 2005 was 53 years.

As of 2004, there were an estimated 6 physicians and 20 nurses per 100,000 people. Total health care expenditure was estimated at 3.3% of GDP.

About 16% of married women (age 15 to 49) used contraception in 2000. The maternal mortality rate was estimated at 500 per 100,000 live births. The infant mortality rate in 2005 was 81 per 1,000 live births. The total fertility rate was 6.4 per woman in 1999. Nearly half of the women in Benin undergo female genital mutilation.

The HIV/AIDS prevalence was 1.90 per 100 adults in 2003. As of 2004, there were approximately 68,000 people living with HIV/AIDS in the country. There were an estimated 5,800 deaths from AIDS in 2003

The government of Benin has set goals of expanding its health care system, upgrading the quality of first referral care, promoting private sector care, and improving public sector care.

⁴²HOUSING

Improvement in overall appearance and in sanitation facilities in towns and villages has been fostered by the government. Lowcost housing has been provided by a public corporation backed by French development funds.

Over the past decade, many residents have been looking to build more modern "western" style homes. However, most of the construction materials for such a structure need to be imported, making materials (and labor) too expensive for many residents to consider this an option. In the rural areas, the typical dwelling of northern Benin is a round hut of beaten mud with a conical roof of thatch. In southern Benin, rectangular huts with sloping roofs of palm or straw thatch are more usual. Along the coastal lagoons, houses are often built on stilts.

⁴³EDUCATION

During the French colonial period, Benin produced the educational elite of French West Africa. The percentage of primary-school attendance was higher than in any other French West African territory, largely because of intense missionary activity. The educational system is patterned on that of France, but changes have been introduced to modify the elitist system and to adapt the curriculum to local needs and traditions. The most significant change has been the takeover of mission schools following legislation in 1975, by which the state made all education free, public, secular, and compulsory from ages 6 to 12.

Primary school covers a six-year course of study. For secondary studies, students may choose between a seven-year general education program or a six-year technical program. At last estimates (1999) primary school enrollment was at about 55% of age-eligible students; 67% for boys and 44% for girls. In 2001, secondary school enrollment was estimated at about 19% of eligible children; 26% for boys and 12% for girls. The student-to-teacher ratio for primary school was at about 54:1 in 2000; the ratio for secondary school was about 22:1. In 2003, it was estimated that about 51% of all students complete their primary education.

The National University of Benin at Cotonou, founded in 1970, offers courses in agriculture, medicine, liberal arts, science, law, economics, and politics. There are at least eight other institutes of higher learning in the country. In 2001, there were about 19,000 students enrolled in higher education programs. The adult literacy rate for 2004 was estimated at about 33.6%, with 46.4% for males and 22.6% for females.

As of 2003, public expenditure on education was estimated at 3.3% of GDP.

⁴⁴LIBRARIES AND MUSEUMS

The National Archives and National Library, which has around 35,000 volumes, are in Porto-Novo. Also in the capital are the Institute of Applied Research, which maintains a research collection of 8,000 volumes and the library of the National University of Benin with 50,000 volumes. The French Cultural Center in Cotonou maintains a library of 30,000 volumes. The library of the National University of Benin in Cotonou serves as a depository library of the United Nations. There are historical museums in Abomey and Ouidah, an ethnological museums in Porto-Novo, and Cotonou, and a museum of natural history and ethnography in Parakou.

There are monuments and historical sites maintained by the government and three zoos and botanical gardens.

⁴⁵MEDIA

Virtually all media in Benin are controlled by the government. The state provides telegraph and telephone service and government-owned radio and television services broadcast in French, English, and 18 indigenous languages. In 2003, there were an estimated nine mainline telephones for every 1,000 people. The same year, there were approximately 34 mobile phones in use for every 1,000 people.

As of 2005, there was one state TV channel, a few commercial TV channels. and more than 30 state, commercial and local radio stations. In 2003, there were an estimated 445 radios and 12 television sets for every 1,000 people. The same year, there were 3.7 personal computers for every 1,000 people and 10 of every 1,000 people had access to the Internet.

In 2002, there was only one daily newspaper; *Ehuzu* (also known as *La Nation*), is the primary government publication, with a daily circulation of about 12,000. There are about 50 other newspapers and periodicals. Weeklies included *La Gazette du Golfe* (circulation 18,000) and *Le Forum de la Semaine*. Other publications included *L'Opinion* and *Tam-Tam Express* (8,000 every other week). All were published in Cotonou. There are also several general interest and a few special interest periodicals

The Constitution of Benin ensures freedom of expression, including speech and the press, and the government is said to respect this freedom.

⁴⁶ORGANIZATIONS

The Chamber of Commerce and Industry of Benin is in Cotonou. There are professional organizations for teachers and doctors.

The Organization of Revolutionary Youth of Benin, founded in 1983, has about 150,000 members from all parts of Benin. The organization has direct relations with all youth-serving ministries of the Government and is affiliated with the Pan African Youth Movement and the World Federation of Democratic Youth. The Scoutisme Béninois is a scouting organization sponsoring both Boy Scouts and Girl Guides. There are also organizations of the Junior Chamber of Benin, YMCA/YWCA, and the Special Olympics.

There are active chapters of the Red Cross, Amnesty International, Africare, Caritas, and Friends of the Earth.

⁴⁷TOURISM, TRAVEL, AND RECREATION

Benin has great potential for tourism, and the government is striving to develop this sector of the economy. The country has a rich cultural heritage, varied scenery, and impressive national parks. The tourist industry remains underdeveloped. For trips to the Pendjari game park, there is a small (21-room) hotel in Porga. In

2000, there were 2,733 hotel rooms, with 5,040 beds and an 11% occupancy rate. In 2002 there were 72,288 visitor arrivals.

Tourist attractions include the lake village of Ganvie, two game parks in the north, the ancient royal city of Abomey, several museums, and beaches. Hunting lodges have been built to foster safaris in the two national parks, where efforts have also been made to preserve wild game. In the south are picturesque villages built on stilts over the waters of the coastal lagoons. A visa is required for all visitors except those from Denmark, Germany, France, Sweden, and many of the African nations. Proof of vaccination against yellow fever is required in most of West Africa. In 2004, the US Department of State estimated the daily cost of staying in Cotonou at \$167 per day, depending on the choice of hotel. In other regions, the cost was as low as \$87 per day.

⁴⁸FAMOUS BENINESE

Perhaps the most famous historical ruler in the area now known as Benin was Béhanzin (d.1906), who was king of Abomey from 1889 until he was defeated by the French in 1894. The best-known modern Beninese are the political leaders Hubert Maga (1916–2000); Sourou-Migan Apithy (1913–1989); Justin T. Ahomadegbé (1917–2002); and Brig. Gen. Ahmed Mathieu Kérékou (b.1933). Nicephore Soglo (b.1934), a former World Bank economist, was elected president in 1991 in Benin's first multiparty presidential election. In 1996, he lost his bid for reelection to Kérékou in a runoff.

⁴⁹DEPENDENCIES

Benin has no territories or colonies.

⁵⁰BIBLIOGRAPHY

Alpern, Stanley B. *Amazons of Black Sparta: the Women's Warriors of Dahomey*. New York: New York University Press, 1998.

Ben-Amos, Paula. Art, Innovation, and Politics in Eighteenth-century Benin. Bloomington: Indiana University Press, 1999.

Caulfield, Annie. *Show Me the Magic: Travels Round Benin by Taxi.* London: Penguin, 2003.

Decalo, Samuel. *Historical Dictionary of Benin*. 3rd ed. Metuchen, N.J.: Scarecrow Press, 1995.

Duchateau, Armand. *Benin: Royal Art of Africa*. Houston: Houston Museum of Fine Arts, 1994.

Edgerton, Robert B. Women Warriors: The Amazons of Dahomey and the Nature of War. Boulder, Colo.: Westview Press, 2000.

Houngnikpo, Mathurin C. Determinants of Democratization in Africa: A Comparative Study of Benin and Togo. Lanham, Md.: University Press of America, 2001.

Law, Robin. *The Slave Coast of West Africa*, 1550–1750: the Impact of the Atlantic Slave Trade on an African Society. New York: Oxford University Press, 1991.

Zeilig, Leo and David Seddon. *A Political and Economic Dictionary of Africa*. Philadelphia: Routledge/Taylor and Francis, 2005.



BOTSWANA

Republic of Botswana



CAPITAL: Gaborone

FLAG: The flag of Botswana consists of five horizontal stripes. The top and bottom stripes are light blue and wider than the middle stripe, which is black. The blue stripes are separated from the black by thin white stripes.

ANTHEM: Fatshe La Rona (Blessed Country).

MONETARY UNIT: On 23 August 1976, the pula (P) of 100 thebe replaced the South African rand (R) as Botswana's legal currency. There are coins of 1, 2, 5, 10, 25, 50 thebe and 1 pula, and notes of 2, 5, 10, 20, 50 and 100 pula. P1 = \$0.19380 (or \$1 = \$5.16) as of 2005.

WEIGHTS AND MEASURES: The metric system is the legal standard.

HOLIDAYS: New Year's Day, 1 January; President's Day, 15 July; Botswana Days, 30 September–1 October; Christmas, 25 December; Boxing Day, 26 December. Movable holidays include Good Friday, Easter Monday, and Ascension.

TIME: 2 PM = noon GMT.

¹LOCATION, SIZE, AND EXTENT

A landlocked country in southern Africa, Botswana has a total area of 600,370 sq km (231,804 sq mi), extending 1,110 km (690 mi) NNE–SSW and 960 km (597 mi) EWE–WNW. Comparatively, the area occupied by Botswana is slightly smaller than the state of Texas. It meets Zambia at a point in the N and is bordered on the NE by Zimbabwe, on the SE and S by South Africa, and on the W and N by Namibia, with a total land boundary length of 4,013 km (2,493 mi).

²TOPOGRAPHY

The country is a broad tableland with a mean altitude of 1,000 m (3,300 ft). A vast plateau about 1,200 m (4,000 ft) in height, extending from near Kanye north to the Zimbabwean border, divides the country into two distinct topographical regions. The eastern region is hilly bush country and grassland (veld). The Tsodilo Hills in the northwest contain the highest point in the country at about 1,489 m (4,884 ft). To the west lie the Okavango Swamps and the Kalahari Desert. The only sources of year-round surface water are the Chobe River in the north, the Limpopo in the southeast, and the Okavango in the northwest. The Limpopo is the longest river with a length of 1,600 km (1,000 mi). In seasons of heavy rainfall, floodwaters flow into the Makgadikgadi Salt Pans, Lake Ngami (the largest lake, 1,040 sq km/401 sq mi), and Lake Xau.

³CLIMATE

Most of the country has a subtropical climate, with cooler temperatures prevailing in the higher altitudes. Winter days are warm and nights are cool, with heavy frost common in the desert. Temperatures range from average maximums of 33°C (91°F) in January and 22°C (72°F) in July to average minimums of 18°C (64°F) in January and 5°C (41°F) in July. In August begin the seasonal winds

that blow from the west and carry sand and dust across the country. Rainfall normally averages 45 cm (18 in) but ranges from 69 cm (27 in) in the north to less than 25 cm (10 in) in the Kalahari; drought conditions prevailed in the early and mid-1980s.

⁴FLORA AND FAUNA

Although about 90% of Botswana is covered by some kind of savanna, even the Kalahari Desert contains adequate vegetation to support tens of thousands of wild animals. Common trees are the mopane, camel-thorn, motopi (shepherd's tree), and baobab. Botswana is a natural game reserve for most animals found in southern Africa, including lions, leopards, cheetahs, elephants, giraffes, zebras, hippopotamuses, rhinoceroses, African buffalo, hyenas, and 22 species of antelope. The duiker (a small, horned antelope), wildebeest (gnu), and springbok (gazelle) are familiar. As of 2002, there were at least 164 species of mammals, 184 species of birds, and over 2,100 species of plants.

⁵ENVIRONMENT

Overgrazing due to the rapid expansion of the cattle population is a continuing threat to the vegetation and wildlife of Botswana. There are 5 game reserves, 3 game sanctuaries, and 40 controlled hunting areas. About 18% of the land has been set aside as national parks and game reserves. Natural hazards to the environment include seasonal winds from the west that blow sand and dust across the country.

Botswana has a very limited water supply that is inadequate for its increasing population, and the nation's water shortage is exacerbated by periodic droughts. One major factor in Botswana's water supply problem is that 68% of the country is part of the Kalahari desert. The country has about 3 cu km of renewable water resources, 48% of which is used for farming. Almost all of Bo-

tswana's urban dwellers and 90% of its rural people have access to safe water

According to a 2006 report issued by the International Union for Conservation of Nature and Natural Resources (IUCN), the number of threatened species included 6 types of mammals and 9 species of birds. Endangered species included the black rhinoceros, the African hunting dog, and the African savannah elephant. Burchell's zebra has become extinct.

⁶POPULATION

The population of Botswana in 2005 was estimated by the United Nations (UN) at 1,640,000, which placed it at number 143 in population among the 193 nations of the world. In 2005, approximately 4% of the population was over 65 years of age, with another 39% of the population under 15 years of age. There were 97 males for every 100 females in the country. According to the UN, the annual population rate of change for 2005–2010 was expected to be -0.3%. The projected population for the year 2025 was 1,583,000. The population density was 3 per sq km (7 per sq mi).

The UN estimated that 54% of the population lived in urban areas in 2005, and that urban areas were growing at an annual rate of 0.54%. The capital city, Gaborone, had a population of 19,000 in that year. Other cities and their populations are Mahalapye, 109,811; Serowe, 153,035; Tutume 123,514; Bobonong, 66,964; Francistown, 87,000; Selebi-Phikwe, 52,300; Maun, 48,057; and Lobatse, 29,700.

The prevalence of HIV/AIDS has had a significant impact on the population of Botswana. The UN estimated that 38.5% of adults between the ages of 15–49 were living with HIV/AIDS in 2001. The AIDS epidemic causes higher death and infant mortality rates, and lowers life expectancy. Life expectancy dropped from 65 years in 1990 to 35 years in 2005.

⁷MIGRATION

At least 50,000 Botswanans are working in South Africa at any particular time. In 1991, 21,468 South African residents were listed as born in Botswana. Botswana had some 500 refugees at the end of 1992, about 40% from South Africa. In 1998, the United Nations High Commissioner for Refugees (UNHCR) had been planning to phase out its Botswana office by the end of the year. However, in October 1998 the influx of 2,500 asylum seekers from the Caprivi region of Namibia provided them with an urgent new caseload. As of 1999, the repatriation plan to return the Namibian refugees had been temporarily halted, due to a deterioration of the situation in the Caprivi region. In 2005, the net migration rate was estimated as 6.07 per 1,000 population. There were 52,000 migrants living in Botswana in 2000. In 2004 there were 3,800 refugees. The government views the immigration level as too high.

⁸ETHNIC GROUPS

The population, predominantly of Tswana stock (79%), is distributed among eight tribes, Batswana being the largest. The others include Bamangwato, Bakwena, Bangwaketsi, Bakgatla, Barolong, Bamalete, and Batlokwa. The next largest single group of indigenous peoples is the Kalanga, which accounts for about 11% of the

population. There are about 3% Basarwa (Bushmen). Kgalagadi and whites account for about 7%.

⁹LANGUAGES

Though English is the official language, it is only spoken by about 2.1% of the population (2001 census). Setswana is the most widely spoken language, spoken by about 78.2% of the population. About 7.9% of the population speak Kalanga and 2.8% speak Sekgalagadi. Other languages are used by about 8.6% of the population; 0.4% of the population did not specify their native language.

¹⁰RELIGIONS

It is estimated that about one-half the population are nominally Christian. Anglicans, Methodists, and the United Congregational Church of Southern Africa—formerly the London Missionary Society—are the largest groups. Other congregations include Lutherans, Roman Catholics, the Church of Jesus Christ of Latter-Day Saints (Mormons), Seventh-Day Adventists, Jehovah's Witnesses, Baptists, the Dutch Reformed Church, Mennonites, and other Christian denominations. Most people practice a blend of indigenous beliefs alongside of their Christianity. About 1% of the population is Muslim and about 1% is Hindu. There is a small community of Bahai's.

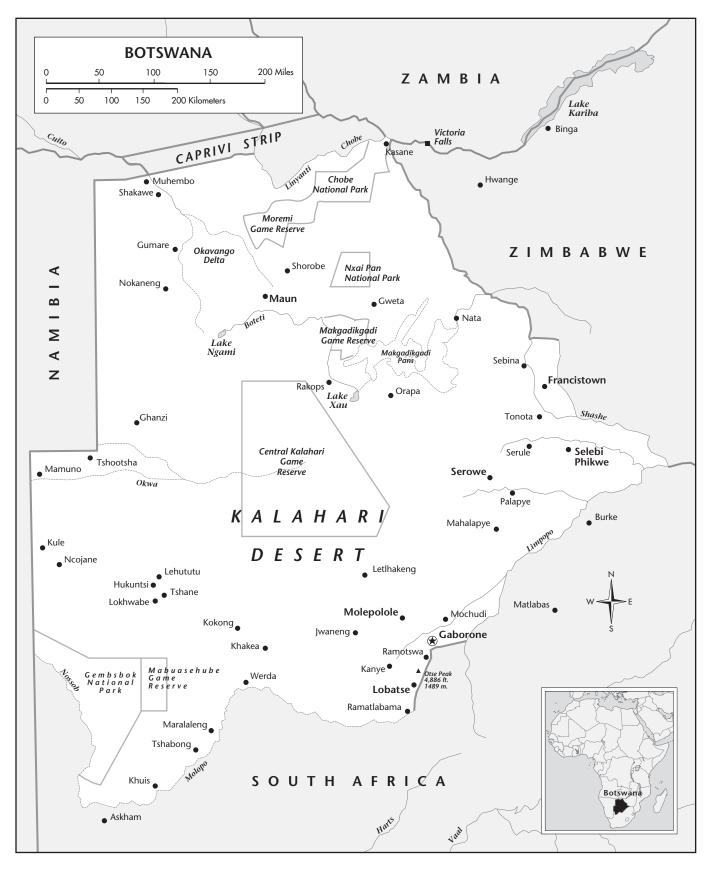
Freedom of religion is provided for in the constitution and this right is generally respected in practice. Religious groups, like all organizations within the country, must be registered with the state Registrar of Societies, a department of the Ministry of Labor and Home Affairs. Some Christian holidays are celebrated as public holidays.

¹¹TRANSPORTATION

In 2003, Botswana had 25,233 km (15,694 mi) of roads, of which 8,867 km (5,506 mi) were paved. Bituminous roads have been extended to the Zambian and Zimbabwean borders, thereby reducing Botswana's economic dependence on South Africa. In 2003, there were 52,120 passenger cars and 75,400 commercial vehicles in Botswana.

The main railroad from Cape Town in South Africa to Bulawayo in Zimbabwe runs through Botswana for a distance of 641 km (398 mi), connecting Lobatse, Gaborone, and Francistown. Two branch lines totaling 71 km (44 mi) connect the coal field of Morupule and the copper-nickel complex at Selebi-Phikwe with the main line; these lines are owned by Botswana but operated by National Railways of Zimbabwe. In 1991, a new 165 km (103 mi) spur connecting Sua Pan to Francistown was completed, at a cost of \$45 million. Botswana had a total of 888 km (552 mi) of narrow gauge railways in 2004.

In 2004 there were an estimated 85 airports, 10 of which (as of 2005), were paved. The government-owned Air Botswana operates scheduled flights to Francistown, Gaborone, Maun, and Selebi-Phikwe. There is international service to Johannesburg, South Africa; Mbabane, Swaziland; and Harare, Zimbabwe. A new international airport near Gaborone was opened in 1984. Air passengers arriving to and departing from Botswana during 2003 totaled about 183,000.



LOCATION: 17°47′ to 26°54′ s; 20° to 29°21′ E. BOUNDARY LENGTHS: Zimbabwe, 813 kilometers (505 miles); South Africa (including Bophuthatswana), 1,778 kilometers (1,105 miles); Namibia (South West Africa), 1,461 kilometers (908 miles). LOCATION: 17°47′ to 26°54′s; 20° to 29°21′E. BOUNDARY LENGTHS: Zimbabwe, 813 kilometers (505 miles); South Africa, 1,840 kilometers (1,141 miles); Namibia, 1,360 kilometers (843 miles).

¹²HISTORY

According to tradition, the founder of the Batswana tribe was a 14th-century chief named Mogale. His great-great-grandson Malope had three sons, Kwena, Ngwaketse, and Ngwato, who became the chiefs of the major tribes that now inhabit Botswana.

The foundations of the modern state lie in the 1820–70 period, when the Batswana suffered many tribulations at the hands of the Matabele. In 1872, Khama III became chief of the Bamangwato. He was the son of Chief Sekgoma, the only Batswana chief who had succeeded in turning back the Matabele. Up to that time, the Batswana had no permanent contact with Europeans, except for the missionaries Robert and Mary Moffat and David Livingstone, who had established missions in the first half of the 19th century. But with increased exploration and the partition of southern Africa among the European powers, hostility developed between the Batswana and the Boer trekkers from the Transvaal. Khama III appealed to the United Kingdom for assistance, and in 1885 the whole of what was then known as Bechuanaland was proclaimed to be under the protection of Queen Victoria. The territory south of the Molopo River was constituted a crown colony called British Bechuanaland, and in 1895 it was incorporated into South Africa. The northern part of the territory, the Bechuanaland Protectorate, remained under the protection of the British crown, the powers of which, beginning in 1891, were exercised by the high commissioner in South Africa. The South African Act of Union of 1909, which created the Union (now Republic) of South Africa, provided for the eventual transfer to South Africa of Bechuanaland and the two other High Commission Territories, Basutoland and Swaziland, despite their requests to the contrary. The provision was dropped in 1961, after the withdrawal of South Africa from the Commonwealth.

The first significant political progress was made in 1921–22 with the creation of European and African advisory councils, added to which was a joint advisory council. In 1961, executive and legislative councils were created. A major step on the road to independence was taken in 1965 with the implementation of Bechuanaland's self-government constitution under Seretse Khama, the former chief-designate of the Bamangwato, who had become prime minister after Bechuanaland's first general elections. Final constitutional talks were held in London in February 1966, and on 30 September 1966, under the leadership of President Khama, the newly named Republic of Botswana came into being.

On 18 October 1969, the Botswana Democratic Party (BDP), under the leadership of Sir Seretse Khama, was returned to power in the general elections, and he was sworn in for a second term as president on 22 October. Khama was reelected president after the BDP won 27 out of 32 regular elective seats in the National Assembly in national elections held on 26 October 1974. During this first decade of independence, Botswana refused to support the United Nations (UN) sanctions against South Africa because, although officially opposed to apartheid, Botswana recognized its own economic dependence on South Africa. Following the 1969 elections, President Khama banned the import of goods from the white minority regime in Rhodesia (now Zimbabwe). Tensions were high in the 1970s as Botswana harbored 20,000 refugees from Rhodesia, and Rhodesian forces several times crossed into Botswana on "hot pursuit" raids against guerrillas.

In elections held in October 1979, the BDP won 29 of the 32 elective seats, and Khama was elected to a fourth presidential term. He died in 1980 and was succeeded by Vice President Quett Ketumile Joni Masire, who was elected to a full five-year term on 10 September 1984. Masire was reelected on 7 October 1989 and the BDP won 31 and the BNF 3 of the elected assembly seats.

South Africa repeatedly, but fruitlessly, pressed Botswana to sign a mutual-security agreement, and it accused Botswana of harboring insurgents opposed to the Pretoria regime and allowing them to mount acts of terrorism and sabotage against South Africa, a charge Botswana denied. An attack by South African commandos on 14 June 1985, aimed at South African refugees, killed at least 15 people in Gaborone. Further South African border violations and attacks on targets in Botswana took place during 1986, but such incursions had ended by 1988. In 1992 the two countries established formal diplomatic relations.

Before the 1994 legislative elections, the assembly was expanded to 44 seats, 40 of which would be elected, with the majority party given the right to appoint the remaining 4 seats. The opposition maneuvered before the election, attempting to form a broad coalition to unseat the BDP, which had so dominated the country since independence. Many opposition politicians insisted on electoral reforms, specifically the introduction of absentee balloting (20% of the population were migrant workers) and the lowering of the voting age from 21 to 18. On 15 October the elections were held and the BDP won a significant majority of seats in the assembly. The assembly named Masire president on 17 October. In November 1995, amidst worsening economic conditions and civil unrest, the government announced constitutional reforms, which limited the president to two terms, although a stipulation was added that the rule would not apply to the sitting president. The voting age was also lowered to 18, but no action was taken to introduce absentee balloting.

On 1 April 1998, Festus Mogae succeeded Quett Masire after the latter stepped down. Mogae was subsequently elected president in the 16 October 1999 polls with 54.3% of the National Assembly vote. He faced a number of issues such as environmental degradation, the need to diversify the economy, and political power struggles within the ruling party.

The Botswanan general election of 2004 was fought between the Botswana Democratic Party (BDP) and eight opposition parties. A total of 57 seats in the parliament were contested. The election was won by the BDP which won 51.7 % of popular votes and obtained 44 seats in the new parliament. The largest opposition party, the Botswana National Front (BNF) won 26% of the popular vote and 12 seats. The Botswana Congress Party (BCP) won 17% of the popular vote and only 1 seat. Voter turnout in the 2004 general election was 76%. The other five smaller political parties did not win any seats. The BNF accused the country's Independent Election Commission of fundamental errors in its conduct of voter registrations. The leader of BDP, Festus Mogae, was serving his second and last term as President of Botswana. Although the political landscape in Botswana has been dominated by the BDP since independence, the country has a flourishing multiparty constitutional democracy. As of 2004, each of the elections since independence were freely and fairly contested and had been held on schedule.

The escalating HIV/AIDS pandemic has meant that political and economic challenges have taken a back seat. As of 2003, Botswana had one of the highest HIV/AIDS adult prevalence rates in the world. The government's goal was to have no new infections by 2016, and Botswana has been commended for being the first country in Africa to widely distribute antiretroviral drugs through its public health system.

¹³GOVERNMENT

Under the 1965 constitution, as subsequently modified, Botswana is a republic. It is Africa's longest continuous multiparty democracy. The president is the chief of state, chief executive, and commander-in-chief of the armed forces. He is elected by a simple majority of the National Assembly. The president appoints a cabinet from among the National Assembly members, including the vice president, who also serves as a cabinet minister. The president also has the power to declare war, and he can summon or dissolve the National Assembly at any time. He can veto any bill, but if it is passed again within six months, he must either sign it or dissolve the Assembly.

The bi-cameral parliament consists of a National Assembly and a House of Chiefs. The National Assembly comprises 61 seats—57 are directly elected members and 4 are appointed by the majority party. After a no-confidence vote, the Assembly must be dissolved, or the president must resign. The House of Chiefs is largely advisory and consists of the chiefs of the eight principal tribes, four chiefs elected from minority districts, and three others elected by the House. Any proposed bill relating to matters of tribal concern must be referred to the House of Chiefs before the Assembly can pass it. It was chaired by Chief Seepapitso IV as of 1997. All citizens of Botswana aged 18 and over are eligible to vote. Both the President and members of parliament are elected for five-year terms.

¹⁴POLITICAL PARTIES

Botswana has had multiparty competition since independence, although the Botswana Democratic Party (BDP), founded in late 1961 as the Bechuanaland Democratic Party by Seretse Khama, won every election since 1966 to 2004. The BDP gained prominence by advocating a gradual approach to independence through democracy, nonracialism, and a multiparty state. While maintaining opposition to apartheid, the BDP acknowledged Botswana's economic dependence on South Africa and the need to maintain friendly relations. Other parties included the Botswana People's Party (BPP), founded in 1960; the Botswana Independence Party (BIP), founded in 1964 under the leadership of Motsamai Mpho; and the Botswana National Front (BNF), which put up its first candidates in 1969.

In the March 1965 elections, the BDP won 28 of the 31 contested seats, and the BPP took the other 3. Seretse Khama became prime minister and appointed Quett Masire as deputy prime minister. Under the transitional constitutional provisions for the immediate postindependence period, they automatically acceded to the offices of president and vice president, respectively. The members elected to the Legislative Assembly in 1965 continued to hold office in the new National Assembly. The first postindependence elections were held on 18 October 1969; the BDP won 24 seats,

the BPP 3 seats, the BNF 3 seats, and the BIP 1 seat (only 31 seats were contested).

In the elections of 26 October 1974, the ruling BDP raised its total of elective seats to 27, while the BNF won 2 seats, the BPP 2, and the BIP 1. In the elections of October 1979, the BDP won 29 seats, the BNF 2, and the BIP 1. In elections held in September 1984, the BDP won 29 seats, the BNF 4, and the BPP 1. The division in the October, 1989 elections was BDP 31 and BNF 3. Since then, the opposition parties, largely concentrated in urban areas, formed a common front and threatened to boycott the 1994 elections unless electoral reforms were enacted. Principal among these demands were that the voting age be lowered from 21 to 18 and absentee balloting be allowed-20% of the country's electorate were migrant workers. However, the coalition collapsed before the election and the BNF ran alone, winning 13 of the 40 contested seats, with the BDP taking the rest. The Assembly was enlarged to 44 seats prior to balloting with four seats appointed by the majority.

In the parliamentary elections held on 16 October 1999, the BDP won 33 out of the 40 parliamentary seats. The remaining seats went to the Botswana National Front led by Otswoletse Moupo (6 seats) and the Botswana Congress Party led by Mokgweetsi Kgosipula (1 seat). A number of minor parties formed a coalition, but did not capture any seats. These were the United Action Party led by Ephraim Lepetu Setshwaelo, the Independence Freedom Party (IFP) led by Motsamai Mpho, and the Botswana Progressive Union (BPU) led by D. K. Kwele.

In the parliamentary elections held on 30 October 2004, the BDP led by Festus Mogae, won 51.73% of the popular vote and 44 of the 57 seats contested. BNF led by Motsweletse Moupo won 26.06% of the popular vote and 12 seats; and BCP led by Otlaadisa Koosaletse won 16.62% of the popular vote and only 1 seat. The other 5 smaller political parties that contested did not win any seat but in total won about 5% of the popular vote. These included the Botswana Alliance Movement led by Ephraim Lepetu Setshwaelo (2.84% of the popular vote), Botswana People's Party led by Motlatsi Molapise (1.91% of the popular vote), the New Democratic Front led by Dick Bayford (0.78% of the popular vote) and the Marx, Engels, Lenin, Stalin (MELS) Movement of Botswana led by Themba Joina (0.03% of the vote).

¹⁵LOCAL GOVERNMENT

Local government is carried out by 10 district councils and 5 town councils—Gaborone, Francistown, Lobatse, and Selebi-Phikwe. Executive authority in each district is vested in the district commissioner, who is appointed by the central government. The commissioner is assisted by the district council and the district development committee, which are partly appointed and partly elected. Botswana also has traditional village councils, called *kgotla*, which serve as public forums at which villagers can express opinions.

¹⁶JUDICIAL SYSTEM

The 1965 constitution provides for a high court, a court of appeal, and subordinate first-, second-, and third-class courts. The chief justice, appointed by the president, is chairman of the Judicial Services Commission, which advises the president on the appointment of other judges and magistrates. The African Courts Proclamation of 1961 provides for courts with competence in matters

of tribal law and custom, presided over by chiefs and headmen. A court of appeals for such cases was created in 1986. The custom-ary courts handle marital and property disputes as well as minor offenses. The judiciary is independent of the executive and the legislative branches. The legal system is based on Roman-Dutch law and local customary law.

¹⁷ARMED FORCES

The armed forces personnel of Botswana numbered 9,000 in 2005. The Army consisted of 8,500 members while the remaining 500 were in the Air Wing, which had 31 combat capable aircraft, including 15 fighter aircraft. There were also about 1,500 paramilitary police. The defense budget in 2005 totaled \$359 million.

¹⁸INTERNATIONAL COOPERATION

Botswana became a member of the United Nations (UN) on 17 October 1966 and is a member of the ECA and several nonregional specialized agencies. It is a member of the African Union, the ACP Group, and the WTO (1995). It belongs to the Southern African Customs Union (with South Africa, Lesotho, Namibia, and Swaziland) and the Preferential Trade Area for East and Southern Africa. Botswana also participates in the African Development Bank, the Commonwealth of Nations, G-77, and the Southern African Development Community (SADC), which maintains a secretariat at Gaborone. In 2000, the United States and Botswana jointly established the International Law Enforcement Academy (ILEA) in Gaborone. Botswana is part of the Nonaligned Movement. In environmental cooperation, Botswana is part of the Basel Convention, the Convention on Biological Diversity, Ramsar, the Kyoto Protocol, the Montréal Protocol, the Nuclear Test Ban Treaty, and the UN Conventions on the Law of the Sea, Climate Change, and Desertification.

¹⁹ECONOMY

Most economists regard Botswana as one of Africa's major success stories. The country's economy was dependent almost entirely on livestock production until the 1970s, when it became an important exporter of diamonds and other minerals. Then, the Botswana Development Corporation, adopting a conservative investment policy, actively sought foreign capital for investments in crop agriculture, tourism, and secondary industries. The rapid growth in diamond production helped Botswana achieve average high economic growth from independence through the early 2000s.

The diamond industry developed in 1971 in cooperation with De Beers Consolidated Mines. Botswana is the one of the world's largest producer of gem diamonds in value terms. It is also the one of the world's most diamond-dependent economy. Diamond production in 2003 stood at over 30 million carats. Botswana also produced copper-nickel matte production, and had significant coal deposits. Botswana had exploitable deposits in platinum, gold, and silver as well. Exploration for petroleum and natural gas deposits has been underway in western Botswana. As of 2003, Botswana was the second-largest mining producer by value (after South Africa, which is the largest mining producer in the world).

In spite of the gains recorded by the mining sector, agriculture employed more than 80% of the labor force in 2004. Provided with inadequate rainfall and poor soil, agriculture supplied only 50% of the country's food needs and accounted for only 4% of GDP

in 2003. Commercial farms played a critical role in agricultural and livestock production. Of Botswana's total output of sorghum, maize, millet, beans and pulses, 37% was produced by 100 of the 360 commercial farms. Ownership of the national herd of cattle was highly concentrated: 5% of households owned over 50%.

Botswana had the highest rate of economic growth in the world from 1966-1997 (averaging at 9.2%), after which it was adversely affected by the Asian financial crisis. Economic growth was 7.7% in 2000, 4.2% in 2004 and 3.3% in 2005; Botswana had an inflation rate of about 7% in 2004 and 8.3% in 2005. Although Botswana had an advanced infrastructure with good roads, communications, and dependable utilities, there was a general lack of technical and managerial skills among its workers. High rates of unemployment estimated at 23.8% in 2004 and severe poverty (estimated at 47% of the population living below the poverty line in 2002) keep the country from fully sharing its economic success with all its citizens. HIV/AIDS rates are among the highest in the world, with 37% of the sexually active population (defined as those between the ages of 15 and 49) being HIV positive in 2003. This high prevalence rate is expected to force a greater percentage of the population into poverty. Botswana was in the process of diversifying its economy in 2005, and was engaged in promoting sustainable development. It was encouraging foreign direct investment in non-mining sectors of the economy, including light manufacturing, tourism, financial services, and pharmaceuticals.

²⁰INCOME

The US Central Intelligence Agency (CIA) reports that in 2005 Botswana's gross domestic product (GDP) was estimated at \$16.6 billion. The CIA defines GDP as the value of all final goods and services produced within a nation in a given year and computed on the basis of purchasing power parity (PPP) rather than value as measured on the basis of the rate of exchange based on current dollars. The per capita GDP was estimated at \$10,100. The annual growth rate of GDP was estimated at 4.5%. The average inflation rate in 2005 was 8.3%. It was estimated that agriculture accounted for 2.4% of GDP, industry 46.9%, and services 50.7%.

According to the World Bank, in 2003 remittances from citizens working abroad totaled \$27 million or about \$16 per capita and accounted for approximately 0.4% of GDP. Foreign aid receipts amounted to \$30 million or about \$17 per capita and accounted for approximately 0.4% of the gross national income (GNI).

The World Bank reports that in 2003 household consumption in Botswana totaled \$2.03 billion or about \$1,177 per capita based on a GDP of \$7.5 billion, measured in current dollars rather than PPP. Household consumption includes expenditures of individuals, households, and nongovernmental organizations on goods and services, excluding purchases of dwellings. It was estimated that for the period 1990 to 2003 household consumption grew at an average annual rate of 3.0%. In 2001 it was estimated that approximately 24% of household consumption was spent on food, 12% on fuel, 2% on health care, and 7% on education. It was estimated that in 2003 about 47% of the population had incomes below the poverty line.

²¹LABOR

In 2004, Botswana had 288,400 people employed in a formal economic sector. As of 2001, a total of 12.3% of the workforce was

employed in the agricultural sector, with 25.5% in industry, 61.3% in the services sector, and 0.9% in not defined occupations. As of 2004, unemployment among the workforce stood at 23.8%.

Botswana's unions are concentrated mostly in the mining sector, and to a lesser extent in the country's railway and banking sectors. In 2004, employees in the public sector were granted the right to organize, but as of 2005, this process was still underway. An employment act controls employment contracts, work by women and children, wage guarantees, conditions of work, and paid holidays. The law severely restricts the right to strike. There was a government-set minimum wage of \$0.64 per hour in 2005 for most fulltime workers in the private sector, which cannot provide a living wage to a worker and family. However, most jobs in the formal sector of the economy paid in excess of the minimum wage. There is a maximum 48-hour workweek, although 40 hours per week can be found in most private sector jobs. Public sector employees however, had a 48 hour workweek. Although there are minimum safety and health standards, due to lack of resources they are not regularly enforced.

²²AGRICULTURE

Only about 0.7% of total land area is arable. Crop production is hampered by traditional farming methods, recurrent drought, erosion, and disease. Most of the land under cultivation is in the eastern region. The principal crops for domestic use are sorghum, corn, and millet. Sorghum and corn production in 2004 were 32,000 tons and 10,000 tons, respectively. The sorghum and corn harvests comprise less than 10% of the annual requirement of 250,000 tons. In 2004, Botswana's agricultural imports (primarily cereals) exceeded agricultural exports by \$102.5 million. Grain is often imported from South Africa. Smaller quantities of cowpeas, beans, and other pulses are also grown. The 2004 output of all these crops was about 20,000 tons; in addition, 16,000 tons of vegetables and 10,000 tons of fruit were grown.

Agricultural research has been devoted to soil conservation, grazing experiments, and developing and distributing improved strains of grain. The construction of dams and the drilling of boreholes to tap underground water are continuing government programs. In early 1990, the government changed its official agricultural policy to emphasize the production only of those foodstuffs that can be raised economically. The Arable Lands Development Program and the Tribal Grazing Land Policy are government programs designed to help farmers in communal areas.

²³ANIMAL HUSBANDRY

In 2004, the cattle population was about 1,700,000. Other livestock included 2,250,000 goats; 400,000 sheep; 33,000 horses; 330,000 donkeys; and 4,000,000 poultry. Cattle are valued for wealth and prestige and are used in the payment of bride price, but there is little of the cultural prohibition against selling cattle found in some other parts of Africa. Herds are grazed in the open veld where water and grass are available; the borehole-drilling program is extending the available grazing land. A gradual upgrading of stock quality has been achieved through selective breeding, culling, and controlled grazing. A system of disease-control fences has been installed. A vaccine institute was opened in 1981 to deal with the threat of foot-and-mouth disease. In the mid-1980s, the Botswana Meat Commission's plant at Lobatse was the largest export abat-

toir in Africa. In 2004, meat production totaled 54,100 tons, with beef accounting for 28,000 tons. Much of Botswana's annual beef production is exported to South Africa and Western Europe. Beef and beef products are Botswana's second-largest export earner (after minerals); about 140,000 cattle were slaughtered in 2004.

²⁴FISHING

Botswana is landlocked, but some fishing for local consumption is carried out by the inhabitants of the Limpopo River Valley and the Okavango region. Landings were estimated at 122 tons in 2003.

²⁵FORESTRY

About 47% of Botswana's land area is covered with forests and woodlands. The indigenous forests of northeast Ngamiland include the valuable mukwa, mukusi, and mopane woods. Some small-scale exploitation has taken place. Roundwood production was an estimated 755,000 cu m (27 million cu ft) in 2003.

²⁶MINING

Botswana, home to the world's largest gem diamond mine, is a leading producer of diamonds by value. The diamond sector accounted for 36% of GDP in 2003, around 50% of government revenues, and 81.5% of the country's exports, by value. Nickel, cobalt, and soda ash production also played significant roles in the economy. The minerals industry employed over 13,000 workers, of which about 50% were involved in miming and quarrying in 2003. The northeast contains copper, nickel, and precious metals; the northwest has copper and silver; and the south holds base and precious metals. Other valuable minerals produced included agate, clay, coal, cobalt, gold, salt, sand, silver, soda ash, and construction stone. Major mines were situated in regions with few job opportunities. Diamonds were the most notable area of exploration in 1996, but Botswana's mineral resources were still largely unexplored. Mineral rights (separate from surface rights) were vested in the state. For significant mineral operations, the government usually exercised its legal right to acquire for free an equity interest of 15-25%. Royalties are collected on the sales of certain minerals, such as 3% on base metals, 5% on gold, and 10% on diamonds. The 1999 Mines and Minerals Act, designed to promote foreign investment, diversify the economy, and reduce reliance on the diamond industry, continued to vest all mineral rights in the state, but introduced a new "retention license." The government retained an option to acquire up to a 15% interest in new ventures on commercial terms, thus abolishing its previous free equity participation. Favorable geologic environment and mineral investment climate, political stability, and low tax rates should make Botswana a target for foreign mineral investment.

The government maintained an equity position in most of the major mining companies, but the industry was operated, for the most part, on a privately owned free-market basis. In a 50–50 joint partnership with De Beers Centenary, the government owned Debswana Diamond, the country's largest mining company.

De Beers Botswana Mining (Debswana) and Botswana Concessions (BCL), both partly owned by the government, developed major mineral fields in the eastern and central regions in the 1970s. Starting in 1981, the Debswana diamond mine at Orapa had to stockpile diamonds to halt the decline in world prices. The world's largest gem diamond mine was opened at Jwaneng in

1982, and processing capacity was increased in 1996 by the addition of a fourth treatment line. Jwaneng, the richest diamond mine in Africa, treated 8.9 million tons of ore and recovered 12.8 million carats in 2003. Reserves and resources in Jwaneng's three main kimberlite pipes were reported to be 287.6 million tons at a grade of 143.6 carats per hundred tons. The Letlhakane Mine recovered 1.061 million carats in 2003. The Orapa Mine recovered 16.3 million carats in 2003. Total reserves and resources at Orapa were reported to be 652.9 million tons at a grade of 49 carats per hundred tons. Debswana completed an expansion at Orapa in 2000 that was designed to double production to 12 million carats per year and treat an additional 8.9 million tons per year of ore. It was expected to allow production from the open pit for 30 years, with the potential of extending the mine life by another 20 or 30 years by shifting to underground mining. The expanded facilities included a completely automated recovery plant (CARP), a 15story building in which only X-ray technology is used to recover diamonds and no human picking or sorting is done. Botswana's diamond output for 2003 was 30.4 million carats, up from 24.635 million carats in 2000.

BCL developed a nickel-copper smelter at Selebi-Phikwe in the 1970s and owns the Phikwe, Selebi, and Selebi North mines. National output for mined copper in 2003 was estimated at 30,400 metric tons; for mined nickel was estimated at 32,740 metric tons; and for smelted cobalt, 283 metric tons. BCL's smelter produced 24,289 metric tons of copper, 27,400 metric tons of nickel. Reserves were reported at 27 million tons for BCL at a grade of 0.86% copper and 0.84% nickel, and for Tati Nickel's Phoenix Mine, at 46 million tons at a grade of 0.32% copper and 0.56% nickel.

A brine mining and treatment facility at Sua Pan produced 309,350 metric tons of soda ash in 2003, up from 233,643 in 1999, and 190,000 metric tons of salt from natural soda ash, down from 233,069 metric tons in 1999. The country produced an estimated 102,000 kg of other precious gemstones, principally agate, in 2003. Gold output totaled 8 kg in 2003, down from 28 kg in 1997.

²⁷ENERGY AND POWER

Most electric power is generated thermally in installations run by the Botswana Power Corp., a public enterprise established in 1970. Electric generating capacity consists of the 132 MW Morupole coal-fired plant and the 60 MW coal-fired plant at Selebi-Phikwe. Total capacity in 2002 stood at 0.132 million kW. Production of electricity in that same year totaled 0.930 billion kWh. Fossil fuels were used exclusively. Consumption of electricity totaled 1.989 billion kWh. Coal production in 2002 consisted entirely of the bituminous type and totaled 992,000 tons. Coal is mined solely at Morupole by Anglo American, mostly for the generation of electricity. The government is considering constructing a coal-fired power plant at the same coal field, which would be designed to export power to South Africa.

Several companies are prospecting for oil, but none had been discovered as of 2002. However, Amoco has studied the possibility of extracting methane from coal beds.

²⁸INDUSTRY

Botswana has a small, but dynamic, manufacturing sector, which contributed approximately 5% to GDP in 2004. Average growth in this sector during the 1990s was 3.8%, and it was seen in the

early 2000s as having the most growth potential in the country. The sector has diversified into textiles, beverages, chemicals, metals, plastics, and electrical products. The government parastatal, the Botswana Development Corp., has declined in significance relative to private initiatives, but still is a major promoter of industrial development with interests in brewing, sugar, furniture, clothing, tourism, milling, and concrete. Though promising, industrial development is limited by a small domestic market, weak infrastructure, import dependence, and small skilled labor force. Indeed this sector has seen slow growth since 2000 following the closure of the Hyundai vehicle-assembly plant and the emphasis on manufacturing as the main source of future growth has been questioned.

Local coal supplies the fuel required for Botswana's energy sector. Peak requirements are generally supplied by the South African grid. In 1991, Botswana also linked to the Zambian and Zimbabwean grids. Botswana has no hydroelectric power resources, but solar power has potential as an energy source.

The construction industry was the fastest growing sector of the economy in the 1980s, and rapid urbanization created a need for low-income housing. This sector has decreased in importance, however, as there has been a shortage of building material and supplies. On the other hand, the chemicals industry has expanded; soda ash (for use in steel, glass, paper, and detergent manufacturing industries) is an important commodity, and Botswana Ash is the leading soda ash company operating in the country. The production of copper and nickel has contributed to an increase in the local production of electrical components. The motor industry is growing, with vehicle assembly, tire manufacturing, leather finishing, paint manufacturing, batteries, and the manufacture of spare parts being government priorities and opportunities for foreign investment.

Diamond mining is the engine of growth in Botswana. Diamond mining has fueled much of the economic expansion and in 2005 accounted for more than one-third of GDP and for 80% of export earnings. Mining and livestock production remain the primary economic activities. Botswana has been referred to as the world's largest diamond producer in terms of the quality and grade of its diamonds. The country's growth is heavily dependent upon developments in the diamond industry, which in turn is affected by global economic conditions. The slowdown in the global economy that began in 2001 thus adversely impacted Botswana's diamond industry. Botswana's diamond reserves are estimated to last 30 years at 2003 production rates, and the government emphasizes the need to diversify the economy.

²⁹SCIENCE AND TECHNOLOGY

The University of Botswana (founded in 1976), the Botswana Agricultural College (founded in 1967), and Botswana Polytechnic, all located in Gaborone, offer training in science, agriculture, and engineering. In 1987–97, science and engineering students accounted for 37% of college and university enrollments. The Geological Survey of Botswana, founded in 1948, publishes mineral resource reports and bulletins.

³⁰DOMESTIC TRADE

Small general stores usually carry a variety of items, but food, fuel, and clothing staples make up most of their stock. There are also

a few wholesalers, and some traders act as local agents for larger firms. To augment their incomes, other traders operate postal or transport services, restaurants, butcheries, and bakeries. The traders play an important role as middlemen between the local livestock and crop producers and the slaughterhouses, factories, and exporters. There are also a number of South African and US franchises in Botswana, including fast food, supermarkets and department stores. Major US investors include Owens Corning, H.J. Heinz, Coca-Cola, IBM, Xerox, and Kentucky Fried Chicken. Such private sector, foreign investments are encouraged by low corporate taxes and no prohibitions of foreign ownership. The government has eliminated all foreign exchange controls.

Business hours are 7:30 AM to 4:30 PM, Monday through Friday with a 45-minute lunch break, and most retail businesses are also open Saturdays and Sundays until midday.

³¹FOREIGN TRADE

Botswana's leading trade partners are the European Union (EU), other Southern African Customs Union nations (South Africa, Lesotho, Namibia, and Swaziland), and Zimbabwe. The government of Botswana has increased economic integration with the Southern African Development Community (SADC), ratifying a Trade Protocol to ease trade barriers, which was scheduled to come into effect eight years from its completion. With recurrent drought and only 5% arable land, Botswana imports much of its food and other basic needs, primarily through South Africa. Indirectly, the United States accounts for a sizeable portion of Botswana's imports (manufactured goods) and exports (diamonds).

Exports fell as a result of the 1997 East Asian financial recession, especially diamond exports, which dropped from \$2.1 billion in 1997 to 1.7 billion in 1998. However, between 1999 and 2000 exports rebounded at a rate of 7.7%. By 2004 Botswana's exports were estimated to be \$2.94 billion. Imports in 1997 and 1998 were \$1.6 billion both years. These had risen to \$2.26 billion in 2004. In 2003 diamonds accounted for 82.5% of exports; and copper and nickel, 4.9% with the remainder being exports of beef, soda ash and textiles. Leading imports included foodstuffs; vehicles and transport equipment; textiles; and petroleum products.

Country	Exports	Imports	Balance
World	5,410.9	3,907.8	1,503.1
United Kingdom	4,643.8	172.6	4,471.2
South Africa	347.0	3,029.5	-2,682.5
Zimbabwe	141.7	124.2	17.5
Norway	129.6	5.8	123.8
Israel	43.5	76.7	-33.2
Zambia	17.9	5.7	12.2
Italy-San Marino-Holy See	17.2	34.6	-17.4
Germany	14.5	19.4	-4.9
United States	13.4	68.9	-55.5
France-Monaco	6.4	42.8	-36 /

Principal Trading Partners – Botswana (2001)

(...) data not available or not significant.

SOURCE: 2003 International Trade Statistics Yearbook, New York: United Nations, 2004.

(In millions of US dollars)			
Current Account			170.2
Balance on goods		676.3	
Imports	-1,642.3		
Exports	2,318.6		
Balance on services		-20.1	
Balance on income		-698.2	
Current transfers		212.3	
Capital Account			15.7
Financial Account			-217.3
Direct investment abroad		-42.9	
Direct investment in Botswana		403.4	
Portfolio investment assets		-420.2	
Portfolio investment liabilities		7.1	
Financial derivatives			
Other investment assets		-221.1	
Other investment liabilities		56.3	
Net Errors and Omissions			92.0
Reserves and Related Items			-60.6
() data not available or not significa	nt.		
SOURCE: Balance of Payment Statistics International Monetary Fund, 2004.	S Yearbook 2004, V	Vashington,	DC:

Over the years Botswana has maintained a positive and healthy balance of payments.

32BALANCE OF PAYMENTS

The US Central Intelligence Agency (CIA) reported that in 2004 the purchasing power parity of Botswana's exports was \$2.94 billion while imports totaled \$2.26 billion resulting in a trade surplus of \$680 million. Because of the substantial diamond exports, Botswana always reports healthy trade surpluses. After falling slightly in 2001, diamond exports rose sharply in 2002 due to increased global demand. In 2004 international prices for diamond were raised three times which netted Botswana \$2.8 billion in diamond exports, 95% of all export earnings.

³³BANKING AND SECURITIES

Prior to 1976, Botswana belonged to the South African Monetary Area. Its currency, like those of Lesotho and Swaziland, was issued by the South African Reserve Bank. On 23 August 1976, however, the central Bank of Botswana was established, and Botswana began issuing its own currency. The Bank of Botswana has responsibility for administering exchange control delegated for it by the Ministry of Finance and Development Planning. As of 1999, the major commercial banks were the following: First National Bank of Botswana, Ltd.; Barclays Bank of Botswana, Ltd.; Standard Chartered Bank of Botswana, Ltd.; and Stanbic Bank Botswana Ltd. Total assets of the four banks came to about \$14 million in January 1999. Given a high level of reserves, there was little necessity for the Bank of Botswana to raise domestic interest rates to the real levels of South Africa in an attempt to attract portfolio capital.

The policy of the Bank of Botswana in 1999 was to maintain the relative international prices, and hence competitiveness, of non-diamond tradeables against its most important trading partners, notably South Africa. In 1999, the government launched a new

loan guarantee scheme to support new, small businesses in nondiamond enterprises by providing partial security for loans.

The International Monetary Fund reports that in 2001, currency and demand deposits—an aggregate commonly known as M1—were equal to \$402.5 million. In that same year, M2—an aggregate equal to M1 plus savings deposits, small time deposits, and money market mutual funds—was \$1.6 billion. The discount rate, the interest rate at which the central bank lends to financial institutions in the short term, was 14.25%.

In November 1996, the Bank of Botswana relaxed controls that prevented the dual listing of foreign companies on the Botswana Stock Exchange (BSE). Prior to this, any investment by a Botswanan-based entity in a foreign company was regarded as an external investment covered by the relevant rates and limits. There became free transferability of shares between the BSE and any other stock exchanges listing the shares. Nine companies had dual listed by the end of 1998, and the BSE had recorded a growth rate of 14%. As of December 2004, there were 18 companies listed on the BSE, which had a market capitalization of \$2.548 billion.

In 1998, an investment bank was licensed; Investee Bank Botswana was set up to provide merchant banking and investment advisory services. The Botswana Development Corporation (BDC) and the National Development Bank (NDB) offer specialized development assistance.

³⁴INSURANCE

The South African insurance giant, Metropolitan Life, established First Health Medical Administrator in Botswana in mid-September 1996. It launched Metropolitan Life of Botswana in 1997 in a joint venture with the Botswana Development Corporation (BDC), and had a 25% stake in the company. In a similar move several years ago, BDC established Botswana Insurance Holdings (BIHL) in conjunction with St. Paul (USA) and African Life. St. Paul Fire and Marine of Minnesota bought out Botswana General Insurance in November 1997.

³⁵PUBLIC FINANCE

About half of the government's revenues in 1998 came from the diamond industry with another 20% from returns on foreign reserves. Tourism was becoming increasingly important, accounting for 12% of GDP in 2000. Government spending in 2001 accounted for almost 20% of GDP.

The US Central Intelligence Agency (CIA) estimated that in 2005 Botswana's central government took in revenues of approximately \$3.766 billion and had expenditures of \$3.767 billion. Revenues minus expenditures totaled approximately -\$1 million. Public debt in 2005 amounted to 7.3% of GDP. Total external debt was \$556 million.

³⁶TAXATION

The basic corporate tax rate in 2005 was 15% (plus a 10% surcharge). For manufacturing companies, approved as such by the Minister of Finance, a reduced rate of 15% (5% company tax and 10% surcharge) applies. A withholding tax of 15% is assessed on the payment of all dividends and on the payment of interest on offshore loans. Taxes on such capital income may be reduced or eliminated in double taxation treaties. In 2005 Botswana had tax treaties with South Africa, the United Kingdom, Sweden, France,

the Russian Federation and Mauritius. The capital gains rate is 25% and is assessed on 100% of the gains from real estate transactions and on 50% of the gains from transactions in moveable property. Only 75% of the gain from the sale of shares in a company is subject to the tax. However, capital gains from the sale of shares of a company listed on the Botswana Stock Exchange are tax-exempt.

The income tax law establishes for individual incomes progressive rates ranging up to 25%, reduced from 30%. A local government tax is paid to the district or town council to finance social and sanitary services.

As of 7 January 2002 a value-added tax (VAT) with a standard rate of 10% replaced Botswana's 10% sales tax which was imposed on fuel, liquor, cigarettes, motor vehicles, computers, domestic electrical appliances, and other consumer and luxury goods.

³⁷CUSTOMS AND DUTIES

Botswana belongs to a customs union called the Southern African Customs Union (SACU), with South Africa, Lesotho, Swaziland, and Namibia. South Africa levies and collects most of the customs, sales, and excise duties for the five member states, paying a share of the revenues to the other four. In addition, all customs duties are eliminated among the five countries. The SACU implements high protectionist tariffs on countries outside of the club, though, disheartening potential nonmember investors. In 1996, the Southern African Development Community (SADC) launched a free trade agreement for the elimination of tariff and nontariff trade barriers between its member countries (Angola, Democratic Republic of the Congo, Lesotho, Malawi, Mauritius, Mozambique, Namibia, Seychelles, South Africa, Swaziland, Tanzania, Zambia, and Zimbabwe), to be completed by 2010.

South Africa has put in place a value-added tax (VAT) for imports coming into the SACU from outside, but its implementation on Botswana's borders has so far been unsuccessful. Additionally, as a signatory of GATT and a member of the World Trade Organization, Botswana and the rest of the SACU will have to reduce tariffs by 24% over the course of 10 years.

³⁸FOREIGN INVESTMENT

Since independence in 1966, Botswana has been open to foreign investment. With the discovery of diamonds in 1967, this has also meant an economy dependent on diamond mining and, more importantly, the diamond monopoly strictly maintained by the De Beers Company. Highly developed auditing and security systems, developed to preserve the diamond monopoly, helped minimize corruption in Botswana and give its bonds the highest rating in Africa.

From 1966 to 1999, Botswana had the highest average growth rate in the world (9%), a record it still holds, though by 2004 the average had fallen to 3.5%. This did not translate into significant foreign investment outside of the mining sector, however, nor into a solution for chronic high unemployment (officially 21%, but generally thought to be closer to 40%). Moreover, recent controversy about "conflict diamonds" and the HIV/AIDS epidemic in Botswana have led to substantial divestment by traditional investors, De Beers of South Africa and Anglo American of the United Kingdom.

The government began actively encouraging foreign investment in the mid-1980s. Government policies offered attractive tax rates (10% on corporate income), including a five-year tax holiday, capital grants on new projects, and duty-free access to the large South African market (source of 80% of foreign direct investment). Botswana also enjoys duty-free access to the European Community for most of its products (source of 15% of foreign direct investment). Its liberal policies allow unrestricted repatriation of earnings and capital. Furthermore, it has a substantial financial assistance policy for foreign investors and has established an export-processing zone in Selebi-Phikwe. Investment law is scrupulously observed by the Botswana bureaucracy and courts. Investment incentives, including cash grants, have been offered to small and medium-scale investors for labor-intensive schemes, particularly outside urban areas. The complete liberalization of exchange controls occurred in February 1999.

In the late 1990s, with the exposure of the link between De Beers' purchases of uncontrolled raw diamonds to maintain its monopoly and socially corrosive brutality in diamond-producing countries, the diamond industry transformed to a system of certified diamonds and a list of "Suppliers of Choice." Although Botswana's diamond mining company, Debswana, continued to be owned 50% by the Botswana government and 50% by De Beers Centenary, the latter, in 2002, became part of the private holding company De Beers SA, 45% owned by the London-based mining conglomerate, Anglo-American, and 45% by the Oppenheimer Group. Botswana's two other major mining companies, Tati Nickel and BCL (copper, nickel, cobalt), had become 85% owned and 50% owned, respectively, by LionOre Mining of Canada, to which Anglo-American had sold its shares.

The HIV/AIDS epidemic in Botswana, with over 37% of the population 15 to 49 years old estimated to be HIV positive in 2003, affects everything, including foreign investment. Anecdotal evidence suggests it has increased production and training costs for companies and reduced the pool of skilled labor available for foreign investors.

Foreign direct investment (FDI) is chiefly in mining, accounting for 81% of FDI in 2001, up from 79% in 2000. The largest investors have been the Anglo-American Corporation, which bought out De Beers, and LionOre of Canada, which bought out Anglo-American interests. AMAX mining is also important. The retail and wholesale trade sector accounted for 7% of FDI inflow in 2001 and finance 6%. The British Commonwealth Development Corp. has invested in a Lobatse slaughterhouse and in three large cattle ranches, two in the northern part of the country and one on the Molopo River in the Kalahari. H. J. Heinz (South Africa) owns 80% of Kgalagadi Soap Industries, with assets of over \$5 million. Houston-based brick manufacturer, Interkiln Corp., has a 17.5% interest in the Lobatse Clay Works. Owens-Corning owns 50% of a plant producing fiberglass piping for water transportation, in conjunction with the BDC.

Other areas of investment included specialty agricultural production; construction; and manufacturing of textile, health and beauty, agricultural and construction equipment products. The government seeks investments in infrastructure, telecommunications, tourism, and housing development. It is estimated that total direct foreign investment (FDI) exceeded \$1 billion in 1998. The inflow of FDI averaged \$98 million 1997 and 1998, but fell to

\$36.7 million in 1999. For 2000 and 2001, annual FDI inflow averaged about \$57 million. FDI inward stock declined in 1995 to \$1.1 billion from \$1.3 billion in 1990, but made a bold recovery in 2002 to \$1.9 billion. The key investor countries in Botswana are South Africa, Luxembourg and the United Kingdom. The three accounted for 61%, 25% and 10%, respectively, of total FDI stock in 2000. In 2001, these countries accounted for 60%, 29% and 6% respectively.

Botswana's prudent financial and monetary policies have contributed to continued strong performance on Botswana's stock exchange. In 2002, its index increased 8.5% in dollar terms and the market capitalization of listed stocks reached \$1.67 billion, up from \$1.27 billion in 2001 and from \$295 million in 1992. As of 31 December 2001, US holdings of Botswana securities totaled \$23 million, \$20 million in equity shares, \$2 million in long-term debt, and \$1 million in short-term debt.

³⁹ECONOMIC DEVELOPMENT

Botswana has made job creation a top priority of government planning in the past few years. Although employment rates have grown, unemployment is formally estimated at 23.8%, but is closer to 40% in unofficial estimates in 2004.

The government has a long-standing policy of promoting human capital development and health care. All education through the university level is free, but 20% of the population over 15 in 2004 was illiterate. Great importance is placed on the development of rural areas so as to reduce rural-urban migration.

In light of the limited resources, Botswana's government now follows "food security" agricultural policy of promoting only those foodstuffs that can be grown economically.

Botswana's long-term economic prospects are highly dependent on South Africa and its other Southern African neighbors. The government has been a strong proponent of economic integration among the 14 members of the Southern African Development Community (SADC). The organization's 2000 Trade Protocol called for the elimination of all tariff and nontariff barriers to trade by 2012 among the 11 countries signing the protocol.

Botswana has been rated the least-corrupt country in Africa, according to Transparency International. The country aims to diversify its economy away from minerals, and ecotourism is being promoted. Botswana has been a victim of the HIV/AIDS pandemic, and the government has taken steps to tackle the virus through prevention programs and the provision of advanced drug therapies to those infected. The Government of Botswana has put in place policies that enhance competitiveness, including a new Foreign Direct Investment Strategy, Competition Policy, Privatization Master Plan, and National Export Development Strategy.

⁴⁰SOCIAL DEVELOPMENT

The first universal pension program was inaugurated in Botswana in 1996. It covers all residents aged 65 and older, and is funded completely by the government. It pays a flat-rate monthly pension, which is adjusted periodically according to the cost of living. Many social welfare needs are met through the provisions of tribal custom. Employed persons are covered by work injury laws, with the exclusion of casual workers and family labor. There are no statutory benefits for sickness and maternity. After 60 months of continuous employment, a severance unemployment benefit is

available. Destitute residents are provided with a small monthly cash payment and food rations.

Traditional views of male dominance are pervasive in Botswana. Customary law allows men to physically punish their wives for wrongdoing and spousal abuse is common. Sexual harassment, rape, and other violence against women is widespread. Rape is especially serious considering the prevalence of HIV/AIDS. Women are accorded the same civil rights as men, but under traditional marriage laws, they require their husbands' consent to buy or sell property, obtain a loan, or sign a contract. There are legal provisions, however, that allow women to marry "out of common property" and thereby retain their legal rights. Polygamy is legal, but is not widely practiced.

While ethnic minorities are not subject to discrimination, some groups remain marginalized and underrepresented in government. Human rights are generally respected in Botswana. However, there are still reports of abusive police tactics, and prison conditions remain poor.

⁴¹HEALTH

The government stresses primary health care with emphasis on disease prevention and healthy living. As of 2004, there were an estimated 241 nurses, 29 physicians and 2 dentists per 100,000 people.

The major health problems are malnutrition and tuberculosis. As of 2000, 17% of children under five years of age were considered malnourished. Public health teams conduct tuberculosis and malaria control campaigns. In 1999, there were 702 cases of tuberculosis per 100,000 people. In 1995, 70% of the population had access to safe water and 55% of the population had access to sanitation.

Approximately 33% of married women (ages 15 to 49) were using contraception. As of 1999, immunized children one year of age were as follows: diphtheria, pertussis, and tetanus, 90%; and measles, 86%.

The average life expectancy in 2005 was 33.87 years, the second-lowest in the world. The largest change in life expectancy was for females, which dropped from 60 years in 1980 to 33.84 years in 2005. The infant mortality rate in 2005 was 54.58 per 1,000 live births. For every 100,000 live births, 300 women died in pregnancy or childbirth as of 1998.

The HIV/AIDS prevalence was 37.30 per 100 adults in 2003. As of 2004, there were approximately 350,000 people living with HIV/AIDS in the country. There were an estimated 33,000 deaths from AIDS in 2003. The rapid transmission of HIV in Botswana has been due to three main factors: the position of women in society, particularly their lack of power in negotiating sexual relationships; cultural attitudes to fertility; and social migration patterns.

⁴²HOUSING

There is no overcrowding in tribal villages, but slums have developed in the larger towns. The Botswana Housing Corp., a public enterprise, concentrates its efforts on the main urban centers, where growth, and therefore demand, is greatest. The 1999 National Policy on Housing has shifted some of the control on housing from government to private hands. Part of this policy includes

the Poverty Alleviation and Housing Programme, a pilot program through which those who cannot afford to purchase a home might learn the skills necessary to build their own. This self-help policy is particularly helpful to rural residents.

Housing ranges from flats and bungalows to huts and all other structures intended for human use. Squatter-occupied "improvised" housing units account for about 2% of all housing. Of all housing units, about 30% were acquired through tribal authorities. Nearly 71% of the total land area in Botswana is under tribal control. Sanitation facilities included pit latrines, and flush toilets; however, two-thirds of housing units had no facilities. The water supply is piped or drawn from wells, river beds, rivers, or other sources.

⁴³EDUCATION

The government aims to achieve universal education. Education is compulsory for students between the ages of 7 and 15. Education at the primary level lasts for seven years, though it is not compulsory. This is followed by three years of junior secondary school and two years of senior secondary school. Primary school enrollment in 2003 was estimated at about 81% of age-eligible students; 79% for boys and 83% for girls. The same year, secondary school enrollment was about 54% of age-eligible students; 50% for boys and 57% for girls. It is estimated that about 91% of all students complete their primary education. The student-to-teacher ratio for primary school was at about 27:1 in 2003; the ratio for secondary school was about 16:1. Schooling is conducted in Sestwana for the first four years, and in English for the remaining years. The academic year runs from August to May.

Until 1961, primary schooling was completely financed by tribal treasuries, with some tribes spending up to 70% of their budgets on education. Between 1985 and 1994, the government launched a major program of secondary school construction. As of 2003, public expenditure on education was estimated at 2.2% of GDP, or 25.6% of total government expenditures.

The University of Botswana, established on 1 July 1982 by an Act of Parliament, has a faculty of social sciences, education, sciences, agriculture, and humanities. In 2001, there were about 8,000 students enrolled in tertiary education programs. The adult literacy rate for 2004 was estimated at about 78.9%, with 76.1% for males and 81.5% for females.

⁴⁴LIBRARIES AND MUSEUMS

The Botswana National Library Service was founded in 1967 to provide nationwide public library service and act as the national library. There are 21 branches located throughout the country holding a total of 160,000 volumes; mobile library service is also provided. The main library is located in Gaborone, has 65,000 volumes, and the University of Botswana (1971) has over 250,000. The National Archives, with 20,000 items, are in Gaborone. The Botswana Libraries Consortium was established in 2003 as a cooperative organization of public, private, and academic libraries.

The renovated National Museum and Art Gallery in Gaborone houses a collection of the ethnography and natural history of Botswana, and sub-Saharan African art. There are also ethnographic museums in Kanye and Mochudi and a postal museum in Gabo-

Botswana 61

rone. In 1986, the Supa Ngwao Museum Centre in Francistown opened, holding ethnographic and historical installations.

⁴⁵MEDIA

In 2003, there were an estimated 75 mainline telephones for every 1,000 people. The same year, there were approximately 297 mobile phones in use for every 1,000 people.

The government controls the content of nearly all radio and television broadcasts through the Botswana Press Agency (BOPA), which produces the free Daily News newspaper, Radio Botswana and Radio Botswana 2 (which broadcast nationally to most of the country), and Botswana Television (BTV). Radio Botswana broadcasts, in English and Setswana, a variety of news, educational, cultural, and entertainment programs. In 2004, there were two private radio stations, Yarona FM and Gabz FM, broadcasting in 5 of the country's 10 largest towns. The privately-owned Gaborone Broadcasting Company (GBC) is the only other television station in the country; it broadcasts mostly foreign programming. In 2003, there were an estimated 150 radios and 44 television sets for every 1,000 people. The same year, there were 40.7 personal computers for every 1,000 people and 35 of every 1,000 people had access to the Internet. There was one secure Internet server in the country in 2004.

There is one daily newspaper in Botswana, the government published *Dikgang Tsa Gompieno* (or *Daily News*, circulation 50,000 in 2002) in both English and Setswana. The government also publishes, in a bilingual edition, the monthly magazine *Kutlwaro* (circulation 24,000). In 2002, 4 independent newspapers were publishing on a weekly basis, with a total circulation of over 50,000. *MMegi Wa Digmang*, or *The Reporter*, is published in both Setswana and English with a weekly circulation of 24,000. The major political parties publish monthly journals.

The constitution of Botswana ensures a free press and free speech, and the government is said to highly respect these rights.

⁴⁶ORGANIZATIONS

There is a chamber of commerce in Gaborone and there are some professional associations. The Botswana Council of Nongovernment Organizations (BOCONGO) serves as an umbrella group to encourage and support nongovernment organizations as recognized partners in national development. Member organizations (which numbered about 67 as of 2002) include the Botswana Christian Council; the Cooperation for Research, Development, and Education; the Botswana Council of Women, and the Environmental Conservation Society.

Educational and cultural organizations include Botswana Society and the Botswana Technology Center. Youth organizations include Junior Achievement, Junior Chamber, Girl Guides, Boy Scouts, Botswana Christian Council Youth Unit, and the YWCA. Most towns have women's clubs. The Emang Basadi Women's Association is a national organization promoting women's development and legal rights.

There are national chapters of the Red Cross Society, UNICEF, and the Society of Saint Vincent de Paul. The Botswana Center for Human Rights was founded in 1996.

⁴⁷TOURISM, TRAVEL, AND RECREATION

Botswana's well-stocked game reserves are its principal tourist attraction, with both hunting and photographic safaris available. Popular with tourists is the Okavango Delta region, which during the rainy season is a maze of waterways, islands, and lakes; it includes the Moremi Wildlife Refuge; nearby is Chobe National Park. In all, eight national parks and game reserves cover almost 20% of the land area. The Kalahari Desert is another attraction, as are the country's tapestry weavers, potters, and rug makers. The Tsodilo Hills have cave paintings by the ancestors of the Basarwa (Bushmen), the earliest known inhabitants of Botswana. The government's "National Conservation Strategy and Tourism Policy" promotes tourism while protecting wildlife areas. All nationals except citizens of the United States, South Africa, Commonwealth countries, and most Western European countries, need visas for visits up to 90 days. Visitors are required to have a passport, ongoing/return ticket, and proof of sufficient funds for the stay. Proof of vellow fever and cholera vaccinations are required of travelers from infected areas. Antimalarial precautions are advisable. As of 2003, there were 3,589 hotel rooms with 6,646 beds. In 2003, about 975,000 visitors arrived in Botswana, more than 865,000 of whom were from other African nations.

In 2005, the US Department of State estimated the daily cost of staying in Gaborone at \$171. In other regions, costs were as low as \$155 per day for food and lodging. That year, the average estimated expenditure per tourist in Kasane was \$205.

⁴⁸FAMOUS BOTSWANANS

Khama III (1837–1923), chief of the Bamangwato and a Christian convert, reigned for 48 years. His grandson, Sir Seretse Khama (1921–80), was Botswana's first president. Quett Ketumile Joni Masire (b.1925) succeeded him in 1980. President Masire resigned in April 1998, and was succeeded by his vice president, Festus Mogae.

⁴⁹DEPENDENCIES

Botswana has no territories or colonies.

⁵⁰BIBLIOGRAPHY

Dale, Richard. Botswana's Search for Autonomy in Southern Africa. Westport, Conn.: Greenwood Press, 1995.

Du Toit, P. van der P. (Pierre). State Building and Democracy in Southern Africa: Botswana, Zimbabwe, and South Africa. Washington, DC.: United States Institute of Peace Press, 1995.

Good, Kenneth. The Liberal Model and Africa: Elites against Democracy. New York: Palgrave, 2002.

Hope, Kempe R. *AIDS and Development in Africa: A Social Science Perspective*. New York: Haworth Press, 1999.

Kamoche, Ken M. (ed.). *Managing Human Resources in Africa*. New York: Routledge, 2004.

McElrath, Karen (ed.). *HIV and AIDS: A Global View*. Westport, Conn.: Greenwood Press, 2002.

Morton, Fred, Barry Morton, and Jeff Ramsay. *Historical Dictionary of Botswana*. Lanham, Md.: Scarecrow Press, 1996.

62 Botswana

Pickford, Peter, and Pickford, Beverly. *The Okavango and Chobe of Botswana*. London: New Holland, 1999.

- Ramsay, Jeff. *Historical Dictionary of Botswana*. Lanham, Md.: Scarecrow Press, 1996.
- Rotberg, Robert I. Ending Autocracy, Enabling Democracy: The Tribulations of Southern Africa, 1960–2000. Cambridge, Mass.: World Peace Foundation, 2002.
- Thomas, Duncan and Muvandi, Ityai. *The Demographic Transition in Southern Africa: Reviewing the Evidence from Botswana and Zimbabwe*. Santa Monica, Calif.: Rand, 1995.
- Wiseman, John A. *Botswana*. Oxford, Eng.; Santa Barbara, Calif.: Clio Press, 1992.
- Zeilig, Leo and David Seddon. *A Political and Economic Dictionary of Africa*. Philadelphia: Routledge/Taylor and Francis, 2005.



BURKINA FASO

Republic of Burkina Faso Burkina Faso Jamahiriya



CAPITAL: Ouagadougou

FLAG: The flag consists of two equal horizontal stripes of red and green divided by a narrow gold band. A five-point gold star is at the center.

ANTHEM: The national anthem begins "Contre le férule humiliante il y a déjà mille ans" ("Against the humiliating bondage of a thousand years").

MONETARY UNIT: The Communauté Financière Africaine franc (CFA Fr) is a paper currency with one basic official rate based on the euro. It was originally pegged to the French franc. There are coins of 1, 2, 5, 10, 25, 50, 100, and 500 CFA francs, and notes of 50, 100, 500, 1,000, 5,000, and 10,000 CFA francs. CFA Fr1 = \$0.00193 (or \$1 = CFA Fr518.65) as of 2005.

WEIGHTS AND MEASURES: The metric system is the legal standard.

HOLIDAYS: New Year's Day, 1 January; Anniversary of the 1966 Revolution, 3 January; Labor Day, 1 May; Independence Day, 5 August; Assumption, 15 August; All Saints' Day, 1 November; Christmas, 25 December. Movable religious holidays include Id al-Fitr, 'Id al-'adha', Milad an-Nabi, Easter Monday, Ascension, and Pentecost Monday.

TIME: GMT.

¹LOCATION, SIZE, AND EXTENT

Burkina Faso (formerly Upper Volta), a landlocked country in West Africa, has an area of 274,200 sq km (105,869 sq mi), with a length of 873 km (542 mi) ENE-WSW and a width of 474 km (295 mi) SSE-NNW. Comparatively, the area occupied by Burkina Faso is slightly larger than the state of Colorado. Bounded on the E by Niger, on the SE by Benin (formerly Dahomey), on the S by Togo, Ghana, and Côte d'Ivoire, and on the W and N by Mali. Burkina Faso has a total boundary length of 3,192 km (1,983 mi).

The capital city of Burkina Faso, Ouagadougou, is located in the center of the country.

²TOPOGRAPHY

Burkina Faso consists for the most part of a vast lateritic plateau in the West African savanna, approximately 198–305 m (650–1,000 ft) above sea level. The highest point (749 m/2,457 ft) of Téna Kourou is near the Mali border, southwest of Orodara. The land is slightly inclined toward the south and notched by valleys formed by the three principal rivers, the Black, White, and Red Voltas, and their main tributary, the Sourou. They are alternately dry or in flood and all are unnavigable. In general, the land is dry and poor.

³CLIMATE

The climate is characterized by high temperatures, especially at the end of the dry season. The humidity, which increases as one moves south, ranges from a winter lows of 12–45% to a rainy season highs of 68–96%. The harmattan, a dry east wind, brings with it spells of considerable heat from March to May, when maximum temperatures range from 40°C to 48°C (104° to 119°F); from May to October, the climate is hot and wet, and from November to

March, comfortable and dry. January temperatures range from 7°c to 13° c (44° to 55°F). Average annual rainfall varies from 115 cm (45 in) in the southwest to less than 25 cm (10 in) in the extreme north and northeast. The rainy season lasts from four months in the northeast to six months in the southwest, from May through October. From 1969 to 1974, Burkina Faso suffered from drought, especially in the north, which is in the semiarid Sahel zone.

⁴FLORA AND FAUNA

The area is largely wild bush country with a mixture of grass and small trees in varying proportions. The savanna region is mainly grassland in the rainy season and semidesert during the harmattan period. Fauna, possibly the widest variety in West Africa, includes the elephant, hippopotamus, buffalo, monkey, crocodile, giraffe, various types of antelope, and a vast variety of bird and insect life. As of 2002, there were at least 147 species of mammals, 138 species of birds, and over 1,100 species of plants.

⁵ENVIRONMENT

The major environmental problems facing Burkina Faso are recurrent drought and the advance of the northern desert into the savanna. This trend toward desertification has been increased by overgrazing of pasture, slash-and-burn agriculture, and overcutting of wood for fuel. Almost all the trees within 40 km (25 mi) of the capital have been felled. The frequency of droughts in Burkina Faso and its location in the Sahara desert contribute to the nation's water supply problems. The country has about 13 billion cu m (459 billion cu ft) of renewable water resources, but only 82% of the city population and 44% of rural dwellers have access to safe water. According to the World Health Organization, about 80% of all disease in Burkina Faso is caused by unsafe water. Pollution

problems result from uncontrolled disposal of sewage and industrial wastes.

The Ministry of Environment and Tourism is the principal government agency concerned with the environment. Burkina Faso has 12 national parks and wildlife reserves totaling 2.855 million hectares (7.05 acres). In 2003, 11.5% of its total land area was protected. The country has three Ramsar Wetlands of International Importance.

According to a 2006 report issued by the International Union for Conservation of Nature and Natural Resources (IUCN), the number of threatened species included 6 types of mammals, 2 species of birds, 1 types of reptiles, and 2 species of plants. Threatened species include the African hunting dog, the chimpanzee, and the African elephant. The Sahara oryx, or white oryx, has become extinct in the wild.

⁶POPULATION

The population of Burkina Faso in 2005 was estimated by the United Nations (UN) at 13,925,000, which placed it at number 64 in population among the 193 nations of the world. In 2005, approximately 3% of the population was over 65 years of age, with another 46% of the population under 15 years of age. There were 101 males for every 100 females in the country. According to the UN, the annual population rate of change for 2005–2010 was expected to be 2.5%, a rate the government viewed as too high. The projected population for the year 2025 was 22,459,000. The population density was 51 per sq km (132 per sq mi).

The UN estimated that 17% of the population lived in urban areas in 2005, and that urban areas were growing at an annual rate of 5.18%. The capital city, Ouagadougou, had a population of 821,000 in that year. The only other large city is Bobo-Dioulasso.

The prevalence of HIV/AIDS has had a significant impact on the population of Burkina Faso. The UN estimated that 6.4% of adults between the ages of 15–49 were living with HIV/AIDS in 2001. The AIDS epidemic causes higher death and infant mortality rates, and lowers life expectancy. Counterbalancing the negative impacts of HIV/AIDS on population growth is a high fertility rate, due to low contraceptive use.

⁷MIGRATION

Seasonal labor migration in Burkina Faso began in the colonial period as a means of obtaining money for taxes and continues as a remedy for economic deficiencies. According to some estimates, as many as two million Burkinabe live abroad at any one time, about half in Côte d'Ivoire and the rest throughout West Africa, where many are employed on coffee and cocoa plantations. In 1995, there were 49,500 refugees from Mali in Burkina Faso; repatriation of the Tuareg refugees from Mali and Niger was successfully completed by 1998. In June 1998, Burkina Faso and Benin became the first African countries to accept applicants for resettlement from other African nations. The initial goal of the resettlement program was to resettle 200 individuals over a two-year period. As of 2004, 492 people were registered as refugees. Another 518 were registered as asylum seekers. The total number of mi-

grants in the country numbered 1,124,000 in 2000. In 2005, the net migration rate was estimated as zero.

⁸ETHNIC GROUPS

The principal ethnic group in Burkina Faso is the Mossi, who make up about 40% of the total population. They are mainly farmers and live in the central portions of the country. The Bobo, the second-largest ethnic group (about one million), are mostly farmers, artisans, and metalworkers living in the southwest around Bobo-Dioulasso. Other groups include the Gurunsi, Senufo, Lobi, Mande, and the nomadic Fulani, or Peul, who inhabit the areas near the country's northern borders. The number of nomads in the north has diminished since the Sahelian drought of the 1970s.

⁹LANGUAGES

French is the official language of Burkina Faso. However, tribal languages belonging to the Sudanic family are spoken by 90% of the population. Moré, spoken by 55% of the population, is the most important indigenous language. The various ethnic groups speak their own languages.

¹⁰RELIGIONS

About 55–60% of the population practice Islam, about 15–20% practice Roman Catholicism, and approximately 5% are Protestant. It is believed that a majority of the population also includes traditional indigenous elements within their religious practice. About 20–25% of the population practice traditional indigenous religions exclusively or principally.

Citizens in rural areas tend to practice the traditional religions. Members of the Fulani and Dioula ethnic groups are predominantly Muslim. The majority of all the nation's Muslims are Sunnis, but minority groups belong to the Shia, Tidjania, and Wahhabite sects. A large number of foreign missionary groups are active within the country, including the Assemblies of God, the Christian Missionary Alliance, the Campus Crusade for Christ, Baptists, Mennonites, Jehovah's Witnesses, Mormons, Seventh-Day Adventists, the World Evangelical Crusade, and the Pentecostal Church of Canada. Islamic missionary groups include the World Islamic League and Ahmadia.

The constitution provides for freedom of religion and this right is generally respected in practice. Religious groups must register with the Ministry of Territorial Administration to obtain legal status. Certain Muslim and Christian holidays are observed as public holidays.

¹¹TRANSPORTATION

In 2002, Burkina Faso had 12,506 km (7,771 mi) of roads, of which about 2,001 km (1,243 mi) were paved. Many of the secondary roads are not open all year. Vehicles in 2003 included 49,800 passenger cars, and 28,650 commercial vehicles.

The 510-km (317-mi) Mossi Railroad in Burkina Faso is part of the line that begins at Abidjan, Côte d'Ivoire, and ends in Niger, some 1,145 km (710 mi) away. The line serves the towns of Banfora, Bobo-Dioulasso, Koudougou, and Ouagadougou; 25–40% of the railway traffic passes through Burkina Faso, where total rail trackage consisted of 622 km (386 mi) of 1.000-m narrow gauge track in 2004. Planning for the construction of a railroad from Ouagadougou to Tambao (353 km/219 mi) to exploit the mineral



LOCATION: 9°30′ to 15° N; 2° to 5° W. BOUNDARY LENGTHS: Niger, 628 kilometers (390 miles); Benin, 306 kilometers (190 miles); Togo, 126 kilometers (78 miles); Ghana, 548 kilometers, (341 miles); Côte d'Ivoire, 584 kilometers (363 miles); Mali, 1,000 kilometers (621 miles).

deposits in the area was begun in October 1981. Constructed by volunteers, the line reached Donsin, 33 km (21 mi) from Ouagadougou, in 1987, and the second stage to Kaya (77 km/48 mi) was completed by 1991.

There are international airports at Ouagadougou and Bobo-Dioulasso and numerous smaller airfields. In 2004, the number of airports totaled 33, only 2 of which had paved runways as of 2005. Burkina Faso owns part of Air Afrique, which provides the country with international service. Air Burkina, which began in 1967, is government-run and has a monopoly on domestic service. It also flies to neighboring countries. In 2003, about 55,000 passengers were transported on domestic and international flights.

¹²HISTORY

Until the end of the 19th century, the history of Burkina Faso is the history of empire-building by the Mossi. Legend and tradition as well as some ethnographic evidence all suggest that the Mossi entered the region from the 11th to the 13th century as a warrior group from Central or East Africa and subjugated the weaker aboriginal Ninigi tribes.

They called their land Mogho ("country of the Mossi") and established five independent kingdoms—Tenkodogo, Yatenga, Gourma, Zandoma, and Ouagadougou. Each was ruled by a king, the mogho or moro naba ("ruler of the Mossi"); and Ouagadougou was the most powerful of the kingdoms.

Through the centuries, the Mossi population was augmented by groups of immigrants, such as the Hausa and the Fulani, who settled in Mossi territory but retained their ethnic identity. Contact and conflict with Islam came early. From the beginning of the 14th century, the Mossi had been engaged in recurrent wars with the neighboring empires of Mali and Songhai. They also occupied Timbuktu (now in Mali) at various times. After suffering defeat in the hands of Askia Daoud of Songhai in the 16th century, the Mossi ceased fighting with their powerful neighbors. Their warrior tradition and their internal unity continued, however.

By the 19th century, Mossi power seems to have declined. When the first known European incursions occurred late in the 19th

century, internal dissension made the Mossi prey to the invaders. A French lieutenant, Voulet, was sent with an infantry column to subjugate the territory in 1896. Ouagadougou fell to Voulet in September of that year. The Mossi accepted French domination as a form of protection from their hostile neighbors.

In 1919, the French created a separate colony called Upper Volta (now Burkina Faso). But in 1932, Upper Volta's territory was divided among Niger, French Sudan (now Mali), and Côte d'Ivoire. Throughout the colonial period, the traditional political structure of the Mossi was retained; hence, the moro naba of Ouagadougou was regarded by the French as the emperor of the Mossi. When World War II broke out, the moro naba sent his two eldest sons to fight for France; more than 10,000 youths in the territory also followed suit. The restoration of Upper Volta as a territorial unit, long the aim of the traditional chiefs, became a reality in 1947. In 1958, voters in Upper Volta overwhelmingly approved the new constitution of the Fifth French Republic, and Upper Volta's territorial assembly voted to make the country an autonomous state within the French Community. By this time, the traditional chiefs had lost much of their influence, and political power was in the hands of the young, European-educated elite.

The republic achieved independent status on 5 August 1960. Maurice Yaméogo, leader of the Volta Democratic Union, became president. His government quickly took on an authoritarian cast and banned all opposition parties. In 1965, a single electoral list was offered to the people, and the opposition—joined by civil servants, trade unionists, and students—fomented riots. Yaméogo was replaced in January 1966 by Lt. Col. (later Gen.) Sangoulé Lamizana, a former army chief of staff, who suspended the 1960 constitution, dissolved the National Assembly, and formed a military-civilian cabinet.

During the 1970s and early 1980s, Upper Volta suffered from severe political instability. A constitution that provided for an elected assembly was adopted in 1970, but factional struggle broke out and became so disruptive that in February 1974, President Lamizana announced that the military had again taken over the government. A new constitution was approved in 1977; under this constitution, Lamizana won election to the presidency in 1978. On 25 November 1980, however, Lamizana was deposed in a bloodless coup led by Col. Sayé Zerbo, who became president. Zerbo's government was overthrown on 7 November 1982 by yet another army coup, and Maj. Jean-Baptiste Ouédraogo was named president.

Under the moderate Ouédraogo regime, a military faction emerged that was suspected of having close ties to Libya. Prominent in this group was Capt. Thomas Sankara, who served as prime minister from January until May 1983, when he was purged by Ouédraogo. On 4 August 1983, Sankara seized power in what was Upper Volta's third coup in as many years. As many as 20 persons may have died in the disturbances. After the coup, Sankara, who emerged at the head of the ruling National Revolutionary Council, sought to retain Upper Volta's traditional foreign aid ties with the West while establishing warm relations with such nations as Ghana, Libya, the USSR, and Cuba.

Sankara also sought to instill his nation with a spirit of revolutionary fervor. In August 1984, on the first anniversary of his rule, he renamed the nation Burkina Faso, meaning roughly "Land of Upright Men." He led a campaign against corruption and tax eva-

sion; and he trimmed government spending by cutting the salaries of civil servants, an action that earned him the enmity of the nation's small but influential labor unions. A substantial number of politicians, soldiers, government officials, and labor leaders were jailed, and seven men were executed in 1984 for allegedly plotting to overthrow the government.

In December 1985, Burkina Faso took up arms against Mali. At issue was a strip of land 20- by 160-km (12- by 100-mi) that had triggered clashes first in 1974, and again in 1975. On 22 December 1986, the International Court of Justice ruled in favor of dividing the territory into roughly equal parts, a decision both nations accepted.

On 15 October 1987, faced by opposition among the trade unions and civil servants, the government was overthrown by an army unit. The putsch was led by Capt. Blaise Compaoré, the president's chief adviser who is also said to have been his inseparable companion. Sankara and 12 aides (including two of the coup plotters) were immediately shot, and Compaoré assumed the presidency. Executions of highly placed military men followed a coup attempt on 18 September 1989.

As the 1990s dawned, the authorities sought to legitimize their position at the ballot box. They championed the drafting of a new constitution that called for multiparty elections for president and a national legislature. In March of 1991, the ruling party abandoned its Marxist ideology and embraced free enterprise.

Elections were held for president in December 1991; a parliamentary election followed in 24 May 1992. Results from both were disputed, and they led to no changes in the government. Compaoré ran unopposed for president and his party, the Popular Democratic Organization-Worker's Movement (ODP-MT), carried the legislative elections. Only three opposition parties contested seats nationwide; 35 parties boycotted the poll and only 35% of eligible voters voted. The ODP-MT won 78 of 107 seats, with 9 other parties splitting the remainder of the vote. The government convened on 15 June and Youssouf Ouédraogo was named prime minister. The introduction of multiparty competition was a major reform, but the lack of probity in the electoral process prompted critics to label the government and its reforms a "shamocracy."

Under Compaoré, Burkina Faso has conducted an active foreign policy in West Africa. It sent troops to Liberia and harbors dissidents from Gambia. This has alienated Compaoré from his fellow West African leaders and from western governments, including the United States, which recalled its ambassador in 1992. Burkina Faso continued its support for Liberian insurgent Charles Taylor and his NPFL despite a West-Africa-wide deployment of forces—ECOMOG—in Liberia to help resolve the lingering and bloody civil war there. Burkina Faso had refused to contribute forces to ECOMOG, despite international pressure, until 1995, when the Compaoré regime announced it was satisfied with the cease-fire accord signed that year in Nigeria.

Human rights violations have been commonplace under the Compaoré regime. The government has suppressed a vocal independent press, and the security forces have used excessive force against demonstrations and government critics. In December 1998, the sudden and suspicious death of Norbert Zongo, an investigative reporter, unleashed a backlash of demands for reforms. Zongo had been investigating allegations that the president's brother, François Compaoré had taken part in the murder of his

own chauffeur, David Ouédraogo. Zongo's charred body and those of three companions were found in a bullet-riddled car near the capital.

In March 1999, thousands of students, school children, and other protesters had marked Zongo's death with a peaceful march to his gravesite. Since then, high school and university student groups, and a group known as Le Collectif comprising human rights groups, NGOs, labor unions, and political parties, have organized numerous stay-at-home's, and strikes throughout the country. Besides a full and independent investigation into Zongo's death, they demanded reforms to the judiciary, guarantees for human rights, revisions to the constitution, and to the electoral code. In late 1999, an independent inquiry concluded that Zongo had been a victim of political assassination. In April 2000, the Committee for the Protection of Journalists (CPJ) condemned the closure of a private radio that had aired a communiqué from a coalition of opposition and human rights groups, calling for a rally to protest the government's handling of the Zongo case.

Progress toward the rule of law was made when the National Reconciliation Commission (NRC), established by Compaoré in November 1998, asked the government in February 2000 to arrange special trials of people implicated in economic crimes and political killings. Though estimates placed the number of political killings since 1989 at 100 or more, 60 of these cases and compensation for widows and orphans were to be handled by these special units located in each of the districts. In 2001, Compaoré established a fund of \$7.75 million to compensate families of victims of political violence and rights abuses.

In 2001 and 2002 the country experienced outbreaks of meningitis that killed more than 2,500 in two consecutive seasons. Since September 2002, more than 150,000 Burkinabe refugees have returned home owing to the civil conflict in Côte d'Ivoire. The May 2002 parliamentary elections marked the first time in Burkina's history that three consecutive legislative elections were held without a military coup. It was also the first time that the single ballot was used in an election. Some 30 parties participated in the elections, but seats were shared between a few. The major winners were President Compaoré's Congress for Democracy and Progress (CDP) with 57 seats and The African Democratic Rally-Alliance for Democracy and Federation (ADF/RDA), which took 17 seats.

¹³GOVERNMENT

Under the constitution of 27 November 1960, Upper Volta was governed by a president, a council of ministers, and a National Assembly of 50 members. On 5 January 1966, President Lamizana suspended the constitution and dissolved the National Assembly, announcing that he would exercise legislative and executive power by ordinance and decree. A constitution approved in 1970 provided for eventual restitution of democratic institutions, although with a formal role in the government for the military. The 1970 constitution was suspended in February 1974, when the army again assumed full power.

A democratic constitution, adopted in 1977, provided for a president and a 57-member National Assembly. This document was abolished after the coup of 25 November 1980, and the Military Committee for Reform and National Progress (Comité Militaire de Redressement pour le Progrès National—CMRPN), led by Col. Sayé Zerbo, assumed power. The military coup of 7 Novem-

ber 1982 led to the abolition of the CMRPN and the formation of the People's Salvation Council (Conseil du Salut du Peuple—CSP) under Maj. Jean-Baptiste Ouédraogo. The CSP was itself dissolved by the military coup of 4 August 1983, which established the National Revolutionary Council (Conseil National de la Révolution—CNR), a body that included radical former CSP members. Under Capt. Thomas Sankara, its chairman and the head of state, the CNR was the supreme governmental authority and was assisted by a Council of Ministers. Following the October 1987 coup, this body was renamed the Popular Front, with Capt. Blaise Compaoré as its chief.

A new constitution, establishing the fourth republic, was adopted on 2 June 1991. Among other provisions, it called for an Assembly of People's Deputies with 107 seats (now 111). The president is chief of state, chairs a council of ministers, appoints a prime minister, who with the legislature's consent, serves as head of government. In April 2000, the constitution was amended reducing the presidential term from seven to five years, enforceable as of 2005, and allowing the president to be reelected only once. However, it is not clear whether this amendment would be applied retroactively or not—and how it might affect a possible future ambition on the part of President Compaoré. The legislative branch is a unicameral National Assembly (Assemblée Nationale) consisting of 111 seats. Members are elected by popular vote for five-year terms. New elections were expected in May 2007.

In April 2005, President Compaoré was re–elected for a third straight term. He won 80.3% of the vote, while Benewende Stanislas Sankara came a distant second with a mere 4.9%. The next presidential election was due in November 2010.

¹⁴POLITICAL PARTIES

After the 1978 competitive presidential and legislative elections, the government recognized only the three largest parties in the National Assembly: the Voltaic Democratic Union–African Democratic Rally, the National Union for Democracy, and the Voltaic Progressive Union. The last subsequently merged with smaller groups to form the Voltaic Progressive Front.

Following the coup of 25 November 1980, all political parties were banned. To disseminate government views on a grass-roots level, the CNR, which took power in 1983, sponsored the formation of Committees for the Defense of the Revolution.

The Compaoré government legalized parties prior to holding elections on 24 May 1992. Compaoré's Popular Democratic Organization-Worker's Movement (ODP-MT) gained 78 seats. The National Convention of Progressive Patriots-Social Democratic Party (CNPP-PSD) won 12 seats and the African Democratic Assembly (ADA) won 6. Eight other parties were represented in the Assembly of People's Deputies. Abstention of 65% of the voters diminished the significance of this election.

National Assembly elections were held 11 May 1997. Again, a boycott resulted in an approximate 50% voter turnout with the CDP of President Compaoré winning 101 seats, the PDP 6 seats, the RDA 2 seats, and the ADF 2 seats.

In the municipal elections of September 2000, the CDP took 802 of 1,098 council seats based on a voter turn-out of 68.4% in a field of 25 parties. The African Democratic Rally-Alliance for Democracy and Federation (ADF/RDA) took second place with 133 seats. Third place was taken by l'Union des Démocrates Libéraux

(ULD), a pro-presidential group with 49 seats. The l'Union pour la Démocratie et la Fédération (UDF), an opposition group, took fourth place with 22 seats. The Party for African Independence (PAI) took fifth place with 20 seats. A number of younger parties including the Democratic Convention for Federation (CDF) took the remaining seats. Numerous complaints of fraud were brought forward to the Constitutional Court, but they hardly affected the overall results.

The parliamentary elections of May 2002 saw the CDP retain its majority, but its control declined to 57 seats against 17 for ADF/RDA led by Hermann Yaméogo. The Party for Democracy and Progress (PDP/PS) of Joseph Ki-Zerbo won 10 seats; the CFD took 5; PAI led by Philippe Ouedraogo also took 5 while other parties won 17 seats. The next elections were scheduled for May 2007.

¹⁵LOCAL GOVERNMENT

In 1986, Burkina Faso was divided into 30 provinces; the number of provinces increased to 45 following approval by the National Assembly of a new electoral code in 1997. Provinces were subdivided into 300 departments and 7,285 villages. In the 1995 municipal elections, President Compaoré's supporters won absolute majorities in 26 of 33 municipalities. Fewer than 10% of the eligible voters registered, and 25% of the registered voters abstained. The 24 September 2000 municipal elections were boycotted by a coalition of opposition parties known as the February the Fourteenth movement; as such, the ruling CDP party won in 40 of the 49 municipalities.

¹⁶JUDICIAL SYSTEM

At the apex of the judicial system is the Supreme Court and beneath it are courts of appeal at Ouagadougou and Bobo-Dioulasso. Courts of the first instance in Ouagadougou, Bobo-Dioulasso, Ouahigouya, and Fada N'Gourma deal with cases involving civil, criminal, and commercial law, and a court at Ouagadougou specializes in common law. The courts of appeal are in the capital. Following the 1983 coup, the CNR created tribunals to try former government officials for corruption and mismanagement. These "people's tribunals" infringed to some degree on the functions of courts of the first instance. In 1993, the "people's tribunals" were abolished.

In addition to the courts described above, traditional courts at the village level apply customary law in cases involving divorce and inheritance. The legal system is based on the French civil law system and customary law. There is also a High Court of Justice to try the president and high government officials for treason or other serious crimes.

In June 1991, a new constitution was adopted which provided a number of safeguards including a right to public trial, right to access to counsel and a right to appeal. In 1995, an Office of Ombudsman "Mediateur du Faso" was created for resolving disputes between the state and its citizens. The judiciary operates independently of the executive; yet the president has considerable power as well as influence over the appointment of judges.

¹⁷ARMED FORCES

In 2005, Burkina Faso had 10,800 active personnel in its armed forces. The Army had 6,400 personnel. The 200-member Air Force had 5 combat capable aircraft. The gendarmerie consisted of 4,200 personnel, and 45,000 men and women were on reserve in a "people's militia." The defense budget in 2005 totaled \$72.7 million.

¹⁸INTERNATIONAL COOPERATION

Burkina Faso was admitted to UN membership on 20 September 1960. It is a member of ECA and several nonregional specialized agencies. It is also a member of the WTO (1995), the African Development Bank, the West African Economic and Monetary Union, the ACP Group, ECOWAS, G-77, the Organization of the Islamic Conference (OIC), and the African Union. The nation is part of the Franc Zone and the Community of Sahel and Saharan States (CENSAD). Together with other countries of former French West Africa, it participates in the Council of the Entente. The headquarters of the Communauté Economique de l'Afrique de l'Ouest are in Ouagadougou. Burkina Faso also belongs to the Niger Basin Authority. Burkina Faso is part of the Nonaligned Movement. In environmental cooperation, the nation is part of the Basel Convention, the Convention on Biological Diversity, Ramsar, CITES, the Montréal Protocol, and the UN Conventions on the Law of the Sea, Climate Change, and Desertification.

¹⁹ECONOMY

Burkina Faso remains one of the poorest countries in the world. Agriculture accounts for about 35% of the GDP and employs about 90% of the labor force. Food staples—millet, sorghum, maize, and rice—are the principal crops grown for domestic consumption. Cotton is the principal export crop; its cultivation, however, is notably price sensitive. In addition, Burkina exports small amounts of shea nuts, sesame, groundnuts, sugar, cashews, and garden vegetables. The livestock sector was once substantial, but had declined by 2002.

The environmental conditions for agriculture are often precarious. Northern Burkina is at the edge of the Sahara Desert and has been subject to severe drought. Furthermore, Burkina soils are generally poor and lateritic. However, expansion of agriculture to more fertile fields in river valleys was supported by a multimillion-dollar UN project to eradicate "river blindness" (onchocerciasis) which had previously rendered these locations uninhabitable.

Burkina's mineral sector is largely undeveloped. Long underestimated, the Poura gold reserves have proven to be capable of generating nearly 10% of export earnings annually. Zinc and silver deposits at Perkoa have been judged commercially viable. The World Bank issued loans in 1996 to upgrade the mining industry.

Mineral deposits in the north of the country were hostage to the extension of the Abidjan-to-Ouagadougou rail line to Dori. Significant limestone deposits basic to cement manufacturing are located near Tambao at Tin Hrassan. Other mineral resources are manganese, vanadium-bearing magnetite, bauxite, lead, nickel, and phosphates.

In January 1994 France devalued the CFA franc, causing its value to drop in half overnight. Immediately, prices for almost all imported goods soared, including prices for food and essential

drugs, like those to combat malaria. The devaluation was designed to encourage new investment, particularly in the export sectors of the economy, and discourage the use of hard currency reserves to buy products that could be grown domestically. Prior to devaluation, Burkina Faso imported most of its food and had little to export; since 1994, exports have risen. As of 2003, economic progress depended upon reducing the trade deficit, the continuation of low inflation rates, improving the infrastructure, pursuing privatization, developing mineral resources, and encouraging private investment. Foreign aid remains the chief source of finance for investment and economic development. In 1999, the World Bank agreed to implement a five-year structural adjustment program of \$53 million, and in 2000, it approved an interest-free \$45 million Poverty Reduction Support Credit (PRSC) for the country, to help it carry out poverty-reduction policies and programs.

The growth rate of the economy was 6.5% in 2003, up from 4.4% in 2002. By 2004, the rate was expected to fall to 4.6%, and to 3.5% by 2005. Inflation decreased from 5.0% in 2001 to subzero levels in 2004. Inflation targeting and macroeconomic policy were devolved to the West African Regional Central Bank, but the government of Burkina Faso maintains control over microeconomic policies. The prolonged crisis in neighboring Côte d'Ivoire has also hit the economy of Burkina Faso, which now is even more dependent on international aid.

²⁰INCOME

The US Central Intelligence Agency (CIA) reports that in 2005 Burkina Faso's gross domestic product (GDP) was estimated at \$16.9 billion. The CIA defines GDP as the value of all final goods and services produced within a nation in a given year and computed on the basis of purchasing power parity (PPP) rather than value as measured on the basis of the rate of exchange based on current dollars. The per capita GDP was estimated at \$1,200. The annual growth rate of GDP was estimated at 5%. The average inflation rate in 2005 was 6.4%. It was estimated that agriculture accounted for 39.5% of GDP, industry 19.3%, and services 41.3%.

According to the World Bank, in 2003 remittances from citizens working abroad totaled \$50 million or about \$4 per capita and accounted for approximately 1.2% of GDP. Foreign aid receipts amounted to \$451 million or about \$37 per capita and accounted for approximately 10.8% of the gross national income (GNI).

The World Bank reports that in 2003 household consumption in Burkina Faso totaled \$3.34 billion or about \$281 per capita based on a GDP of \$4.2 billion, measured in current dollars rather than PPP. Household consumption includes expenditures of individuals, households, and nongovernmental organizations on goods and services, excluding purchases of dwellings. It was estimated that for the period 1990 to 2003 household consumption grew at an average annual rate of 3.8%. It was estimated that in 2003 about 45% of the population had incomes below the poverty line.

²¹LABOR

In 2003, Burkina Faso's labor force totaled five million people. However, a large part of the country's male labor force migrates annually to neighboring countries for temporary employment. As of 2005, approximately 85% of workers were involved in subsis-

tence farming. There is no data available as the the nation's unemployment rate.

Although the vast majority of the country's workforce was in the agricutural sector and were not members of a union, the majority of the remaining workforce were union members. About 60% of the country's public employees were union members, while around 50% of the workers in the private sector were unionized in 2005. However, essential workers such as police officers may not unionize. Workers may use strikes to achieve their labor goals.

The minimum age for employment is 14 years, although due to the economy and vast number of agricultural workers, child labor remains a huge problem. There was a standard workweek of 40 hours and a minimum monthly wage of \$53 in 2005. However, the minimum wage does not apply to those in subsistence agriculture. There are also public safety and health laws, which also exclude subsistence agriculture. Nevertheless, a lack of resources means that these standards are seldom enforced anywhere.

²²AGRICULTURE

Agriculture employs the vast majority of the work force and accounted for an estimated 31% of GDP in 2004. However, only an estimated 13% of the total land area is under annual or perennial crops. Government attempts to modernize the agricultural sector have met with some success, especially with cotton, whose export accounted for 51% of total exports in 2004. In 2004, about 85% of the 210,000 tons of cotton produced was exported. The resistance to improvement has been due mostly to the insufficient water supply and poor soil. Burkina Faso is not self-sufficient in food. Although total cereal production rose from 1,547,000 tons in 1990 to 3,063,000 tons in 2004, imports are needed to meet demand.

In the early 1980s, local laborers constructed a 1,144-km (711-mi) canal to bring water for irrigation from the Black Volta to the newly constructed Sourou Dam. This work was part of a plan to establish 40,000 hectares (100,000 acres) of irrigated land for smallholders and state projects. Production figures for principal subsistence crops in 2004 were sorghum, 1,481,000 tons; millet, 881,000 tons; corn, 595,000 tons; and rice, 95,000 tons. Commercial crops (with 2004 production figures) included cottonseed (315,000 tons), groundnuts (321,000 tons), cotton fiber (210,000 tons), and sesame (29,000 tons). Other important crops are cassava, cowpeas, sweet potatoes, and tobacco. Sugarcane has been introduced on a large scale and is becoming an important cash crop; 450,000 tons were produced in 2004.

²³ANIMAL HUSBANDRY

In 2004 there were an estimated 10,586,000 goats; 7,000,000 sheep; 541,000 asses; 674,000 pigs; 27,000 horses; and 24,000,000 chickens. Meat production in 2004 included 58,100 tons of beef; 28,200 tons of poultry; 27,000 tons of goat meat; 14,000 tons of mutton; and 9,700 tons of pork. In 2004, 9,500 tons of cattle hides; 7,100 tons of goatskins; and 3,400 tons of sheepskins were produced. Dairy products that year included 187,100 tons of cow's milk; 54,000 tons of goat's milk; and 1,400 tons of butter and ghee. Hens produced 18,200 tons of eggs in 2004. During 2002–04, livestock production was 6.3% higher than during 1999–2001 and almost 30% higher than during 1992–94. Further development depends

on the availability of pasturage and water, as well as the import policies and tax levels of neighboring countries.

²⁴FISHING

The country has no access to the sea, and freshwater areas are limited. Fish are caught by traditional methods, and production amounted to 9,005 tons in 2003.

²⁵FORESTRY

Almost all vestiges of Burkina Faso's primitive forest have been cut down for fuel or to make way for farmland, and reforestation did not begin until 1973. About 50% of the total land is considered forest or woodland. Deforestation proceeded at the rate of 0.2% per year during 1990–2000. Roundwood removals were estimated at 7.3 million cu m (259 million cu ft) in 2003, 84% for fuel.

²⁶MINING

Mining does not play a significant role in Burkina Faso's economy. However, government revenues are dominated by gold, the third-leading export commodity. Gold mining output for 2004 was 1,125 kg, and artisanal miners have become the predominant producers. The gold mine at Poura, which was estimated to contain 450,000 tons of ore at a grade of 12 grams per ton of gold, closed in 1999, reportedly because of low gold prices, after completion of an \$11.6 million rehabilitation project in 1997 financed by the European Union. The mine was operated by the parastatal Société de Recherches et d'Exploitations Minères du Burkina (SOREMIB), and production was complemented by the output of tens of thousands of individual prospectors called *orpaillages*. An estimated 40%–60% of artisanal gold production was smuggled out of the country.

Exploitation of an estimated 15 million tons of high-grade manganese ore at Tambao awaited better commercial prospects and completion of a railway extension from Ouagadougou to Tambao. As of 2004, the mine remained closed. Bauxite deposits have been located in the regions of Kaya and Bobo-Dioulasso. Significant mineral deposits included copper at Gaoua and Wayen, graphite at Kaya, and phosphate at Kodjari. Four main deposits of limestone have also been discovered. For many years, iron has been worked at Ouahigouya and near Banfora to make farm and home implements. The Perkoa high-grade zinc ore deposit, in development, had resources of 7 million tons and planned to produce 60,000 tons per year with an estimated mine life of 15 years. Other deposits included cassiterite, cobalt, diamonds, granite, lead, marble, nickel, phosphate rock, pumice, salt, sand and gravel, uranium, and vanadium. The government adopted a new mining code in 1997 primarily to standardize all the legal measures used to regulate the sector and to amend those parts of the previous legislation that had hindered future development.

²⁷ENERGY AND POWER

All petroleum products are imported since the country has no known crude oil reserves or refining capacity as of 1 January 2003. Imports and consumption of petroleum in 2002 amounted to 8,870 barrels per day. As for natural gas, Burkina Faso is known to have no natural gas production, consumption, or reserves. Electricity accounts for all energy production. Total installed electrical capacity in 2001 was 0.121 million kW. Production rose from 42

million kWh in 1973 to 0.28 billion kWh in 2001, of which 73.6% was thermal and 26.4% hydroelectric. Consumption of electricity was 0.26 billion kWh in 2001. Construction of a 15,000 kW hydroelectric facility at Kompienga was finished in 1989. In 1999, with a grant from the government of Denmark, Burkina Faso built a new power station, completing it in just five months to meet the country's emergency energy needs. Production and distribution of electricity and water are controlled by the state-owned Société Nationale d'Électricité du Burkina (SONABEL), established in Ouagadougou in 1968.

²⁸INDUSTRY

Industry accounted for about 28% of Burkina's GDP in 2000, yet employed only 2% of the population. The principal centers for economic activity are Bobo-Dioulasso, Ouagadougou, Banfora, and Koudougou, cities on the rail line to Abidjan, Côte d'Ivoire. Burkinabe industry reflects an interesting diversity, but is dominated by unprofitable state-controlled corporations. Important sectors are food processing, textiles, and leather, although small-scale operations manufacture cigarettes, bricks, and light metal goods such as beds and agricultural implements. Other enterprises are a brewery and moped and bicycle assembly plants. Cotton production (cotton is Burkina Faso's main export) reached record levels in 1999, reaching 419,000 tons, marking the fifth consecutive year of strong growth in the sector. Gold is the country's third-largest export.

Efforts were underway in 2003 to develop a shea butter industry in Burkina Faso: shea butter is used as a skin moisturizer and as a substitute for cocoa butter in the production of chocolate. Of 42 state enterprises selected for sale, 21 were divested by 1999. Shell, Elf Oil, Mobil Oil, and Texaco operate in Burkina Faso; the country has no hydrocarbon resources. SONABEL (Société Nationale Burkinabe d'Electricité) is the state-owned utility supplying electricity to the country. Burkina Faso has undeveloped phosphate resources and manganese deposits.

The industry's share in the economy dropped to 19.3% in 2004; agriculture accounted for 39.5% of the GDP, while services came in first with 41.3%. The bulk of the five million working people are engaged in agriculture, and a numerous male workers migrate annually to neighboring countries for seasonal employment.

²⁹SCIENCE AND TECHNOLOGY

Burkina Faso has a shortage of skilled scientists and technicians. Scientific and technical aid comes chiefly from France. In 1997 (the latest year for which data is available), expenditures for research and development totaled \$16.951 million or 0.2% of GDP. In that year there were 17 scientists and 16 technicians per million people, actively engaged in R&D. In 1997, high technology exports totaled \$2 million, or 7% of total manufactured exports. Burkina Faso has four national institutes conducting research in agriculture, medicine, and natural sciences; and two French institutes conducting research in medicine, hydrology, and geology; and an international institute (founded in 1960) to combat endemic and transmitted diseases and malnutrition and to train medical workers in eight member African states. The University of Ouagadougou (founded in 1969) has institutes of mathematics and physics, chemistry, natural science, technology, and health sciences. A 14-nation school of engineering and rural equipment

(founded in 1968) is in Ouagadougou. In 1987–97, science and engineering students accounted for 37% of college and university enrollments.

³⁰DOMESTIC TRADE

As of 2000, about 90% of the population was employed in subsistence farming. The country relies heavily on imports for capital goods and food products. Importers generally are their own wholesalers and often their own retailers, dealing in everything from matches to farm equipment. There are a limited number of privately-owned factories for cotton and textiles manufacturing and food processing. Many residents migrate to surrounding countries to find work and send money back home. The main commercial centers are in Ouagadougou and Bobo-Dioulasso, where French commercial practices prevail.

(In millions of US dollars)				
Country	Exports	Imports	Balance	
World	170.6	582.7	-412.1	
France-Monaco	78.8	130.1	-51.3	
Switzerland-Liechtenstein	17.5		17.5	
Côte d'Ivoire	12.4	115.8	-103.4	
Singapore	9.2		9.2	
Togo	6.8	19.4	-12.6	
Belgium	6.7	20.5	-13.8	
Mali	5.6		5.6	
Ghana	4.7	7.0	-2.3	
Special Categories	3.9	16.3	-12.4	
Niger	3.6		3.6	

³¹FOREIGN TRADE

The leading imports are machinery and food products. Refined petroleum products also account for much of the nation's imports, along with cement, clinker, and fertilizers. Cotton is Burkina Faso's largest export (57%), with gold in second place (17%), and animal products coming in third. Vegetables, leather, oil seeds, and animal hides account for about 20% of exports.

In 2004, exports reached \$419 million (FOB—free on board), while imports grew to \$866 million (FOB). The bulk of exports went to China (32.1%), Singapore (11.5%), Ghana (4.7%), and Bangladesh (4.3%). Imports mainly came from France (29.3%), Côte d'Ivoire (16%), Togo (9.8%), and Belgium (5.0%).

³²BALANCE OF PAYMENTS

Burkina Faso's balance of payments is chronically negative, as receipts from exports of goods and services typically only cover 30–40% of imports. It has had to rely heavily on remittances from Burkinabe working abroad and on international credits and other forms of borrowing to help offset widening trade imbalances. These factors, together with net capital inflows, generated a slight surplus from 1986 to 1988. Declining gold exports and falling cotton prices in 1989, coupled with increased imports and declining remittances from abroad, seriously deteriorated Burkina Faso's

(In millions of US dollars)			
Current Account		-380.8	
Balance on goods	-285.8		
Imports	-509.3		
Exports	223.5		
Balance on services	-104.7		
Balance on income	-24.5		
Current transfers	34.1		
Capital Account		165.2	
Financial Account		25.2	
Direct investment abroad	-0.6		
Direct investment in Burkina Faso	8.8		
Portfolio investment assets	10.0		
Portfolio investment liabilities	0.7		
Financial derivatives			
Other investment assets	5.6		
Other investment liabilities	0.6		
Net Errors and Omissions		3.4	
Reserves and Related Items		187.0	
() data not available or not significant	t.		
SOURCE: Balance of Payment Statistics International Monetary Fund, 2004.	Yearbook 2004, Washingt	on, DC:	

trade balance. By 1990, however, recovery in the gold and cotton sectors reduced the current account deficit to about 14% of GDP (from over 17% in 1989).

Burkina Faso and the IMF agreed upon a structural adjustment program in 1990 in which rigorous financial control was made a priority. Tax collections were improved and salaries stabilized to the point that budget surpluses were attained in 1989 and 1991. A value-added tax took effect in 1993. An enhanced structural adjustment program negotiated in 1993 sought growth of 3–11% annually while curbing ongoing financial imbalances. In 2003, the IMF approved a three-year \$34 million Poverty Reduction and Growth Facility (PRGF) Arrangement with Burkina Faso.

The US Central Intelligence Agency (CIA) reported that in 2001 the purchasing power parity of Burkina Faso's exports was \$265 million while imports totaled \$580 million resulting in a trade deficit of \$315 million.

The International Monetary Fund (IMF) reported that in 1994 Burkina Faso had exports of goods totaling \$216 million and imports totaling \$344 million. The services credit totaled \$56 million and debit \$138 million.

Exports of goods and services reached an estimated \$435 million in 2004, up from \$321 million in 2003. Imports grew from \$685 million in 2003, to \$791 million in 2004. The resource balance was consequently negative in both years, reaching -\$364 million in 2003, and -\$356 million in 2004. The current account balance was also negative, slightly decreasing from -\$368 million in 2003, to -\$397 million in 2004. Foreign exchange reserves (excluding gold) grew to \$528 million in 2004, covering around eight months of imports.

³³BANKING AND SECURITIES

In 1959, the Central Bank of West African States (Banque Centrale des États de l'Afrique de l'Ouest-BCEAO) succeeded the Currency Board of French West Africa and Togo as the bank of

issue for the former French West African territories. In 1962, it was reorganized as the joint note-issue bank of Benin (then Dahomey), Côte d'Ivoire, Mauritania (which withdrew in 1973), Niger, Senegal, Togo, and Burkina Faso (then Upper Volta). BCEAO notes, known as CFA francs, are guaranteed by France without limitation. Foreign exchange receipts of Burkina Faso go into the BCEAO's exchange pool, which in turn covers its foreign exchange requirements.

Other banks are the International Bank for Commerce, Industry, and Agriculture of Burkina Faso; the National Development Bank (80% government-owned); the National Fund of Agricultural Credit of Burkina Faso (54% state-owned); the state-owned National Fund of Deposits and Investment; the International Bank of Burkina; Banque Nationale de Paris (BNP); Bank of Africa (BOA); and Ecobank Burkina.

The International Monetary Fund reports that in 2001, currency and demand deposits—an aggregate commonly known as M1—were equal to \$357.8 million. In that same year, M2—an aggregate equal to M1 plus savings deposits, small time deposits, and money market mutual funds—was \$537.5 million. The money market rate, the rate at which financial institutions lend to one another in the short term, was 4.95%. The discount rate, the interest rate at which the central bank lends to financial institutions in the short term, was 6.5%.

³⁴INSURANCE

Insurance companies must have government approval and are subject to government supervision. Automobile third-party liability insurance is compulsory. Two French companies provide most types of insurance, as does the National Society for Insurance and Reinsurance (SONAR-51% state-owned). In 1986, nonlife insurance accounted for 95.7% of all premiums.

³⁵PUBLIC FINANCE

Burkina Faso's revenue sources are limited, and the country depends heavily on subsidies from France. An extensive fiscal adjustment program was begun in 1991 with the help of the IMF, that outlined plans for the privatization of state-owned enterprises. Over 40% of government income is derived from customs duties, but \$18 million had been netted from parastatal sales by 1999. Personnel expenses account for over 40% of outlays. Budget deficits averaging 10% of GDP during 1998 added significantly to the debt service burden. At least 20% of the government budget is financed by foreign aid.

The US Central Intelligence Agency (CIA) estimated that in 2005 Burkina Faso's central government took in revenues of approximately \$1 billion and had expenditures of \$1.3 billion. Revenues minus expenditures totaled approximately -\$349 million. Total external debt was \$1.85 billion.

³⁶TAXATION

The contribution of direct taxation of all kinds to the governmental revenue is relatively low. Individuals pay a single income tax, varying from 2–30% on salaries, tips, and other remuneration, and 10-45% on business income. Companies pay a tax on profits, a forfeit tax, and taxes on income from debt and investments.

There are also a number of real estate taxes. Sales and transaction taxes are shared by most of the population. Indirect taxes include customs duties and license fees. Burkina Faso also levies a value added tax that varies from 15–20%. There is also a 1% statistical tax and a 1% community solidarity tax. Additional taxes may be levied on industrial and agricultural products, livestock breeding, and fishing industry products.

There are consumption taxes on specified items, such as petroleum products and tobacco, and local taxes on motor vehicles.

³⁷CUSTOMS AND DUTIES

Burkina Faso has made several trade reforms in the past decade. Most notably, almost all nontariff barriers to trade have been eliminated and the maximum tariff has been lowered from 200% to 66%, except for petroleum, which still carries a 150% tariff. Additionally, Burkina Faso is working with the World Trade Organization to get its tariff rates within WTO parameters.

³⁸FOREIGN INVESTMENT

Most foreign investments in Burkina Faso come from private French sources; however, investment capital from other EU members has increased in recent years. Under the Investment Code of 1992, the Ministry of Industry, Commerce, and Mines approves new investments based on the recommendations of the National Investment Commission. The principal criterion used is value added, with a minimum acceptable level of 35%. The investment code has three incentive schedules: Schedule "A" for investment under 200 million CFAF (about 390,000), a more generous Schedule "B" for investments above this level, and an even more generous (permanent exemption from all Burkinabe taxes) Schedule "C" for export companies. The 1993 Mining Code regulates foreign mining enterprises. Investment has been sought for hotels, textile factories, agroindustrial projects, communications, and other fields in addition to mining. As of 1996, over 140 companies were holding exploration licenses while total investment in the mining sector amounted to \$38 billion. As of the late 1990s, the most promising sectors for foreign interest and investment were the cotton industry and the gold mining industry. Foreign firms must reserve at least 35% of capital for Burkinabe participation and 50% for priority-sector investments.

Between 1997 and 1999, FDI inflow into Burkina Faso averaged \$11.77 million, but then jumped to an annual average of \$24 million of FDI in 2000 and 2001. France has been the source of most investment with Lebanese investors playing a prominent role in 2001. The only sizeable US investment has been from ExxonMobile in gas distribution.

³⁹ECONOMIC DEVELOPMENT

Development of the agricultural sector and of infrastructure have been the priorities established by Burkina's recent development plans. The 1991–95 plan estimated that 75% of the investment total would be allocated to agriculture. A 1995–97 plan, developed with support by the International Monetary Fund (IMF), included a goal of 5% real annual growth in gross domestic product (GDP), with inflation controlled to a maximum of 3% per year. The plan placed emphasis on privatization and encouragement of foreign

investment, particularly in industrial mining. As of the early 2000s, there was considerable interest in mining, especially of gold.

The country regularly receives bilateral and multilateral aid, primarily in technical assistance. France and the United States are the leading bilateral aid donors. Since 1991, Burkina Faso has been supported by relief from the IMF's Enhanced Structural Adjustment Facility (ESAF), and a Poverty Reduction and Growth Facility (PRGF). Burkina Faso reached its completion point for assistance under the IMF/World Bank Heavily Indebted Poor Countries (HIPC) initiative in 2000. The country completed a PRGF arrangement in 2002 that was fully disbursed. A three-year \$34 million PRGF arrangement was approved in June 2003 to support the government's economic reform program for 2003-06. The 2002-03 political crisis in Côte d'Ivoire, Burkina Faso's major regional trading partner, had repercussions in Burkina Faso, particularly with regard to the collection of taxes, and to the need for increased humanitarian assistance, border control, and security spending. Spending in 2002 was for goods and services including telephones, electricity, and water. Spending was also necessary for education, health, and other poverty-reducing initiatives.

The economy is expected to expand by 5.2% in 2006, up from 3.5% in 2005, as a result of more efficient agriculture programs, and a stabilized price for cotton. Other sectors with promising potential for the future are gold mining and the services sector (which is expected to grow following increased domestic demand).

⁴⁰SOCIAL DEVELOPMENT

A social insurance law provides employed persons with pensions for old age and disability. Spouses of pensioners receive survivor benefits equal to 50% of the insured person's pension. These programs are funded by equal contributions from employers and employees. Retirement age varies according to occupation. Medical coverage is limited to maternity benefits, consisting of 100% of regular earnings payable for 14 weeks. A worker's compensation program provides both temporary and permanent disability benefits and medical benefits. Employment-related family allowances are also paid to families with children under the age of 14. However, most citizens of Burkina Faso are subsistence farmers and fall outside the scope of the social security system.

The constitution prohibits discrimination based on race, religion, or ethnic origin, but does not mention sexual discrimination. Women do not have equal opportunities to education and employment, and they do not have the same property rights as men. Spousal abuse is common and polygymy is legal. Female circumcision, also known as female genital mutilation, is still widely practiced. It has been estimated that as much as 70% of the female population has undergone this painful and dangerous procedure. The government is collaborating with nongovernmental organizations to stop this practice. Child abuse remains a widespread problem.

Prison conditions are poor and facilities are overcrowded. Serious human rights violations continue and perpetrators of these abuses are rarely punished.

⁴¹HEALTH

The government of Burkina Faso took on the project of improving the quality of health services by upgrading facilities and skills, achieving control of endemic parasitic diseases, and strengthening sector institutions. Total health care expenditures were an estimated 4.1% of GDP.

As of 2004, it was estimated that there were as few as 4 physicians per 100,000 people. In addition there were only 26 nurses, and 4 midwives per 100,000 people. However, the hospital at Ouagadougou is one of the most modern in Africa. Medical centers at Bobo-Dioulasso carry on research on insect-borne diseases. Mobile medical units attempt to control leprosy, sleeping sickness, yellow fever, and other contagious diseases.

One of Burkina Faso's most serious health problems is onchocerciasis (river blindness), which touches 84% of the total land area and causes many thousands of people to desert settlements infected by the fly vector. A control program has had some success. About two-thirds of Burkina Faso residents have access to safe water. In early 1997, a meningitis epidemic in West Africa spread to Burkina Faso, resulting in 724 deaths out of 5,571 cases.

The infant mortality rate in 2005 was 92.94 per 1,000 live births. The crude birth rate was 44.34 in 1999. The incidence of low-birth weight babies was 21% in 1993–96. As of 2000, only 12% of married women (ages 15 to 49) used contraception. As of 1999, Burkina Faso immunized children up to one year old as follows: diphtheria, pertussis, and tetanus, 42% and measles, 53%.

Average life expectancy in 2005 was estimated at 48.45. The HIV/AIDS prevalence was 4.20 per 100 adults in 2003. As of 2004, there were approximately 300,000 people living with HIV/AIDS in the country. There were an estimated 29,000 deaths from AIDS in 2003.

In Burkina Faso, 70% of all women undergo female genital mutation. Approximately 3.5 million women and girls were affected. No laws restrict this procedure.

⁴²HOUSING

Architecture in the metropolitan centers is essentially French. Many African people, especially the Mossi, live in round huts with conical straw roofs or in rectangular huts with flat roofs.

Burkina Faso has experienced housing shortages in the past few decades primarily due to urbanization and poverty. In Ouagadougou, most houses are built with mud brick and/or plaster. About 10% are made with cement block. In 1991, there were about 1,399,149 households. About 92% of rural dwellings and 65% of urban housing were owner occupied. According to a 2002 report of The World Bank, about 70-80% of the residents in Ouagadougou had access to safe water and sanitation. Only 78% of the total population has access to safe water.

⁴³EDUCATION

All public education is free. Primary education is compulsory for six years (ages 6 to 12). Secondary students then have an option of continuing in seven years of general studies or seven to eight years

of technical programs. The academic year runs from October to June. The language of instruction is French.

Primary school enrollment in 2003 was estimated at about 36% of age-eligible students; 42% for boys and 31% for girls. The same year, secondary school enrollment was about 9% of age-eligible students; 11% for boys and 7% for girls. It is estimated that only about 29% of all students complete their primary education. The student-to-teacher ratio for primary school was at about 45:1 in 2003; the ratio for secondary school was about 31:1. In 2000, private schools accounted for about 12% of primary school enrollment and 34% of secondary enrollment.

The Center for Higher Education was established in 1969, and in 1974 it became the University of Ouagadougou. The Université Polytechnique de Bobo-Dioulasso was organized in 1996. In 2001, there were about 16,000 students enrolled in some type of higher education program. The adult literacy rate for 2004 was estimated at about 12.8%, with 18.5% for males and 8.1% for females.

The primary administrative body is the Ministry of Secondary and Higher Education and Scientific Research. Public expenditure on education has been estimated at about 2% of GDP.

⁴⁴LIBRARIES AND MUSEUMS

The largest library, now part of the University of Ouagadougou, was founded in 1969 and had 70,000 volumes as of 2002. Other libraries are attached to institutes such as the Center for Economic and Social Studies of West Africa and the Institute of Environmental and Agricultural Research. There is also a large library (20,000 volumes) attached to the Grand Seminary of Koumi in Bobo-Dioulasso. The French Cultural Center in Ouagadougou holds 30,000 volumes. The National Museum in Ouagadougou has a collection of the ethnography, costumes, and domestic artifacts of Burkina Faso. There is the Museum of Southwest Civilizations in Gaoua, a regional museum in Pobe, and, opened in 1990, a Provincial Museum of Music in Bobo-Dioulasso housing a number of traditional instruments.

⁴⁵MEDIA

Radio, telephone, and telegraph services are available to Paris and to the neighboring countries. In 2003, there were an estimated five mainline telephones for every 1,000 people; about 12,400 people were on a waiting list for telephone service installation. The same year, there were approximately 19 mobile phones in use for every 1,000 people.

Two radio stations, one in Ouagadougou and one in Bobo-Dioulasso, are run by Radiodiffusion Nationale, the government radio corporation. Broadcasts are in French and 13 indigenous languages. There are several independent radio stations. As of 2002, there were a total of 3 AM and 17 FM radio stations. Télévision Nationale du Burkina, the government-owned television transmitting station, was established in 1963. Transmissions are made six days a week and are received only in Ouagadougou and Bobo-Dioulasso. The government has been establishing public viewing centers. There is also one privately operated television station. In 2003, there were an estimated 433 radios and 12 television sets for every 1,000 people. In 2003, there were 2.1 personal computers

for every 1,000 people and 4 of every 1,000 people had access to the Internet. There were two secure Internet servers in the country in 2004.

Burkina Faso had seven daily newspapers in 2002, all published in Ouagadougou. L'Observateur Paalga and L'Observateur had the highest circulations (8,000 each). Other dailies included the Bulletin Quotidien D'Information (circulation 1,500), Le Pays (4,000), and Sidwaya (3,000). Several published periodicals, all issued in Ouagadougou, include the Bulletin Economique et Social, (circulation 550) published by the Chamber of Commerce six times a year, and Carrefour Africain, (circulation unavailable) published monthly with government sponsorship. The press agency Agence d'Information du Burkina is based in Ouagadougou.

The 1990 Information Code provides for freedom of speech and freedom of the press, and it is said that these freedoms are in some degree circumscribed by self-censorship, as the government is sensitive to criticism.

⁴⁶ORGANIZATIONS

The Chamber of Commerce, Industry, and Handicrafts of Burkina Faso has its headquarters in Ouagadougou. There is also an Office for the Promotion of Burkinabe Enterprises. The National Farmers Union was created in 1987. Cooperative groups and unions are active, as are employers' and professional groups.

Student movements have played an influential role in national politics. A national student union was founded in 1965 at the University of Ouagadougou. Other youth organizations include chapters of the Boy Scouts, Girl Guides, Junior Chamber, Youth For Christ, Catholic Youth Organization, and Red Cross Youth. There are several sports associations, including those representing such pastimes as tennis, handball, and tae kwon do. There is a national organization for the Special Olympics.

There are national chapters of the Red Cross Society, Caritas, UNICEF, and Amnesty International.

⁴⁷TOURISM, TRAVEL, AND RECREATION

Tourist attractions include the Nazinga, Arly, and "W" park game preserves. The National Museum and Museum of Music showcase the rich culture in Burkina. The market in the capital of Burkina, Ouagadougou, boasts crafts, art, and food, along with the Salon International de l'Artisanat de Ouagadougou (International Craft Show of Ouagadougou), the largest craft fair in Africa.

All visitors must have a passport, visa, and certificate of yellow fever vaccination. In 2000, there were 612,787 tourist arrivals. Hotels had an occupancy rate of 59%.

In 2005, the US Department of State estimated the cost of staying in Ouagadougou at \$192 per day. Costs were significantly lower outside the capital. Daily expenses in Bobo-Dioulasso were estimated at \$90.

⁴⁸FAMOUS BURKINABE

The best-known persons are Maurice Yaméogo (1921–93), a former president of Upper Volta during 1960–66; Moro Naba Kougri (1930–82), the traditional sovereign of the Mossi; and Sangoulé Lamizana (1916–2005), a former army chief of staff, who

was president of Upper Volta from 1966 to 1980. Capt. Thomas Sankara (1949?–87), who gained a following in the 1974 clashes with Mali, seized power in a 1983 coup; he was overthrown and executed in 1987. Capt. Blaise Compaoré (b.1951) assumed the presidency after Sankara's execution.

⁴⁹DEPENDENCIES

Burkina Faso has no territories or colonies.

⁵⁰BIBLIOGRAPHY

Dun and Bradstreet's Export Guide to Burkina Faso. Parsippany, N.J.: Dun and Bradstreet, 1999.

Engberg-Pedersen, Lars. Endangering Development: Politics, Projects, and Environment in Burkina Faso. Westport, Conn.: Praeger, 2003.

Englebert, Pierre. Burkina Faso: Unsteady Statehood in West Africa. Boulder, Colo.: Westview Press, 1996.

McFarland, Daniel Miles, and Lawrence A. Rupley. *Historical Dictionary of Burkina Faso*. 2nd ed. Lanham, Md.: Scarecrow Press, 1998.

——. *Historical Dictionary of Burkina Faso* [computer file]. Boulder, Colo.: netLibrary, Inc., 2000.

Zeilig, Leo and David Seddon. *A Political and Economic Dictionary of Africa*. Philadelphia: Routledge/Taylor and Francis, 2005.



UNITED SECTION OF THE PROPERTY OF THE PROPERTY

BURUNDI

Republic of Burundi République du Burundi; Republika yu Burundi

CAPITAL: Bujumbura

FLAG: The national flag consists of a white circle in the center with arms extending to the four corners. The circle contains three red stars with green borders. Upper and lower fields formed by the circle and its arms are red; the fields on the sides are green.

ANTHEM: Burundi Bwacu (Our Burundi), beginning "Burundi bwacu, Burundi buhire" ("Our Burundi, O blessed land").

MONETARY UNIT: The Burundi franc (BFR) is a paper currency. There are coins of 1, 5, and 10 francs, and notes of 10, 20, 50, 100, 500, 1,000, and 5,000 francs. BFR1 = \$0.00088 (or \$1 = BFR11,138) as of 2005.

WEIGHTS AND MEASURES: The metric system is the legal standard.

HOLIDAYS: New Year's Day, 1 January; Labor Day, 1 May; Independence Day, 1 July; Assumption, 15 August; Victory of UPRONA, 18 September; 13 October; All Saints' Day, 1 November; Christmas, 25 December. Movable religious holidays include Easter Monday, Ascension, and Pentecost Monday.

TIME: 2 PM = noon GMT.

¹LOCATION, SIZE, AND EXTENT

Burundi is a landlocked country in east-central Africa with an area of 27,830 sq km (10,745 sq mi), of which about 7% consists of lakes. Comparatively, the area occupied by Burundi is slightly smaller than the state of Maryland. It extends 263 km (163 mi) NNE-SSW and 194 km (121 mi) ESE-WNW. Burundi is bounded on the N by Rwanda, on the E and S by Tanzania, and on the W by the Democratic Republic of the Congo (DROC), with a total boundary length of 974 km (605 mi).

Burundi's capital city, Bujumbura, is located in the western part of the country.

²TOPOGRAPHY

Burundi is a country mainly of mountains and plateaus, with a western range of mountains running north-south and continuing into Rwanda. The highest point is Mt. Heha at 2,670 m (8,760 ft). The only land below 914 m (3,000 ft) is a narrow strip of plain along the Ruzizi River (about 800 m/2,600 ft), which forms the western border north of Lake Tanganyika. From the mountains eastward, the land declines gradually, dropping to about 1,400 m (4,600 ft) toward the southeastern and southern border. The average elevation of the central plateau is about 1,525 to 2,000 m (5,000 to 6,500 ft). The major rivers form natural boundaries for most of the country. The Kanyaru and the Kagera separate Burundi from Rwanda along many sections of the common border. The Kagera and the Ruvubu are important as the southernmost sources of the Nile. Most of Burundi's southern border is formed by the Malagarasi River. The principal lakes are Tanganyika, Cohoha, and Rweru.

³CLIMATE

Burundi in general has a tropical highland climate, with a considerable daily temperature range in many areas. Temperature also

varies considerably from one region to another, chiefly as a result of differences in altitude. The central plateau enjoys pleasantly cool weather, with an average temperature of 20°C (68°F). The area around Lake Tanganyika is warmer, averaging 23°C (73°F); the highest mountain areas are cooler, averaging 16°C (60°F). Bujumbura's average annual temperature is 23°C (73°F). Rain is irregular, falling most heavily in the northwest. Dry seasons vary in length, and there are sometimes long periods of drought. However, four seasons can be distinguished: the long dry season (June–August), the short wet season (September–November), the short dry season (December–January), and the long wet season (February–May). Most of Burundi receives between 130 and 160 cm (51–63 in) of rainfall a year. The Ruzizi Plain and the northeast receive between 75 and 100 cm (30–40 in).

⁴FLORA AND FAUNA

Most of the country is savanna grassland. There is little forest left; Burundi is one of the most eroded and deforested countries in all of tropical Africa. Of the remaining trees, the most common are eucalyptus, acacia, fig, and oil palms along the lakeshores. There are over 2,500 species of plants.

Wildlife was abundant before the region became agricultural. Still found are the elephant, hippopotamus, crocodile, wild boar, lion, antelope, and flying lemur, as well as such game birds as guinea fowl, partridge, duck, geese, quail, and snipe. Some 451 breeding bird species have been reported. The crowned crane is prevalent. As the region becomes more densely populated, some species are dwindling or disappearing.

In Lake Tanganyika there is a great variety of fish, including the Nile perch, freshwater sardines, and rare tropical specimens. Most of the 133 fish species in Lake Tanganyika are found nowhere else in the world.

⁵ENVIRONMENT

Wildlife survives only in those areas of the country not heavily cultivated, and rapid population growth is reducing the amount of uncultivated land. The cutting of forests for fuel is uncontrolled despite legislation requiring permits. Only about 5.7% of Burundi's total land area is protected. Soil erosion due to deforestation, improper terracing, and overgrazing is also a serious problem. Burundi also has a problem with maintaining the purity of its water supply. It has only 4 billion cu m of renewable water resources, of which 64% is used for agricultural purposes. About 90% of the nation's urban population and 78% of rural dwellers have access to pure water.

According to a 2006 report issued by the International Union for Conservation of Nature and Natural Resources (IUCN), the number of threatened species included 7 types of mammals, 9 species of birds, 6 species of amphibian, 1 type of mollusk, 3 types of other invertebrates, and 2 species of plants. Threatened species include the mountain gorilla, cheetahs, African elephants, and the whale-headed stork.

⁶POPULATION

The population of Burundi in 2005 was estimated by the United Nations (UN) at 7,795,000, which placed it at number 93 in population among the 193 nations of the world. In 2005, approximately 3% of the population was over 65 years of age, with another 47% of the population under 15 years of age. There were 95 males for every 100 females in the country. According to the UN, the annual population rate of change for 2005–2010 was expected to be 2.8%, a rate the government viewed as too high. (Adolescent pregnancy was a significant problem, as was low rate of contraceptive use.) The projected population for the year 2025 was 13,913,000. The population density was 280 per sq km (725 per sq mi), making it one of the most densely populated countries in Africa. The density is greatest in north-central Burundi.

The UN estimated that 9% of the population lived in urban areas in 2005, and that urban areas were growing at an annual rate of 6.57%. The capital city, Bujumbura, had a population of 378,000 in that year. Apart from Bujumbura, urban areas are small and serve mainly as commercial and administrative centers.

The prevalence of HIV/AIDS has had a significant impact on the population of Burundi. The UN estimated that 8.3% of adults between the ages of 15–49 were living with HIV/AIDS in 2001. The AIDS epidemic causes higher death and infant mortality rates, and lowers life expectancy.

⁷MIGRATION

At the end of 1992 there were about 271,700 refugees in Burundi. When ethnic massacres broke out anew in Rwanda in 1994, several hundred thousand Rwandan refugees streamed across the border into Burundi. By August 1996, all of these refugees had returned to Rwanda, compelled by the insecurity in Burundi. At the end of 1992, Tanzania was harboring 149,500 refugees from Burundi, and Rwanda another 25,200. Hundreds of thousands of Hutu from Burundi crossed into Rwanda, Tanzania, and the Democratic Republic of the Congo (DROC, formerly Zaire) in late 1993 to escape massacre at the hands of the Tutsi-dominated army. In early 1994, many of these refugees returned home.

In 1994, with the outbreak of the civil war in Rwanda, 270,000 Burundi refugees who were there returned home. By November 1996, 120,000 Burundians returned home from the DROC. However, there were still over 240,000 Burundi refugees in the DROC and Tanzania.

At the end of 1996, it was estimated that 500,000 Burundians were still displaced internally, either clustered with military posts if they were of Tutsi ethnicity or in the hills if they were Hutu. In January 1999 Burundi and Tanzania took steps to revive talks on repatriation. However, a series of rebel attacks in the Ruyigi province in April 1999 seriously hindered repatriation efforts in that area. Increased violence in Bujumbura, beginning in July 1999, also slowed efforts. In 2003, there were 381,000 internally displaced persons (IDP) within the country. As of 2004, 48,805 people were registered as refugees, primarily from the DROC; another 11,893 were registered as asylum seekers. Also in 2004, there were 90,321 returned refugees. In 2004 over 19,500 Burundians sought refuge in the DROC and over 440,000 in Tanzania. The net migration rate for 2005 was estimated as zero.

⁸ETHNIC GROUPS

The population is made up mainly of Hutu, a Bantu people, traditionally farmers, who constitute about 85% of the inhabitants. A tall warrior people, the Tutsi (Watutsi, Watusi, Batutsi), a Hamitic people, constitute about 14% of the population but dominate the government and military. The earliest known inhabitants of the region were the Twa (Batwa), a Pygmy tribe of hunters, related to the Pygmies of the DROC. They make up about 1% of the population. There are about 82,000 immigrant Africans. Europeans and Asians number about 5,000.

⁹LANGUAGES

The main language is Kirundi, a Bantu language. Both Kirundi and French are official languages. Swahili is used as a lingua franca along Lake Tanganyika and in the Bujumbura area.

¹⁰ RELIGIONS

About 60% of the population are Roman Catholic and about 10% are Muslim. The remainder practice other Christian faiths, indigenous religions, or have no religious affiliation.

The Transitional Constitutional Act of 2001 provided for freedom of religion and this right is generally respected in practice. Religious groups must register with the Ministry of Interior and maintain a headquarters within the country. The heads of major religions are given diplomatic status. Certain Catholic holidays are observed as public holidays.

¹¹TRANSPORTATION

A great hindrance to Burundi's economic development is lack of adequate transportation. The country is landlocked, and there are no railroads. Roads total 14,480 km (8,998 mi) as of 2002, and only about 7% of them remain open in all weather; the rest are classed as local roads or tracks. In 2003, there were 24,000 passenger cars and 23,500 commercial vehicles.

Burundi is dependent on Tanzania, Uganda, Zambia, and the Democratic Republic of the Congo (DROC) for its imports. Through Bujumbura, Lake Tanganyika serves as the country's sole inland waterway, and as a link with Kigoma in Tanzania for rail

shipment to Dar es Salaam. In 1987, the African Development Bank awarded a 50-year loan of CFA Fr218 billion to finance the construction of a shipyard in Bujumbura.

Air service is maintained by Air Burundi, which operates domestic service and flies to Rwanda, Tanzania, and the DROC. International service is also provided by Air Zaïre, Sabena, and other airlines. As of 2004, there were an estimated eight airports in Burundi, of which the international airport in Bujumbura (as of 2005) was the country's primary and only paved airport. There are also a number of helicopter landing strips. In 1997, 11,000 passengers traveled on international and domestic flights.

¹²HISTORY

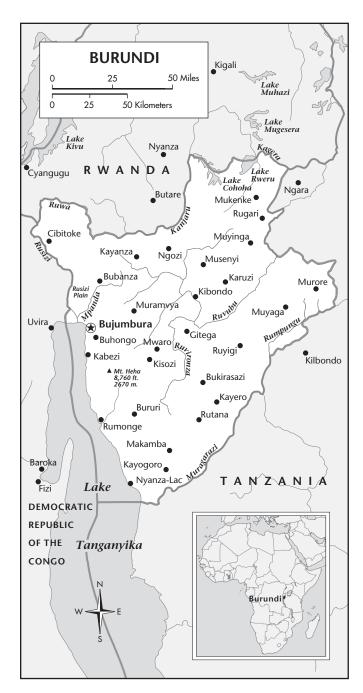
The first known inhabitants of what is now Burundi were the Twa, a Pygmy tribe of hunters. Between the 7th and 10th centuries, the Hutu, a Bantu agricultural people, occupied the region, probably coming from the Congo Basin. In the 15th and 16th centuries, tall warriors, the Tutsi, believed to have come originally from Ethiopia, entered the area.

The Tutsi, a nomadic pastoral people, gradually subjugated the Hutu and other inhabitants of the region, although they adopted the Hutu language, as did the Twa, so that all three groups were Bantu-speaking. A feudal social system based on caste—the conquering Tutsi and the subjected Hutu—became the dominant feature of social hierarchy, and especially of economic and political relations. The Hutu did the farming and grew the food in return for cattle, but generally had no part in government. The Tutsi were the ruling caste and did no manual labor. To a certain extent, however, the castes were open to each other. Custom allowed a particularly worthy Twa or Hutu to rise to the rank of a Tutsi; conversely, an impoverished Tutsi who had fallen from his former estate could be assimilated into the Hutu.

The penetration of and eventual conquest by the Tutsi was reported as a slow and peaceful process that initiated a process of political integration. The ownership of land was gradually transferred from the Hutu tribes to the *mwami*, the semidivine king of the Tutsi. The first mwami, Ntare I Rushatsi, is thought to have come to power in the 16th century. While the ruling *mwami* was in theory an absolute king, he was often regarded as *primus inter pares* among the ganwa, prince-like aristocrats of royal lineage. But the *mwami* had his court and his army, and he could not easily be removed from office.

The first European known to have reached the territory was John Hanning Speke, who traveled with Richard Burton to Lake Tanganyika in 1858. They paddled to the north end of the lake in their search for the headwaters of the Nile. In 1871, Stanley and Livingstone landed at Bujumbura and explored the Ruzizi River region. Subsequently, other explorers, principally German, visited Burundi. After the Berlin Conference of 1884–85, the German zone of influence in East Africa was extended to include Rwanda and Burundi. A German, Count von Götzen, discovered Lake Kivu in 1894. The first Roman Catholic missionaries came in 1898 and in 1899 the territories then known as Ruanda-Urundi officially came under the administration of German East Africa.

The German authorities made no changes in the indigenous organization, choosing only Tutsi for positions of colonial authority. They administered the territory through the traditional authorities in accordance with the laws and customs of the region.



LOCATION: 2°20′ to 4°28′ s; 29° to 30°50′ E. BOUNDARY LENGTHS: Rwanda, 290 kilometers (180 miles); Tanzania, 451 kilometers (280 miles); Democratic Republic of the Congo, 233 kilometers (145 miles).

However, the history of Burundi under the German administration was marked by constant factional struggles and rivalry, in contrast to the peaceful state of affairs in Rwanda. When Belgian troops occupied the country in 1916, they found it in dissension and the three-year-old *mwami*, Mwambutsa IV, the center of court intrigue. In 1923, the League of Nations awarded Belgium a mandate to the region of Ruanda-Urundi. The Belgians adopted the same policy of indirect administration employed by the Germans, retaining the entire Tutsi-dominated hierarchy. In 1946, Ruanda-Urundi became a United Nations Trust Territory under Belgian administration.

On 18 September 1961, elections for the National Assembly were held in Urundi under the auspices of the UN. The result was a sweeping victory for UPRONA, the party headed by Prince Louis Rwagasore, eldest son of the *mwami*. On 13 October 1961, shortly after Prince Rwagasore had become premier, he was assassinated. Two leaders of the Christian Democratic Party were charged, convicted of responsibility for the murder, and executed.

The UN had strongly urged that Urundi and Ruanda come to independence united, since their relationship had long been close, their economies were integrated, and their people were ethnically one. However, the UN reluctantly decided that there was insufficient support for the union in both regions, and on 27 June 1962, the UN General Assembly passed a resolution that called for the creation of two independent nations, Burundi and Rwanda.

On 1 July 1962, Burundi became an independent, constitutional monarchy headed by Mwami (King) Mwambutsa IV. The king set up a government that comprised equal numbers of Hutu and Tutsi, with a Hutu as prime minister. In 1965, the assassination of the prime minister, and Mwambutsa's subsequent refusal to appoint a Hutu prime minister even though the Hutu won a parliamentary majority, began a destabilizing cycle of Hutu uprisings and government repression. Mwambutsa was deposed in July 1966, and was succeeded in September by his son, Charles, who then became known as Ntare V. On 29 November 1966, Ntare V was in turn overthrown by a military coup headed by the Tutsi prime minister, Col. Michel Micombero, who abolished the monarchy and declared Burundi a republic with himself as president.

In 1969, an alleged Hutu coup attempt ended in the arrest of 30 prominent businessmen and officials. Another Hutu-led coup attempt in April 1972 led to widespread civil war, in which mass killings of Hutu by Tutsi and of Tutsi by Hutu were reported. Ntarve V was killed on 29 April 1972, reportedly by Hutu, which, led to the massacre of 150,000 Burundian Hutu a month later. On 21 July 1973, the UN High Commissioner for Refugees reported that there were at least 85,000 Hutu refugees from Burundi, of whom an estimated 40,000 were in Tanzania, 35,000 in Zaire, and 10,000 in Rwanda. President Micombero later conceded that more than 100,000 persons had been killed in the course of the 1972 insurgency, and perhaps hundreds of thousands of refugees had fled. Most of the deaths were among the Hutu, and educated Hutu were systematically massacred under Micombero's de facto military regime. By August 1972 nearly all educated Hutu had fled or been killed. During 1973, rebel bands conducted raids into Burundi from across the Rwandan and Tanzanian borders, and Burundi's relations with those two neighbors deteriorated. By the end of 1973, however, the government was fully in control.

On 1 November 1976, President Micombero was stripped of all powers in a bloodless military coup led by Lt. Col. Jean-Baptiste Bagaza, and the Supreme Revolutionary Committee (SRC) that subsequently took power named Bagaza president. The new regime, like the old, was dominated by Tutsi. At a party congress of UPRONA in 1979, a party central committee headed by President Bagaza was selected to replace the SRC, and civilian rule was formally restored. Although the military remained active in both the party and in the government, Bagaza encouraged land reform, electoral reform, and reconciliation. A new constitution was adopted in a national referendum in 1981, and a National Assembly was elected in 1982. Bagaza was reelected unopposed to a new

five-year term in 1984. However, after 1984 Bagaza's human rights record worsened due to his suppression of religious freedom and political opposition. In September 1987, he was overthrown in a bloodless military coup while he attended a conference in Canada. Maj. Pierre Buyoya became president.

Buyoya withdrew recognition of opposition parties, suspended the 1981 constitution, and established his ruling Military Committee for National Salvation (CSMN). Ethnic violence erupted in 1988, and in response to rumors of the murder of Tutsi in the north, the army massacred between 5,000 and 25,000 Hutu. Over 100,000 were left homeless and 60,000 took refuge in Rwanda. Throughout 1988, an estimated 150,000 people were killed.

Major Buyoya agreed to the restoration of multiparty politics in 1991, and a new constitution was approved in March 1992. Competition between approved, ethnically balanced parties in the June 1993 election brought to office Burundi's first elected president, as well as its first Hutu president, Melchior Ndadaye. Ndadaye got 66% of the vote, while Buyoya received just 33%. Ndadaye began to talk of reform of the Tutsi-dominated armed forces, but on 21 October 1993, Ndadaye and several cabinet members were assassinated by a faction of Tutsi soldiers. Other cabinet officers, including Prime Minister Sylvie Kinigi, a Tutsi, took refuge in the French embassy. Ethnic violence continued, launching the country into civil war, with some 10,000 murdered and 800,000 fleeing the country. It has been estimated that as many as 100,000 may have been killed in this round of violence.

The military coup attempt failed, however, and Ndadaye's FRO-DEBU party (Burundi Democratic Front) regained control, electing Cyprien Ntaryamira as president in January 1994. In February, Ndadaye's successor was inaugurated, but his coalition was unable to restore order. In an effort to negotiate peace, he went to Tanzania for consultations. On his flight home, the plane in which he was returning, along with Rwanda's President Habyarimana, was shot down near the Rwanda capital, Kigali, on 6 April 1994. Two other members of his cabinet also died in the attack. This crash marked the beginning of the Rwandan genocide.

The constitutionally provided line of succession left the post of president to Sylvestre Ntibantunganya. He served in a transitional capacity until October 1994 when the Assembly elected him to serve a four-year term. In contrast to the genocide that erupted in Rwanda, Ntibantunganya managed to maintain relative stability in Burundi—for a time. However, the influx of refugees from Rwanda and increased armament of Hutu and Tutsi groups fueled sporadic violence prompting the government to impose a curfew in Bujumbura in December.

The death toll attributable to ethnic strife and political problems continued to mount during the first half of 1995. In 1993 alone, an estimated 150,000 had died in ethnic violence between Hutu and Tutsi. The averting of a citywide strike in the capital of Bujumbura in early February 1995 helped ease the ethnic tension, but the relief was short-lived. On 11 March, Mines and Energy Minister Ernest Kabushemeye was shot to death as the violence flared anew. Later that month, fighting in the central market left four people dead. By 25 March, thousands of people were fleeing Bujumbura to escape the violence, and hundreds were feared dead in new fighting. The exodus grew to 50,000 refugees from a city with a total population of 300,000. Two suburbs where clashes had occurred were practically deserted.

The flare-up also affected refugees from neighboring Rwanda who had fled to seven northern Burundi camps to escape Hutu-Tutsi violence in their own country. An estimated 20,000 refugees undertook a two-day trek to Tanzania to escape the violence at one of the camps, which left 12 dead and 22 wounded. The seven camps, which once held more than 25,000 Rwandans, were closed by August 1996 as the last group of the refugees returned to its homeland.

Despite an Organization of African States (OAS) peace mission, the Hutu militias and Tutsi-dominated government army battled throughout the early days of June in Bujumbura's suburbs. The OAS mission was aimed at ending months of fighting between the majority Hutu and the Tutsi before the clashes could develop into an all-out war.

On 25 July 1996, Maj. Pierre Buyoya seized power in a coup backed by the Burundi military. The National Assembly continued to function, although during Buyoya's "Transition Period" its powers were severely curtailed. Soon thereafter, six East African nations cut trade ties to the country and imposed and economic embargo after demanding Maj. Buyoya restore parliament. The African leaders also demanded that Major Buyoya, president of Burundi from 1987 to 1993, begin peace talks with Hutu rebels. Yet ethnic violence escalated in the months following Major Buyoya's takeover. Each side blamed the other for the assassination in September of Archbishop Joachim Ruhuna, Burundi's senior Roman Catholic archbishop. In 1999, in his new role as facilitator of the Arusha Peace Process, Nelson Mandela asked all parties—the government, rebel forces, and international organizations—to sit down and discuss the issues. In the early months of 2000 several such meetings were held in Tanzania, leading up to the signing of the Arusha Peace and Reconciliation Agreement for Burundi on 28 August 2000. However, Mandela's efforts ran up against entrenched regional conflicts and ethnic animosities as several armed factions refused to accept the peace agreement.

Seeking to secure national borders, Burundian troops intervened in the conflict in the Democratic Republic of the Congo in 1998, but were redeployed to Burundi to engage rebels operating within the country and from across the Congolese border. In October 2002, Burundi's smaller rebel groups—the CNDD-FDD (Conseil national pour la defense de la democratie-Forces pour la defense de la democratie—National Council for the Defense of Democracy-Forces for the Defense of Democracy) of Jean Bosco Ndayikengurukiye and the Palipehutu-FNL (Forces for National Liberation) of Alain Mugabarabona—signed a cease-fire, followed by a similar agreement between the CNDD-FDD of Pierre Nkurunziza and the transitional government of Burundi. Only the Palipehutu-FNL of Agathon Rwasa had not signed a cease-fire with the transitional government by mid-June 2003.

Under the Arusha Accords, a three-year transitional government was inaugurated 1 November 2001 under the leadership of Pierre Buyoya. On 30 April 2003, Buyoya stepped down under the terms of the accord, making way for a Hutu vice president, Domitien Ndayizeye, to assume the presidency for the remaining 18 months. However, since the signing of the cease-fires, fighting between the army and CNDD-FDD rebels has occurred on a daily basis. On 3 February 2003, the African Union authorized an African Mission in Burundi (AMIB), which fielded troops from South Africa, Ethiopia, and Mozambique to safeguard cantonment ar-

eas and to provide technical assistance to the disarmament and demobilization process. In late 2003 the Burundian government and the CNDD-FDD signed renewed cease-fire and power-sharing agreements. In March 2004, members of the CNDD-FDD assumed governmental and parliamentary offices. Many bilateral donors, as well as the World Bank, assisted in funding Burundi's disarmament, demobilization, and reintegration program for former rebel combatants. However, some conflict continued, and in August 2004, the extremist Palipehutu-FNL massacred more than 150 Congolese Tutsi refugees, and as of late 2005 continued to stage attacks.

Reaching a stable compromise on post-transition power sharing was difficult. Although a post-transition constitution was approved in September 2004, it was approved over a boycott by the Tutsi parties. In addition, the Arusha Peace Agreement mandated that local and national elections be held before the ending of the transitional period on 31 October 2004, but transitional institutions were extended. On 28 February 2005, however, Burundians popularly approved a post-transitional constitution by national referendum, with elections set to take place throughout the summer of 2005. After local, parliamentary, and other elections in June and July, on 19 August 2005, the good governance minister, Pierre Nkurunziza, became the first post-transitional president.

¹³GOVERNMENT

Under the 1981 constitution, the president of the republic was elected by universal adult suffrage. The sole candidate was the president of UPRONA, the only legal political party. The president, who was head of state, was assisted by a council of ministers. Legislative power was vested in the 65-member National Assembly, of which 52 were elected and 13 appointed by the president. The president and legislators served five-year terms. Following the September 1987 coup, President Pierre Buyoya dismissed all members of the government and ruled as head of the newly established Military Committee of National Redemption until it was disbanded in December 1990. A new constitution, which recognized "democracy, human rights and development", was adopted on 13 March 1992 after a popular referendum. It provides for a directly elected president, a prime minister, and an 81-seat National Assembly.

In 1998, the position of prime minister was abolished. In 2001, the National Assembly was expanded from 121 to approximately 140 seats under the transitional constitution adopted October 18, 2001. On 17 September, 2004, the National Assembly adopted a post-transition constitution that was approved in a nation-wide referendum 28 February, 2005. A new electoral calendar was established at a regional summit in Uganda, and during the summer of 2005, a post-transition government was elected. Burundian people voted in Commune Council direct elections on 3 June 2005, and National Assembly direct elections on 4 July 2005. Senate members were elected by the electoral college on 29 July 2005, and a joint legislative session elected Pierre Nkurunziza as president on 19 August 2005 in a vote of 151 to 9.

According to the 2005 constitution, the president can be elected to a maximum of two five-year terms, and is named by a vote in the two houses of parliament. The permanent, post-transition government was established 26 August 2005, consisting of 100-seat directly elected National Assembly, and a senate. As of 2005,

the assembly also had 18 additional deputies appointed as needed to ensure the stipulations made in the Arusha agreement. This mandates that the assembly is composed of at least 30% women and has an ethnic composition of 60% Hutu, 40% Tutsi, and 3 Batwa members. The structure of the senate from the transitional government was retained, which includes no less than 37, and no more than 54 seats, for five-year terms. There are two senators for each of the 17 provinces (including the capital), one each for Hutu and Tutsi, which are elected in three rounds of voting by communal electoral colleges. Three seats are reserved for the Batwa minority. Additional seats are reserved for all former presidents. Up to 14 additional senators are appointed by the president to achieve the 30% gender quota for women. In 2005, the senate had a total membership of 49 seats.

¹⁴POLITICAL PARTIES

It was only after 1948 that Belgium permitted competing political parties, and two emerged: the multi-ethnic Union for National Progress (Parti de l'Unité et du Progrès National —UPRONA), led by Tutsi Prince Louis Rwagasore, and the Belgium-supported Christian Democratic Party (Parti Démocrate Chrétien—PDC). However, in 1961, Rwagasore was assassinated following the the UPRONA victory in legislative elections.

Before independence, no fewer than 23 political parties were officially registered. Of these, only two retained political significance in the years following independence: UPRONA, and the People's Party (Parti du Peuple—PP), an all-Hutu party. UPRONA, which initially controlled 58 seats in the National Assembly out of a total of 64, was soon torn by internecine leadership rivalries. In time, these rivalries took on the qualities of a racial feud between Tutsi and Hutu. In the National Assembly, the PP merged with the Hutu wing of UPRONA to form the so-called Monrovia Group, while the Tutsi wing of UPRONA referred to itself as the Casablanca Group.

In June 1965, legislative elections were held for the first time since independence. UPRONA won 21 seats, the PP 10, and independents 2. President Micombero, a Tutsi, proclaimed UPRONA to be the sole legal political party by a decree promulgated on 23 November 1966. On 1 November 1976, leaders of the coup that deposed Micombero announced that UPRONA had been dissolved, but in 1979, the party was incorporated into the government structure. According to the 1981 constitution, it was the only legal political organization. The president of UPRONA was president of the republic and also head of the party's 70-member Central Committee and 8-member Politburo.

Fifty-two members of the National Assembly were elected under the auspices of UPRONA in October 1982 from 104 candidates, about 75% of them Tutsi, chosen by local UPRONA committees. Several cabinet members and high party officials were defeated. In September 1987, following the coup that ousted President Bagaza, all members of UPRONA were dismissed.

The 1 June 1993 presidential election and the 29 June parliamentary election that year led to the defeat of UPRONA. President Ndadaye's party, the Burundi Democratic Front (FRODEBU) received 72% of the vote and 65 of parliament's 81 seats. UPRONA won the remaining seats with 21% of the ballots cast. Other parties include the Burundi People's Party (RPB), the Party for the Reconciliation of the People (PRP), and the People's Party (PP).

Newer, smaller parties have emerged in recent years, including: the Burundi African Alliance for the Salvation (ABASA), Rally for Democracy and Economic and Social Development (RADDES), Party for National Redress (PARENA), and the People's Reconciliation Party (PRP).

Smaller rebel factions with political influence include the CNDD-FDD (Conseil national pour la defense de la democratie-Forces pour la defense de la democratie—National Council for the Defense of Democracy-Forces for the Defense of Democracy) and the Palipehutu-FNL (Forces for National Liberation).

As of the elections in late 2005, there were 30 registered political parties without representation in either house of parliament. Six parties are represented in one or both houses, with the formerly small CNDD-FDD controlling the overwhelming majority of seats in both houses. The six major parties are the CNDD-FDD with 32 Senate and 64 Assembly seats; FRODEBU with 5 Senate, 30 Assembly; UPRONA with 2 Senate, 15 Assembly seats; and the CNDD, the breakaway party from the CNDD-FDD with 3 Senate and 4 Assembly seats.

¹⁵LOCAL GOVERNMENT

Burundi was formerly divided into 8 provinces, but a redistricting plan in 1982 increased the number to 15—which eventually expanded to 16—each under a military governor. However, as of the mid-1990s, Burundi was divided into 17 provinces, including the capital city regions.

Communal councils exist for each of the 129 communes. Twenty-five members sit on each of the councils, and on 2 June 2005, the CNDD-FDD won 1,781 of the 3,225 available council seats (55%). There are also local Colline (hill) councils elected independent of party. These elections were held on 23 September 2005. Both of these local councils are directly elected, and the Colline councils serve a term of five years.

¹⁶JUDICIAL SYSTEM

The legal system of Burundi is based on German and French civil codes and customary law. In 1987 there were 64 tribunals of first instance. The Court of Appeal and the Supreme Court are located in the capital, Bujumbura.

The 1992 constitution established a number of new courts, including a constitutional court to review all new laws for conformity to the constitution. It also created a high court responsible for resolving charges of high level crimes by high level government officials. A military court had jurisdiction over crimes by members of the military.

The military coup in 1996 abrogated the 1992 constitution and replaced it by a transitional decree. The decree of 13 September 1996 provided for an independent judiciary, which in fact was dominated by the Tutsi ethnic group. The decree also provided for the right to privacy. Authorities generally respect the law requiring search warrants.

As of 2005, the judicial system was divided into the Cour Supreme (Supreme Court), Constitutional Court (created by the 2005 constitution), and three Courts of Appeal. The president nominates members of the Supreme and Constitutional Courts, with the Supreme Court the final court of appeal. There are 17 province-level Tribunals of First Instance, and 123 local tribunals.

¹⁷ARMED FORCES

In 2005, Burundi had 50,500 active personnel in its armed forces. The Army had 40,000 personnel, including a 200 member Air Wing. The troops included seven infantry battalions, two light armored squadrons, one engineer battalion, one air defense battalion, and one artillery battalion. The Air Wing had two combat capable aircraft that were also used in a training capacity. Paramilitary gendarmerie numbered around 5,500. The defense budget in 2005 was \$46.1 million.

¹⁸INTERNATIONAL COOPERATION

Burundi was admitted to UN membership on 18 September 1962 and is a member of ECA and several nonregional specialized agencies. It also belongs to the African Development Bank, G-77, the ACP Group, COMESA, the New Partnership for Africa's Development (NEPAD), and the African Union. It became a member of the WTO on 23 July 1995. Burundi, Rwanda, and the DROC form the Economic Community of the Great Lakes Countries (CEP-GL), which is intended to foster development in the region of lakes Kivu and Tanganyika. Burundi also cooperates with Rwanda and Tanzania in the development of the Kagera River Basin. In addition, Burundi is part of the Nonaligned Movement. The United Nations Operation in Burundi (ONUB) was established in May 2004 and consists of 44 member countries offering support for reconciliation and peacekeeping among the Tutsi, Hutu, and other conflicting ethnic groups from the boundary regions of Burundi, DROC, Rwanda, and Uganda.

In environmental cooperation, Burundi is part of the Basel Convention, the Convention on Biological Diversity, CITES, the Kyoto Protocol, the Montréal Protocol, and the UN Conventions on Climate Change and Desertification.

¹⁹ECONOMY

Burundi's is an agricultural and livestock economy with over 90% of the population engaged in subsistence agriculture. Bananas, plantains, sweet potatoes, and manioc are Burundi's staple crops, followed by beans, taro, and maize. Coffee and tea are the main export crops. Coffee provides roughly 50% of export earnings, which are thus vulnerable to international coffee prices and seasonal yields. Cotton is Burundi's other principal export, but cotton production has been plagued by excessive rain. Livestock sales are discouraged by a tradition that encourages the maintenance of large herds. Sales of hides and skins amount to some 3% of exports.

Burundi's mineral sector is currently small, with a potential that remains undetermined. Gold, tungsten, columbo-tantalite, bastnaesite, and cassiterite are each mined in small quantities. Explorations have revealed petroleum under Lake Tanganyika and in the Ruzizi Valley, as well as large nickel deposits at Musongati. Copper, cobalt, and platinum are expected to be found in association with the nickel. Phosphate rock deposits have also been located.

Since 1993, ethnic tensions and ongoing violence have severely disrupted the economy, bringing the government's economic reforms to a halt. International sanctions in 1996 exacerbated the poor economic situation, causing further food shortages, and high inflation. There was a 50% increase in the number of people falling below the poverty line. Although the Arusha Peace Accords had

been signed in 2000, violence continued into 2003, as one million people fled their homes. Over 300,000 people since 1993 had been killed in Burundi's civil war. Political instability is also compounded by the HIV/AIDS epidemic. Nearly one in ten adults are infected with HIV/AIDS, and medicines are in short supply. Sanctions imposed by neighboring countries on Burundi have stunted the economy, although a regional trade embargo was lifted in 1999. However, by the end of 2005 fighting had stopped in most of the country, and greater internal stability and donor-financed capital expenditure is hoped to aid growth throughout the economy during 2006 and in coming years. This can be seen in the gross domestic product (GDP) growth for the period 2000–2004. In 2000 GDP grew at a negative growth rate of 0.9% but bounced back in 2001 and 2002 to 3.2% and 3.6% respectively. It declined to a 1.3% in 2003 but strongly bounced back to 5.5% in 2004.

²⁰INCOME

The US Central Intelligence Agency (CIA) reports that in 2005 Burundi's gross domestic product (GDP) was estimated at \$4.4 billion. The CIA defines GDP as the value of all final goods and services produced within a nation in a given year and computed on the basis of purchasing power parity (PPP) rather than value as measured on the basis of the rate of exchange based on current dollars. The per capita GDP was estimated at \$700. The annual growth rate of GDP was estimated at 5.5%. The average inflation rate in 2005 was 14%. It was estimated that agriculture accounted for 45.6% of GDP, industry 20.8%, and services 33.6%.

Foreign aid receipts amounted to \$224 million or about \$31 per capita and accounted for approximately 39.0% of the gross national income (GNI).

The World Bank reports that in 2003 household consumption in Burundi totaled \$519 million or about \$72 per capita based on a GDP of \$595.0 million, measured in current dollars rather than PPP. Household consumption includes expenditures of individuals, households, and nongovernmental organizations on goods and services, excluding purchases of dwellings. It was estimated that for the period 1990 to 2003 household consumption changed at an average annual rate of -1.7%. It was estimated that in 2002 about 68% of the population had incomes below the poverty line.

²¹LABOR

The total labor force in 2002 was put at 2.99 million, mostly in small subsistence farming. Of the total labor force, an estimated 93.6% were engaged in agriculture, followed by 4.1% in the services sector and 2.3% in industry. There was no unemployment data available.

Workers are legally permitted to form and join unions, although the army, gendarmie, and foreign workers are prohibited from unionizing. The current labor code permits strikes but only after alternative remedies have been exhausted and six days notice given. Unions are permitted to be affiliated with international organizations. Urban civil servants make up the majority of union members. Approximately 50% of the country's public sector employees are union members, but less than 10% of those that made up the formal workforce in the private sector were unionized. Most of Burundi's labor force was employed in the informal sector of the economy, which was unregulated and offered little or no protection to worker's labor rights.

Although the country's labor code restricts child labor, limiting minors under the age of 18 to only those forms of employment deemed acceptable to the Ministry of Labor, such as light work, and to apprenticeships that do not hamper the child's health, normal development or schooling, in addition to forced and compulsory labor, reports indicated that the nation's security forces continue to use children (and adults) to perform menial tasks without pay. According to a 2003 survey by UNICEF, some 640,000 minors were performing compulsory labor. In addition, children in rural areas under 16 years of age performed heavy manual labor during the day, during the school year, on a regular basis.

While there was a formal minimum wage of \$0.15 per day, as of 2005, this was insufficent to support a family, so most families rely on second incomes and subsistence agriculture as well. Burundi's labor codes mandate a 45-hour workweek and an eight-hour work day, excluding those activities that are related to the country's security. However, enforcement was not always carried out.

²²AGRICULTURE

About 90% of the population depends on agriculture for a living. Most agriculture consists of subsistence farming, with only about 15% of the total production marketed. An estimated 1,351,000 hectares (3,338,000 acres), or about 52.6% of the total land area, is arable or under permanent crops; about 5.5% of cropland is irrigated. The average farm family plot is 0.8 hectares (two acres). Agriculture accounted for 51% of the GDP in 2004. Coffee and tea exports comprise the majority of foreign earnings; coffee alone accounted for 39% of exports of goods in 2004. Agricultural exports accounted for 48% of exports in 2004. Principal crops for local consumption are manioc, beans, bananas, sweet potatoes, corn, and sorghum. Production in 2004 included bananas, 1,600,000 tons, mostly for wine; manioc, 710,000 tons; sweet potatoes, 834,000 tons; beans, 220,000 tons; sorghum, 74,000 tons; corn, 123,000 tons; peanuts, 8,800 tons; and yams, 9,900 tons.

The primary export crop is coffee, chiefly of the arabica variety. The government regulates the grading, pricing, and marketing of the coffee crop, and all coffee export contracts require approval. In 2004, coffee production was 20,100 tons. Other export crops are cotton and tea. Seed cotton production was 3,000 tons, and cotton fiber production (after ginning) was about 1,300 tons in 2004. That year, tea production was 6,600 tons. Tea exports in 2004 of 753 tons represented 3% of total exports; the government has been encouraging cotton and tea production in order to diversify exports. Palm oil is obtained from trees in plantations along the shore of Lake Tanganyika. Tobacco and wheat cultivated in the highland areas also yield some cash income.

Much of the land has suffered a loss of fertility because of soil erosion from poor agricultural practices, irregularity of rainfall, lack of fertilizer, and shortened fallow periods.

²³ANIMAL HUSBANDRY

Livestock in 2004 included some 325,000 head of cattle, 750,000 goats, 230,000 sheep, 70,000 pigs, and 4.3 million chickens. Social prestige has traditionally been derived from ownership of cattle. This, together with improved sanitary conditions, has resulted in the accumulation of large herds of poor-quality stock; for example, the average milk yield per cow is only 350 kg a year (17% of world average). Total milk production was estimated at 19,200

tons in 2004. Meat consumption is estimated at only 48 calories per person per day, only one-tenth of the world's average. Production of meat in 2004 was 23,400 tons. The herds retard economic development by cutting down the amount of land available for food growing, and they destroy pastureland by overgrazing. Through various technical assistance programs, the government is seeking to eliminate excess cattle, improve the remaining livestock, and introduce modern stock-raising methods.

²⁴FISHING

There are three main methods of fishing in Lake Tanganyika: industrial, native, and traditional. Industrial fishing, which developed after 1946, is carried on by small trawlers accompanied by several rowboats. Native fishing is in catamarans equipped with lights, nets, and engines. Traditional fishing is in pirogues equipped with lights and landing nets. The total fish catch was 14,897 tons in 2003.

²⁵FORESTRY

Erosion and cutting, chiefly for fuel, have almost entirely eliminated Burundi's forests. The harvesting of wood has increased only slightly since the late 1970s, and the emphasis has now shifted to reforestation. Forests and woodlands cover an estimated 325,000 hectares (803,000 acres). Natural forest covered only about 3.7% of the land area in 2000. The average annual deforestation rate was 9% during the 1990s. Of an estimated 8.6 million cu m (303 million cu ft) in roundwood production in 2003, 99% was for fuel.

²⁶MINING

Mining and energy accounted for about 1% of Burundi's GDP in 2004. The country has been known to produce columbium (niobium)-tantalum ore, gold, kaolin (china clay), tin, and tungsten ore, mostly for export, and limestone, peat, sand, and gravel for domestic consumption. Burundi had significant deposits of feldspar, kaolin, nickel, phosphate, platinum-group metals, quartzite, rare-earth metals, vanadium, and limestone for cement. There were gold deposits at Mabayi, Muyinga, Cankuzo, and Tora-Ruzibazi, where artisanal mining took place. After waning in the early 1990s, gold production rose to 1,000 kg in 1994 and 2,200 kg in 1996, and then dropped to 1,500 kg in 1997-2000. In 2004, gold mine production totaled an estimated 2,900 kg. The government has tried to transfer technical skills to artisanal miners, to raise productivity and increase state revenues. The Burundi Mining Corp., a government-private venture, was exploring the possibility of producing gold on a commercial basis at Muyinga, where resources were estimated at 60 tons of gold. Deposits of cassiterite, columbite-tantalite, and wolframite associated with pegamatites were found in Kayanza and Kirundo provinces. Nickel reserves, found in 1974, were estimated at 370 million tons (3%-5% of the world's total); high transportation costs, low world market prices, and political instability have delayed their exploitation. Since 1993, foreign investment and development of Burundi's resources have been hindered by civil unrest, social strife, and economic sanctions imposed by regional states; the economy contracted by 23% in the period 1993–96. Although the sanctions were lifted in 1999, internal strife continued to hurt the economy. In 2000, Burundi joined with 19 other nations to form Africa's first free-trade area, and the World Bank and other international donors pledged

to give \$440 million in reconstruction aid to Burundi. In 2004, production of columbite-tantalite (gross weight) was 23,356 kg, and of peat, 4,643 metric tons. Kaolin was not mined in 2004. Tin mines produced an estimated 10 metric tons in 2004. Tungsten mine output totaled 9 metric tons in 2004.

²⁷ENERGY AND POWER

Bujumbura and Gitega are the only two cities in Burundi that have municipal electricity service. Burundi's total installed capacity was 49,000 kW in 2001. Two dams completed since 1984 have increased the amount of power production from hydroelectric installations. In 2001, estimated production of electricity totaled 0.155 billion kWh, of which 0.154 billion kWh was from hydroelectric sources, with geothermal and thermal sources accounting for the rest. Consumption in 2001 was estimated at 0.17 billion kWh. Burundi imports all of its petroleum products from Kenya and Tanzania, and has no known reserves of petroleum or natural gas. Consumption of oil in 2001 is estimated at 3,000 barrels per day. Burundi is estimated to have no known consumption of natural gas in 2001. A subsidiary of Amoco has an oil exploratory concession in and around Lake Tanganyika. Wood and peat account for 94% of energy consumption in Burundi. Peat offers an alternative to increasingly scarce firewood and charcoal as a domestic energy source. The government is promoting peat production and is fostering the development of renewable energy resources, such as solar electricity and biogas.

²⁸INDUSTRY

Industrial activities are almost exclusively concentrated in Bujumbura and accounted for an estimated 19.4% of the GDP in 2002. The industrial sector transforms to varying degrees agricultural and forestry products: cotton, coffee, tea, vegetable oil, and woods. There are also several small plants for soft drinks, blankets, footwear, soap, insecticides, building materials, furniture, and metal goods. The future of industrial development is largely linked to the development of political stability and the growth of electric power and transportation, as well as improved commercial relations with neighboring countries.

Industrial production rose almost 2% in 1998, the first increase since ethnic warfare began in 1993. Production of sugar, milk, paints, soap, bottles, pharmaceutical products, and textiles increased between 10% and 40% in 1998. The Teza tea plant was reconstructed (after being destroyed by rebels in 1996), increasing production from 1997 by 59% in 1998. Mining projects were also resumed, including nickel and gold operations. The country has no known oil, natural gas, or coal resources. Since 2001, the construction industry recovered somewhat, as new building projects were started in Bujumbura. Brarudi, a brewery, is the country's largest and most reliable source of tax revenue. Brarudi beer has a good reputation in the region.

²⁹SCIENCE AND TECHNOLOGY

Technical aid is supplied by many donors, including the EEC, the World Bank, Belgium, France, the Federal Republic of Germany (FRG), the United States, Switzerland, and China. The National Center of Hydrometeorology, the Ministry of Geology and Mines, the Institute of Agronomical Sciences of Burundi (founded in 1960), and a medical laboratory devoted to nutritional studies

are located in Bujumbura. The University of Burundi, in Bujumbura, has faculties of sciences, medicine, psychology and education, agriculture, and applied sciences. In 1987–97, science and engineering students accounted for 18% of college and university enrollments. The Higher Institute of Agriculture is in Gitega. In the period 1987–97, total expenditures for research and development totaled 0.3% of GDP. A total of 32 technicians and 21 scientists and engineers per million people were actively engaged in research and development for the period.

The Living Museum of Bujumbura has a reptile house, an aquarium, an aviary, a fishing museum, a botanical garden, and a herpetology center.

³⁰DOMESTIC TRADE

Ethnic violence since 1993 has limited domestic commerce. Burundi's economy is characterized by subsistence agriculture; commercialization and nationwide distribution of daily necessities and foodstuffs are practically nonexistent. There is a very small manufacturing sector centered in Bujumbura, producing beer, soft drinks, soap, insecticides, textiles, and cigarettes, primarily for local distribution. Rural markets are the principal distribution centers. The National Office of Commerce is a state trading concern. Smaller trading operations are often in the hands of Greeks, Indians, and Arabs. All domestic trade is influenced by the coffee harvest, which during the harvest season (June–September) provides increased income and stimulates trading, with a somewhat inflationary effect.

Business hours are usually 8 AM to noon and 2 to 5 PM on week-days and 8 AM to noon on Saturday. Banks are open 8 to 11:30 AM Monday–Friday.

³¹FOREIGN TRADE

In 2004, Burundi's imports exceeded its exports by 266%. Burundi's export income is highly volatile and fluctuates sharply with shifts in world coffee prices. Burundi's most important cash crop is coffee (73.3%), which is the most exported commodity. Tea (7.0%), hides (6.7%), gold (5.6%), and sugars (4.9%) encompass practically all of Burundi's remaining exports. Important im-

(In millions of US dollars)				
Country	Exports	Imports	Balance	
World	26.5	128.8	-102.3	
Belgium	6.2	21.4	-15.	
Switzerland-Liechtenstein	6.2	0.9	5.3	
United Kingdom	5.8	1.5	4.3	
Rwanda	3.2	0.8	2.	
Netherlands	1.7	2.3	-0.	
Germany	0.9	3.4	-2.	
Congo (DROC)	0.5		0.	
Kenya	0.5	15.7	-15.	
France-Monaco	0.4	9.2	-8.	
Uganda	0.3	1.2	-0.	

 ${\bf SOURCE:}~2003~International~Trade~Statistics~Yearbook,~{\bf New~York:}~{\bf United~Nations,}~2004.$

(In millions of US dollars)		
Current Account		-37.3
Balance on goods	-92.5	
Imports	-130.0	
Exports	37.5	
Balance on services	-39.4	
Balance on income	-17.3	
Current transfers	112.0	
Capital Account		-0.
Financial Account		-50.
Direct investment abroad		
Direct investment in Burundi		
Portfolio investment assets		
Portfolio investment liabilities		
Financial derivatives		
Other investment assets	-19.9	
Other investment liabilities	-30.1	
Net Errors and Omissions		-12.
Reserves and Related Items		100.9
() data not available or not significa	nt.	

ports include capital goods, petroleum products, foodstuffs, and chemicals.

³²BALANCE OF PAYMENTS

The Economist Intelligence Unit reported that in 2004 the purchasing power parity of Burundi's exports was \$48 million while imports totaled \$175.9 million, resulting in a trade deficit of \$127.9 million.

33 BANKING AND SECURITIES

Until the DROC became independent in 1960, the monetary and banking systems of Ruanda-Urundi were integrated with those of the Congo. Thereafter, Ruanda-Urundi had its own monetary structure and central bank. Shortly after the UN-sponsored Addis Ababa conference of July 1962, Rwanda and Burundi entered into an economic agreement providing for a continuation of the monetary union. After the breakup of the economic union in December 1963, Burundi's banking operations were transacted through the Bank of the Kingdom of Burundi, which in 1967 became the Bank of the Republic of Burundi, the central bank and bank of issue. Burundi has a number of commercial banks, which handle a substantial portion of short-term credit (vital for the coffee season) that include the Commercial Bank of Burundi, the Credit Bank of Bujumbura, and the Belgian-African Bank of Burundi. There are also a savings bank, a postal savings bank, and a joint Libyan-Burundian financial institution. Other financial institutions are the National Economic Development Bank and the Central Fund for Mobilization and Finance.

The World Bank suspended all but three minor social-sector programs in late October 1996. A World Bank delegation visited Burundi in February 1997 to assess the situation, and concluded that conditions were not right for a resumption of funding. As a result of the deteriorating balance-of-payments situation, reserves

were run down, from \$209 million at the end of 1995 to \$140 million in December 1996 and \$108 million in 1998.

The International Monetary Fund reports that in 2001, currency and demand deposits—an aggregate commonly known as M1—were equal to \$96.4 million. In that same year, M2—an aggregate equal to M1 plus savings deposits, small time deposits, and money market mutual funds—was \$138.7 million. The discount rate, the interest rate at which the central bank lends to financial institutions in the short term, was 14%.

³⁴INSURANCE

Insurance companies operating in Burundi include the Commercial Union of Insurance and Reinsurance (Union Commerciale d'Assurances et de Réassurances-UCAR), the partly state-owned Insurance Co. of Burundi (Société d'Assurances du Burundi-SOCABU), and a branch of the General Insurance of France. Motor vehicle insurance is the only compulsory coverage.

³⁵PUBLIC FINANCE

Burundi is extremely dependent on foreign aid, although the crisis in 1993 forced the International Monetary Fund (IMF) to suspend structural adjustment programs. Emphasized reforms included price liberalization, governmental transparency, debt reduction, and a wider variety of exports.

The US Central Intelligence Agency (CIA) estimated that in 2005 Burundi's central government took in revenues of approximately \$215.4 million and had expenditures of \$278 million. Revenues minus expenditures totaled approximately -\$62.6 million. Total external debt was \$1.2 billion.

The IMF reported that in 1999, the most recent year for which it had data, budgetary central government revenues were BFR63,536 million and expenditures were BFR88,593 million. The value of revenues in US dollars that year was us\$113 million and expenditures us\$157 million, based on a official exchange rate for 1999 of us\$1 = BFR563.56 (as reported by the IMF). Government out-

(In millions of francs, budgetary central government figures)			
Revenue and Grants	63,536	100.0%	
Tax revenue	59,956	94.4%	
Social contributions			
Grants			
Other revenue	3,580	5.6%	
Expenditures	88,593	100.0%	
General public services	38,185	43.1%	
Defense	24,564	27.7%	
Public order and safety	2,502	2.8%	
Economic affairs	4,568	5.2%	
Environmental protection			
Housing and community amenities			
Health	2,271	2.6%	
Recreational, culture, and religion	345	0.4%	
Education	15,991	18.0%	
Social protection	168	0.2%	
() data not available or not significant.			

lays by function were as follows: general public services, 43.1%; defense, 27.7%; public order and safety, 2.8%; economic affairs, 5.2%; health, 2.6%; recreation, culture, and religion, 0.4%; education, 18.0%; and social protection, 0.2%.

³⁶TAXATION

There are income taxes on businesses and individuals, and a tax on transactions. Other direct taxes are on vehicles and real estate. About twice as much money is collected from indirect taxes, of which the most important are import and export duties, and a tax on beer.

³⁷CUSTOMS AND DUTIES

Import duties, which are levied mainly ad valorem, include a revenue duty averaging 15–35% and an import duty averaging 2–5%. The government also levies a 4% statistical tax on all imports. Burundi is a member of the Common Market of Eastern and Southern Africa (COMESA) and, as a party to the Lomé Convention, receives preferential treatment by the European Union.

³⁸FOREIGN INVESTMENT

Because of its ethnic conflict, limited domestic market, and lack of infrastructure, Burundi has attracted few private foreign investors. The 1979 investment code provides basic guarantees to foreign investors and the corporation tax may be waived for five years. In practice there were delays in the repatriation of profits. Foreign direct investment (FDI) flows to Burundi were insignificant until 2000 when they reached \$11.7 million. They later became zero again. The low level of FDI inflows is attributed to the fact that Burundi is a landlocked least developed country with little natural resources and a tiny market. FDI inward stock grew from \$30 million in 1990 to about \$34 million in 1995 and then jumped to \$48 million in 2002. Two of the three largest affiliates of foreign transnational companies (TNCs) in Burundi in 2002 originated from Belgium and are engaged in financial sector activities. The third, which is also engaged in financial sector activities is jointly owned by Belgium and Germany.

³⁹ECONOMIC DEVELOPMENT

Burundi began a complete review of economic and financial policy with the help of the UN in 1986, when a reform of the currency and the first of a series of devaluations occurred. The first five-year plan was designed to improve economic growth, reduce inflation, and diversify export production. Few of these objectives were met, and the program was discontinued in 1991. A second reform of the currency and further devaluation took place in 1992. These reforms led up to the gradual decline of living standards and exacerbated ethnic tensions, resulting in the ethnic clashes of the 1990s.

Burundi is dependent on foreign assistance for both development programs and current operations. Diversification of its export base and financial stability are key goals. The African Development Bank, European Union, and Belgium are Burundi's principal providers of development financial and technical support. Support has been pledged for the health sector, education, refugee rehabilitation, and general reconstruction.

The International Monetary Fund (IMF) approved \$13 million in assistance to support Burundi's reconstruction and economic recovery program in 2003, following the 2000 Arusha Peace and

Reconciliation Agreement. It was the first such IMF assistance to Burundi since the outbreak of hostilities in 1993. The program addresses security and humanitarian assistance needs, as well as the improvement of basic infrastructure. Low world coffee prices in the late 1990s and early 2000s resulted in a reduction of foreign exchange earnings, and the government resolved to find other ways to generate growth.

In 2005, the new government stated its intention to continue with the economic policy reforms contained in the IMF's poverty reduction and growth facility. Inflation has remained high averaging 10.1% per annum for the period 2000–2005 due in part to a poor harvest which kept food prices elevated. However, there is optimism that the next harvest will be better, and food prices are expected to decline. Strong coffee production in 2004/05 and high international prices boosted exports in the first half of 2005. Donors have promised to support the country's political transition to democracy with financial aid.

⁴⁰SOCIAL DEVELOPMENT

Under the tribal system, the individual's basic welfare needs have traditionally been the responsibility of the group. Even now, the family remains the most important social welfare institution. There are social centers for women and youth. Missions help to look after orphans and the aged. For the small percentage of wage earners, there is a government social security system that insures against accidents and occupational diseases and provides old-age and disability pensions. This program is funded by employer and employee contributions. Workers covered by the labor code are entitled to workers' compensation for temporary and permanent disabilities. Employed persons are entitled to family allowances.

The Transitional Constitution Act guarantees equal protection for all citizens, but it has not been effectively implemented. Women suffer job discrimination and sexual violence, which is rarely reported to the authorities. The stigma of rape is so pervasive that women are subject to ridicule by authorities, and often are required to provide food and other costs of incarcerating the rapist. Domestic violence is commonplace although no cases involving abuse of women have ever been heard in a Burundian court. Children are often used for forced labor, have been subjected to violence, and have lost family members to the civil war.

Burundi's poor human rights record remains unchanged, with failure to control excesses by security forces, including reprisals against civilians following rebel attacks. Abductions are commonplace. Prison conditions are life threatening.

⁴¹HEALTH

Following independence, the World Health Organization (WHO) assisted in the organization of public health services and the training of sanitarians and public health nurses for Burundi. Students from Burundi received medical training at universities in France and in the Democratic Republic of the Congo. WHO coordinated all public health programs and helped in campaigns against small-pox, tuberculosis, and malaria. WHO, the UN Food and Agriculture Organization, and UNICEF also provided aid for nutrition and maternal and child health programs. Following the assassination of the president of Burundi in 1993, widespread violence involving tribal groups uprooted many of the country's people. Ap-

proximately 683,000 people fled to neighboring countries, rural villages, or towns where sanitation is poor.

Outbreaks of group A meningitis are occurring in Burundi. There have been over 2,500 cases of meningitis. Trypanosomiasis (sleeping sickness), borne by the tsetse fly, is a problem in the Ruvuvu River Valley. Malaria and schistosomiasis (bilharziasis) are common along the Ruzizi River. Intake of animal protein and fat is inadequate and almost all diseases associated with malnutrition are found in Burundi. In 1995, 2,297 cases of cholera were reported. A four-year program covering 30–40% of the country, started in 1986, was intended to rehabilitate and expand rural water supplies. Approximately 58% of the population had access to safe water.

In 2004, there were an estimated 5 doctors, 28 nurses, and 1 pharmacist per 100,000 people. Total health care expenditures were estimated at 3.7% of GDP.

In 2005, the infant mortality rate was 64.39, down from 102 per 1,000 live births. The maternal mortality rate of 1,900 per 100,000 live births was one of the highest in Africa. Only 9% of married women (ages 15 to 49) practiced contraception. In 1999, Burundi immunized children up to one year of age as follows: diphtheria, pertussis, and tetanus, 74% and measles, 75%. Approximately 38% of children under five years old were considered to be malnourished.

Average life expectancy in 2005 was estimated at 50 years, up from 42 years in 2000. There were approximately 8,000 war-related deaths during the conflict between the Tutsis and Hutus from 1988 to 1992. The death rate was estimated at 16 per 1,000 as of 2002. The HIV/AIDS prevalence was 6.00 per 100 adults in 2003. As of 2004, there were approximately 250,000 people living with HIV/AIDS in the country. There were an estimated 25,000 deaths from AIDS in 2003.

⁴²HOUSING

Civil war has caused homelessness through displacement of residents and destruction of homes. In 2004, about 1.2 million people were still without basic permanent shelter. Foreign assistance programs for reconstruction and improvements in housing are underway. The basic type of housing in the rural areas is the hut, most commonly beehive shaped, made of strips of wood woven around poles, and covered with tin (thatch has become scarce). The huts are generally not grouped into villages but are organized in groups on a family basis. Government resettlement projects have been considering plans to build mud and cement brick dwellings with roofs of corrugated iron sheets or ceramic tile. The average dwelling is a two- or three-room home, which generally houses about five people.

⁴³EDUCATION

Until 1954, all education was provided by religious missions; it was almost entirely limited to the primary grades. Education is now compulsory for children between the ages of 6 and 12. Primary education lasts for six years. General secondary education lasts for seven years. At the secondary level, students also have an option of technical studies (five years) or vocational schooling

(seven year). The academic year runs from October to June. The languages of instruction in schools are Kisundi and French.

Primary school enrollment in 2003 was estimated at about 57% of age-eligible students; 62% for boys and 52% for girls. The same year, secondary school enrollment was estimated at about 9% of age-eligible students; 10% for boys and 8% for girls. In 2000, it was estimated that only about 26.7% of all students complete their primary education. The student-to-teacher ratio for primary school was estimated at about 50:1 in 2003; the ratio for secondary school was about 19:1.

The University of Burundi, in Bujumbura (founded in 1960), is the country's only institution of higher learning. In 2001, there were about 11,000 students enrolled in some type of higher education program. The adult literacy rate for 2004 was estimated at about 58.9%, with 66.8% for males and 51.9% for females.

The Ministry of National Education is the primary administrative body. As of 2003, public expenditure on education was estimated at 3.9% of GDP, or 13% of total government expenditures.

⁴⁴LIBRARIES AND MUSEUMS

There are about 60 public libraries in Burundi, with the largest in and around the capital. Libraries in Bujumbura include the Public Library, which has 27,000 volumes; the library of the University of Burundi, with 192,000 volumes; and a specialized collection at the Department of Geology and Mines. The French Cultural Center in Bujumbura holds 33,000 volumes.

The National Museum in Gitega (founded in 1955) houses a collection of musical instruments, weapons, witchcraft implements, and a sizeable library. The Musée Vivant, established in 1977 in Bujumbura, contains exhibits reflecting all aspects of life in the country. It also includes a reptile house, aquarium, aviary, openair theater, and botanical gardens.

⁴⁵MEDIA

In 2003, there were an estimated three mainline telephones for every 1,000 people; about 4,700 people were on a waiting list for telephone service installation. The same year, there were approximately nine mobile phones in use for every 1,000 people.

In 2001, there were four FM radio stations, two of which were owned by the government, including the Voice of the Revolution, broadcasting in Kirundi Swahili, French, and English. There were eight privately owned radio stations in 2004, including Radio Isanganiro, Bonesha FM, and African Public Radio (RPA); all of these are broadcast in French, Kirundi, and Kirundi Swahili. Some stations receive funding from international donors. Transmissions can be received from British Broadcasting and Radio France Internationale. A television service, Télévision Nationale du Burundi, was established in 1984, and began color transmission in 1985. In 2004, there was only one television station, which was owned by the government. In 2003, there were an estimated 220 radios and 35 television sets for every 1,000 people. The same year, there were 1.8 personal computers for every 1,000 people and two of every 1,000 people had access to the Internet. There were two secure Internet servers in the country in 2004.

The government issues a French-language daily, *Le Renouveau du Burundi*, with a circulation of 20,000 in 2002, and several periodicals, including a weekly newspaper, *Ubumwe*, published in Kirundi, with a 1999 circulation of 20,000, and *Burundi Chrétien*, an-

other weekly published in French. There were five private weekly papers as of 2004 and eight private Internet and fax newssheets.

Though there are no official restrictions upon expression or the press, the regime owns the only daily newspaper and two of the major radio stations, and information is said to be slanted toward pro-government opinions.

⁴⁶ORGANIZATIONS

Various commercial, agricultural, cultural, social, and welfare organizations exist in Burundi. The Burundi Chamber of Commerce and Industry is located in Bujumbura. The UPRONA has affiliate labor, youth, and women's organizations.

The National Council of Churches of Burundi has a membership of 500,000 Protestant denominations and congregations. The group supports issues of social welfare, peace, reconciliation, human rights, and general educational as well as evangelical activities.

Youth organizations include the National Youth Council, the Young Catholics Movement, the Red Cross Youth, YMCA, Boy Scouts, and Girl Guides. There are sports associations representing such pastimes as tennis, handball, and track and field. There are a number of women's organizations, including the Burundi Women's Union, which serves to encourage participation in government and politics, and the multinational Women's International League for Peace and Freedom.

There are national chapters of the Red Cross Society, UNICEF, the Society of St. Vincent de Paul, and Caritas.

⁴⁷TOURISM, TRAVEL, AND RECREATION

Due to an ongoing civil war, tourism in Burundi has declined since 1993, although it has many tourist attractions. Lake Tanganyika is internationally famous for its scenic beauty. Points of interest include Bujumbura, the capital, on Lake Tanganyika; Gitega, the former capital, with its museum and traditional handicraft center; and the Mosso area in the southeast, with its fairly abundant wildlife. The northeast has a great variety of tropical birds. Burundi is rich in folk art; the dances and drummers of the Tutsi are particularly well known.

In 2003, tourist expenditure receipts totaled \$1.2 million. All visitors require a valid passport and visa. A certificate of vaccination against yellow fever is recommended along with precautions for malaria.

In 2004, the US Department of State estimated the cost of staying in Burundi at \$184 per day.

⁴⁸FAMOUS BURUNDIANS

Mwami Ntare I Rushatsi (c.1500), a warrior and astute administrator, succeeded in unifying the country under Tutsi rule. Mwambutsa IV (1913–78), the last mwami under the Belgian administration, was deposed in July 1966. Prince Louis Rwagasore (1930–61), the son of Mwambutsa, was the founder of UPRONA. Michel Micombero (1940–83) was president from 1966 until 1976, when he was replaced by Jean-Baptiste Bagaza (b.1946). Bagaza served until 1987, when he was succeeded by a military junta led by Pierre Buyoya (b.1949).

⁴⁹DEPENDENCIES

Burundi has no territories or colonies.

⁵⁰BIBLIOGRAPHY

Chrétien, Jean-Pierre. *The Great Lakes of Africa: Two Thousand Years of History*. New York: Zone Books, 2003.

Eggers, Ellen. *Historical Dictionary of Burundi*. 2nd ed. Lanham, Md.: Scarecrow, 1997.

Forster, Peter G. *Race and Ethnicity in East Africa*. New York: St. Martin's Press, 2000.

Janzen, John M. Do I Still Have a Life?: Voices from the Aftermath of War in Rwanda and Burundi. Lawrence: University of Kansas, 2000.

Jennings, Christian. *Across the Red River: Rwanda, Burundi, and the Heart of Darkness.* London: Phoenix, 2001.

McElrath, Karen (ed.). *HIV and AIDS: A Global View*. Westport, Conn.: Greenwood Press, 2002.

Ould Abdallah, Ahmedou. *Burundi on the Brink, 1993–95: A UN Special Envoy Reflects on Preventive Diplomacy.* Washington, D.C.: United States Institute of Peace Press, 2000.

Scherrer, Christian P. Genocide and Crisis in Central Africa: Conflict Roots, Mass Violence, and Regional War. Westport, Conn.: Praeger, 2002.

Zeilig, Leo and David Seddon. *A Political and Economic Dictionary of Africa*. Philadelphia: Routledge/Taylor and Francis, 2005.





CAMEROON

Republic of Cameroon République du Cameroun

CAPITAL: Yaoundé

FLAG: The flag is a tricolor of green, red, and yellow vertical stripes with one gold star imprinted in the center of the red stripe.

ANTHEM: The national anthem begins "O Cameroun, berceau de nos ancêtres" ("O Cameroon, cradle of our ancestors").

MONETARY UNIT: The Communauté Financière Africaine franc (CFA Fr), which was originally pegged to the French franc, has been pegged to the euro since January 1999 with a rate of 655.957 CFA francs to 1 euro. The CFA franc is issued in coins of 1, 2, 5, 10, 25, 50, 100, and 500 CFA francs, and notes of 50, 100, 500, 1,000, 5,000, and 10,000 CFA francs. CFA Fr1 = \$0.00192 (or \$1 = CFA Fr521.74) as of 2005.

WEIGHTS AND MEASURES: The metric system is the legal standard.

HOLIDAYS: New Year's Day, 1 January; Youth Day, 11 February; Labor Day, 1 May; National Day, 20 May; Christmas, 25 December. Movable religious holidays include Ascension, Good Friday, Easter Monday, End of Ramadan (Djoulde Soumae), and Festival of the Lamb ('Id al-Kabir or Djoulde Laihadji).

TIME: 1 PM = noon GMT.

¹LOCATION, SIZE, AND EXTENT

Situated in West Africa, Cameroon, shaped like an elongated triangle, contains an area of 475,440 sq km (183,568 sq mi), extending 1,206 km (749 mi) N-s and 717 km (446 mi) E-w. Comparatively, the area occupied by Cameroon is slightly larger than the state of California. It is bordered on the N and NE by Chad, on the E by the Central African Republic, on the E and s by the Republic of Congo, Gabon, and Equatorial Guinea, on the sw by the Gulf of Guinea (Atlantic Ocean), and on the w and Nw by Nigeria, with a total boundary length of 4,993 km (3,103 mi). The coastline accounts for 402 km (249 mi) of this length.

Cameroon's capital city, Yaoundé, is located in the south central part of the country.

²TOPOGRAPHY

There are four geographical regions. The western lowlands (rising from sea level to 600 m/2,000 ft) extend along the Gulf of Guinea coast and average about 100 km (60 mi) in width. The northwestern highlands consist of forested volcanic mountains reaching over 2,440 m (8,000 ft) in height. Mt. Cameroon (4,095 m/13,435 ft), which stands isolated on the coast to the south, is the nation's only active volcano and the highest peak in West Africa. The central plateau region extends eastward from the western lowlands and northwest highlands to the border with the Central African Republic and northward to the Bénoué (Benue) River. It includes the Adamawa Plateau, at elevations of 900 to 1,500 m (2,950 to 4,920 ft). This is a transitional area where forest gives way to savanna. The northern region is essentially a vast savanna plain that slopes down to the Chad Basin. Of the two main rivers, the Bé-

noué is navigable several months during the year, and the Sanaga is not navigable. Part of Lake Chad is in Cameroonian territory.

³CLIMATE

The southern and northern regions of the country are two distinct climatic areas. On the coast, the average annual rainfall ranges between 250 and 400 cm (100 and 160 in); in the inland south, between 150 and 250 cm (60 and 100 in). The western slopes of Mt. Cameroon receive 600 to 900 cm (240 to 350 in) a year. The mean temperature ranges from 22° to 29°C (72° to 84°F) along the coast. In the south there are two dry seasons, November to March and June to August. The northern part of the country has a more comfortable climate. Total rainfall drops from 150 cm (60 in) a year in the central plateau to 60 cm (24 in) northward near Lake Chad, and the mean temperature ranges from 23° to 26°C (73° to 79°F), although it can reach 50°C (122°F) in the far north. The dry season in the north is from October to March.

⁴FLORA AND FAUNA

Cameroon possesses practically every variety of flora and fauna found in tropical Africa. Dense rain forest grows along the coast and in the south. This gives way northward and eastward to open woodland and savanna. Wooded steppe is found in the northern panhandle. Major game animals include buffalo, elephant, hippopotamus, antelope, Derby eland, and kudu. Twenty-two primate species are known in the coastal forests along the Gabon border. As of 2002, there were at least 409 species of mammals, 165 species of birds, and over 8,200 species of plants throughout the country.

⁵ENVIRONMENT

Cameroon has 18 national parks and equivalent protected areas covering about 2 million hectares (6 million acres), about 4.5% of

the country. Nevertheless, poaching is a major problem because of insufficient guards. Destruction of the remaining forests is heavy, even within reserved lands. Fires and commercial exploitation of the forests have resulted in the elimination of 200,000 hectares (494,200 acres) per year. Overgrazing is degrading the semiarid northern range lands. By the mid-1980s, Cameroon had lost 40% of its mangrove swamps. The Dja Faunal reserve is a natural UNESCO World Heritage Site.

Air pollution is a significant environmental problem in Cameroon. The main sources of pollution are industrial chemicals and vehicle emissions. Cameroon has 273 cu km of renewable water resources. About 84% of urban dwellers and 41% of the rural residents have access to safe drinking water.

The country also has a problem with volcanic activity, flooding, and insect infestation. In August 1986, poisonous gases emanating from Lake Nyos in northwestern Cameroon killed 1,746 villagers, by official count. The lake lies within the crater of a dormant volcano, and scientists speculated that the toxic gases were released by molten rock that had seeped into the lake.

According to a 2006 report issued by the International Union for Conservation of Nature and Natural Resources (IUCN), the number of threatened species included 42 types of mammals, 18 species of birds, 1 type of reptile, 50 species of amphibians, 35 species of fish, 1 type of mollusk, 3 other species of invertebrates, and 334 species of plants. Threatened species include the cheetah, Allen's swamp monkey, the spotted eagle, and the Cameroon clawless otter.

⁶POPULATION

The population of Cameroon in 2005 was estimated by the United Nations (UN) at 16,380,000, which placed it at number 58 in population among the 193 nations of the world. In 2005, approximately 3% of the population was over 65 years of age, with another 44% of the population under 15 years of age. There were 99 males for every 100 females in the country. According to the UN, the annual population rate of change for 2005–2010 was expected to be 2.3%, a rate the government viewed as too high. The government planned to address the high birth rate, which averages five per woman, with only about 7% of women using contraception. The projected population for the year 2025 was 22,440,000. The population density was 34 per sq km (89 per sq mi).

The UN estimated that 48% of the population lived in urban areas in 2005, and that urban areas were growing at an annual rate of 2.74%. The capital city, Yaoundé, had a population of 1,616,000 in that year. Douala had a metropolitan population of 1,980,000. Other cities and their estimated populations include Garoua (425,000), Maroua (299,600), and Bafoussam (242,000).

The prevalence of HIV/AIDS has had a significant impact on the population of Cameroon. The UN estimated that 11.8% of adults between the ages of 15–49 were living with HIV/AIDS in 2001. The AIDS epidemic causes higher death and infant mortality rates, and lowers life expectancy.

⁷MIGRATION

In 1981, nearly 10,000 Cameroonians living in Gabon were repatriated following anti-Cameroonian demonstrations there. At the end of 1980 there were 110,000 refugees from Chad at a camp in Kousséri, but by the end of 1981, all but 25,000 had returned

to Chad. The camp was closed in March 1982, with the remaining refugees transferred to the Poli region. As of 1995, there were an estimated 42,900 Chadian refugees in Cameroon. In 1998, the voluntary repatriation of Chadian refugees continued, but a new group of refugees, mostly urban dwellers seeking asylum, began arriving from Rwanda, Republic of Congo (ROC), and the Democratic Republic of the Congo (DROC). As of 2000 there were 150,000 migrants living in Cameroon. As of 2004, 58,861 people were registered as refugees, mainly from Chad and Nigeria. Another 6,123 were registered as asylum seekers. The net migration rate estimated for Cameroon in 2005 was zero. The government views the migration levels as satisfactory.

⁸ETHNIC GROUPS

Cameroon has an extremely heterogeneous population, consisting of approximately 250 ethnic groups. Cameroon Highlanders constitute the majority at 38% of the total population. They include the Bamileke and the Bamoun. The coastal tropical forest peoples, including the Bassa, Douala, and many smaller entities account for about 12% of the population. In the southern tropical forest, ethnic groups include the Ewondo, Bulu, and Fang (all Beti subgroups), and the Maka and Pygmies (officially called Bakas). They account for about 18% of the population. The Fulani (Peuhl) account for about 14% of the population and the Kirdi account for about 18%.

9LANGUAGES

French and English are the official languages. However, there are 24 major African language groups, with some 270 indigenous dialects spoken. Most belong to the Bantu and Semi-Bantu (or Sudanic) language groups.

¹⁰RELIGIONS

About 40% of the population are at least nominally Christian, of whom approximately half are Roman Catholics and half are affiliated with Protestant denominations. As many as 20% are at least nominally Muslim and about 40% practice traditional indigenous religions or no religion at all. Many of the indigenous religions are practiced primarily in rural areas.

The Fulani people in the north are mainly Muslim, as are the Bamoun group of the western provinces and the Kirdi. The Christian missionaries (Protestants since 1845 and Roman Catholics since 1890) have been particularly active in other areas, with the English-speaking citizens of provinces of the western region being primarily Protestant and the French-speaking citizens in provinces of the southern and western regions being predominantly Catholic. Missionary groups include Baptists, Presbyterians, Methodists, Jehovah's Witnesses, the Unification Church, Seventh-Day Adventists, and Mormons.

Social discrimination by Muslims against those of indigenous religions is fairly widespread. In the northern region, the tension between the Fulani and Kirdi groups is based in part on such past religious differences. The Fulani have been traditionally Muslim while the Kirdi have traditionally practiced indigenous religions. Many of the Kirdi are now Muslim, yet they remain economically, socially, and educationally disadvantaged in this region.

Freedom of conscience and freedom of religion are guaranteed by the constitution and these rights are generally respected in



LOCATION: 1°40′ to 13°5′ N; 8°30′ to 16°11′ E. BOUNDARY LENGTHS: Chad, 1,047 kilometers (651 miles); Central African Republic, 822 kilometers (511 miles); Republic of the Congo, 520 kilometers (323 miles); Gabon, 302 kilometers (188 miles); Equatorial Guinea, 183 kilometers (114 miles); Gulf of Guinea coastline, 364 kilometers (226 miles); Nigeria, 1,921 kilometers (1,194 miles). Territorial Sea Limit: 50 miles.

practice. Relations between the government and religious groups are governed by the Law on Religious Congregations. All religious groups must register with the Ministry of Territorial Administration and Decentralization; however, there are no specific penalties for failure to register. The practice of witchcraft is considered a criminal offense, however, prosecution is generally applied only in conjunction with other criminal actions, such as murder. Certain Christian and Muslim holidays are celebrated as public holidays.

¹¹TRANSPORTATION

In 2002, Cameroon had about 80,932 km (50,340 mi) of roads, of which only 5,398 km (3,358 mi) were paved. Unpaved roads are not usable in all seasons, and as a result, the government recently has been rerouting and paving heavily used roads in order to provide all-weather links between agricultural areas and commercial shipping centers. A major highway between Yaoundé and Douala was opened in 1985. In 2003 there were 157,800 passenger automobiles and 84,250 commercial vehicles in use.

Cameroon's railroad system consists of 1,008 km (626 mi) of 1.000-m narrow gauge railways. The oldest line, constructed before 1927 and rebuilt in the mid-1980s, links Douala to Yaoundé (307 km/191 mi) and Douala to Nkongsamba (172 km/107 mi). On the Douala-Yaoundé line there is a spur from Ngoume to Mbalmayo (30 km/19 mi). Kumba is linked to the Douala-Nkongsamba line by another spur. The Trans-Cameroon Railway, Cameroon's most recently constructed line, extends the Douala-Yaoundé line northward 622 km (386 mi) to Ngaoundéré, a cattle-marketing city on the Adamawa Plateau.

Of the operating maritime ports in Cameroon, Douala is the busiest and most important. Lesser ports include Kribi, used chiefly for the export of wood, and Limbé, used only for palm-oil exports. Garoua, on the Benoué River, is the main river port, but it is active only from July to September. In 2005, Cameroon's merchant fleet consisted of one petroleum tanker, totaling 169,593 GRT.

The main international airport is at Douala. Secondary international airports are at Yaoundé and Garoua. In total, there were 47 airports in 2004, only 11 of which had paved runways as of 2005. Cameroon Airlines, which went into operation 1 November 1971, flies to Paris, London, Frankfurt, Brussels, and many African cities; it also operates all scheduled domestic flights. In 2003, about 315,000 passengers were carried on domestic and international flights. Cameroon Airlines is jointly owned by the government and Air France. Among the other airlines serving Cameroon are Pan Am, Air Afrique, Alitalia, Swissair, Iberia, Air Zaire, Air Mali, and Nigeria Airways.

¹²HISTORY

Linguistic evidence indicates that the area now known as Cameroon and eastern Nigeria was the place of origin of the Bantu peoples. After the 12th century AD, the organized Islamic states of the Sudanic belt, especially those of the Kanem and Fulani peoples, at times ruled the grasslands of northern Cameroon. Small chiefdoms dominated the western highlands and coastal area. Portuguese travelers established contact with the area in the 15th century, but no permanent settlements were maintained. Slaves, however, were purchased from the local peoples.

The modern history of Cameroon began in 1884, when the territory came under German rule after the explorer Gustav Nachti-

gal negotiated protectorate treaties with the local chiefs. Although British missionaries had been active in the area since 1845, the United Kingdom recognized the German protectorate, called Kamerun, which included areas that were later to become British Cameroons and French Cameroun. During their occupation from 1884 to 1914, the Germans advanced into the interior, cultivated large plantations, laid roads, and began constructing a railroad and the port of Douala. When World War I broke out, the territory was invaded by French and British forces. After the war, one-fifth of the former German Kamerun, which was contiguous with eastern Nigeria, was assigned to the United Kingdom, and the remaining four-fifths was assigned to France under League of Nations mandates.

During the period 1919–39, France made notable contributions to the development of the territory. Agriculture was expanded; industries were introduced; roads were built; medical services were broadened; and more schools were established. Political liberty was restricted, however, and the system of compulsory labor introduced by the Germans continued. In August 1940, Col. Philippe Leclerc, an envoy of Gen. Charles de Gaulle, landed at Douala and seized the territory for the Free French. The birth of the Fourth French Republic and the UN trusteeship in 1946 signified a new era for the territory. French Cameroun was granted representation in the French National Assembly and the Council of the Republic. An elected territorial assembly was instituted and political parties were recognized, thus establishing a basis for Cameroonian nationalism.

Immediately after the setting up of the trusteeship in 1946, many parties began to emerge, but only one had effective organization and strength, the Union of Cameroon Peoples (Union des Populations du Cameroun—UPC). The party demanded immediate reunification of the British Cameroons and French Cameroun and eventual independence. In 1955, the UPC, accused of being under extreme left-wing influence, launched a campaign of sabotage, violence, and terror that continued sporadically until 1971, 11 years after independence. The death toll from this struggle has been estimated at between 10,000 and 80,000.

A new stage in self-government was reached in 1957, when the French government created the autonomous state of Cameroun, and Cameroonian institutions were created along the lines of French parliamentary democracy. In 1958, the Legislative Assembly of Cameroun voted for independence by 1960, and France and the UN General Assembly assented. In 1959, the last step in the evolution of political institutions prior to independence took place when a government of Cameroun was formed and given full internal autonomy. Ahmadou Ahidjo became prime minister. Earlier in the year, on 1 January 1959, the Kamerun National Democratic Party had won the general elections in Southern British Cameroons, and John Foncha had become prime minister. Soon Foncha and Ahidjo were discussing the possibilities of unification upon the achievement of independence.

On 1 January 1960, Cameroun became an independent republic. Fierce UPC-led riots in the Dschang and Nkongsamba areas caused Ahidjo to summon French reinforcements to suppress the rebellion, but intermittent rioting continued. A draft constitution was approved in a referendum of 21 February, and on 10 April a new National Assembly was elected. Ahidjo's Cameroun Union

Party won a majority, and Ahidjo, who ran unopposed, was elected president in April 1960.

During 1960, consultations between Foncha and Ahidjo continued, and a proposed federation was tentatively outlined. On 11 February 1961, separate plebiscites were held in the Southern and Northern British Cameroons under the auspices of the United Nations. The voters in Southern Cameroons chose union with the Cameroun Republic, while those in Northern Cameroons opted for union with Nigeria, which was accomplished on 1 June 1961. During the months that followed, terrorist activity was renewed and the Cameroun Republic had to devote one-third of its national budget to the maintenance of public order.

A draft constitution for the federation was approved by the Cameroun National Assembly on 7 September 1961, and the new federation became a reality on 1 October. The Cameroun Republic became the state of East Cameroon, and Southern British Cameroons became the state of West Cameroon in the new Federal Republic of Cameroon, with Ahmadou Ahidjo as president and John Foncha as vice president. Both were reelected in 1965, but Foncha was later replaced as vice president, and the office was abolished in 1972.

A proposal to replace the federation with a unified state was ratified by popular referendum on 20 May 1972; the vote was reportedly 99.97% in favor of unification. A new constitution went into effect on 2 June, under which the country was renamed the United Republic of Cameroon. Ahmadou Ahidjo remained president of the republic; running unopposed, he was reelected for a fourth five-year term on 5 April 1975. In June, by constitutional amendment, the office of prime minister was created, and Paul Biya was appointed to the post. Ahidjo, reelected unopposed, began his fifth five-year term as president in May 1980. In November 1982 he resigned and was succeeded by Biya; Ahidjo remained head of the ruling party, the Cameroon People's Democratic Movement (CPDM).

Biya proved more independent than Ahidjo had anticipated. Following allegations of a military coup plot allegedly masterminded by Ahidjo, the former president retired to France in August 1983, and Biya became party chairman. Ahidjo was sentenced to death (later commuted to life imprisonment) in absentia in February 1984. Biya's own presidential guard attempted to overthrow the government in April; the rebellion was stamped out by the army. Purges followed, and 46 of the plotters were executed. A state of emergency was declared, which lasted several years. Late in 1984, the position of prime minister was abolished, and the name of the country was changed to the Republic of Cameroon.

Despite democratic reform begun in 1990 with the legalization of political parties other than the CPDM, political power remains firmly in the hands of President Biya and a small circle of CPDM members from his own ethnic group. Biya was reelected on 11 October 1992 amid accusations of voting irregularities. Biya reportedly got 39% of the vote to 35% for John Fru Ndi. (Ndi briefly proclaimed himself president before the government released the polling figures.) In contrast, the 1 March 1992 legislative election was considered free and fair by international observers, although many parties boycotted the elections and the CPDM won several constituencies by default. But even though opposition parties were well-represented in the legislature (92 of 180 seats), there

were, according to the 1992 constitution, few legislative or judicial checks on the president.

Following the elections, civil unrest erupted as the population expressed the widespread belief that Ndi had won the presidential elections. By late 1992, Ndi and his supporters were under house arrest and the international community had made clear its displeasure at the antidemocratic and increasingly violent turn the Biya regime was taking.

Biya agreed in May 1993 to hold a so-called Great National Constitutional Debate and in June he began preparing a draft of a new constitution to be adopted either by referendum or by the National Assembly. In 1994, 16 opposition parties formed a loose alliance, dominated by Ndi's Social Democrats, to work for constitutional and electoral reform. In October 1995, the CPDM reelected Biya as its leader. In December of that year the National Assembly adopted a number of amendments to address the power of the president. These reforms included a strengthening of the judiciary, the creation of a partially elected 100-member senate, the creation of regional councils, and the fixing of the presidential term to 7 years, renewable once. Strikes and demonstrations became commonplace as Biya resisted implementation of reforms.

The May 1997 legislative elections were marred by mismanagement, vote-rigging, and fraud, resulting in the Supreme Court's cancellation of results in three constituencies (seven seats). Based on the misconduct of these elections, the opposition boycotted the October 1997 presidential elections, in which Biya claimed victory with 93% of the vote. To add further insult, Cameroon topped Transparency International's list of the most corrupt countries in the world in 1998, prompting the creation of an anticorruption body.

On 30 June 2002 the country held legislative and municipal elections that again were denounced by the opposition as fraudulent. The Supreme Court cancelled the results of nine constituencies, ordering new elections in these constitutencies on 15 September. In the end, the Cameroon People's Democratic Movement (CPDM)/Rassemblement Démocratique du Peuple Camerounaise (RDPC) won 149 of 180 seats.

The victory for the ruling party was cemented with the reelection of the 72-year old president Paul Biya in October 2004, thus enhancing the chances of continued domination by the ruling party until the end of his term in 2011. By 2006, appeals were being heard in Biya's home province in favor of a constitutional amendment that would allow him to run for another term when his current term expires. However, against the backdrop of worsening social conditions and high poverty, students protested and conducted strikes for several weeks in April 2005, and clashes with police led to two student deaths. Opposition parties registered their intention to block any attempt to amend the constitution that would allow Biya to run for a third term.

In early 2006 a final resolution to the dispute between Cameroon and Nigeria over the oil-rich Bakassi peninsula was expected. In October 2002, the International Court of Justice had ruled in favor of Cameroon. Nonetheless, a lasting solution would require agreement by both countries' presidents, parliaments, and by the United Nations. The peninsula was the site of fighting between the two countries in 1994 and again in June 2005, which led to the death of a Cameroonian soldier.

¹³GOVERNMENT

Under the 1972 constitution, as amended in 1984, Cameroon has nominally been a republic headed by a president elected by universal suffrage to successive five-year terms, amended to a maximum of two seven-year terms under the 1996 constitution. The president appoints the ministers, vice-ministers, and regional functionaries; is the head of the armed forces; and promulgates the laws. Since 8 December 2004, Ephraim Inoni has been the prime minister. The president can decree a state of national emergency and can be invested with special powers. The next presidential election was due in October 2011.

The legislative branch is composed of a National Assembly of 180 members from 49 single and multi-seat constituencies. The Assembly is directly elected to a five-year term by universal suffrage. Members meet three times a year in March, June and November. Elections were last held in June and September 2002; the next elections were due in June 2007.

Government checks and balances remain extremely weak under a strong executive system. Censorship was abolished in 1996, but the government sometimes seizes or suspends newspapers and occasionally arrests journalists. A 1990 law authorizing private radio and television stations was implemented by decree in 2000; however, the annual licensing fees are prohibitive. Nonetheless, in 2001, over 100 licensing applications were filed by independent broadcasters. The government's human rights record has been improving over the years but remains generally poor.

¹⁴POLITICAL PARTIES

The Cameroon National Union (Union Nationale Camerounaise—UNC) was Cameroon's sole legal political party until 1990. It was formed in 1966 through a merger of the Cameroon Union (Union Camerounaise) and the Kamerun National Democratic Party, the major political organizations, respectively, of the eastern and western regions, and four smaller parties. The UNC sponsors labor, youth, and women's organizations and provided the only list of candidates for the 1973, 1978, and 1983 legislative elections.

Ahmadou Ahidjo became the first head of the UNC in 1966 and continued in that capacity after his resignation as the nation's president in 1982. Following President Biya's assumption of emergency powers in August 1983, Ahidjo, then in France, resigned as party leader. Biya was subsequently elected party chief at a special party congress in September. In 1985, the UNC was renamed the Cameroon People's Democratic Movement (CPDM or Rassemblement Démocratique du Peuple Camerounaise—RDPC).

Opposition parties were legalized in 1990. In the elections to the National Assembly on 1 March 1992, the RDPC/CPDM won 88 of the 180 seats; the National Union for Democracy and Progress (UNDP), 68 seats; the Union of Cameroonian Populations (UPC), 18 seats; and the Movement for the Defense of the Republic (MDR), 6 seats. The RDPC/ CPDM and the MDR formed a coalition.

In the presidential election of 11 October 1992, the voting was split—RDPC/CPDM 40%; Social Democratic Front (SDF), 36%; and UNDP 18%. The SDF accused Biya of stealing the election, but Biya was reelected to his post as head of the RDCP/CPDM in October 1995.

In the May 1997 National Assembly elections, the RDPC/CPDM took 109 seats, the SDF 43, the UNDP 13, the UDC 5, others 3, and cancelled constituencies 7. The opposition, backed by international observers, declared the legislative elections highly flawed, and based on their perception of misconduct, the main opposition parties boycotted the presidential elections of October later that year.

The SDF and its allies in the Union for Change remain critical of Biya but are also critical of France, which they call an "accomplice of those in power." However, in 2000 the alliance reportedly was falling apart as the SDF sought to distance itself from the SCNC. The SCNC apparently was accusing the SDF of delaying independence for the northwest and southwest English-speaking provinces by refusing to force its English-speaking members of parliament to resign from the Francophone-dominated National Assembly. Moreover, some members of the opposition wanted their party leaders to join Biya's coalition government so they could share the spoils of office.

By 2000, Biya had shored up his government by forming a coalition with the northern-based UNDP, which had 13 Assembly seats, and with the UPC, which had one seat. Together, the ruling coalition gave Biya a four-fifth's majority in the Assembly. The coalition government enjoyed support from seven of Cameroon's 10 provinces, and thus secured former President Ahidjo's northsouth alliance, which he had created in 1958.

In the June and September 2002 National Assembly elections, the RDPC/CPDM took 149 seats, the SDF 22, the UDC 5, the UPC 3, and the UNDP 1. Voting irregularities in 9 constituencies (17 seats) in the June elections led to the subsequent by-elections in September for those seats. Nineteen of the SDF's seats came from the English-speaking northwest province. The biggest loser in the election was the UNDP: it had won 68 seats in 1992 and 13 seats in 1997. Observers attributed the party's poor showing to its participation in the RDPC/CPDM-led government.

In the 11 October 2004 election, President Paul Biya was reelected with 70.9 % of the vote. His longtime opponent, John Fru Ndi scored 17.4%, Adamou Ndam Njoya took 4.5%, and Garga Haman Adji came in last with 3.7%. Biya's second seven-year term extended through October 2011; constitutionally he was not eligible to run for reelection.

¹⁵LOCAL GOVERNMENT

The Republic of Cameroon is divided into 10 administrative provinces, each placed under the jurisdiction of a governor appointed by the head of state. Each province is subdivided into departments, which are under the administrative control of divisional officers (*préfets*). In turn, departments are composed of subdivisions (*arrondissements*) headed by assistant divisional officers (*sous-préfets*). Municipal officials are elected for five-year terms. Traditional institutions such as chiefdoms were in noticeable decline during the 1970s and 1980s, although traditional rulers were treated as administrative adjuncts and received a government salary.

In 1996, Biya's government organized relatively free and fair municipal elections where opposition candidates won in nearly every major city. However, three-fourths of the local councils are dominated by the ruling coalition. Municipal elections for 336 local councils were held on 30 June 2002, and were charged by

church leaders and opposition politicians as being flawed; votebuying, stuffing of ballot boxes, intimidation, and multiple voting were among the accusations brought by the opposition. In January 2003, Biya announced that the government would begin a major program of decentralization to complete the process of democratization begun by the June parliamentary and municipal elections.

¹⁶ JUDICIAL SYSTEM

Cameroonian law has three main sources: local customary law, the French civil code, and British law, although drafting of a unified code was reported under way in the 1980s. The Supreme Court, in addition to its other powers and duties granted by the constitution, gives final judgment on such appeals as may be granted by the law from the judgments of the provincial courts of appeal. The system also includes appeals courts in each of the 10 provinces, courts of first instance in each of the country's 58 divisions and a 15-member High Court of Justice, appointed by the National Assembly. Proposals for appointments and sanctions against magistrates throughout the republic are started by the Higher Judicial Council, of which the head of state is president. A Court of Impeachment has the right to try the president for high treason and cabinet ministers for conspiracy against the security of the state.

A State Security Court established in 1990 hears cases involving internal or external state security. Traditional courts that resolve domestic, probate, and minor property disputes remain an important element in the judicial system. These courts vary considerably according to region and ethnic group. Appeal is possible in most cases to traditional authorities of a higher rank.

Prior to the 1995 amendments (promulgated in 1996) to the 1972 constitution, the judiciary was supervised by the Ministry of Justice, part of the executive, and did not function as an independent branch of government. The December 1995 amendments provided for a more independent judiciary. However, as of 2003, these provisions were not implemented. There continues to be reported abuses, including beatings of detainees, arbitrary arrests, and illegal searches. The judiciary remains frequently corrupt, inefficient, and subject to political influence.

¹⁷ARMED FORCES

Cameroon's armed forces totaled 23,100 active personnel in 2005. The Army had 12,500 personnel organized into three military regions. Equipment included 65 reconnaissance vehicles, 55 armored personnel carriers and over 94 pieces of artillery. There were no tanks. The Navy had an estimated 1,300 personnel, whose primary naval units were 21 patrol/coastal vessels. The Air Force had 300 personnel, and 15 combat capable aircraft, including 15 fighter aircraft and three attack helicopters. Paramilitary gendarmerie totaled 9,000. The defense budget in 2005 totaled \$306 million.

¹⁸INTERNATIONAL COOPERATION

Cameroon was admitted to UN membership on 20 September 1960 and is a member of ECA and several nonregional specialized agencies. Cameroon is also a member of the African Development Bank, G-77, the African Union, the Islamic Development Bank, the Monetary and Economic Community of Central Africa (CEMAC), the Organization of the Islamic Conference (OIC), the Central African States Development Bank, the New Partnership

for Africa's Development (NEPAD), and the ACP Group. The nation is part of the Franc Zone. Cameroon was formally admitted to the Commonwealth of Nations in 1995. The nation is part of the Nonaligned Movement. In environmental cooperation, Cameroon is part of the Basel Convention, the Convention on Biological Diversity, CITES, International Tropical Timber Agreements, the Kyoto Protocol, the Montréal Protocol, and the UN Conventions on the Law of the Sea, Climate Change, and Desertification.

¹⁹ECONOMY

Cameroon's economy is based on a diversified and self-sufficient agriculture supplemented by substantial petroleum production and a sizable manufacturing sector. Coffee and cocoa are Cameroon's principal agricultural exports, along with cork, wood, and cotton. Cameroon in 2002 stood as number six in the world among cocoa producers, and is the eighth-largest producer of coffee. Petroleum, basic manufactures, and machinery and transport equipment provide additional export revenues. The government is trying to stimulate more timber processing. Construction is a growth sector.

The economy suffered since the 1986 decline in the prices for oil, cocoa, coffee, and cotton, as well as the appreciation of the CFA franc, which contributed to the erosion of GDP by more than 60%. Some economic reforms were then initiated, but the government was unable to meet the financial and economic reform goals of several International Monetary Fund (IMF) standby programs.

In January 1994, France devalued the CFA franc, causing its value to drop in half overnight. Immediately, prices for almost all imported goods soared, including prices for food and essential drugs. The devaluation encouraged new investment, particularly in oil, and discouraged the use of hard currency reserves to buy products that could be grown domestically. Cameroon's real GDP increased by 3.3% in 1994–95, an improvement from the decline of 4.3% in 1993–94. The 2001 real growth rate of the GDP was around 5%.

An IMF agreement was signed in 1997, an Enhanced Structural Adjustment Facility (ESAF) program which concluded in 2000. In 1999, the ESAF was replaced by the Poverty Reduction and Growth Facility (PRGF), under which Cameroon was to receive assistance for three years (beginning in 2000). The IMF is pressing for reforms in the areas of budget transparency and privatization. Cameroon is attracting some foreign investment: French and South African companies have bought previously state-owned enterprises, including banks and railroads. The \$4 billion, 670-milelong (1,070 km) Chad-Cameroon petroleum pipeline, which was underway in 2003, could potentially increase revenues dramatically. Production is estimated to be 225,000 barrels per day.

The economy expanded by 4.3% in 2004, down from 4.5% in 2003; in 2005, the GDP growth rate was expected to shoot up to 5.9%. The inflation rate has been fluctuating, dropping from 4.5% in 2001 to 0.4%, but it did not pose serious problems to the overall health of the economy. Unemployment has remained fairly stable, hovering at around 6.5%. While all indicators point to a stable economic system, Cameroon still has a lot of reforms to implement, and it is still susceptible to changes in oil and cocoa prices.

²⁰INCOME

The US Central Intelligence Agency (CIA) reports that in 2005 Cameroon's gross domestic product (GDP) was estimated at \$32.4 billion. The CIA defines GDP as the value of all final goods and services produced within a nation in a given year and computed on the basis of purchasing power parity (PPP) rather than value as measured on the basis of the rate of exchange based on current dollars. The per capita GDP was estimated at \$2,000. The annual growth rate of GDP was estimated at 5%. The average inflation rate in 2005 was 1.5%. It was estimated that agriculture accounted for 44.8% of GDP, industry 17.3%, and services 37.9%.

According to the World Bank, in 2003 remittances from citizens working abroad totaled \$11 million or about \$1 per capita and accounted for approximately 0.1% of GDP. Foreign aid receipts amounted to \$884 million or about \$55 per capita and accounted for approximately 7.5% of the gross national income (GNI).

The World Bank reports that in 2003 household consumption in Cameroon totaled \$8.860 billion or about \$550 per capita based on a GDP of \$12.5 billion, measured in current dollars rather than PPP. Household consumption includes expenditures of individuals, households, and nongovernmental organizations on goods and services, excluding purchases of dwellings. It was estimated that for the period 1990 to 2003 household consumption grew at an average annual rate of 4.1%. In 2001 it was estimated that approximately 33% of household consumption was spent on food, 8% on fuel, 2% on health care, and 9% on education. It was estimated that in 2000 about 48% of the population had incomes below the poverty line.

²¹LABOR

As of 2005, Cameroon's workforce totaled an estimated 6.86 million, of which 70% were engaged in the agricultural sector, with 13% in commerce and industry. The remaining 17% were in varying occupations. In 2001, the unemployment rate was estimated at 30%.

Although workers are allowed to organize and join unions, there are numerous government-imposed restrictions. Private and public sector employees cannot belong to the same union, nor can a union include different or closely related sectors of the economy. In addition, under penalty of fines and/or prision for union members, a union must register with the government. In practice, unions have found it difficult to obtain registration. Those unions which are registered have been the subject of harassment and interference by the government. The law recognizes the right to strike, but only after mandatory arbitration. However, decisions arising from arbitration are not legally enforceable and can be overturned or even ignored by employers or the government. The right to strike is denied to national security personnel, civil servants and prison system employees.

There are minimum working age and safety and health regulations; however, a lack of resources has greatly compromised their enforcement. The minimum wage in 2005 was about \$47 per month, but was not enough to support a wage earner and family. The workweek is set at 40 hours in public and private nonagricultural firms, and 48 hours in agricultural endeavors. The minimum age of employment is 14 years, although this is not enforced. Child

labor remains a problem in Cameroon as does forced and compulsory labor.

²²AGRICULTURE

Agriculture was the main source of growth and foreign exchange until 1978 when oil production replaced it as the cornerstone of growth for the formal economy. In 2004, agriculture contributed 44% to GDP. Agricultural development and productivity declined from neglect during the oil boom years of the early 1980s. Agriculture was the principal occupation of 56% of the economically active population in 2003, although only about 15.4% of the land was arable. The most important cash crops are cocoa, coffee, cotton, bananas, rubber, palm oil and kernels, and peanuts. The main food crops are plantains, cassava, corn, millet, and sugarcane. Palm oil production has shown signs of strength, but the product is not marketed internationally. Cameroon bananas are sold internationally, and the sector was reorganized and privatized in 1987. Similarly, rubber output has grown in spite of Asian competition.

Cameroon is among the world's largest cocoa producers; 130,000 tons of cocoa beans were produced in 2004. Two types of coffee, robusta and arabica, are grown; production was 60,000 tons in 2004. About 85,000 hectares (210,000 acres) are allocated to cotton plantations. Some cotton is exported, while the remainder is processed by local textile plants. Total cotton output was 109,000 tons in 2004. Bananas are grown mainly in the southwest; 2004 estimated production was 630,000 tons. The output of rubber, also grown in the southwest, was 45,892 tons in 2004. Estimated production in 2004 of palm kernels and oil was 64,000 and 1,200,000 tons, respectively. For peanuts (in the shell) the figure was 200,000 tons. Small amounts of tobacco, tea, and pineapples are also grown.

Estimated 2004 production of food crops was as follows: sugarcane, 1,450,000 tons; cassava, 1,950,000 tons; sorghum, 550,000 tons; corn, 750,000 tons; millet, 50,000 tons; yams, 265,000 tons; sweet potatoes, 175,000 tons; potatoes, 135,000 tons; dry beans, 95,000 tons; and rice, 62,000 tons.

²³ANIMAL HUSBANDRY

In 2004 there were 5,950,000 head of cattle, 4,400,000 goats, 3,800,000 sheep, 1,350,000 hogs, and 31 million chickens. Most stock breeding is carried out in the north. Ngaoundéré has one of the largest and best-equipped slaughterhouses in Africa. Meat production in 2004 included 95,000 tons of beef, 30,000 tons of poultry, 16,200 tons of pork, 16,380 tons of mutton, and 15,700 tons of goat meat. Dairy and other livestock products that year included 189,300 tons of milk, 13,400 tons of eggs, and 13,000 tons of cattle hides. Meat products are exported to UDEAC countries. During 2002–04, livestock production was up 2.3% compared to 1999–2001. Attempts to improve livestock and hides and skins have been hindered by the social system, in which livestock constitutes a source of prestige, security, and wealth; by slowness in

developing an effective transportation system; and by difficulty in controlling the tsetse fly.

²⁴FISHING

The fishing industry is not highly developed. Most fish are caught by artisan fishermen in rudimentary motorized pirogues. The total catch was an estimated 108,121 tons in 2003.

²⁵FORESTRY

The forested area of 23.9 million hectares (58.9 million acres) occupies about 51% of the land area. Forestry is mostly conducted in the Littoral, Center, South, and South West provinces. Of the 300 commercially valuable species, the principal types of trees felled are assié, azobe, dussil, eloorba, mahogany, sapele, sipo, illomba, ayus, iroko, dibetu, and silk cotton. Timber exports in 2003 were valued at \$403.4 million. In 2003, roundwood production was estimated at 10.9 million cu m (384 million cu ft). Wood sales make up the fourth-largest source of foreign revenue, but infrastructural problems and weak demand for lower-quality wood limits the development of the forestry sector.

²⁶MINING

While Cameroon has steadily increased its oil production, the discovery and exploitation of other mineral resources have been slow. Bauxite deposits, in the Minam and Martap regions, were estimated at 1 billion tons. Iron deposits containing an estimated 200 million tons have been discovered south of Kribi.

Other mineral deposits included diamonds, tin, gold, mica, marble, columbo-tantalite, silica sand, cassiterite, lignite, and rutile. Gold, the sole commercially exploited mineral, yielded an estimated 1500 kg in 2004 and was produced by small-scale artisanal miners, mostly in the eastern part of the country. Limestone production was 260,000 metric tons, and production of pozzolana, ash for cement was 600,000 metric tons in 2004. Diamond production in 2004 was estimated at 12,000 carats, and as with gold, was produced by small-scale artisanal miners.

²⁷ENERGY AND POWER

Cameroon began offshore oil production in 1977. Annual production has gradually fallen since 1985, and the decline is expected to continue as existing reserves are depleted. Output amounted to 76,600 barrels per day in 2001, down from 100,000 barrels per day in 1999. However, Cameroon is sub-Saharan Africa's sixth-largest crude oil producer, with output in 2003 at 67,000 barrels per day, and estimated reserves at 400 million barrels as of 1 January 2004, according to the Energy Information Administration (EIA). Field development and production began in the Kribi-Campo basin in the mid-1990s, and the Ebome field came online in 1996. As of 2002, the major operators were ExxonMobil, Shell, and Total-Fina Elf. Work was under way on development of the Doba basin oil fields and construction of a pipeline between Cameroon and Chad, with the aid of a \$93 million loan from the World Bank. Production was expected to have begun in early 2004. In October 2002, Cameroon and Nigeria, both of whom claimed the potentially oil-rich Bakassi Peninsula, received a ruling on the dispute from the International Court of Justice, which granted the peninsula to Cameroon. Cameroon's petroleum consumption in 2001 was 22,000 barrels per day.

The country reportedly has large reserves of liquid petroleum gas, which are largely untapped. According to the EIA, Cameroon's natural gas reserves stood at 3.9 billion cu ft as of 1 January 2004, with no known production in 2002.

Hydroelectric resources remain the most readily exploitable form of energy in Cameroon, which, together with the Democratic Republic of Congo, is considered to have the greatest hydroelectric potential in Africa. Electrical energy is produced primarily by two hydroelectric stations on the Sananga River. Nearly 60% of the power from these stations goes to the aluminum smelter at Edéa. Cameroon's electrical capacity was 0.81 million kW in 2002, for which output for that year was 3.249 billion kWh, of which about 90% was from hydropower and the remainder from fossil fuels. Consumption amounted to 3.022 billion kWh in 2002.

In the 1980s, hydroelectric capacity was expanded by an additional complex on the Sananga River (Song-Loulou) and a 72-MW generator (built with Chinese aid) on the Bénoué. However, despite Cameroon's impressive waterpower resources, the national electricity grid runs principally from Douala to Yaoundé and from Douala to Bafoussam. Most other areas are served by diesel-generated electricity or have no electricity at all. Cameroon's National Energy Plan attempts to prepare for a diminishing petroleum output. Hydro-Québec of Canada conducted a feasibility study of the Nachtigal Power Station, which could provide 280 MW of hydroelectric power on the Sananga River north of Yaoundé. In 1998, Hydro-Québec was awarded a contract to upgrade the Song-Loulou hydroelectric facility.

²⁸INDUSTRY

Industry accounted for 17.39% of GDP in 2002. Considerable advances in industrial development have been made in recent years, mostly in the south. Cameroon's first oil refinery opened at Limbé in May 1981. Since then, oil production has gained paramount importance for the country. Cameroon is sub-Saharan Africa's fifth-largest oil producer. The government, once a large shareholder in many industries, including aluminum, wood pulp, and oil refining, now advocates privatization. The government reported an annual growth of 8.2% in the manufacturing sector for 1998. Exports of logs and rubber were down 50% in 1998, partly because of tightening logging restrictions. There is a rubber factory in the Dizangué region, and about 20 large sawmills and 5 plywood factories and lumber mills.

The first industrial establishment not connected with agriculture processing and forestry was the Cameroonian Aluminum Refining Co. In 1957, the company opened at Edéa, importing ore from Guinea. Output was estimated at 74,800 metric tons in 1995. This was the only public sector monopoly not privatized by the year 2000. The most significant agricultural processing enterprises were the peanut and palm oil mills at Edéa, Douala, Bertoua, and Pitoa; soap factories at Douala and Pitoa; and tobacco factories at Yaoundé. Other concerns included a factory at Kaélé that produced cotton fiber and a cotton oil plant there that produced for export. There was a textile-weaving factory in Douala and a bleaching, dyeing, and printing factory in Garoua.

Cement plants were at Figuil and near Douala; in 1995, cement production was 620,000 tons, but demand for cement declined because of decreased public works. However, as of 2001, the construction sector had expanded, due in part to foreign financing of road construction. Residential and commercial construction was also underway. These construction projects boosted cement production. Several breweries supply both internal demand and surplus for export. Other manufactured products include beer and soft drinks, cigarettes, flour, chocolate, cocoa paste, construction materials, furniture, and shoes.

The \$3.7-billion Chad-Cameroon oil pipeline, with estimated production at 225,000 barrels per day, was completed in late 2003. Although Cameroon's oil production was expected to decline in 2003 (crude oil production was 76,600 barrels per day in 2001, down from 84,000 barrels per day in 2000) as older oil fields become exhausted and fewer new discoveries are made, the position of Kribi as the end point on the pipeline and Cameroon's refinery capacity could turn the nation into a major oil transport center. The government-controlled Sonara (Société Nationale de Raffinage) oil refinery in Limbe produces 42,000 barrels per day. In October 2002, the International Court of Justice ruled in Cameroon's favor in a border dispute with Nigeria over the Bakassi Peninsula. Cameroon now has sovereignty over the peninsula, which is located in the Gulf of Guinea and is believed to contain significant oil reserves. Large-scale exploration and exploitation of the Bakassi reserves is expected to compensate for the decline in Cameroon's other reserves.

Cameroon has great potential for hydroelectric power, and it could become an exporter of electricity. The state-owned electricity utility Sonel (Société Nationale d'Electricité du Cameroun) was being privatized as of 2001. Cameroon has natural gas reserves of approximately 3.9 trillion cubic feet (Tcf), and known gas fields had yet to be developed by 2003.

By 2004, the share of the industry in the overall GDP has fallen to 20.1%; agriculture was the main contributor to the economy—43.7%, and also the largest employer, with more than 70% of the labor force; services came in second with a 36.2% share of the GDP. In October 2005, the government and Alcan Primary Metal Group made plans to expand the Alucam aluminum smelter and to construct a new hydroelectric power station in Edea—a \$900 million investment project.

²⁹SCIENCE AND TECHNOLOGY

The Ministry of Higher Education and Scientific Research is charged with formulating research policy and programs in Cameroon. It operates five university institutes and five research institutes concerned with soil science, hydrology, nutrition, psychosociology, demography, economics, geography, archaeology, botany and vegetal biology, and medical entomology. The French Institute of Scientific Research for Cooperative Development is located in Yaoundé. The universities of Buea, Yaoundé, and Douala (founded in 1977, 1962, and 1977, respectively) have Faculties of science. The University of Dschang (founded in 1977) offers training in agricultural sciences. In 1987–97, science and engineering students accounted for 45% of college and university enrollments. For the period 1990-01 there were only three researchers and four technicians actively engaged in research and development. High

technology exports in 2002 totaled \$1 million, accounting for only 1% of all manufactured exports.

³⁰DOMESTIC TRADE

Most imported consumer goods are distributed among the European population and the salaried and urban African workers. The internal markets are run by African entrepreneurs, while important import-export houses are controlled by Europeans, usually French. The main firms are found in Douala (the main port and industrial center) and Yaoundé (the capital city). The internal markets deal mainly with cattle, locally produced foodstuffs, and textiles, sewing machines, and radios. Trade in capital equipment and construction materials is practically restricted to the local industrialists and government contractors. Agricultural extension, modernization programs, cooperatives, and provident societies have all assisted in expanding markets. Credit, marketing of produce, transport of produce, and storage fall within their jurisdiction.

Economic reforms toward privatization have been in effect throughout the late 1990s. Though progress has been slow, by the end of 2001 four out of eleven state-owned assets were privatized under the current economic program.

Usual office hours are from 7:30 AM to noon and from 1:00 to 3:30 PM, Monday through Friday, and 8 AM to noon Saturday. Many businesses are open from 8 AM to 6 PM. Banks are open 8 to 11:30 AM and 2:30 to 3:30 PM.

³¹FOREIGN TRADE

Crude petroleum was the most expensive export from Cameroon (35%) in 1999, ending up primarily in France. Wood exports accounted for over a fifth of Cameroon's exports (21%). Cocoa (10%) led agricultural exports, while aluminum (6%) led mineral exports. During the 1990s, Cameroon's export-import volume either remained stable, or increased.

In 2004, exports reached \$2.5 billion (FOB—free on board), while imports grew to \$2.0 billion (FOB). The bulk of exports went to Spain (15.2%), Italy (12.3%), the United Kingdom (10.2%), France (9.2%), the United States (8.8%), South Korea (7.1%), and

Principal Trading Partners – Cameroon (2003)

(In millions of US dollars)

Country	Exports	Imports	Balance
World	2,245.8	2,020.7	225.1
Spain	491.0	27.0	464.0
Italy-San Marino-Holy See	302.1	68.1	234.0
France-Monaco	243.8	390.6	-146.8
Netherlands	238.3	64.3	174.0
United States	169.1	102.3	66.8
China	98.2	86.8	11.4
Other Asia nes	59.1		59.1
Belgium	56.4	84.8	-28.4
South Africa	53.2	44.1	9.1
Chad	45.7		45.7

(...) data not available or not significant.

SOURCE: 2003 International Trade Statistics Yearbook, New York: United Nations, 2004.

the Netherlands (4.3%). Imports included machinery, electrical equipment, transport equipment, fuel, and food, and mainly came from France (28.2%), Nigeria (9.9%), Belgium (7.6%), the United States (4.9%), China (4.8%), Germany (4.6%), and Italy (4.1%).

³²BALANCE OF PAYMENTS

In the late 1970s, increased oil production compensated for the low world market prices of Cameroon's agricultural exports and helped the country achieve a favorable balance of payments. From 1994 to 1997, the volume and value of Cameroon's exports increased annually, in part due to the CFA currency devaluation. As of the early 2000s, cocoa and lumber exports had declined, due in part to lower world commodity prices. Petroleum remains Cameroon's chief export commodity. Cameroon has been attempting to attract further foreign investment into offshore and onshore concessions to raise export earnings. Cameroon imports primarily semiprocessed products and other industrial goods, machinery, and food products.

The US Central Intelligence Agency (CIA) reported that in 2000 the purchasing power parity of Cameroon's exports was \$2.1 billion while imports totaled \$1.5 billion resulting in a trade surplus of \$600 million.

The International Monetary Fund (IMF) reported that in 1995 Cameroon had exports of goods totaling \$1.74 billion and imports totaling \$1.11 billion. The services credit totaled \$304 million and debit \$499 million.

Exports of goods and services reached \$3.7 billion in 2004, up from \$3.2 billion in 2003. Imports grew from \$3.2 billion in 2003, to \$3.7 billion in 2004. The resource balance was consequently insignificant in both years, reaching \$14 million in 2003, and \$40 million in 2004. The current account balance was negative, improving from -\$317 million in 2003, to -\$183 million in 2004. Foreign exchange reserves (including gold) grew to \$119 million in 2004, covering less than one month of imports.

In millions of US dollars)		
Current Account		89.9
Balance on goods	626.9	
Imports	-1,109.0	
Exports	1,735.9	
Balance on services	-194.2	
Balance on income	-412.2	
Current transfers	69.5	
Capital Account		20.4
inancial Account		43.3
Direct investment abroad	-0.6	
Direct investment in Cameroon	7.3	
Portfolio investment assets	-26.2	
Portfolio investment liabilities		
Financial derivatives		
Other investment assets	-146.8	
Other investment liabilities	209.6	
Net Errors and Omissions		-138.1
Reserves and Related Items		-15.4

33BANKING AND SECURITIES

The bank of issue is the Bank of the Central African States (Banque des États de l'Afrique Central-BEAC), which replaced the Central Bank of the State of Equatorial Africa and Cameroon in November 1972. Its headquarters are in Yaoundé. In 1993, member states of the BEAC created a supranational supervisory authority, Commission Bancaire de l'Afrique Centrale (COBAC) in order to secure the region's banking system. The government's Exchange Control Office controls all financial transactions effected between Cameroon and foreign territories.

Cameroon's banking system consisted of nine commercial banks with 60 branches in 1999. The major commercial banks, all with important foreign participation, were the Amity Bank, Banque Internationale du Cameroun pour l'Epargne et le Credit (the last bank to be privatized, in 1999), Caisse Commune d'Epargne et d'Investissement, Commercial Bank of Cameroon, Citibank, Societe General de Banque au Cameroun, Standard Chartered Bank, and the Societe Commerciale de Banque Credit Lyonnais-Cameroun. There was also a savings bank and a postal bank. Informal savings and loan systems known as tontines take the place of banks for many tribal members, with repayment enforced by social pressure.

The International Monetary Fund reports that in 2001, currency and demand deposits—an aggregate commonly known as M1—were equal to \$971.3 million. In that same year, M2—an aggregate equal to M1 plus savings deposits, small time deposits, and money market mutual funds—was \$1.6 billion. The discount rate, the interest rate at which the central bank lends to financial institutions in the short term, was 6.5%.

In April 2003 the Douala Stock Exchange was declared open for business by Cameroon's prime minister, Peter Mufany Musonge, although no exact date was given for the start of trading or the number of companies that will be listed. Cameroon has been criticized for a lack of transparency in its economic institutions and observers question whether the exchange will perform to international standards. The recently privatized electricity company, AES Sonel, is expected to be one of the first companies listed on the exchange when 5% of its shares are offered for sale to its employees; a sale required by an agreement between the company and the government.

³⁴INSURANCE

As of 2003, there were a number of foreign (predominately French) and domestic insurance companies doing business in Cameroon. However, foreign firms must have local partners. Cameroon was one of the fourteen French-speaking African nations that adopted a common code with respect to the insurance sector. Enforcement of these new regulations led to the closure of some weak insurance companies and the restructuring of the sector.

³⁵PUBLIC FINANCE

Cameroon relies heavily on customs duties and direct taxes as sources of government revenue. Most of Cameroon's oil revenues do not appear in the national budget and are maintained in secret accounts abroad. The year 2000 budget was increased from \$112 million to almost \$2.2 billion in order to repay public debt, subsidize national education, public health, maintain infrastructure,

Public Finance - Cameroon (1999)

(In billions of CFA francs, budgetary central government figures)

Revenue and Grants	867.46	100.0%
Tax revenue	690.99	79.7%
Social contributions	18.71	2.2%
Grants		
Other revenue	157.76	18.2%
Expenditures	859.8	
General public services	375.22	43.6%
Defense	81.83	9.5%
Public order and safety	34.02	4.0%
Economic affairs	58.74	6.8%
Environmental protection		
Housing and community amenities	8.23	1.0%
Health	29.63	3.4%
Recreational, culture, and religion	6.3	0.7%
Education	103.15	12.0%
Social protection	3.92	0.5%

(...) data not available or not significant.

SOURCE: Government Finance Statistics Yearbook 2004, Washington, DC: International Monetary Fund, 2004.

and fund the police and armed forces. Also in 2000, the government of Cameroon was commended by the International Monetary Fund (IMF) for sound macroeconomic policies and thereby qualified for \$2 billion in debt relief under the Heavily Indebted Poor Countries (HIPC) initiative.

The US Central Intelligence Agency (CIA) estimated that in 2005 Cameroon's central government took in revenues of approximately \$3.2 billion and had expenditures of \$2.7 billion. Revenues minus expenditures totaled approximately \$558 million. Public debt in 2005 amounted to 64.8% of GDP. Total external debt was \$9.223 billion.

The IMF reported that in 1999, the most recent year for which it had data, budgetary central government revenues were CFA Fr867.46 billion and expenditures were CFA Fr859.8 billion. The official exchange rate for 1999 reported by the IMF was us\$1 = CFA Fr615.70. Government outlays by function were as follows: general public services, 43.6%; defense, 9.5%; public order and safety, 4.0%; economic affairs, 6.8%; housing and community amenities, 1.0%; health, 3.4%; recreation, culture, and religion, 0.7%; education, 12.0%; and social protection, 0.5%.

³⁶TAXATION

The tax on individual income ranged from 10-60% in 1996. Also levied were housing fund and employment taxes, a tax to finance Cameroon television, and social security taxes. The corporate tax rate was 38.5%. There is an 18.7% value-added tax (VAT) on goods and services sold in Cameroon, although some transactions are exempt. Other levies include taxes on business licenses, certain consumption goods, and stock dividend distributions.

³⁷CUSTOMS AND DUTIES

In accordance with the trusteeship agreement between France and the United Nations, all nations had equal tariff treatment in Cameroon when it was a trust territory. Many types of goods essential for economic, social, and educational development were exempt from duty. Export duties were moderate. Despite this situation, the direction of Cameroon's trade was to the franc currency zone and importers were required to secure import licenses for non-franc zone products. Following independence, the import licensing system was continued, but was lest strict for EU countries.

In 1994, Cameroon's new Regional Reform Program included reduced taxes on imports, from over 7–4%, and reduced the overall rate from a maximum 200% to a maximum 70% on luxury goods, and a minimum of 5% on necessities. AS of 2006, however, Cameroon employed the common external tariff (TEC) using four categories: necessities, 5%; raw materials and equipment, 10%; semifinished goods, 20%; and finished products, 30%. There was also an excise tax and an indirect tax on consumer goods, of 25%.

The 2000 Financial Law was designed largely to attract foreign capital, providing exemptions from export duties on bananas, co-coa, coffee, cotton, rubber, sugar, palm oil, and medicinal plants. Legislation to establish free trade zones was enacted in 1990. Prohibited imports include certain sanitary products, chemicals, toxic waste, some cosmetics, and some food items.

³⁸FOREIGN INVESTMENT

Under the terms of a structural adjustment program, Cameroon has liberalized its investment code, eliminated most price controls, reduced import and export duties, and sought to privatize its parastatals. Foreign and domestic investors are provided with guarantees that substantially comply with international standards. Cameroon's investment code, enacted in 1990, eliminated requirements for technology transfer and geographic location. Investments are not screened and foreign exchange privileges are not rationed. Investors can freely transfer dividends, return of capital, and interest and capital on foreign debt. The code requires at least 35% Cameroonian equity ownership in small- and medium-sized enterprises. In 1990, Cameroon also promulgated an industrial free zone (IFZ) regime which features a comprehensive package of incentives (a ten-year tax holiday and 15% corporate tax year beginning the 11th year) for enterprises which export at least 80% of their output, with licenses awarded by an independent regulatory agency, the National Office for Industrial Free Zones (NOIFZ). From 1996 to late 1999, the licensing process was suspended pending audits, but in 2002, the government declared all of Cameroon an IFZ, with benefits available to any enterprise meeting the export criterion. Cameroon has a special agreement with France only recently implemented which gives preferential treatment to France, including a special 15% tax and tax deductions for technical assistance.

Despite Cameroon's attractive investment code and IFZ regime, few foreign investors have come forward because of problems in its implementation. In 2002, Transparency International scored Cameroon 2.2 on its 10-point International Corruption Perceptions Index, ranking 90th of 102 countries scored. In June 2003, the government got a soft official development assistance (ODA) loan from the World Bank for about \$50 million to help it buy back \$953.3 million of commercial debt and suppliers' credits at 14.5% face value. If acceptable to creditors who have not received payments for years, this could increase Cameroon's attractiveness for foreign investment.

The government does not publish reliable statistics on foreign investment, but according to estimates by the UN Conference on Trade and Development (UNCTAD), foreign direct investment (FDI) in Cameroon was in the range of \$30 million to \$50 million from 1997 to 2000. FDI inflow rose to \$75 million in 2001, reflecting the sale of 56% of the state electricity company, Sonel, to the US company AES Sirocco for about \$70 million.

France has been the biggest source of foreign investment. The French company Pechiney has long owned the majority share of Alucam, the state aluminum complex, and in the privatization process begun in 1994, a French firm bought a state sugar mill in 1998; a French telecom firm was granted a mobile telephone license in 1999 and a French bank bought Cameroon's last state bank in 2000. South African firms acquired controlling shares in the privatized national railroad and the state-owned mobile telephone company. The Commonwealth Development Corporation had over £36 million (us\$58 million) invested in Cameroonian enterprises as of 1999, including CDC, HEVECAM, Printpak, SNEC, and SOCATRAL. In 2001 and 2002, the principal investors in the \$2.2 billion Chad/Cameroon pipeline project were Exxon-Mobile with 40% (also the project operator), Petronas of Malaysia (35%), and ChevronTexaco (25%), with the US Export-Import Bank providing \$158 million in loan guarantees for the project.

In June 2003, the government officially launched the Douala Stock Exchange, after more than three years of preparation and two missed launch dates, with the announced purpose of facilitating foreign investment in the Cameroon economy. No listings had yet been published.

In October 2005, a major investment plan for Alucam —the country's main aluminum smelter—was devised between the government and the Alcan Primary Metal Group. The investment plan was estimated to cost around \$900 million and targeted an expansion and upgrade of the smelter and the construction of a new hydroelectric power station in Edea. A new cobalt mine is planed to open in Cameroon's Eastern Province in 2006, which would translate into significant inflows of capital and which would make Cameroon the world's leading producer of cobalt.

³⁹ECONOMIC DEVELOPMENT

The government has initiated several efforts to further reduce its role in the economy and to promote private sector development during the 1990s and early 2000s, including reforms in taxation, tariffs, labor, and trade. Price controls were lifted in 1994 with the exception of pharmaceuticals, petroleum products, and goods and services produced by public monopolies. The government marketing board for coffee and cocoa was restructured and most restrictions on marketing and exporting were eliminated. During 1996, the government took bids from private companies for the privatization of the state-owned rubber company, shipping company, and railroad.

A prominent feature in Cameroon's economic development strategy was the development of an Industrial Free Zone (IFZ), which covers the entire country. Manufacturing and service industries authorized to operate under the program pay no duties on imported inputs, require no licenses, and are exempt from customs control. An IFZ firm must produce goods or services that are 80% export-bound and which are not environmentally destructive.

Multilateral aid from international financial institutions and UN organizations totaled \$606 million in 1996. France agreed to loan \$55 million in 1999 while the Paris Club agreed to reduce debt by 50% and reschedule payments through 2000. Total external debt in 2000 was \$10.9 billion. Cameroon had a three-year \$133.7 million Poverty Reduction and Growth Facility (PRGF) Arrangement with the International Monetary Fund (IMF) approved in December 2000 that was due to expire in December 2003. The country reached its decision point under the IMF/World Bank's Heavily Indebted Poor Countries (HIPC) initiative in October 2000, qualifying for some \$2 billion in debt relief. The ongoing construction of the Chad-Cameroon oil pipeline in 2003 resulted in growth in the service sector. Economic development remained fragile, however, in part due to a decline in oil output. The government needs to focus on revenue collection, and target spending to key poverty-reduction policies such as health, education, and basic infrastructure.

Economic growth levels are expected to continue to hover between 4% and 5% in coming years, reaching around 4.5% in 2007. While oil production is expected to pick up in the future (as a result of recently discovered oil fields), the overall effect on the economy will probably be offset by weak oil prices. Agriculture is expected to be an important growth sector, owing to high and steady returns on the production of cocoa, coffee, cotton, and timber.

⁴⁰SOCIAL DEVELOPMENT

Social services were introduced by the French in 1950. The current law provides an employees' old age, disability, and survivors' pension plan, financed by employee and employer contributions. Benefits are also paid for occupational diseases and accidents. Old age benefits are payable at age 60, or age 50 for early retirement. Maternity benefits are available for working women, but there are no general sickness benefits. There is a work injury insurance program covering all employed persons which provides cash benefits and medical care as well. Covered employees with children under the age of 14 receive a family allowance. Family assistance is a part of the traditional social system.

Although the constitution prohibits discrimination based on sex, under powerful customary laws, women do not have the same rights as men. Inheritance practices are dictated by tradition and custom, which favor male heirs. Custody of children after a divorce is determined by the husband's wishes, and spousal abuse is not accepted as grounds for divorce. Domestic violence is common and polygamy remains legal. As of 2004, child labor and incidents of slavery continued.

There are over 200 different ethnic groups in Cameroon, and instances of ethnic favoritism are widespread. There are serious human rights abuses, including political and extrajudicial murders. Arbitrary detention and physical abuse of detainees is common. Although the press is independent and criticizes the government, the authorities seek to intimidate journalists. The government has also failed to cooperate with nongovernmental organizations monitoring human rights. Prison conditions are harsh and life threatening.

⁴¹HEALTH

The Ministry of Public Health is responsible for the maintenance of all public health services. Many missionaries maintain health

and leprosy centers. The government is pursuing a vigorous policy of public health improvement, with considerable success in reducing sleeping sickness, leprosy, and other endemic diseases. The demand for all types of health services and equipment is high and constant. The need for modern equipment is especially urgent, with many clinics using outdated equipment, some of which is imported illegally from Nigeria.

Malaria is prevalent in the Bénoué River Valley, the basin of Lake Chad, the coastal region, and the forests of southern Cameroon. A large percentage of the adult population is affected. Other serious water-borne diseases are schistosomiasis and sleeping sickness, which is spread by the tsetse fly. Cameroon lies in the yellow fever endemic zone.

As of 2004, there were an estimated 7 physicians, 36 nurses, 1 dentist, and 1 midwife per 100,000 people. Total health care expenditure was estimated at 5% of GDP.

In 2005, the average life expectancy was 51 years. The estimated death rate in 2002 was 12.08 per 1,000 people and the birth rate was estimated at 35.66 per 1,000 people. As of 1999, only an estimated 19% of the country's married women (ages 15 to 49) used any type of contraception. The infant mortality in 2005 was 65 per 1,000 live births. An estimated 29% of children under the age of five suffered from malnutrition. In the same year, 62% of the population had access to safe drinking water and 92% had adequate sanitation. In 1999 Cameroon immunized children up to one year old for tuberculosis (52%); diphtheria, pertussis, and tetanus (48%); polio (37%); and measles (31%).

The HIV/AIDS prevalence was 6.90 per 100 adults in 2003. As of 2004, there were approximately 560,000 people living with HIV/AIDS in the country. There were an estimated 49,000 deaths from AIDS in 2003.

⁴²HOUSING

Differences in climate, building materials, and patterns of living have resulted in a variety of traditional structures in rural areas. After 1946, the French government took measures to cope with growing urbanization, particularly in Douala and Yaoundé. There is still a housing shortage and many people still live in thatched hovels of mud and wood, with no running water or modern facilities. In 2000, only 62% of the population had access to improved water sources. The Cameroonian government has engaged in housing improvement and construction programs in urban and rural areas. A new population and housing census was scheduled to begin in 2005; the last census was taken in 1987.

⁴³EDUCATION

Education is free in state schools and compulsory between ages 6 and 12. There are Francophone and Anglophone systems running side by side. The primary level of the Francophone system covers a six-year course of study. This is followed by four years of general secondary studies and three years of upper secondary studies. The primary schools of the Anglophone system cover a seven-year course, followed by five years of lower and two years of upper secondary studies. Both systems offer seven-year technical programs for secondary students as well. Working alongside the public schools are the missionary schools, which have been extremely important in the history of Cameroonian education. Government

funds are available to mission and private schools. The school year runs from October to July.

In 2001, about 2,742,000 students were enrolled in primary schools and 836,000 were enrolled in secondary schools. It is estimated that about 70% of all students complete their primary education.

The student-to-teacher ratio for primary school was at about 57:1 in 2003; the ratio for secondary school was about 21:1.

There are two universities in the capital, in addition to those in Dschang, Nhaoundere, Duala and Buea. At Yaoundé University (founded in 1962), there are faculties of science, law and economics, and arts at Yaoundé, which maintains four regional campuses. Higher institutions attached to the university include the University Health Sciences Center, the Higher School of Sciences and Techniques of Information, the Institute of International Relations, the Advanced Teachers Training College, and the Polytechnic School. There is also a national school of public administration and an institute of business administration. In 2003, about 5% of the tertiary age population were enrolled in some type of higher education program. The adult literacy rate for 2004 was estimated at about 67.9%, with 77% for males and 59.8% for females.

As of 2003, public expenditure on education was estimated at 3.8% of GDP, or 17.3% of total government expenditures.

⁴⁴LIBRARIES AND MUSEUMS

The National Archives is in Yaoundé and has an annex in Buea, where documents on colonial conditions and administration are stored. The National Archives also serves as the National Library of Cameroon and has a library of about 64,000 volumes in Yaoundé. The University of Yaoundé has about 90,000 volumes. There is a public library system with about 40 branches. The French Cultural Institute maintains a library in Douala with approximately 15,000 volumes. Douala also houses the Pan African Institute for Development Library, with about 13,000 volumes. The Cameroon Association of Librarians, Archivists, Documentalists and Museologists (ABADCAM) was established in 1974.

The Museum of Douala has prehistoric and natural history galleries devoted primarily to the main Cameroonian ethnic groups. The Museum of Bamounian Arts and Traditions at Foumban maintains objects of ancient art and a small library. The museums of Diamaré and Maroua at Maroua have ethnographic materials. Dschang has an ethnographic museum devoted to the Bamiléké and a fine-arts museum. Yaoundé has a museum of art and archaeology and a museum of Cameroonian art. There are also museums in Bamenda, Kousséri, and Mokolo.

⁴⁵MEDIA

The telecommunications network has been improving over the years. An automatic telephone exchange system links all important cities and towns. Cable, telegram, and telex services connect Cameroon to the outside world. In January 1974, a satellite telecommunications earth station was inaugurated, greatly improving the quality of Cameroon's international telephone service. However, service is still limited to mostly business and government use. In 2003, there were an estimated seven mainline telephones for

every 1,000 people. The same year, there were approximately 66 mobile phones in use for every 1,000 people.

In 1987 Cameroon's radio and television networks were merged to form the Office de Radiodiffusion–Télévision Camerounaise (CRTV), which operates under the authority of the Ministry of Information and Culture. There are broadcasting stations at Yaoundé, Douala, Garoua, Buea, Bertoua, Bamenda, and Bafoussam, offering programs in French, English, and many African languages. In 2004, there were about 20 privately owned radio stations operating in the country; however, these were not officially licensed. The state-owned Cameroon Radio Television (CRTV) is the only officially recognized and fully licensed broadcaster in the country. In 2003, there were an estimated 161 radios and 75 television sets for every 1,000 people. The same year, there were 5.7 personal computers for every 1,000 people and 4 of every 1,000 people had access to the Internet. There were three secure Internet servers in the country in 2004.

Most Cameroonian publications are issued irregularly and have small circulations. The majority are published in French, but some appear in Bulu, Duala, and other native languages of Cameroon. The major daily is the *Cameroon Tribune*, the official government newspaper, published in French in Yaoundé, with a weekly English-language edition; circulation was 66,000 in French and 20,000 in English as of 2002. There are 40 to 50 private newspapers, most of which are published sporadically.

The constitution guarantees freedom of the press, but in practice the threat of government censorship generally prevents opposition viewpoints from appearing in print, especially in the government-controlled press.

⁴⁶ORGANIZATIONS

The various economic interests of the country are represented in the Chamber of Commerce, Industry, and Mines in Douala and the Chamber of Agriculture, Pasturage, and Forests in Yaoundé. The Cameroonian Union of Professional Syndicates acts as a coordinating agency of the 20-odd syndicates of merchants and producers. There are also the Professional Banking Association and the Confederation of Small- and Medium-Sized Enterprises. The government has encouraged the formation of cooperatives. The National Produce Marketing Office, created in 1978, has a monopoly on marketing cocoa, cotton, coffee, peanuts, and palm kernels. It is responsible for the prices paid the producers, the quality of produce, and the development of production.

The Association to Fight Against Poverty and AIDS, founded in 1999, seeks to improve the lives of women through education, health, farming, economic development and women's rights. Cameroon Association for the Protection and Education of the Child was founded in 2002 to work on issues of children's welfare, particularly among disadvantaged and abused children of rural areas. There are student unions based at the universities in Yaoundé and Douala. There are sports organizations in the country representing such pastimes as baseball, softball, badminton, and handball. There is also an organization of the Special Olympics. The Boy Scouts of Cameroon and Girl Guides are active in the country, as are chapters of the YMCA/YWCA.

Volunteer service organizations, such as the Lions Clubs International, are also present. There are national chapters of the Red

Cross Society, Habitat for Humanity, UNICEF, the Society of St. Vincent de Paul, and Caritas.

⁴⁷TOURISM, TRAVEL, AND RECREATION

All visitors to Cameroon must have valid passports, visas, onward/return tickets, and certificates showing yellow fever immunization.

Cameroon's chief tourist attractions are its forests, savanna, jungle, and wild game. The national parks and game reserves are equipped with camps for tourists. In October 2005, the government announced the creation of two new national parks, Boumba Bek and Nki. Together the parks house 283 bird species and 300 species of fish. The diverse ethnic groups, their cultures, and Cameroonian art have also proved of interest to visitors. There are several first-rate hotels in the major cities.

In 2005, the US Department of State estimated the cost of staying in Yaoundé at \$255 per day, in Douala, \$267, and in smaller towns, \$112.

⁴⁸FAMOUS CAMEROONIANS

Ahmadou Ahidjo (1924–89) was president of Cameroon from 1960 until 1982. Paul Biya (b.1933), after having served as prime minister since 1975, became president in 1982. William-Aurélien Eteki Mboumoua (b.1933) was OAU secretary-general during 1974–78 and foreign minister of Cameroon during 1984–87. The best-known literary figures are the novelists Ferdinand Oyono (b.1928) and Mongo Beti (1932–2001).

⁴⁹DEPENDENCIES

Cameroon has no territories or colonies.

⁵⁰BIBLIOGRAPHY

Austen, Ralph A. *Middlemen of the Cameroons Rivers: the Duala and Their Hinterland, c.1600–c.1960.* New York: Cambridge University Press, 1999.

DeLancey, Mark W. and Mark Dike DeLancey. *Historical Dictionary of the Republic of Cameroon*. 3rd ed. Lanham, Md.: Scarecrow Press, 2000.

——. Historical Dictionary of the Republic of Cameroon. [computer file] Boulder, Colo.: netLibrary, Inc., 2000.

Frings, Viviane. Kingdom on Mount Cameroon: Studies in the History of the Cameroon Coast, 1500–1970. Providence, R.I.: Berghahn Books, 1996.

Goheen, Miriam. Men Own the Fields, Women Own the Crops: Gender and Power in the Cameroon Grassfields. Madison: University of Wisconsin Press, 1996.

Zeilig, Leo and David Seddon. *A Political and Economic Dictionary of Africa*. Philadelphia: Routledge/Taylor and Francis, 2005.





CAPE VERDE

Republic of Cape Verde República de Cabo Verde

CAPITAL: Praia

FLAG: The flag consists of two white horizontal stripes above and below a red horizontal stripe in the lower half of a blue field. A circle of ten gold stars (representing major islands) is centered around the red stripe on the hoist side.

ANTHEM: É Patria Amada (This Is Our Beloved Country).

MONETARY UNIT: The Cape Verde escudo (CVE) is a paper currency of 100 centavos. There are coins of 20 and 50 centavos and 1, 2½, 10, 20, and 50 Cape Verde escudos, and notes of 100, 500, and 1,000 Cape Verde escudos. CVE1 = \$0.01238 (or \$1 = CVE80.78) as of 2005.

WEIGHTS AND MEASURES: The metric system is used.

HOLIDAYS: New Year's Day, 1 January; National Heroes' Day, 20 January; Women's Day, 8 March; Labor Day, 1 May; Children's Day, 1 June; Independence Day, 5 July; Assumption, 15 August; Day of the Nation, 12 September; All Saints' Day, 1 November; Immaculate Conception, 8 December; Christmas Day, 25 December.

TIME: 10 AM = noon GMT.

¹LOCATION, SIZE, AND EXTENT

Cape Verde, containing an area of 4,033 sq km (1,557 sq mi), is situated in the Atlantic Ocean about 595 km (370 mi) west of Dakar, Senegal. Comparatively, the area occupied by Cape Verde is slightly larger than the state of Rhode Island. Extending 332 km (206 mi) se-nw and 299 km (186 mi) ne-sw, it consists of 10 islands and five islets, divided into a northern windward group (Barlavento)—Santo Antão, São Vicente, Santa Luzia (uninhabited), São Nicolau, Sal, Boa Vista, and two islets—and a southern leeward group (Sotavento)—Brava, Fogo, São Tiago, Maio, and three islets. The total coastline is 965 km (600 mi).

Cape Verde's capital city, Praia, is located on the southeastern coast of São Tiago Island.

²TOPOGRAPHY

The island chain is of volcanic origin. Fogo has the only active volcano, Pico do Cano (Mount Fogo), which reaches 2,829 m (9,281 ft) above sea level, the highest point in the nation. Peaks on Santo Antão and São Tiago reach 1,979 m (6,493 ft) and 1,392 m (4,567 ft), respectively. All but three of the islands are quite mountainous, with prominent cliffs and deep ravines. High ground and southwestern slopes support lush vegetation because of moisture condensation. Only four islands have year-round running streams. Mindelo on São Vicente is the principal port, but there are several other fine harbors.

³CLIMATE

A cold Atlantic current produces an arid atmosphere around the archipelago. There are two seasons: December–June is cool and dry, with temperatures at sea level averaging 21°C (70°F); July–November is warmer, with temperatures averaging 27°C (81°F). Although some rain comes during the latter season, rainfall is sparse

overall. Accumulations are generally around 13 cm (5 in) annually in the northern islands and 30 cm (12 in) in the south. The archipelago is subject to cyclical droughts; a devastating drought began in 1968 and was broken only briefly in 1975, 1978, 1984, and 1986.

⁴FLORA AND FAUNA

There are trees typical of both temperate and tropical climates, depending on elevation. The only native mammal is the long-eared bat.

⁵ENVIRONMENT

Much of the land used for raising crops or livestock is too arid or steep for these purposes, resulting in soil erosion. Drought contributes to Cape Verde's land problems along with cyclones, volcanic activity, and insect infestation. The intense demand for wood as fuel has led to the virtual elimination of native vegetation. By 1978, nearly all indigenous plants in farmed areas and within a half-day's walk of small villages had been removed. The land and water supply is adversely affected by insecticides, pesticides, and fertilization. In 2000, about 74% of the population had access to safe drinking water. A resource still almost untapped is an estimated 80–90 million cu m of underground water, but the investment required to exploit it would be very large in relation to Cape Verde's resources.

According to a 2006 report issued by the International Union for Conservation of Nature and Natural Resources (IUCN), the number of threatened species included 3 types of mammals, 4 species of birds, 14 species of fish, and 2 species of plants. Endangered species in Cape Verde included the Mediterranean monk seal, the northern bald ibis, the green sea turtle, and the hawksbill turtle.

⁶POPULATION

The population of Cape Verde in 2005 was estimated by the United Nations (UN) at 476,000, which placed it at number 161 in population among the 193 nations of the world. In 2005, approximately 6% of the population was over 65 years of age, with another 42% of the population under 15 years of age. There were 92 males for every 100 females in the country. According to the UN, the annual population growth rate for 2005–2010 was expected to be 2.3%, a rate the government viewed as too high. The government is focusing its concerns on adolescent fertility, since much of the country's reproductive health services are provided through foreign aid, which was declining significantly as of 2006. The projected population for the year 2025 was 692,000. The population density was 118 per sq km (306 per sq mi).

The UN estimated that 53% of the population lived in urban areas in 2005, and that urban areas were growing at an annual rate of 3.16%. The capital city, Praia, had a population of 107,000 in that year. Mindelo, on São Vicente, had the second-largest population after Praia.

⁷MIGRATION

Economic development has not kept pace with rapid population growth. This factor, in combination with the prolonged drought, has produced a sizable outflow of emigrants. By the early 1990s there were some 600,000 Cape Verdean emigrants in the United States, Europe, Latin America, and other African countries. Some 325,000 were in the United States alone—mostly in New England. Remittances to Cape Verde from emigrants enabled many of those who remained in the islands to survive the drought. In 1998, Cape Verde received some 2,000 refugees from Guinea-Bissau when violence erupted there. Of these, about 1,500 left for other countries. At the end of 1998, some 500 refugees remained at two refugee centers, Trinidad and San Jorginho. Between May and August 1999, 500 refugees returned to Guinea Bissau. In 2002 Cape Verdean remittances were an estimated \$72 million, or about 13% of GDP. In 2005, the estimated net migration rate for Cape Verde was -11.99 migrants per 1,000 population.

⁸ETHNIC GROUPS

About 71% of the inhabitants of Cape Verde are Creole, descendants of Portuguese colonists and their African slaves, who came, most often, from what is today Guinea-Bissau. Another 28% of the inhabitants are entirely African. There is a small minority (1–2%) of Europeans on the islands.

⁹LANGUAGES

Portuguese is the official language, but Crioulo, an archaic Portuguese dialect with a pronunciation that reveals African influences, is the spoken language of Cape Verde.

¹⁰RELIGIONS

About 85% of the population of Cape Verde are nominally Roman Catholic. Protestant churches account for a small percentage with the largest denomination being the Church of the Nazarene. Other denominations include the Seventh-Day Adventists, the Church of Jesus Christ of Latter-Day Saints, Assemblies of God, the Universal Church of the Kingdom of God, and various

Pentecostal and evangelical groups. There are also small groups of Muslims and Baha'is. Several African traditional religions are practiced, especially on São Tiago, with some traditional elements infused in other religions. Though there is no state religion, the Catholic Church seems to enjoy a somewhat privileged status, including officially observed religious holidays. The constitutional right of freedom of religion is generally respected in practice. All associations, religious and secular, must register with the Ministry of Justice in accordance with the Law of Associations.

¹¹TRANSPORTATION

There are about 1,350 km (840 mi) of roadway on the islands, of which some 1,053 km (655 mi) were paved in 2002. In 1997, Cape Verde had 30 vehicles per 1,000 population. Commercial transportation is largely by coastal craft and domestic airlines. The ports of Mindelo on São Vicente and Porto Novo on Santo Antão are important as international fueling stops. The state-owned Companhia Nacional de Navigacao runs an interisland ferry service. As of 2005, the merchant fleet of Cape Verde consisted of five ships of 1,000 GRT or over, totaling 5,395 GRT. In November 1990, the IBRD announced the complete rehabilitation of two deepwater berths at Praia Port, which can now provide modern cargo handling techniques.

In 1975, the international airport on Sal was renamed the Amilcar Cabral International Airport, in honor of the former nationalist leader of the African Party for the Independence of Guinea-Bissau and Cape Verde. It is an important refueling point on many African flights with the second longest runway in Africa. In 2001, 242,800 passengers embarked or disembarked at Amilcar Cabral. There are smaller airports on seven islands. In 2004 there were seven airports, with three reported to be nonoperational. In 2005, six of them had paved runways. A new airport is under construction in Praia and will accommodate mid-sized jet aircraft. The national airline is Air Transport of Cape Verde, which began service to Lisbon in 1985 and Boston in 1987.

¹²HISTORY

Parts of the Cape Verde Islands were probably discovered in about 1455 by António da Noli, a Genoese, who was in service to Prince Henry the Navigator of Portugal (Henrique o Navegador); the islands showed no signs of any previous human settlement, although new excavations in Sal Island might suggest earlier visitors. In 1462, São Tiago was the first island to receive permanent settlers. Plantation agriculture was established by the Portuguese community and worked by African slaves, who were brought in from the nearby Upper Guinea coast. There was a population of slaves, and free Africans and a population of Crioulos on the islands from this early period, and they retain strong, but complex cultural ties with the African mainland.

The islands produced trade goods; especially important were cattle, cotton cloths (*panos*) made by slave women, and rum (*grog*). These goods were used to purchase slaves and consumer items from slavers trading in the African interior as well as engage in the slave trade to the New World. The economy of the islands suffered from colonial restrictions on the production of potentially competitive export commodities, as well as from cyclical drought. Between 1747 and 1960, an estimated 250,000 Cape Verdeans died of famine.

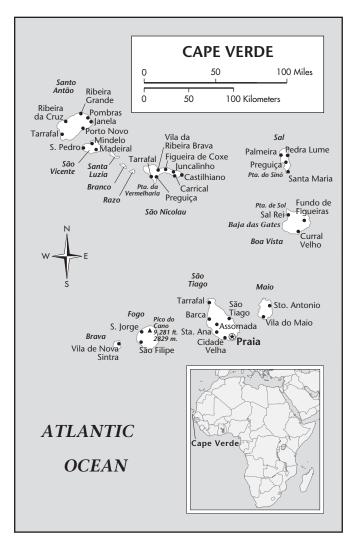
The phase out of the Atlantic slave trade and the abolition of slavery in the Portuguese Empire, coupled with an 1886 law providing for the settlement of former Cape Verde slaves on open lands, brought the end of Cape Verde's importance as a slave-trading center. The islands' historical role as a port of call (prior to the building of the Suez Canal) became important again in the mid-20th century, when they were used by Portuguese troops as a transit area for their African counter-insurgency campaigns. For five centuries, the Portuguese were strong enough to keep the archipelago as a colony until the African Party for the Independence of Guinea-Bissau and Cape Verde (Partido Africano da Independência da Guiné e Cabo Verde—PAIGC) took power on 5 July 1975. This Cape Verdean-led movement was engaged in 11 years of armed struggle in Guinea-Bissau (1963-1974) until this precipitated a military coup in Portugal in April 1974. In turn this resulted in Portuguese decolonization in Africa, and an independence agreement was signed between Portuguese and PAIGC representatives on 30 December 1974, leading to the establishment of the two linked, but independent republics: the Republic of Guinea-Bissau on 24 September 1974 and the Republic of Cape Verde on 5 July 1975.

Cape Verde and Guinea-Bissau—where Luís de Almeida Cabral, a Cape Verdean, was president—were politically unified until a military coup in Guinea-Bissau toppled Cabral in November 1980. The Cape Verde wing of PAIGC subsequently broke its links with the mainland and temporarily abandoned the goal of unification and became known as the African Party for the Independence of Cape Verde (PAICV), dropping the G representing Guiné (the Portuguese designation for Guinea-Bissau). Diplomatic relations with Guinea-Bissau, severed at the time of the coup, were resumed in June 1982.

After 15 years of single-party rule by the African Party for the Independence of Cape Verde (PAICV), dissidents agitated to legalize an opposition party in 1990. A hastily assembled opposition coalition, the Movement for Democracy (MPD), won the 13 January 1991 parliamentary elections with 68% of the votes and 56 out of 79 seats in the National Assembly. In February, an independent candidate, António Mascarenhas Monteiro, defeated the incumbent, Aristides Pereira, for the presidency with 72.6% of the vote. The governmental transition went smoothly and without violence. President Mascarenhas cooperated with the prime minister, Dr. Carlos Wahnon de Carvalho Veiga, and his party (MPD), who formed the government.

In 1992, the new constitution came into force, and the government began to privatize state-run industries. In 1994, during an MPD party conference, two leading politicians split with the party and formed the Party for Democratic Convergence (PCD). Legislative elections were again held in 1995, with the MPD winning 50 of the 72 seats (the assembly had been shrunk since the 1991 balloting). The PAICV won 21 seats and the PCD won one seat. On 18 February 1996, Monteiro was reelected to the presidency, and Veiga retained his post as prime minister.

On 11 and 25 February 2001, Pedro Pires (PAICV) was very narrowly elected president, and inaugurated on 22 March 2001. On 8 December 2005, president of the Parliament Aristides Raimundo Lima became acting president per a constitutional requirement that Pedro Pires suspend his duties of office while he ran in the 2006 election; Pires won reelection in February 2006.



LOCATION: 14°48′ to 17°12′ n; 22°40′ to 25°22′ w. TERRITORIAL SEA LIMIT: 12 miles.

In 2001, Pires was elected president with 49.43% of the vote to 49.42% of the vote for Carlos Veiga of the MPD; by 2006, support for Pires had increased, to 51.2% to 48.8% for Veiga. The next presidential election was scheduled for February 2011. José Maria Pereira Neves has been prime minister since 1 February 2001; in January 2006 elections, PAICV won 52.3% and 41 seats to MPD's 44% and 29 seats. The next parliamentary election was scheduled for January 2011 with the main contenders again being the PAICV and the MPD.

¹³GOVERNMENT

According to the 1980 constitution—the nation's first—the Republic of Cape Verde was a one-party state, under the guidance of the PAIGC; this party was replaced by the African Party for the Independence of Cape Verde (Partido Africano da Indepêndencia do Cabo Verde—PAICV) in January 1981, after the coup in Guinea-Bissau. The secretary-general of the PAICV and president of the republic, Aristides Maria Pereira, was elected to national office by the People's Assembly, the national legislative body. He was elected to a second five-year term in January 1986. He was

replaced in a popular election on 17 February 1991, by President Monteiro.

The prime minister, who heads the government, is nominated by the Assembly, and appointed by the president. The Council of Ministers is appointed by the president on the recommendation of the prime minister. Presently, the unicameral National Assembly or Assembleia Nacional consists of 72 seats with members elected by popular vote to serve five-year terms.

The constitution was amended on 28 September 1990 to legalize opposition parties and revised again in 1992. It underwent a major revision on 23 November 1995, substantially increasing the powers of the president, and a further revision in 1999, to create the position of national ombudsman (Provedor de Justiça). It guarantees human rights and includes the principle of the separation of powers, a market-based economy, and individual rights and liberties. Multiparty democracy has peacefully prevailed ever since.

¹⁴POLITICAL PARTIES

The African Party for the Independence of Cape Verde (Partido Africano da Independência do Cabo Verde—PAICV) was the sole legal political party from 1975 until 1990. On 28 September 1990, the constitution was amended to legalize opposition parties. In the parliamentary elections held 13 January 1991, the PAICV was defeated by the Movement for Democracy (MPD), which garnered 68% of the vote. Through the 1990s and into the early 21st century, PAICV was the opposition in the National Assembly. In 1993 and 1994, divisions within the MPD led to the resignation of key members and the emergence of a new party, the Party for Democratic Convergence (PCD). In the 1995 legislative elections, the MPD won 50 seats; the PAICV, 21; and the PCD, 1. Assembly elections were held 22 January 2006 with the PAICV strengthening its position, obtaining 52.3%, the MPD 44%, and the Democratic and Independent Cape Verdean Union (União Caboverdeano Independênte e Democrática-UCID), 2.7%. The number of seats held by party was PAICV 49, MPD 29, and other 2. The next parliamentary election was scheduled for January 2011.

¹⁵LOCAL GOVERNMENT

The islands are divided into 17 districts (conçelhos) and 31 freguesias, which are subdivisions of conçelhos. The conçelhos are: São Nicolau, Sal, Boa Vista, Maio, Brava, São Vicente, Praia, Tarrafal, Santa Cruz, Santa Catarina, Ribeira Grande, Porto Novo, Paúl, Calheta, Mosteiros, São Domingos, and São Filipe. There are local elections for the officials of these administrative units.

¹⁶JUDICIAL SYSTEM

In the colonial period, Cape Verde was subject to the Portuguese civil and criminal codes. Most provisions of these codes remain in effect. A Supreme Tribunal of Justice hears appeals from subregional and regional tribunals. Informal popular tribunals serve as courts of the first instance for minor disputes.

The 1992 constitution provides for a judiciary independent from the executive branch. The Supreme Tribunal (Court) of Justice has a minimum of five members, one appointed by the president, one appointed by the National Assembly, and three appointed by the Supreme Council of Magistrates. The Ministry of Justice and Labor appoints local judges.

Criminal defendants are presumed innocent and have the right to counsel, to public, nonjury trial, and to appeal.

¹⁷ARMED FORCES

Active armed forces personnel numbered 1,200 in 2005. Of these, 1,000 were in the Army which consisted of two battalions. The Coast Guard, which numbered an estimated 100 personnel, had two patrol boats. The Air Force had up to 100 personnel, but had no combat aircraft. The military budget totaled \$6.8 million in 2005.

¹⁸INTERNATIONAL COOPERATION

On 16 September 1975, the Republic of Cape Verde was admitted to the United Nations. It belongs to the ECA and several nonregional specialized agencies. It is also a member of the African Development Bank, the ACP Group, ECOWAS, G-77, the African Union, the New Partnership for Africa's Development (NEPAD), and the Alliance of Small Island States (AOSIS). Cape Verde is an observer in the WTO and part of the Nonaligned Movement. In environmental cooperation, Cape Verde is part of the Basel Convention, the Convention on Biological Diversity, the London Convention, the Montréal Protocol, and the UN Conventions on the Law of the Sea, Climate Change, and Desertification.

¹⁹ECONOMY

Commerce, transport, and public services accounted for 72% of GDP in 2001. Tourism was regarded as one of the most important growth sectors for the islands, along with transportation infrastructure. Construction was also thriving in the early 2000s. Only 11% of the GDP was accounted for by agriculture and fishing in 2001, which supplies the country's export market. Tuna and lobster are the main fishing products. Bananas, maize, and beans are key crops, with cassava, sweet potatoes, coconuts, dates, and sugar cane also produced on small, low-technology farms for domestic consumption. Cape Verde is drought-prone, and less than 10% of food requirements are met by local producers. Salt, *pozzolana* (a volcanic rock used in cement production), and limestone are mineral resources.

Remittances from Cape Verdeans living abroad supplemented GDP by more than 20% in 2002. The government established tax incentives to attract emigrants' investment in Cape Verdean enterprises. Total debt in 2001 amounted to almost half of the country's annual GDP. Cape Verde runs a high trade deficit.

Perhaps Cape Verde's most important asset is its strategic economic location. It is an important refueling location for international air (Amilcar Cabral International Airport on the island of Sal) and ocean traffic (at the port of Porto Grande, at Mindelo on São Vicente Island). In 1997, a four-year World Bank-sponsored project designed to upgrade the port facilities at Porto Grande was completed. Two new ports were also built on the islands of Maio and Boa Vista.

The government aimed to develop the private sector, liberalize trade, and attract foreign investment in 2003. Political stability and transparency have helped Cape Verde's economic development. The World Bank in 2002 funded a study of the potential of Cape Verde's light industrial manufacturing sector.

²⁰INCOME

The US Central Intelligence Agency (CIA) reports that in 2005 Cape Verde's gross domestic product (GDP) was estimated at \$3.0 billion. The CIA defines GDP as the value of all final goods and services produced within a nation in a given year and computed on the basis of purchasing power parity (PPP) rather than value as measured on the basis of the rate of exchange based on current dollars. The per capita GDP was estimated at \$6,200. The annual growth rate of GDP was estimated at 5.5%. The average inflation rate in 2005 was 1.8%. It was estimated that agriculture accounted for 12.1% of GDP, industry 21.9%, and services 66%.

According to the World Bank, in 2003 remittances from citizens working abroad totaled \$92 million or about \$196 per capita and accounted for approximately 11.5% of GDP.

It was estimated that in 2000 about 30% of the population had incomes below the poverty line.

²¹LABOR

The unemployment rate stood at an estimated 21% in 2001. There is no data on the size of Cape Verde's labor force or its occupational breakdown.

All workers are free to form and join unions of their choosing without interference from the government. About 22% of the country's workforce was unionized. The government generally respects the worker's right to strike, but this right has been limited at times by the government if an emergency situation or essential services might be affected.

The law sets the minimum work age at 16, but child labor is a problem. Minors under the minimum age cannot work at night, over seven hours per day, or in places that produce toxic products. However, enforcement by the government is rare.

Although there is no established minimum wage for the private sector, most private employers pay their workers what an entry-level government official would make, approximately \$146 per month in 2005. However this is inadequate to support a family and most workers rely upon extended family help or second jobs. The legal workweek is limited to 44 hours for adults, with 12 consecutive hours per week for rest and premium rates of pay for overtime. Larger employers generally respect this restriction, but agricultural and domestic laborers work longer hours.

²²AGRICULTURE

The most widespread agricultural activity of the islands is gardening for domestic consumption. Garden crops include corn, cassava, sweet potatoes, and bananas. Only about 11.2% of the land area is suitable for crop production. Frequent droughts often exacerbate an ongoing water shortage. Agriculture employed about 21% of the active population and contributed 15% to GDP in 2003. Estimated 2004 production figures were sugarcane, 14,000 tons; corn, 14,000 tons; bananas, 6,000 tons; coconuts, 5,000 tons; mangoes, 4,500 tons; cassava, 3,000 tons; and potatoes, 3,500 tons. Only the islands of São Tiago, São Vicente, São Nicolau, and Santo Antão have conditions suitable for raising cash crops. Bananas, the only agricultural export, are grown on irrigated land. Sugarcane, another cash crop, is used on the islands to produce rum.

Agriculture has been the focus of development aid programs since the 1960s, but progress has been frustrated by drought, lo-

custs, overgrazing, and archaic cultivation methods. Approximately 85–90% of food needs are met by imports; agricultural imports had a value of \$112.8 million in 2004.

The PAIGC nationalized a few large-scale irrigated agricultural operations and began a program of land reform and cooperative agriculture; sharecropping was abolished. During 1976–80, 7,200 rainwater dikes were built. Torrential rains in 1984 destroyed much of this work, but by 1986, 17,000 dikes and 25,000 stone retaining walls had been completed. There has been little land redistribution, despite a 1982 law distributing farms over five hectares (12.5 acres)—1 hectare (2.5 acres) if irrigated—among the tenants if the land is not directly farmed by the owners.

²³ANIMAL HUSBANDRY

Periodic droughts have significantly lowered the capacity of the islands to pasture livestock. In 2004 there were an estimated 205,000 pigs, 112,500 goats, 22,500 head of cattle, 14,500 asses, 9,500 sheep, and 1,850 mules. Total meat production in 2004 was 8,554 tons (up from 5,000 tons in 1996), with pork accounting for over 80%.

²⁴FISHING

The cold Canaries current, running adjacent to the islands, is an ideal environment for many kinds of marketable fish, and the fishing and fish-processing industries in the islands offer the best potential for expansion. São Vicente and Brava each have processing plants, and a fish-freezing plant was opened at Mindelo in 1991. The total catch in 2003 was 8,721 tons, entirely from marine fishing. Maritime resources are under-exploited; of the estimated 50,000 tons of fish, lobster, and other marine products available for harvest, only some 1,500 tons of marine products reach the market annually, either for domestic consumption or export.

²⁵FORESTRY

Forests on the island have been cut down for fuel, and the drought damaged many wooded areas. Large-scale reforestation is under way as part of a program of water-resource development. There are about 1,000 hectares (2,470 acres) of forest plantations. A total of 4.3 million trees were planted during 1978–83. Roundwood production in 2003 was 2,000 cu m.

²⁶MINING

Mining's contribution to Cape Verde's economy was minimal, and the geological potential of the islands remained largely unexplored. Pozzolana (a volcanic rock used in pulverized form in the manufacture of hydraulic cement) from four mines on Santo Antão and salt were the only minerals exploited commercially, salt being a leading industry. In 2004, around 1,600 metric tons of salt was produced. Sal and Boa Vista had sea-salt refineries and deposits of calcareous rocks, used in paving, building ornaments, and tile production. There were also deposits of kaolin, clay, gypsum, and basalt.

²⁷ENERGY AND POWER

In 2001, the islands produced and consumed 0.04 billion kWh of electricity, entirely from thermal sources. Installed capacity totaled about 0.007 GW as of 1 January 2001. Electra, the public electricity utility, maintains thermal power plants on Praia, Min-

delo, and Sal; local councils operate 12 rural power plants. Ten wind generators of 30 kW each were in operation on Mindelo in 1991. Because Cape Verde has no known crude oil reserves, or oil refining capacity as of 1 January 2003, the country must import all of its petroleum products. In 2002, petroleum imports and consumption both totaled 8,870 barrels per day. The country has no known production or consumption of natural gas, as of 2001, and as of 1 January 2003, there are no known natural gas reserves

²⁸INDUSTRY

After 1993, the industrial sector in Cape Verde was born, with garment and shoe production factories. Industry accounted for about 18% of GDP in 2000 and dipped to 17% in 2001. Besides the salt refining, Cape Verdean manufactures include frozen and canned fish, tobacco, bread and biscuits, and soft drinks. Rum is produced from locally grown sugarcane. The government announced in 2002 that it was launching an initiative to increase investment in infrastructure, which will aid the construction industry. The African Development Bank granted Cape Verde a \$3.3 million loan to finance its economic reform programs that year, including privatizing industries. Also in 2002, the government announced that an Italian company was going to undertake oil exploration on the island of Santo Antão.

²⁹SCIENCE AND TECHNOLOGY

No information is available.

³⁰DOMESTIC TRADE

As of 2003, over 70% of the economy was based on the service sector, with commerce, transportation, and public services as the strongest segments. However, the majority of the workforce lives and works in the rural sector employed in agriculture or fishing, which accounted for only about 10% of the GDP in early 2003. Most consumer goods are imported and sold or distributed in the major centers of Praia and Mindelo by EMPA, a state wholesale-retail company that controls the prices of many basic consumer goods. Nearly 20% of the GDP is supported by remittances from expatriates.

The GDP growth rate has fluctuated modestly in recent years. In 1993 the GDP was put at \$ 410 million growing at 3.5% per year, or about \$1,000 per capita. By 1995 it had risen further to \$1,569, which is certainly low by European standards, but is likely the highest for West Africa. Eleven years later, in 2004 it dipped to 3.3% per year, with inflation at 4 % or about \$1,770 per capita. Data for 2005 again put the GDP growth rate at 3.4% annually. Despite the increase in per capita income, the effects of inflation substantially curbed the buying power and the level of unemployment is put at about 30% of the work force. Another measure of this predicament is that cell phone usage is expanding rapidly relative to neighboring Africa, but it is far from the density one finds in Europe. Also indicative of this problematic economy is that the majority of Cape Verde's population can be classified as rural, but the low yield and subsistence agriculture contributes only 20% of the GDP.

Since 1991, the government has pursued economic policies that promote privatization and a market economy. In particular, the government seeks ways to encourage foreign investment and to expand the important tourist sector.

Principal Trading Partners - Cape Verde (2001)

(In millions of US dollars)

Country	Exports	Imports	Balance
World	9.8	247.8	-238.0
Portugal	7.7	113.5	-105.8
United States	1.7	8.0	-6.3
Senegal	0.1	0.9	-0.8
Germany	0.1	7.8	-7.7
Mauritania	0.1		0.1

(...) data not available or not significant.

SOURCE: 2003 International Trade Statistics Yearbook, New York: United Nations, 2004.

Business hours for banking, government, and industry are 8 AM to 12 noon and 2 PM to 6 PM. Commercial/retail hours are generally from 8 AM to 12:30 PM and 3 PM to 7 PM. Some establishments are open on Saturdays from 9 AM to 1 PM.

³¹FOREIGN TRADE

Cape Verde has been increasingly dependent upon imports, especially foodstuffs and manufactured goods, a situation that has led to a severe trade imbalance. Chronic drought exacerbates the problem. About 90% of food had to be imported in 1999. In 2002 Cape Verdean exports were \$218 million. Imports to Cape Verde rose from \$173 million in 1992 to \$237 million 2000.

Major commodity export items were traditionally bananas, fish, and now also include garments and shoes. Cape Verde's fishing resources were estimated to contain a potential of 43,000 to 50,000 tons per year, but only one-third of these resources were utilized in 1999. Other exports include transport containers, shoes, and garments. About half of Cape Verde's trade was done with Portugal in 1999.

(In millions of US dollars)			
Current Account		-77.3	
Balance on goods	-291.1		
Imports	-344.0		
Exports	52.8		
Balance on services	20.8		
Balance on income	-16.7		
Current transfers	209.7		
Capital Account		21.1	
Financial Account		5.6	
Direct investment abroad			
Direct investment in Cape Verde	14.8		
Portfolio investment assets			
Portfolio investment liabilities			
Financial derivatives			
Other investment assets	-7.2		
Other investment liabilities	-2.0		
Net Errors and Omissions		-5.4	
Reserves and Related Items		56.0	
() data not available or not significant.			

³²BALANCE OF PAYMENTS

Cape Verde's massive annual trade deficit is only partially offset by remittances from Cape Verdeans employed abroad. Annual payment deficits were substantial and could be met only through foreign assistance. The average import growth rate between 1990 and 1995 was 14%, compared to a GDP growth rate of 4%. Debt in 2000 reached \$301 million. Due to foreign investment, largely in free-zone enterprises, exports rose during the 1990s and early 2000s. In 1992, banana, lobster, and fresh and frozen fish accounted for 92% of the country's exports, led by banana exports. In contrast, in 1999, shoe parts, shoes, and garments accounted for 76% of exports, led by shoe exports.

The US Central Intelligence Agency (CIA) reported that in 2001 the purchasing power parity of Cape Verde's exports was \$273 million while imports totaled \$218 million resulting in a trade surplus of \$55 million. In 1999, the International Monetary Fund (IMF) reported that Cape Verde had exports of goods totaling \$26 million, and imports totaling \$241 million. By 2001 the value of exports had risen modestly to \$27.3 million, and the value of imports had decline to \$218 million. The services credit totaled \$106 million and debit \$117 million.

33BANKING AND SECURITIES

The Banco de Cabo Verde (BCV, Bank of Cape Verde) was the central bank before 1993, also acting as a commercial and development bank. This organization was supplemented by the Caixa Economica de Cabo Verde (CECV), a savings bank. Liberalization in September 1993 caused the division of the BCV into a central bank, which was privatized in 1999, and a commercial bank called the Commercial Bank of the Atlantic (BCA), which is still majority-state owned. In March 1993, the financial market was opened for private and foreign banks, as long as at least 50% of the workers were Cape Verdean nationals.

In 1999, four Portuguese banks opened offices in Cape Verde: Totta and Acores, Caixa Geral de Depositos, Banco Nacional Ultramarino (BNU), and Banco Mello. The first totally private bank opened in 1999, the Banco Interatlantico.

The International Monetary Fund reports that in 2001, currency and demand deposits—an aggregate commonly known as M1—were equal to \$170.0 million. In that same year, M2—an aggregate equal to M1 plus savings deposits, small time deposits, and money market mutual funds—was \$363.4 million.

In early October 1996, the Ministry of Economic Coordination held a conference in Praia to consider opening a stock exchange. With the help of GARSEE, a World Bank institution, the Capital Markets Implementation Committee was created (Comissão Instaladora do Mercado de Capitáis). The committee established the first stock exchange in March 1999 in Praia. The president of the Lisbon Stock Exchange, José Lemos, assisted GARSEE with the \$500,000 project. Operations were not expected to begin until the end of 1999.

³⁴INSURANCE

There are two insurance companies in Cape Verde.

³⁵PUBLIC FINANCE

About 44% of the 1998 Cape Verdean budget of \$229 million was allocated to economic reforms (continued privatization), and natural resource, infrastructure, and social development. The government has supported market-oriented policies since about 1991, trying to attract foreign investment.

The US Central Intelligence Agency (CIA) estimated that in 2005 Cape Verde's central government took in revenues of approximately \$328.1 million and had expenditures of \$393.1 million. Revenues minus expenditures totaled approximately -\$65 million. Total external debt was \$325 million.

³⁶TAXATION

There are substantial tax incentives for foreign investors in Cape Verde. There is a consumption tax on nonpriority goods, ranging between 5% and 60% for hard liquor. In 2003, a 15% value added tax (VAT) was introduced.

³⁷CUSTOMS AND DUTIES

Cape Verde is a member of the Economic Community of West African States (ECOWAS). In 1991, import tariffs were organized into a system of 10 ad valorem rates ranging between 5% and 50%. There is a customs tax of 7% and a consumption tax on luxury items ranging from 5–60%. There are no export controls. The import of narcotics is prohibited and pharmaceuticals can only be imported by the government.

³⁸FOREIGN INVESTMENT

Prior to 5 July 1975, Portuguese corporations were the principal investors in the islands. On that date, foreign corporate landholdings were nationalized by the government. During the 1990s, the shipbuilding and repair yard at Mindelo was jointly owned by the government and Portuguese investors; the fish-freezing plant was jointly owned by the government and Dutch investors; and the clothing factory by the government and 107 Cape Verdean nationals living abroad. Private enterprise is now encouraged by the government and has been a major objective of the on-going privatization effort. In 1993, to further encourage investment by Cape Verdean emigrants, the government created favorable tax conditions for such investors. A 100% tax exemption was granted to the first five years of a foreign exportation operation. After five years, a foreign-owned exportation company must pay a 10% tax, which after 10 years was capped at 15%. Foreign-owned industrial endeavors received an exemption for the first three years of operation, with progressively higher customs duties afterwards (25%, 50%, and 75%). The tourism and fishing industries were also granted tax breaks. By the mid-1990s, most sectors of the economy were open to foreign investment, with highest priority given to light manufacturing, tourism, and fishing.

In 1997, the inflow of foreign direct investment (FDI) was \$11.6 million and fell to \$8 million in 1998. However, the increase in privatization sales increased FDI flow to record levels of \$53.3 million and \$21.2 million, in 1999 and 2000, respectively. The economic slowdown in 2001 combined with the worldwide decline

in FDI flows and tourism helped bring Cape Verde's FDI to a reported \$700,000.

Most FDI has been in tourism (54%), with manufacturing accounting for 15.5% of FDI. The main sources have been Italy, Portugal, Spain (Canary Islands), and Hong Kong.

Cape Verde launched a stock exchange in 1999, but it has never been operative. Aside from the endlessly unfavorable balance of payments, the Cape Verdean economic and political systems must be regarded as relatively stable.

³⁹ECONOMIC DEVELOPMENT

The development plan adopted in 1991 sought to transform Cape Verde into an open-market style economy. The development priorities include the promotion of the service-sector industries such as tourism, fishing, maritime services, and transshipping. The problems of persistent drought and water shortage offer strong negative features for economic growth.

Travel and tourism is now one of the most significant parts of the Cape Verdean economy. In 2005 this accounted for 20% of the GDP, generating \$373.2 million and growing at 5.8% per year, or much higher than any other economic sector. By 2015 it is projected to be \$646 million. In other terms, by 2005, this sector alone accounts for 11,201 direct jobs and 19,282 indirect jobs or 10.2% of all jobs in Cape Verde

In 1994, the government announced a five-year plan to develop the fishing industry, focusing mostly on lobster and tuna. A free-trade port was projected, and offshore banking was planned. In 1997, the government adopted a four-year development plan that focused on debt management and sustainable development. Cape Verde entered into an \$11 million three-year Poverty Reduction and Growth Facility (PRGF) Arrangement with the International Monetary Fund (IMF) in April 2002. Economic growth and international reserves increased in 2002, and inflation fell. The fiscal deficit was lower than expected, the balance of payments was stronger, and investment increased. The government that came into office in 2001 focused on implementing tight monetary policies and improving the social and economic infrastructure. A new tax package was scheduled to be implemented in 2003.

⁴⁰SOCIAL DEVELOPMENT

Old age, disability, and survivorship pensions are provided for employed persons with a special system for public employees. The system is funded with contributions from the insured person as well as the employer. Cash and medical benefits are provided for sickness, maternity, and work injury. Company managers, shareholders, and owners are excluded from work injury coverage. Family allowances are payable to low income families with children under the age of 14.

The constitution bans sex discrimination, although social discrimination and violence against women persist. The penal code was amended to broaden the definition of sexual abuse and increase penalties. Domestic violence against women is commonplace and societal values discourage reporting these criminal offenses. Discrimination in the workplace continues in hiring, pay, and promotion. Women are often unaware of their rights and suffer unjust treatment in inheritance, family, and custody issues. In

2004 there were active women's organizations working to address these issues.

The government and nongovernmental organizations have been working to highlight the problems of child abuse and abandoned children. Human rights are generally respected by the Cape Verde authorities although there have been some reports of abuses by police.

⁴¹HEALTH

Malnutrition (exacerbated by prolonged drought), influenza, and malaria are the major health problems in Cape Verde. The Portuguese government carried out a program of smallpox, yellow fever, and tuberculosis prevention throughout the 1960s. In the 1990s there were 1.5 hospital beds per 1,000 people. In 2000 there were 0.2 physicians, 0.6 nurses, and 0.02 dentists per 1,000 people.

The average life expectancy in 2005 was 70.45 years. The infant mortality rate was 47.77 per 1,000 live births in that year. It was estimated that 83% of children had been vaccinated against measles. The HIV/AIDS prevalence was 0.04 per 100 adults in 2003. As of 2004, there were approximately 775 people living with HIV/AIDS in the country. There were an estimated 225 deaths from AIDS in 2003.

⁴²HOUSING

Housing on the islands varies greatly, from the elegant, Mediterranean-style homes of Europeans and middle-class Cape Verdeans to the simple timber and mud-block houses of peasants. At last estimate, approximately 95% of all housing units were one-floor dwellings. External walls were mostly of stone and clay, stone and cement, or all stone. Water supply was delivered by pipes, wells, tanks and cisterns, and other sources. As of 2000, only about 76.7% of the population had access to safe drinking water. At least 54% did not have access to improved sanitation systems and 50% did not have access to electricity. About 15% of families were homeless. About 80% of all housing units were individual homes.

⁴³EDUCATION

In the pre-independence period, education in the country followed the Portuguese system. Education under the independent government has been patterned after the program of popular education carried out in the liberated areas of Guinea-Bissau. The program stresses universal literacy and primary skills, with advanced education geared toward agricultural and technical skills for production.

Primary education is compulsory and lasts for six years. Secondary education consists of six more years divided into three cycles of two years each. At the second and third cycles, students may choose to switch to a technical or vocational school program.

In 2001, about 55% of all children between the ages of three and five were enrolled in some type of preschool program. Primary school enrollment in 2003 was estimated at about 99% of age-eligible students. The same year, secondary school enrollment was about 58% of age-eligible students; 55% for boys and 61% for girls. It is estimated that about 96% of all students complete their primary education. The student-to-teacher ratio for primary school was at about 28:1 in 2003. The ratio for secondary school was about 24:1

The most prominent institute of higher learning is the Universidade Jean Piaget de Cabo Verde. There are also a number of technical schools. In 2001, there were about 2,000 students enrolled in tertiary education programs. The adult literacy rate for 2004 was estimated at about 75.7%, with 85.4% for men and 68% for women.

The primary administrative body is the Ministry of Education and Human Resources. As of 2003, public expenditure on education was estimated at 7.9% of GDP, or 17% of total government expenditures.

⁴⁴LIBRARIES AND MUSEUMS

The Library of the National Assembly in Praia has about 5,000 volumes. The National Library of Cape Verde and the Cape Verde National Historical Archives can both be found in Praia as well. The city also hosts a privately maintained technical and scientific library of 10,000 volumes. There is also a historical museum in the city.

⁴⁵MEDIA

In 2003, Cape Verde had 71,700 main line telephones with an additional 53,300 cellular phones in use throughout the country. In 2004, there were seven radio stations; six independent and one state owned. There were also three television stations; one state owned and two foreign owned. In 2002, there were about 100,000 radios and 15,000 television sets nationwide. Broadcasts are in Portuguese and Crioulo. There were approximately 20,400 Internet subscribers nationwide in 2003.

The only daily newspaper in 2005 was *Horizonte* (circulation figures unavailable). The government-run *Novo Jornal-Cabo Verde* (2002 circulation 5,000) is published twice per week. Other periodicals include the weekly *A Semana* (5,000) and *Boletim Informativo* (1,500).

The Constitution of Cape Verde provides for free expression, and the government is said to uphold this right generally. Government authorization is not needed to establish newspapers, other printed publications, or electronic media.

⁴⁶ORGANIZATIONS

Cooperative organizations in agriculture, marketing, and labor have been formed. The Chamber of Commerce, Industry, and Services is located at Praia and the Chamber of Commerce, Industry, Agriculture, and Services of the Barlavento is located on São Vincente. The Council of Free Labor Unions serves as a network for 14 unions. The National Union of Cape Verde Workers also represents about 14 unions.

Mass organizations for youth and women are generally tightly controlled by the government. The Scout Association of Cape Verde is an active youth organization. There are national chapters of the Red Cross Society, Caritas, and UNICEF. Some volunteer service organizations, such as the Lions Clubs International, are also present.

⁴⁷TOURISM, TRAVEL, AND RECREATION

Tourism is a potentially important source of revenue for the picturesque islands and has increased steadily since the mid-1980s. The number of hotels and other accommodations grew from 24 in 1985 to 40 in the early 1990s. In 1995 there were 1,436 hotel rooms, and in 2002 the number of hotel rooms rose again to 2,489 with 4,628 beds and an occupancy rate of 49%. There were 125,852 tourist arrivals that year. The average length of stay was five nights. The majority of visitors came from Italy and Portugal.

The ruins at Cidade Velha on São Tiago and the beaches at Baia das Gates on Boa Vista hold considerable tourist interest. The three-day festival of Bais das Gatas, known for its music, has gained international fame. Hiking, fishing, and water sports are also popular.

The US Department of State estimated the cost of staying in Praia at \$186 per day in 2005. On São Tiago, the average daily expenses were \$171.

⁴⁸FAMOUS CAPE VERDEANS

Aristides Maria Pereira (b.1923) was the cofounder, with Amilcar Cabral (1921–73), of the PAIGC. He became PAIGC secretary-general after Cabral's assassination. Pereira was the first president of the independent Republic of Cape Verde, a position he held until 1991. Luis de Almeida Cabral (b.1931), a brother of Amilcar, became the first president of Guinea-Bissau; after being ousted, he went into exile in Cuba. Antonio Mascarenhas Monteiro was president (1991–2001). He was succeeded by Pedro Verona Rodrigues Pires (b.1934). Cesaria Evora (b.1941) gained an international reputation as a blues singer in the 1990s.

⁴⁹DEPENDENCIES

The Republic of Cape Verde has no territories or colonies.

⁵⁰BIBLIOGRAPHY

Bigman, Laura. History and Hunger in West Africa: Food Production and Entitlement in Guinea-Bissau and Cape Verde. Westport, Conn.: Greenwood Press, 1993.

Broecke, Pieter van den. *Pieter van den Broecke's Journal of Voyages to Cape Verde, Guinea, and Angola, 1605–1612.* London: Hakluyt Society, 2000.

Dun and Bradstreet's Export Guide to Cape Verde. Parsippany, N.J.: Dun and Bradstreet, 1999.

Lobban, Richard. Cape Verde: Crioulo Colony to Independent Nation. Boulder, Colo.: Westview Press, 1995.

———, and Marlene Lopes. *Historical Dictionary of the Republic of Cape Verde*. 3rd ed. Metuchen, N.J.: Scarecrow Press, 1995.

Shaw, Caroline S. *Cape Verde*. Oxford, England; Santa Barbara, Calif.: Clio Press, 1991.

Zeilig, Leo and David Seddon. *A Political and Economic Dictionary of Africa*. Philadelphia: Routledge/Taylor and Francis, 2005.





CENTRAL AFRICAN REPUBLIC

République Centrafricaine

CAPITAL: Bangui

FLAG: The national flag consists of four horizontal stripes (blue, white, green, and yellow) divided at the center by a vertical red stripe. In the upper left corner is a yellow five-pointed star.

ANTHEM: La Renaissance (Rebirth).

MONETARY UNIT: The Communauté Financière Africaine franc (CFA Fr), which was originally pegged to the French franc, has been pegged to the euro since January 1999 with a rate of 655.957 CFA francs to 1 euro. The CFA franc is issued in coins of 1, 2, 5, 10, 25, 50, 100, and 500 CFA francs, and notes of 50, 100, 500, 1,000, 5,000, and 10,000 CFA francs. CFA Fr1 = \$0.00189 (or \$1 = CFA Fr528.28) as of 2005.

WEIGHTS AND MEASURES: The metric system is the legal standard.

HOLIDAYS: New Year's Day, 1 January; Anniversary of President Boganda's Death, 29 March; Labor Day, 1 May; National Day of Prayer, 30 June; Independence Day, 13 August; Assumption, 15 August; All Saints' Day, 1 November; Proclamation of the Republic, 28 November; National Day, 1 December; and Christmas, 25 December. Movable religious holidays include Easter Monday, Ascension, Pentecost Monday.

TIME: 1 PM = noon GMT.

¹LOCATION, SIZE, AND EXTENT

Located entirely within the tropical zone of Central Africa, the Central African Republic has an area of 622,984 sq km (240,535 sq mi), extending 1,437 km (893 mi) E-w and 772 km (480 mi) N-s. Comparatively, the area occupied by Central African Republic is slightly smaller than the state of Texas. Entirely landlocked, it is bordered on the north by Chad, on the east by Sudan, on the south by the Democratic Republic of Congo (DROC—the former Zaire) and the Republic of the Congo (ROC), and on the west by Cameroon, with a total boundary length of 5,203 km (3,233 mi). The Oubangui and Mbomou rivers form much of the southern border; the eastern border coincides with the divide between the watersheds of the Nile and the Zaire rivers. The Central African Republic capital city, Bangui, is located in the southwestern part of the country.

²TOPOGRAPHY

The land consists of an undulating plateau varying in altitude from 610 to 762 m (2,000–2,500 ft). Two important escarpments are evident: in the northwest is a high granite plateau (rising to 1,420 m/4,659 ft), which is related to the Adamawa Plateau of Cameroon; in the northeast the Bongos Range rises to 1,368 m (4,488 ft) and extends into Sudan.

Soils are complex; sands and clays are predominate, sometimes covered with a lateritic layer, over granite and quartz rocks. The land is well drained by two river systems: the Ubangi and its tributaries in the south, and the tributaries of the Chari and Logone rivers in the north.

³CLIMATE

The climate is tropical, with abundant rainfall of about 178 cm (70 in) annually in the south, decreasing to about 86 cm (30 in) in the

extreme northeast. There is one rainy season (December–March) and one long, hot, dry season (April–November). Temperatures at Bangui have an average minimum and maximum range from 21°C (70°F) to 34°C (93°F).

Flooding is common during the rainy season. An unusually heavy rainfall beginning in August 2005 caused severe flood damage to homes in Bakala, Grimari, Kouango, and Bambari. Damage to local farmland, particularly in Ouaka, posed the threat of famine to follow.

⁴FLORA AND FAUNA

The tropical rain forest in the southwest contains luxuriant plant growth, with some trees reaching a height of 46 m (150 ft). Toward the north, the forest gradually becomes less dense, with wider patches of grassland, and eventually gives way to the rolling hills of the savanna, interrupted by taller growths along riverbeds. Almost every animal of the tropics is found, including the elephant; its ivory was once a major source of wealth but has declined in economic importance. The southwest has a colorful variety of butterflies. As of 2002, there were at least 209 species of mammals, 168 species of birds, and over 3,600 species of plants throughout the country.

⁵ENVIRONMENT

The most significant environmental problems in the Central African Republic are desertification, water pollution, and the destruction of the nation's wildlife due to poaching and mismanagement. The encroachment of the desert on the country's agricultural and forest lands is due to deforestation and soil erosion. There are 13 national parks and wildlife reserves. About 8.7% of the total land area was protected in 2003. The Dzanga-Sangha nature reserve in the southwest protects the nation's last rain forest. The Manovo-

Gounda St. Floris National Park is a natural UNESCO World Heritage Site.

The Central African Republic has reported major losses in its elephant population. In 1979, it was disclosed that three-quarters of what had been the nation's elephant population at independence (40,000–80,000) had been killed so that the tusks could be sold for ivory. In the mid-1990s, it was estimated that 90% of the nation's elephant population had been eliminated over the previous 30 years, 85% since 1982. Elephant hunting is now banned.

According to a 2006 report issued by the International Union for Conservation of Nature and Natural Resources (IUCN), the number of threatened species included 11 types of mammals, 3 species of birds, 1 type of reptile, and 15 species of plants. Endangered species in the Central African Republic included the black rhinoceros and northern square-lipped rhinoceros.

⁶POPULATION

The population of Central African Republic in 2005 was estimated by the United Nations (UN) at 4,238,000, which placed it at number 120 in population among the 193 nations of the world. In 2005, approximately 4% of the population was over 65 years of age, with another 43% of the population under 15 years of age. There were 95 males for every 100 females in the country. According to the UN, the annual population rate of change for 2005–2010 was expected to be 1.7%, a rate the government viewed as satisfactory. The projected population for the year 2025 was 5,487,000. The population density was 7 per sq km (18 per sq mi), but large areas in the east are almost uninhabited.

The UN estimated that 41% of the population lived in urban areas in 2005, and that urban areas were growing at an annual rate of 2.81%. The capital city, Bangui, had a population of 698,000 in that year. Other cities and their estimated populations include Bouar (95,193), Bambari (87,464); and Berbérati (82,492).

The prevalence of HIV/AIDS has had a significant impact on the population of Central African Republic. The UN estimated that 12.9% of adults between the ages of 15–49 were living with HIV/AIDS in 2001; the number of AIDS orphans grew by more than 20,000 from 2001 to 2003. The AIDS epidemic causes higher death and infant mortality rates, and lowers life expectancy.

⁷MIGRATION

Both internal and external migration is mainly seasonal. As of 1999, there were 34,831 Sudanese refugees and 3,590 Chadians. Refugees from the Democratic Republic of the Congo (DROC) also arrived in the Central African Republic in January and July 1999. Many settled on their own; however, the government was attempting to relocate all to the Boubou refugee camp. Repatriation efforts began in 1999. Some 1,500 Chadians were ready to return home, and some 500 from the DROC had requested assistance to return to Kinshasa. In 2000, the total number of migrants was 59,000, of which 95% were refugees. In 2003, there were 200,000 internally displaced persons (IDP) within the country. In 2004, some 1,300 Central Africans sought asylum in Cameroon and France. In that same year 28,136 people sought refuge in the Central African Republic: 25,020 refugees, 2,748 asylum seekers

(some from Chad), and 368 returned refugees. The net migration rate for the country estimated for 2005 was zero.

⁸ETHNIC GROUPS

There are more than 80 ethnic groups, which are classified according to geographic location. The Baya (33% of the population) to the west and the Banda (27%) in the east central region are estimated to be the most numerous groups. In the savanna live the Mandjia, accounting for 13% of the population, the Sara, accounting for 10%, and the Mboum, accounting for 7%, each with several subgroups. In the forest region are the Pygmies (Binga) and some Bantu groups, including the Mbaka, who account for another 4% of the population. About 4% of the population are Yakoma. There were about 6,500 Europeans in 1998, including 3,600 French.

9LANGUAGES

Many languages and dialects are spoken, including Arabic, Hunsa, and Swahili, but Sangho, the language of a group living on the Ubangi River, is spoken by a majority and is the national language. French is the official language of government and is taught in the schools.

¹⁰RELIGIONS

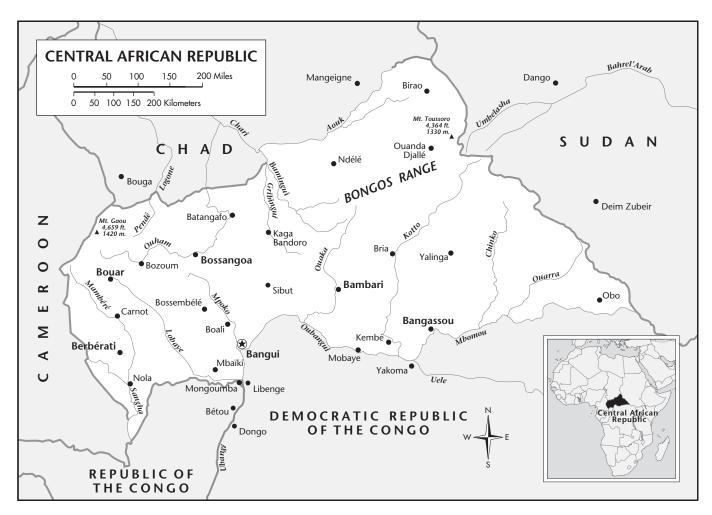
Though about 50% of the population are Christians, it is believed that most of these followers incorporate traditional indigenous elements into their faith practices. Catholic and Protestant missions are scattered throughout the territory. Islam is practiced primarily in the north. About 25% of the population are Protestant, another 25% are Roman Catholic, and 15% are Muslim. Traditional indigenous beliefs are practiced by about 35% of the population as a primary or exclusive belief system. Missionary groups within the country include Lutherans, Baptists, Grace Brethren, and Jehovah's Witnesses.

The constitution (suspended since 2003) provides for freedom of religion while prohibiting certain forms of religious fundamentalism. This prohibition is generally considered to be directed toward Muslim fundamentalists. Christian holidays are celebrated as national holidays. All religious groups must be registered through the Ministry of Interior. The Unification Church has been banned since the mid-1980s. The practice of witchcraft is considered a criminal offense, however, prosecution is generally made only in conjunction with other criminal activity, such as murder.

¹¹TRANSPORTATION

Transportation is limited to river, road, and air, with river transportation the most important for movement of freight. As of 2004, there were some 2,800 km (1,750 mi) of navigable waterways, which consisted mainly of the Sangha and Oubanqui rivers. The important Oubangui River route leads to the Zaire River port of Brazzaville, Republic of the Congo, where a rail line travels to the Atlantic port of Pointe-Noire. The Lobaye and several tributaries of the Chari and Logone rivers are partly navigable, but service is irregular during the dry season. The port of Kilongo (at Bangui) is the largest in the country. Both Kilongo and the port of Nola are being enlarged to accommodate steadily increasing maritime traffic.

In 2002, the country had 23,810 km (14,796 mi) of roads, of which only 429 km (267 mi) were paved. A rehabilitation project,



LOCATION: 2°13′ to 11°2′ n; 14°25′ to 27°26′ E. BOUNDARY LENGTHS: Chad, 1,199 kilometers (745 miles); Sudan, 1,167 kilometers (725 miles); Democratic Republic of the Congo, 1,577 kilometers (980 miles); Republic of the Congo, 467 kilometers (290 miles); Cameroon, 822 kilometers (511 miles).

begun in 1974 and completed ten years later, centered on three highways running north, west, and south from Nola. In 2003, there were about 1,850 passenger cars and 1,650 commercial vehicles were in use. There are no railroads.

In 2004, there were an estimated 50 airports. However, only three had paved runways, as of 2005. There is an international airport at Bangui-Mpoko. Five airlines provide international transport. The Republic is also a partner in Air Afrique. Inter-RCA provides domestic service. In 2003, about 46,000 passengers were carried on domestic and international flights.

¹²HISTORY

Before its colonial history, the area now known as the Central African Republic was settled by successive waves of peoples, mostly Bantu. Both European and Arab slave traders exploited the area in the 17th, 18th, and 19th centuries, and slave raids and intertribal wars were frequent until the French conquest. In the 19th century, the main population groups, the Baya and the Banda, arrived from the north and east, respectively, to flee the slave trade.

The French explored and conquered the country, chiefly from 1889, when an outpost was established at Bangui, to 1900, as part of a plan to link French colonies from the Atlantic to the Nile. The strongest and most sustained opposition to the French came from

Sultan Senoussi, who was finally defeated in 1912. Isolated local revolts continued well into the 20th century, however. The strongest and bloodiest of these, known as the War of Kongo-Wara, lasted from 1928 to 1931.

The territory of Ubangi-Shari was formally established in 1894, and its borders fixed by treaties between the European colonial powers. The western border with the German Cameroons was fixed by a convention with Germany in 1884; a convention of 1887 with Belgium's King Leopold II delineated the southern border with the Independent State of the Congo; the eastern border with the Sudan was fixed by an 1899 convention. These boundaries were drawn with little knowledge of the human geography of the area, so ethnic groups were sometimes separated into different territories. From 1906 to 1916, Ubangi-Shari and Chad were merged as a single territory. In 1910, Gabon, Middle Congo, and Ubangi-Shari (including Chad) were constituted administratively as separate colonies forming parts of a larger French Equatorial Africa. Ubangi-Shari's resources were exploited by French companies, and abuses of the forced labor system were common.

In 1940, the colony quickly rallied to the Free French standard raised at Brazzaville, Congo. After World War II, the territory elected Barthélémy Boganda as its first representative to the French Parliament in Paris. In a referendum on 28 September 1958, Ubangi-Shari voted to become an autonomous republic within the French community. The Central African Republic was proclaimed with Boganda as president on 1 December 1958. On 30 April 1959, Minister of the Interior David Dacko was elected to succeed Boganda, who had died in a plane crash on 29 March. The country declared itself an independent republic on 13 August 1960, with Dacko as president. In 1961, the constitution was amended to establish a presidential government with a single-party system.

On 1 January 1966, a military coup d'etat led by Col. Jean-Bédel Bokassa overthrew Dacko (Bokassa's cousin), abolished the constitution, and dissolved the National Assembly. Bokassa, who became president in 1968 and president for life in 1972, proclaimed himself emperor of the newly formed Central African Empire on 4 December 1976. A year later, on that date, he crowned himself emperor in a lavish ceremony at an estimated cost of \$25 million—a quarter of the nation's annual export earnings.

On 20 September 1979, Dacko, with French support, led a bloodless coup that overthrew Bokassa while he was out of the country. The republic was restored, and Bokassa, who took refuge in Côte d'Ivoire and France, was sentenced to death in absentia for various crimes, including cannibalism. Moreover, an African judicial commission reported that he had "almost certainly" taken part in the massacre of some 100 children for refusing to wear the compulsory school uniforms. In January 1981, six of his supporters, including two sons-in-law, were executed.

A new constitution allowing free political activity was approved by referendum in February 1981. A month later, Dacko was elected, polling a bare majority against four rivals. Violence followed the election, which the losers charged was fraudulent. Economic conditions failed to improve, and Dacko was overthrown on 1 September 1981 by a military coup led by army chief of staff Gen. André Kolingba. Kolingba became chairman of the ruling Military Committee for National Recovery, and the constitution and all political activities were suspended. The Kolingba regime survived an attempted coup in 1982 and an aborted return by Bokassa in 1983. On 21 November 1986, Kolingba was elected unopposed to a six-year term as president, and a new constitution was adopted establishing a one-party state. The new ruling party, the Central African Democratic Party (Rassemblement Démocratique Centrafricaine-RDC), nominated a list of 142 of its members, from which voters elected 52 to the new National Assembly on 31 July 1987.

Bokassa made an unexpected return in October 1986 and was retried. On 12 June 1987, he was convicted of having ordered the murders of at least 20 prisoners and the arrest of the schoolchildren who were murdered. He was sentenced to death, but this was commuted to a life term in February 1988. He was released from prison on 1 September 1993, as a result of an amnesty. He died of a heart attack in Bangui on 3 November 1996 at age 75.

The 1990s proved to be a decade of unsteady democratization. In April 1991, under pressure from France, the IMF, and local critics, Kolingba agreed to legalize opposition parties, many of which had already formed a united front to press for further reforms. Elections were held on 25 October 1992, but widespread irregularities led to the Supreme Court dismissing the results for both the National Assembly and the presidency. Elections were rescheduled, and on 19 September 1993 citizens elected Ange-Félix Patassé as

head of the Movement for the Liberation of the Central African People (MLPC), president. A new National Assembly of 85 members was elected. Patasse's party won only 33 seats, and Kolingba's RDC won 14 seats. Despite some irregularities, an international observer delegation certified the validity of the outcome.

Despite the 1994 national referendum and a new constitution instituting democratic reforms, nonpayment of salaries provoked three mutinies and widespread ethnic violence in 1996 and 1997. The French army quelled the mutinies, leaving over 100 people dead and hundreds more injured.

Mediation from four heads of neighboring states produced the Bangui Accord in January 1997. The accord included an 800-strong Inter-African Peace Force (MISAB) composed of six French-speaking countries, approved and supported by the UN and French government. In April 1998, the UN deployed a peace-keeping force of 1,498 military personnel called MINURCA. Its mandate was mainly to monitor implementation of the Bangui Accord. MINURCA succeeded in maintaining security, stability, and an environment conducive for peaceful elections.

On 22 November and 13 December 1998 parliamentary elections were held, overseen by MINURCA. The ruling MLPC won 47 of the 109 seats of the National Assembly, but the opposition formed a parliamentary majority. Patassé won the presidential elections held on 19 September 1999, taking 51.6% of the vote. His runner-up, Kolingba, got 19.3%. Despite opposition allegations of rigging and irregularities, the UN and other international observers declared both elections generally free and fair.

The dawn of the new millennium witnessed more civil unrest in the country. On 15 February 2000, a UN peace-building mission replaced MINURCA and UN troops were withdrawn. However, on 28 May 2001, Kolingba led an unsuccessful coup attempt against Patassé during which at least 59 people were killed and thousands fled Bangui in 10 days of violence. Chadian and Libyan troops, and rebel troops from the Congolese Liberation Movement (MLC) from the Democratic Republic of the Congo, aided Patassé in suppressing the coup attempt. Economic instability followed the aborted coup. Former army chief of staff, François Bozizé, was accused of being involved in the coup attempt, and in November, fighting broke out between government forces attempting to arrest Bozizé, and Bozizé's supporters. Libya, Chad, and the United Nations intervened to attempt to resolve the conflict. Bozizé fled to Chad, but his supporters returned in October 2002 engaging the government in six days of heavy fighting. Libyan forces aided Patasse's troops in suppressing the rebellion.

On 15 March 2003, Bozizé staged a coup, captured Bangui, declared himself president, suspended the constitution and dissolved parliament. Patassé, who had been in Niger for a meeting of African heads of state, fled to Cameroon. Bangui was ravaged by two days of looting and violence, in which at least 13 people were killed. Bozizé replaced the National Assembly with a National Transitional Council (NTC) composed of the leading political factions, police and army personnel, and civil society representatives, including Nicolas Tiangaye, a prominent human rights advocate. His rule brought a measure of stability, but state sector arrears brought about strikes in February and March 2004, and his government squandered an opportunity to strengthen support in the countryside by failing to compensate people for their farms and businesses that were destroyed during the 2003 coup.

Despite these shortcomings, and his promise to step down at the end of the transition, Bozizé contested the 13 March 2005 presidential elections in which all of the leading opposition candidates were allowed to run except for Patassé. Bozizé won on the second run-off round on 8 May 2005, defeating Martin Ziguélé, who ran on the former ruling party ticket of the MLPC. The National Elections Commission declared Bozizé the winner with 64.6% of the vote to 35.4% for Ziguélé. The election received a general declaration of fairness, although the absence of Patassé cast a shadow over the legitimacy of the process.

On 8 May 2005, Bozizé gained yet a further victory when his coalition, Convergence Kwa Na Kwa won 42 parliamentary seats in the legislative run-off vote. The MLPC came in second with 11 seats while the RDC managed only eight seats. The remaining seats were won by independents or by smaller parties. In June later that year, the African Union (AU) lifted sanctions against the country, which had been applied after the 2003 usurption of power.

In early 2006, Bozizé's government appeared stable. However, Patassé, who was living in exile in Togo, and whose supporters reportedly were joining or were prepared to join rebel movements in belief that their leader was still the official elected leader of the MLPC and the rightful head of state of the country, could not be ruled out as a leader of a future uprising. Further, members of Kolingba's Yakoma tribe in the south posed a potential threat to Bozizé's government because of their widespread boycott of the second round of the legislative elections. Members of the Yakoma dominate the army.

¹³GOVERNMENT

The 1959 constitution was suspended after the January 1966 coup, and the National Assembly was dissolved. An imperial constitution issued in December 1976 lapsed with Bokassa's fall in 1979. A new constitution was promulgated on 6 February 1981 after 97.4% of the voters had approved it in a referendum. It provided for the election of a president and National Assembly by universal adult suffrage, and it allowed multiple parties. It was suspended after the military coup of 1 September 1981. All executive and legislative power was assumed by the ruling Military Committee for National Recovery (Comité Militaire pour le Redressement National), headed by Gen. André Kolingba. This committee was disbanded in 1985.

A new constitution adopted by plebiscite on 21 November 1986 established a one-party state and a 52-member National Assembly; simultaneously, Kolingba was elected unopposed to a six-year term as president. The National Assembly provided a forum for debate, but it had little substantive impact on government policy.

In 1991, Kolingba was forced to legalize opposition parties. After the Supreme Court invalidated a 1992 election, new elections were conducted successfully in September 1993. For the 1993 elections, the unicameral National Assembly was enlarged to 85 members. Upon Kolingba's defeat, Ange-Félix Patassé, was installed and a transition to multiparty democracy took place. His coalition government was headed by the MLPC and included members of three other parties. Constitutional reforms passed by referendum in 1994 and instituted in 1995 and 1996 created a stronger prime minister, a constitutional court, and created regional assemblies. On 15 March 2003, former army chief François Bozizé dissolved parliament and suspended the constitution.

Prior to the March 2003 coup, the constitution provided for an independent judiciary, although it was subject to executive interference. The president could veto legislation, although the legislature could override his veto, and he could rule by decree under special conditions. Members of the National Assembly served five-year terms. Suffrage was universal at age 21.

The national referendum on 5 December 2004 validated constitutional amendments proposed by the NTC including shortening the presidential term to five from six years, renewable only once; the strengthening of the office of the prime minister and the National Assembly; and a reduction in fees required of political candidates.

Following the resignation of Celestin Gaombalet on 11 June 2005, Prime Minister Elie Doté was named to head the government (on 13 June 2005). The prime minister is appointed by the party with a parliamentary majority. Bozizé's nephew holds the key mining and energy portfolio, his son is cabinet director in charge of the Ministry of Defense, and Bozizé himself retains control over the defense portfolio. The next presidential elections were scheduled for April 2010.

¹⁴POLITICAL PARTIES

The Movement for Social Evolution of Black Africa (Mouvement d'Évolution Sociale de l'Afrique Noire—MESAN) was founded by Barthélémy Boganda in September 1949. Boganda, himself a deputy in Paris for some years, constantly fought for greater internal autonomy and an end to French administration.

Internal antagonism to Boganda came particularly from those who resented his electoral laws, which made it difficult to contest any seats with MESAN. In the election of 25 September 1960, MESAN received 80% of the votes, while the newly founded Movement for the Democratic Evolution of Central Africa (Mouvement d'Évolution Démocratique de l'Afrique Centrale—MEDAC) received 20%. MEDAC was dissolved by the government in February 1961. In December 1962, a constitutional amendment recognized MESAN as the sole party in the republic, but with the military coup d'état in January 1966 all political activity was banned. MESAN was revived in 1972 by Jean-Bédel Bokassa.

After Bokassa's fall, the single-party system was maintained, but the name of the party was changed to the Central African Democratic Union (Union Démocratique Centrafricaine—UDC) in 1980. The February 1981 constitution allowed other parties, and five competed in the presidential election of 15 March 1981. President David Dacko, the UDC candidate, received 50.2% of the vote. His chief opponent was Ange-Félix Patassé of the Movement for the Liberation of the Central African Republic (Mouvement pour la Libération du Peuple Centrafricain—MLPC), who received 38.1%. Following the military coup of 1 September 1981, all political activity was suspended. The MLPC was formally banned on 6 March 1982 after an unsuccessful coup that the government blamed on Patassé. Patassé subsequently fled to Togo.

The Central African Democratic Party (Rassemblement Démocratique Centrafricaine—RDC), the sole legal political party adopted by the Kolingba regime, held its founding assembly in February 1987. The same year three opposition parties in exile in Paris, including the MLPC, established a coalition called the United Front.

In 1991, opposition parties were legalized and in October 1992, multiparty elections were held. The Supreme Court invalidated the results and on 19 September 1993, new elections led to Kolingba's defeat. His old nemesis, Patassé, became president and the MLPC gained 33 of the 85 seats in the National Assembly. The RDC won 14 seats.

Other parties in the government coalition included the Liberal Democratic Party, the Alliance for Democracy and Progress, and the David Dacko Movement (an informal grouping of supporters of the ex-president). In opposition, along with the RDC, were the Consultative Group of Democratic Forces (CFD), an alliance of 14 opposition groups; the Social Democratic Party; and the National Convention.

A record 849 candidates from 29 parties and 118 independents contested the parliamentary elections that were held in November and December 1998. Patassé's MLPC won 47 of the 109 seats; Koringba's RTC had 20; Dacko's MDD (Movement for Democracy and Development) got 8; and Goumba's FPP (Patriotic Front for Progress) won 7 seats. Eleven of the 29 contesting parties won seats to the National Assembly.

Pattasé was reelected for a second presidential term with a narrow majority of 51.6% of the vote and sworn in as president on 22 October 1999. Kolingba came second (19.3%), Dacko third (11.1%), and Goumba fourth (6%) in the 10-candidate contest.

The National Assembly was dissolved in March 2003 after François Bozizé seized power in a coup. Bozizé scored 43% of the vote in the 13 March 2005 presidential elections, and won the second run-off round on 8 May 2005 with 64.6% of the vote to 35.4% for Martin Ziguélé of the MLPC. André Kolingba of the RDC came in a distant third on the first round with 16.4% of the vote. Bozizé was supported on the second round with endorsements from Jean-Paul Ngoupandé of the Parti de l'unité nationale, and the leader of the Forum démocratique pur la modernité (Fodem), Charles Massi.

On 8 May 2005, Bozize's coalition, the Convergence Kwa Na Kwa, won 42 parliamentary seats in the legislative run-off vote giving it the largest coalition in the 105-seat body. The MLPC came in second with 11 seats while the RDC managed only eight seats. The remaining seats were won by independents or by smaller parties.

¹⁵LOCAL GOVERNMENT

The country is divided into 16 prefectures, 69 subprefectures, and the autonomous commune of Bangui. In 1988, local elections created 176 municipal councils, each of which was headed by a mayor appointed by the president.

¹⁶JUDICIAL SYSTEM

There are several civil courts, criminal courts, and a court of appeal situated in Bangui. At the apex is a Supreme Court, also located in Bangui, the members of which are appointed by the president.

There are also provisions for a High Court of Justice, a body of nine judges created to try political cases against the president, members of congress and government ministers, which has never convened.

The 1994 constitution reorganized the judiciary, which consists of regular and military courts. A Constitutional Court was formed in 1996 to determine if laws passed by the National Assembly conform to the constitution: three of its judges are appointed by the

president, three by the president of the National Assembly, and three by fellow judges. New courts of justice were created in 1997 in both urban and rural areas, and a juvenile court in 1998. The functioning of these courts is undermined by inefficient management, shortage of trained personnel, increasing salary arrears, and a general lack of material resources. Significant case backlogs are not uncommon.

The legal system is based on the French civil law system. Criminal defendants are presumed innocent and have the right to counsel, to public trial, and to confront witnesses. Trials are public and frequently broadcast on national radio.

¹⁷ARMED FORCES

The Army, numbering 1,400 active personnel in 2005, had three main battle tanks and eight reconnaissance vehicles in its arsenal. The 150-man Air Force had no combat aircraft or helicopters. The paramilitary gendarmerie numbered around 1,000. The defense budget in 2005 totaled \$15 million.

¹⁸INTERNATIONAL COOPERATION

On 26 September 1960, the Central African Republic was admitted to the United Nations; CAR is a member of ECA and several nonregional specialized agencies. In 1959, together with Chad, the Congo, and Gabon, it formed the Equatorial Customs Union (Union Douanière Equatoriale—UDE), a customs union in which merchandise, property, and capital circulated freely. The Monetary and Economic Community of Central Africa (CEMAC), has superceded the UDE. The nation is part of the Franc Zone. The country is also a member of the African Development Bank, the Central African States Development Bank (BDEAC), the Community of Sahel-Saharan States (CENSAD), the New Partnership for Africa's Development (NEPAD), G-77, and the African Union, and is a signatory to the Lomé Convention. CAR is part of the Nonaligned Movement and is an observer in the Organization of the Islamic Conference (OIC). In environmental cooperation, CAR is part of the Convention on Biological Diversity, CITES, the International Tropical Timber Agreement (1994), the Montréal Protocol, the Nuclear Test Ban Treaty, and the UN Conventions on Climate Change and Desertification.

¹⁹ECONOMY

The Central African Republic (CAR) has a basically agricultural economy supplemented by the export of diamonds. Agriculture engages about 85% of the workforce and produces about half of GDP. Food crops—manioc (tapioca), corn, millet, bananas, and rice—are grown on low-technology farms for domestic consumption. Coffee, tobacco, timber and cotton are the CAR's principal export crops. The large forest reserves support growth in timber exports; timber accounted for 48% of export earnings in 2004. Livestock production grew in the early 1990s as the northern limit of the tsetse fly zone retreated south. Diamond output leads the mining sector, with sales of uncut diamonds contributing approximately 47% of export revenues in 2004. Published figures on production levels for diamond mines are considered unreliable, due to widespread smuggling and mine owner's attempts to minimize their exposure to export taxes. It is possible there are oil deposits along Cameroon's northern border with Chad. The country suffers as a result of its isolation from its major markets, deteriorating transportation infrastructure, and largely unskilled workforce. The communication network also is limited.

Economic growth stagnated between 1989 and 1991, severely affected by declining world prices for its exports. In 1994, the CFR franc was devalued. This had the effect of increasing diamond, timber, coffee, and cotton exports, resulting in a 5% growth in GDP. On the other hand, imports rose in price, driving inflation to 45% in 1994. By 2005, the inflation rate had dropped to 2.5%, with a GDP growth rate of 2.2%. The country runs both budget deficits and trade deficits, has a large debt burden and limited foreign direct investment, and, as of 2002, had seen a decline in per capita GNP in the last 30 years. World Bank and IMF programs to support investments in livestock, agriculture, and the transportation sectors have not been successful. As such, the World Bank and IMF as of 2005 were concentrating on poverty reduction programs and reform plans to refuel the economy, including the privatization of state-owned enterprises and corruption-fighting measures.

²⁰INCOME

The US Central Intelligence Agency (CIA) reports that in 2005 the Central African Republic's gross domestic product (GDP) was estimated at \$4.5 billion. The CIA defines GDP as the value of all final goods and services produced within a nation in a given year and computed on the basis of purchasing power parity (PPP) rather than value as measured on the basis of the rate of exchange based on current dollars. The per capita GDP was estimated at \$1,200. The annual growth rate of GDP was estimated at 2.5%. The average inflation rate in 2001 was 3.6%. It was estimated that agriculture accounted for 55% of GDP, industry 20%, and services 25%.

Foreign aid receipts amounted to about \$13 per capita.

The World Bank reports that in 2003 household consumption in Central African Republic totaled \$917 million or about \$236 per capita based on a GDP of \$1.2 billion, measured in current dollars rather than PPP. Household consumption includes expenditures of individuals, households, and nongovernmental organizations on goods and services, excluding purchases of dwellings. It was estimated that for the period 1980 to 1990 household consumption grew at an average annual rate of 1.5%.

²¹LABOR

The vast majority of the labor force is engaged in subsistence farming, herding, and fishing. The unemployment rate was approximately 8% in 2001, (the latest year for which data was available) with up to 23% unemployed in the capital city of Bangui. There is no data on the size of the country's workforce.

According to the law, workers can join or form a union without getting prior authorization, and while civilian police forces and judges can form a union and strike, national security forces, such as the gendarmarie and millitary personnel, are prohibited from striking or forming a union. Unions have the right to strike after certain conditions are met. Prior to the actual strike action, union demands must be presented to the employer, followed by the latter's response, a conciliation meeting between the two sides and the finding of an arbitration council that an agreement could not be reached on valid demands must take place. In addition, eight days advance notice of a planned strike must be given.

Although forced or coerced labor is prohibited, reports have been made of prisioners, children and pygmies being forced or coerced into performing labor.

The 40-hour workweek has been established for government and most private sector employees. Also required is a minimum 48-hour-per-week rest period. The government sets minimum wage laws sector by sector. As of 2005, agricultural workers had a minimum wage of \$12 per month while office workers were promised \$28 per month. However, wage levels have not changed for more than two decades and the minimum wage is insufficent to support a worker and a family with a decent living standard. There are general safety and health standards, but the Ministry of Labor and Civil Service has never defined them or enforced them. Although the labor code prohibits the employment of children under the age of 14, child labor is a common practice especially in rural areas.

²²AGRICULTURE

Agricultural output is dominated by subsistence crops. Agriculture (including forestry and fisheries) accounted for 61% of GDP in 2003, and it employed about 70% of the labor force. The FAO estimates that about 2,024,000 hectares (5,001,000 acres, or 3.2% of the total land area) are arable or under permanent crops, and 3,125,000 hectares (7,722,000 acres, or 5% of total land area) are in permanent pasture. The CAR is nearly self-sufficient in food production and has potential as an exporter.

Manioc, the basic food crop, is raised on about 200,000 hectares (494,000 acres); output was about 563,000 tons in 2004. Bananas are the second major food crop. Production was 110,000 tons in 2004, while plantain production was 80,000 tons. Other food crops in 2004 included 119,000 tons of corn, 10,162 tons of millet, and 42,480 tons of sorghum. Some tropical fruits are produced in small quantities, including 20,000 tons of oranges and 1,800 tons of lemons and limes in 2004. An oil-palm plantation covering 2,500 hectares (6,200 acres) opened in 1986 at Bossongo, 35 km (22 mi) sw of Bangui. In 2004, production of palm kernels totaled 2,000 tons.

The first commercial cotton production in French Equatorial Africa began in Ubangi-Shari in 1924. Cotton is grown in the Bamingui and Gribingui river valleys. In 1969–70, 58,000 tons of seed cotton were produced, a national high, but production quickly slumped: in 2004, it totaled 1,000 tons.

Another important cash crop is high-quality coffee, which is cultivated on the plateaus along with sisal and tobacco; coffee production was 7,500 tons in 2004; coffee exports were valued at only \$587,000 in 2004, down from \$2.8 million in 2001.

Production of peanuts, which are cultivated in conjunction with cotton, was an estimated 133,600 tons in 2004.

²³ANIMAL HUSBANDRY

Although most of the Republic is in the tsetse fly belt, some animal husbandry is carried on. In 2004 there were an estimated 3,423,000 head of cattle, 3,087,000 goats, 805,000 pigs, and 259,000 sheep. About 127,300 tons of meat were produced in 2004, with beef accounting for 58%. Cow's milk production was around 65,000 tons the same year. There were an estimated 4,760,000 chickens in 2004

when some 1,476 tons of eggs were produced. Honey production amounted to 13,000 tons in 2004.

²⁴FISHING

Fishing is carried on extensively along the rivers, but most of the catch is sold or bartered on the DROC side of the Ubangi. In 1950, the government began a fish-farming program, and by the end of 1968 there were almost 12,000 ponds. The 2003 fish catch was about 15,000 tons.

²⁵FORESTRY

There are 22.9 million hectares (56.5 million acres) of forest (37% of the total land area), but only 3.4 million hectares (8.4 million acres) of dense forest, all in the south in the regions bordering the DROC. The CAR's exploitable forests cover 27 million hectares (68 million acres), or 43% of the total land area. Transportation bottlenecks on rivers and lack of rail connections are serious hindrances to commercial exploitation. Most timber is shipped down the Ubangi and Zaire rivers and then on the Congo railway to the Atlantic. More than a dozen types of trees are felled, but 95% of the total is composed of obeche, sapele, ebony, and sipo.

A dozen sawmills produced 516,000 cu m (18 million cu ft) of sawn logs and veneer logs in 2003. The government is encouraging production of plywood and veneer. Roundwood removals were estimated at 2.8 million cu m (99.7 million cu ft) in 2003. Competition from lower-cost Asian and Latin American loggers has hurt the local industry, which is encumbered with high transportation and labor costs. In 2003, the country exported \$89.8 million of forest products.

²⁶MINING

Diamond mining was the country's leading industry and top export commodity in 2002. Mining accounted for about 4% of GDP and 40%–50% of export earnings. Diamonds were discovered in alluvial deposits in various parts of the country in 1935 and 1947. Production, which reached 609,360 carats in 1968, was put at around 350,000 carats in 2004. In 2003, diamond output totaled 332,700 carats in 2003. However, sizable quantities are smuggled out of the country. About 60% of the nation's diamonds came from the upper Sangha region. Preliminary gold production in 2004 was put at 7 kg, unchanged from 2003. Gold was still mined in alluvial deposits, by artisanal miners, primarily in the Bandas and the Bogoin-Boali greenstone belts.

Uranium was discovered in 1966 in the Bakouma region in the eastern part of the country, and there was further prospecting in the Berbérati and Bangassou areas; exploitation has not occurred, because of high start-up costs and poor transportation. Reserves were estimated at 18,000 tons. Iron deposits estimated at 3.5 million tons have been exploited, but production has ceased. The country also had deposits of nickel, graphite, ilmenite, lignite, monazite, rutile, manganese, cobalt, tin, copper, china clay, and limestone. The lack of adequate transportation and industrial infrastructure hindered the development of the nation's mineral industry. Little of the country's 400,000-sq-km Precambrian terrain has been explored using modern exploration techniques.

²⁷ENERGY AND POWER

Electric power production totaled 103 million kWh in 2002, with consumption at 0.096 billion kWh for that same year. The capital city of Bangui is supplied by two hydroelectric generators and one thermal plant. A new dam on the Mbali (a joint project with Democratic Republic of the Congo), which permits year-round hydroelectric generation, opened in late 1991. Total generating capacity was 40,000 kW in 2002, with thermal sources accounting for 21,000 kW and hydroelectric at 19,000 kW for that year.

Exxon drilled an exploratory oil well in 1985, but further work was deemed economically infeasible. Any oil production would depend on the connection of a pipeline from Chad to Douala, Cameroon. In 2002, the Central African Republic's average daily fuel imports included 610 barrels of distillate fuel oil, 590 barrels of jet fuel, 530 barrels of kerosene, and 470 barrels of gasoline. As of 2002, the country has no known reserves of oil, natural gas or coal.

²⁸INDUSTRY

Industry contributed 11.4% of GDP in 2004. Textile and leather manufacturing are the leading industries. The largest single factory is a joint-venture textile complex (51% French owned) in Bangui, which handles spinning, weaving, dyeing, and the manufacture of blankets. All cotton produced in the country is ginned locally, with cotton-ginning plants scattered throughout the cotton-producing regions. Refined sugar and palm oil also are produced, as are soap, cigarettes, beer, bottled water, and soft drinks. Other light industries are paint, bricks and utensil manufacture, and motorcycle and bicycle assembly. Manufacturing primarily serves local needs. The Central African Republic's (CAR) total annual diamond production is estimated at \$100 million. The CAR is the world's 10th largest producer of diamonds. There are seven major diamond exporting companies operating in the country. Most diamond mining is artisanal.

²⁹SCIENCE AND TECHNOLOGY

Among the research institutes in the Central African Republic are a study center on animal sleeping sickness in Bouar and an agricultural institute in M'Baiki. The National Institute of Textile Research and Food Crops is in Bambari. The Pasteur Institute in Bangui conducts research on various diseases. French institutes include the Institute of Scientific Research for Cooperative Development, at Bangui, and the experimental station of Maboké, in M'Baiki, under the direction of the National Museum of Natural History in Paris. The University of Bangui has faculties of science and technology, health science, a polytechnic institute, and a research institute for mathematics teaching. The Central School of Agriculture is located in Boukoko, and the Territorial School of Agriculture is in Grimari. In the period 1990-2001, there were 27 technicians, and 47 scientists and engineers per million people engaged in research and development. Also, in 1987-97, science and engineering students accounted for 30% of college and university enrollments.

³⁰DOMESTIC TRADE

A vast majority of the population is employed in agriculture, which accounts for about 58% of the GDP (2004 est.). Light in-

Principal Trading Partners – Central African Republic (2003)

(In millions of US dollars)

Country	Exports	Imports	Balance
World	65.7	99.6	-33.9
Belgium	46.1	9.1	37.0
Germany	4.7	1.5	3.2
France-Monaco	4.3	29.8	-25.5
Cameroon	2.3	10.0	-7.7
United Kingdom	2.0		2.0
Switzerland-Liechtenstein	0.9		0.9
Spain	0.8	0.5	0.3
Italy-San-Marino-Holy See	0.7	0.8	-0.1
Portugal	0.5		0.5
Turkey	0.5	0.8	-0.3

(...) data not available or not significant.

SOURCE: 2003 International Trade Statistics Yearbook, New York: United Nations, 2004.

dustries, primarily in Bangui, include food processing, textiles, cigarettes, a brewery, and a diamond-cutting facility. Most local produce and imports are sold at markets in towns and villages. Company agents and independent middlemen buy export crops at local markets or directly from the producers for sale to large companies. Most commercial businesses are controlled by French and Lebanese owners. The government fosters the distribution of agricultural products through a monopolistic state trading company.

A chamber of commerce at Bangui promotes trade and provides information to business firms. Advertising is found in local newspapers, company publications, and handbills and on bill-boards and radio. Normal business hours are from 7 AM to noon and 2:30 to 6:30 PM, Monday through Friday. Saturday hours are from 7 AM to noon.

³¹FOREIGN TRADE

Diamonds are the largest Central African commodity export, sold either for jewelry (35%), or natural abrasives (35%). Many diamonds are smuggled out of the country, so exact figures are difficult to compile. Agricultural exports are cotton (14%) and coffee (2.6%). Another 5% can be attributed to the manufacture of motor vehicles and parts. In 2004 the main destinations for CAR's exports were Belgium (39%), Italy (9%) and Spain (8%). Imports came mainly from France (17.6%), the United States (16.3%) and Cameroon (9.3%).

³²BALANCE OF PAYMENTS

The Central African Republic's frequent deficits in trade and services are financed mainly through international aid. In the early 1980s, the Republic faced a severe balance-of-payments problem caused by low world prices for its exports and high fuel import costs. A structural adjustment program was begun in 1986 (and further developed in 1988 and 1990) to curb the public sector and to promote private-sector investment in an effort to decrease the reliance on infusions of foreign aid. In 1998, the IMF approved a three-year structural adjustment program equivalent to \$66 million (subsequently augmented and extended); this program expired in 2002. The first six-month emergency post-conflict assistance (EPCA) program expired in December 2004. In 2005, the

IMF decided to delay the approval of a new post-conflict program. This decision followed the government's failure to meet key macroeconomic targets, reflecting poor fiscal performance. This undermines the return of foreign investors, which is critical for economic recovery.

The Economist Intelligence Unit reported that in 2005 the purchasing power parity of the Central African Republic's exports was \$188.6 million, while imports totaled \$143.5 million, resulting in a trade surplus of \$45.1 million.

33BANKING AND SECURITIES

In November 1972, a new central bank, the Bank of the Central African States (Banque des États de l'Afrique Central-BEAC), replaced the existing Central Bank of the States of Equatorial Africa and Cameroon, which had been controlled by French interests. This move was designed to strengthen the monetary solidarity and sovereignty of the Central African Republic (CAF) and other member African nations, which would now control part of their foreign exchange and monetary policies. France continues to guarantee the convertibility of the CFA franc.

Other banks are the International Bank for Occidental Africa (20% state owned) and the Union Bank of Central Africa (60% state owned). The state has a one-third share in the Bank of Agricultural Credit and Development, established in 1984. By late October 1996, the efforts of the prime minister (and minister of finance and economics), Jean-Paul Ngoupandé, and reformist colleagues to rescue government finances and public sector management were impressing the IMF, the World Bank, and France. Hopes were rising that the country might eventually secure an agreement with the IMF for an enhanced structural adjustment facility (ESAF). Only with an ESAF in place can the Central African Republic look forward to large-scale, longer-term economic aid commitments or the granting of debt relief from the Pan's Club of its official bilateral creditors.

(In millions of US dollars)		
Current Account		-24.7
Balance on goods	15.3	
Imports	-130.6	
Exports	145.9	
Balance on services	-80.7	
Balance on income	-22.7	
Current transfers	63.4	
Capital Account		
Financial Account		52.8
Direct investment abroad	-7.2	
Direct investment in Central Afri	can Republic 3.6	
Portfolio investment assets		
Portfolio investment liabilities		
Financial derivatives		
Other investment assets	8.1	
Other investment liabilities	48.3	
Net Errors and Omissions		-15.0
Reserves and Related Items		-13.1

The International Monetary Fund reports that in 2001, currency and demand deposits—an aggregate commonly known as M1—were equal to \$135.3 million. In that same year, M2—an aggregate equal to M1 plus savings deposits, small time deposits, and money market mutual funds—was \$149.6 million. The discount rate, the interest rate at which the central bank lends to financial institutions in the short term, was 6.5%.

There is no securities market.

³⁴INSURANCE

In 1986, one state enterprise (SIRIRI) and eight foreign companies were represented in the Central African Republic, including La Mutuelle du Mans, Mutuelle Générale Française-Accidents, the Reliance Marine Insurance Company, Union Centrafricaine d'Assurances et de Réassurances, and l'Union des Assurances de Paris (IARD). In the same year, over 99% of all premiums paid were for nonlife insurance. Motor insurance is compulsory.

³⁵PUBLIC FINANCE

A rapidly expanding civil service, nationalization of enterprises, and expensive short-term borrowing in the 1970s led to large budget deficits, which were made even worse in the early 1980s by falling commodity prices. The Central African Republic and the IMF have worked together since 1980 to attempt to better manage the economy. The 1980 austerity plan focused on stabilizing budget and foreign deficits by concentrating on agricultural production. The 1982 Recovery Plan, also conducted within IMF frameworks, led to a formal structural adjustment plan in 1987. A second structural adjustment plan was agreed to in 1990, at a time when political instability began to affect the government's ability to reach its targets. Goals of the IMF-sponsored program were a reduction of the number of government employees and their salaries, pricepolicy reforms, and privatization of the parastatal sector. In 1999, the IMF loaned the Central African Republic \$11 million to fund unpaid government salaries and continue economic reforms that were launched in 1998. The government owed about nine months of unpaid salaries to 20,000 civil servants and army soldiers, and was behind in payments of grants for students and retirement benefits for pensioners.

The US Central Intelligence Agency (CIA) estimated that Central African Republic's total external debt was \$1.06 billion.

³⁶TAXATION

Current information is unavailable.

³⁷CUSTOMS AND DUTIES

In 1959, the four territories of French Equatorial Africa joined the Equatorial Customs Union (Union Douanière Equatoriale—UDE), within which goods and capital flowed without obstruction. The UDE was expanded in December 1964 to include Cameroon and together they formed the Central African Customs and Economic Union (Union Douanière et Economique de l'Afrique Centrale—UDEAC). The Republic therefore had no customs sys-

tem of its own. In early 1968, the Central African Republic left the UDEAC to join an economic union with Zaire and Chad, but in December 1968 it returned to the UDEAC. As of 1993, the Central African Republic was a member of both UDEAC and the Economic Community of Central African States (CEEAC).

The UDEAC covers the entire range of commodity trade and bans all import and export taxes between member states. Goods and merchandise originating in member states are exempt from various taxes except in special circumstances. The gains derived from import duties in member states go into the state budgets, but to offset the advantages gained by transit trade, especially to coastal countries, a share of import duties is deposited in a common fund. There is a uniform customs tariff levied against all third parties, but since the UDEAC countries are associated with the common market, imports from EU countries receive a reduction in customs duties. Imports from outside the franc zone require a license. Customs evasion through the smuggling of goods across the Democratic Republic of the Congo and Cameroon borders is a serious problem. Such goods are sold at 10–40% off the price of legitimate items, depriving the government of significant revenue.

³⁸FOREIGN INVESTMENT

Until the late 1980s, almost all foreign investment in the Central African Republic was by the French government and private French firms. For many years, the territory had been worked by French concessionaires who obtained privileges in the area by decree. But with the decline of concessions, interest in private investment diminished. Foreign investment was further discouraged by the nationalization without compensation of private textile, oil distribution, and river transport interests in 1974.

In the early and mid-1980s, in an attempt to revitalize the nation's sagging economy, the Kolingba government reaffirmed its interest in foreign investment, stressing joint partnerships between private business and government. A 1982 investment code provided liberal incentives, including priority in the allocation of foreign exchange for the import of equipment and raw materials.

As of the late 1990s, the Central African Republic continued to be heavily dependent on foreign assistance. The World Bank, European Union, UN Development Program, and the African Development Fund all provided grants; one-fourth of all development assistance continued to come from France, followed by Japan, Germany, and the United States.

Armed insurrections in May 2001, October 2002, and March 2003, ending in the government's forceful overthrow by coup on 15 March 2003, have taken the Central African Republic off the map in terms of foreign investments. Although the presidential election held earlier in 2005 passed without major incident, potential investors have remained cautious about making any real commitments until instances of banditry and extortion are reduced and the government moves ahead with its reform program.

³⁹ECONOMIC DEVELOPMENT

The 1981–85 five-year plan called for CFA Fr233,117 million in expenditures, including CFA Fr83,363 million for rural transport and CFA Fr54,935 million for agriculture and livestock raising.

The 1986–90 plan called for CFA Fr261.4 billion in spending (86% from foreign sources), with 53% for infrastructure and 35% for rural and regional development. Development expenditures are financed almost exclusively by foreign donors. The World Bank extended a \$30-million loan in 1986.

In 1986, the government began a structural adjustment program (SAP) to improve agricultural production, to encourage early retirement among government workers, and to privatize government enterprises. Phase two of this program began in 1988, and phase three in 1990. The goals of phase three—particularly in privatizing utilities and fuel distribution—had not been met by the mid-1990s. Although the state-owned water company had been privatized, no changes were accomplished with either the electric utility or fuel distribution monopoly.

The 1994 devaluation of the CFA franc made products such as coffee, timber, cotton, and diamonds more attractive on the world market. On the other hand, prices for imports also rose, creating a period of high inflation in 1994. By 1995, the inflation rate had dropped to levels near the prevailing rate prior to devaluation.

As of 2003, the estimated external debt was \$1,328 million. The International Monetary Fund (IMF) and World Bank have encouraged the Central African Republic to privatize state-owned business enterprises, address corruption, and streamline labor and investment codes. Economic reforms are tailored to alleviate poverty. Between 2001-2005 GDP grew at an average rate of -0.96% while inflation averaged 2.14% annually. The lowest GDP growth rate during this period was in 2003 when GDP grew at -7.7% and inflation was 4%. An IMF Poverty Reduction and Growth Facility (PRGF) Arrangement, approved in 1998 expired in January 2002. The Central African Republic introduced a value-added tax (VAT), and the state-owned petroleum company (PETROCA) was liquidated. At the beginning of 2002, wage payments fell approximately 20% short of commitments, and many civil servants were owed 16 months of pay during the Patasse administration, and 14 months of pay during the Kolingba administration.

François Bozizé, the new president elected in 2005, has pledged to apply austerity measures in an attempt to improve the fiscal situation. However, his government can expect popular opposition and strike action, if the government fails to kick-start the economy and pay public-sector salary arrears. Improved security conditions and the resumption of donor support will help the economy to recover slowly, with real GDP growth forecast to rise to 3% in 2006 and 4% in 2007.

⁴⁰SOCIAL DEVELOPMENT

A social insurance program provides benefits to all employed persons with the exception of agricultural workers and temporary laborers. Old-age pensions are payable at age 55 (men) or 50 (women). Disability pensions come to 30% of average monthly earnings. There is also a survivor pension available for those who are pensioners at death or meet other qualifications. Other payments include prenatal allowances, a lump sum payable at the birth of each of the first three children, and if the mother is employed, a recuperation allowance for 14 weeks. The government's commitment to social welfare and health has been neglected due

to lack of funds. The majority of the population work in the agricultural sector and therefore are not covered by these programs.

The constitution mandates that all persons are equal, although in practice women face widespread discrimination. Single, widowed, and divorced women are not considered to be heads of household. Economic and educational opportunities are limited for women. Polygyny remains legal and is widely practiced. Although banned by law, female genital mutilation is practiced in some rural areas. Spousal abuse and violence is a widespread problem. The government does not adequately fund programs for women and children.

The government's human rights record remains poor. Indigenous pygmies face discrimination despite constitutional provisions. Freedom of speech and press are restricted. Arbitrary arrests and detention are common, police beat and torture detainees, and prison conditions are harsh.

⁴¹HEALTH

Mobile crews treat local epidemic diseases, conduct vaccination and inoculation campaigns, and enforce local health regulations. They conduct research on sleeping sickness, malaria, and other tropical diseases and devise prophylactic methods best suited to the rural population. The most common diseases are bilharziasis, leprosy, malaria, tuberculosis, and yaws. The Central African Republic is a yellow fever endemic zone country. The Pasteur Institute at Bangui cooperates actively with vaccination campaigns. All medicine, antibiotics, and vaccine imports must be authorized by the Ministry of Health.

As of 2004, it was estimated that there were fewer than 3 physicians and 9 nurses per 100,000 people. Average life expectancy was 43.39 years in 2005. Also in 2000, 60% of the population had access to safe drinking water and 31% had adequate sanitation.

The infant mortality rate in 2005 was 87.33 per 1,000 live births. As of 1999, the immunization rates for children up to one year old were as follows: diphtheria, pertussis, and tetanus, 33% and measles, 39%.

The Central African Republic is one of several African nations with a high incidence of AIDS. The HIV/AIDS prevalence was 13.50 per 100 adults in 2003. As of 2004, there were approximately 260,000 people living with HIV/AIDS in the country. There were an estimated 23,000 deaths from AIDS in 2003.

⁴²HOUSING

The Central African Republic has struggled with overcrowding and housing shortages, particularly in rural areas where only 5% of the population live in permanent structures. A majority of the population live below the poverty line, further contributing to the lack of resources through which housing improvements can be made. In 2000, there were an estimated 751,000 households. UN-HABITAT projects that that number will leap to 1.1 million households by 2015. In 2000, only 60% of the population had access to improved water sources and only 31% had access to improved sanitation.

The Central African Real Estate Investments Society makes small loans for the repair of existing houses and larger loans (amounting to almost the total cost of the houses) for new construction. Interest rates are low, and repayment extends over a long period. Because of their higher credit ratings, salaried civil servants and employees of large trading companies receive most of the loans. Loans are made to mutual self-help groups and others for the construction of waterworks or electrical distribution systems and to individuals for the purchase of refrigerators, furniture, and other household equipment.

⁴³EDUCATION

The educational system is patterned on that of France, but changes designed by the government are being introduced gradually to adapt the curriculum to local needs. Education is provided free in government-financed schools. There are a few mission schools operated by religious groups; they receive little government aid but must comply with government guidelines. Education is compulsory the first six years of primary school (students between ages 6 and 12). A second stage of basic education covers a four-year course of study. Students may then choose to attend general secondary schools or technical schools, all of which offer three-year programs. The academic year runs from September to July. The primary language of instruction is French.

In 2001, there were about 411,000 students enrolled in primary schools. The pupil-teacher ratio at the primary level was 77 to 1 in 1999.

Specialized institutions include two agricultural colleges, a national college of the performing and plastic arts, and the University of Bangui, founded in 1969. In 2001, about 6,000 students were enrolled in tertiary education programs. The adult literacy rate for 2004 was estimated at about 48.6%, with 64.8% for men and 33.5% for women.

As of 2003, public expenditure on education was estimated at 1.9% of GDP.

⁴⁴LIBRARIES AND MUSEUMS

The French Institute of Scientific Research for Development and Cooperation maintains a research collection of 18,000 volumes in Bangui. The Agricultural Research Center in M'baïki has a library of 2,800 volumes. There is a municipal library in Bangui as well as a Roman Catholic mission library. The University of Bangui library has 26,000 volumes.

The Barthélémy Boganda Museum in Bangui (founded in 1964) includes collections on the ethnography, archaeology, and natural history of the country. There are regional natural history and anthropology museums in Bouar and M'Baiki. The Labasso Museum in Bangassou (1975) features archaeological and anthropological exhibits from the Nzakara and Zandé areas.

⁴⁵MEDIA

Bangui is linked by satellite for telephone communication with France, the United Kingdom, the United States, and Greece. The Republic has radiotelephone, telegraphic, and telex links with Paris. In 2003, there were an estimated two mainline telephones for every 1,000 people; about 1,200 people were on a waiting list for

telephone service installation. The same year, there were approximately 10 mobile phones in use for every 1,000 people.

Television broadcasting services are government owned and operated by Radio-Télévision Centrafrique. Television transmissions are available only in Bangui. Broadcasting is in Sango and French. In 2002, there were five FM and one AM radio stations along with one television station. Radio Centrafrique is operated by the state. Radio Notre Dame is held by the Roman Catholic church and Radio Ndeke Luka is backed by the Untied Nations. In 2003, there were an estimated 80 radios and 6 television sets for every 1,000 people. The same year, there were two personal computers for every 1,000 people and one of every 1,000 people had access to the Internet.

The nation's first daily newspaper, the government controlled *E Le Songo*, began publication in 1986. Its circulation in 1995 was 2,000. *The Centrafrique Presse*, was created by the government in 2001 to reflect the views of the ruling MLPC. *Echo de CentrAfrique* is a private daily newspaper but seems to be linked to the ruling party. *Le Citoyen*, *Be Afrika*, and *Le Democrate* are the most widely read private newspapers; however, many private papers publish sporadically. The official news agency is Agence Centrafricaine de Presse. *The Agence Centrafricaine de Presse* (ACAP) bulletin appears sporadically.

The constitution provides for freedom of speech and of the press. In 2000, the president dissolved the High Broadcast Council, which had been created to regulate the media. However, the government still seems to control much media and its content.

⁴⁶ORGANIZATIONS

The Chamber of Agriculture, Livestock Raising, Water, Forests, Hunting, and Tourism and the Chamber of Commerce, Industry, Mines, and Handicrafts have their headquarters at Bangui. In rural areas, cooperatives promote the production and marketing of agricultural products. There are some national professional and trade associations, including a major teachers union called the National Union of Teachers and School and University Administrators of the Central African Republic (NUTSUACAR). The National Olympic and Sport Committee (CNOS) coordinates about eight national youth sports groupings. Youth scouting organizations are active and there are a few Catholic youth organizations as well. There are national chapters of the Red Cross Society, Caritas, Habitat for Humanity, UNICEF, and the Society of St. Vincent de Paul.

⁴⁷TOURISM, TRAVEL, AND RECREATION

Development of the tourism industry in the Central African Republic has been held back due to periods of political unrest since the country gained independence from France in 1960. The main tourist attractions are hunting, fishing, the many varieties of wild animals, and the waterfalls. Of special interest are the falls at Boali and Kembé, and the megaliths of Bouar. Ecotourism is popular in the southern Dzanga-Sangha National Park.

Visitors must have a valid passport and a visa. A certificate indicating vaccination against yellow fever is also required.

In 2005, the US Department of State estimated the cost of hotel, food, and other basic expenses in the Central African Republic at \$201 per day.

⁴⁸FAMOUS CENTRAL AFRICANS

Barthélémy Boganda (1910–59), a dynamic leader of Central African nationalism, worked toward independence and attained virtually complete political power. The first president of the independent Central African Republic was David Dacko (1930–2003), who served from 1960 to 1966 and again from 1979 to 1981. Jean-Bédel Bokassa (1921–96) overthrew Dacko in 1966, proclaimed himself emperor in 1976, and was himself ousted by Dacko in 1979. Gen. André Kolingba (b.1936) seized power in 1981, and he served as president until he was defeated in the 1993 elections

by Ange-Felix Patassé (b.1937). Patassé served from 1993–2003, when he was deposed by rebel leader François Bozizé (b.1946).

⁴⁹DEPENDENCIES

The Central African Republic has no territories or colonies.

⁵⁰BIBLIOGRAPHY

Dun and Bradstreet's Export Guide to Central African Republic. Parsippany, N.J.: Dun and Bradstreet, 1999.

Kalck, Pierre and Xavier-Samuel Kalck. *Historical Dictionary of the Central African Republic*. 3rd ed. Lanham, Md.: Scarecrow Press, 2005.


Zeilig, Leo and David Seddon. *A Political and Economic Dictionary of Africa*. Philadelphia: Routledge/Taylor and Francis, 2005.





CHAD

Republic of Chad République du Tchad



CAPITAL: N'Djamena (formerly Fort-Lamy)

FLAG: The flag is a tricolor of blue, yellow, and red vertical stripes.

ANTHEM: La Tchadienne begins "Peuple Tchadien, debout et à l'ouvrage!" ("People of Chad, stand up and set to work!").

MONETARY UNIT: The Communauté Financière Africaine franc (CFA Fr), which was originally pegged to the French franc, has been pegged to the euro since January 1999 with a rate of 655.957 CFA francs to 1 euro. The CFA franc is issued in coins of 1, 2, 5, 10, 25, 50, 100, and 500 CFA francs and notes of 50, 100, 500, 1,000, 5,000, and 10,000 CFA francs. CFA Fr1 = \$0.00194 (or \$1 = CFA Fr516.5) as of 2005.

WEIGHTS AND MEASURES: The metric system is the legal standard.

HOLIDAYS: New Year's Day, 1 January; National Holiday, 11 January; Labor Day, 1 May; African Independence Day, 25 May; Independence Day, 11 August; Assumption, 15 August; All Saints' Day, 1 November; Proclamation of the Republic, 28 November; Christmas, 25 December. Movable religious holidays include 'Id al-Fitr, 'Id al-'Adha', Milad an-Nabi, Easter Monday, Ascension, and Pentecost Monday.

TIME: 1 PM = noon GMT.

¹LOCATION, SIZE, AND EXTENT

A landlocked country situated in northern Central Africa, the Republic of Chad has an area of 1,284,000 sq km (495,755 sq mi), extending 1,765 km (1,097 mi) n-s and 1,030 km (640 mi) e-w. Comparatively, the area occupied by Chad is slightly more than three times the size of the state of California. It is bounded on the north by Libya, on the e by the Sudan, on the s by the Central African Republic, on the sw by Cameroon, and on the w by Nigeria and Niger, with a total boundary length of 5,968 km (3,708 mi).

The Aozou Strip of Chad, an area along the northern border of about 114,000 sq km (about 44,000 sq mi), was occupied and annexed by Libya in 1973. In February 1994, the International Court of Justice rejected Libya's claim to the territory. Armed clashes broke out in 1983 with Nigeria over several islands in Lake Chad that had emerged as the water level fell.

Chad's capital city, N'Djamena, is located in the southwestern part of the country.

²TOPOGRAPHY

The country's most marked feature is Lake Chad, which is situated at the foot of a gently sloping plain, is surrounded by vast marshes and is fed chiefly by the Chari and Logone rivers. The surface area of the lake varies from about 9,842 to 25,641 sq km (3,800-9,900 sq mi). From this low point of 230 m (750 ft) above sea level, the land rises to a maximum of 3,415 m (11,204 ft) at Emi Koussi, an extinct volcanic peak in the Tibesti Mountains of northern Chad. The center of the country is primarily a shallow bowl known as the Bodélé Depression.

³CLIMATE

The three chief climatic zones are the Saharan, with a wide range of temperatures between day and night; the Sahelian, a semidesert; and the Sudanic, with relatively moderate temperatures. Extreme temperatures range from -12° to 50°C (10°-122°F); at N'Djamena the average daily maximums and minimums are 42°C (108°F) and 28°C (73°F) in April and 33°C (91°F) and 14°C (57°F) in December. The rains last from April (in the south) or July (farther north) through October. Average annual rainfall is about 76 cm (30 in) at N'Djamena. In the far south, it is as much as 122 cm (48 in), but at Faya-Largeau in the north, it averages only 2.5 cm (1 in). A severe drought affected two-thirds of the country from 1967 through 1973 and again in the early 1980s, especially 1984.

⁴FLORA AND FAUNA

Animal and plant life correspond to the three climatic zones. In the Saharan region, the only flora is the date-palm groves of the oases. Palms and acacia trees grow in the Sahelian region. The southern, or Sudanic, zone consists of broad grasslands or prairies suitable for grazing. Elephants, lions, buffalo, hippopotamuses, rhinoceroses, giraffes, antelopes, leopards, cheetahs, hyenas, snakes, and a variety of birds are found in the savanna country. As of 2002, there were at least 134 species of mammals, 141 species of birds, and over 1,600 species of plants throughout the country.

⁵ENVIRONMENT

With two national parks, five game reserves, and two Ramsar Wetlands of International Importance, about 9% of Chad's natural areas are protected. The chief environmental problem is increasing desertification after a decade marked by below-normal rainfall and periodic droughts. Warring factions in Chad have damaged the environment and hampered the efforts of the government to address environmental problems for 25 years. Locust swarms periodically cause crop damage. The availability of fresh water is also a major problem. Safe drinking water is available to 40% of urban

dwellers and 32% of the rural population. About 82% of the nation's renewable water resources are used for farming activity.

According to a 2006 report issued by the International Union for Conservation of Nature and Natural Resources (IUCN), the number of threatened species included 12 types of mammals, 5 species of birds, 1 type of reptile, and 15 species of plants. Endangered species in Chad include the black rhinoceros, Dallon's gerbil, and African wild ass. The Sahara oryx, also called the scimitar-horned oryx, is extinct in the wild. Elephant herds were reported greatly decimated in the 1970s.

⁶POPULATION

The population of Chad in 2005 was estimated by the United Nations (UN) at 9,657,000, which placed it at number 82 in population among the 193 nations of the world. In 2005, approximately 3% of the population was over 65 years of age, with another 48% of the population under 15 years of age. There were 98 males for every 100 females in the country. According to the UN, the annual population rate of change for 2005–2010 was expected to be 2.7%, a rate the government viewed as satisfactory. The projected population for the year 2025 was 16,979,000. The population density overall was 7 per sq km (19 per sq mi), but almost half of the area is desert, and almost half the population lives in the southwestern 10% of Chad.

The UN estimated that 24% of the population lived in urban areas in 2005, and that urban areas were growing at an annual rate of 4.71%. The capital city, N'Djamena, had a population of 797,000 in that year. Other cities and their estimated populations include Sahr (formerly Fort-Archambault), 193,800; Abéché, 187,900; and Moundou, 127,500.

⁷MIGRATION

At least 200,000 Chadians fled the country during the civil war in 1979-81, mostly to Cameroon and Nigeria. About 150,000 returned in 1982. In 1983, up to 200,000 of the estimated 700,000 Chadians in Nigeria were expelled as part of a general expulsion of foreigners. Beginning in 1983, tens of thousands of Chadians fled from Libyan-controlled northern Chad and other areas of the country. The government of Chad reported that more than 152,000 Chadians returned home between November 1985, when a general amnesty was proclaimed, and the end of June 1987. As of 1995, there were 42,900 Chadian refuges in Cameroon; 21,500 in the Central African Republic; 2,000 in Niger; and 1,300 in Nigeria. A total of some 10,500 Chadian refugees were repatriated from the Central African Republic between April 1995 and September 1997, and from Niger between December 1997 and January 1999. The Chadian government, in agreement with the United Nations High Commissioner for Refugees (UNHCR), decided to facilitate the repatriation of another 55,000 Chadian refugees between 1999 and the end of 2000.

As of 2004, there were 260,064 asylum seekers, refugees, and others of concern to UNCHR living in Chad, of which 52,663were refugees. Of the total migrant population, 88% were living in camps. In 2004, 39,261 Chadian refugees were in Cameroon and 5,023 were in Sudan. In that same year, countries of asylum for Chadians were Cameroon, the Central African Republic, and France. The net migration rate for 2005 was estimated as 0.11 per

1,000 population. The government views the migration levels as satisfactory.

⁸ETHNIC GROUPS

The basic population of Chad derives from indigenous African groups, whose composition has been altered over the course of years through successive invasions from the Arabic north. The present population is a mixture of at least 200 ethnic groups.

The population can be broadly divided between those who follow the Islamic faith and the peoples of the south, by which is meant the five southernmost prefectures. The Arab invaders brought Islam, perhaps as early as the 8th century, and today their descendants form a relatively homogeneous group, localized in the regions of Chari Baguirmi and Ouaddai, but mostly seminomadic. Muslim indigenous groups include Arabs, Toubou, Hadjerai, Fulbe, Kotoko, Kanembou, Baguirmi, Boulala, Zaghawa, and Maba. Some indigenous groups, such as the Salamat and the Taundjor, were largely Arabized by intermarriage over the years. Other Muslim peoples include the Fulani, the great sheep and goatherders of Chad.

Among the non-Muslim indigenous peoples, the most important (and the largest single group in Chad) are the Sara, about 30% of the population. They live in the valleys of the Chari and Logone rivers and are farmers of considerable skill. Others include the Ngambaye, Mbaye, Goulaye, Moundang, Moussei, and Massa.

There are about 150,00 nonindigenous inhabitants, of whom about 1,000 are French.

⁹LANGUAGES

More than 120 languages and dialects are spoken by the different ethnic groups, but Arabic is commonly spoken in the north and Sara and Sango languages in the south. French and Arabic are the official languages.

¹⁰ RELIGIONS

As of 2004, about 54% of the people are Muslims, 33% are Christians, and the remainder are followers of indigenous religions or no religion. Most of the people of northern Chad are Muslims. Islam, brought both from Sudan and from northern Nigeria, spread through the area around Lake Chad long before the coming of Europeans. Protestant and Catholic missionaries have been in the territory only in this century. A majority of the nation's Muslims are of the mystical Tidjani sect (also known as Sufism). Some indigenous religious elements are also incorporated into this Muslim practice. About 5–10% of the nation's Muslims are considered fundamentalists. Most of the people of southern Chad are Christian, with a majority of Roman Catholics. Protestants tend to be affiliated with evangelical groups. Followers of two minority religions, the Baha'i and Jehovah's Witnesses, also have small communities in the country. Some people of the south, particularly those living in the valleys of the Chari and Logone rivers, follow African traditional religions. There are also small communities of Baha'is and Jehovah's Witnesses.

The constitution provides for freedom of religion, but this right has been restricted by the government in some situations. For instance, the Islamic group Faid al-Djariahas has been banned because of religious customs that are considered to be non-Islamic. In 2002, the Catholic Church was formally admonished by the



LOCATION: 7°26′ to 23° N; 13°28′ to 2° E. BOUNDARY LENGTHS: Libya, 1,054 kilometers (655 miles); Sudan, 1,360 kilometers (845 miles): Central African Republic, 1,199 kilometers (745 miles); Cameroon, 1,047 kilometers (651 miles); Nigeria, 88 kilometers (55 miles); Niger, 1,175 kilometers (730 miles).

government for its sponsorship of a training program for election observers. The Minister of Territorial Administration claimed that the church was taking on the role of a political party, thus promoting an illegal combination of religion and politics. All religious organizations must be registered with the Department of Religious Affairs in the Ministry of the Interior. Though there is no state religion, a majority of the senior government officials are Muslim. Certain Muslim and Christian holidays are officially observed.

¹¹TRANSPORTATION

Chad suffers from poor transportation both within the country and to outside markets; its economic development depends on the expansion of transport facilities. During the rainy season, the roads become impassable and the economy slows down almost to a standstill. There are no railways.

In 2002 there were an estimated $33,400 \, \text{km} (20,754 \, \text{mi})$ of roads, of which only 450 km (280 mi) were paved. In 1992 there were

about 8,720 passenger cars and 12,350 commercial vehicles in use, including trucks and buses. The main export routes are to the Nigerian railhead of Maiduguri and the Cameroonian railhead of Ngaoundéré. A bridge across the Chari, linking N'Djamena to Kousséri, Cameroon, was completed in 1985. In the same year, a us\$19.2 million loan for road rehabilitation was provided by the IDA.

Most rivers flow but intermittently. On the Chari, between N'Djamena and Lake Chad, transportation is possible all year round. In September and October, the Logone is navigable between N'Djamena and Moundou, and the Shari between N'Djamena and Sarh. Total waterways cover 4,800 km (3,000 mi), of which 2,000 km (1,250 mi) are navigable all year.

Chad had an estimated 50 airports in 2004, only 7 of which had paved runways as of 2005. Air Tchad (60% state owned) provides internal service to 12 locations but suffers from lack of fuel and equipment. The international airport at N'Djamena was damaged in fighting in 1981, but is now served by several international carriers including Air Afrique, which is partly owned by Chad. Another major airport, developed as a military staging area, is located at Sarh. In 2003, scheduled airlines in Chad carried about 46,000 passengers on domestic and international flights.

¹²HISTORY

Fine prehistoric rock engravings and paintings can be found in northern Chad, dating from between 5000–2000 BC. In 2002, an international research team announced the discovery of the fossil remains of the earliest hominid on record. The six specimens, collected in Chad in 2001–2002 are the oldest hominid evidence, and are dated as between six and seven million years old.

As early as the 8th century AD, Arabs (Berbers) entered from the north and their records tell of the existence of great African empires—Kanem, Bornu, Baguirmi, and Ouaddai—between the 9th and 16th centuries. By the end of the 19th century, many small states south of Lake Chad became vassals of the northern sultanates, which conducted a flourishing slave trade.

Europeans began exploration of Chad in the 19th century. Chad was explored in part in 1822 by Dixon Denham and Hugh Clapperton, two British travelers. More detailed explorations were carried out by Heinrich Barth (1853) and Gustav Nachtigal (1870–71). In the decade after 1890, French expeditions gradually expanded French control of the lands to the south and east of Lake Chad. Completed conquest of the territory was achieved by 1913. The borders of Chad as they presently stand were secured by conventions between France and Germany (1894) and France and the United Kingdom (1898). In 1910, Gabon, Middle Congo, and Ubangi-Shari (which included Chad) were constituted administratively as colonies; together they formed French Equatorial Africa. Chad was separated in 1916 and became a colony in 1920.

On 26 August 1940, during World War II, French officials in Chad rallied to the Free French standard, making Chad the first colony to do so. N'Djamena, formerly Fort-Lamy, was an important Allied air base on the route to the Middle East, and from there Col. Philippe Leclerc's troops departed to fight in the North African campaign. After 1945, Chad became one of the territories of French Equatorial Africa in the French Union, and in the referendum of 28 September 1958 the territory of Chad voted to become an autonomous republic within the French Community. On

26 November 1958, the territorial assembly became a constituent assembly and proclaimed the autonomous Republic of Chad. On 11 August 1960, Chad achieved full independence, with François (later Ngarta) Tombalbaye as head of state and prime minister. On 4 April 1962, a new constitution was proclaimed, and a new government formed with Tombalbaye as president.

By 1965 power had been consolidated, and Chad was a one-party state. In 1965 there was full-scale rebellion in the Muslim north country, largely the result of Muslim resentment toward the Christian- and animist-oriented government in N'Djamena. Prominent in the rebellion was the National Liberation Front (Front de Libération Nationale—FROLINAT). In late 1968, President Tombalbaye requested and received the aid of French troops in combating the rebels. French troops were officially withdrawn from Chad in 1972 although technical advisers remained. In 1973, Libya, a major source of covert aid for the rebels, occupied and annexed the Aozou Strip in northern Chad.

On 13 April 1975, Tombalbaye's 15-year rule ended with an army coup and his assassination. Gen. Félix Malloum became the new president. Like his predecessor, Malloum was a Southerner whose rule was opposed by the Muslim north. In 1976, however, a faction led by Hissène Habré split with FROLINAT and eventually formed the Armed Forces of the North (Forces Armées du Nord-FAN). Goukouni Oueddei, a powerful leader from the north, with Libyan support, emerged as head of FROLINAT, but a FROLINAT advance south was stopped by additional French troops in 1978. In a government shuffle, Malloum named Habré prime minister in 1978, but the two broke in early 1979 as antagonism between Muslims and Southerners intensified. After Habre's FAN party seized control of the capital, Malloum resigned as president on 23 March 1979 and fled the country. In April Habré became defense minister and Oueddei interior minister in a coalition government, which in August was reconstituted with Oueddei as president. In November it became the interim Government of National Unity, representing 11 armed factions, with Oueddei remaining as president and Habré as minister of defense.

Fighting between FAN and government forces broke out in March 1980, and Habré was dismissed from the cabinet in April. France withdrew its forces from Chad in May, and the FAN occupied Faya-Largeau in June, as well as holding part of N'Djamena. By October, Libya had intervened on Oueddei's behalf, and, in December, an estimated 7,000 to 10,000 Libyan troops completed the conquest of Chad by occupying N'Djamena. Habré's forces fled to eastern Chad and the Sudan.

Libya's action and proposed union with Chad angered other African leaders and France; Oueddei himself may have become alarmed at the growth of Libyan influence. At Oueddei's request, Libyan troops withdrew in November 1981 and were replaced by a 3,600-man OAU peacekeeping force. These troops did nothing, however, to halt the FAN's subsequent advance from the east. On 7 June 1982, Habré's forces occupied the capital, and Oueddei fled to Algeria. Habré declared himself president of Chad on 19 October 1982

By early 1983, Habré's dictatorial regime had extended its control to southern Chad, but was meeting increasing difficulties in the north. Ousted president Oueddei formed a rival government and, with a rebel army of about 3,000, captured the northern town of Faya-Largeau on 10 August 1983, with the support of Libyan

aircraft and artillery. Although Habre's regime was characterized by widespread atrocities, France and the United States supported his quest for power, seeing him as a bulwark against Libya's Muammar el-Qaddafi. As of early 1984, Chad was effectively partitioned, with a chain of French military posts stretching across the center of the country. To the south, the Habré regime was consolidating its position. France subsequently moved its defensive line 100 km (60 mi) to the north. Northern Chad, however, remained under the control of Libya and Oueddei's rebel forces, and there were growing fears that Libya was moving to annex the area.

A November 1984 agreement between France and Libya called for both countries to withdraw their forces from Chad, but although France complied, Libya reneged. French troops returned in 1985 to help repulse an enemy offensive. On 8 August, Aozou, and with it the entire disputed strip, fell to Chad, but a Libyan counteroffensive recaptured the settlement on 28 August. However, after a damaging Chadian raid on an air base within Libyan territory on 5 September, Libya agreed to a cease-fire, effective 11 September. During 1987 fighting, Chad captured Us\$500 million to Us\$1 billion worth of Libyan military equipment, most of it intact. US-supplied Stinger missiles allowed Habré's forces to neutralize Libya's air force. In 1987 Libya withdrew, and Hissène Habré was officially recognized as president of the whole of Chad.

The struggle for Chad took another twist in November 1990. After a three-week campaign by guerrillas loyal to an ex-army commander, Idriss Déby, Habré's dictatorship fell. Déby was supported by Libya and Sudan, but he also was backed by the United States, France, and Nigeria. A French force of 1,200 assisted Déby against pro-Habré rebels, who were eventually put down in 1993.

In May 1992, Déby appointed a new prime minister, Joseph Yodoyman, who formed a new cabinet that included several opposition figures. A democratization process was agreed upon, parties were legalized and, by the end of 1992, 28 parties had registered. In April 1992, Yodoyman stepped down. He died in November.

A Sovereign National Conference that lasted from January to April 1993 brought together a diverse group of government, economic, military, and special interest representatives. It confirmed Déby as Chief of State, established a new transitional government, elected 57 counselors to a Higher Transitional Council (a quasilegislative body), and adopted the Transitional Charter, an interim constitution. This government was given a one-year mandate. Late in 1993, a technical commission of jurists was constituted, which began work on a new constitution, an electoral code, and a charter for political parties. In April 1994 Déby's mandate was extended by 12 months, and the work of the jurists was continued. Elections were scheduled for April 1995 but were postponed. The Transitional Council submitted a proposed constitution in 1994 calling for a directly elected president, a bicameral legislature, and a constitutional court.

Chad's long-standing territorial dispute with Libya over the Aozou Strip was taken up by the International Court of Justice in June 1993. On 3 February 1994, the Court rejected Libya's claim to Chadian territory. Libyan withdrawal was slow, but was fully completed by May 1994. French forces remained in the area despite Libyan protests. In December 1994 the government announced an amnesty for exiled opposition politicians and for political prisoners, excluding Habré. Opposition activity expanded afterwards, but Déby was accused of sponsoring harassment despite the am-

nesty. Opposition forces coalesced early in 1995, to form the Political Parties Concentration (CPP), which, joining with Western nations—notably France—began calling for changes in the administration of the Transitional Council. In March, ignoring such demands, the Transitional Council expanded its mandate to govern the country and removed the sitting prime minister. In August, the chairman of the Transitional Council resigned amid allegations of fiscal mismanagement. Later that month, the Council sponsored raids of opposition parties, and the government briefly detained a prominent opposition leader. Elections and the required constitutional referendum continued to be postponed.

In March 1996 the government signed a cease-fire agreement with 13 opposition parties for the constitutional referendum and following elections to take place. The agreement was brokered by Gabon in Franceville, with assistance from the Central African Republic and Niger. Though an election timetable was established and proceeded, numerous opposition groups, and particularly those who wished a federal governmental system rather than a unitary one, urged a boycott of the referendum polling. Despite these calls and opposition in the southern part of the country, 63.5% of the voters on 31 March 1996 agreed to adoption of the constitution.

The presidential elections could then proceed. The first round of voting took place on 2 June 1996 with Déby garnering 43.8% of the votes. The second round, held on 3 July was contested between Déby and Wadal Abdelkader Kamagoué, representing the URD (Union pour le renouveau et la démocratie), who had taken 12.4% of the voters in the first round. Déby was inaugurated as president on 8 August.

Legislative elections, though delayed again, took place in January and February 1997, with 658 candidates representing 49 political parties in polling for 125 national assembly seats.

Much of Déby's presidency since his 1996 inauguration has been engagement in negotiations or armed conflict with continuing dissident groups in the northern and southern regions of the country. Due to the desire to see the oil reserves from the Doba oil fields brought into production, his government has been particularly eager to bring a cessation to hostilities in the south, with mixed results. Outbreaks of violence continued to be reported in both the northern and southern regions, and in 1998, Youssouf Togoimi left the government and his position as Defense Minister to form the MDJT (Movement for Democracy and Justice in Chad), and organized an armed rebellion against the government.

The Chadian security forces continue to be charged with human rights violations by various internal and international rights organizations. In October 1996 Amnesty International also accused France of participating in these violations in Chad. Despite various disagreements over the years, France continues to see maintenance of an armed force in Chad as essential to securing its strategic position as a border state of Libya and Sudan. Déby's government also continues to be accused of harassing the opposition, including detentions, prosecutions, and jail terms. Chadian forces have taken part in the UN peacekeeping mission in the Central African Republic in 1998 and in the Democratic Republic of the Congo from September of that year.

In January 1998 Déby's government stated its intention of requesting extradition of Hissène Habré from Senegal in order to prosecute him for human rights abuses and embezzlement of gov-

ernment funds. In a separate approach toward Habré, the Chadian Truth Commission, which spent 15 months studying charges against the former president, has pressed for his criminal trial in Senegal, where he has lived in exile since his ouster in 1990. They are joined by several international human rights organizations. The Commission, in a 1992 report, estimated that Habre's forces killed 40,000 Chadians, most of the deaths being attributed to his National Security Service. Habré was indicted in 2000 on charges of torture and crimes against humanity, and placed under house arrest under the 1984 UN Convention Against Torture. However, in March 2001, Senegal ruled it did not have jurisdiction to try Habré in Senegal on torture charges during his tenure in power in Chad. On 18 August 2005, at the urge of Human Rights Watch, Prime Minister Pascal Yoadimnadji announced in a letter that all remaining Habré-era officials accused of human rights violations and still holding key government positions would be released from service of the Chadian government while awaiting trial.

On 20 May 2001, Déby won reelection as president with 63% of the vote in an election determined by credible sources to have been marked by fraud and vote-rigging. Six of the candidates opposing Déby were detained for questioning by the police, but were released within an hour. Although results from 25% of the polling stations were cancelled due to irregularities, Déby's reelection was confirmed and he was sworn in August for a second five-year term. During the campaign, Déby promoted a us\$3.5 billion development project from southern Chad to the coast of Cameroon. Supported by an international consortium of companies with the ExxonMobil affiliate EssoChad serving as the primary operator. The Chad/Cameroon Development Project was the largest development project in the history of Chad; as many as 11,000 workers developed the Doba oil fields of southern Chad, and built a 1070kilometer pipeline to transport the oil from land-locked Chad to the coast of Cameroon. Of the total investment, us\$2 billion of this was invested in Chad. Planned for a 25-year production phase, Chad began to export oil extracted from the Doba Basin in late 2003, adding an estimated us\$100 million to government revenues, an increase of approximately 40%. An estimated one billion barrels existed in oil reserves. The World Bank estimates that government income could increase annual government revenue from a minimum of us\$80 million to us\$100 million; Chad expects to receive between us\$2.5 billion and us\$5 billion in direct revenues from royalties, taxes, and dividends, depending on the price of oil over the Chadian oilfield's production period. Despite the increase in oil revenue, 80% of the population relies on agriculture and subsistance farming, herding, and fishing. Although the government committed 80% of its future oil revenues on health, education, rural development, infrastructure, environment, and water, according to the World Bank, the government of Chad distributed us\$67.7 million from oil revenues during 2004 for the priority poverty-reduction sectors, us\$4.2 million for the oil production region, and us\$12.7 million for the general budget.

In the first half of 2005, Chad netted us\$102.5 million in net revenues. Chad estimated its direct oil revenues for the whole year would reach us\$225 million.

In November 2001, relations between Chad and the Central African Republic (CAR) broke down when the CAR army chief of staff, François Bozizé, fled to Chad after being accused of involvement in a failed coup attempt. Chad and the CAR accused each

other of supporting dissidents in cross-border attacks. CAR President Ange-Félix Patassé claimed Chad was looking to annex part of the CAR's oil-rich north, as, according to Patassé, 85% of the rebels occupying the north and center of the country were Chadians. In March 2003, rebels overthrew President Ange-Félix Patassé, and approximately 400 Chadian troops were sent to help stabilize the situation and back the newly self-declared president, General Bozizé. The relations between the new CAR government and Chad have significantly warmed.

In January 2002, the Chadian government and Togoimi's MDJT reached a peace agreement, brokered by Libya. The accord provided for an immediate cease-fire, an amnesty for prisoners held by both sides, the integration of rebels into the national army, and government jobs for MDJT leaders. However, in May, fighting between the two forces broke out in the far north of the country, and 64 were killed. As of early 2003, skirmishing between government forces and the MDJT continued.

In January 2003, the government signed a peace agreement with the National Resistance Army (ANR), a rebel group operating in eastern Chad, near the border with Sudan and the Central African Republic. The accord provided for an immediate cease-fire and an amnesty for prisoners. The following December, a new peace agreement was signed with the northern rebels. Fighting between rebel groups, militias, and the government in the neighboring Darfur region of Sudan has driven upwards of 180,000 refugees into eastern Chad, as well as sparking clashes between these militias and Chad's military. Tensions also remained high along the Central African Republic and Libyan borders, especially due to increased CAR refugees, amounting to 52,000, from clashes between Central African rebels and the CAR.

Although Chad is peaceful in contrast to its neighbors, much of the money initially earned on the pipeline was reportedly used to buy arms, and the influx of refugees as well as the nearby political instability has contributed to the unease. Although the Chadian government attempted to broker a peace accord between the Sudanese government and the Darfur rebels in April 2004, the Chadian army itself clashed with the Janjaweed militia, and the conciliatory attitude the Chadian government has taken with the Sudanese government is thought to be partly responsible for the 2004 uprising in the capital.

Drought, locusts, and a cholera epidemic in western Chad, in addition to the influx in primarily women and children refugees, have also led to the general dissatisfaction of the 9.2 million people. Human rights criticism continued, fueled by such incidents as the imprisonment of a parliamentarian, and the brief censure of media organizations.

¹³GOVERNMENT

According to the constitution of 1962, Chad was an indivisible, secular, democratic, and social republic with a president and National Assembly. One-party rule was established and presidential elections were held on 15 June 1969, the first by universal suffrage. An official announcement on 16 June stated that President Tombalbaye, being the only candidate, had been reelected for a further seven years by 93% of the voters.

The National Assembly was dissolved after the coup of 13 April 1975 that ousted Tombalbaye. A provisional constitution, which came into force 16 August 1975, was abolished on 23 March 1979,

when President Malloum fled. In October 1982, a National Consultative Council was formed with two representatives from each prefecture and two from N'Djamena. This body was to draft a new constitution by 1990, but it was replaced in the Déby coup on 1 December 1990.

The three-month-long national conference in early 1993 established a new transitional government with a 57-member higher transitional council (elected by the 254 conference delegates) and a transitional charter.

Work on a new draft constitution began near the end of 1993, and a provisional document was drafted and made public in 1994. The constitution, approved in a March 1996 referendum, mandates a directly elected president serving a five-year term, a bicameral legislature, and a constitutional court. The 1996 presidential election under this constitution returned Idriss Déby to the presidency, and 1997 legislative elections brought an absolute majority to Déby's MPS party, with three opposition parties sharing the remaining 62 seats. Déby was reelected in May 2001, and his MPS party won an overwhelming majority in the 21 April 2002 elections for the National Assembly. Elections for the National Assembly were scheduled for April 2006. Although the 1996 constitution provides for a bicameral legislative branch, only the National Assembly functions, as the Senate has not yet been created. Senate members are to serve six-year terms, with one-third of representatives renewable every two years. Members of the National Assembly are elected for four-year terms in 25 single-member and 34 multi-member constituencies (155 seats total). In May, 2004, after an uprising in the capital that the president claimed was intended to overthrow him, the National Assembly approved a constitutional amendment that ended the two-term limit on the presidency, allowing Déby to run for a third term in 2006, which he won. Pascal Yoadimnadji was appointed prime minister on 3 February 2005.

¹⁴POLITICAL PARTIES

Prior to independence, Chad was split politically. The Northerners, predominantly Muslim, were supporters of the Party of African Reunion (Parti de Regroupement Africain). The non-Muslim southern farmers were supporters of the Chad Progressive Party (Parti Progressiste Tchadien-PPT). In 1958, the Legislative Assembly of Chad was controlled by PPT members, who had a majority of 42 of the 65 seats. In the election of 31 May 1959, the PPT obtained 57 seats in the new Assembly, and François (later Ngarta) Tombalbaye of the PPT became prime minister. In February 1960, four smaller parties joined forces to form the opposition African National Party (Parti National Africain—PNA). In 1962, the PNA was dissolved, and Chad became a one-party state. In 1973, the name of the PPT was changed to the National Movement for Cultural and Social Revolution (Mouvement Nationale pour la Révolution Culturelle et Sociale-MNRCS). Following the 1975 coup, the MNRCS was banned, and the National Assembly was dissolved. As a consequence, all formal political activity ceased.

In 1984, Habré established the National Union for Independence and Revolution (Union Nationale pour l'Indépendence et la Révolution—UNIR), with a 14-member Executive Bureau headed by himself and an 80-member Central Committee. After the Déby coup, his Patriotic Salvation Movement (MPS) took over. Parties were legalized in 1992, and eventually 28 registered with the au-

thorities. These parties have continued to evolve, unite, disband, and reform.

The 1996 constitution provides for many political parties, with approximately 60 involved politically or culturally. In the 2002 elections, seven major parties were represented in the National Assembly. The Patriotic Salvation Movement (MPS) had 110 assembly seats, the Rally for Democracy and Progress (RDP); 12, Federation Action for the Republic; (FAR) 9, National Rally for Development and Progress; 5, Union for Renewal and Democracy (URD); 5, National Union for Democracy and Renewal (UNDR); 3, with the remaining 11 seats spread over a variety of other parties.

¹⁵LOCAL GOVERNMENT

Chad is divided into 28 departments and 98 sub-prefectures, in addition to the city of N'Djamena. In many areas, the traditional chief still retains power as the head of his people.

¹⁶JUDICIAL SYSTEM

Since the 1990 coup, the structure and functioning of the judicial system has been seriously disrupted. Because of the breakdown of law and order, as well as interference by the government and the military, the judiciary was unable to handle criminal cases. Many magistrates went on strike in 1993 to protest difficult working conditions and nonpayment of salaries.

Traditionally, the legal system was based on a combination of French civil law and Chadian customary law. The judicial system consisted of four criminal courts, four magistrate courts, four labor tribunals, 14 district courts (in major cities), 36 justices of the peace (in larger townships), and a court of appeal (the Appellate Court of N'Djamena). A Supreme Court was inaugurated in 1963 and abolished in 1975. A Court of State Security was established in 1976. Courts-martial, instituted early in the Déby regime to try security personnel, no longer operate and the remaining military magistrates sit as civilian judges on the N'Djamena Court of Appeals. In most rural areas where there is no access to these formal judicial institutions, sultans and chiefs preside over customary courts. Their decisions may be appealed to ordinary courts.

Under the transitional charter, the Appellate Court of N'Djamena was charged with responsibility for constitutional review as well as review of decisions of lower courts and criminal convictions involving potential sentences of over 20 years.

The 1996 constitution guarantees an independent judiciary. Though a Supreme Court has been created and a functioning judicial system exists, it is clear that there continues to be significant interference in its independence, as the president names most judicial officials. The Supreme Court consists of one chief justice, appointed by the president, and 15 councilors chosen by both the president and National Assembly, all lifetime appointments. A Constitutional Council made up of nine judges elected to nine-year terms has the power to review legislation, treaties, and international agreements prior to their adoption. In local contexts, customary and traditional law is recognized to the extent it does not interfere with national law or public order.

In 2000, the chief justice of the Supreme Court demoted two Supreme Court justices, reportedly because they made a decision which adversely affected the interests of the chief justice. A Superior Council of Magistrates is to act as a guarantor of judi-

cial independence, and in 2001, sanctioned several justices for malfeasance.

¹⁷ARMED FORCES

In 2005, Chad's armed forces totaled 30,350 active personnel, with 25,000 in the Army, 350 in the Air Force, and the remainder in the Republican Guard. The gendarmerie and other paramilitary forces totaled about 4,500. The Army's equipment included 60 main battle tanks, over 174 reconnaissance vehicles, 29 armored personnel carriers and 5 pieces of artillery. The Air Force had two combat capable aircraft that were also used as training aircraft. About 950 French troops were based in Chad. The defense budget in 2005 totaled \$57.4 million.

¹⁸INTERNATIONAL COOPERATION

Chad was admitted to UN membership on 20 September 1960 and is a member of ECA and several nonregional specialized agencies. It is also a member of the African Development Bank, the ACP Group, the Central African States Development Bank (BDEAC), the Monetary and Economic Community of Central Africa (CEMAC), the Organization of the Islamic Conference (OIC), G-77, the New Partnership for Africa's Development (NE-PAD), and the African Union. Chad joined the WTO 19 October 1996. The nation is part of the Franc Zone and the Community of Sahel and Saharan States (CENSAD). Chad is part of the Nonaligned Movement and the Organization for the Prohibition of Chemical Weapons. Chad, Cameroon, the Central African Republic, Niger, and Nigeria are members of the Lake Chad Basin Commission, formed in 1964. Chad is also active in the Interstate Commission for the Fight Against the Drought in the Sahel. In other environmental cooperation efforts, Chad is part of the Convention on Biological Diversity, Ramsar, CITES, the Montréal Protocol, the Nuclear Test Ban Treaty, and the UN Conventions on Climate Change and Desertification.

¹⁹ECONOMY

Water-resource limitations are the critical factor influencing the Chadian economy. Much of the country is desert suitable only for very limited agriculture and livestock production, while the remainder is threatened by periodic drought. Petroleum and natron are the principal mineral resources. Key industry is centered on cotton processing. Periodic civil war has compounded Chad's chronic negative trade imbalance. It was estimated that the Chadian GDP grew by approximately 0.6% during 2000 and was forecast to grow considerably after oil from the Chad-Cameroon pipeline was expected to begin flowing in 2004.

Services was Chad's primary sector, accounting for 37.7% of GDP in 2005, but agriculture employs the majority of Chadians. Approximately 80% of the population engages in farming and livestock, accounting for 23.7% of the GDP in 2005. Sorghum, millet, and groundnuts are the principal food crops, while cassava, rice, dates, maize, and wheat augment domestic consumption. While most groundnut production is consumed locally or turned into oil, Chadian groundnuts also make their way to Central African markets. Chad also has a successful sugar production agroindustry. Cotton is a principal export commodity, but the sector suffered considerably from a variety of ills. The 75% state-owned cotton company was reorganized in 1986, but a steady decline in

international prices for cotton reduced foreign exchange earnings in the late 1980s. Cotton's share of total exports fell from 80% in 1990 to 40% in 1999.

Livestock production accounted for 12% of exports in 2000. Much of the industry is conducted following seasonal rain patterns and, as a result of the extended drought, is increasingly centered in the south.

In January 1994 France suddenly devalued the CFA franc, causing its value to drop in half overnight. Immediately, prices for almost all imported goods soared, including prices for food and essential drugs, like those to combat malaria. The devaluation, long expected in the investment community, was designed to encourage new investment, particularly in the oil sector, and discourage the use of hard currency reserves to buy products that could be grown domestically. In 1999, an American-led group (Exxon, Shell, and Elf) planned to produce 150,000 to 250,000 barrels of oil per day from fields in the Doba region in the south of Chad, from reserves estimated at one billion barrels. Smaller oil reserves north of Lake Chad were slated to be used by the government for power generation.

The rate of growth of the GDP has been impressive in previous years, jumping from 9.9% in 2001 and 2002, to 11.3% in 2003, and 29.7% in 2004; in 2005 it was expected to fall back to 6.0%. This impressive economic expansion can be attributed to the newly established oil exploitations in southern Chad. The inflation rate also registered a dramatic evolution, dropping from 12.4% in 2001, to -5.3% in 2004. However, a deflated currency poses problems to Chad's export economy and its competitiveness on world markets. In addition, Chad suffers from its landlocked position and high energy costs, and continues to be dependent on foreign aid for most private and public sector investment projects.

²⁰INCOME

The US Central Intelligence Agency (CIA) reports that in 2005 Chad's gross domestic product (GDP) was estimated at \$18.3 billion. The CIA defines GDP as the value of all final goods and services produced within a nation in a given year and computed on the basis of purchasing power parity (PPP) rather than value as measured on the basis of the rate of exchange based on current dollars. The per capita GDP was estimated at \$1,900. The annual growth rate of GDP was estimated at 14%. The average inflation rate in 2005 was 5.5%. It was estimated that in 2005 agriculture accounted for 23.7% of GDP, industry 38.6%, and services 37.7%.

Foreign aid receipts amounted to \$247 million or about \$29 per capita and accounted for approximately 10.6% of the gross national income (GNI).

The World Bank reports that in 2003 household consumption in Chad totaled \$1.350 billion or about \$158 per capita based on a GDP of \$2.6 billion, measured in current dollars rather than PPP. Household consumption includes expenditures of individuals, households, and nongovernmental organizations on goods and services, excluding purchases of dwellings. It was estimated that for the period 1990 to 2003 household consumption grew at an average annual rate of 2.4%. It was estimated that in 2001 about 80% of the population had incomes below the poverty line.

²¹LABOR

Over 80% of all Chadian workers are involved in subsistence agriculture, animal husbandry, or fishing. There is no data on the size of the nation's workforce or on its unemployment rate.

Although workers (except those in the armed forces) can form or join unions, authorization must be granted by the ministry of the interior. The right of collective bargaining is protected under the law, but the government can intervene under certain circumstances. The right to strike is also protected but in the public sector is limited by a decree that requires minimum services to be maintained. Over 90% of employees in the formal economy were unionized, excluding herders and subsistance cultivators.

Child labor in Chad is a problem. Although minors under the age of 18 are prohibited from working under circumstances that would impair the health, safety, or morals of a child, the means to enforce the law were lacking from the government. About one-fifth of all children between the ages of 6 and 18 worked in the informal economy in urban areas. Children were also employed throughout the country in the agricultural and herding sectors, as well as manual laborers, street vendors, and helpers in small shops in the country's urban centers.

The minimum wage of \$51 per month in 2005 was insufficient to support a worker and family. Most employment is limited to 39 hours per week, with overtime for additional hours. Agricultural workers are limited to an average of 46 hours per week. All workers are entitled to a consecutive 48 hours of rest each week. Although there are occcupational safety and health standards, these are rarely followed in the private sector and are nonexistent in the civil service.

²²AGRICULTURE

Only 2.6% of Chad's land is cultivated. Agriculture engaged 80% of the active population in 2005, and accounted for 23.7% of GDP. Prolonged periodic droughts and civil war and political instability have cut agricultural production and necessitated food relief. Because of drought, annual cereal production can widely fluctuate. Chad's cereal yield during 2002–04 was 713 kg per person, up from 659 kg per person during 1992–94.

Since the 1960s, cotton crops have accounted for a high percentage of Chad's export earnings. Cotton growing began about 1929 and spread gradually throughout southern Chad. Production was 84,500 tons in 2004, still far below the high of 174,062 tons in 1975–76. Production is dominated by the parastatal Cotton-Tchad, which regulates output, operates the ginneries and cottonseed-oil works, and markets and exports both cotton and cottonseed. Chad's medium staple cotton is sold to 20 different countries; Germany, Portugal, and Japan are the principal customers. Although most cotton is exported, factories in Chad produce cottonseed oil for domestic consumption.

Production of peanuts has rapidly increased since the early 1990s, rising from an annual average of 164,000 tons during 1989–91 to an estimated 450,000 tons in 2004. Millet is the basic food-stuff (except in the Lake Chad area, where corn is the main cereal). Production of millet totaled 430,000 tons in 2004. Rice production was about 109,000 tons in 2004; corn production amounted to 120,000 tons that year. Other products, with 2004 production figures, include cassava, 325,000 tons; yams, 230,000 tons; and

sweet potatoes, 64,000 tons. Sugarcane production on a Frenchmanaged irrigated estate of about 3,000 hectares (7,400 acres) on the Shari River yielded 366,000 tons in 2004.

²³ANIMAL HUSBANDRY

About 36% of the total land area of Chad is given over to pastureland. In 2004 there were about 2.57 million sheep, 5.72 million goats, and 6.4 million head of cattle; more than 1.5 million cattle died during the 1984–85 drought. In 2004 there were about 735,000 camels, 388,000 asses, 273,000 horses, and 5,200,000 chickens. Actual totals may have been considerably higher because herders are reluctant to declare the extent of their herds and flocks, because all full-grown animals are subject to taxation.

Live cattle, sheep, and goats are exported, with considerable smuggling, to Nigeria. Also important are exports of meat, hides, and skins. In 2004, about 125,000 tons of meat were produced. Livestock is Chad's second most important export, after cotton.

²⁴FISHING

Fish, either fresh or dried, forms an important element in the diet of the people living in the major valleys. The catch from the Chari and Logone rivers and the Chad Basin was approximately 70,000 tons in 2003. Production is far below potential.

²⁵FORESTRY

Chad has wooded areas covering more than 25% of its land area but no real forests. The only exportable forest product is gum arabic, the yield of which has averaged 300 to 400 tons a year. Roundwood removals were estimated at 7 million cu m (247 million cu ft) in 2003, 89% for fuel. Acacia trees were extensively planted in 1978.

²⁶MINING

The mineral industry was poised to become a significant segment of Chad's economy as the Doba Basin petroleum project got under way. Exportation of crude oil began in 2004. Nonfuel mineral production in 2004 included: gold (150 kg); aggregate, sand and stone (300,000 metric tons); natron or soda ash (12,000 metric tons); and salt (9,000 metric tons) The country's undeveloped mineral resources included bauxite, columbium (niobium)-tantalum, diatomite, graphite, kaolin, quartz, soapstone, tin, thorium, tungsten, and uranium. There were also occurrences reported of chromite, copper, diamond, iron, lead, nickel, titanium, and zinc. The government actively encouraged foreign investment in the development of domestic hydrocarbons, but Chad's landlocked geography and lack of infrastructure and water remained impediments to development.

²⁷ENERGY AND POWER

Although Chad lacks coal, natural gas, and hydroelectric sources, the country does have crude oil reserves that as of 1 January 2004, have been placed at 900 million barrels, with production in 2003 at 36,000 barrels per day. Continental Oil Co., in association with Shell Oil, struck oil in the Kanem area, north of Lake Chad, in 1978, and wells briefly produced 1,500 barrels a day (about 80% of national consumption) before fighting disrupted the operation in 1980. An Exxon-led consortium drilled eight wells in the south during 1985–86. In 1988, interest in the region renewed, and in

November 1996 Exxon and the government of Chad signed an agreement outlining the development of oil reserves in the Doba basin. In July 2003 the first oil began to be pumped following the completion of the Chad-Cameroon pipeline, which was built with the aid of a \$93 million loan from the World Bank. A second project to develop oil fields in the Sedigi Basin (with reserves put at 150 million barrels) has been delayed. The problem arose after it was found that the pipeline to carry oil from the Sedigi Basin to a refinery and power plant in the capital of N'Djamena was of such poor quality that it could not be used.

All of Chad's power plants are thermal. The two at N'Djamena provide most of the national output. As of 2002, only around 2% of the households in Chad had access to electricity and the majority of the country's population must rely upon wood for fuel. Production of electricity rose from about 31 million kWh in 1968 to 92 million kWh in 2000, and 101 million kWh in 2002, all generated by fossil fuels. In 2002, consumption of electricity in Chad totaled 94 million kWh. Installed capacity in 2002 was 29,000 kW.

²⁸INDUSTRY

The industrial sector accounted for about 38.6% of GDP in 2005. Because it lacks power and adequate transportation, Chad is industrially one of the least developed countries in Africa. Cotton processing is the largest activity. Cottonseed oil is processed at Sarh and Moundou. Coton-Tchad, the state-owned company that produces and exports cotton, is the country's main manufacturing concern, and many of its subsidiary operations (including oil and soap) were being privatized in 2002.

Other enterprises include several modern slaughterhouses, a flour mill complex, a sugar refinery, and textile plants. There are also rice and peanut oil mills, a brewery, a soft-drink plant, a soap factory, and a cigarette factory. Factories at N'Djamena also produce bicycles and mopeds, radios, and perfume.

The construction sector was growing in 2002, with investment in roads and schools, among other public works projects. There was interest in building a cement factory in the Mayo Kebbi region in 2002, and plans to produce detergent and establish assembly plants for agricultural equipment. If electrical costs could be reduced, light industry could be further developed.

Oil exploration in Chad began in the 1970s in the northern Lake Chad Basin and the Doba Basin in southern Chad. Chad's full hydrocarbon potential has yet to be fully determined. The Chad-Cameroon oil pipeline, with estimated production at 225,000 barrels per day, was completed in 2003. There were plans in 2002 to build a refinery in N'Djamena, to make Chad self-sufficient in oil products. The development of Chad's petroleum sector is aimed in part at raising electricity output, which is crucial to Chadian industry. Only 2% of households in Chad are supplied with electricity.

The share of the industry in the GDP has dramatically increased to 35.6% in 2004, and was largely due to investment in the oil industry; agriculture accounted for 22.6% of the GDP, but was by far the largest employer; services came in first with a 41.7% share of the economy.

²⁹SCIENCE AND TECHNOLOGY

N'Djamena has an institute for cotton research, founded in 1939. The University of N'Djamena, founded in 1971, has faculties of sciences and of medicine and health. In 1987–97, science and engineering students accounted for 14% of college and university enrollments. There is a national telecommunications school in Sarh. Most research in Chad is dependent on foreign scientists and technicians; however, many foreign personnel were evacuated during the fighting of the early 1980s.

³⁰DOMESTIC TRADE

As of 2002, more than 80% of the population was employed in agriculture, either in subsistence farming, herding or fishing. Most local produce is sold directly to consumers or to intermediaries and barter is common. Company agents and intermediaries buy export crops at local markets or directly from the producers for sale to large companies. Distribution is largely unstructured, except for a few international and local companies. Most sell through retail points. A large portion of produce is transported by animals and carts, but trucks operate as well.

The country's domestic economy continues to rely heavily on foreign investment from the European Union for both private and public sector concerns. Business hours are 7:30 AM 3:30 PM, Monday through Thursday, and 7:30 AM to 1:00 PM, on Friday. Commercial hours are generally from 7:30 AM to 12:30 PM and 4 PM to 8 PM. Offices are closed Friday afternoons during Muslim prayer time and on Sundays.

³¹FOREIGN TRADE

Cotton is Chad's primary export, making the economy's trade balance vulnerable to fluctuations in world cotton prices and the rising competition of synthetic materials. In 2000, exports totaled \$172 million, and imports amounted to \$223 million. Cotton accounted for 50% of exports that year, with cattle exports contributing 35%. Exports of textiles and fish products accounted for most of the remaining 15%. Leading imports in 1998 were machinery and transportation equipment, industrial goods, petroleum products, foodstuffs, and textiles.

In 2004, exports reached \$365 million (FOB—free on board), while imports grew to \$501 million (FOB). The bulk of exports went to the United States (67.8%), China (21.5%), Portugal (4.3%), and South Korea (1.4%). Imports mainly came from France (21.9%), Cameroon (16.1%), the United States (10.8%), Portugal (10.4%), Germany (6.4%), and Belgium (4.6%).

³²BALANCE OF PAYMENTS

Normally Chad has a deficit in trade and services that is offset, or nearly offset, by foreign assistance, largely from France. France contributed over 30% of all international financial assistance to Chad between 1990 and 1996. Due to Chad's receipt of foreign aid, it was able to maintain a small budget surplus in 1998. Chad's current account deficits have ranged between 17% and 21% in recent years, figures deemed acceptable by international financial institutions for developing countries. Chad's levels of external debt have been moderate, and the country has in general met its repayment schedule.

The US Central Intelligence Agency (CIA) reported that in 2000 the purchasing power parity of Chad's exports was \$172 million while imports totaled \$223 million resulting in a trade deficit of \$51 million.

(In millions of US dollars)				
Current Account		-37.		
Balance on goods	-76.8			
Imports	-212.1			
Exports	135.3			
Balance on services	-144.6			
Balance on income	-7.4			
Current transfers	191.0			
Capital Account				
Financial Account		76.		
Direct investment abroad	-0.6			
Direct investment in Chad	27.1			
Portfolio investment assets				
Portfolio investment liabilities				
Financial derivatives				
Other investment assets	0.6			
Other investment liabilities	49.2			
Net Errors and Omissions		-33.		
Reserves and Related Items		-5.		
() data not available or not signific	ant			

The International Monetary Fund (IMF) reported that in 1994 Chad had exports of goods totaling \$135 million and imports totaling \$212 million. The services credit totaled \$55 million and debit \$199 million.

Exports of goods and services reached \$2.3 billion in 2004, dramatically increasing from \$547 million in 2003. Imports grew from \$1.4 billion in 2003, to \$1.5 billion in 2004. The impressive performance of the exports sector can be attributed to the newly established oil exploitations in southern Chad. The resource balance was consequently negative in 2003, reaching -\$859 million, and positive in 2004, swelling at \$759 million. The account balance was negative in both years, however, improving from -\$1 billion in 2003, to -\$786 million in 2004. Foreign exchange reserves (including gold) grew to \$283 million in 2004, covering less than three months of imports.

33BANKING AND SECURITIES

As of 1999 there were six banks in Chad, including Banque de Developpement Tchadienne (BDT), Banque Tchadienne de Credits et de Depots (BTCD), Banque Meridien BIAO Tchad (BMBT, privately owned), Financial Bank Tchad, Banque Commercial du Chari (BCC), and the Banque Agricole du Soudan au Tchad (BAST). Estimated assets of Chad's banking system were about \$100 million in 2002. Two major Chadian banks, BTCD and the BDT, were privatized in 1999. The International Monetary Fund reports that in 2001, currency and demand deposits—an aggregate commonly known as M1—were equal to \$189.2 million. In that same year, M2—an aggregate equal to M1 plus savings deposits, small time deposits, and money market mutual funds—was \$202.7 million. The discount rate, the interest rate at which the central bank lends to financial institutions in the short term, was 6.5%.

There were no securities exchanges in Chad, but a financial market was planned between the member countries of the UDEAC

(Cameroon, Central African Republic, Chad, Congo/Brazzaville, Gabon, and Equatorial Guinea) to open by December 2000.

³⁴INSURANCE

In 1986, there were three local companies and about a dozen French companies providing insurance in Chad. The domestic insurance companies operating in 1999 included Societe Mutuelle d'Assurances des Cadres (SMAC), Faugere and Jutheau (les Assureurs Conseils Tchadiens), and Star Nationale.

³⁵PUBLIC FINANCE

Customs duties are the principal revenue source. Privatization of government-owned enterprises continues under IMF restructuring plans. The government spent an estimated 20% of GDP in 1999, and has made incremental progress with structural reforms since 1995.

The US Central Intelligence Agency (CIA) estimated that in 2005 Chad's central government took in revenues of approximately \$765.2 million and had expenditures of \$653.3 million. Revenues minus expenditures totaled approximately \$111.9 million. Total external debt was \$1.5 billion.

³⁶TAXATION

A graduated income tax is imposed on civil servants and others who are paid fixed salaries or who have sufficient income. A head tax is imposed on all other persons, the amount varying according to regional levels of prosperity. There is also a domestic turnover tax, and a corporate minimum tax. Further revenue is derived from business and professional licensing, from taxes on business transactions, real property, and profits, and from mining royalties.

In 1999, company taxes were 45% of corporate profit and 25% of rental properties income.

³⁷CUSTOMS AND DUTIES

Customs duties, which are ad valorem, range from 5% on essential items to 30% for less essential products, in addition to an 18% value-added tax (VAT) applicable to all but the most basic goods. There is an extra tax on luxury products of 20% and automobiles had an excise tax of 51%. There are no quotas and import licenses are no longer required. Prohibited imports include live animals, arms and munitions, pornography, narcotics, illicit drugs, and explosives.

³⁸FOREIGN INVESTMENT

Under the investment code issued in 1987, the government officially encouraged foreign private investment on two conditions: that the enterprise benefit the local population and that local materials be processed as far as possible. The code offers full foreign ownership to companies in Chad, except in national security or strategic industries. Benefits include preferential export duties and taxes, restrictions on the import of similar competitive products, preference in financial assistance from the Development Bank of Chad, and possible exemption from the sales tax and other fees and taxes for 15 years. The present government took over by coup after years of civil war in 1990 (and subsequently has won two elections in which international observers have charged fraud and intimida-

tion) and political turmoil, compounded by Chad's environmental difficulties, has delayed significant foreign investments.

By far the most ambitious and innovative foreign investment project underway is the \$3.7 billion Chad-Cameroon Petroleum Development and Pipeline Project, which entails drilling about 300 oil wells in Chad's Doha fields (\$1.7 billion) and constructing a \$2.2 billion, 1,070-km (670-mile) pipeline to carry the oil across Cameroon and out into the Atlantic to a floating storage and loading facility for shipment to Europe and the United States.

The Chad-Cameroon pipeline is the largest energy infrastructure project in Africa and has taken decades to bring about. Though the first discovery well in the Doha field was drilled in 1974, it was not until 1994 that Houston-based ExxonMobil determined that at least one billion barrels of oil could be extracted, making investment profitable. Four years later a complex agreement had been reached between the oil companies consisting of ExxonMobil (operator with 40% of private equity), ChevronTexaco (25% of private equity), and Petronas of Malaysia (35% of private equity), with Elf and Shell dropping out in 1999, the World Bank and other international financial institutions, and the Chad government.

The World Bank's contribution amounts to only 2.7% (including loans to Chad and Cameroon to finance their government's share in the project), but the sign of its support was essential for the participation of the other investors. The pipeline project has World Bank backing on condition that there not be environmental damage and that the revenue be put into social welfare and development projects.

The government of Chad agreed to give up some of sovereign control by having project management and expenditure overseen by an independent nine-member oversight committee, with four members from outside institutions and five representing Chad's religious, political, and community institutions. Revenues will go first to an escrow account in London, then to two commercial banks in Chad where the oversight committee is to see that 80% goes to priority areas (education, health, housing, and rural infrastructure) and 10% to a savings fund for the future, with the rest distributed according to a formula devised by the committee.

For their part, the oil companies have been obliged to make over 60 changes in the proposed pipeline route to accommodate social and environmental concerns and to offer a "Sears catalogue" of items (bicycles, sewing machines, plows, community wells) as compensation to villagers along the route. The Clinton administration put an Export-Import Bank loan guarantee of \$158.1 million behind the pipeline and the Bush administration approved OPIC insurance up to \$250 million for Houston-based Pride International, which is drilling oil wells for the project. The pipeline was due to begin operations in late 2004. Chad is expected to derive about \$100 million a year in revenue from the sale of the oil from the three fields being developed, with a total of \$2.5 billion over the estimated 28-year life of the project. Even before revenues began to flow, however, President Idriss Déby, in early 2003, dismissed the head of the oversight committee because the official opposed with the president's plans to use the revenue on such items as prisons and automobiles.

Foreign direct investment (FDI) in Chad in 1995 was only \$7 million, or 0.6% of GDP, but from 1997 to 2000, the range was \$15 million to \$16 million. In 2001, FDI rose to \$80 million as con-

struction on the Chad-Cameroon pipeline got underway, eclipsing previous levels of foreign investment. Historically, Chad has depended upon FDI for over 50% of the capital in Chadian enterprises, the majority from France. Other sources of foreign investment include the United Kingdom, South Korea (gold mining), the Netherlands (MSI cellular telephone services), Egypt (Orascom cellular telephone services), Sudan (oil production and refining north of Lake Chad), and Libya (hotels and real estate investments).

The oil industry has dramatically increased the levels of capital inflows. Thus, in 2004, it is estimated that foreign direct investments grew to \$537 million, or 12.5% of the GDP. US companies dominate investments in the oil sector, but France continues to lead the field in most other sectors—cotton, sugar, electricity, water, construction, transportation, and other small industries.

³⁹ECONOMIC DEVELOPMENT

Foremost among governmental objectives are the expansion and improvement of the transportation and telecommunications network, the expansion and diversification of agriculture, and the attainment of food self-sufficiency. These goals were far from being met in 2003, but a steadily increasing trade balance reflects a growing economy. Petroleum reserves promise future rewards.

Net loans and grants from international financial institutions and UN organizations in 1994 totaled \$109 million. Chad received a total of \$238 million in economic aid in 1995, including \$41 million from the World Bank, \$13 million in concessional aid from the African Development Bank, and \$6 million in concessional support from the International Monetary Fund (IMF). In 1997, Taiwan committed \$125 million, and \$30 million was given by the African Development Bank. Chad was \$1.1 billion in debt in 2000.

In 2000, Chad negotiated a \$48 million (subsequently augmented to \$62 million) Poverty Reduction and Growth Facility (PRGF) with the IMF, which was due to expire in December 2003. In 2001, the IMF announced Chad qualified for debt relief under the Heavily Indebted Poor Countries (HIPC) initiative. Chad began exporting oil in late 2003, and the country aims to use its oil revenue to alleviate poverty. CotonTchad, the cotton parastatal, was being privatized in 2002.

2003 and 2004 saw an explosive growth of the economy as a result of a booming oil sector. By 2005, this growth was expected to slow down however, as a result of diminished oil production levels, and an incapacity of the government to spend excess oil revenues on crucial public projects. Other sectors that are expected to perform well are cattle production and cotton, although predictions are more moderate for the latter. An area that poses major problems is energy production—energy prices in Chad are among the highest in the world and only a fraction of the population has access to electricity.

⁴⁰SOCIAL DEVELOPMENT

Social services were introduced in Chad very slowly and have been largely disrupted by warfare. Salaried workers are entitled to old age, disability, and survivorship benefits. There are no statutory benefits for sickness, but there is a 50% maternity benefit for employed women. Employed persons are covered by a work injury law that is funded by employer contributions. Family allowances

are available for working parents, and there is a birth grant awarded for the first three births of the first marriage.

The position of women in Chad is a subordinate one. While property and inheritance laws do not discriminate against women, tradition and local custom favors men. Women generally receive less education than men, and do not have equal job opportunities. Rural women do most of the strenuous agricultural work in the fields, and girls are often married as young as 11 or 12. Female circumcision, also known as female genital mutilation, is widespread. Domestic violence and abuse are common, and women have limited recourse. Child labor continues to be a major problem.

The government's human rights record remains poor. A pattern of arbitrary violence continues, including arbitrary arrest and detention, torture, beatings, and other abuse. Prison conditions are life-threatening. The government continues to hold political prisoners, and restricts freedom of speech and religion.

⁴¹HEALTH

In 1987 Chad had 4 hospitals, 44 smaller health centers, 1 UNI-CEF clinic, and 239 other clinics—half under religious auspices. Many regional hospitals were damaged or destroyed in fighting, and health services barely existed in 1987. Public health care expenditures were estimated at 2.9% of GDP. As of 2004, it was estimated that there were fewer than 3 physicians, 15 nurses, and 2 midwives per 100,000 people.

All medicine, antibiotic, and vaccine imports must be authorized by the Ministry of Health. The most common diseases are schistosomiasis, leprosy, malaria, spinal meningitis, tuberculosis, and yaws, as well as malnutrition. Immunization rates in 1999 were very low for children up to one year of age: diphtheria, pertussis, and tetanus, 21%, and measles, 30%. In 2000, 27% of the population had access to safe drinking water and 29% had adequate sanitation.

Chad had a birth rate of 43 per 1,000 people in 1999. The infant mortality rate in 2005 was 93.13 per 1,000 live births. Maternal mortality has increased to one of the highest rates in Africa. Over 300 women died in childbirth or pregnancy per 100,000 live births. As of 2000, only 4% of married women (ages 15 to 49) used any form of contraception. In Chad, 60% of the women underwent female genital mutilation.

The average life expectancy in 2005 was estimated at 47.18 years. The HIV/AIDS prevalence was 4.80 per 100 adults in 2003. As of 2004, there were approximately 200,000 people living with HIV/AIDS in the country. There were an estimated 18,000 deaths from AIDS in 2003.

⁴²HOUSING

Forty thousand buildings and homes were destroyed during the civil war. According to the latest available figures, the total housing stock numbered 700,000, with 7.2 people per dwelling. In 2000, about 27% of the population had access to improved water systems and only 29% had access to improved sanitation systems.

⁴³EDUCATION

The educational system is patterned on France's, and the primary language of instruction is French. Arabic is used in some schools. Private schools of an exclusively religious character (such as the catechism classes of Christian missions and the Muslim schools)

receive no assistance from public funds, but the schools that conform to the officially prescribed educational programs are aided by government grants. Education is theoretically compulsory between ages 6 and 12. Primary education lasts for six years followed by either general secondary education, which lasts for another seven years, or technical and vocational secondary education, which last for six. The academic year runs from October to June.

Primary school enrollment in 2003 was estimated at about 61% of age-eligible students; 72% for boys and 49% for girls. The same year, secondary school enrollment was about 12% of age-eligible students; 17% for boys and 6% for girls. It is estimated that only about 25% of all students complete their primary education. The student-to-teacher ratio for primary school was at about 71:1 in 2000. The ratio for secondary school was about 32:1.

The University of N'Djamena (est. 1971) is the only university in the country. The university has four faculties—exact and applied sciences; law, economics, and business administration; letters, languages, and human sciences; and medicine. There is a zoological and veterinary institute at Farcha, a national communications college in Sarh, and a national college of administration in N'Djamena. In 2000, about 6,000 students were enrolled in some type of higher education program. The adult literacy rate for 2004 was estimated at about 25.5%, with 40.6% for men and 12.7% for women.

As of 2003, public expenditure on education was estimated at 2% of GDP.

⁴⁴LIBRARIES AND MUSEUMS

Many of the libraries in Chad are the small private collections of research institutes in N'Djamena. The public library system includes a network of about 100 reading rooms. Among the largest are the Chadian National Institute for the Humane Sciences, with 3,200 volumes, and the Educational Documentation Center, with 3,300. Other notable libraries include the University of N'Djamena with about 12,000 volumes, the French Cultural Center in N'Djamena, with 12,000 volumes, and the United States Information Agency, also in N'Djamena, with 3,000 volumes.

The National Museum in N'Djamena was founded in 1962 and has an excellent collection on the natural history, archaeology, and ethnography of Chad. The Museum of Abéché, which was founded in 1962 and formally opened in 1984, features an ethnographical collection. Fort-Lamy houses the country's premiere historical and public affairs museum with exhibits chronicling its fight for independence.

⁴⁵MEDIA

Postal and telephone service are under the direction of the Minister of Posts and Telecommunications. There are direct telephone connections between N'Djamena and Paris and several African capitals. In 2003, there were an estimated 2 mainline telephones for every 1,000 people. The same year, there were approximately 8 mobile phones in use for every 1,000 people.

The government-operated Radiodiffusion Nationale Tchadienne and Tele-Tchad have broadcasting stations in N'Djamena that broadcast in French, Arabic, and seven African languages. Other radio stations are privately owned. In 2002, there were 2 AM and 4 FM radio stations and 1 television station. In 2003, there were an estimated 233 radios and 2 television sets for every

1,000 people. The same year, there were 1.7 personal computers for every 1,000 people and 2 of every 1,000 people had access to the Internet.

The government press agency publishes the daily news bulletin *Info-Tchad* (circulation about 1,500 in 1999). Other publications include the weekly *N'Djamena Hehdo* (1999 circulation 9,500), and the monthly *Tchad Et Culture* (3,500).

The Constitution and Transitional Charter ensure freedom of speech and the press, and the government is said to respect these rights. The Higher Council on Communications (mandated by the CNS) promotes free access to the media.

⁴⁶ORGANIZATIONS

The Chamber of Commerce, Agriculture, and Industry at N'Djamena has branches at Sarh, Moundou, Bol, and Abéché. In rural areas, cooperatives promote the production and marketing of agricultural products. Fishermen and artisans also maintain cooperatives. Self-help tribal societies have grown rapidly, particularly in the larger towns, where members of ethnic groups act together to assist newcomers and to maintain links with those remaining in traditional areas. The Student Association of the University of Chad (AEUT) is one of the largest student organizations affiliated with the National Union of Chadian Students and Pupils (UGEST). Church youth organizations are active, as are chapters of scouting and Girl Guide organizations. Sports organizations are active as well, including chapters of the Special Olympics.

The three primary human rights groups within the country are the Chadian Association for the Promotion of Human Rights, The Association for the Promotion of Fundamental Liberties in Chad, and the Chadian Human Rights League. There are national chapters of the Red Cross Society, Caritas, and UNICEF.

⁴⁷TOURISM, TRAVEL, AND RECREATION

Chad, a developing country, has gone through years of war and famine leaving its tourism industry very limited. Most visitors are attracted to the Zakouma National Park.

Visitors must have valid passports and visas. Visitors must check in with the National Police within 72 hours of arrival and obtain a registration stamp. Vaccination for yellow fever is recommended. There were approximately 20,960 tourist arrivals in Chad

in 2003, a decrease from 2002 by 35%. This decline may be attributed to ongoing rebellion and civil unrest. The country had 802 hotel rooms with 1,274 beds in 2002.

In 2005, the US Department of State estimated the daily cost of staying in N'Djamena at \$254. Daily expenses, estimated at \$70 in smaller towns, were significantly lower.

⁴⁸FAMOUS CHADIANS

Ngarta Tombalbaye (1918–75) was the first president of the independent Republic of Chad. Gen. Félix Malloum (b.1932) became chief of state after the 1975 coup, but was ousted in 1979. Goukouni Oueddei (b.1944) served (1979–82) as president and subsequently led a Libyan-backed rival government in northern Chad. Hissène Habré (b.1942), a Muslim military leader, seized the capital in 1982 and became president. Idriss Déby (b.1952) seized power in 1990 after a French-supported invasion from Sudan.

⁴⁹DEPENDENCIES

Chad has no territories or colonies.

⁵⁰BIBLIOGRAPHY

Azevedo, Mario Joaquim. *Chad: A Nation in Search of Its Future*. Boulder, Colo.: Westview Press, 1998.

——. Roots of Violence: A History of War in Chad. Australia: Gordon and Breach, 1998.

Burr, Millard. *Africa's Thirty Years War: Libya, Chad, and the Sudan, 1963–1993*. Boulder, Colo.: Westview Press, 1999.

Decalo, Samuel. *Historical Dictionary of Chad*. 3rd ed. Lanham, Md.: Scarecrow Press, 1997.

—. *Historical Dictionary of Chad.* [computer file] Boulder, Colo.: netLibrary, Inc., 2000.

Dun and Bradstreet's Export Guide to Chad. Parsippany, N.J.: Dun and Bradstreet, 1999.

Nolutshungu, Sam C. Limits of Anarchy: Intervention and State Formation in Chad. Charlottesville: University Press of Virginia, 1996.

Zeilig, Leo and David Seddon. *A Political and Economic Dictionary of Africa*. Philadelphia: Routledge/Taylor and Francis, 2005.





COMOROS

Federal Islamic Republic of the Comoros République Fédérale Islamique des Comores; Jumhuriyat al-Qumur al-Ittihadiyah al-Islamiyah

CAPITAL: Moroni

FLAG: Four equal horizontal bands of yellow (top), white, red, and blue with a green isosceles triangle based on the hoist; centered within the triangle is a white crescent with the convex side facing the hoist and four white, five-pointed stars placed vertically in a line between the points of the crescent.

ANTHEM: No information available.

MONETARY UNIT: The Comorian franc (Co Fr) is the equivalent of the Communauté Financière Africaine franc (CFA Fr), which has been pegged to the euro since January 1999 at a rate of 655.957 CFA francs to 1 euro. The Comorian franc is issued in notes of 500, 1,000, and 5,000 Co Fr. Co Fr1 = \$0.00252 (or \$1 = Co Fr396.21) as of 2004.

WEIGHTS AND MEASURES: The metric system is used.

HOLIDAYS: New Year's Day, 1 January; Second Coup d'État, 13 May; Independence Day, 6 July; Admission to UN, 12 November; Christmas Day, 25 December. The principal Muslim holidays are observed.

TIME: 3 PM = noon GMT.

¹LOCATION, SIZE, AND EXTENT

The Comoros are located at the northern entrance of the Mozambique Channel, between the eastern shore of the African continent and the island of Madagascar, which lies about 480 km (300 mi) to the SE. Comparatively, the area occupied by the Comoros Islands is slightly more than 12 times the size of Washington, DC. The islands have a combined area of 2,170 sq km (838 sq mi), of which Grande Comore (Njazídja), the largest and northernmost island, comprises 1,148 sq km (443 sq mi); Mohéli (Mwali), lying to the s of Grande Comore, 290 sq km (112 sq mi); and Anjouan (Nzwani) to the E of Mohéli, 424 sq km (164 sq mi). There are also several small islands. The Comoros extend about 180 km (110 mi) ESEwnw and 100 km (62 mi) nne-ssw, with a total coastline of 340 km (211 mi). Mayotte, the fourth major island in the Comoros Archipelago, covering an area of 374 sq km (144 sq mi), is claimed by the Comoros but remains under French territorial administration. The capital city Moroni, is located at the western edge of the island of Grande Comore.

²TOPOGRAPHY

The islands are volcanic in origin and their highest peak, Mt. Kartala at 2,360 meters (7,743 feet), is an active volcano located near the southern tip of the island of Grande Comore. In the center of Grande Comore lies a desert lava field. To the north, a number of volcanic peaks rise from a plateau nearly 600 meters (2,000 feet) in altitude. The island of Anjouan, to the southeast, has steep hills reaching heights of nearly 1,500 meters (5,000 feet) in a central volcanic massif. Mohéli, to the west of Anjouan, has wide and fertile valleys, with a ridge in the center that reaches about 580 me-

ters (1,900 feet) above sea level, and a thick forest cover. The lowest point is at sea level (Indian Ocean).

³CLIMATE

The climate in the Comoros is humid and tropical, with coastal temperatures averaging about 28°C (82°F) in March and 23°C (73°F) in August. The monsoon season lasts from December to April. Rainfall in January averages 42 cm (16.5 in), and in October, the driest month, 8.5 cm (3.3 in). Cyclones and tidal waves are frequent in the summer.

⁴FLORA AND FAUNA

The rich volcanic soils on the islands foster the growth of a profuse vegetation. Beyond the coastal zones, where mangroves predominate, there are coconut palms, mangoes, and bananas, and above them is a forest zone, with many varieties of tropical hardwoods. Broom, lichens, and heather grow on the highest peaks. The animal life is similar to that found on Madagascar. Comorian waters harbor the coelacanth, a rare primitive fish once thought to have been extinct for 70 million years. Fossil remains of the coelacanth dating back 400 million years have been found.

⁵ENVIRONMENT

Although Mohéli has large tracts of fertile land not yet cultivated, parts of Anjouan are so densely populated that farmers have been forced to extend cultivation to the higher slopes, leading to deforestation and soil erosion, especially when crops are cultivated on slopes without adequate terracing. Population growth has also increased the demand for firewood, threatening the remaining forest areas. Soil erosion is aggravated by lack of terracing. Comoros has about 0.2 cu mi of water, of which 47% is used for agricultural

purposes, 48% is used in urban centers and for domestic purposes, and 5% is used in industry.

According to a 2006 report issued by the International Union for Conservation of Nature and Natural Resources (IUCN), the number of threatened species included 2 types of mammals, 10 species of birds, 2 types of reptiles, 4 species of fish, 4 species of other invertebrates, and 5 species of plants. Endangered species in the Comoros include the Anjouan sparrow hawk and Anjouan scops owl.

⁶POPULATION

The population of Comoros in 2005 was estimated by the United Nations (UN) at 671,000, which placed it at number 159 in population among the 193 nations of the world. In 2005, approximately 3% of the population was over 65 years of age, with another 43% of the population under 15 years of age. There were 101 males for every 100 females in the country. According to the UN, the annual population rate of change for 2005–2010 was expected to be 3.0%, a rate the government viewed as too high. Government programs to address population growth succeeded in increasing the use of contraception from 11.4% in 1996 to 19.3% in 2001. The projected population for the year 2025 was 1,127,000. The population density was 301 per sq km (779 per sq mi). Grande Comore, the largest island, has the largest populace, followed by Anjouan and then Mohéli.

The UN estimated that 33% of the population lived in urban areas in 2005, and that urban areas were growing at an annual rate of 4.36%. The capital city, Moroni, had a population of 53,000 in that year.

⁷MIGRATION

About 40,000 Comorians live in France and 25,000 in Madagascar. About 16,000 were expelled from Madagascar in 1977–78, following a massacre there of Comorians in December 1976. In 2000, there were 18,000 migrants living in Comoros. For 2003 it was estimated that 25–30% of the population lived outside the country. In 2003, an estimated \$36.4 million in remittances, approximately 12% of GDP, flowed to Comoros. These remittances amounted to about \$50 per Comorian. The net migration rate in 2005 was estimated as zero per 1,000 population. The government views the migration levels as satisfactory.

⁸ETHNIC GROUPS

The islands' indigenous population consists almost entirely of persons of mixed African, Malagasy, Malay, and Arab descent. Ethnic groups include the Antalote, Cafre, Makoa, Oimatsaha, and Sakalava. Small numbers of Indians, Malagasy, and Europeans play an important part in the economy.

⁹LANGUAGES

French and Arabic are the official languages. The main spoken language, Shaafi Islam (Shikomoro or Comoran), is akin to Swahili but has elements borrowed from Arabic. Other languages spo-

ken include French, Malagasy, Swahili, Arabic, and Makua (an African language).

¹⁰ RELIGIONS

Islam is followed by about 99% of Comorians, almost all of whom are Sunni Muslims. Fewer than 400 citizens—approximately 1% of the population—are Christian, all of whom reportedly converted to Christianity within the last half of the 1990s. Small groups of foreigners are Hindus or Christians.

Following a 1999 military coup, the May 2000 constitution did not allow for freedom of religion. The December 2001 constitution does provide for this freedom, however, it also makes Islam the state religion and the government tends to discourage the practice of other faiths. The practice of Christianity is particularly restricted. There are two Roman Catholic churches and one Protestant church. Since before the 1999 coup, the government has restricted the use of these churches to noncitizens only. Harassment and social discrimination of Christians is widespread. Proselytizing of Christianity is prohibited. The Grand Mufti, who is nominated by the president to serve in the Ministry of Islamic Affairs, serves as the government counsel on Islamic faith and law.

¹¹TRANSPORTATION

Each island has a ringed road, and there were some 880 km (547 mi) of roads in 2002, with 673 km (418 mi) paved. There is an international airport at Hahaia, on Grande Comore; other islands have smaller airfields. There were a total of four airports, all with paved runways, in 2004. Air Comores (51% owned by Air France) provides regular interisland flights. Air France and Air Madagascar provide service to Madagascar; Air Mauritius provides service to Mauritius; and South African Airways makes a weekly stop. In 1997 (the latest year for which data was available), 83,000 passengers traveled on international and domestic flights. As of 2005, Comoros' merchant marine totaled 79 ships of 1,000 GRT or over, totaling 452,801 GRT. There is a year-round port at Dzaoudzi, off the island of Mayotte. Until recently, the other ports, at Moroni and Mutsamudu, could accommodate only small ships. Larger vessels had to anchor offshore and be loaded and unloaded by dhows. Expansion of the port of Mutsamudu to allow direct access to Anjouan was completed in 1985.

¹²HISTORY

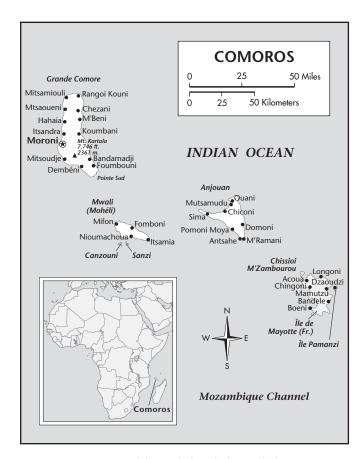
The Comoros are an archipelago of four small Indian Ocean islands that lie between East Africa and the northwestern coast of Madagascar. The four islands are called Ngazidja (formerly Grande-Comore), Nzwani (formerly Anjouan), Mwali (formerly Moheli), and Mayotte. In all likelihood they were visited in antiquity by Phoenician sailors. The first settlers were probably Melanesian and Polynesian peoples, who came to the Comoros by the 6th century AD; later immigrants arrived from East Africa, Arab lands, Indonesia, Persia, and Madagascar. The Portuguese discovered the islands in about 1503, and Frenchmen first landed in 1517. The Englishman James Lancaster visited the islands toward the end of the 16th century; at that time, and for many years afterward, Arab influence predominated over that of Europeans. Malagasy invasions also took place in the 16th century. In 1843, a Malagasy who ruled over Mayotte ceded the island to France, and in 1865, a Malagasy ruler of Mohéli signed a friendship treaty with

France. A French protectorate was placed over Anjouan, Grande Comore, and Mohéli in 1886, and in 1908 the islands were joined administratively with French-ruled Madagascar. In World War II, the islands were occupied by a British force and turned over to the Free French. The Comoros were granted administrative autonomy within the Republic of France on 9 May 1946, acquiring overseas territorial status, and on 22 December 1961 achieved internal autonomy under special statute. This status was amended on 3 January 1968 to give the territory greater internal autonomy.

On 11 December 1958, the Territorial Assembly voted to remain in the Republic, but the cause of independence, championed by the Comoro National Liberation Movement, based in Tanzania, was eventually embraced by the ruling coalition on the islands. An agreement for independence within five years was signed in Paris on 15 June 1973, and in a referendum held on 22 December 1974, a large majority on all islands except Mayotte voted in favor of independence. The vote was ratified by the French parliament, which decided that each island should vote separately on a new constitution. On 6 July 1975, nevertheless, the Comoros legislature unilaterally declared independence for all the islands, including Mayotte. The French government, rejecting the Comorian claim to Mayotte, ordered a separate referendum for the island. As preparations were made for the 1976 referendum, relations between France and the Comoros deteriorated. The Comorian government nationalized all French administrative property and expelled French officials. With strained French-Comorian relations as the backdrop, Mayotte voted on 7 February 1976 to remain part of France. The UN General Assembly, however, backed the Comorian claim to Mayotte in 1976 and 1979 resolutions.

Considerable domestic turmoil accompanied the birth of the new nation. The first Comorian government took power on 6 July 1975 and was led by Ahmed 'Abdallah. It unilaterally declared independence from France and was overthrown within a month on 3 August 1975 with the aid of foreign white mercenaries. A National Executive Council led by Prince Said Mohammed Jaffar was created. Jaffar was the leader of a group that favored a more conciliatory policy toward Mayotte and France. In January 1976 he was replaced by 'Ali Soilih who led a military coup that toppled Jaffar a year earlier. In 1977 Soilih's government changed the French names of the four islands (Grande-Comore, Mohéli, Mayotte, and Anjouan) to Ngazidja, Mwali, Mahore, and Nzwani. Four unsuccessful coup attempts were launched during Soilih's rule. However, on 13 May 1978, Soilih was overthrown and killed by mercenaries led by Bob Denard, whose previous exploits in Zaire and elsewhere made him infamous throughout Africa. Denard reinstalled the nation's first president, Ahmad 'Abdallah, who had been living in exile in Paris. Denard remained the true power behind 'Abdallah. Their government was close to right-wing elements in France and to South Africa, where the Comoros served as a conduit for supplies to the Renamo rebels in Mozambique. Soon after the coup, France agreed to restore economic and military aid, which had been suspended during the Soilih regime. Most African countries were, however, unhappy with the role of mercenaries in toppling the Soilih government and the Comoros were expelled from the OAU (Organization of African Unity).

In September 1978, Denard and his mercenaries were asked to leave the Comoros due to the international stigma their presence caused the osland nation. This was a façade, as Denard remained



LOCATION: $43^{\circ}1'$ n to $44^{\circ}32'$ e; $11^{\circ}21'$ w to $12^{\circ}25'$ s. Territorial sea limit: 12 miles.

the true power on the islands; however, the ruse did succeed in getting the Comoros back into the OAU. A new constitution was approved on 1 October 1978 by 99.31% of the voters. The new constitution created a Federal Islamic Republic in which each island was granted increased autonomy. On 22 October, 'Abdallah, the only candidate, was elected president with a reported 99.94% of the valid votes.

Chronic economic problems were worsened in January 1983 by tropical cyclone Elena, the worst in 30 years. The damage was estimated at Co Fr200 million; up to 80% of the crop was damaged.

'Abdallah was reelected unopposed with 99.4% of the vote in September 1984. There were coup attempts in 1985 and 1987. Elections to the Federal Assembly were held in March 1987. By 1989, however, resentment for the overbearing influence of Denard and his men grew. Even 'Abdallah grew disenchanted and, with the backing of France and South Africa, he moved to displace Denard's mercenaries. Before this could be implemented, however, on 26 November 1989 a member of the Presidential Guard (many suspect Denard) assassinated 'Abdallah. This unit included European mercenaries and was under the command of Denard.

Said Mohamed Djohar, head of the Supreme Court, was appointed interim president pending a presidential election. With the help of Paris and Pretoria, on 15 December 1989, he forced Denard to relinquish power in exchange for safe passage to South Africa.

In January 1990, demonstrators protested the postponement of the presidential election that was scheduled for February. A French peacekeeping force enabled the government to lift political restrictions and conduct the presidential election as originally scheduled. The election was held on 18 February, but it was abandoned following allegations of fraud. On 4 March, fresh elections were held in which no single candidate for the president received a majority of the votes. In a run-off election held one week later, Djohar won with 55% of the vote to the UNDC's (Union Nationale pour la Democratie aux Comores) Mohammed Taki Abdulkarim's 44%. In March, Djohar appointed a government that included two of his opponents in the previous presidential election. Prince Said Ali Kemal, a lawyer and grandson of the last Sultan of Comoros was one of the former presidential hopefuls who was made part of the coalition government. Djohar's coalition government survived three coup attempts and several ministerial defections. One coup attempt was launched on August 1990, by army rebels with help from European mercenaries. Another coup was attempted a year later and involved the president of the Supreme Court Ibrahim Ahmed Halidi, who announced that he was dismissing President Djohar and assuming the role of president. The bloodless coup received support from opposition parties who saw Djohar as corrupt and viewed the presidency itself as being vested with too much power. The coup was thwarted, however, and Djohar responded by ordering the arrest of several supreme court members, including Halidi, and imposing a month-long state of emergency. Djohar pledged to seek constitutional reforms and reshuffled his cabinet, bringing in disgruntled opposition members.

In January 1992, amid continued unrest, a new transitional government of national union was installed, as constitutional reforms were debated and prepared for referendum. A new constitution was voted on in June and was passed overwhelmingly. However, allegations of corruption against Djohar's son-in-law, Mohamed M'Changama, Minister of Finance, plagued the regime. Amid heightened political unrest and a deteriorating economic situation, elections for the Federal Assembly produced a badly divided polity (the largest party had 7 of the 42 seats) and no consensus with the president on his choice of ministers could be reached. On 18 June 1992, Djohar dissolved the National Assembly, and legislative elections were held in December 1993 after long delays.

Supporters of Djohar won 24 of the 42 seats in the Assembly, but members of the opposition rejected Djohar's appointment of Mohamed Abdou Madi as prime minister and the choice of Djohar's son-in-law as president of the Assembly. Demonstrations against Djohar's authoritarian posture became frequent. A public sector strike began in April 1994 and grew quite acrimonious, and lasted until January 1995. Civil order continued to deteriorate as 1995 provincial elections were repeatedly postponed and as government after government collapsed. Djohar, however, remained in power, and his son and son-in-law held various ministerial posts.

By September 1995 conditions had deteriorated badly, and Bob Denard, from exile, staged a coup that resulted in the arrest of President Djohar. Denard appointed a close associate, Capt. Ayouba Combo, as the leader of a provisional government called the Transitional Military Committee. The Transitional Military Committee released political prisoners and in October transferred authority to two civilians, Mohammed Taki and Said Ali Kemal. Although France was no friend of Djohar, it was less enthusiastic

about Denard's action and landed 1,000 troops to oust the coup leaders. In presidential elections held on 6 March 1996 and a runoff on 16 March, Mohammed Taki Abdulkarim won with 64% of the vote. Legislative elections on 1 and 8 December of that year resulted in an Assembly situated as follows: National Rally for Democracy, 36; National Front for Justice, 3; independents, 4.

In July 1997, security forces killed two people after separatists on Nzwani raised the French flag, blocked roads, and engaged in demonstrations demanding a return of French rule. Unrest quickly spread throughout Nzwani and Mwali. On 3 August 1997, separatists on the island of Anjouan (Nzwani) declared independence from the central government and were soon joined by the island of Mwali. In early September 1997, President Taki dispatched the army in an unsuccessful attempt to reunify the islands. Hoping to find a peaceful solution to the situation, the OAU intervened in favor of a negotiated settlement. In October, despite the objections of the Taki's government, a referendum was held on Nzwani in which 99% of those voting supported independence. France, for its part, rejected demands by the islands to reestablish its sovereignty.

In November 1998, President Mohammed Taki died shortly after returning from a trip to Turkey and Spain. Interim president Ben Said Massounde took power in Ngazidja (Grande Comore). A month later, a reported assassination attempt on Nzwani (Anjouan) island leader Foundi Abdullah Ibrahim led to heavy fighting in the island. At least 60 people were reported killed. The assassination attempt and fighting was thought to have been instigated by Chamasse Said Omar, a political opponent of Ibrahim who was upset that the Nzwani leader wanted to negotiate a new relationship with the government of Ngazidja.

On 30 April 1999, interim president Massounde was toppled in a bloodless coup, and was replaced by Col. Azali Assoumani on 6 May 1999. The coup was triggered by unresolved issues in the negotiations with the separatist islands that would have given them greater autonomy within a political union of the three islands. The autonomy proposal, which caused widespread resentment on Ngazidja, erupted in rioting in which residents from the other islands were targeted and blamed for the harsh economic conditions on the main island. As the secession stalemate continued, the government announced on 21 March 2000 that it had foiled the country's 19th coup attempt since independence while Assoumani was in Saudi Arabia. Among the suspected plotters were two sons of the assassinated first President Ahmed 'Abdallah.

Assoumani pledged to resolve the secessionist crisis through a confederal arrangement named the 2000 Fomboni Accord. In December 2001, voters approved a new constitution, and Assoumani resigned his post on 16 January 2002 to run for president in the 14 April 2002 elections. In a poll boycotted by the other two candidates, he was elected with 75% of the vote and was sworn in 26 May 2002. In the interregnum, his prime minister, Jamada Madi Bolero, was appointed interim president and Djaffar Salim the interim deputy prime minister.

Following the election, the confederal arrangement went into effect, and the three islands of Moheli, Anjouan, and Grande Comore assumed authority over most of their own affairs. However, power struggles continued over the authority of certain ministries, and in February 2003 the central government arrested a dozen soldiers and two local ministers in connection with an al-

leged coup attempt. The accused were said to be linked closely to the island government of Grande Comore. In April, traders organized a strike on Grande Comore to protest double taxation by the island and union governments.

President Assoumani's woes continued to mount in 2004 as the three island presidents and their supporters joined forces against the president's Convention pour le renouveau des Comores (CRC) party in the legislative elections. The results of this poll showed that the CRC had only a weak following, winning just 11 of 55 seats in the island parliaments, and 6 of the 18 seats up for reelection in the federal assembly. Col. Assoumani attempted to regain his posture by naming all members of his cabinet from the loyal ranks of his CRC party. In 2005, the country was wracked by demonstrations over a 40% increase in gasoline prices. At least one person was killed and 15 injured in the protests.

As 2006 unfolded, Comoros was scheduled to hold fresh elections for the Union presidency in April, which was due to move to Anjouan according to the rules in the 2000 Fomboni Accord. Nevertheless, widespread doubts that Assoumani actually would hand over power as required raised the specter of civil unrest and violence throughout the islands. Indeed, there was speculation that Assoumani might provoke incidents so as to destabilize Anjouan giving him a pretext to delay handing over power. One additional complication was that some Assoumani supporters claimed that the president's term began not in 2002 when he became Union president, but rather in 2004 after the transition to the federal system had been completed.

The National Assembly passed electoral legislation in September 2005 placing administration of the elections under the control of the Constitutional Court, which had been quite independent in other matters. Further, some 200,000 Comorians living abroad were given the right to vote in diplomatic missions abroad. Finally, South Africa, which has a stake in Comoros' stability, sent a delegation to the islands to assess elections preparedness for the AU's Peace and Security Committee.

On another front, a French court was planning to try Bob Denard and 26 others for their coup attempt in the islands in 1995. If convicted, they face up to ten years in prison.

¹³GOVERNMENT

Immediately prior to independence, the Comoros had partial autonomy and were governed by a 31-member Council of Ministers responsible to a Chamber of Deputies. The territory was represented in the French parliament by one senator and by two delegates to the National Assembly. A high commissioner represented the French president. After independence was declared, the Chamber of Deputies was reconstituted as a National Assembly. After the August 1975 coup, the National Assembly was abolished; supreme power was subsequently vested in the National Council of the Institutions, headed by President 'Ali Soilih.

The constitution of 1978, the first for the Comoros, established a Federal Islamic republic. Under this document, as amended in 1982, the president was elected to a six-year term, and there was an elected federal assembly of 42 members. Following the secession and subsequent breakup of the republic in 1997, the islands created a union consisting of semiautonomous islands led by their own presidents in addition to the president of the federal government, who retains control over defense, economic policy, and for-

eign affairs. The three island presidents are also vice presidents of the union. A new constitution was adopted in June 1992, and again in December 2001. It came into full operation following the election of the Union parliament in 2004.

Under the new constitution, the federal presidency rotates every four years among the elected presidents from the three main islands in the Union. Of the 33-member unicameral Assembly, 15 Assembly deputies are selected by the individual islands' local assemblies and the 18 by universal suffrage. Deputies serve for five years. The next presidential elections were scheduled for April 2006, and legislative elections for 2009.

¹⁴POLITICAL PARTIES

In February 1982, the Comorian Union for Progress (Union Comorienne pour le Progrès—UCP) was established as the only legal party; in March; UCP members won 37 of 38 seats in the National Assembly in contested elections that also involved independents. In March 1987, UCP candidates won all 42 seats. Despite earlier assurances of a free ballot, few opposition candidates were allowed to run, and dissidents were subject to intimidation and imprisonment.

The UCP (known as Udzima) had been President Djohar's party until November 1991. But it had no seats in the Assembly. On 10 September 1993, it merged with the Union for Democracy and Decentralization (UNDC), the largest party in the Assembly with just seven seats. Before the dissolution of the Assembly in June 1993, the Islands' Fraternity and Unity Party (CHUMA) had three seats, and the MDP/NGDC had five seats. No other party had more than two seats. Djohar hastily created his own party, the RDR, to contest the December 1993 elections. After 1993, the party distribution in the Assembly was RDR and its coalition partners, 24 seats, and the UNDC and its allies, 18 seats.

A coup in September 1995 overthrew the Djohar government. A transitional government was set up after French military intervention removed the coup-plotters, and new elections were held in December 1996, resulting in a National Assembly situated as follows: National Rally for Development, 36; National Front for Justice, 3; independents, 4. In the April 2004 elections, the president's CRC party suffered a major defeat, winning only 6 of 18 seats up for election in the Union Assembly, and just 11 of 55 seats in the island parliaments. There were some 20 parties on the scene including Forces pour l'Action Républicaine (FAR) led by Col. Abdourazak Abdulhamid, and the Forum pour la Redressement National (FRN), an alliance of 12 parties.

¹⁵LOCAL GOVERNMENT

Under the federal system, each of the main islands has its own president and elected legislature. The governors, formerly elected, were appointed by the president after the constitution was amended in 1982. There are also four municipalities: Domoni, Fomboni, Moroni, and Mutsamudu.

¹⁶ JUDICIAL SYSTEM

The legal system incorporates French and Islamic law in a new consolidated code. Most disputes are settled by village elders or by a court of first instance. The High Council as the High Court of Justice (Cour Suprème) resolves constitutional questions, supervises presidential elections, and arbitrates any case in which

the government is accused of malpractice. The High Council also reviews decisions of the lower courts, including the superior court of appeals at Moroni. The High Council consists of two members appointed by the president, two members elected by the Federal Assembly, and one elected by the Council of each island; others are former presidents of the republic. Lower courts of the first instance are located in major towns. Religious courts on the islands apply Muslim law in matters relating to social and personal relationships.

The judiciary is largely independent of the executive and legislative branches. The 1996 constitution provides a number of safeguards including equality of all citizens before the law. However, it does not mention right to counsel.

The island of Mayotte (Mohere) has been administered by France ever since the Comoros unilaterally declared independence in July 1975. The Comoros claims Mayotte and officially represents it in international organizations, including the United Nations. The constitution of Mayotte states that the island is to be ruled by a prefect assisted by a secretary-heneral and a General Council of 19 members.

¹⁷ARMED FORCES

The armed forces consist of a police force numbering 500 and a defense force of 500 members. France provides a small military presence, military training, and naval protection. Defense spending in 2001 was \$6 million, or 3% of GDP.

¹⁸INTERNATIONAL COOPERATION

On 12 November 1975, the Comoros became a member of the United Nations. The nation participates in the ECA, FAO, World Bank, IDA, IFAD, ILO, IMF, ITU, UNESCO, UNIDO, UPU, WHO, and WMO. It is also part of the African Development Bank, the ACP Group, G-77, the Arab League, the Organization of the Islamic Conference (OIC), and the Arab Monetary Fund. Comoros is a member of the Indian Ocean Commission, the Alliance of Small Island States (AOSIS), and COMESA. The nation is part of the Franc Zone. Comoros is part of the Nonaligned Movement. In environmental cooperation, Comoros is part of the Basel Convention, the Convention on Biological Diversity, Ramsar, CITES, the Montréal Protocol, MARPOL, and the UN Conventions on the Law of the Sea, Climate Change and Desertification.

¹⁹ECONOMY

The economy of the Comoros is agriculture-based, and dependent on trade and foreign assistance. Foreign aid accounts for about half of GDP. Mineral resources are few; there is little industry. Tourism increased considerably in the 1990s as a result of promotion by South African interests, but subsequent political upheaval offended potential visitors. Agriculture accounts for 40% of GDP, and employs 80% of the population. Cassava, sweet potatoes, rice, and bananas are the staple crops along with yams, coconuts, and maize. Meat, rice, and vegetables are leading imports. Comoros is the world's second-largest producer of vanilla, with one-third of exports going to France, and the world's leading producer of ylang-ylang, a perfume oil. Cloves and copra are also exported.

Land access is a problem, as is overpopulation. The fishing industry has potential but is still largely undeveloped.

²⁰INCOME

The US Central Intelligence Agency (CIA) reports that in 2005 Comoros's gross domestic product (GDP) was estimated at \$441.0 million. The CIA defines GDP as the value of all final goods and services produced within a nation in a given year and computed on the basis of purchasing power parity (PPP) rather than value as measured on the basis of the rate of exchange based on current dollars. The per capita GDP was estimated at \$600. The annual growth rate of GDP was estimated at 3%. The average inflation rate in 2005 was 3%. It was estimated that agriculture accounted for 40% of GDP, industry 4%, and services 56%.

It was estimated that in 2002 about 60% of the population had incomes below the poverty line.

²¹LABOR

The majority (about 80%) of the economically active population was engaged in subsistence agriculture, fishing, or local commerce, in 2002 (the latest year for which data was available). The labor force was estimated at 144,500 in 1996 (the latest year for which data was available), with the unemployment rate that year amounting to an estimated 20%.

The constitution provides the right for workers to create and join unions and the right to strike. However, this affected only a small percentage of the population. The wage-earning labor force consists of less than 7,000 individuals, of which about 5,000 were government employees. The minimum age for employment is 15 years, but children generally work with their families in the large subsistence farming and fishing sectors, or as domestic servants. The government has few resources to enforce this minimum age restriction. There is no minimum wage, and payment to workers is irregular. There are no occupational health and safety standards for the country's tiny manufacturing base. A 37.5 hour workweek is specified by law, with one day off every week and and one month paid vacation annually.

²²AGRICULTURE

The economy of the Comoros is primarily agricultural, with arable land comprising 45% of the total land area. Among the chief crops in 2004, in tons, were manioc, 58,000; coconuts, 77,000; bananas, 65,000; sweet potatoes, 5,500; rice, 17,000; corn, 4,000; and cloves, 3,000. Other crops include sugarcane, sisal, peppers, spices, coffee, and various perfume plants such as ylang-ylang, abelmosk, lemon grass, jasmine, and citronella. The chief export crops are vanilla, cloves, ylang-ylang, and copra. The Comoros, including Mayotte, account for about 80% of world production of ylang-ylang essence, which is used in some perfumes. Marketed exports in 2004 included 44 tons of dried vanilla, valued at nearly \$18.8 million, or 47% of agricultural exports.

Food demand is not met by domestic production, so Comoros is highly dependent on imported foods, especially rice. Over half of all foodstuffs are imported, and about 50% of the government's annual budget is spent on importing food. Agricultural productivity is extremely low, and cultivation methods are rudimentary. Fertilizer is seldom used by smallholders. About 20% of the cultivated land belongs to company estates; 20% to indigenous land-

owners who live in towns and pay laborers to cultivate their holdings; and 60% to village reserves allotted according to customary law. Agriculture contributed about 51% to GDP in 2002.

²³ANIMAL HUSBANDRY

Small amounts of livestock are raised. In 2004 there were an estimated 115,000 goats, 45,000 head of cattle, 21,000 sheep, and 5,000 asses. An estimated 1,100 tons of beef and 1,000 tons of other meat were produced in 2004, along with 4,550 tons of milk and 776 tons of eggs.

²⁴FISHING

The fish catch in the Comoros amounted to about 14,115 tons in 2003, 60% of which was tuna. A Japanese-funded fisheries training center was opened on Anjouan in 1985.

²⁵FORESTRY

Forested areas amounted to about 8,000 hectares (20,000 acres) in 2000. Numerous fruit trees and tropical hardwoods are found. Some timber is produced, notably on the island of Grande Comore, which has about half the remaining forest. Roundwood production in 2003 amounted to 9,000 cu m (300,000 cu ft).

²⁶MINING

There were no commercially exploitable mineral resources in the Comoros. Small quantities of clay, sand, gravel, and crushed stone were produced for domestic consumption, and the former French colony was dependent on imports to meet all its energy and cement needs. Promotion of a new construction technique using lava and volcanic ash was expected to reduce cement imports and coral mining. In 2002, imports of cement totaled 29,985 tons, down from 40,000 tons in 2001. Political instability in recent years has continued to hurt the economy, and the outlook on minerals output was not expected to change significantly.

²⁷ENERGY AND POWER

In 2004, Comoros had no known reserves or production of petroleum, having had to import whatever it consumed. Petroleum imports and consumption for that year each stood at 1,000 barrels per day. As of 1 January 2005, Comoros had no proven reserves of

Principal Trading Partners - Comoros (2003)

(In millions of US dollars)

Country	Exports	Imports	Balance
World	6.9	71.9	-65.0
France-Monaco	3.0	14.0	-11.0
United States	1.1		1.1
Singapore	1.1	0.2	0.9
United Kingdom	0.6	0.4	0.2
Germany	0.5	0.6	-0.1
Canada	0.3		0.3
Israel	0.2		0.2
Free Zones	0.1	0.7	-0.6

(...) data not available or not significant.

 ${\tt SOURCE} : 2003 \ International \ Trade \ Statistics \ Yearbook, \ New York: United Nations, 2004.$

natural gas, and for 2003 it had no natural gas output or consumption. With no proven coal reserves, there was no consumption or output of coal in 2003. Electricity is the main source of power As of 1 January 2003, Comoros had an installed electrical generation capacity of 0.005 GW. In 2003, the consumption and generation of electricity each totaled 0.02 billion kWh. Of the power produced in 2002, 0.004 million kW was from thermal sources and 20% came from hydroelectric sources.

²⁸INDUSTRY

There are various small-scale industries, mostly for processing the islands' agricultural products. Aside from perfume distilleries (perfume is one of the country's main exports), the Comoros has sawmills, a soap factory, a printing plant, a small plastics factory, a soft-drink plant, and metalworking shops. Industry accounted for a mere 4% of GDP in 2001.

²⁹SCIENCE AND TECHNOLOGY

There are no research institutes or institutions of higher learning in the Comoros.

³⁰DOMESTIC TRADE

As of 2006, nearly 80% of the population was employed in agriculture, primarily subsistence farming. However, most of the farmland is owned by foreign investors and the majority of the nation's food products are imported. An underdeveloped transportation system limits domestic trade. A small industrial sector is focused on processing ylang-ylang and vanilla, which are produced primarily for export. The government is attempting to privatize commercial and industrial enterprises. Business hours are 7:30 AM to 2:30 PM Monday—Thursday, 7:30 to 11:30 AM Friday, and 7:30 AM to noon on Saturday.

³¹FOREIGN TRADE

Ylang-ylang essence, vanilla, cloves, copra, and other agricultural commodities make up the bulk of Comorian exports; of these, vanilla is by far the most important export earner. Imports include rice and other foodstuffs, petroleum products, and motor vehicles. Exports brought in \$34 million in 2004, while Comoros imported \$115 million worth of goods. France is the country's most important trade partner. In percentage terms, in 2004 Comoros's primary export partners were: the United States (43.8%), France (18.6%), Singapore (16.5%), Turkey (4.8%), and Germany (4.5%). The primary import partners that year were: France (23.5%), South Africa (11%), Kenya (7.5%), the UAE (7.2%), Italy (4.9%), Pakistan (4.7%), Mauritius (4.2%), and Singapore (4.1%).

³²BALANCE OF PAYMENTS

In general, the chronic deficit on current accounts is counterbalanced by foreign aid, especially from France. By 2002, Comoros was in debt by \$225 million. In 2004, the value of Comoros's exports was \$34 million, and imports were valued at \$115 million.

33BANKING AND SECURITIES

The Central Bank of the Comoros was established in 1981. The Banque Pour l' Industrie et le Commerce, is the main commercial bank; the French Commercial Bank is also represented. The

(In millions of US dollars)		
Current Account		-19.0
Balance on goods	-42.2	
Imports	-53.5	
Exports	11.3	
Balance on services	-15.3	
Balance on income	1.0	
Current transfers	37.6	
Capital Account		
Financial Account		10.
Direct investment abroad		
Direct investment in Comoros	0.9	
Portfolio investment assets		
Portfolio investment liabilities		
Financial derivatives		
Other investment assets	-1.8	
Other investment liabilities	11.8	
Net Errors and Omissions		-1.8
Reserves and Related Items		9.9
() data not available or not significan	t.	
SOURCE: Balance of Payment Statistics International Monetary Fund, 2004.	Yearbook 2004, Washington,	DC:

Banque de Développement des Comores is half state owned. The Banque Nationale de Paris Intercontinentale is the only international financial institution.

The International Monetary Fund reports that in 2001, currency and demand deposits—an aggregate commonly known as M1—were equal to \$41.7 million. In that same year, M2—an aggregate equal to M1 plus savings deposits, small time deposits, and money market mutual funds—was \$57.2 million.

There are no securities exchanges.

³⁴INSURANCE

Société Comorienne d'Assurances is based in Moroni. The Paris-based Préservatrice Foncière d'Assurances has an agent in Moroni.

³⁵PUBLIC FINANCE

The Comoros government and the IMF agreed in 1990 to a structural adjustment program covering 1991 to 1993. The program provided \$135 million and proposed a plan whereby the government diversified its exports, reduced public expenditures, and privatized its parastatal sector. Furthermore, the plan called for the abolishment of levies on export crops, privatization of the state-owned hotels, liquidation of the state-owned meat marketing company, initiation of a number of environmental projects, and the reduction of the number of civil servants. This last measure prompted civil disorder and economic disruptions. Concerned over the progress of reforms in 1993, the IMF and the government reassessed the program. Measures were adopted which persuaded the IMF to continue its support of the program. A military coup in 1999 halted most restructuring programs.

The US Central Intelligence Agency (CIA) estimated that in 2001 Comoros's central government took in revenues of approximately \$27.6 million; information on expenditures was not available. Total external debt was \$232 million.

³⁶TAXATION

Tax collection, formerly the role of the island governors, became a federal responsibility under the 1982 constitutional revision.

³⁷CUSTOMS AND DUTIES

Import and export licenses are required but often limited to a few firms. Since 1992, the government has reorganized the customs office, computerized customs, and introduced taxes on petroleum products and rice.

³⁸FOREIGN INVESTMENT

Private foreign investment in the Comoros has been minimal since independence. The Comoros economy is supported by foreign aid and assistance, primarily from France but to a lesser extent from Japan, Saudi Arabia, Kuwait, and the United Arab Emirates. A French company took over Comoros' electrical utility company in 1997. A Swiss concern owns and operates the country's two main hotels. Officially, the Comoros welcomes foreign investment and is prepared to offer a package of incentives.

In 1998, FDI inflow was \$3.2 million. Inflows of only \$300,000 and \$900,000 were reported for 1999 and 2000, respectively, but there was an increase to \$1.5 million in 2001. By 2003, the total stock of inward FDI amounted to \$23 million. In 2003, inward flow of FDI totaled approximately \$1 million.

³⁹ECONOMIC DEVELOPMENT

Development projects in the late 1980s and early 1990s focused on the agricultural sector, hydroelectric development, fishing, and start-up investment funds for small and intermediate enterprises. In addition, the European Development Funds provided resources for the redevelopment of the port at Moroni. International Monetary Fund (IMF) plans during the 1990s focused on agriculture diversification. The country has an unemployment level estimated at 20% and one of the highest illiteracy rates in the world. The government has many aims: to develop education and technical training, to improve health services, to reduce the high population growth rate, to privatize state-owned enterprises, to promote tourism, and to diversify exports. Political instability has led to disruptions in government services, as has the general lack of revenue. As of 2006, increased foreign assistance was needed if the goal of 4% annual GDP growth was to be met. Remittances from 150,000 Comorans abroad help supplement the GDP.

⁴⁰SOCIAL DEVELOPMENT

Women occupy a subservient position in this extremely traditional society but retain some strength from the matrilineal social structure. Although women do not have the same legal protection as men, traditional custom grants women favorable inheritance and property rights. There are few women in management positions in the private sector or in government. Violence against women occurs, but is not a widespread problem. As of 2004, the government did not take any action to protect women against domestic violence. Some poor families are forced to send children to live in other households, where they work as domestic servants, often at ages as young as seven years old. Priority in education is given to boys.

Prisons are overcrowded and lack proper sanitation but have been visited by international monitors. Societal discrimination

against Christians persists. Human right abuses and political violence have been reported.

⁴¹HEALTH

In 2004, there were 7 physicians, 34 nurses, 14 midwives, and 14 dentists per 100,000 people. The average life expectancy was 61.96 years in 2005. The infant mortality rate for that year was estimated at 74.93 deaths per 1,000 live births. The maternal mortality rate was 950 per 100,000 live births.

Lack of animal protein is a serious problem. In addition, a large percentage of the adult population suffers from malaria and there is a high incidence of tuberculosis and leprosy. The immunization rates were the following in the mid-1990s: tuberculosis, 95%; diphtheria, pertussis, and tetanus, 60%; polio, 60%; and measles, 60%

The HIV/AIDS prevalence was 0.12 per 100 adults in 2003.

⁴²HOUSING

At last estimate, approximately 65% of all housing units were straw huts with roofs of cocoa leaves, and about 25% were made of durable materials including stone, brick, or concrete. Of all housing units, nearly 90% were owned, 3% rented, and 3% occupied rent free. In 2000, about 98% of the population had access to improved sanitation systems and safe water.

⁴³EDUCATION

Education is compulsory for children between the ages of 7 and 16 years. Primary education lasts for six years followed by seven years of secondary education, four years in the first stage followed by three years in the second stage.

Primary school enrollment in 2001 was estimated at about 89.6% of age-eligible students. The same year, secondary school enrollment was about 28% of age-eligible students. In 2003, was estimated that about 58% of all students complete their primary education. The student-to-teacher ratio for primary school was at about 37:1 in 2003; the ratio for secondary school was about 11:1.

There are two technical schools and a teacher-training college near Moroni. In 2001, there were about 700 students enrolled in some type of higher education programs. The adult literacy rate for 2004 was estimated at about 56.2%, with 63.5% for men and 49.1% for women.

As of 2003, public expenditure on education was estimated at 3.9% of GDP, or 24% of total government expenditures.

⁴⁴LIBRARIES AND MUSEUMS

At the time of independence there were two public libraries and three school libraries, with a total of 13,400 volumes. There is a National Center of Documentation and Scientific Research in Moroni as well as a National Museum of Comoros.

⁴⁵MEDIA

In 2003, there were 13,200 mainline telephones in use throughout the country, along with an additional 2,000 mobile phones.

Radio-Comoros, a government agency, provides services on shortwave and FM in Comorian, French, English, Arabic, Malagasy, and Swahili. In 2001, radio stations included one AM and four FM. A national television station was started in 2001 with assistance from China. RFO Mayotte, run by French public radio

and TV, is received by some. There are also a number of local radio and television stations.

The primary weekly newspaper *Al Watwany* is published by the government; the weekly *L'Archipel* is published independently. There are several smaller privately held papers that are published fairly regularly, including *L'Archipel* (a monthly). A new constitution provides for freedom of speech and of the press and it is believed that the government generally respects these rights.

⁴⁶ORGANIZATIONS

There is a Chamber of Commerce, Industry, and Agriculture at Moroni. Youth organizations are developed in part through the national Union of Youth and Students of the Comoros (Union Jeunesse et des Etudiants des Comores: UJEC), founded in 1975. Scouting organizations are also active for youth. There are some sports organizations. There are national chapters of the Red Crescent Society, Caritas, and UNICEF.

⁴⁷TOURISM, TRAVEL, AND RECREATION

The tourism industry was undeveloped at independence and has stagnated since 1983. There were 188 hotel rooms in 2002 with a total of 376 beds, and an occupancy rate of 19%. Tourist arrivals numbered 18,936 and tourist receipts totaled \$11 million. Vaccination for yellow fever is recommended as well as antimalarial precautions. A passport, visa, and return/onward ticket are required. Water sports are the primary recreational activities.

⁴⁸FAMOUS COMORIANS

Heads of state since independence include 'Ali Soilih (1937–78), who came to power as a result of the 1975 coup and who died after the 1978 takeover; and Ahmad 'Abdallah (1919–89), president briefly in 1975 and restored to power in 1978. Mercenary Bob Denard (b.France, 1929) virtually ruled the country through figure-head presidents between 1978 and 1989, when France negotiated his departure after the assassination of 'Abdallah. Col. Assoumani Azali (b.1959?) took power in a coup in 1999, assuming the titles of president, prime minister, and defense minister.

⁴⁹DEPENDENCIES

The Comoros has no territories or dependencies.

⁵⁰BIBLIOGRAPHY

Durbin, Joanna. *Madagascar and Comoros*. London, Eng.: Lonely Planet, 2004.

Ottenheimer, Martin and Harriet Ottenheimer. *Historical Dictionary of the Comoro Islands*. Metuchen, N.J.: Scarecrow Press, 1994.

-----. *Historical Dictionary of the Comoro Islands*. [computer file] Boulder, Colo.: netLibrary, Inc., 2000.

Zeilig, Leo and David Seddon. *A Political and Economic Dictionary of Africa*. Philadelphia: Routledge/Taylor and Francis, 2005.



CONGO, DEMOCRATIC REPUBLIC OF THE (DROC)

Democratic Republic of the Congo République Democratique du Congo



CAPITAL: Kinshasa

FLAG: The flag is a sky blue field divided diagonally from the lower hoist corner to upper fly corner by a red stripe bordered by two narrow yellow stripes; a yellow, five-pointed star appears in the upper hoist corner.

ANTHEM: Song of Independence.

MONETARY UNIT: In 1997, the New Congo replaced the zaire (z) as the national currency with the Congolese franc (CF). CF1 = 0.00228 (or 1 = CF437.86) as of 2005.

WEIGHTS AND MEASURES: The metric system is the legal standard.

HOLIDAYS: New Year's Day, 1 January; Commemoration of Martyrs of Independence, 4 January; Labor Day, 1 May; Anniversary of the Popular Movement of the Revolution, 20 May; Promulgation of the 1967 Constitution, 24 June; Independence Day, 30 June; Parents' Day, 1 August; Youth Day, 14 October; Army Day, 17 November; the Anniversary of the Regime, 24 November; and Christmas Day, 25 December.

TIME: In Kinshasa, 1 PM = noon GMT; in Lubumbashi, 2 PM = noon GMT.

¹LOCATION, SIZE, AND EXTENT

The Democratic Republic of the Congo is situated in central Africa and is crossed by the equator in its north-central region. It is the third-largest country on the continent, covering an area of 2,345,410 sq km (905,568 sq mi), with a length of 2,276 km (1,414 mi) sse-nnw and a width of 2,236 km (1,389 mi) ene-wsw. Comparatively, the area occupied by the country is slightly less than one-quarter the size of the United States, or about as large as the United States east of the Mississippi River. On the N it is bounded by the Central African Republic, on the NE by Sudan, on the E by Uganda, Rwanda, Burundi, and Tanzania, on the SE and S by Zambia, on the sw by Angola, and on the w by the Cabinda enclave of Angola and the Republic of the Congo (ROC), with a total boundary length of 10,744 km (6,661 mi). Its extreme western portion is a narrow wedge terminating in a strip of coastline along the Atlantic Ocean. The DROC and Zambia dispute the border to the east of Lake Mweru. Kinshasa, the capital, is located in the western part of the country.

²TOPOGRAPHY

The principal river is the Congo, which flows over $4,344 \, \mathrm{km}$ (2,700 mi) from its headwaters to its estuary. The gigantic semicircular bend in the river, which is called the Lualaba in its upper course, delineates a central depression known as the cuvette, with an average altitude of about 400 m (1,312 ft). Around this densely forested section, which covers nearly half the area of the country, plateaus rise gradually to heights of $900-1,000 \, \mathrm{m}$ (2,950–3,280 ft) to the north and south.

The highest altitudes are found along the eastern fringe of the country, on the edge of the Great Rift Valley, where dislocation of the strata has produced important volcanic and mountain masses, the most notable of which is Margherita Peak. Lying on the border

with Uganda, the peak rises to 5,109 m (16,762 ft), the third-highest point in Africa. Nyriagongo (11,365 ft/3,465 m), located south of Margherita Peak is considered to be one of the most active volcanoes in Africa. On 10 January 1977, a lava lake poured out of the summit covering the countryside at speeds of 40 mph and killing about 2,000 people. It erupted again in 1982 and 1994. On 17 January 2002, lava flow from the volcano Nyriagongo forced the evacuation of Goma. About 45 people died and 14 villages were damaged by the lava flow, leaving 12,000 homeless. Mt. Nyamulagira, located about 15 km (9 mi) northwest of Nyriagongo, has erupted 34 times since 1882.

Savanna and park forest vegetation predominate north and south of the equatorial forest belt; the southern savanna belt is far more extensive than the northern one. All major rivers are tributaries of the Congo; these include the Lomami, the Aruwimi or Ituri, the Ubangi, the Uélé, the Kasai, the Sankuru, the Lulua, the Kwango, and the Kwilu. The largest lakes include Tanganyika, Albert (L. Mobutu Sese Seko), Edward, Kivu, and Mweru, all of which form parts of the eastern border. Other large lakes are Mai-Ndombe and Tumba.

³CLIMATE

The climate is tropically hot and humid in the lower western and central regions, with frequent heavy rains from October or November through May south of the equator and from April to June and September to October in the north, while along the equator itself there is only one season. In the cuvette, temperatures average 24°C (75°F), with high humidity and almost no seasonal variation. Annual rainfall is between 130 cm and 200 cm (51–79 in). In the northern and southern plateaus there are wet and dry seasons, with temperatures slightly cooler in the latter and annual rainfall of 100–160 cm (39–63 in). The eastern highlands have tempera-

tures averaging 18° C to 24° C (64° - 75° F), depending on the season. Rainfall averages 120-180 cm (47-71 in).

⁴FLORA AND FAUNA

The flora and fauna of the DROC include some 95% of all the varieties found in Africa. Among the many species of trees are the red cedar, mahogany, oak, walnut, the silk-cotton tree, and various palms. Orchids, lilies, lobelias, and gladioli are some of the flowers found, along with shrubs and plants of the euphorbia and landolphia families. Larger species of mammals include the lion, elephant, buffalo, rhinoceros, zebra, leopard, cheetah, gorilla, chimpanzee, wild boar, giraffe, okapi, and wild hog. The baboon and many kinds of monkeys are common, as are the jackal, hyena, civet, porcupine, squirrel, rabbit, and rat. Hippopotamuses and crocodiles are found in the rivers. Large snakes include the python, puff adder, and tree cobra. Lizards and chameleons are among the numerous small reptiles.

Birds are mainly of species common to much of Africa. They include the eagle, vulture, owl, goose, duck, parrot, whidah and other weaver birds, pigeon, sunbird, cuckoo, and swift, along with the crane, heron, stork, pelican, and cormorant. The rivers and lakes have many kinds of fish, among them catfish, tigerfish, and electric eels. Insects include various dragonflies, bees, wasps, beetles, mosquitoes, and the tsetse fly, as well as scorpions, spiders, centipedes, ants, and termites.

As of 2002, there were at least 200 species of mammals, 130 species of birds, and over 6,000 species of plants throughout the country.

⁵ENVIRONMENT

Deforestation is caused by farming activity and the nation's dependency on wood for fuel. By 1985, 3,701 sq km (1,429 sq mi) of forestland had been lost. In 2000, about 59% of the total land area was forested. The DROC has nine national parks. There are five Natural World Heritage Sites, three biosphere reserves, and two Ramsar wetland sites. In 2003, about 5% of the DROC's total land area was protected.

The main environmental problem is poor water and sanitation systems, which result in the spread of insect- and rodent-borne diseases. The water is polluted by untreated sewage, industrial chemicals, and mining by-products. The nation has 900 cu km of renewable water resources with 23% used for farming activities and 16% used for industrial purposes. Roughly 83% of city dwellers and 29% of the people living in rural areas have access to improved water sources.

According to a 2006 report issued by the International Union for Conservation of Nature and Natural Resources (IUCN), the number of threatened species included 29 types of mammals, 30 species of birds, 2 types of reptiles, 13 species of amphibians, 10 species of fish, 14 types of mollusks, 8 species of other invertebrates, and 65 species of plants. Endangered species in the DROC include the Marunga sunbird and the northern white and northern square-lipped rhinoceros.

⁶POPULATION

The population of Democratic Republic of the Congo (formerly Zaire) in 2005 was estimated by the United Nations (UN) at

60,764,000, which placed it at number 20 in population among the 193 nations of the world. In 2005, approximately 3% of the population was over 65 years of age, with another 48% of the population under 15 years of age. There were 98 males for every 100 females in the country. According to the UN, the annual population rate of change for 2005–2010 was expected to be 3.1%. The government is concerned about high fertility levels (6.7 births per woman), which contributes to the high population growth rate. The projected population for the year 2025 was 107,982,000. The population density was 26 per sq km (67 per sq mi).

The UN estimated that 30% of the population lived in urban areas in 2005, and that urban areas were growing at an annual rate of 4.85%. The capital city, Kinshasa, had a population of 5,277,000 in that year. Almost one third of the population lives in or around Kinshasa, in the lower Congo area. Other large cities are Lubumbashi, Mbuji-Mayi; Kolwezi; Kananga; and Kisangani.

The DROC's population was significantly affected by warfare in the 1990s and early 2000s, when an estimated three million people died mostly from malnutrition and disease. The eastern portion of the country has seen more than one million refugees from neighboring nations. Also, many Congolese have been displaced or fled the country due to internal violence.

⁷MIGRATION

Political tensions and crises in neighboring African countries have resulted in large-scale migration to the Democratic Republic of the Congo (DROC, formerly Zaire). Many refugees were resettled in the DROC through the aid of outside governments, private relief organizations, the United Nations (UN), and UN-related agencies.

After a general amnesty for refugees and political exiles in 1978, some 200,000 Zairians were repatriated from Angola, Zambia, Sudan, Tanzania, and Europe. There were 60,200 officially registered Zairians living in neighboring countries at the end of 1992, including 25,800 in Burundi, 16,000 in Tanzania, 15,600 in Uganda, and 2,300 in Sudan.

By early 1997, over 800,000 Rwandan Hutu refugees had returned to Rwanda from the DROC due to the armed rebellion in the DROC. There were still 250,000 Rwandan Hutus unaccounted for in the DROC at the beginning of 1997. The DROC harbored 400,000 Burundian refugees, 160,000 Angolans, 110,000 Sudanese, and 18,500 Ugandans as of May 1997. In 1998, more than 285,000 Angolans, Sudanese, Congolese, Ugandans, Rwandans, and Burundians remained in the DROC. Following the signature of an agreement between the DROC, Republic of Congo (ROC), and the United Nations High Commissioner for Refugees (UN-HCR) in April 1999, some 36,000 Congolese were repatriated to Brazzaville, ROC. However, instability in Angola made similar repatriation for Angolans unlikely. As a result of internal conflict that started in August 1998, more than 700,000 people were internally displaced. Some 95,000 sought asylum in Tanzania and 25,000 fled to Zambia.

In 2004, the total number of migrants living in the DROC was 213,520 of which 199,323 were refugees; 21% of refugees resided in camps. In 2004, there were an estimated 3,400,000 internally displaced persons in the DROC. In that same year, 11,166 Burundians and 2,011 Central Africans were repatriated. Also in 2004, over 295,000 Congolese applied for asylum in Tanzania, Zambia,



LOCATION: 5°28′ N to 13°27′ s; 12°12′ to 31°18′ E. BOUNDARY LENGTHS: Central African Republic, 1,577 kilometers (980 miles); Sudan, 628 kilometers (390 miles); Uganda, 765 kilometers (475 miles); Rwanda, 217 kilometers (135 miles); Burundi, 233 kilometers (145 miles); Zambia; 1,930 kilometers (1,206 miles); Angola, 2,511 kilometers (1,565 miles); Atlantic coastline, 37 kilometers (23 miles); Republic of the Congo, 2,410 kilometers (1,486 miles); Tanzania, 459 kilometers (285 miles).

TERRITORIAL SEA LIMIT: 12 miles.

Rwanda, Uganda, South Africa, and the United Kingdom. The net migration rate in 2005 was -0.17 migrants per 1,000 population. The government views the migration levels as satisfactory.

⁸ETHNIC GROUPS

There are over 200 African ethnic groups, of which the majority are Bantu. Bantu-speaking peoples form about 80% of the population. Most of the rest are Sudanic-speaking groups in the north

and northeast. In the cuvette are found about 80,000–100,000 Pygmies. Among the Bantu-speaking peoples, the major groups are the Kongo, or Bakongo, in Lower Zaire; the Luba, or Baluba, in East Kasai and Shaba; the Mongo and related groups in the cuvette area; and the Lunda and Chokwe in Bandundu and West Kasai; the Bemba and Hemba in Shaba; and the Kwango and Kasai in Bandundu. The four largest tribes—Mongo, Luba, Kongo (all Bantu), and the Mangbetu-Azande (Hamitic)—make up about 45%

of the total population. Non-Africans include Belgians, Greeks, Lebanese, and Asian Indians.

9LANGUAGES

As many as 700 languages and dialects are spoken in the DROC. Serving as regional linguae francae are four African languages: Lingala is used in the north from Kisangani to Kinshasa, as well as in the armed forces; Swahili, in the Kingwana dialect, is used in the east; Kikongo in Lower Zaire; and Tshiluba in the south-central area. In addition, Lomongo is widely spoken in the cuvette. French is the official language and is widely used in government and commerce.

¹⁰RELIGIONS

Until 1990, only three Christian churches were officially recognized denominations: the Roman Catholic Church; the Church of Christ; and the charismatic Kimbanguist Church, which claims to be the largest independent African church on the continent. Kimbanguists constitute about 10% of the population. About 50% of the population are Roman Catholic and about 20% are Protestant. Another 10% are Muslim. Others adhere to syncretic sects and traditional African beliefs. Protestant missionary groups include Lutherans, Baptists, Mormons, and Jehovah's Witnesses.

During the 1970s, the regime of President Mobutu moved to curb the influence of the Roman Catholic Church. All church-affiliated schools and voluntary associations were either disbanded or taken over by the state. The power of the church was further eroded in 1974 with the cancellation of religious holidays, and as of January 1975, religious instruction in primary and secondary schools was abolished. As of the mid-1980s, however, the Roman Catholic Church, along with the smaller churches, remained independent of government apparatus.

As of 2004, freedom of religion was provided for in article 26 of the transitional constitution and this right was generally respected in practice. Religious groups are required to register with the government according to the Regulation of Nonprofit Associations and Public Utility Institutions statute; however, there are no penalties for failure to register. The Consortium of Traditional Religious Leaders provides a forum for the discussion of religious concerns between faiths and with the government. The Consortium is composed of leaders from the five major religious groups: Catholic, Muslim, Protestant, Orthodox, and Kimbanguist.

¹¹TRANSPORTATION

Inland waterways—rivers and lakes—are the main channels of transportation. No single railroad runs the full length of the country, and paved highways are few and short. Lack of adequate transportation is a major problem affecting the development of the DROC's vast area. While the rivers, particularly the Congo and its tributaries, are mostly navigable, they are blocked at various points from through navigation by cataracts and waterfalls, making it necessary to move goods by rail or road between the navigable sections. Principal river ports are Kinshasa, Ilebo, Mbandaka, Kisangani, Kalemie, Ubundu, and Kindu. A total of 15,000 km (9,321 mi) of river and lake waterways are in service. The chief seaport and only deepwater port is Matadi on the Congo River, 148 km (92 mi) from the Atlantic Ocean. Other seaports include

Boma and Banana, also on the Congo below Matadi. The Zaire Maritime Company is the national shipping line.

In 2002, there were about 157,000 km (97,560 mi) of roads, but were mere tracks. One of the major routes was from Kinshasa to Lubumbashi. The road network was in a state of deterioration. Motor vehicles in 2003 included 148,900 passenger cars and 135,000 commercial vehicles.

As of 2004, the DROC's railroad system consisted of 5,138 km (3,192 mi) of narrow gauge railway, which used three differing gauges. Among the most important internal links are Lubumbashi-Ilebo, Kingala-Kindu, Ubundu-Kisangani, and Kinshasa-Matadi. In the early 1980s, the Kinshasa-Matadi line was extended by a Japanese company. A road and rail bridge across the Congo River at Matadi was completed in 1983. The southeastern network connects with the Angolan and Zambian railroad systems. In 1974, all railroads were consolidated under a single state-controlled corporation, SNCZ.

Air transport has become an important factor in the country's economy. The DROC has five international airports—N'Djili (Kinshasa), Luano (Lubumbashi), and airports at Bukavu, Goma, and Kisangani—which can accommodate long-distance jet aircraft. Altogether, there were an estimated 230 airports, airfields, and landing strips in 2004, of which 25 had paved runways as of 2005. The national airline, Air Zaïre, was organized in 1961 and has flights to European and African cities, as well as within the country. Zaïre Aéro Service and Scibe Airlift Cargo Zaire also offer domestic and international flights. In 2003, about 95,000 passengers were carried on scheduled domestic and international airline flights.

¹²HISTORY

The earliest inhabitants of the area now called the DROC are believed to have been Pygmy tribes who lived by hunting and gathering food and using stone tools. Bantu-speaking peoples entered from the west by 150 AD, while non-Bantu-speakers penetrated the area from the north. These peoples brought with them agriculture and developed iron tools. In 1482, the Portuguese navigator Diogo Cão visited the mouth of the Congo River, marking the first known European contact with the region, but this did not lead to penetration of the interior. The Portuguese confined their relations to the Kongo kingdom, which ruled the area near the mouth of the Congo River as well as what is now the coast of northern Angola. A lucrative slave trade developed.

In the 16th century, the powerful Luba state developed in what is now Katanga Province; soon afterward, a Lunda state was established in what is now south-central DROC. In 1789, a Portuguese explorer, José Lacerdu e Almeida, explored in a cuvette and penetrated as far as Katanga, where he learned of the rich copper mines. A thriving Arab trade in slaves and ivory reached the Luba country from the east in the late 1850s or early 1860s.

The Scottish explorer David Livingstone reached the upper course of the Congo in 1871, when his whereabouts became unknown, and Welsh-American explorer Henry M. Stanley, commissioned by a US newspaper, located and rescued him (in modern Tanzania). In 1876–77, after the death of Livingstone, Stanley followed the river from the point that Livingstone had reached to its mouth. King Leopold II of Belgium commissioned Stanley to undertake further explorations and to make treaties with the

tribal chiefs. In 1878, the monarch formed the International Association of the Congo, a development company, with himself as the chief stockholder. The Berlin Conference of 1884–85 recognized the Independent State of the Congo, set up by Leopold II under his personal rule, and its ultimate boundaries were established by treaties with other colonial powers.

International criticism and investigation of the treatment of the inhabitants, particularly on the rubber plantations, resulted in 1908 in the end of personal rule. The territory was transferred to Belgium as a colony called the Belgian Congo, and in that year a law known as the Colonial Charter set up its basic structure of government.

The rise of nationalism in the various African territories following World War II seemed to have bypassed the colony, which remained without self-government (except for a few large cities) until 1959. The Congolese demanded independence and rioted, first in Léopoldville (now Kinshasa) and then in other parts of the colony. Following the first outbreaks, the Belgian government outlined a program for the gradual attainment of self-rule in the colony, but as the independence movement persisted and grew, Belgium agreed to grant the Congo its independence in mid-1960. It also promised to assist in the training of Congolese administrators, as well as to continue economic and other aid after independence.

Independence

The newly independent Republic of the Congo was inaugurated on 30 June 1960, with Joseph Kasavubu as its first head of state and Patrice Lumumba its first premier. It was immediately confronted by massive economic, political, and social problems. A week after independence the armed forces mutinied, and separatist movements and intertribal conflict threatened to split the country. Following the mutiny and the ousting of its European officers, the Congolese National Army became an undisciplined and uncertain force, with groups of soldiers supporting various political and military leaders.

A major blow to the new republic was the secession of mineral-rich Katanga Province, announced on 11 July 1960 by Moïse Tshombe, head of the provincial government. The central government was hamstrung by the loss of revenues from its richest province and by the departure of Belgian civil servants, doctors, teachers, and technicians. After some assaults on Belgian nationals, Belgium sent paratroopers into the Congo, which appealed to the UN for help. Faced with the threatened collapse of a new nation, the UN responded with what grew into a program of massive assistance—financial, military, administrative, and technical. It established the UN Operation for the Congo (UNOC), sent in a UN military force (made up of contingents volunteered by nonmajor powers), and furnished considerable numbers of experts in administration, teachers, doctors, and other skilled personnel.

In September 1960, Kasavubu dismissed Lumumba as premier, and Lumumba announced that he had dismissed Kasavubu as head of state. The parliament subsequently rescinded both dismissals. Kasavubu then dismissed the parliament and with Col. Joseph-Désiré Mobutu, the army's newly appointed chief of staff, succeeded in taking Lumumba prisoner. UN troops did not interfere. As demands for Lumumba's release mounted, Lumumba was secretly handed over to the Katanga authorities, who had him put

to death early in 1961. Shortly afterward, the UN Security Council for the first time authorized UN forces in the Congo to use force if necessary, as a "last resort," to prevent civil war from occurring.

In September 1961, after Katanga forces fired on UN troops seeking to secure the removal of foreign mercenaries, UN Secretary-General Dag Hammarskjöld flew to the Congo, where he boarded a plane for Northern Rhodesia (now Zambia) to meet with Tshombe. The plane crashed, killing him and all others on board. In December 1962, Katanga forces in Elisabethville (now Lubumbashi) opened sustained fire on UN troops. The UN troops then began broad-scale military operations to disarm the Katanga forces throughout the province. As they neared the completion of their task, Tshombe capitulated, and the secession of Katanga was ended on 14 January 1963.

Almost immediately, a new insurrection, in the form of a series of rebellions, broke out. The rebels at one point exercised de facto control over more than half the country. As UN troops were withdrawn on 30 June 1964, the self-exiled Tshombe was recalled and offered the position of prime minister, largely at US and Belgian instigation. Tshombe promptly recruited several hundred white mercenaries to spearhead the demoralized national army. Rebel-held Stanleyville (now Kisangani) was recaptured in November 1964, when a US-airlifted contingent of Belgian paratroopers disarmed the insurgents. Widespread government reprisals against the population followed. By then, the rebellion had been contained.

Tshombe's attempt to establish a nationwide political base was successful in parliamentary elections held in early 1965, but on 13 October 1965 he was removed from office by Kasavubu, who attempted to replace him with Evariste Kimba, also from Katanga. When Kimba was not endorsed by the parliament, Gen. Joseph Desiré Mobutu, commander-in-chief of the Congolese National Army, seized power in a coup d'état on 24 November 1965 and assumed the presidency.

A new constitution adopted in June 1967 instituted a centralized presidential form of government, coupled with the creation of a new political movement, the Popular Movement of the Revolution (Mouvement Populaire de la Révolution—MPR). Tshombe's hopes for a comeback were dashed when he was kidnapped in June 1967 and imprisoned in Algeria, where he died two years later. His supporters, led by French and Belgian mercenaries, mutinied again in July 1967 but were finally defeated in November, in part because of logistical support of Mobutu extended by the US government. Other sources of opposition were summarily dealt with in 1968 with the disbanding of independent labor and student organizations.

Mobutu officially transformed the Congo into a one-party state in 1970, and in 1971, changed the name of the country, river, and currency to Zaire. (This name, an inaccurate rendition of the Kikongo word for "river," had been given by 16th-century Portuguese navigators to the river that later came to be known as the Congo.) This turned out to be the first step in a campaign of national "authenticity," which led not only to the Africanization of all European toponyms (a process that had already been applied to major cities in 1966) but also to the banning of Christian names (Mobutu himself changed his name to Mobutu Sese Seko).

Mobutu was elected without opposition to a new seven-year term as president in 1977, but he continued to face opposition,

both external and internal. Former Katangan gendarmes, who had earlier fled to Angola, invaded (then) Shaba Province on 8 March 1977. Mobutu, charging that Cuba and the former USSR were behind the invasion, enlisted the aid of 1,500 Moroccan troops. The incursion was quelled by late May. In May 1978, however, the rebels again invaded Shaba and occupied Kolwezi, a key mining center. French paratroopers retook Kolwezi on 19 May and were later joined by Belgian troops, but several hundred foreigners and Zairians were killed during the eight-day rebel occupation. Troops from Morocco, Gabon, and Senegal replaced the French and Belgians in June; Zairian troops later reoccupied the region.

In 1981, Premier Nguza Karl-I-Bond resigned and became spokesman for an opposition group based in Belgium; however, he returned to Zaire in 1985 and was appointed ambassador to the United States in 1986. In June 1982, 13 former parliament members were jailed allegedly for trying to organize an opposition party. They were released in 1983, as part of an announced amnesty for political detainees and exiles, but six of the 13 were sent into internal exile in 1986.

In 1982, Mobutu resumed diplomatic ties with Israel, which had been broken in 1974; five Arab nations quickly cut ties with Zaire, and \$350 million in promised Arab aid to Zaire was blocked. In 1983, Zaire sent 2,700 troops to Chad to aid the government against Libyan-backed rebels; they were withdrawn in 1984. Mobutu was reelected "unopposed" to a new seven-year presidential term in July 1984. In 1986 and 1987 there were reports that the United States was using an airbase in Zaire to supply weapons to the antigovernment guerrillas in neighboring Angola; Mobutu denied these charges and affirmed his support of the Angolan government.

For his support of western positions through the Cold War, Mobutu was handsomely rewarded. Western aid and investment and state seizures of private property made some individuals extraordinarily wealthy. Mobutu allegedly became the wealthiest person in Africa, with a fortune estimated at \$7 billion, mostly in Swiss bank accounts. However, widely publicized human rights violations in the late 1980s put Mobutu on the defensive. He lobbied the US Congress vigorously, conducted public relations campaigns in Europe and North America and, until the collapse of his authority in the 1990s, managed to gain support from abroad. French and Belgian troops intervened in the Kinshasa unrest of 1990.

To stave off criticism, Mobutu promised to create a multiparty Third Republic. But, in fact, he raised the level of repression. He originally hoped to create two new parties, both of which reflected his own political philosophy and were to join with his own MPR. Those opposed to Mobutu rejected this scheme. But the opposition was divided into a score of parties. With the army in disarray and disorder growing, Mobutu was forced to call a National Conference of some 2,800 delegates in September 1991 to draft a new constitution. Some 130 opposition parties joined together as the Sacred Union. Mobutu on several occasions suspended the Conference, but it continued to meet. It often failed to arrive at a consensus. When it did, Mobutu thwarted its decisions. Neither side was in a hurry to finish the Conference and get on with political reforms because the Conference allowed Mobutu to delay real political competition, while conferees received a handsome per diem for their attendance.

Mounting impatience for reforms unleashed widespread looting in Kinshasa in September 1991 and again the following year, which the Congolese remember as *les piages*. Mobutu himself abandoned his presidential palace for the security of his yacht on the Congo River. On 16 February 1992, the Catholic Church organized a massive demonstration to reopen the National Conference. Thousands of marchers from all backgrounds converged on the stadium Tata Rafael. Police and soldiers opened fire on the marchers before they could reach their destination, killing hundreds.

In November 1991, Mobutu split the Sacred Union by naming Nguza Karl-I-Bond of the Union of Federalists and Independent Republicans (UFERI) as prime minister. Nguza closed the National Conference in February 1992. Pressure from inside and from western aid donors forced Mobutu to allow the Conference to resume in April. It sought to draft a new constitution and threatened to rename Zaire "Congo." On 14 August 1992, the Sacred Union got the Conference to elect Etienne Tshisekedi of the Union for Democracy and Social Progress (UDPS) as prime minister of a transitional government. Mobutu, who countered by forming a new government under his control and dismissing Tshisekedi in December 1992, controlled the army, the central bank, and the police. Continuing the struggle for control of the state, the Conference drafted a constitution and set a referendum date for April 1993, but it was never held. In March, Mobutu called a conclave of political leaders and named Faustin Birindwa as prime minister. The High Council of the Republic, the interim legislature, continued to recognize Tshisekedi, as did Zaire's principal economic partners abroad. Mobutu was able to incite ethnic violence through "ethnic cleansing policies," thereby dividing his opponents and then using his armed forces to quell the violence.

Two parallel governments attempted to rule Zaire. One controlled the country's wealth and the media; the other had a popular following and professed support from western governments. In September 1993, there was a minor breakthrough. Thanks to UN mediation, the rival powers agreed on a draft constitution for the Third Republic. The two legislatures were to combine into a single, 700-person assembly. New presidential and parliamentary elections were promised. However in January 1994, Mobutu dissolved both governments and a joint sitting of the two legislatures (the HCR-Parliament of Transition). It met on 19 January and appointed the Roman Catholic archbishop of Kisangani as its president. Tshisekedi organized a successful, one-day strike in Kinshasa.

In 1993, Mobutu's Bank of Zaire introduced new currency on three occasions, but it soon became worthless. Merchants would not accept it and riots broke out when soldiers could not spend their pay. French and Belgian troops were deployed in Kinshasa to help restore order as foreigners fled. Public employees also went on strike because of the economic conditions. Anarchy, corruption, uncontrolled violence, and poverty prevailed. Government authority dissolved, leaving the country to pillaging soldiers and roaming gangs. The situation led one journalist to call it "a stateless country." Shaba (Katanga) province declared its autonomy. AIDS was rife. The struggle of two rival claimants to power continued with neither able to mount much overt support.

Due, at least in part, to this chaotic domestic situation, a new outbreak of the Ebola virus was reported in May 1995. Ebola, a virulent disease for which there are no known treatments and which may kill as many as 90% of those infected by it, was respon-

sible for approximately 250 deaths in this outbreak that occurred in Kitwit, a city of about 600,000, 402 km (250 mi) southeast of the capital. Hospitals lacked basic supplies, such as sterile dressings, gowns, and gloves. Many of those who died were medical professionals who had treated the first Ebola patients brought into medical facilities.

Meanwhile the nation was experiencing other problems on its eastern border. Civil war in neighboring Rwanda throughout 1994 and 1995 had forced over one million people to flee into North and South Kivu provinces where refugees settled into densely populated camps. These refugees, mostly Rwandan Hutus—many of whom had participated in the genocide against Rwandan Tutsis—quickly became a great strain on the region's scarce resources and in August 1995 the government stepped up efforts to repatriate them to Rwanda. Within a month, over 75,000 refugees had been expelled. However, the expulsion proved counterproductive. Many of the refugees were afraid of being imprisoned or killed by the Tutsi-led government of Rwanda. Some refugees fled into the countryside to avoid being deported while others returned across the border only hours after being expelled. Discussions involving several nations from the region, chaired by Jimmy Carter, sought to resolve the problem.

In October 1996, increasing insecurity, the high cost of living, and the destruction of the fauna and flora led the government of South Kivu province to initiate a series of repressive measures. These reprisals were directed against Rwandan Hutu refugees and against a group of ethnic Rwandans Tutsis, who claimed their ancestors had settled in Zaire more than a century before. This action prompted a rebellion by the Rwandans. By early November the provincial government had been overthrown; the major cities of the province had come under rebel control; and hundreds of thousands of Rwandan refugees were repatriated into Rwanda, attempting to flee the fighting.

At this point the rebellion took a strange turn as Laurent-Desiré Kabila took control. Kabila had originally fought with Lumumba for independence but had been living as a local warlord in the South Kivu province. Kabila's presence as the leader of the rebellion shifted its focus from protecting ethnic Rwandans to conducting a rebellion against the Mobutu government. Kabila obtained the backing of President Museveni of Uganda and Paul Kagame, the leader of the Rwandan Patriotic Front.

During the first few months of the rebellion, President Mobutu had been abroad to seek treatment for his prostate cancer. In mid-December, Mobutu returned, appointed a new defense minister, and reshuffled the army command. He also hired Serbian mercenaries and Hutu Rwandans to strengthen his army. In January 1997 the army launched a disastrous counteroffensive against the rebels. By February the rebels controlled nearly all of the Eastern provinces and were threatening to overtake the country. South African-brokered peace talks failed to bring about a cease-fire. The rebels soon took Kisangani, the nation's third-largest city without a fight in March. Any serious opposition to the rebels completely crumbled in the wake of their onslaught. In April, while the UN attempted to negotiate a meeting between Mobutu and Kabila (with Mobutu refusing), the rebels seized Lubumbashi, the second-largest city, and also took control of the diamond-rich province of Kasai.

As rebels closed in on the capital in May, Nelson Mandela hosted talks between Kabila and Mobutu aboard a South African ship. Mobutu agreed to stand-down the army forces in Kinshasa but refused to agree on conditions for his departure. However, as rebel forces drew ever closer, Mobutu realized that his hopes of retaining any of his former power were misplaced, and he fled first to his hometown in the northern part of the country and then abroad. Kabila's forces entered the capital to a hero's welcome. Kabila announced that the country would return to using the name it had been known as from 1960 to 1970, the Democratic Republic of the Congo.

While most citizens were glad to be rid of the brutal and corrupt government of Mobutu, and most Western nations were glad to be rid of an embarrassing remnant of the Cold War, Kabila soon proved to be an ambiguous hero. Most of Kabila's top associates were Tutsis in 1997 and were implicated in alleged massacres of Rwandan Hutu refugees in the Eastern Provinces, which they had controlled since November 1996.

By August 1998, a full-fledged war, which eventually involved nine African countries, erupted. It began with a disagreement between Kabila and his Rwandan and Ugandan allies over their future participation in the Congolese state, which soon led to Rwandan and Ugandan attacks on the eastern towns of Goma, Bukavu, and Uvira. With Southern African Development Community (SADC) members Angola, Namibia, and Zimbabwe supplying troops and materials to Congo, and Chad and Sudan also backing Kabila, US Assistant Secretary of State for Africa, Susan Rice, dubbed the conflict, "Africa's first world war."

Initially, a Congolese faction called the Rassemblement Congolais pour la Démocratie (RCD), which included former Mobutu supporters and Kabila dissidents, claimed popular support against the Kabila government to establish democracy in the DROC. This group never achieved wide popularity and some analysts believe it was principally a Rwandan creation to overthrow Kabila by proxy. In April–May 1999, the RCD split into two factions with Ilunga claiming that Wamba dia Wamba no longer controlled significant forces. Shooting also broke out between sides of allied Ugandan and Rwandan forces in Kisangani leaving several dead. A third rebel group, the MLC of Jean-Pierre Bemba, controlled parts of Equateur Province and Province Orientale. The UN estimates that some 6,000 people died by the end of the first year of the Congo conflict, many of them civilians. The financial cost to Zimbabwe alone was estimated at \$3 million per day.

In July 1999, all sides signed the Lusaka peace accords, and eventually the UN agreed to send some 5,000 peacekeepers under the MONUC mission to DROC to monitor the implementation of the accord. However, with more than half the national territory under rebel control, and with Kabila refusing to cooperate with the UN negotiator, a political and military stalemate ensued. The country fell further into economic chaos due to gross mismanagement of monetary and fiscal policy. On 16 January 2001, a presidential guard shot and killed Laurent Kabila. Kabila was succeeded by his son, Joseph, who was confirmed unanimously by his father's appointed parliament to be the new head of state on 27 January 2001. In mid-January 2003 the assassination trial was concluded, and despite questionable evidence, 29 people were found guilty and condemned to death.

In August 2002, Joseph Kabila succeeded in concluding a peace deal with Rwanda, and with Uganda in September 2002 and in March 2003. By April 2003 most but not all foreign troops had withdrawn, and Kabila had extracted commitments from his neighbors to respect pre-1997 Congolese borders.

Given his youth and inexperience, few observers thought Joseph Kabila could have orchestrated the power-sharing agreement signed in Pretoria on 17 December 2002 between his government, the Mouvement pour la Libération du Congo (MLC), the Rassemblement Congolais pour la Démocratie (RCD-Goma), the unarmed opposition, and civil society. The agreement permitted Kabila to remain president of the republic until elections were held, a condition on which he insisted throughout the Inter-Congolese Dialog (ICD) talks. However, despite the Pretoria agreement and the presence of several dozen French peacekeeping troops, fierce fighting continued between the Hema and Lendu tribes over control of Bunia, a town in the northeast.

Fighting also continued in other parts of the country. In early 2003, the MLC rebel faction was accused of mass murder, cannibalism, rape, and other human rights abuses committed against Pygmies in Ituri located in the northeast. Fighting, raping, looting, and theft also were reported into June 2003 in towns and villages in the eastern Kivu provinces. Despite having signed a peace agreement in Sun City, South Africa in April 2003, the Rwandanbacked RCD-Goma captured the town of Lubero in June 2003.

In June 2003 concrete steps were taken to resolve the conflict and to implement the Pretoria Accord. A transitional power-sharing government with representation from all the main factions was charged with the responsibility of preparing the country for its transition to democratic elections in 2005. Implementation of the timetable, however, was slow with the government in no hurry to speed the transfer of power. Citizen protests over the delays culminated in a major demonstration organized by the Union for Democracy and Social Progress (UDPS) party in July 2005, and only under concerted pressure from donors did the parliament announce a new and presumably final elections deadline for March/April 2006. The enormous task of voter registration, which began in June 2005, proceeded apace throughout 2005, and the deadline for candidate registration was set for 17 January 2006.

Despite progress in moving the political transition forward, renewed clashes between armed factions operating in Ituri district and North Kivu province threatened to derail the process. Leaders of RCD-Goma were opposed to the transition, claiming that armed Hutu Interahamwe militias continued to conduct attacks on the Banyamulenge Congolese Tutsi population. It was also clear that RCD-Goma was interested in staying in power as long as possible, benefiting from the smuggling of cassiterite and other precious minerals from the DROC into Rwanda. Talks between Kabila and the Rwandan Hutu Democratic Forces for the Liberation of Rwanda (FDLR) aimed at disarming them and repatriating them to Rwanda broke down because the FDLR wanted to impose amnesty conditions that Rwanda refused.

The protracted fighting was responsible for an estimated 3.3 million war-related deaths in the Kivus between 1998 and 2002. This scale of human calamity had not been seen anywhere on the globe since World War II. In December 2005, the International Court of Justice ruled that Uganda would have to pay reparation to the DROC for looting during the 1998-2003 war. Meanwhile,

the specter of a return of Rwandan armed forces to Congolese soil was very real.

In late 2005, the UN MONUC peace-keepers numbered over 16,500 strong and additional police were authorized to maintain order in the run-up to the elections. MONUC claimed to have successfully demobilized several thousand militia fighters in Ituri, however, some 2,000 militia members were thought to be operating with most of their weaponry in that area. While MONUC provided a deterrent to conflict, observers noted that the failure to restructure the armed forces, to disarm militias, and redirect the loyalty of soldiers to the central government presented a major obstacle to the success of the transition process. Congo's "gold curse" and the illegal exploitation of precious minerals from eastern Congo by rebel factions and foreign governments were expected to continue to fuel the fighting. In January 2006, eight MONUC soldiers were killed and several wounded allegedly in an attack by the Ugandan Lord's Resistance Army rebels.

¹³GOVERNMENT

A basic law (loi fondamentale) was adopted in early 1960, before independence, pending the adoption of a permanent constitution by a constituent assembly. It provided for a division of executive powers between the head of state (president) and the head of government (premier). The premier and a cabinet known as the Council of Ministers were both responsible to the bicameral legislature on all matters of policy. This document was replaced by a constitution adopted in 1964 and modeled closely on the 1958 constitution of the French Fifth Republic. Under its terms, the president determined and directed the policy of the state and had the power to appoint and dismiss the prime minister. The powers of the parliament were sharply reduced. After his takeover in November 1965, Gen. Mobutu initially adhered to the 1964 constitution, but in October 1966 he combined the office of prime minister with the presidency. In June 1967 a new constitution was promulgated. It provided for a highly centralized form of presidential government and virtually eliminated the autonomy that provincial authorities had previously exercised.

The constitution was further amended on 23 December 1970 when the MPR was proclaimed the sole party of the republic. MPR primacy over all other national institutions, which resulted from the 1970 establishment of a single-party system, was affirmed in constitutions promulgated in 1974 and 1978. Instead of directly electing the president of the republic, voters confirmed the choice made by the MPR for its chairman, who automatically became the head of state and head of the government. The president's leading role in national affairs was further institutionalized by constitutional provisions that made him the formal head of the Political Bureau, of the Party Congress, and of the National Executive and National Legislative councils.

Organs of the MPR included the 80-member Central Committee, created in 1980 as the policy-making center for both party and government; the 16-member Political Bureau; the Party Congress, which was supposed to meet every five years; the National Executive Council (or cabinet); and the National Legislative Council, a unicameral body with 310 members. The Legislative Council was elected by universal suffrage from MPR-approved candidates. In practice, however, most government functions were directly controlled by President Mobutu through his personal entou-

rage and through numerous aides and advisers. The constitution was amended in April 1990 to permit the formation of alternative parties.

In 1990, Mobutu was challenged by a rival government and he was unable to secure compliance with his decrees. In September 1993, the transitional Tshisekedi government elected by the National Conference in August 1992 and the Mobutu forces agreed on a draft constitution for the Third Republic and on an electoral process leading to a popular government in 1995. However, on 14 January 1994, Mobutu dismissed both governments and rival parliaments, a move that had little effect on the nation. Zaire had (as it had since 1992) two ineffectual governments, neither of which was capable of carrying out policy.

A rival legislature, the 435-member High Council of the Republic (HCR) was established by the National Conference in December 1992, and a government set up by the HCR and headed by Prime Minister Tshisekedi claimed to rule. Yet the army evicted his officers from government facilities. Mobutu repeatedly tried to remove Tshisekedi from office, but Tshisekedi refused to recognize Mobutu's authority to do so. Mobutu had de facto control of the administration but it was unable to act effectively. As a result of this stalemate, the government virtually collapsed.

With the overthrow of Mobutu in 1997, much uncertainty prevailed concerning the structure and organization of the new government. Zaire was renamed the Democratic Republic of the Congo, and the names of some provinces were changed. Bas-Zaire became Bas-Congo; Haut-Zaire became Province Orientale; Shaba assumed its former name, Katanga; and the two Kivus and Maniema were grouped together as one Kivu. In September 1997, Laurent Kabila had named several associates to the ministries, and others to governor posts. In November 1998 he approved a draft constitution, but it was not ratified by a national referendum; one outcome of the ongoing inter-Congolese dialogue is to be a new constitution. Laurant Kabila was assassinated in January 2001.

The December 2002 Pretoria agreement led to the establishment in June 2003 of a power-sharing transitional government led by President Joseph Kabila and co-led by four vice presidents who represented the five main armed factions, unarmed civilian opposition, civil society, and members of the previous Joseph Kabila government. The parliament was composed of a 500-member National Assembly and a 120-seat Senate with deputies appointed by the factions participating in the transition government. An electoral commission, a media-regulator, a truth and reconciliation commission, a national human rights watchdog, and an anticorruption commission rounded out the remaining temporary governmental bodies. The constitution was amended to change the age limit to 30 years old for presidential candidates, allowing Joseph Kabila (34 years old) to run.

¹⁴POLITICAL PARTIES

Political activity was sharply restricted during the colonial period, but several dozen political parties had sprung into existence by early 1960, most of them small and based on local or ethnic organizations. Only the National Congolese Movement (Mouvement National Congolais—MNC) led by Patrice Lumumba entered the May 1960 elections and emerged with an effective national organization. Although the MNC captured only 30% of the popular vote,

it formed alliances with two regional parties and controlled 64 of the 137 seats in the House of Representatives.

The national government subsequently organized in June 1960, however, won the backing of a much broader (although less cohesive) coalition which included, among others, Joseph Kasavubu's Bakongo Alliance (Alliance des Bakongo-ABAKO), the largest of the ethnic parties. Kasavubu became the country's head of state and in September 1960 ousted Lumumba. After Tshombe's accession to the post of prime minister in 1964, national and provincial elections were scheduled. In a rather belated effort to organize national support for his policies, Tshombe persuaded some 40-odd local formations to go to the polls under the hastily improvised label of the National Congolese Convention (Convention Nationale Congolaise—CONACO). The elections, held in March-April 1965, gave CONACO 106 of the 166 seats in the lower house of the legislature. Kasavubu's subsequent dismissal of Tshombe in October 1965 and the failure of his handpicked successor, Evariste Kimba, to secure majority support in the CONACO-controlled lower house led to a complete stalemate, which was finally resolved only by Mobutu's seizure of power on 25 November 1965.

The new regime initially suspended all political parties, but in April 1967, Mobutu created the Popular Movement of the Revolution (Mouvement Populaire de la Révolution-MPR) in order to develop a political base for his regime. The constitution promulgated in June 1967 provided for the existence of "no more than two" political parties. However, all attempts to organize an opposition party to the MPR were summarily repressed, and the facade of bipartisanship was officially abandoned on 23 December 1970 when a constitutional amendment formally transformed the country into a single-party state. The chairman of the MPR held the office of head of state and head of the government after approval by the voters. Party and state were effectively one, and every citizen was automatically a member of the MPR. Of the four exiled opposition groups headquartered in Brussels, the Union for Democracy and Social Progress (Union pour la Démocratie et du Progrès Social—UDPS) appeared to be the most significant.

The constitution was amended to permit party activity in April 1990. By the time the National Conference was called in September 1991, more than 200 parties had emerged. Half of them belonged to the *mouvence présidentielle* but had no popular basis. The most important opposition parties formed a coalition known as the Sacred Union. These included the UDPS, the Union of Federalists and Independent Republicans (UFERI), the Unified Lumumbist Party (PALU) of Antoine Gizenga, and the Social Democratic Christian Party (PDSC). UFERI was later pried away from the Sacred Union by Mobutu's offer of the prime ministership to UFERI's Nguza Karl-I-Bond in November 1991.

In 1997, President Kabila outlawed all political parties and party activities until at least 1999 when elections were promised. However, party leaders such as Zahidi Ngoma (Les Forces du Future), and Olenghakoy (Forces for Renovation for Union and Solidarity—FONUS), who were previously jailed, did participate in the clergy-sponsored "Consultation Nationale" to discuss national issues. In April 2000, Tshisikedi of the UDPS traveled to the United States and Europe, signaling a thaw in the provisional ban on party activities.

In the run-up to the scheduled June 2006 elections, parties once again were legalized. The dominant players appeared to be Joseph

Kabila's Party of the People for the Reconstruction of Democracy (Parti du Peuple pour la Reconstruction et la Démocratie—PPRD); the PDSC; FONUS; the National Congolese Lumumbist Movement (MNC); the MPR—divided into three factions; PALU; UDPS; and UFERI—divided into two factions.

¹⁵LOCAL GOVERNMENT

Since independence, the number of provinces has varied from six to 21, with an autonomous capital district at Kinshasa (formerly Léopoldville). In 1966, the number of provinces was cut back to 12, later to 8, and then to 10. At the same time, provincial autonomy, considerable in the republic's early years, was virtually eliminated following the adoption of a new constitution in 1967. The regions then were Bas-Zaire, Bandundu, Equateur, Haut-Zaire, Nord-Kivu, Shaba (formerly Katanga), Kasai-Oriental, Maniema and Sud-Kivu, and Kasai-Occidental. They were administered directly by regional commissioners. The regions were divided into 37 subregions (the former districts), of which 13 are major towns and their environs. These were further subdivided into 134 zones. Urban zones contained localities, while rural zones contained collectivities (chiefdoms), which in turn contained rural localities (groups of villages). Kinshasa, although autonomous, was organized like a region with subregions and zones (see Government Section).

Local administration was for years virtually coterminous with the local branch of the MPR. Regional, subregional, and zone commissioners were appointed by the central government. There were rural and urban councils. Urban councils were elected in 1977 and 1982; rural councils were elected in 1982. But the current breakdown of government leaves the operation of local government in doubt.

In April 1999, Laurent Kabila launched the CPP (Comité de pouvoir populaire), whose main purpose was to report to the authorities the needs of the population. CPP offices were located in each commune, and each neighborhood had its own representative. To some degree, their responsibilities overlapped with the existing local government. However, CPP more easily obtained funds to implement local projects, such as street lighting, sanitation, schools, and transportation. One example was the City Train, a tractor-trailer cab pulling a passenger wagon. Conventional local government administration was handicapped without a source of funding.

The country is divided into ten provinces and one city—Kinshasa, the capital.

Changes to the country's administrative structure were expected once the new government issuing from the 2006 elections was in place.

¹⁶JUDICIAL SYSTEM

The legal system is based on both Belgian and tribal law. The courts include courts of first instance, appellate courts, a Supreme Court and the Court of State Security. Many disputes are adjudicated at the local level by administrative officials or traditional authorities. Although 1977 amendments to the constitution and the new constitution proposed in 1992 guarantee an independent

judiciary, in practice the president and the government have been able to influence court decisions.

In theory, the constitution guarantees defendants the right to counsel and a public trial. Appellate review is afforded in all cases except those involving national security and serious crimes adjudicated by the Court of State Security. Since August 1998, and because of the war, the president appealed for a provisional court (la Cour d'Ordre Militaire). The judges are soldiers who apply the law vigorously, and sometimes the rights of the defendants are totally ignored.

The judicial system in Congo is broken in almost every way—from the crumbled physical infrastructure of the courts to the low salaries of judges, to the bribes and enticements that compromise judgments and decisions of the courts.

¹⁷ARMED FORCES

In 2005, the armed forces of the DROC numbered 64,800 active personnel, with the Army consisting of around 60,000 personnel. Equipment included 30 main battle tanks, over 40 light tanks, and more than 130 artillery pieces. The Navy numbered approximately 1,800 active members whose primary units consisted of eight patrol/coastal vessels, of which two were largely inoperative. The Air Force had around 3,000 members whose primary combat aircraft were two fighters and four fighter ground attack aircraft. Paramilitary forces operated at both the national and provincial levels and included a rapid intervention police force. There was no data on the DROC's defense budget.

¹⁸INTERNATIONAL COOPERATION

The DROC was admitted to membership in the United Nations on 20 September 1960. It is a member of ECA and several nonregional specialized agencies and is a member of the WTO. The DROC is also a member of the African Development Bank, COMESA, the ACP Group, G-24, G-77, the SADC, the New Partnership for Africa's Development (NEPAD), and the African Union. The DROC is a member of the International Council of Copper Exporting Countries. The DROC, Rwanda, and Burundi form the Economic Community of the Great Lakes Countries (CEPGL).

The United Nations Organization Mission in the DROC (MONUC) was established in 1999 to assist in the disengagement of forces and the continuation of cease-fire agreements stemming from the 1998 civil war within the country. In 2005, MONUC was the largest UN peacekeeping mission in the world, with 47 nations participating. The DROC is part of the Nonaligned Movement.

In environmental cooperation, the DROC is part of the Basel Convention, the Convention on Biological Diversity, Ramsar, CITES, the London Convention, International Tropical Timber Agreements, the Montréal Protocol, the Nuclear Test Ban Treaty, and the UN Conventions on the Law of the Sea, Climate Change and Desertification.

¹⁹ECONOMY

The DROC has a wealth of natural resources that should provide the foundation for a stable economy. However, in September 1991 mutinous military troops looted all major urban centers bringing the economy to a virtual standstill. A large government deficit, primarily to pay salaries for the military and civil servants, was financed by printing currency. Hyperinflation, rapid devalu-

ation, and abandonment of the formal economy ensued. As a result of the accompanying widespread uncertainty and civil disorder, most businesses that were unable to leave the country adopted a defensive stance, minimizing their exposure in the DROC and waiting for an upturn in the economy. After the civil war began in August 1998, the government depreciated the franc four times to keep up with inflation. This did not help the economy, only serving to increase mistrust in the currency.

When operational, the DROC's economy is mixed. The state dominates the mining and utility sectors, but private industry is dominant elsewhere. Except for petroleum products, utilities, and parts of the transportation sector, market-determined prices are the norm, and many parastatal enterprises compete with private ones. Although the DROC possesses large amounts of unused agricultural land, its urban population is dependent on imported food due to the lack of a transportation network. Foreign exchange for food and other imports is generated primarily through export of diamonds, crude petroleum, and coffee.

The government under Joseph Kabila in 2001 implemented stabilization measures designed to break the spiral of hyperinflation and currency depreciation caused by the war. Growth of the GDP increased from -2.1% in 2001 to 6.6% in 2005, fueled by the mining, export agriculture, and forestry sectors. International donors supply the DROC with humanitarian aid, including the EU, World Bank, IMF, African Development Bank, and such bilateral donors as Belgium, Canada, and France. In 2003, a debt cancellation program under the Heavily Indebted Poor Countries program came into effect, with 80% of the DROC's external debt being written off.

Because the government only controlled the western and southwestern regions of the DROC in 2002, any estimates of the state of the economy applied only to those regions. The war caused an increase of government debt; reduced government revenue and economic output; increased corruption; caused a collapse of the banking system; and, because many industries and businesses could not operate, relegated much of the population to subsistence agriculture and barter. A UN report released in 2002 stated that over 85 multinational corporations, largely based in Europe, the United States, and South Africa, had taken advantage of the instability caused by the war and violated ethical guidelines by dealing with criminal networks exploiting the DROC's natural resources, including gold, diamonds, cobalt, and copper. This activity must be seen against the backdrop of the plunder undertaken by the combatants themselves and other African nations involved in the fighting.

²⁰INCOME

The US Central Intelligence Agency (CIA) reports that in 2001 Congo's gross domestic product (GDP) was estimated at \$32 billion. The per capita GDP was estimated at \$590. The annual growth rate of GDP was estimated at -4%. The average inflation rate in 2004 was 9%. The CIA defines GDP as the value of all final goods and services produced within a nation in a given year and computed on the basis of purchasing power parity (PPP) rather than value as measured on the basis of the rate of exchange. It was estimated that agriculture accounted for 54% of GDP, industry 9%, and services 37%. Foreign aid receipts amounted to about

\$5 per capita and accounted for approximately 5% of the gross national income (GNI).

The World Bank reports that in 2001 per capita household consumption (in constant 1995 US dollars) was \$57. Household consumption includes expenditures of individuals, households, and nongovernmental organizations on goods and services, excluding purchases of dwellings. It was estimated that for the same period private consumption declined at an annual rate of 30%.

²¹LABOR

Unemployment and underemployment have remained serious problems for the DROC. In 1998, there was an estimated labor force of 20 million; perhaps fewer than 20% were wage and salary workers. Agriculture employs 80% of the population, with the modern sector employing only about 400,000 persons. More recent data is unavailable.

The law provides for the right to unionize with the exception of magistrates and military personnel. The right to strike is limited by restrictions (mandatory arbitration and appeal procedures), and the unions have difficulty protecting workers' rights due to the difficult economic situation and lax government enforcement.

The official workweek is 48 hours in six days, with one 24-hour rest period required every seven days. The legal minimum employment age is 18, although many children work to help feed their families. As of 2005, minimum wage laws continue to be under suspension. All wages and salaries are extremely low, and most people cannot maintain a decent lifestyle. Civil servants supplement their incomes through various types of corruption, including bribery.

²²AGRICULTURE

The agricultural sector supports two-thirds of the population. Agricultural production has stagnated since independence. The principal crops are cassava, yams, plantains, rice, and maize. The country is not drought-prone but is handicapped by a poor internal transportation system, which impedes the development of an effective national urban food-supply system.

Land under annual or perennial crops constitutes only 3.5% of the total land area. Agriculture is divided into two basic sectors: subsistence, which employs the vast majority of the work force, and commercial, which is export-oriented and conducted on plantations.

Subsistence farming involves four million families on plots averaging 1.6 hectares (four acres), usually a little larger in savanna areas than in the rain forest. Subsistence farmers produce mainly manioc, corn, tubers, and sorghum. In 2004, food-crop production included manioc, 14,950,000 tons; sugarcane, 1,787,000 tons; corn, 1,155,000 tons; peanuts, 364,000 tons; and rice, 315,000 tons. In 2004, plantains totaled 1,199,000 tons; sweet potatoes, 224,500 tons; bananas, 313,000 tons; yams, 84,000 tons; and pineapples, 193,000 tons. Domestic food production is insufficient to meet the country's needs, and many basic food products have to be imported.

The production of cash crops was severely disrupted by the wave of civil disorder that engulfed the country between 1960 and 1967, and production fell again after many small foreign-owned plantations were nationalized in 1973–74. By the mid-1990s, the production of the DROC's principal cash crops (coffee, rubber,

palm oil, cocoa, tea) was mostly back in private hands. Commercial farmers number some 300,000, with holdings between 12 and 250 hectares (30 and 618 acres). Coffee is the DROC's third most important export (after copper and crude oil) and is the leading agricultural export. An estimated 33,000 tons were produced in 2004 (down from an average of 97,000 tons during 1989–91); 80% of production comes from the provinces of Haut Zaire, Equateur, and Kivu. Only 10–15% of production is arabica coffee, the vast majority being robusta; coffee exports are mostly sold to Italy, France, Belgium, and Switzerland. The collapse of the International Coffee Agreement in 1989 quickly led to a doubling of exports by the former Zaire, whereupon the surplus entering the world market drove down prices rapidly.

Rubber is the second most important export cash crop. The plantation crop has been slowly recovering from nationalization. Some plantations are now replanting for the first time in over 20 years. In 2004 production amounted to 7,000 tons. Oil palm production is concentrated in three large operations, two of them foreign-owned. Production in 2004 totaled 1,150,000 tons. Palm oil production remains profitable in the DROC due to a 100% tax on competing imported oil. The production of cotton engages about 250,000 farmers, who annually produce about 8,000 tons. Domestic production, however, is not sufficient for the country's textile manufacturers. Other cash crops produced in 2004 were 3,700 tons of tobacco, 1,400 tons of tea, and 5,800 tons of cocoa.

²³ANIMAL HUSBANDRY

In 2004, domestic meat production was an estimated 218,000 tons, but only half of the meat demand is met domestically. The number of head of cattle in 2004 was estimated at 765,000, found in the higher eastern regions, above the range of the tsetse fly. ONDE, a state agency, manages large ranches, mainly in Shaba and West Kasai. The number of goats in 2004 was estimated at 4,009,000; hogs totaled 953,000; and sheep, 897,000.

²⁴FISHING

Fish are the single most important source of animal protein in the DROC. Total production of marine, river, and lake fisheries in 2003 was estimated at 222,965 tons, all but 5,000 tons from inland waters. PEMARZA, a state agency, carries on marine fishing.

²⁵FORESTRY

Forests cover 60% of the total land area. There are vast timber resources, and commercial development of the country's 61 million hectares (150 million acres) of exploitable wooded area is only beginning. The Mayumbe area of Lower Zaire was once the major center of timber exploitation, but forests in this area were nearly depleted. The more extensive forest regions of the central cuvette and of the Ubangi River valley have increasingly been tapped. Roundwood removals were estimated at 72,170,000 cu m in 2003, about 95% for fuel. Some 14 species are presently being harvested. Exports of forest products in 2003 totaled \$25.7 million. Foreign capital is necessary in order for forestry to expand, and the gov-

ernment recognizes that changes in tax structure and export procedures will be needed to facilitate economic growth.

²⁶MINING

Mining was the country's leading industry in 2003, and diamonds, copper, and cobalt ranked first, second, and fourth, respectively, among export commodities. Mining has historically accounted for 25% of gross domestic product (GDP) and three-quarters of export revenues. In 2000 the mining sector's share of GDP was 6%, down by 21% between 1996 and 2000 (the latest year for which data was available). GDP declined by an annual average of 5% from 1998 to 2000. The outbreak of civil conflict in the DROC (then known as Zaire) in 1996 severely disrupted the economy, including metals mining, leaving diamond exports as the major source of revenue. Despite the collapse of much of the formal mining infrastructure, the DROC remained an important source of industrial diamond and cobalt. The value of mineral exports in 2003 were valued at \$1.28 billion, of which diamonds accounted for \$813 million, according to the International Monetary Fund (IMF). The public mining company La Générale des Carrières et des Mines (Gécamines) in 2002 reported total "global reserves" of 54 million tons of copper, 4.66 million tons of cobalt, and 6.4 million tons of zinc, expressed in contained metal. Gécamines, the country's most important company, produced all of its coal, cobalt, copper, and zinc. The Congo also produced, and was richly endowed with, cadmium, coal, columbium (niobium), and tantalum (locally referred to as "coltan"), germanium, gold, lime, manganese, petroleum, silver, crushed stone, sulfuric acid, tin, tungsten, uranium, and zinc. Uranium for the first US atomic bomb was mined in the former Zaire. Most foreign exploration activity and development-oriented feasibility work came to a halt in 1998, following the flare-up of a new full-scale civil war. Negotiations on a 1999 cease-fire agreement continued into 2001, and the decrease in military conflict permitted the government to address a proposal for new foreign investment and mining laws. Over half of the DROC's mineral exports took a circuitous route by air, riverboat, railway, and road from Shaba to the Matadi port (copper shipments could take 45 days to go from the plant to the dock), because the Benguela railway to Angola has effectively been closed since 1975; most of the rest went south by rail to South Africa, which was an important source of imports. Because of the size and wealth of its resources, the long-term potential of the Congo was more promising, and the country could return to world markets as an important supplier of cobalt, copper, diamond, and zinc, dependent on its ability to achieve political and economic stability and to put in place the legal and business framework needed to attract new foreign investment.

Until 1986, the former Zaire was the leading producer of industrial diamonds. The chief diamond-producing center was Mbuji Mayi, in East Kasai. The 80%-government-owned Société Minière de Bakwanga (MIBA) produced 6.9 million carats of low-value, near-gem-quality stones in 2003, up 25% from 2002. However, the majority of the diamonds produced by the DROC comes from artisanal mining in the Tshikapa, Kinsingani, and Mbujimayi regions. In 2003, artisanal production of diamonds totaled 21.1 million carats, compared with output in 2002 of 16.4 million carats.

Mine copper output in 2003 was 52,700 metric tons, up from 32,300 metric tons in 2002. Copper was produced exclusively in

the Shaba Region (formerly Katanga), *shaba* meaning "copper" in Swahili. Gécamines holdings in the Copperbelt, in Shaba, contained one of the greatest concentrations of high-grade copper and coproduct cobalt resources in the world. Since 1993, most mining operations have come to a standstill. This condition was attributed to aging equipment, lack of domestic and international investment, lack of spare parts, shortages of fuel, lubricants, and sulfuric acid, problems with transporting ore and finished products, theft of finished products, debts owed to the state electrical company and Société Interrégionale Zaïroise de Rail (Sizarail), flooding of open-pit mines, and the inability to retain professional and other personnel. First Quantum Minerals Ltd.'s small, highgrade Lonshi copper deposit began open pit mining in 2001; it contained a measured and indicated resource of 5.1 million tons grading 5.75% acid-soluble copper.

The output of cobalt from mined ore was 12,000 metric tons in 2003, down from an estimated 14,500 metric tons in 2002. In 1994, Gécamines initiated a program to shift emphasis toward cobalt production, which jumped 57% that year, after falling 87% since 1987. Gécamines's strategy was to concentrate development and mining activities at cobalt-rich zones of several copper ore bodies, with plans to produce 10,000–15,000 tons of higher value cobalt by the end of 2002. The decline of copper and cobalt production in the 1990s has led to the deterioration of Gécamines.

OM Group, Inc. (OMGI), of the United States, one of the world's largest consumers of refined cobalt, and l'Enterprise Générale Malta Forrest SPRL (EGMF) completed the first major foreign investment in Shaba in recent years; full operating capacity from their Luiswishi copper-cobalt mine was reached in 2000. As of early 2002, total resources remaining at the Luiswishi Mine—the only mine operating in Gécamines's Southern Group in 2001—were reported to be 7.5–8 million tons at a grade of 2.8% copper and 1.0% cobalt; the second phase of mining would develop 3.5 million tons of oxide reserves at a rate of 500,000 tons per year of ore. Anvil Mining NL of Australia and First Quantum announced plans to develop the high-grade Dikulushi copper-silver deposit. Anvil also held a number of exploration licenses covering more than 43,000 sq km (16,600 sq mi), including gold and platinum prospects near Kalemie, copper and gold prospects near Kapulo, and copper prospects near Lungeshi. The Kolwezi copper-cobalt tailings project, operated by a 50-50 joint US-UK venture, was based on reprocessing of a resource of nearly 113 million tons grading 1.49% copper and 0.32% cobalt of oxide tailings from the Kingamyambo and Musonoi tailings dams; mining would be by high-pressure water monitor guns with the material pumped along a slurry pipeline to a new leach SX-EW plant.

Mined output of zinc (mineral content) fell from 172,000 tons in 1969 to zero in 1999 and 1,014 in 2001. There was no recorded zinc production in 2002 or 2003. Scoping studies in 2001 of the Kipushi zinc mine, which ceased full-scale mining in 1993, concluded that mining operations of up to 100,000 tons per year contained in concentrate could be sustained for 20 years; the mine, started in 1929, has been maintained in excellent condition, and the bulk of measured and indicated mine resources remaining for development amounted to 17 million tons at a grade of 16.7% zinc and 2.32% copper, with an additional inferred resource reported to be 9 million tons at a grade of 23.3% zinc and 1.93% copper.

Congo recorded no silver production in 2000 and 2001, but did produce 2,100 kg in 2002 and 35,500 kg in 2003. Gold output was 20 kg in 2002, down from 207 kg in 1999. Undocumented artisanal gold production in areas controlled by the rebel faction Rally for Congolese Democracy (RCD) could range from 3,000 to 6,000 kg. No cassiterite (tin ore) was produced in 1997–2001, compared with 500 tons in 1994 and 7,502 in 1974.

According to the 1994 Constitution, the soil and subsoil belonged to the state. A draft of a new mining code, to reach parliament in 2002, was to create a framework of incentives conducive to private investment, including a change in the role of government from mining operator to mining regulator, creation of a single investment agreement framework, introduction of a special tax regime, and the option of issuing mining titles on a first-come-first-served basis, transparently managed. The government maintained at least partial ownership and generally majority ownership of all the productive and service sectors of the economy.

²⁷ENERGY AND POWER

The Democratic Republic of the Congo (DROC) has reserves of petroleum, natural gas, coal, and a potential hydroelectric power generating capacity of around 100,000 MW. The DROC's Inga dam, alone on the Congo River, has the potential capacity to generate 40,000 to 45,000 MW of electric power, sufficient to supply the electricity needs of the whole Southern Africa region. However, ongoing uncertainties in the political arena, and a resulting lack of interest from investors has meant that the Inga dam's potential has been limited. In 2001, the dam was estimated to have an installed generating capacity of 2,473 MW. But, it is estimated that the dam is capable of producing no more than 650-750 MW, because two-thirds of the facility's turbines do not work. As of 1 January 2003, the DROC had a total installed electric generating capacity of 2.548 GW. For that year, a total of 6.04 billion kWh were generated, with domestic consumption accounting for 4.32 billion kWh. The DROC is also an exporter of electric power. In 2003, electric power exports came to 1.30 billion kWh, with power transmitted to the Republic of Congo and its capital, Brazzaville, as well as to Zambia and South Africa.

The DROC has crude oil reserves that are second only to Angola's in southern Africa. As of 1 January 2005 the DROC's crude oil reserves came to 187 million barrels (Angola: 5,412.0 billion barrels as of the same date). In 2004, the DROC produced 21,100 barrels of petroleum per day. For that year, domestic consumption and net exports came to 7,000 barrels per day and 14,100 barrels per day, respectively. However, the DROC had no refining capacity as of 1 January 2005, and must import refined petroleum products. In 2002, imports of refined petroleum products totaled 8,180 barrels per day. Oil product imports consist of gasoline, jet fuel, kerosene, aviation gas, fuel oil, and liquefied petroleum gas.

As of 1 January 2005, the DROC had natural gas reserves of 35 billion cu ft. However, for 2003 there was no domestic production or consumption of natural gas.

As of July 2005, the DROC is reported to have coal reserves of 97 million short tons. Domestic coal production and consumption in 2003 totaled 0.11 million short tons and 0.26 million shorts tons, respectively.

²⁸INDUSTRY

Manufacturing was nearly nonexistent in the DROC in 2003, and has remained so due to the war, foreign exchange problems, and a decline in local purchasing power due to hyperinflation (estimated at 357% in 2001 and 21.7% in 2005). Much of the DROC's industry is the processing of agricultural products (sugar, flour) and mineral-bearing ore (copper, zinc, petroleum, cement). The production of consumer goods (beer, soft drinks, textiles) plays a leading role in the sector, as does palm oil processing and cigarette making.

A five-year investment in the copper smelter in Shaba was completed in 1990. However, the center was severely damaged by political unrest in 1992–93. The Maluju steel mill was unprofitable and closed in 1986. The Société Congo-Italienne de Raffinage (SOCIR) refinery operated at 50% of capacity and produced 2 million barrels of refined petroleum products in 1994. The country's domestic crude oil has been too heavy to be processed by the refinery, although as of 2000 the refinery had resumed limited refining activity to process some imported crude oil.

Despite the war, reconstruction plans were underway during the 2003–05 period, including building construction, construction for pipelines, communication and power lines, highways, roads, airfields, and railways. Construction for plants, mining and manufacturing, and buildings related to the oil and gas industry was also being undertaken.

²⁹SCIENCE AND TECHNOLOGY

The General Commission on Atomic Energy, conducting research in peaceful application of atomic energy, is in Kinshasa, as are the Geographic Institute of Zaire, the Institute of Tropical Medicine, the National Institute for the Study of Agronomical Research, the Institute of Nature Conservation, the Center for Geological and Mineral Research, and France's Bureau of Geological and Mineral Research. The University of Kinshasa (founded in 1954) has faculties of sciences, polytechnic, medicine, and pharmacy. The University of Kisangani (founded in 1963) has faculties of science and medicine. The University of Lubumbashi (founded in 1955) has faculties of sciences, polytechnic, veterinary medicine, and medicine. In addition, five university-level institutes offer training in information science, agronomy, and medicine.

³⁰DOMESTIC TRADE

Decades of corruptions and poor economic policies, as well as political unrest, have led to a very poor domestic economy. By the mid-1990s, the government controlled 116 enterprises, of which 56 were fully publicly owned. Since the 1980s, a large underground market has also operated. However, since 2001, the government has embarked upon a series of economic reforms, including a new commercial court and a new investment code that focuses on encouraging foreign and domestic investment.

Kinshasa, connected by rail with Matadi, the main port of entry, is the principal general distribution center for mining equipment and the chief center for trade with Zambia and South Africa. Kisangani is a major distribution and marketing center for the northeast. Other commercial centers are Likasi, Kolwezi, Kananga, Mbandaka, and Matadi. High transportation costs and the lack

of transportation systems in many areas have been prohibitive for domestic trade.

Gratuities are a part of almost every commercial transaction conducted. Tips and gifts are routinely expected, particularly in the public sector where salaries are low and often unpaid. Soldiers and officials typically extort money for agreeing not to impede with commerce.

Usual business hours are from 8 AM to noon and from 2:30 to 5 PM, Monday through Friday, and 7:30 AM to noon on Saturday. Most correspondence and advertising are in French. Most transactions are conducted with cash. Major credit cards are not widely accepted. Travelers checks have limited acceptance; however, high fees may be imposed for cashing them.

³¹FOREIGN TRADE

During his administration, which ended in 1997, President Mobutu routinely diverted much of the country's export revenues to special accounts held outside the country.

Foreign exchange earnings have traditionally been highly sensitive to changes in the world market prices for copper and cobalt, two of its principal exports. Other leading exports include crude oil, diamonds, and coffee. Principal imports are consumer goods, foodstuffs, mining and other machinery, transport equipment, and fuels. According to recent IMF estimates, the high world prices of oil and copper and rising diamond production boosted exports in 2005 to \$2.2 billion, an increase of 21% on 2004. But it is also noted that imports have also risen by 19% to \$2.4 billion.

³²BALANCE OF PAYMENTS

Substantial illegal exports, imports, and transfers of capital and profits abroad are unrecorded; indeed, the central bank does not include adjustments for fraud of close to 100% for DROC's primary exports. In August 1991, the government permitted the zaire, the national currency, to float because the central bank had exhausted its foreign exchange reserves. By statute, the government no longer controls the import or export of capital or the foreign exchange markets. DROC has no external credit, almost no central bank reserves, and external financial operations are largely carried out by private entities. Large external payments arrears have not been cleared. In 2001, the external debt was estimated at \$13.9 billion but had declined slightly to \$10.98 billion by 2005.

The Economist Intelligence Unit reported that in 2005 the purchasing power parity of DROC's exports was \$2.19 billion while imports totaled \$2.35 billion resulting in a trade deficit of \$164 million.

³³BANKING AND SECURITIES

The Bank of Zaire serves as the country's central bank and bank of issue. In the mid-1990s, the commercial banks in the former Zaire included the Zairian Commercial Bank, the Union Banks of Zaire, Barclays Bank (Zaire), the Bank of Paris and the Low Countries, the Bank of Kinshasa, Citibank (Zaire), and Grindlays International Bank of Zaire. The only public savings banks were the People's Bank and the General Savings Fund of Zaire. There is also a state-owned National Fund of Savings and Real Estate Credit. An

indication of the deterioration of economic life was a strong disinclination by the public to keep money in banks.

The International Monetary Fund reports that in 1995, currency and demand deposits—an aggregate commonly known as M1—were equal to \$268.9 million. In that same year, M2—an aggregate equal to M1 plus savings deposits, small time deposits, and money market mutual funds—was \$380.4 million. The discount rate, the interest rate at which the central bank lends to financial institutions in the short term, was 125%.

There are no securities exchanges in the DROC.

³⁴INSURANCE

In 1959, there were eight insurance firms, each representing many foreign companies. Workers' compensation was the only form of compulsory insurance in the territory. In 1967, all private insurance companies were abolished and replaced by the state-owned National Society of Insurance (SONAS-La Société Nationale d'Assurance).

³⁵PUBLIC FINANCE

Public finance from the late 1970s to the 1990s was characterized by uncontrolled spending, poor tax collection, and large deficits, often covered by creating new money. Expenditures are almost entirely current. The state-owned copper mining company typically generates one-third of the government's revenue. In 2001, the government, under Joseph Kabila, undertook a program of economic reform to reverse the economy's steep decline. The program worked, reducing the inflation rate from over 500% in 2000 to about 10% by the end of 2001. In June 2002, the IMF and the World Bank approved new credits for the DROC for the first time in more than a decade.

The US Central Intelligence Agency (CIA) estimated that in 2004 DROC's central government took in revenues of approximately \$700 million and had expenditures of \$750 million. Rev-

(In millions of francs, central government figures)				
Revenue and Grants	158,395	100.0%		
Tax revenue	121,448	76.7%		
Social contributions				
Grants	6,047	3.8%		
Other revenue	30,901	19.5%		
Expenditures	159,397	100.0%		
General public services				
Defense				
Public order and safety				
Economic affairs				
Environmental protection				
Housing and community amenities				
Health				
Recreational, culture, and religion				
Education				
Social protection				

International Monetary Fund, 2004.

enues minus expenditures totaled approximately -\$50 million. Total external debt was \$10.6 billion.

The International Monetary Fund (IMF) reported that in 2002, the most recent year for which it had data, central government revenues were CF158,395 million and expenditures were CF159,397 million. The value of revenues in US dollars was us\$457 million and expenditures us\$461 million, based on a market exchange rate for 2002 of us\$1 = CF346.485, as reported by the IMF.

³⁶TAXATION

In the mid-1990s, personal income was taxed progressively, with a 50% ceiling on total payable tax. The corporate tax rate was 50% of taxable profits. Profits of branches of foreign corporations were subject to the same rate of taxation. There was also a 3–30% sales tax on imports, exports, local manufactured goods, construction works, local services, and imported services. An employment tax of 33% was imposed on services by foreigners. Other taxes included an educational tax, property tax, and a transfer tax.

³⁷CUSTOMS AND DUTIES

Congo adopted the Harmonized System in 1988. Most tariffs are ad valorem. The tariff rate system has four categories: 5% on basic necessities; 10% on raw materials and capital goods; 20% on intermediate and miscellaneous goods; and 30% on consumer goods. There is also an 18.7% value-added tax (VAT) based on CIF (cost, insurance, freight) plus the duty. The DROC is associated with the EU countries through the Lomé Convention, which provides for the reduction of tariff barriers between the signatories and EU members.

³⁸FOREIGN INVESTMENT

Beginning in 1966, when the Mobutu government began to assert control over the economy, foreign firms with assets and operations predominantly based in the former Zaire were ordered to incorporate under national law and to transfer their headquarters to the country. For a time, a liberal investment code enacted in 1969 encouraged private investments. In 1973, however, Asians and Europeans were barred from any commercial activity in five of the country's eight regions. Shortly thereafter, a deliberate policy of Zairization of the retail sector was introduced. Under these measures, expatriates were barred from a wide range of business activities, mostly in the retail and service sectors. Foreigners affected by this policy were compelled to sell their interests to Zairian nationals, many of whom turned out to be officials of the national party. Many of the new owners had little or no business experience, and quite a few of them simply liquidated the stock and never repaid the low-interest loans extended by the government for acquisition of the businesses. More frequently, Zairization involved some form of mixed ownership, with the government usually the major shareholder but with management remaining in largely foreign hands.

Generally poor results brought new changes. The Congo's investment code of 1979, updated with World Bank advice in 1986, provides packages of tax breaks and duty exemptions for three categories of investment: General System (\$200,000 to \$10 million), Contractual System (above \$10 million with extra incentives negotiated on a case-by-case basis), and Special Regimes (meeting various priorities at different times). The country's complex

and arbitrary judicial system made implementation of this legal framework problematic at best.

The ending of the Mobutu regime in May 1997 has solved no problems as corruption and decay has been replaced by successive wars in the renamed Democratic Republic of the Congo (DROC). In 2001, timber investments by firms from Zimbabwe (about \$300 million), Germany, Malaysia, and China were reported, but for the most part looting of the country's wealth of natural resources—diamonds, gold, timber and tantalite deposits (used in mobile phones), particularly—by rival military groups had taken the place of investment. In June 2002, a three-year standby agreement was concluded with the IMF, but stabilization and welfare spending targets were missed because of the need for increased military spending.

The country stands in need of timely and sufficient foreign assistance, but the DROC was ranked third from the bottom of 140 countries on UNCTAD's Inward FDI Potential Index for 1998–2000 with a score of 8.5 out of a possible 100. With a semblance of peace some foreign direct investment has began to flow into the DROC once again. It is estimated that FDI of \$352.6 million in 2003 and \$241.6 million in 2004 was invested in the DROC, largely in the telecommunications sector.

³⁹ECONOMIC DEVELOPMENT

The announced priorities of the Mobutu government were economic nationalism and the development of an infrastructure appropriate to an industrial economy. Infrastructural development would involve the extension of the country's hydroelectric potential, transportation network, harbor facilities, and oil-refining capability, as well as the development of basic industries such as iron and aluminum smelters and cement plants. Many development plans were poorly planned and mismanaged, however. Development expenditures were usually made year-by-year and despite occasional, vaguely conceived three-year plans, little progress was made over the years.

Since 1992, any semblance of economic planning and development management evaporated. In 1997, the overthrow of Mobutu by Laurent Kabila continued the destabilization, and civil war in 1998 further dashed the hopes for economic development. The fighting was fueled by the DROC's vast mineral wealth, with all parties using the anarchic climate to exploit the country's natural resources. Kabila was assassinated in January 2001, and his son Joseph Kabila became president. A cease-fire between the warring parties was signed in December 2002, and plans were made for a government of national unity. In June 2003, Kabila named an interim government, to include members of the political opposition and rebel groups.

The DROC negotiated a three-year \$850 million Poverty Reduction and Growth Facility (PRGF) Arrangement with the International Monetary Fund (IMF) in June 2002. The Kabila government undertook a number of economic reforms upon being installed in 2001, including implementing stringent fiscal and monetary policies, and an anti-inflationary program that reduced inflation from over 500% in 2000 to about 15.9% at an annual rate for the 2002–2005 period. In August of 2005, the IMF completed the delayed fifth review of performance under the \$850 million poverty reduction and growth facility (PRGF) awarded to DROC in June 2002, triggering the release of a \$39 million installment of

the facility to the government in spite of the fact that several criteria were not fulfilled under the PRGF. The fifth review had originally been scheduled for completion in late 2004. At the same time as completing the fifth review, the IMF also extended the life of the PRGF from October 2005 to March 2006, to give enough time for the completion of a sixth and final review. Bilateral donors who previously directed their assistance solely to humanitarian needs, also began to fund development projects. Efforts are underway to encourage business activity in the country as a part of the peace process.

⁴⁰SOCIAL DEVELOPMENT

A social insurance program is in place for all employees providing pensions for old age, disability, and survivorship. Contributions are made by employers and employees, with the government providing an annual subsidy. Retirement is at age 65 for men and age 60 for women, unless the person is "prematurely aged." Survivorship ceases when the widow or widower remarries. Workers are entitled to medical, dental, surgical, and hospital care, as well as medicine, appliances, and transportation. There is a family allowance for employed persons with one or more children. However, large segments of the population are subsistence farmers and are therefore excluded from coverage under these programs.

Discrimination and violence against women is widespread and common. A married woman must obtain her husband's authorization before opening a bank account, accepting a job, obtaining a passport, or renting or selling real estate. Usually women are relegated to agricultural labor and household and child-rearing duties. The small percentage in the work force receive less pay than men for comparable work and remain severely underrepresented in management positions. Domestic abuse is pervasive. Widows are generally deprived of all possessions including dependent children. Children are forced into labor and military service.

Discrimination against ethnic Tutsi and indigenous Pygmies persists. The human rights situation is extremely poor, especially in rebel-held areas. Abuses include large scale killing, disappearances, torture, rape, dismemberment, extortion, robbery, arbitrary arrest and detention, and harassment of human rights workers and journalists.

⁴¹HEALTH

The departure of large numbers of European medical personnel in mid-1960 left the country's health services greatly weakened. Not a single African doctor had been graduated at the time of independence. In 1960, 90 doctors of 28 nationalities recruited by the World Health Organization (WHO) were working in the country. The WHO's emphasis was on the training of national health workers, to prepare them to run their own health services. In 2004, there were an estimated 7 physicians, 44 nurses, and 1 dentist per 100,000 people. Most facilities are concentrated in the major cities.

The first Ebola hemorrhagic fever identified in 40 years occurred in 1995. Of the 317 cases reported, an extremely high mortality rate was observed (77%). Common diseases include malaria, trypanosomiasis, onchocerciasis, schistosomiasis, diarrheal diseases, tuberculosis, measles, leprosy, dysentery, typhoid, and hookworm.

The Democratic Republic of the Congo lies in the area of Africa with the highest number of cases of AIDS. The HIV/AIDS prevalence was 4.20 per 100 adults in 2003. As of 2004, there were approximately 1,100,000 people living with HIV/AIDS in the country. There were an estimated 100,000 deaths from AIDS in 2003.

Malnutrition is a serious health problem, especially among children; malnutrition was prevalent in an estimated 34% of all children under five years old in 2000. In 1999, there were 301 cases of tuberculosis reported per 100,000 people. In 1995, children up to one year old were immunized against tuberculosis (51%); diphtheria, pertussis, and tetanus (35%); polio (36%); and measles (41%). Approximately 45% of the population had access to safe drinking water and 20% had adequate sanitation.

In 2003 the birth rate was 45.2 per 1,000 people with only an estimated 3% of married women (ages 15 to 49) using contraception. Average life expectancy was 51.10 years in 2005. In the same year, infant mortality was 90.66 per 1,000 live births. Maternal mortality was 870 per 100,000 live births and general mortality was 14.9 per 1,000 people.

In the mid-1990s, 1.1 million women, or 5% of the female population in the DROC, underwent female genital mutilation. The government has not published a policy opposing this procedure.

⁴²HOUSING

The massive urban influx that began after independence led to a fourfold increase in the population of Kinshasa, creating a massive housing problem that is still far from solved. Tens of thousands of squatters are crowded into squalid shantytowns on the outskirts of the capital. Other, more prosperous migrants have built themselves permanent dwellings. Unable to control the spread of unauthorized and generally substandard construction or to come up with adequate alternatives, the government tolerated what it could not prevent and began extending basic utilities to the new settlements.

Housing falls under the responsibility of the Department of Public Health and Social Affairs. Public housing and home-building loans sponsored by the National Housing Office still cover no more than a tiny fraction of the country's massive housing needs. At last estimate, more than half of housing units were traditional one-room adobe, straw, or mud structures, and less than half were modern houses of durable or semidurable material containing one or more rooms. About 61% of households were owner occupied at the last estimates.

⁴³EDUCATION

The colonial system of education became notable for its failure to provide university training for Africans although the rate of elementary school attendance under the Belgians was one of the highest in Africa (56% in 1959). This figure was deceptive, however, since most elementary schooling was limited to the first two grades. Fewer than 10% of school-age children completed the sixyear elementary cycle. Understandably, one of the chief efforts of the successive governments of the DROC has been to push as many schoolchildren as possible beyond the threshold of the two-

year cycle. This effort has accounted for a massive increase in elementary-school population since 1960.

Education is compulsory between ages 6 and 12. Primary school lasts for six years. General secondary school covers another six-year course of study; however, students may choose a six-year technical program or a five-year vocational program instead. The academic year runs from October to June. The primary language of instruction is French.

In 1998, there were about 4,022,000 students enrolled in primary school. In 1995, there were about 1,514,323 students enrolled in secondary school. It has been estimated that about 32.4% of all students complete their primary education. The student-to-teacher ratio for primary school was about 13:1 in 1995; the ratio for secondary school was about 26:1.

University education was virtually nonexistent in the Belgian Congo prior to the mid-1950s. Up to that time, only a handful of Africans had been permitted to enroll in Belgian universities. Teacher-training institutions, religious seminaries, and advanced technical training in medicine, agronomy, and public administration were available, but did not lead to recognized university degrees. The Catholic University of Lovanium at Kinshasa (affiliated with the Catholic University of Louvain in Belgium) was organized in 1953. The State University of the Belgian Congo and Ruanda-Urundi at Lubumbashi was set up in 1955. A third university was established at Kisangani under Protestant auspices in 1962. A number of specialized institutes of higher learning were also created following independence.

In August 1971, the existing institutes and the three universities were amalgamated into a single national university system, the National University of Zaire, organized into three separate campuses located in Kinshasa, Lubumbashi, and Kisangani. The three campuses were reorganized as separate universities in 1981. The DROC also has numerous university institutes, including ones specializing in agriculture, applied technology, business, and the arts. In 1998, about 60,000 students were enrolled in some type of higher education program. The adult literacy rate for 2004 was estimated at about 65.3%, with 79.8% for men and 51.9% for women.

⁴⁴LIBRARIES AND MUSEUMS

The National Library in Kinshasa holds 1.2 million volumes. The University of Kinshasa library holds 300,000 volumes. Smaller academic libraries are attached to various specialized university institutes. The Kinshasa Public Library has 24,000 volumes, and is a part of a national system with nine branches.

There are several museums in the capital, including the Anthropology Museum, the Fine Arts Museum, the Private Museum of Zoology, and museums on the campuses of the National University of Zaire and the University of Kinshasa. There are regional museums at locations throughout the country, including Butemo, Kananga, Kisangani, Lubumbashi, Mbandaka, and Mushenge.

⁴⁵MEDIA

The postal, telephone, and telegraph services are owned and operated by the government. In 2002 there were an estimated 10,000

mainline phones in use nationwide. In 2003 there were an estimated 19 cell phones in use for every 1,000 people.

State-controlled radio and television transmissions, operated under Radio-Television Nationale Congolaise (RTNC), are the prominent broadcasting stations, reaching the largest number of citizens. The RTNC radio broadcast of La Voix du Congo, is available in French, Swahili, Lingala, Tshiluba, and Kikongo. There are also many privately run broadcasting stations. In 2001, there were 3 AM and 11 FM radio stations and 4 television stations. In 2003, there were an estimated 385 radios and 2 television sets for every 1,000 people.

Major newspapers are only nominally privately owned. Journalists must be members of the state-controlled union to practice their profession. The press today is firmly under MPR control. The largest dailies are *La Depeche* (2002 circulation, 20,000), *Courrier d'Afrique* (15,000), and *Salongo* (10,000).

While the constitution provides for freedom of speech and the press, the government has restricted this right in practice.

⁴⁶ORGANIZATIONS

The Corps of Volunteers of the Republic (CVR), a semipolitical movement, including major student movements, directly under the control of then president Mobutu, was created in February 1966. Its objectives were to promote "national reconstruction" and to "awaken national consciousness." The relative lack of enthusiasm generated by the CVR led to its being taken over in April 1967 by the MPR, which created a youth section for the ruling party—the Young Popular Movement of the Revolution.

Mobutu's conflict with the Roman Catholic Church provided the government with an excuse to ban all independent youth associations (most of which were church-related) and to replace them with party-controlled organizations. Student associations were similarly disbanded and superseded by an MPR-affiliated agency. Sports organizations are sponsored by the African Confederation of Sports for All. Scouting programs exist for youth and there are active branches of the YMCA.

ANEZA, the national association of private enterprises, with nearly 1,000 members, has absorbed all chambers of commerce. The Coffee Board of the Democratic Republic of Congo promotes the coffee trade. The African Committee for Trade Union Coordination and Action Against Apartheid and Colonialism serves as an umbrella organization in support of labor unions and human rights.

Human rights organizations within the country include the Committee of Human Rights Observers, The Christian Network of Human Rights and Civic Education Organizations, and the African Association for the Defense of Human Rights. There are national chapters of the Red Cross Society, Caritas, the Society of St. Vincent de Paul, and Habitat for Humanity.

⁴⁷TOURISM, TRAVEL, AND RECREATION

Virunga National Park in the Virunga Mountains is one of the best game preserves in Africa and is particularly noted for lions, elephants, and hippopotamuses. Kahuzi-Biega Park, west of Lake

Kivu, is one of the last refuges of the endangered mountain gorilla. Kinshasa has two zoos and a presidential garden.

There were 35,141 tourist arrivals in 2003. In that year there were also 5,829 hotel rooms with 10,000 beds and a 50% occupancy rate. Visitors stayed in the Democratic Republic of the Congo for an average of seven nights. Tourists and visitors are required to have a passport with a valid visa. A certificate of vaccination against yellow fever is required for entry.

In 2005, the US Department of State estimated the daily cost of staying in Kinshasa at \$289. Expenses were estimated at \$134 in Goma and \$135 in Bukavu.

⁴⁸FAMOUS ZAIRIANS AND CONGOLESE

In the period of the transition to independence, two Zairian political leaders emerged as national figures: Joseph Kasavubu (1917-69), head of the ABAKO party, became the first chief of state; Patrice Emery Lumumba (1926-61) became the new nation's first premier, and his subsequent murder made him a revolutionary martyr in Communist and many third-world countries. In 1960, Moïse Kapenda Tshombe (1919-69), who headed the government of Katanga Province, became prominent when he declared Katanga an independent state with himself as its president and maintained the secession until early 1963. Gen. Mobutu Sese Seko (Joseph-Désiré Mobutu, 1930-97), commander-in-chief of the Congolese National Army from 1961 to 1965, assumed the presidency after he deposed President Kasavubu on 25 November 1965. The MPR party congress promoted Mobutu to the rank of field marshal in December 1982. Laurent Désiré Kabila (1941-2001), seized power in May 1997 when he declared himself president and changed the name of the country back to the Democratic Republic of the Congo. After Kabila's assassination in 2001, Kabila's son Joseph Kabila (b.1971) became president.

⁴⁹DEPENDENCIES

The DROC has no territories or colonies.

⁵⁰BIBLIOGRAPHY

Background Notes: Congo. Washington, D.C.: U.S. Government Printing Office, 2000.

Bobb, F. Scott. *Historical Dictionary of Democratic Republic of the Congo (Zaire)*. Lanham, Md.: Scarecrow Press, 1999.

Jennings, Christian. Across the Red River: Rwanda, Burundi, and the Heart of Darkness. London: Phoenix, 2001.

McElrath, Karen (ed.). HIV and AIDS: A Global View. Westport, Conn.: Greenwood Press, 2002.

Mukenge, Tshilemalema. *Culture and Customs of the Congo*. Westport, Conn.: Greenwood Press, 2002.

Nelson, Samuel Henry. Colonialism in the Congo Basin, 1880–1940. Athens, Ohio: Ohio University Center for International Studies, 1994.

Nzongola-Ntalaja, Georges. The Congo from Leopold to Kabila: A People's History. New York: Zed Books, 2002.

O'Ballance, Edgar. *The Congo-Zaire Experience*, 1960–98. New York: St. Martin's Press, 2000.

Zeilig, Leo and David Seddon. A Political and Economic Dictionary of Africa. Philadelphia: Routledge/Taylor and Francis, 2005.



CONGO, REPUBLIC OF THE (ROC)

Republic of the Congo *République du Congo*



CAPITAL: Brazzaville

FLAG: The flag consists of a green triangular section at the hoist and a red triangular section at the fly, separated by a diagonal gold bar.

ANTHEM: The Congolaise.

MONETARY UNIT: The Communauté Financière Africaine franc (CFA Fr), which was originally pegged to the French franc, has been pegged to the euro since January 1999 with a rate of 655.957 CFA francs to 1 euro. The CFA franc is issued in coins of 1, 2, 5, 10, 25, 50, 100, and 500 CFA francs and notes of 50, 100, 500, 1,000, 5,000, and 10,000 CFA francs. CFA Fr1 = \$0.00208 (or \$1 = CFA Fr480.56) as of 2005.

WEIGHTS AND MEASURES: The metric system is the legal standard.

HOLIDAYS: New Year's Day, 1 January; Labor Day, 1 May; Three Glorious Days, 13–15 August (including Independence Day, 15 August); Christmas Day, 25 December. Movable religious holidays include Good Friday and Easter Monday.

TIME: 1 PM = noon GMT.

¹LOCATION, SIZE, AND EXTENT

Lying astride the Equator, the Republic of the Congo contains an area of about 342,000 sq km (132,047 sq mi), extending approximately 1,287 km (798 mi) NNE–ssw and 402 km (249 mi) ESE–WNW. Comparatively, the area occupied by the Congo is slightly smaller than the state of Montana. It is bounded on the N by Cameroon and the Central African Republic, on the E and S by the Democratic Republic of Congo (DROC—formerly Zaire), on the sw by Cabinda (an enclave of Angola) and the Atlantic Ocean, and on the W by Gabon, with a total land boundary length of 5,504 km (3,413 mi) and a coastline of 169 km (105 mi).

The Congo's capital city, Brazzaville, is located in the southeastern part of the country.

²TOPOGRAPHY

The Congo is roughly divided into four topographical regions. The coastal region consists of a low, relatively treeless plain, with occasional high spurs jutting down from the Mayombé Escarpment. The escarpment region is made up of a series of parallel folds of moderate height (600–900 m/2,000–3,000 ft) that are almost completely forested. To the east and north of the escarpment, and forming the watershed between the Niari and Ogooué river systems, lies the plateau region, with savanna covering more than 129,000 sq km (50,000 sq mi) and separating the Zaire and Ogooué basins. The northeastern region of the country is a swampy lowland covering some 155,000 sq km (60,000 sq mi); flooding is seasonal, with different tributaries of the Congo/Zaire overflowing into one another. The country has two river systems: that of

the coastal rivers, which flow into the Kouilou River, and that of the Zaire River and its tributaries.

³CLIMATE

The Congo has a tropical climate characterized by high humidity and heat. There are two wet and two dry seasons. At Brazzaville, in the south, the average daily maximum temperature is 30°C (86°F) and the average minimum temperature 20° C (68°F). At Souanké, in the far north, the extremes are 29°C (84°F) and 18°C (64°F). Annual rainfall varies from 105 cm (41 in) at Pointe-Noire, in the southwest, to 185 cm (73 in) at Impfondo, in the northeast.

⁴FLORA AND FAUNA

About half the land area is covered by okoumé, limba, and other trees of the heavy rain forest. On the plateaus, the forest gives way to savanna broken by patches of bushy undergrowth. The savanna supports jackals, hyenas, cheetahs, and several varieties of antelope; elephants, wild boar, giraffes, and monkeys dwell in the forest. As of 2002, there were at least 450 species of mammals, 345 species of birds, and over 11,000 species of plants throughout the country.

⁵ENVIRONMENT

The most significant environmental problems in the Congo are deforestation, increases in urban population, and the protection of its wildlife. The Congo's forests are endangered by fires set to clean the land for agricultural purposes. The forests are also used as a source of fuel. The most accessible forest, that of the Kouilou-Mayombé Mountains, has been overexploited. During 1981–85, deforestation in the Congo proceeded at a rate of 22,000 hectares (54,400 acres) a year. From 1990–2000, deforestation occurred at

a rate of about 0.1% per year. As of 2000, about 64% of the total land area was forested.

The Congo has nine protected areas, covering some 1.5 million hectares. The two largest, the 7,800-sq-km (3,000-sq-mi) Léfini Reserve and the 2,600-sq-km (1,000-sq-mi) Odzala National Park, were established during the French colonial era. The country has one Wetland of International Importance at the Lake Télé Reserve. Altogether, 6.5% of the nation's natural areas were protected as of 2003.

The Congo's urban centers are hampered by air pollution from vehicles and water pollution from sewage. Its water purity problem is most apparent in rural areas where, as of 2000, only 51% of the people had safe drinking water.

According to a 2006 report issued by the International Union for Conservation of Nature and Natural Resources (IUCN), the number of threatened species included 14 types of mammals, 4 species of birds, 1 type of reptile, 10 species of fish, 1 type of mollusk, and 35 species of plants. Threatened species include the green turtle, the African sharp nose crocodile, the spotted hyena, and black crowned crane.

⁶POPULATION

The population of Republic of the Congo in 2005 was estimated by the United Nations (UN) at 3,999,000, which placed it at number 124 in population among the 193 nations of the world. In 2005, approximately 3% of the population was over 65 years of age, with another 46% of the population under 15 years of age. There were 98 males for every 100 females in the country. According to the UN, the annual population rate of change for 2005–2010 was expected to be 3.1%, a rate the government viewed as too high. The projected population for the year 2025 was 7,404,000. The population density was 12 per sq km (30 per sq mi), although large portions of the Congo basin in the northernmost region are sparsely populated or uninhabited.

At least four-fifths of the people live in the southern third of the country; the greatest concentration is in the Brazzaville area. The UN estimated that 52% of the population lived in urban areas in 2005, and that urban areas were growing at an annual rate of 3.75%. The capital city, Brazzaville, had a population of 1,080,000 in that year. Other large cities include Pointe-Noire, 663,400; Loubomo, 106,300; and Nkayi, 56,700.

The prevalence of HIV/AIDS has had a significant impact on the population of Republic of the Congo. The UN estimated that 7.2% of adults between the ages of 15–49 were living with HIV/AIDS in 2001. The AIDS epidemic causes higher death and infant mortality rates, and lowers life expectancy.

⁷MIGRATION

There is continuous migration to urban centers, but immigration from other African countries is negligible. Some French, Greek, and Lebanese immigrants have settled in the Congo. In 1995, the Congo was host to 15,500 refugees, 12,700 of whom were from Angola and 2,100 from Chad.

In 1999, the Republic of the Congo (ROC), the Democratic Republic of the Congo (DROC), and the United Nations High Commissioner for Refugees (UNHCR) signed an agreement, launching a repatriation operation. Later that year approximately 36,000 refugees returned to Brazzaville. That year, 1.8 million Congolese

were internally displaced and 300,000 Congolese refugees fled to surrounding countries.

In 2004, there remained about 100,000 internally displaced people. Also in 2004, there were 68,536 refugees in the ROC, about 35% residing in camps and 58% residing in urban areas. Asylum seekers numbered 3,232, with 1,035 returned refugees and another 630 voluntarily returned refugees to Gabon. Numbers of Congolese seeking asylum in the DROC were 6,626, and Gabon, 12, 122. In 2005, the net migration rate for the Congo was estimated as -0.17 per 1,000 population.

⁸ETHNIC GROUPS

The population belongs to four major ethnic groups—the Kongo (48%), Sangha (20%), Teke (17%), and M'Bochi (12%)—which comprise more than 40 tribes. Europeans and other groups make up 3% of the population.

The major ethnic group, the Kongo, occupies the entire area southwest of Brazzaville and accounts for nearly half the nation's population. The Teke, who live north of Brazzaville, are chiefly hunters and fishermen. The M'Bochi (or Boulangi) live where the savanna and the forest meet in the northwest; this group has furnished many immigrants to the urban centers, including the majority of Brazzaville's skilled workers and civil servants. There are about 12,000 Pygmies, possibly Congo's original inhabitants, in the high forest region. In regard to the non-African community, Europeans numbered 8,500, mostly French, before the 1997 civil war. However, the number was thought to be half of that by 1998, following the widespread destruction of foreign businesses in 1997.

9LANGUAGES

French is the official language. Several related African languages and dialects of the Bantu family are spoken. Kikongo has the most users. Monokutuba and Lingala are lingua franca trade languages.

¹⁰ RELIGIONS

Almost 50% of the population are Christian, with about 90% of all Christians affiliated with the Roman Catholic Church. Protestant denominations include Methodists, Seventh-Day Adventists, the Church of Jesus Christ of Latter-Day Saints, and Jehovah's Witnesses. A small number of Christians practice Kimbanquism, a combination of Christian and native customs and beliefs which originated in the Democratic Republic of the Congo. Less than 2% of the population are Muslim, mostly immigrants from north and west Africa who work or reside in urban centers. The remainder practice traditional indigenous religions or no religion.

With the approval of a new constitution in January 2002, freedom of religion is officially protected and discrimination on the basis of religious affiliation is specifically forbidden. All social, religious, and business organizations must register with the government. Certain Christian holidays are celebrated as national holidays. All organized religious groups have representation in the joint ecumenical council, which meets once a year.

¹¹TRANSPORTATION

The most important transportation system is the Congo-Ocean Railroad. Completed in 1934, the 510-km (317-mi) line runs be-



LOCATION: 3°42′ N to 5°1′ s; 11°7′ to 18°39′ E. BOUNDARY LENGTHS: Cameroon, 520 kilometers (323 miles); Central African Republic, 467 kilometers (290 miles); Democratic Republic of the Congo, 1,625 kilometers (1,010 miles); Angola, 201 kilometers (125 miles); Atlantic coastline, 156 kilometers (97 miles); Gabon, 1,656 kilometers (1,020 miles). TERRITORIAL SEA LIMIT: 200 miles.

tween Brazzaville on Pool Malebo and the ocean port of Pointe-Noire. In the course of descending the Mayombé Escarpment, it crosses 172 bridges and goes through 12 tunnels. To relieve congestion on this stretch, a 91-km (57-mi) line was completed between Bilinga and Loubomo in 1985. The 285-km (177-mi) Comilog rail line was completed in 1962 to transport manganese ore extracted at Moanda, Gabon, from M'Binda on the Gabonese border to the Congo-Ocean line at Mont-Bélo. This traffic was expected to end in the late 1980s with the completion of a railway in Gabon that

will transport the ore to the port of Libreville. In 2004, the country's total rail trackage was 894 km (555 mi), all narrow gauge.

Dense tropical forests, rugged terrain, and swamps, together with a hot, humid climate and heavy rainfall, make construction and maintenance of roads extremely costly. In 2002 there were about 12,800 km (7,954 mi) of highways, but only about 1,242 km (772 mi) were paved, and it was considered extremely risky to venture more than 150–200 km (90–125 mi) from Brazzaville because of the poor road conditions. A Brazzaville-to-Duesso road was

completed as far as Owando in the mid-1980s. In 2003, there were 40,585 passenger cars and 17,540 commercial vehicles in use.

River transportation is managed by the state-owned Trans-Congo Communications Agency. As of 2004, the Congo had a total of 4,385 km of navigable waterways on the Congo and Oubanui rivers. The river port of Brazzaville, which is the junction point of the Congo-Ocean Railroad and the Zaire-Oubangui river system, is an important center for trade with the Central African Republic, Chad, and the DROC. A ferry connects Brazzaville with Kinshasa, DROC. Pointe-Noire is the Congo's only seaport and the terminus of the Congo-Ocean Railroad.

Because of the great distances and the inadequacy of land transportation, air travel and air freight services are rapidly expanding. Brazzaville (Maya-Maya) and Pointe-Noire airports are the hubs of a network of air routes that connect the four equatorial republics with several European cities. The state-owned Lina-Congo holds a monopoly on domestic routes. The Congo is a member of Air Afrique, of which it owns a share. Air Afrique and Union des Transportes Aériens (UTA) are the chief international carriers. As of 2004, there were an estimated 32 airports, of which only 4 had paved runways as of 2005. In 2003, about 52,000 passengers traveled on scheduled domestic and international flights.

¹²HISTORY

Although little is known of the early history of the Congo, it has been established that there was a Congo Empire that extended into present-day Angola and reached its height in the 16th century. The kingdom of Loango, which broke away from the Congo Empire, also prospered for a time. Another African state mentioned in the accounts of the first European explorers was the Anzico kingdom of the Teke. By the end of the 17th century, however, all these kingdoms had grown weak.

The coastal regions of the area were known to Portuguese sailors as early as the 15th century. The mouth of the Zaire River was discovered by Diogo Cão in 1482. French trading companies, interested in slaves and ivory, appeared on the scene during the 17th century; by 1785, more than 100 French ships annually sailed up the coast. After the French Revolution, however, French interest in the area waned.

With the abolition of the slave trade, merchants began to seek new sources of commerce. The first forays into the interior began at this time, but extensive exploration came only toward the end of the 19th century, with Pierre Savorgnan de Bràzza and Henry Morton Stanley. In 1880, Bràzza signed a treaty with the powerful Teke tribal ruler Makoko, bringing the right bank of the Zaire River under French control. The Congress of Berlin (1885) gave formal recognition to French claims to the region. The period after 1900 was marked by a slow but steady establishment of French administrative machinery. By 1910, Gabon, Middle Congo, and Ubangi-Shari (including Chad) were constituted administratively as colonies; together they constituted French Equatorial Africa, all under a governor general at Brazzaville. In 1940, French Equatorial Africa joined the Free French movement and the Allied war effort against the Axis powers. The first territorial assembly was elected in 1947. In a referendum held on 28 September 1958, the territory of Middle Congo voted to become an autonomous republic within the French Community.

The Territorial Assembly of the Middle Congo proclaimed the Republic of the Congo on 28 November 1958. On 8 December, Fulbert Youlou, mayor of Brazzaville and leader of the Democratic Union for the Defense of African Interests (UDDIA), was elected to head the provisional government. The adoption of a constitution on 20 February 1959 transformed the provisional government into the first official government of the republic. Legislative elections were held that June. The new National Assembly elected Fulbert Youlou prime minister on 27 June and president on 21 November.

The constitutional law of 4 June 1960, adopted by the French Parliament and by the Senate of the French Community, made it possible for a member state to become independent without leaving the community. The Republic of the Congo thus proclaimed its independence on 15 August 1960. President Youlou resigned on 15 August 1963, in the wake of antigovernment rioting that threatened to turn into civil war. Alphonse Massamba-Debat became provisional president and was formally elected to the presidency on 19 December 1963; a new constitution was approved by national referendum that same month. In 1964, Massamba-Debat established relations with the USSR and China, and then announced the establishment of a "scientific Socialist state" with one-party control.

On 4 September 1968, Massamba-Debat resigned following a military coup that deprived him of most of his presidential powers. Capt. Marien Ngouabi then established a new revolutionary regime. Ngouabi was named president on 1 January 1969, and he proclaimed the People's Republic of the Congo the following December. Political stability proved difficult to achieve, however, and there were seven coup attempts during his seven years in office, which ended with his assassination on 18 March 1977. He was succeeded by Col. Joachim Yhombi-Opango, who abrogated the 24 June 1973 constitution. Yhombi-Opango resigned on 5 February 1979 and was succeeded in March by Col. Denis Sassou-Nguesso. A 20-year treaty of friendship and cooperation with the USSR was signed in 1981. Sassou-Nguesso was reelected president in July 1984 and was chairman of the Organization of African Unity (OAU) during 1986–87.

The 1990s ushered in multiparty competition, but also became a tumultuous decade of armed uprisings and civil war. A fourmonth-long National Conference in 1991 led to the appointment of an interim government, headed by André Milongo. Pascal Lissouba won the multiparty elections in 1992, but his unstable coalition, the Presidential Tendency, was rocked by strikes and violent civil unrest. Legislative elections on 2 May 1993, gave way to armed conflict in June and July. To avoid a civil war, the OAU and the president of Gabon brokered an accord that accepted firstround results and called for second-round elections on 6 October. The opposition alliance, the Union for Democratic Renewal-Congolese Workers' Party (URD-PCT), won seven of the 11 seats contested. Still, Lissouba's Pan-African Union for Social Democracy (UPADS) and its coalition partners won 69 of the 125 seats and Lissouba's shaky presidency continued. However, fighting broke out in the capital in November 1993, continuing into 1994 as armed forces loyal to Lissouba battled independent partisan militias.

On the one side was the northern Mbochi ethnic group, which had been aligned with the military government of Sassou-Ngues-

so. On the other sides were two main southern groups, the Pool Lari and the coastal Vili. Transitional Prime Minister Milongo surrounded himself with Lari and Bakongo. Lissouba replaced them with his own people, the Nibolek, and "cleansed" the presidential guard. Although a mediation force was set up after a 30 January 1994 cease-fire, it was difficult to disarm the tribal factions.

By mid-1994 the government announced it would work to integrate the military and security forces with members of tribal militias if they would agree to a cease-fire, but integration proved illusive. After the by-elections in 1995, the Lissouba regime took an authoritarian turn in the face of severe mismanagement and intractable street fighting, imposing restrictions on public demonstrations and eliminating press freedom.

In June 1997 Sassou-Nguesso's forces besieged the capital and shelled the parliament building. In October 1997, forces loyal to Sassou-Nguesso engaged the help of Angolan troops and forced Lissouba into exile. Sassou-Nguesso once again assumed the reins of power and replaced the 1992 constitution with a Fundamental Act, conferring sweeping powers upon himself. He brought a degree of stability back to the country by forming a broad-based government that included former backers of Lissouba and Bernard Kolelas. The government convened a National Reconciliation Forum in January 1998, which elected a 75-member National Transition Council (NTC), replacing the National Assembly. Members of opposition parties and civil society were included in the NTC.

Civil conflict between the government and armed groups of southerners broke out again in mid-1998, intensifying in early 1999, before subsiding during the second half of the year. An estimated 10,000 people died and 800,000 civilians were displaced during the fighting, as rapes, looting, and destruction of many southern towns escalated.

The second half of 1999 saw the government regaining effective control over most of the south through military offensives, offers of amnesty, negotiations, and efforts to broaden the government's political base. The government signed a cease-fire and reconciliation accord with leaders of some rebel groups in November. In December 1999 Gabon's president, Omar Bongo, sponsored another accord, which involved the National Resistance Council (CNR), the only rebel group with military and political organization. With improved prospects for peace, Sassou-Nguesso declared a three-year transition period leading up to elections.

In presidential elections held 10 March 2002, Sassou-Nguesso was reelected president with 89.4% of the vote over Joseph Kignoumbi Kia Mboungou with 2.7%. In the legislative contest held 11 July 2002, the Democratic and Patriotic Forces (FDP) won 56 seats to 10 seats for other parties in the Senate, and 83 seats to 6 seats for the Union for Democratic Renewal (URD), 3 for the UPADS, and 45 seats for other parties. However, the most serious contenders—former president Lissouba and Prime Minister Kolelas—were banned from participation, and most parties boycotted the election.

In late March 2002 conflict erupted in the Pool region between government forces and "Ninja" rebels loyal to the Rev. Frederic Bitsangou (alias Pasteur Ntoumi) with the result that thousands of people were trapped or displaced with little or no relief support for those caught in the fighting. A peace agreement reached on 17 March 2003 between the government and Ntoumi guaranteed

amnesty to combatants willing to disarm, but by July 2003 several thousand were still awaiting either integration into the military or reinsertion into civilian life. Ninja groups and government security units continued to skirmish in the Brazzaville suburbs in December 2003.

In January 2004, Pasteur Ntoumi dealt the peace process a blow when he announced that unless the government engaged in a national dialogue, allowed political exiles to return, and formed a new government of national unity, his forces would no longer disarm. An uneasy truce broken by sporadic security incidents—including rebel attacks on the country's main railway—has held since the government's rejection of these demands. In January 2005, President Sassou-Nguesso further consolidated power by forming a new government without a single member of the opposition coalition.

In early 2006, Congo received the news that Sassou-Nguesso would be the next African Union (AU) head and would lead the organization for a one-year term in 2006.

¹³GOVERNMENT

Until 1992, the Republic of the Congo was governed under a constitution, approved by referendum on 8 July 1979 and amended in July 1984. The chairman of the 75-member Central Committee of the Congolese Labor Party (PCT) was the president of the republic and head of state. He was elected for an unspecified term as chairman (and therefore as president) by the party congress. Executive powers resided with the Council of Ministers, appointed by the prime minister and chaired by the president. The 153-member National Assembly, the sole legislative body, was elected by universal suffrage at age 18 from candidates named by the PCT.

On 15 March 1992, voters approved a new constitution, which provided for a mixed presidential-parliamentary form of government after the French model. Executive authority is vested in a directly elected president, who appoints the prime minister and cabinet. A National Assembly of 125 members was elected in two-round elections in June and July 1992. There was also a 60-member Senate. Pascal Lissouba was chosen president (61%) and his Pan-African Union for Social Democracy (UPADS) gained 39 seats. That legislature was dissolved in October and new legislative elections in May 1993 led to partisan fighting. A mediated settlement then confirmed a UPADS majority, yet fighting continued into 1994. In the view of many, the "democratic election" was the catalyst that unleashed tribal hatreds.

Soon after the defeat of Lissouba in the four-month 1997 civil war, Col. Denis Sassou-Nguesso formed a transitional government and replaced the 1992 constitution with a Fundamental Act. The Act gave additional powers to the executive making the president head of state and government, commander in chief of the armed forces with powers to appoint all members of the government, all senior military officers and government officials at subnational level. He was also mandated to direct the general policy of the government and to exercise regulatory powers.

In 1998, Sassou-Nguesso appointed a committee to draft a new constitution, which eventually was approved by national referendum in January 2002. Under the constitution the bicameral parliament consists of the Senate with 66 seats and the National Assembly with 137 seats where members are elected to serve five-year terms. The president may serve for two seven-year terms. The next

presidential elections were scheduled for 2009 and legislative elections for 2007.

¹⁴POLITICAL PARTIES

Three political parties were active in the Middle Congo before the territory achieved its independence. Of these, the most important proved to be the Democratic Union for the Defense of African Interests (Union Démocratique de Défense des Intérêts Africain-UDDIA), founded by Abbé Fulbert Youlou. The UD-DIA received 64% of the popular vote and won 51 of the 61 seats in the National Assembly elected in June 1959. Following the resignation of President Youlou and the dissolution of the Assembly in 1963, all political parties were banned. On 2 July 1964, the National Movement of the Revolution (Mouvement National de la Révolution-MNR), led by President Massamba-Debat, was officially established as the country's sole political party. A power struggle between the People's Militia and the army, tribal rivalries, and other conflicts led to Massamba-Debat's resignation in September 1968. The army commander in chief, Marien Ngouabi, then became head of state.

The Congolese Labor Party (Parti Congolais du Travail—PCT), created in December 1969 to succeed the MNR, had been based on the principles of Marxism-Leninism and democratic centralism. But at its 1990 conference, the PCT abandoned this ideology. The 1979 constitution recognized the PCT as the sole party: all other political parties and any political activity outside the PCT were illegal. In the National Assembly elections of 8 July 1979, all candidates were PCT members.

After his assassination on 18 March 1977, Ngouabi was succeeded by Col. Joachim Yhombi-Opango, and in March 1979 by Col. Denis Sassou-Nguesso, who was reelected in July 1984.

The 1991 National Conference led to an interim government and multiparty elections in 1992. Continual shifts in parties and in coalitions of parties have taken place since. The most significant of the many parties is the Democratic and Patriotic Forces (FDP), which is an alliance of six parties including that of Sassou-Nguesso's Union for National Renewal. Others include the Pan-African Union for Social Development (UPADS), the party of former President Pascal Lissouba. Lissouba's former coalition included the Rally for Democracy and Development (RDD) and was opposed by the PCT and the Union for Democratic Renewal (URD).

Following the 1993 elections, the National Assembly was broken down as follows: UPADS, 47 seats; Congolese Movement for Democracy and Integral Development, 28; PCT, 15; Association for Democracy and Social Progress, 10; RDD, 6; Union of Democratic Forces, 3; others, 14; independents, 2. Elections due in July 1997 were delayed until the new constitution was adopted. The civil war and fighting between 1997 and 1999 restricted party activity. Sassou-Nguesso allowed some politicians from the former government to return and resume political activity in 1999, but he banned former president Lissouba and former prime minister Bernard Kolelas. Indeed Kolelas and former interior minister Col. Philippe Bikinkita were sentenced to death in absentia on 5 May 2000 in the Brazzaville criminal court for illegal detention, false imprisonment, and torture. The National Transitional Council (NTC) included representatives of opposition parties and members of civil society, but the NTC composition was criticized by

some as being government-controlled and not being broad-based enough for a fair representation of Congo's 15 political parties.

In the absence of any serious competition, Sassou-Nguesso's coalition easily won the 2002 presidential and parliamentary elections. Opposition parties remained in disarray. President Sassou-Nguesso allowed Kolelas to return to Congo for his wife's funeral in October 2005 and subsequently asked that parliament grant Kolelas amnesty. Parliament complied with Sassou-Nguesso's request in December 2005.

¹⁵LOCAL GOVERNMENT

There are 10 administrative regions and one federal district, each under the authority of a government commissioner. As of the mid-1990s, these were subdivided into 46 districts.

¹⁶JUDICIAL SYSTEM

The legal system is based upon French civil law and customary law. The Revolutionary Court of Justice, created in 1969, consists of nine judges who deal with cases involving state security. Judicial bodies include a Supreme Court (appointed by the president), a court of appeals, a criminal court, regional and magistrate's courts, labor courts, and courts of common law, where local chiefs apply traditional laws and customs. These courts are based on the French model while traditional courts in rural areas handle local property, domestic, and probate disputes. All special courts and secret trials were abolished in 1991. The 1992 constitution called for a special court—not established—to protect freedom of speech and press.

The 1992 constitution also provided for a number of fundamental rights and freedoms including prohibition of arbitrary arrest and detention. In practice, judicial inefficiency often results in denial of bail and long pretrial detention, a situation exacerbated by the civil war period where extra-judicial killings and executions were committed by security forces. Generally, prison conditions were poor and the judiciary was unable to ensure fair and expeditious trials.

¹⁷ARMED FORCES

In 2005, the Republic of the Congo had 10,000 active military personnel, of which the Army had 8,000 members, the Navy an estimated 800, and 1,200 personnel in the Air Force. The Army included two armored battalions, two infantry battalion groups, one parachute commando battalion, one engineer battalion, and one artillery group. Equipment included over 40 main battle tanks, 13 light tanks, over 68 armored personnel carriers and more than 66 artillery pieces. The Navy had three patrol craft, and the Air Force had 12 fighter planes, including 12 MiG-21s. There was a paramilitary force of 2,000. The military budget in 2005 totaled \$57.4 million.

¹⁸INTERNATIONAL COOPERATION

The Congo was admitted to the United Nations on 20 September 1960 and is a member of all of the specialized agencies except IAEA. It is also a member of the African Development Bank, the ACP Group, G-77, the Central African States Development Bank (BDEAC), the New Partnership for Africa's Development (NEPAD), and the African Union. The nation is part of the Franc Zone. The country belongs, with the Central African Republic,

Gabon, and Cameroon, to CEMAC, in which merchandise and capital circulate freely, and it is a signatory to the Lomé Convention. Congo is a member of the WTO. In addition to close ties with France and other Western European nations, the Congo has established friendly relations with China. Brazzaville is the African headquarters of WHO. Congo is part of the Nonaligned Movement. In environmental cooperation, Congo is part of the Convention on Biological Diversity, Ramsar, CITES, International Tropical Timber Agreements, the Montréal Protocol, and the UN Conventions on Climate Change and Desertification.

¹⁹ECONOMY

The Congo's economy is built on its petroleum resources, lumber, transport services, and agriculture. After several prosperous years in the early 1980s, the price of oil declined and cast the Congolese economy into financial turmoil. The country long flirted with state socialist approaches to its economy before embarking on market-style reforms in 1989. Early efforts at state-farm production of staple foods failed. The devaluation of Franc Zone currencies in 1994 resulted in inflation of 61%, but this subsided rather quickly. Reforms by the IMF and World Bank were in place when the civil war started in 1997. The economy worsened considerably in 1997, at -1.9% annual GDP growth, rebounding in 1998 to 2.5%, but falling again in 1999 due to renewed fighting. It grew at an average annual rate of 4.28% between 2001 and 2005 with a high of 8% in 2005. In 2001, the IMF approved a \$14 million credit to aid the government's post-conflict economic program.

Congo's staple food crops are cassava, maize, plantains, yams, and sweet potatoes. The livestock industry is small and subject to health limitations imposed by the prevalence of the tsetse fly. Petroleum is Congo's most significant resource, contributing over 90% of exports in 2005. Production increased as new fields were developed and improvements in recovery technology were implemented. The oil industry is concentrated in and around Pointe Noire.

²⁰INCOME

The US Central Intelligence Agency (CIA) reports that in 2001 Congo's gross domestic product (GDP) was estimated at \$2.5 billion. The per capita GDP was estimated at \$900. The annual growth rate of GDP was estimated at 4.2%. The average inflation rate in 2005 was 3%. The CIA defines GDP as the value of all final goods and services produced within a nation in a given year and computed on the basis of purchasing power parity (PPP) rather than value as measured on the basis of the rate of exchange. It was estimated that agriculture accounted for 10% of GDP, industry 48%, and services 42%. Foreign aid receipts amounted to about \$24 per capita and accounted for approximately 4% of the gross national income (GNI).

The World Bank reports that in 2001 per capita household consumption (in constant 1995 US dollars) was \$357. Household consumption includes expenditures of individuals, households, and nongovernmental organizations on goods and services, excluding purchases of dwellings. It was estimated that for the same period private consumption declined at an annual rate of 7%. Approximately 34% of household consumption was spent on food, 12% on fuel, 3% on health care, and 3% on education.

²¹LABOR

There were about one million economically active people in 1998. Almost half of all salaried employees work for the government. More recent data is unavailable.

The Fundamental Act entitles workers to form and join unions, and the Labor Code prohibits restrictions on the unions. However, members of the security forces cannot join a union. As of 2005, nearly all workers in the public sector and around 50% of those in the formal wage sector belonged to a union. However, this represents only a small portion of workers since most are subsistence farmers or are involved in the informal economy. The right to strike is guaranteed (except for those in the public sector), but there are serious limitations. Workers must file an intent to strike at least three days before the planned date of the strike and must simultaneously participate in arbitration proceedings. Due to extreme economic hardship and reconstruction, in 2002 labor and the government agreed to a "social" truce.

The standard workweek is seven hours per day, six days per week, with a one-hour lunch break per day. Overtime must be paid for work over 40 hours. Compulsory overtime is not prohibited. As of 2005, the minimum wage was \$100 per month in the formal economy. Due to high prices in urban areas and the demands of extended families, many workers, including health workers and teachers, have had to accept additional employment, primarily in the informal economy. The prohibition of child labor is focused on the formal sector. Child labor persists in the informal economy. Minors under the age of 16 are prohibited from working, but in rural areas and in the informal economy of urban areas, enforcement lagged. Minimum occupational health and safety standards exist and are only somewhat enforced.

²²AGRICULTURE

Total arable land only amounts to 240,000 hectares (593,000 acres), or just 0.7% of the total land area. Agricultural activity is concentrated in the south, especially in the Niari Valley. Main crops for local consumption are manioc (880,000 tons in 2004), plantains (73,000 tons), yams, (12,000 tons), bananas (88,000 tons), sugarcane (460,000 tons), and peanuts (23,000 tons). Small amounts of tobacco are also grown. Domestic production of cereals plummeted in the 1990s; by 1999, grain production was 80% less than it had been during 1989–91. However, crop production during 2002–04 was 4% higher than during 1999–2001. Landholdings are small, averaging less than 1.4 hectares (3.5 acres) per plot.

Export crops are coffee, cocoa, and palm oil; in 2004, 1,700 tons of coffee and 1,260 tons of cocoa beans were produced. Palm trees are under the management of a state-owned company. Production of oil from palm kernels, mainly from palm trees indigenous to the Niari Valley, the Pool Malebo, and the Bateke Plateau regions, was estimated at 16,300 tons in 2004. The rural population has fallen from 80% in 1960 to 38% in 2000. Since 1987, the government has encouraged agricultural development by abolishing state marketing boards and retail monopolies, freeing prices, removing tariffs on essential inputs, launching new agricultural credit institutions, and selling or closing most state farms. Sugar output rebounded after a 1989 restructuring of the sugar industry, which has since been privatized.

²³ANIMAL HUSBANDRY

Animal husbandry has high government priority, and production is steadily increasing. In 2004 there were an estimated 294,000 goats, 98,000 sheep, 46,000 hogs, 100,000 head of cattle, and 2.2 million chickens. Total meat production in 2004 was 30,423 tons.

²⁴FISHING

Most fishing is carried on along the coast for local consumption. The catch rose from 14,939 tons in 1970 to 45,577 tons in 1991 and to 52,400 tons in 2003. Almost 50% of the annual catch is from saltwater fishing.

²⁵FORESTRY

Congolese forests cover some 22 million hectares (54.3 million acres), or 65% of the total land area of the country. There are three main zones. Mayombé forest, covering about 1 million hectares (2.5 million acres), is the oldest forest under commercial exploitation and is almost exhausted. The Niari forest, covering 3 million hectares (7.4 million acres), along the Chaillu River, was reopened for exploitation after completion of the Comilog railroad. The third zone, situated in the north, is the largest, with 15.5 million hectares (38.3 million acres); because of constant flooding, however, it is the least exploited. Total production of roundwood was 2.5 million cu m (86 million cu ft) in 2003; exports of roundwood were valued at \$165.5 million. Okoumé, sapele, sipo, tiama, moaki, limba, and nioré were the main species cut. Eucalyptus and pine are raised commercially in southern and coastal Congo. Foreign private companies dominate commercial production. The Congolese Forestry Office was set up in 1974 to implement an ambitious reforestation program. Forestry contributes only 3% to GDP, and development was neglected during the oil boom years. Forest products contribute over 5% to the value of all exports. Isolated harvestable tracts, difficult weather conditions, and limited rail transport capacity inhibit the expansion of the forestry sector.

²⁶MINING

The Republic of the Congo's mineral sector, excluding oil, accounts for only a small part of the country's export earnings and its gross domestic product (GDP). In 2004, 90% of the country's export earnings came from oil, as did more than 50% of its GDP. Although potash was the primary mining product before the rapid growth of oil, production was not enough to make operations profitable and ceased after 1977. Gold, mined in the Mayombé area, reached 158 kg in 1967 but fell to an estimated 60 kg in 2003. Iron deposits estimated at 400 million tons have been found. AfriOre Ltd., of Canada, though inactive in the Congo in 2000, held exploration permits on the Boko Songo copper prospect, with 2 million tons of ore, and the Yanga Koubanza lead-zinc-copper prospect, with 5.5 million tons, both west of Brazzaville, and the company located high-grade copper mineralization at four other drilled prospects. Significant resources of magnesium, with byproducts of salt, potash, and possibly chlorine, were being evaluated for development in the Makola and the Youbi magnesium salt evaporite deposits, in the Kouilou region.

In 2004, diamond production (artisanal) was estimated at 50,000 carats, up from 30,000 carats in 2003. Lime was also produced in 2004. Lime output that year was estimated at 400 metric

tons. There was no recorded production of hydraulic cement from 2001 through 2004.

²⁷ENERGY AND POWER

Since the 1980s, the oil industry has provided the government of the Republic of the Congo (ROC) with a major portion of its revenues, and the nation, with much of its exports. Around two-thirds of the ROC's real gross domestic product (GDP) comes from the oil industry. The ROC is the fifth-largest oil producer in sub-Saharan Africa, after Nigeria, Angola, Gabon, and Equatorial Guinea, respectively. The crude oil produced typically falls into the sweet and medium categories. As of 1 January 2005, the ROC's proven oil reserves totaled an estimated 1.5 billion barrels. In 2004 oil output (all of it crude) was estimated to have amounted to 235,500 barrels per day. Domestic consumption for that same year is estimated at 6,000 barrels per day and forecast to reach 7,000 barrels per day for 2005. Net oil exports were estimated at 229,500 barrels per day. Refining capacity, as of 1 January 2005, is estimated at 21,000 barrels per day.

The ROC's natural gas reserves are the third-largest in sub-Saharan Africa, (after Nigeria and Cameroon, respectively), with estimated reserves of 3.2 trillion cu ft as of 1 January 2005. In 2002, of the 118.31 billion cu ft produced, nearly all was vented or flared (44.14 billion cu ft), or re-injected (70.63 billion cu ft) due to a lack of infrastructure. Only 3.53 billion cu ft was marketed.

The Societe Nationale d'Electricite (SNE) manages the ROC's electric power sector. As of 1 January 2002, electric power generating capacity was put at 118 MW, with two hydroelectric power facilities, the 15 MW Djoue and the 74 MW Bouenza (Moukoukoulou) plants as the nation's primary domestic sources of electric power. Total electrical output for 2002 has been estimated at 358 million kWh, and while electric power consumption in the country is low, estimated at 570 million kWh in 2002, it significantly exceeds domestic production. As a result, the ROC has been forced to import electric power from the Democratic Republic of the Congo to the make up the difference. Compounding matters is the state of repair to the nation's electric power infrastructure. Attacks during the country's civil war on the Moukoukoulou facility have cut the plant's actual capacity to around 55 MW. In addition, the civil war also destroyed large portions of the remaining power infrastructure. Plans by the ROC's government to lower the nation's dependence on imports of electric power, call for the construction of new facilities, as well as expanding those currently in use. In 2003, construction began on the 120 MW Imboulou hydroelectric dam, located on the Lefini River, which is expected to be finished in 2009. In addition, the Anglo Belgian Corporation was awarded a contract in January 2005 to build and finance a 35 MW thermal power plant in the ROC's capital of Brazzaville. A 180 MW hydroelectric plant is also being studied by the Canadian-based Magnesium Alloy Corporation, that would be located on the Kouilou River. Although the power generated would be mainly used by the firm's magnesium plant, estimates by the company indicate that up to 50 MW could be sold commercially.

²⁸INDUSTRY

Industry is concentrated in the southern part of the country around Brazzaville and Pointe-Noire. Many industries, until re-

cently, were partially or completely nationalized. Industry accounted for about 64% of GDP in 2004.

The largest industries are petroleum production, followed by food processing, including beverages and tobacco, chemicals, woodworking, metalworking and electrical industries, nonmetallic mineral products, paper and cardboard, and textiles. The ROC is the fourth-largest oil producer in sub-Saharan Africa, and the oil industry accounts for two-thirds of government revenue, 90% of export earnings, and close to 50% of GDP. There are an estimated 1.3 million tons of crude oil reserves in the country. An oil refinery at Pointe-Noire has a capacity of 21,000 barrels per day, but only 50% of the capacity is utilized. In 1996, the government privatized the refinery. Other industries include sawmills, sugar refineries, and cement factories. Artisans create distinctive jewelry, ceramics, and ebony and ivory sculptures. The timber industry was reviving in 2003 and contributed 1.2% of exports in 2004.

²⁹SCIENCE AND TECHNOLOGY

Science-related institutions include a Center of Research and Initiation of Technological Projects in Brazzaville, a Technical Center of Tropical Forestry in Pointe-Noire, and a Research Institute for Oils in Sibiti. Marien Ngoubai University in Brazzaville has a faculty of sciences and attached institutes of health sciences and rural development. Sibiti has an agricultural college, and Brazzaville contains a technical, commercial, and industrial college and a school for railway engineering. In 1987–97, science and engineering students accounted for 48% of college and university enrollments. In 2000, there were 29 researchers and 32 technicians per million people engaged in research and development.

³⁰DOMESTIC TRADE

Small-scale, village agriculture accounts for most of the domestic trade. Most local produce is sold directly to consumers or middlemen at local markets in towns and villages, where imported goods are also sold. Company agents and independent middlemen buy export crops at local markets or directly from the producers for sale to large companies. Most of the country's domestic commerce is managed by West and North Africans and Lebanese, since during the colonial and Marxist eras, Congolese were oriented towards working in the public sector. The country has developed a new investment code to attract foreign investment; however, high production costs, militant labor unions, and poor transportation systems have prohibited investment and domestic productivity.

There is some advertising in the local newspapers and through company publications, handbills, and billboards, but radio stations do not carry advertising. Normal banking hours are 6:30 to 11:30 AM Monday through Saturday. Shops open by 8 AM, usually close for a midday break, and then stay open to at least 5:30 PM Tuesday through Friday, and are open Saturday morning. They may also be open Saturday afternoon, Sunday morning, and Monday morning.

³¹FOREIGN TRADE

Crude petroleum and products account for the vast majority of the Congo's commodity export revenues (90%). Diamonds and cement also support the Congolese economy, as do wood exports, including lumber and plywood. In 2004, the main destinations of exports were China (26.8%), North Korea (8.4%), the United

(In millions of US dollars)			
Current Account			-2.0
Balance on goods		1,011.2	
Imports	-449.9		
Exports	1,461.1		
Balance on services		-460.2	
Balance on income		-546.1	
Current transfers		-7.5	
Capital Account			9.
Financial Account			-58.
Direct investment abroad		0.3	
Direct investment in Congo, Repo	ublic of the	200.7	
Portfolio investment assets		-5.1	
Portfolio investment liabilities			
Financial derivatives			
Other investment assets			
Other investment liabilities		-254.4	
Net Errors and Omissions			-110.
Reserves and Related Items			161.
() data not available or not signifi	cant.		
SOURCE: Balance of Payment Statis. International Monetary Fund, 2004		Washington	DC:

States (7.3%) and France (5.5%) while the main origins of imports were France (32.7%), the United States (10.1%), Germany (6.2%) and Italy (6.0%). Figures published in the IMF's Direction of Trade Statistics confirm the growing importance of China as a market for Congo's oil exports. These have increased in the last decade, from \$1.2 million in 1994 to \$249 million in 2004.

³²BALANCE OF PAYMENTS

Until the 1970s, the Congo's chronic trade deficit led to an annual payments deficit. With the growth of oil revenues, the balance of payments became positive; this trend did not last long, however, since the deficit in services grew even faster than the trade surplus during the early 1980s. In recent years, imports have represented over 70% of private consumption.

The Economist Intelligence Unit reported that in 2005 the purchasing power parity of Congo's exports was \$4.24 billion while imports totaled \$1.26 billion resulting in a trade surplus of \$2.98 billion. According to the latest World Economic Outlook, published by the IMF in September 2005, Congo's current-account surplus will increase from 2.3% of GDP in 2004 to 7.3% of GDP in 2005 and 10% of GDP in 2006.

³³BANKING AND SECURITIES

The bank of issue is the Bank of the Central African States (BEAC), which serves all the members of the Central African Customs and Economic Union (UDEAC). Among the commercial banks are the Congolese Union of Banks, the International Bank of Congo, and the Congolese Commercial Bank. The state is the major shareholder in the two commercial banks. The National Development Bank of the Congo extends loans for economic development. The Congo has a 13% share in UDEAC's development bank, headquartered in Brazzaville.

The International Monetary Fund reports that in 2001, currency and demand deposits—an aggregate commonly known as M1—

were equal to \$324.8 million. In that same year, M2—an aggregate equal to M1 plus savings deposits, small time deposits, and money market mutual funds—was \$352.0 million. The discount rate, the interest rate at which the central bank lends to financial institutions in the short term, was 6.5%.

There is no securities market in the Congo.

³⁴INSURANCE

In March 1974, all private insurance companies were nationalized and put under the Congo Insurance and Reinsurance Co. (ARC), which is 50% government owned.

³⁵PUBLIC FINANCE

Oil revenues in the 1970s helped expand public sector employment. The collapse in oil prices in the mid-1980s dramatically decreased government revenues, which led to a surge in international borrowing. In 1985, Congo entered negotiation with the IMF for standby credits to satisfy domestic and foreign creditors. In 1986, Congo reluctantly joined with the IMF in a structural adjustment program for which the country received \$40 million in funds and was able to reschedule its international payments. By 1988, the Congo's external debt had risen to an unsustainable \$4.1 billion. In 1989, a second structural adjustment program was agreed to. In the late 1980s and early 1990s, weak oil prices and a massive public sector combined to drive up Congo's debt. Civil service salaries absorbed over half of the government's 1995 budget. The budget deficit rose form 5.5% of GDP in 1985 to 14% in 1991 and was estimated at 25% in 1998. In 1995, total external debt was approximately \$5 billion with service on the debt amounting to 155% of revenues annually, one of the highest ratios in the world. Although the Paris Club agreed to reduce Congo's debt by 67%, debt reduction payments were still expected to reach \$500 million in 1996. In 1995, Congo reached another agreement with the IMF and World Bank that would help alleviate some of its debt burden. This reform program came to a halt when civil war erupted in 1997.

The US Central Intelligence Agency (CIA) estimated that in 2005 Congo's central government took in revenues of approximately \$1.3 billion and had expenditures of \$1 billion. Revenues minus expenditures totaled approximately \$263 million. Total external debt was \$5 billion.

The International Monetary Fund (IMF) reported that in 2002, the most recent year for which it had data, central government revenues were CFA Fr675.48 billion. The value of revenues in US dollars was about us\$1 million, based on a official exchange rate of us\$1 = CFA Fr696.99 as reported by the IMF for 2002.

³⁶TAXATION

A graduated income tax at rates of 1–50% is levied, varying with an individual's marital status and number of dependents. Employees also pay social security taxes and regional income taxes. As of 2005, the corporate tax rate was 38%, with a minimum of 1% on turnover. Agricultural companies have a 30% corporate rate. Foreign companies that do not have a registered branch in the country are subject to a 7.7% withholding tax on turnover from activities within the country. Foreign companies receiving income sourced from the ROC, but not active within the country are sub-

Public Finance – Congo, Republic of the (2002)

(In billions of CFA francs, central government figures)

Revenue and Grants	675.48	100.0%
Tax revenue	176	26.1%
Social contributions	23.21	3.4%
Grants	3.79	0.6%
Other revenue	472.48	69.9%
Expenditures		
General public services		
Defense		
Public order and safety		
Economic affairs		
Environmental protection		•••
Housing and community amenities		•••
Health		
Recreational, culture, and religion	•••	•••
Education		
Social protection	•••	
() data not available or not significant.		
SOURCE: Government Finance Statistics Yearbo	ook 2004, Washingt	on, DC:

SOURCE: Government Finance Statistics Yearbook 2004, Washington, DC International Monetary Fund, 2004.

ject to a 20% withholding tax. Dividends are also taxed at a 20% rate. Also levied are excise duties, and property taxes.

³⁷CUSTOMS AND DUTIES

The Republic of the Congo is a member of the Central African Economic and Monetary Community (CEMAC) with Cameroon, Central African Republic, Chad, Equatorial Guinea, and Gabon. There is a 5% duty on basic necessities, 10% on raw materials and capital goods, 20% on intermediate and miscellaneous goods, and 30% on consumer goods. There is also an 18.7% value-added tax based on CIF (cost, insurance, freight) plus the duty. Significant nontariff trade barriers include import license requirements and a corrupt and inefficient customs system.

38 FOREIGN INVESTMENT

The 1973 investment code guaranteed the free transfer of capital, normally earned profits, and funds resulting from sales of foreign companies. According to legislation adopted in 1982, reduced import duties and taxes are offered on production equipment and profits on manufacturing and trading are tax exempt for the first five years. However, in view of the Congo's fragile economy, banks required a public guarantee before investing their funds. A new investment code enacted in 1992 and amended in 1996 legislates equal treatment for domestic and foreign investors.

In 1994, the regiment for participation by foreign oil companies was changed from the joint ventures that had prevailed since 1968 to production sharing agreements (PSAs), by which foreign oil companies operate under contracts with the national oil company, SNPC. Plans were announced in 1995–96 to privatize state-owned enterprises in the oil distribution, oil refining, telecommunications, rail and water transportation, electricity, and water distribution sectors designed to attract foreign investment.

In June 1997, the United States and Congo concluded a bilateral investment treaty (BIT). That month, the outbreak of civil war brought most privatization initiatives to a halt. The flow of for-

eign direct investment (FDI) was a negative divestment of an estimated -\$11.9 million in 1997. Despite renewed violence in 1998 and 1999, privatization of some upstream and downstream operations of Hydro-Congo increased FDI inflow to \$117.8 million and \$134.6 million, respectively. A fragile peace accompanied by an IMF-directed austerity program in 2000 helped produce a negative outflow of FDI of -\$75.2 million. For 2001, FDI inflow was estimated at a modest \$77 million. It had risen to \$323 million in 2003 and \$668 million in 2004 reflecting the donor and international confidence and the end of political turmoil.

Virtually all foreign investment in the Republic of Congo has been in the oil and timber sectors, with the French company TotalFinaElf historically dominant in the oil sector, which in turn historically dominates the economy. The second-largest oil investor has been ENI-Agip (Agip-Congo) of Italy. US oil companies that have investments include Anadarko, ChevronTexaco, CMS-Nomeco, Exxon-Mobile, and Marathon. Other foreign oil participants are Royal Dutch Shell (United Kingdom), Energy Africa (South Africa), and Heritage Oil (Canada). Most of the oil industry is not only an enclave, employing mostly foreign personnel, but offshore. Investment in the wider economy continues to be hampered by numerous factors even apart from political turmoil, including a poorly developed financial sector; an inadequate and war-damaged infrastructure; high labor, transportation and raw material costs; low productivity; and militant labor unions.

³⁹ECONOMIC DEVELOPMENT

The 1982–86 development plan called for expenditures of over \$2.5 billion for the improvement of infrastructure (roads, electricity, water) and for the development of production in agriculture, forestry, and light industry; however, economic difficulties caused the plan to be cut back sharply. The 1987–91 development plan promoted agricultural self-sufficiency and rural development through the planned creation of 160 village centers and a mandatory national service program for youths. Reduction of the country's dependency on petroleum and the reform of the parastatal sector were set as priorities. The devaluation of the CFA (Communauté Financière Africaine) franc in 1994 was implemented to boost those economic activities which did not rely on imports.

France is the leading foreign donor country. For a time the country reduced its participation (1985–89), but raised it to record levels in 1990. China and the former Soviet Union also provided substantial aid. Between 1946 and 1999, Congo also received funds from the European Economic Community (now the European Union), from the World Bank, the International Development Agency, and the African Development Bank.

In the mid-1990s, Congo embarked on a path of economic reform, including reform of the tax, investment, labor, and hydrocarbon codes. The privatization of state-owned enterprises was planned, particularly telecommunications and transportation monopolies. The Paris Club agreed to a debt restructuring plan in 1996. When war broke out in 1997, economic reform came to a halt. President Sassou-Nguesso, reelected in 2002, indicated his desire to reestablish cooperation with international financial institutions, and to further pursue privatization and other economic reforms. The president's economic program, called Nouvelle espérance (New Hope), was to cover the period 2003–10. A peace accord was signed in March 2003, which was designed to pave the

way for sound economic development. In August 2005, the board of the IMF completed its first annual review of Congo's three-year poverty reduction and growth facility (PRGF) and gave a positive endorsement of progress in spite of problems of accountability of the revenues from the oil industry.

⁴⁰SOCIAL DEVELOPMENT

Employed persons are covered by the social insurance system, with a special system in place for civil servants. The insured provides 4% of gross earnings, with the employer contributing 8% of payroll to fund the program. Old age, disability and survivorship benefits are provided. Employed women are covered by maternity benefits, which amount to 50% of earnings for 15 weeks. Workers' compensation benefits are funded by employer contributions and include medical care. There is a funeral grant to cover the cost of final arrangements, up to a maximum. Employees are entitled to a family allowance for each child under 16 years of age, and there is a birth grant for the first three children.

The Fundamental Act prohibits discrimination based on race, gender, or religion, but many marriage and family laws do discriminate against women. Polygamy is legal, while polyandry is not. Adultery is legal for men but not for women. Women receive less education on average than men, and their salaries are generally lower. Women are not prominent at the highest levels of political or professional life. However, the Union of Congolese Women promotes the advancement of women and has launched major literacy and female education campaigns. Domestic violence is widespread and rarely reported. Civil conflict is thought to have increased the number of indigent children living on the streets of Brazzaville.

Pygmy minorities also face discrimination despite legal protections. They are often paid with food or goods for their labor, rather than with salaries. Pygmies are underrepresented in government and are largely marginalized from government decision making.

The human rights record has improved somewhat since the transition to democracy, but abuses have continued. There were reports of torture and extrajudicial killings, as well as disappearances, rapes, and arbitrary searches, arrests, and detention.

⁴¹HEALTH

In 2004, there were an estimated 25 doctors, 175 pharmacists, 185 nurses, and 25 midwives. per 100,000 people. The birth rate was 38 per 1,000 people. The infant mortality in 2005 was at 87.41 deaths per 1,000 live births. In 2005, the average life expectancy was estimated at 52.26 years.

An endemic disease control service conducts vaccination and inoculation campaigns. All medicine, antibiotic, and vaccine imports must be authorized by the Ministry of Health. In 1999, there were 318 reported cases of tuberculosis per 100,000 people. As of 1999, immunization rates for children up to one year old were as follows: diphtheria, polio, and tetanus, 29%, and measles, 23%. In 1990, 24% of children under five years old were considered malnourished. In the mid-1990s, 50% of urban and 11% of rural inhabitants had access to safe water.

The HIV/AIDS prevalence was 4.90 per 100 adults in 2003. As of 2004, there were approximately 90,000 people living with HIV/AIDS in the country. There were an estimated 9,700 deaths from AIDS in 2003.

⁴²HOUSING

At last estimate, more than 88% of all housing units were private houses. Owners occupied more than 60% of dwellings, tenants nearly 25%, and over 9% were occupied rent free. Close to one-third of all units had brick external walls, more than 25% had stone walls, nearly 16% had planks, and over 10% cob. In 2000, only about 51% of the population had access to improved water systems.

⁴³EDUCATION

The educational system is patterned on that of France, but changes have been introduced gradually to adapt the curriculum to local needs and traditions. All private schools were taken over by the government in 1965. Six years of primary school are compulsory. Secondary school covers a seven-year course of study; students may choose a general course of studies or a technical program for their secondary education. The academic year runs from October to June. The language of instruction is French.

Primary school enrollment in 2003 was estimated at about 54% of age-eligible students. It is estimated that about 59% of all students complete their primary education. In 2001, there were 183,000 students enrolled in secondary schools. The student-to-teacher ratio for primary school was at about 24:1 in 2003; the ratio for secondary school was about 13:1.

The National University, which opened in Brazzaville in 1971, was later renamed Marien Ngouabi University. In 2003, about 4% of the tertiary age population were enrolled in some type of higher education program. The adult literacy rate for 2004 was estimated at about 82.8%, with 88.9% for men and 77.1% for women.

As of 2003, public expenditure on education was estimated at 3.2% of GDP, or 12.6% of total government expenditures.

⁴⁴LIBRARIES AND MUSEUMS

Brazzaville has Marien Ngouabi University Library, with 20,000 volumes in 2002, and the National Popular Library with 15,000 volumes. The French Cultural Center houses a library of 33,000 volumes, and the World Health Organization holds 40,000 in Brazzaville.

The National Museum of the Congo (1965), also in Brazzaville, contains ethnography displays and historical displays. There are regional museums in Pointe-Noire and Kinkala.

⁴⁵MEDIA

National and international communications are state owned and operated. In 2003, there were an estimated two mainline telephones for every 1,000 people. The same year, there were approximately 94 mobile phones in use for every 1,000 people.

Radio and television are the primary sources of news and information. In 2004, there was one privately owned radio station and one privately owned television station. There were two government-owned radio stations, Radio Congo and Radio Brazzaville and one government-owned television station, Tele Congo. Radio Brazzaville broadcasts in French and local languages. telecasts are in French, Kikongo, and Lingala. The news coverage and the editorial positions of the state-owned media reflected govern-

ment priorities and views. There are several satellite television connections available. In 2003, there were an estimated 109 radios and 13 television sets for every 1,000 people. The same year, there were 4.3 personal computers for every 1,000 people and 4 of every 1,000 people had access to the Internet.

In 2002, there were five daily newspapers, all published in Brazzaville: *Mweti*, published by the government information ministry (2002 circulation, 7,000); *ACI* (Daily News Bulletin, circulation 1,000); *Courrier d'Afrique*; *Journal de Brazzaville*; and *Journal Official de la Republique du Congo*. There are also a few periodicals and magazines, the most popular among them being *La Semaine Africaine*, published by the Catholic Church, with a 1995 circulation of 8,000. The state owned Agence Congolaise d'Information is the primary news service.

Though the constitution provides for free expression and a free press, the government retains a monopoly over radio and television. A 2001 press law abolished long-standing jail sentences for libel and insult, but penalties still exist for incitement to violence and racism.

⁴⁶ORGANIZATIONS

There are Chambers of Commerce, Agriculture, and Industry in Brazzaville, Loubomo, Pointe-Noire, and Ouesso. In rural areas, cooperatives promote the production and marketing of agricultural products. Among the tribes, self-help societies have grown rapidly, particularly in the larger towns. Some volunteer service organizations, such as the Lions Clubs International, are also present.

Larger towns have youth centers. The two major national youth movements are the Union of Socialist Youth of the Congo (UJSC) and the National Federation of Young Students (FENAJEST). The Congolese Olympic Committee (COC) coordinates about 10 national youth sports organizations. There are a few scouting programs as well.

The Congolese Observatory for Human Rights is a national group. There are also national chapters of the Red Cross Society, UNICEF, and Caritas.

⁴⁷TOURISM, TRAVEL, AND RECREATION

The main tourist attractions are the beaches near the Côte Sauvage region and water-skiing on the Kouillou and Congo rivers. In 2002, there were 21,611 visitors from other countries and 2,986 rooms in hotels. More than 91% of the tourists were from Africa and Europe. All visitors need passports, and visas must be secured in advance. Vaccination for yellow fever is required and precautions for malaria are recommended.

The US government estimated the daily cost of staying in the Congo in 2005 at \$284, depending upon choice of accommodations.

⁴⁸FAMOUS CONGOLESE

The best-known figures are Abbé Fulbert Youlou (1917–72), a former Roman Catholic priest who served as president from 1960 to 1963, as well as mayor of Brazzaville; Alphonse Massamba-Debat (1921–77), president from 1963 to 1968; and Marien Ngouabi (1938–77), who came to power in a 1968 coup and was president from 1968 to 1977. Denis Sassou-Nguesso (b.1943?) became

president in 1979; he served until 1992, and then again beginning in 1997. Prominent author and playwright Emmanuel Dongala-Boundzeki (b.1941) is also a chemistry professor at Marien Ngouabi University in Brazzaville.

⁴⁹DEPENDENCIES

The Republic of the Congo has no territories or colonies.

⁵⁰BIBLIOGRAPHY

Attwater, Helen. *My Gorilla Journey*. Leicester, Eng.: Charnwood, 2000.

Decalo, Samuel. *Historical Dictionary of Congo*. Lanham, Md.: Scarecrow Press, 1996.

—. *Historical Dictionary of Congo.* [computer file] Boulder, Colo.: netLibrary, Inc., 2000.

Fegley, Randall. The Congo. Santa Barbara, Calif.: Clio, 1993.

Republic of Congo: An Old Generation of Leaders in New Carnage. New York: Amnesty International, USA., 1999.

Tayler, Jeffrey. Facing the Congo: A Modern-day Journey into the Heart of Darkness. New York: Three Rivers, 2000.

Zeilig, Leo and David Seddon. *A Political and Economic Dictionary of Africa*. Philadelphia: Routledge/Taylor and Francis, 2005.



CÔTE D'IVOIRE

Republic of Côte d'Ivoire *République de Côte d'Ivoire*



CAPITAL: Yamoussoukro

FLAG: The flag is a tricolor of orange, white, and green vertical stripes.

ANTHEM: L'Abidjanaise, beginning: "Greetings, O land of hope."

MONETARY UNIT: The Communauté Financière Africaine franc (CFA Fr), which was originally pegged to the French franc, has been pegged to the euro since January 1999 with a rate of 655.957 CFA francs to 1 euro. The CFA franc is issued in coins of 1, 2, 5, 10, 25, 50, 100, and 500 CFA francs, and notes of 50, 100, 500, 1,000, 5,000, and 10,000 CFA francs. CFA Fr1 = \$0.00192 (or \$1 = CFA Fr521.74) as of 2005.

WEIGHTS AND MEASURES: The metric system is the legal standard.

HOLIDAYS: New Year's Day, 1 January; Labor Day, 1 May; Assumption, 15 August; All Saints' Day, 1 November; Independence Day, 7 December; Christmas, 25 December. Movable religious holidays include Good Friday, Easter Monday, Ascension, Pentecost Monday, 'Id al-Fitr, and 'Id al-'Adha'.

TIME: GMT.

¹LOCATION, SIZE, AND EXTENT

The Republic of Côte d'Ivoire, on the south coast of the western bulge of Africa, has an area of 322,460 sq km (124,502 sq mi). Comparatively, the area occupied by Côte d'Ivoire is slightly larger than the state of New Mexico. Roughly rectangular in shape, it extends 808 km (502 mi) se-nw and 780 km (485 mi) ne-sw. It is bordered on the n by Mali and Burkina Faso, on the E by Ghana, on the s by the Gulf of Guinea and the Atlantic Ocean, and on the w by Liberia and Guinea, with a total boundary length of 3,110 km (1,932 mi) and a coastline of 515 km (322 mi).

In 1983, Côte d'Ivoire's capital was moved to Yamoussoukro, about 225 km (140 mi) northwest of the former capital, Abidjan, in the south-central part of the country.

²TOPOGRAPHY

Except for the prolongation of the Guinea Highlands (in the northwest, from Man to Odienné), which has peaks of over 1,000 m (3,280 ft), the greater part of Côte d'Ivoire is a vast plateau, tilted gently toward the Atlantic. It is drained by four major rivers running roughly parallel from north to south—the Cavally (on the Liberian frontier), Sassandra, Bandama, and Komoé. They are not of much value for transportation, since they are sluggish in the dry season, broken by numerous falls and rapids, and subject to torrential flooding in the rainy season. Lake Kossou (Lac de Kossou), in the center of the country, has been formed by the impoundment of the Bandama. From Ghana to Fresco, the coast is almost a straight line, flat and sandy, with a series of deep lagoons behind it; from Fresco to the Liberian frontier, it is more broken, with small cliffs and rocky outcrops.

³CLIMATE

The greatest annual rainfall, about 200 cm (79 in), is along the coast and in the southwest. The coastal region has a long dry sea-

son from December to April, followed by heavy rains from May to September. Farther north, there is only one wet and one dry season, with rainfall heaviest in summer, culminating in September, and lightest in January. The country's lightest rainfall is in the northeast, averaging 109 cm (43 in) annually. Average temperatures along the coast range from 24° to 32°C (75° to 90°F) in January and from 22° to 28°C (72° to 82°F) in July. At Bouaké, in the center of the country, minimum and maximum temperatures in November, the hottest month, average 21° and 35°C (70° and 95°F); the range is from 20° to 29°C (68° to 84°F) in July, the coolest month. At Ferkéssédougou, in the far north, temperatures range from 21° to 36°C (70° to 97°F) in March and from 17° to 30°C (63° to 86°F) in November.

⁴FLORA AND FAUNA

The southern Côte d'Ivoire forest is a typical rain forest; it has a canopy at around 21–24 m (70–80 ft), with isolated trees pushing up above 37 m (120 ft). Farther north, the rain forest gives way to scattered stands of deciduous trees, and mahogany is widespread. Still farther north, oil palm, acacia, breadfruit, and baobab characterize the transition to true savanna, where shea nut and traveler's palm are common.

The jackal, hyena, panther, elephant, hippopotamus, numerous monkeys, and many other mammals are widely distributed. Crocodiles and chameleons, as well as venomous serpents (horned vipers, mambas, and many others) and pythons, are numerous. Among indigenous birds are vultures, cranes, pigeons, turtle doves, parrots, and herons. Venomous spiders and scorpions abound. As of 2002, there were at least 230 species of mammals, 252 species of birds, and over 3,600 species of plants throughout the country.

⁵ENVIRONMENT

Most of Côte d'Ivoire's forests, once the largest in West Africa, have been cut down by the timber industry, with only cursory attempts at reforestation. During the first half of the 1980s, deforestation averaged 290,000 ha (717,000 acres) per year, while reforestation was only 6,000 ha (15,000 acres) per year. Between 1983 and 1993, the country's forest and woodland was reduced by nearly 25%. In 2000, about 22% of the total land area was forested.

The land is also affected by desertification and climate changes, including decreased rainfall. In 2000, Côte d'Ivoire had 76.7 cu km of renewable water resources, of which 67% was used for farming and 22% for urban and domestic use. Water pollution is a significant environmental problem in Côte d'Ivoire due to chemical waste from agricultural, industrial, and mining sources: about 92% of the country's city dwellers and 72% of the rural population have safe water. Reports indicate that in the mid-1990s, the nation was using approximately 6,000 tons of pesticides and 78,000 tons of fertilizers per year. The country's lack of sanitation facilities also contributes to the pollution problem. Only about 39% of the population has access to sanitation systems.

In 2003, about 6% of the total land area was legally protected. There were three natural UNESCO World Heritage Sites and six Ramsar wetland sites. According to a 2006 report issued by the International Union for Conservation of Nature and Natural Resources (IUCN), the number of threatened species included 23 types of mammals, 11 species of birds, 2 types of reptiles, 14 species of amphibians, 11 species of fish, 1 type of mollusk, and 105 species of plants. Threatened species include Pel's flying squirrel, the white-breasted guinea fowl, the thresher shark, and the red-capped monkey.

⁶POPULATION

The population of Côte d'Ivoire (Ivory Coast) in 2005 was estimated by the United Nations (UN) at 18,154,000, which placed it at number 56 in population among the 193 nations of the world. In 2005, approximately 3% of the population was over 65 years of age, with another 41% of the population under 15 years of age. There were 103 males for every 100 females in the country. According to the UN, the annual population growth rate for 2005–10 was expected to be 2.2%, a rate the government viewed as too high. Factors the government planned to address included the high fertility rates (5.5 births per woman) and low contraceptive use. The projected population for the year 2025 was 25,114,000. The population density was 56 per sq km (146 per sq mi).

Movement to the cities has been a problem in recent decades. The UN estimated that 46% of the population lived in urban areas in 2005 (up from 13.2% in 1950), and that urban areas were growing at an annual rate of 2.58%. The capital city, Yamoussoukro, had a population of 416,000 in that year, while the metropolitan population of the former capital, Abidjan, was estimated at 3,660,682. Other major urban areas are Bouaké (estimated at more than 461,618) and Daloa (206,200); towns with populations of more than 20,000 include Gagnoa, Korhogo, Agboville, Abengourou, Dimbokro, Man, and Grand Bassam.

The prevalence of HIV/AIDS has had a significant impact on the population of Côte d'Ivoire. The UN estimated that 9.6% of adults between the ages of 15–49 were living with HIV/AIDS in

2001. The AIDS epidemic causes higher death and infant mortality rates, and lowers life expectancy.

⁷MIGRATION

Flourishing economic activity in Côte d'Ivoire attracts large numbers of workers from neighboring countries. In 1988 foreign workers constituted 28% of the national total. Migratory laborers from Burkina Faso, estimated at more than one million, work chiefly on the cocoa and coffee plantations. In addition, several hundred thousand Ghanaians, Guineans, Malians, Senegalese, and Mauritanians live in Côte d'Ivoire. As of September 1998, Côte d'Ivoire was harboring 85,000 of the more than 350,000 Liberian war refugees who started coming to Côte d'Ivoire in 1989 with the start of the civil war in Liberia. Following a 1997 census, it was discovered that some 1,500 Sierra Leonean refugees had been living in Côte d'Ivoire disguised as Liberian refugees. The government has since agreed to recognize them as Sierra Leonean refugees. A mass voluntary repatriation program for the Liberian refugees was implemented between June 1997 and December 1999, after which remaining Liberian refugees were to receive assistance in local integration. In 2004, there were 72,088 refugees living in Côte d'Ivoire along with 2,111 asylum seekers, and an official 38,039 displaced persons. Another 7,594 refugees returned to Liberia that year.

In 2005, the net migration rate for Côte d'Ivoire was estimated as zero migrants per 1,000 population, down from 3.0 in 1990. Most of the non-African population consists of French and other Europeans, and Lebanese and Syrians. Foreigners can buy land and vote in Côte d'Ivoire; some cabinet ministers are foreignborn. In 2004 an estimated 500,000 to 800,000 internally displaced persons lived in Côte d'Ivoire.

⁸ETHNIC GROUPS

The ethnic composition of Côte d'Ivoire is complex with more than 60 ethnic groups represented. The Akan group, which primarily occupies the eastern and central regions of the country, accounts for about 42.1% of the population. The Baoulé are the single largest subgroup of the Akan people, accounting for about 20% of the total population. The Voltaiques (Gur) account for about 17.6% of the population. The Northern Mandes from the northwest region of the country make up about 16.5% of the population. The Krou people in the southwest account for about 11%; the Bété are the largest subgroup. The Southern Mandes from the western regions account for about 10% of the population. Non-Africans include about 14,000 French and 130,000 Lebanese expatriates.

⁹LANGUAGES

The official language is French. Of the more than 60 African languages spoken by different ethnic groups, the most important are Agni and Baulé, spoken by the Akan group; the Kru languages; the Sénoufo languages; and the Mandé languages (especially Malinké-Bambura-Dioula).

¹⁰ RELIGIONS

Approximately 38.6% of the total population are Muslims. The next largest group is the Roman Catholic Church, with membership accounting for about 19.4% of the population. About 11.9% of the people practice traditional indigenous religions, about 6%



LOCATION: 2°30′ to 7°30′ w; 4°20′ to 10°50′ N. BOUNDARY LENGTHS: Mali, 515 kilometers (320 miles); Burkina Faso, 531 kilometers (330 miles); Ghana, 668 kilometers (415 miles); Gulf of Guinea coastline, 507 kilometers (315 miles); Liberia, 716 kilometers (445 miles); Guinea, 605 kilometers (376 miles). TERRITORIAL SEA LIMIT: 12 miles.

are Protestant, and 3.1% follow other Christian faiths. About 1.3% belong to the Harrist Church, a Protestant denomination founded in 1913 by the Liberian minister William Hade Harris. There are also a number of syncretic religions combining Christian tenets with African traditional customs and beliefs. These include the Church of the Prophet Papa Nouveau and Eckankar. About 16.7% of the population do not claim any religious affiliation or preference.

A large variety of denominations are represented in the country, including Methodists, Southern Baptists, Seventh-Day Ad-

ventists, Assemblies of God, the Union of the Evangelical Church of Services and Works of Côte d'Ivoire, the Autonomous Church of Celestial Christianity of Oschoffa, the Yoruba First Church, and the Church of Jesus Christ of Latter-Day Saints. There are a small number of Buddhists.

Religious and political affiliation often follows ethnic and regional lines. Most Muslims live in the north and most Christians live in the south. Traditionalists are generally concentrated in rural areas in the north and across the center of the country. The Akan ethnic group traditionally practices a religion called Bossonism.

The constitution implemented in 2000 provides for freedom of religion, however, Christianity has historically enjoyed a privileged status in national life with particular advantage toward the Catholic Church. For instance, Christian schools have long been considered official schools and so have received subsidies through the Ministry of Education; however, Muslim schools were considered religious institutions and were not considered for similar subsidies until 1994.

In 2001, the government initiated the Forum for National Reconciliation, designed in part to ease relationships between religious and ethnic groups. Through the Forum, Muslims accused the government of attempting to create a Christian state. Since then, the president has met with Muslim leaders to discuss their concerns and government leaders have made greater attempts towards interfaith understanding and acceptance. The Forum of Religious Confessions serves to improve relations and understanding between faiths. The Ministry of Religion promotes dialogue between religious groups and the government. All religious groups must register through the Ministry of the Interior. Muslim and Christian holidays are recognized as national holidays.

¹¹TRANSPORTATION

Côte d'Ivoire has one of the best-developed and best-maintained transportation systems in Africa. As of 2004, the nation's railway system consisted of a state-controlled 660-km (410-mi) section of a 1,146-km (712-mi) narrow gauge railroad that ran north from Abidjan through Bouaké and Ferkéssédougou to Ouagadougou, Burkina Faso. In 2002, Côte d'Ivoire had 50,400 km (31,318 mi) of roads, of which 4,889 km (3,038 mi) were paved. In 2003, there were 19,450 registered passenger automobiles and 94,900 registered commercial automobiles, trucks, and buses.

Harbor activity is concentrated at Abidjan (West Africa's largest container port), which has facilities that include a fishing port and equipment for handling containers, and San Pedro, a deepwater port that began operations in 1971. There are also small ports at Sassandra and Tabou. Two nationalized shipping lines serve West Africa and Europe. As of 1998, the merchant marine had one oil tanker (1,000 GRT or over) totaling 1,200 GRT. However, in 2002, there is no merchant marine. There are 980 km (56 mi) of navigable rivers, canals, and numerous coastal lagoons.

Air Ivoire, government-owned since 1976, operates domestic services and also flies to Ouagadougou, Burkina Faso, and Bamako, Mali. International flights to Paris, Dakar, and other African and European capitals are handled by Air Afrique, a joint venture owned by Côte d'Ivoire and other participating Yaoundé Treaty countries (72%) and by Air France and Union des Transports Aériens (28%). Côte d'Ivoire's principal airport, F.H. Boigny, is located in Abidjan. Secondary airports are located at Bérébi, Bouaké, Daloa, Man, Sassandra, Korhogo, Tabou, San Pedro, Guiglo, Bondoukou, Yamoussoukro, and Odienné. In 2004 there were an estimated 37 airports, 7 of which had paved runways as of 2005. In 2003, about 46,000 passengers were carried on scheduled domestic and international flights.

¹²HISTORY

Little is known of the early history of the area now called Côte d'Ivoire. Most of its peoples entered the country in comparatively recent times, mostly from the northwest and the east, although the

Kru-speaking peoples came from west of the Cavally River (modern Liberia). European travelers described flourishing and well-organized states in the north and east, with strongly hierarchical social organization and elaborate gold weights and ornaments. These states, such as the Agni kingdom of Indénié and the Abron kingdom of Bondoukou, were closely related linguistically and socially to the neighboring Ashanti of modern Ghana and formed with them, and with the Fon of Dahomey (now Benin) and the Yoruba and Bini kingdoms in Nigeria, an almost continuous string of relatively rich and developed states of the Guinea forest zone. Nearer the coast, the scale of social organization was much smaller, and innumerable small units recognized no political superior.

Modern European acquaintance with the west coast of Africa began with the Portuguese discoveries of the 15th century, culminating in the discovery of the route to India around the Cape of Good Hope in 1488 and the establishment of trading posts along the Senegal coast and the Gulf of Guinea. The Portuguese and Spanish were soon followed by the Dutch and English. Gold, ivory, ostrich feathers, gum arabic, and pepper were succeeded by slaves as the major trading commodities. French activity in what is now Côte d'Ivoire began in 1687, when missionaries landed at Assinié. In 1843, Adm. Louis-Édouard Bouet-Willaumez established French posts at Assinié and Grand Bassam, where treaties with the local chiefs provided for the cession of land for forts in exchange for tribute to the chiefs (coutumes) at fixed rates and regular intervals.

After the Franco-Prussian War of 1870, the small garrisons of Assinié, Grand Bassam, and Dabou were withdrawn. French interests were confided to a resident trader named Verdier. He and a young assistant, Treich-Laplène, consolidated the French position along the coast. In 1887, Treich-Laplène signed treaties with Indénié, Bettié, Alangoa, and other chiefdoms of the interior, thus preventing British advances into eastern Côte d'Ivoire from Ashanti. Continuing northward to Kong, he joined forces with Col. Louis Binger, who had made his way from Bamako in French Sudan (Soudan Française, now Mali) to Kong and from there northeast to Ouagadougou in Upper Volta (now Burkina Faso) and back to Kong through Bondoukou. French claims to Upper Volta and northern Côte d'Ivoire, joining French Sudan and Niger in a continuous territory, were thus established. In 1893, the territory was renamed Côte d'Ivoire, and Col. Binger was appointed the first French governor. The new colony's frontier with Liberia was settled by a convention in 1892, and that with the Gold Coast (modern Ghana) by the Anglo-French agreement of 1893. The northern border was not defined until 1947.

French control of Côte d'Ivoire was, however, far from secured. Much of the region remained unexplored, and administrative control had still to be effectively organized in those areas whose chiefs had concluded treaties with the French. More serious still, Samory Touré, a Malinké from Guinea who periodically fought the French, had moved southeast after the French capture of Sankoro in 1892 and was continuing his struggle against the invaders in the region of Kong. Not until 1898, after prolonged fighting, was he finally captured near Man. Systematic military operations in the densely forested area between the upper Cavally and the upper Sassandra were carried out from 1908 onward before French rule was finally established in Côte d'Ivoire on the eve of World War I. In other parts of the colony, intermittent revolts continued

throughout this period, stimulated by the imposition of a poll tax and opposition of many of the chiefs to the substitution of a tax rebate for the coutumes promised in the treaties. Nevertheless, some 20,000 Ivoirian troops were raised in the colony during World War I, when the greater part of the French forces was withdrawn.

In the interwar years, Côte d'Ivoire became a considerable producer of cocoa, coffee, mahogany, and other tropical products. Although European planters produced about one-third of the cocoa and coffee and most of the bananas, the share of African planters rapidly increased throughout this period. The railroad, begun in 1904, did not reach the northern part of the colony until 1925. Until 1954, Grand Bassam (opened 1901) and Port Bouet (opened 1932) were the principal ports; that year the deepwater port of Abidjan opened, following the cutting of the Ébrié Lagoon in 1950.

During World War II, Côte d'Ivoire, like the rest of French West Africa, remained under control of the Vichy government between 1940 and 1943. In 1941, the king of Bondoukou and thousands of his people made their way into the Gold Coast to join Gen. Charles de Gaulle's resistance forces. At the end of the war, Côte d'Ivoire was established as an overseas territory under the 1946 French constitution and given three deputies and three senators in the French parliament and an elected territorial assembly. By 1956, it produced 45% of all French West African exports, took in 30% of the imports, and seemed assured of continued economic advance.

In 1958, Côte d'Ivoire accepted the new French constitution in a referendum on 28 September and opted for the status of an autonomous state within the new French Community. On 4 December 1958, the Territorial Assembly, which had been elected by universal suffrage on 31 March 1957, formed itself into the Constituent Assembly and proclaimed the Republic of Côte d'Ivoire as a member state of the French Community. On 26 March 1959, the assembly adopted the first constitution of the new country. The legislature provided for in this constitution was chosen by a national election held on 17 April, and Félix Houphouët-Boigny was unanimously selected by the Assembly as prime minister on 27 April.

On 7 August 1960, the Republic of Côte d'Ivoire proclaimed its complete independence. On 31 October, a new constitution providing for a presidential system was adopted. In elections held on 27 November, Houphouët-Boigny was unanimously elected the country's first president. Although two plots to overthrow him, organized by government and party officials, were discovered in 1963, both failed, and in that year Houphouët-Boigny took over most key ministerial portfolios and consolidated his control over the Democratic Party of Côte d'Ivoire (PDCI).

Outbreaks of unrest plagued the Houphouët-Boigny government during the late 1960s and early 1970s. In 1969, some 1,500 unemployed youths were arrested in the course of widespread rioting. In 1970, disturbances broke out in Gagnoa, Bouaké, and Daloa. These incidents were followed in 1973 by an alleged conspiracy to overthrow the government. Following a brief trial, two army captains and five lieutenants were sentenced to death, while others were given jail sentences ranging from 15 to 20 years of hard labor. Before the sixth PDCI congress in 1975, President Houphouët-Boigny pardoned some 5,000 persons, among who were 145 political prisoners, some associated with the Gagnoa disturbances. All death sentences were also commuted to 20 years of

hard labor. Throughout this period, the government used a series of mass meetings called "dialogues" to win over new adherents. These public discussions were usually led by prominent members of the administration, and President Houphouët-Boigny often presided over them personally. During the second half of the 1970s, Houphouët-Boigny and the PDCI remained firmly in control, and Côte d'Ivoire became one of black Africa's most prosperous nations.

Houphouët-Boigny was reelected unopposed to his fifth five-year term as president in October 1980. The nation's first competitive National Assembly elections were held in the following month, as the ruling PDCI allowed 649 candidates to compete for the 147 seats, with a runoff between the two best-placed candidates in each constituency where there was no majority choice. A total of 121 new members were elected, while 54 of the 80 deputies who ran for reelection were defeated. Relations with neighboring countries have generally been favorable; in 1981, however, the death by suffocation of 46 Ghanaians who had been jailed near Abidjan on suspicion of drug smuggling led to friction with Ghana, which was resolved through Togolese mediation. Declining economic prospects in the early 1980s led to a series of strikes among professional workers, which Houphouët-Boigny accused a foreign power (presumed to be Libya) of fomenting.

Houphouët-Boigny won an unopposed sixth term as president in October 1985, reportedly receiving 100% of the vote in a turnout of over 99% of the eligible voters. In the following month, fewer than 30% turned out for the National Assembly elections, in which 546 candidates—all members of the PDCI but not screened—competed for 175 seats. Only 64 deputies were returned to office. Côte d'Ivoire celebrated the 25th anniversary of its independence on 7 December 1985 by releasing 9,500 convicted criminals from prisoners.

In 1990, Côte d'Ivoire entered a new political era as months of prodemocracy demonstrations and labor unrest led to the legalization of opposition parties, previously banned. Even within the PDCI, a progressive wing called for further liberalization. The first multiparty presidential and legislative elections were held on 28 October 1990 and 25 November 1990, respectively. Houphouët-Boigny was reelected as president with 81% of the vote. The PDCI carried 161 of the 175 seats and the Ivoirian Popular Front (FPI), 9 seats. Yet, outside observers saw the elections as less than free and fair. That November, the National Assembly passed a constitutional amendment to allow the Speaker to take over the presidency in the event of a vacancy (a provision eventually invoked on Houphouët-Boigny's death on 7 December 1993).

Meanwhile, popular disillusionment grew. Early in 1992, the president rejected the findings of his own investigative commission, which had found army chief of staff Gen. Robert Guei responsible for the shootings at Yopougon University in May 1991. Then Houphouët-Boigny left for a four-month "private visit" to France. Rioting followed a mass demonstration in February 1992, and the government used this as a pretext to jail opposition leaders. In protest, the FPI withdrew from the National Assembly, leaving it a PDCI exclusive preserve. Houphouët-Boigny continued to manage affairs from Paris. He returned in June to release the opposition leaders as part of an amnesty that also shielded the soldiers.

After Houphouët-Boigny's death, power was transferred smoothly to Henri Konan Bédié, who became president until the 1995 elections. Born in 1934 in Dadiekro, Côte d'Ivoire, Henri Konan Bedié was of the Baoulé ethnic group. Bedié's ties to his idol Boigny began at a young age. During his initial schooling in Bokanda, Guiglo, and Dabopu, Côte d'Ivoire, he distributed newspapers of Boigny's political party—the Rassemblement Démocratique Africain. As he grew up, Bedié's aspirations became clearer. He traveled to France to study law at the University of Poitiers after reconsidering a career in education; he worked his way through law school. He also obtained advanced degrees in economics and political science, as well as a doctorate in economics, and was appointed the first Ivoirian ambassador to the United States in his 20s. He opened the Ivoirian embassy in Washington, DC, during the last months of the Eisenhower administration and also established the Ivoirian mission to the United Nations when he was only 27. Bedié also served as Minister of Finance and National Assembly President, as well as an advisor to the International Bank on Reconstruction and Development. Throughout his posts, Boigny was his most significant supporter.

Bédié proved to be a controversial leader. A split in the PDCI occurred on his watch, as departing Assembly members formed the Rally of the Republicans (RDR) and, later, the Republican Front. Bédié, meanwhile, began cracking down on dissent, briefly imprisoning and exposing to beatings the editor of a prominent newspaper. In the year preceding the scheduled elections, Bédié also instigated electoral reforms strictly limiting candidates who desired to run for president. Opposition parties decried the new electoral code and vowed to boycott the elections.

The presidential elections held on 22 October 1995 were boycotted by the opposition in protest of Bédié's antidemocratic maneuvering since assuming office. Bédié was reported by government officials to have won 95% of the vote. Legislative elections were held in December. The opposition threatened to extend their boycott to these elections as well, but Bédié engaged the major parties in negotiations and agreed to allow representatives from the two largest parties to serve on the electoral commission overseeing the balloting. The elections were seen as relatively fair and resulted in a National Assembly with 146 seats held by the PDCI, 14 by the RDR, and 9 by the FPI. Presidential, legislative, and municipal elections were held, and Bédié was officially elected president.

Though Bédié's presidential win was seen as a significant accomplishment for the Baulé ethnic group, allegations of his corruption and discontent among Ivoirians continued to increase. After becoming president, Bédié maintained a low profile and granted few interviews to the press. Facing opposition from other politicians, Bédié invited members of some opposition parties to join his government. Only Bernard Zadi of the Union des Socieaux Démocrates party accepted and became minister of culture. Even though Bédié appointed nine ministers from his party, Alassane Ouattara-a Mandé from the northern tribes continued to be Bédié's most harsh enemy. Bédié had banned Ouattara's participation in the 1995 elections by claiming him a foreigner from neighboring Burkina Faso. Bédié subsequently stripped Ouattara of all outward signs of power and began a campaign against Ouattara's northern Dioulla-speaking tribes. Further, Bédié became very strict against any political opposition and went as far as to name a new director of the main television station to support his own agenda. Criticisms of corruption under his rule began to grow.

Therefore, as many believe, all of these actions could only lead to one outcome: a coup. Regardless, what occurred on 24 December 1999 nonetheless shocked many watchers of Côte d'Ivoire around the world. On that day, Gen. Robert Gueï led a coup d'etat and overthrew Bédié. Familiar scenes ensued: gunfire, occupation of the public television station, and the president fleeing the country. However, never before had such an event occurred in the country that was often referred to as the "Ivoirian miracle." Bédié immediately sought refuge in the French ambassador's residence, who, along with the French government, denounced the coup. Bédié, who mistakenly assumed the loyalty of the military, was evacuated from Côte d'Ivoire soon after. While many people around the world, including numerous African leaders, condemned the coup, the streets of Abidjan filled with celebrations. The fact was that Bédié had become increasingly unpopular after the 1995 elections. Gueï rallied his supporters by pledging to honor all Ivoirians, no matter where they were born.

However, many see Gueï's rise to power as a pro-Ouattara and pro-northern movement. Though he pledged to create conditions for democracy, fair elections, and a quick hand-over of civilian rule, many were skeptical. The ruling party for 39 years did not yet have time to recuperate from the shock.

Regardless of in-country support, Gueï and his office remained unstable. Many soldiers originally protested out of anger for lack of pay, but Gueï did not find a way to address their concerns and offer payment. This resulted in increased corruption and bribery—soldiers and police officers are known to stop motorists at random and demand payment through threats. As of 2000, all foreign debt repayment had been suspended. Gen. Gueï promised that as soon as political parties were formed, he would hold elections. They were tentatively set for October 2000, but the international community was concerned that Gueï had not ruled out his own presidential bid. Increasing military power and more defiance against Gueï's orders added to tensions in Côte d'Ivoire. Regional leaders, including US and French diplomats, warned Gueï against trying for the presidential bid, using the reasoning that international support for Côte d'Ivoire would be in jeopardy.

Presidential elections in which the principal candidates were excluded—including Ouattara and Bédié—were held on 22 October, which Gueï, who stood for election, proclaimed he had won. (In all, 15 of 19 presidential candidates were barred from running). In response to criticism that he had rigged the election, a violent popular uprising caused him to flee, and Laurent Gbagbo of the FPI, who was believed to be the actual winner, was proclaimed president. The results were eventually determined to be 59.4% for Gbagbo and 32.7% for Gueï. The main opposition parties, Ouattara's RDR and Bédié's PDCI, boycotted the elections. Although they joined Gbagbo's supporters in demanding Gueï's departure, they also called for the election to be annulled. In addition, that month fighting had erupted between the mainly southern Christian supporters of Gbagbo and the mainly northern Muslim supporters of Ouattara.

Parliamentary elections were held on 10 December 2000 and 14 January 2001; voter turnout was a mere 33.1%, as the elections were boycotted by the RDR. Gbagbo's FPI took 96 of the 225 seats

in the National Assembly, to the PDCI/RDA's (African Democratic Rally) 94.

In March 2001, Gbagbo and Ouattara met for the first time since violence erupted between their supporters in October 2000, and agreed to work towards national reconciliation. Also in March, Ouattara's RDR gained a majority in local elections, taking 64 communes while the PDCI won 58. The FPI secured 34 communes and 38 went to independent candidates. There were calls for new presidential and legislative elections. In the 7 July 2002 county elections, the FPI and the PDCI each won 18 of the 58 departments. In August 2002, the RDR was awarded four ministerial positions in the new government.

On 19 September 2002, as Gbagbo was out of the country, an attempted military coup took place, destabilizing Abidjan and Bouaké, among other cities. Assumedly involved in plotting the coup, Gueï was killed; in addition, the Interior Minister and the former military commander of Bouaké were killed. France increased its military presence in Côte d'Ivoire to protect its large French community, and ECOWAS planned to send a peacekeeping force. Approximately 200 US Special Forces were sent to assist the government in putting down the mutineers. The original mutiny spread quickly into a general uprising in the Muslim north, against Gbagbo's southerner-dominated government. A ceasefire brokered by ministers from six African countries was signed by the government and rebels in Bouaké on 17 October, and direct negotiations between the Côte d'Ivoire Patriotic Movement (MPCI) and the government began on 30 October. The government agreed in principle to the idea of an amnesty and the reintegration of the mutineers into the army, but a political accord was not agreed upon. In what exacerbated the situation, two new rebel groups in the west emerged on 28 November-the Far Western Ivoirian People's Movement (MPIGO) and the Movement for Justice and Peace (MPJ). The MPCI continued to control the north while these two new groups controlled the southwest; the government continued to hold the majority of the south. France increased its troop presence; by the end of December, close to 2,500 French troops were in Côte d'Ivoire.

A succession of unification attempts and agreements have been characterized by broken promises, missed deadlines, deadlock, incomplete implementation, and failure to achieve lasting peace. Following incidents between the MPIGO, MPJ, and French troops in January 2003, the two rebel groups agreed to participate in talks outside Paris on 15 January. Attending the talks were the three rebel movements, a government delegation, the political parties represented in the National Assembly, and the RDR. The talks resulted in a settlement to create a government of national unity and reconciliation in which the rebels would be represented, and Gbagbo would remain as head of state but with diminished powers. Gbagbo signed the French-brokered Linas-Marcoussis Accord on 24 January, but tens of thousands of Ivoirians in Abdijan protested the deal on his return, attacking the French embassy and French-owned businesses, as the protesters accused France of imposing the agreement. In Accra, Ghana, in March, the parties involved in the power-sharing agreement finalized their plan for the creation of the government of national reconciliation: 10 cabinet posts were reserved for President Gbagbo's FPI; the PDCI, RDR, and MPCI each were granted 7 posts; and 7 posts were shared by the MJP and the MPIGO. Representatives of the rebel movements

and those from the RDR failed to attend the inaugural cabinet meeting in Yamoussoukro on 13 March; only 21 of the newly appointed ministers attended. As of the middle of March 2003, some 3,000 people had been killed in the fighting, and more than one million had been displaced. The first meeting of cabinet ministers in the new government was held on 17 April 2003.

The UN news network IRIN characterizes the time since the Linas-Marcoussis Accord as a period of "no war, no peace." The peace accord faced major challenges. Political deadlock was punctuated with sporadic outbreaks of violence. The unity government was considerably volatile. The government lifted the curfew, French troops cracked down on lawlessness on the western side of the country, and a semblance of law and order was secured, albeit short-lived. Yet core problems of identity and citizenship, disarmament, and power sharing remained. Fresh fighting broke out soon after, followed by a trail of additional peace talks and broken promises. A total cease-fire was agreed on 1 May 2003, and an "End of the War" declaration issued on July 4. Both were broken, leading to the Accra, Ghana, round of talks and the signing, on 30 July 2004, of the Accra III Agreement. Yet again, September and October deadlines for legislative reform and rebel disarmament were not met by the parties. By 2004, a 10,000-strong UN peacekeeping force that included 4,000 French troops already in-country was deployed as part of the blueprint Linas-Marcoussis agreement to control the "zone of confidence" separating rebel-held north and government-controlled south. Still, tensions continued to escalate, and violence at an opposition rally in March 2004, later reported to have been planned, killed 120 people.

Gbagbo tried to crush the rebellion, but failed. Some experts on Côte d'Ivoire have linked Gbagbo to public statements to the effect that he never really accepted the Linas-Marcoussis agreement, but was forced to accept it because he lacked the military capacity to crush the rebellion. On 4 November 2004 the Côte d'Ivoire air force launched a campaign against rebel positions which shattered terms of the cease-fire agreement of 2003. Two days later a government aircraft bombed French barracks in Bouaké, killing nine French soldiers and one American civilian. The French brushed aside government claims that the attack was accidental, and launched a retaliation attack that decimated the small Côte d'Ivoire air force. This sparked several days of violent anti-French riots in Abidjan and elsewhere. On 15 November 2004 the UN Security Council placed Côte d'Ivoire under an immediate arms embargo and gave the government a month to get the peace process moving again. Ensuing talks sponsored by the African Union and mediated by South African president Thabo Mbeki culminated in the Pretoria Agreement, signed April 6, 2005 and a follow-up Pretoria II agreement in June 2005. The Pretoria agreements formally ended Côte d'Ivoire's state of war, and tackled sticky issues such as disarmament, demobilization, and reintegration (DDR); return of New Forces Ministers to government; legal issues surrounding national identity; establishment of an independent electoral commission; and re-affirmed legislative, elections, and disarmament requirements of the Linas-Marcoussis Accord. The legal issues surrounding identity are reported to have been resolved, on paper at least, through constitutional amendments and presidential decrees following Pretoria II. The major challenge remained implementation.

The former colonial master, France, has enjoyed a complex love-hate, and often self-conflicting relationship with the country. On the one hand France has provided military support for Gbagbo against the rebels. On the other hand analysts see French support within the 2003 accord for the rebel's uncompromising demand to change the Ivorian nationality legislation, as legitimizing the rebellion. The change included removing the concept of the ethnic identity (Ivoirité) that denied electoral and land-ownership rights to a substantial minority, particularly from the north. In November 2004 and early 2005 anti-French riots swept through the government-run south. The French retaliated, attacking and destroying Gbagbo's air force. Since the 2003 accord, the former colonial power has apparently withdrawn from negotiations.

The much-anticipated presidential elections scheduled for 30 October 2005, when President Laurent Gbagbo's mandate expired, were postponed in September. Disarmament initiatives agreed under the series of peace accords never materialized. On 14 October, the UN Security Council endorsed African Union proposals postponing the elections and allowed Gbagbo to remain in office for up to 12 more months. President Laurent Gbagbo accepted the UN resolution 1633 under which he would have to hand much of his power over to a new consensus prime minister. The prime minister was charged with broad responsibilities for security and defense, and was given the task of organizing credible elections by the end of October 2006.

Six weeks behind schedule because of bitter political bickering among the rebels and opposition parties, and at the third such attempt in one month, a high-powered African Union delegation consisting of Olusegun Obasanjo, Thabo Mbeki, and Niger's president Mamadou Tandja, finally announced the appointment of Charles Konan Banny, governor of West Africa's central bank, as interim prime minister on 5 December 2005. The appointment of Banny, who is seen as independent-minded and potentially neutral, was broadly welcomed by parties to the conflict. Even the New Forces rebels who had previously said that they would accept no one other than their own leader, Guillaume Soro express support for Banny. This appointment finally gave some hope for the war-torn country after more than three years of conflict. Côte d'Ivoire won strong endorsements from parties to the conflict, raising a new glimmer of hope for peace. Banny is said to have international standing and good relations with Gbagbo and Ivoirian opposition leaders, assets that diplomats hope will help him to turn his war-weary country around.

¹³GOVERNMENT

Under the constitution of 31 October 1960, as subsequently amended, executive power is exercised by a president, elected for a five-year term by direct universal suffrage (from age 18). The president, who appoints the Council of Ministers (cabinet), may initiate and veto legislation; the veto may be overruled by a two-thirds vote of the legislature. A 1980 constitutional amendment created the new post of vice president, to be elected with the president and to become head of state automatically in the case of vacancy by death, resignation, or "absolute hindrance"; the post was left vacant, however. A 1985 constitutional amendment eliminated it, making the president of the National Assembly the interim successor for 45-90 days in the event of a vacancy, and is tasked with organizing new elections in which the winner completes the

remainder of the deceased president's term. In January 2003, Seydou Diarra was appointed as transitional prime minister by President Gbagbo as part of the French-brokered peace plan to create a national government of reconciliation and unity, after civil war began in September 2002. A 41-member cabinet was agreed upon, which was to include 9 ministers from 3 rebel groups: the MPCI, MPIGO, and MPJ. As of December 2005, Banny remained the prime minister, pending yet another transitional premier to oversee transition to peace under a UN-sponsored one-year postponement of elections scheduled for 30 October 2005, and conduct of fresh elections by 30 October 2006. The president is currently the head of state and commander in chief of the armed forces with wide-sweeping powers, and selects the prime minister, who is the head of government. However, the UN Security Council resolution of October 2005 that endorsed postponement of 2005 elections for a year requires the president to hand over much of his powers, including military resources and organizing elections for a more powerful transitional prime minister.

The unicameral National Assembly consists of 225 members, elected by direct universal suffrage for a five-year term in the same year as the president. The country had a de facto one-party system until May 1990, when opposition parties were allowed. The post of prime minister was created after the November 1990 elections. Controversial electoral reforms were instituted in 1995, just prior to elections. The Pretoria Agreement of April 2005 provided for reorganization of the electoral commission. However, in late November 2005 a quarrel brewed over composition of the National Electoral Commission that will organize the polls expected in October 2006. The quarrel spilled into the courts where the Supreme Court nullified the election of its chairman on grounds that several members were unfairly excluded from the vote.

¹⁴POLITICAL PARTIES

From 1959 to 1990, the only political party in Côte d'Ivoire was the Democratic Party of Côte d'Ivoire (Parti Démocratique de la Côte d'Ivoire—PDCI), headed by President Félix Houphouët-Boigny. The PDCI developed from the Côte d'Ivoire section of the African Democratic Rally (Rassemblement Démocratique Africain), formed in 1946. In the 1959 elections, Houphouët-Boigny made it clear that no party that did not fully accept Côte d'Ivoire membership in the French Community would be tolerated. After the elections, the number of constituencies was reduced to four for the whole country, and later a single nationwide constituency was established, with a single list of candidates for the National Assembly. In 1980, members of the National Assembly were chosen in 147 separate districts; in 1985, they were chosen from 175 districts.

In May 1990, opposition parties were legalized and contested the 1990 elections. Among the two-dozen parties registered were the Ivoirian Popular Front (FPI), the Ivoirian Workers' Party (PIT), the Ivoirian Socialist Party (PSI), and the Ivoirian Human Rights League. In April 1994, some 19 parties formed a centerleft opposition alliance, the Groupement pour la Solidarité (GPS). Also formed in 1994 was the Rally of the Republicans (RDR), a coalition of defectors from the PDCI. The 1995 legislative elections resulted in a National Assembly constituted as follows: PDCI, 146 seats; RDR, 14; and FPI, 9. The year 2000 marked the first time in almost 40 years that the PDCI was not in power. The 10 December

2000 and 14 January 2001 parliamentary elections were boycotted by the RDR. The FPI won 96 of 225 seats; the PDCI took 94; the RDR won 5, although it boycotted the elections; the PIT won 4; the Union of Democrats of Côte d'Ivoire (UDCI) took 1 seat; the Movement of Future Forces (MFA) won 1 seat; and independents secured 22 seats. Two seats were vacant.

Elections scheduled for 30 October 2005 were postponed with UN endorsement. The Security Council resolution 1633 of 2005 requires transparent, free, and fair elections. The elections were scheduled to for 30 October 2006.

¹⁵LOCAL GOVERNMENT

Côte d'Ivoire is divided into 19 regions, 58 departments, and 196 communes, each headed by an elected mayor, plus the city of Abidjan with 10 mayors. A process of decentralization began in 1977, and has been regarded as the most thoroughgoing and effective in Francophone Africa. In the March 2001 local elections, the RDR gained control of the largest number of communes (64), followed by the PDCI (58), and the FPI (34). Thirty-eight went to independent candidates. In July 2002, the FPI and PDCI each won 18 of the 58 departments.

¹⁶JUDICIAL SYSTEM

The judicial system is based on the French civil law system and customary law. The Supreme Court heads the formal judicial system, which includes a Court of Appeals and lower courts. In rural areas, domestic and other local disputes are often handled through traditional village institutions in accordance with customary law, although the formal court system is increasingly displacing these traditional forms. A grand mediator, whose office is provided for in the constitution to bridge traditional and modern methods of dispute resolution, settles disputes that cannot be resolved solely by traditional means. Military courts only try military personnel. Persons convicted by a military court may petition the Supreme Court. An independent Constitutional Council composed of seven members appointed by the president handles such issues as candidate eligibility in presidential and legislative elections, announcement of final election results, conduct of referendums, and constitutionality of legislation.

The judiciary is independent of the legislative and executive branches in ordinary criminal cases. Under the constitution and in practice, however, the judiciary accedes to the executive on political and national security issues.

¹⁷ARMED FORCES

Côte d'Ivoire's armed forces numbered 17,050 active personnel in 2005, including the 1,350-member Presidential Guard. There were 6,500 in the Army, which included three infantry battalions, one armored battalion, and one artillery battalion. Equipment included 10 main battle tanks and five light tanks. There were 900 personnel in the Navy, which had two patrol/coastal vessels and a single amphibious landing ship tank. The air force had 700 personnel, including nine combat capable aircraft, seven of which were also used in a training capacity. There was also a paramili-

tary gendarmerie force of 7,600. The defense budget in 2005 totaled \$191 million.

¹⁸INTERNATIONAL COOPERATION

Côte d'Ivoire was admitted to UN membership on 20 September 1960 and is a member of ECA and several nonregional specialized agencies, as well as the WTO (1995). It belongs to the African Union and various other intergovernmental organizations, including the African Development Bank, the ACP Group, the Organization of the Islamic Conference (OIC), the New Partnership for Africa's Development (NEPAD), G-24, and G-77. Together with other countries of former French West Africa, it participates in the West African Customs Union, and it was the organizer of the Conseil d'Entente, which unites Benin, Niger, Togo, and Burkina Faso in a customs union. In May 1975, Côte d'Ivoire was one of the signatories to a treaty that created ECOWAS, an economic organization that includes both French- and English-speaking West African countries. Côte d'Ivoire joined the Community of Sahel and Saharan States (CENSAD) in 2004. It is an associate member of the European Union. Abidjan is the headquarters for the African Development Bank and houses the secretariat of the Conseil d'Entente and the West African office of the World Bank.

Côte d'Ivoire is part of the Nonaligned Movement and the Organization for the Prohibition of Chemical Weapons. The United Nations Operation in Côte d'Ivoire (UNOCI) was established in 2004 to facilitate implementation of peace agreements designed to calm political unrest within the country; 41 nations are a part of the mission. In environmental cooperation, Côte d'Ivoire is part of the Basel Convention, the Convention on Biological Diversity, Ramsar, CITES, the London Convention, International tropical timber Agreements, the Montréal Protocol, MARPOL, the Nuclear Test Ban Treaty, and the UN Conventions on the Law of the Sea, Climate Change, and Desertification.

¹⁹ECONOMY

Côte d'Ivoire's wealth rests essentially on the production of coffee, cocoa, cotton, and tropical woods, which account for over 40% of GDP and two-thirds of exports. It has become the largest cotton producer south of the Sahara and is also investing in rubber production, with the goal of joining Liberia as one of Africa's leading rubber producers. The nation is the world's fifth-largest producer of coffee and the world's largest producer of cocoa; bananas, palm oil, and pineapples are other products of importance. Industrial activity, consisting chiefly of processing industries, is well developed. Mining remains of limited significance, with diamonds and offshore oil the only important minerals produced.

For the first 15 years after independence, Côte d'Ivoire's economy expanded at a remarkable rate reaching the double digits. During the 1980s, however, Côte d'Ivoire began experiencing an economic slowdown because of falling export prices, rising import prices, and heavy debt-service costs as a result of borrowing during the boom years.

In January 1994 France devalued the CFA franc, cutting its value in half. Within days of the devaluation, marketplace fights became common as shoppers reacted to merchants' attempts to cut their losses by marking up the prices of existing stocks. The population was forced to stop buying expensive imports in favor of locally produced products, which put more money into the pockets

of local farmers and tradesmen. In addition, exports became more competitive, encouraging economic production. Despite the initial trauma, the devaluation ultimately led to average growth rates of 7% per year between 1995 and 1999. Although inflation initially shot up to 32% in 1994, it fell to 7.7% in 1995, and 2.5% in 2000. The postdevaluation boom waned in 1999, though, because of lower coffee, palm, rubber, and cocoa prices. The GDP growth rate in 2001 was estimated at -1%. Commodity prices, however, rebounded in 2001.

Due to the instability following the attempted coup that took place in 2002, and the resulting fighting, Côte d'Ivoire's economy suffered greatly, affecting everyone from business people to local artisans and farmers. Côte d'Ivoire's neighbors—including Burkina Faso and Mali—also felt the blow from the civil war.

The economy recovered slightly in 2004, with a GDP growth rate of 1.6% (as opposed to negative growth in 2002, and 2003, when the rate was -1.6% and -3.8% respectively). Inflation remains under control at around 3.3%. Although Côte d'Ivoire is one of the sub-Saharan countries with the highest economic potential, it remains mired in a political and military crisis. The situation has deteriorated in 2004 when the president's troops attacked and killed nine French peacekeeping forces.

²⁰INCOME

The US Central Intelligence Agency (CIA) reports that in 2005 Côte d'Ivoire's gross domestic product (GDP) was estimated at \$24.8 billion. The CIA defines GDP as the value of all final goods and services produced within a nation in a given year and computed on the basis of purchasing power parity (PPP) rather than value as measured on the basis of the rate of exchange based on current dollars. The per capita GDP was estimated at \$1,400. The annual growth rate of GDP was estimated at -1.5%. The average inflation rate in 2005 was 2%. It was estimated that agriculture accounted for 27.7% of GDP, industry 16.7%, and services 55.6%.

According to the World Bank, in 2003 remittances from citizens working abroad totaled \$141 million or about \$1 per capita and accounted for approximately 1.0% of GDP. Foreign aid receipts amounted to \$252 million or about \$15 per capita and accounted for approximately 1.9% of the gross national income (GNI).

The World Bank reports that in 2003 household consumption in Côte d'Ivoire (Ivory Coast) totaled \$9.46 billion or about \$56 per capita based on a GDP of \$14.0 billion, measured in current dollars rather than PPP. Household consumption includes expenditures of individuals, households, and nongovernmental organizations on goods and services, excluding purchases of dwellings. It was estimated that for the period 1990 to 2003 household consumption grew at an average annual rate of 2.7%. In 2001 it was estimated that approximately 30% of household consumption was spent on food, 4% on fuel, 1% on health care, and 18% on education. It was estimated that in 1995 about 37% of the population had incomes below the poverty line.

²¹LABOR

As of 2005, Côte d'Ivoire's workforce totaled an estimated 6.95 million, of which about 68% were engaged in agriculture. The unemployment rate in urban areas was estimated at 13% in 1998.

With the exception of the police and the military services, all citizens can form or join a union. All unions must be registered, a process that takes three months and which is routinely granted. Organized workers account for a very small segment of the workforce because most are involved in the informal sector or agriculture. As of 2005, about 1.5 million workers or 15% of the labor force in the formal economy are unionized. Collective bargaining is recognized as is the right to strike. However, before a strike can be initiated, a six day notification period must be given.

The law provides a 40-hour workweek for all except agricultural workers, for whom longer working hours are permitted. The legal minimum work age is 14 years, but this is only enforced in large companies and in the civil service. Many children work on farms and do menial jobs in the informal sector in urban areas. A government-set minimum wage varies from sector to sector, with the lowest wage being around \$73 per month in 2005, for the industrial sector. Construction workers have a slightly higher minimum wage rate. Foreign workers are generally employed in the informal economy where labor laws do not apply.

²²AGRICULTURE

Agriculture provides a living for about 46% of Ivoirians and accounts for about one-half of the country's sizable export earnings. Only 23% of the land is cultivated, but farming is intensive and efficiently organized. Most production is in the hands of small-holders, but there are numerous European-owned plantations, far more than in neighboring West African countries.

The main food crops (with their 2004 production in tons) are yams, 3,050,000; manioc, 1,500,000; rice, 1,150,000; plantains, 1,350,000; and corn, 910,000. Sweet potatoes, peanuts, and in the northern districts, millet, sorghum, and hungry rice (fonio) are also grown. Vegetable and melon production in 2004 amounted to 633,910 tons, consisting mostly of eggplant, fresh tomatoes, cabbage, okra, peppers, and shallots. The government sought during the 1970s to reduce or eliminate rice imports, but in 2004, 868,321 tons were imported. The economic decline during the 1980s coupled with high population growth has necessitated the modernization of agricultural production, with less dependence on coffee and cocoa. When cocoa and coffee prices were booming from the late 1960s until the early 1980s, the government profited by paying the farmers only a fraction of the money earned from the export of the crops.

However, they remain the principal cash crops and together provide about 45% of the country's export earnings. Côte d'Ivoire is Africa's leading producer of coffee, which is grown in the southern and central parts of the country, almost entirely on smallholdings. Coffee production reached a peak of 367,000 tons in 1981 and then declined because of drought and bush fires; in 2004 the total was only 159,769 tons. Cocoa production has increased markedly since the early 1970s; it is now the nation's leading cash crop, and Côte d'Ivoire is the world's leading producer, accounting for 37% of world production in 2004. Output rose from 379,000 tons in 1980 to 1,331,494 tons in 2004, in part because of the use of high-yield plants and improvement in planting methods and upkeep.

Banana production (252,423 tons in 2004) fluctuates from year to year because of climatic conditions; exports in 2004 were 227,225 tons. Production of pineapples in that year was 176,917 tons; palm oil, 292,278 tons; and palm kernels, 50,248 tons. Rubber plantations yielded 136,872 tons, and cotton production

reached 300,000 tons of seed cotton, and 152,000 tons of cotton fiber. Coconut production was 240,000 tons in 2004.

Six sugar complexes were established in the 1970s and early 1980s. These met domestic demand and provided an export surplus of over 60,000 tons of raw sugar in 1982, but the cost of production far exceeded the world market price and two complexes were converted to rice plantations. Production of sugarcane was about 930,000 tons in 2004.

²³ANIMAL HUSBANDRY

Much of the country lies within tsetse-infested areas, and cattle are therefore concentrated in the more northerly districts. In 2004 there were an estimated 1,460,000 head of cattle (compared with 383,000 in 1968), 1,192,000 goats, 1,523,000 sheep, and 342,700 hogs. There are 33 million chickens; 31,214 tons of eggs were produced in 2004. Milk production is small and there are no processing facilities so the milk is consumed fresh; production in 2004 was 25,912 tons.

In 2004, meat productions included (in tons): beef, 52,200; poultry, 69,300; pork, 11,760; and sheep and goat, 9,429. Nomadic production accounts for around half of cattle herds and is mainly undertaken by non-Ivoirian herders. Settled herders are concentrated in the dry north, mainly in Korhogo, Ferkessedougon, Bouna, Boundali, Odienne, and Dabakala. Sheep and goat rearing is a secondary activity for many herders. Pork production is periodically affected by African swine fever; potential increases are limited by the fact that Muslims account for 40% of the population.

²⁴FISHING

In 1964 a modern fishing wharf was opened at Abidjan, which is Africa's largest tuna fishing port, handling about 100,000 tons of tuna each year. There are fish hatcheries in Bouaké, Bamoro, and Korhogo. Commercial fishing for tuna is carried on in the Gulf of Guinea; sardines are also caught in quantity. The total catch was 71,841 tons in 2004, with commercial fishing accounting for 25%; artisanal fishing, 74%; and aquaculture, 1%.

²⁵FORESTRY

There are three types of forest in Côte d'Ivoire: rain forest, deciduous forest, and the secondary forest of the savanna region. Total forest area in 2000 was 7,117,000 hectares (17,586,000 acres); the natural rain forest constitutes the main forest area, as only 184,000 hectares (455,000 acres) are planted forests. In 1983, the government acknowledged that the nation's forest area, which totaled approximately 16 million hectares (40 million acres) at independence in 1960, had dwindled to about 4 million hectares (10 million acres). However, the deforestation rate still averaged 3.1% during 1990–2000. The lingering political instability since the outbreak of hostilities in 2002 has contributed to illegal logging and increased deforestation.

The forested area is divided into two zones, the Permanent Domain (PD) and the Rural Domain (RD). The PD consists of classified forests, national parks, and forest areas. This includes major forested areas made up of 231 classified forest areas, 9 national parks and 3 forest reserves, 7 semiclassified forests, and 51 unclassified forests. The total area of the national parks and reserves is 1,959,203 hectares (4,841,191 acres). Forest exploitation activities are prohibited in the classified forest areas, which cover an esti-

mated 4,196,000 hectares (10,368,000 acres). However, for maintenance purposes, limited logging is permitted occasionally in classified forests, which amounted to 148,271 cu m in 2003. These forests are spread throughout the country in three zones: 31.8% in the humid dense forest in the south, 30.5% in the semi-deciduous forests of central Côte d'Ivoire, and 33.7% in the savannah forests in the north. The RD, where logging is permitted, covers 66% of the total land area of Côte d'Ivoire. However, the effective area for forestry production is estimated at 2.9 million hectares (7.2 million acres).

In 2003, forest products accounted for \$269 million in export value, providing the third most important source of foreign revenue after cocoa and petroleum products. The major export markets were Italy, Spain, Germany, France, the Netherlands, the United Kingdom, India, Ireland, Senegal, and Morocco. The total 2003 roundwood harvest was 11,615,000 cu m (410,010,000 cu ft). Tropical hardwood production primarily consists of logs, 70%; lumber, 20%; and veneer and plywood, 10%. At one time, mahogany was the only wood exploited, but now more than 25 different types of wood are utilized commercially. The major species planted are teak, frake, framire, pine, samba, cedar, gmelina, niangon, and bete. The increasing scarcity of forest resources is adversely impacting value-added industries, leaving lumber and veneer production in a steady state of decline.

²⁶MINING

Minerals represented a minor component of the economy, of which petroleum was a leading industry. All mineral rights were vested in the state, the Ministère des Ressources Minières et Pétrolières was responsible for administering the sector, and prospecting and mining were subject to control of the state-owned Société d'Etat pour le Développment Minier de la Côte d'Ivoire (SODE-MI). Mineral commodities were estimated to account for 10% of the country's exports, excluding the value of smuggled gold and diamonds; the government was planning to implement a diamond certification scheme to respond to worldwide concerns over conflict diamonds. Diamond output in 2004 was estimated at 230,000 carats, unchanged from 2003, but down from the 306,500 carats produced in 2002. Although kimberlites were known to exist at Kanangone, Seguela, and Tortiya, diamonds were produced only from alluvial deposits at Tortiya and Seguela. Gold production in 2004 was 1,219 kg, compared to 1,313 Kg in 2003. The Agbaou gold permit's resources were more than 26,000 kg. A number of foreign companies had gold interests in Côte d'Ivoire, among them a French consortium that in 1991 began to exploit a mine estimated to contain 500,000 tons of gold ore with a content of 7 grams of gold per ton. Tantalite production was estimated at 400 kg in 2004. Côte d'Ivoire in 2004 also produced cement, columbite, gravel and crushed rock, and sand. The production of building materials was a leading industry in the country.

The country's total iron ore resource was estimated to be 3,000 million tons, with deposits at Monogaga, Mount Gao, Mount Klahoyo, Mount Nimba, Mount Segaye, Mount Tia, and Mount Tortro; poor infrastructure has hampered development of these resources. There has been recent interest in constructing a gas pipeline to service an iron ore pelletizing plant onsite, and the government has been actively pursuing a project to build a 500 km railway that would connect Mount Nimba and the San Pe-

dro port. Falconbridge Ltd. of Canada continued evaluation of its Touba-Biankouma license, whose laterite deposit of nickel and cobalt was estimated to be 292 million tons of ore at a grade of 1.46% nickel and 0.11% cobalt. Ilmenite fields containing an estimated 500,000 tons of the rare metal have been discovered near Grand Lahou. Copper, titanium, chromite, bauxite, and asphalt were among other known minerals not yet exploited commercially. In 2001, Côte d'Ivoire agreed with six West African countries to form a free-trade zone to expand economic and infrastructural development. Despite the 1999 military coup and continuing civil unrest in 2001, Côte d'Ivoire's 8,000 paved roads and two active ports made it attractive for business

²⁷ENERGY AND POWER

Côte d'Ivoire has become in recent years an important supplier of energy to the sub-Saharan region as a result of its reserves of natural gas, excess electrical generating capacity, and recent offshore finds of oil and natural gas.

Offshore oil was discovered in 1977, with production starting three years later. The bulk of the country's oil and gas wells, (86%), are situated in shallow marine areas, with another 7% located in deep offshore wells. Only 7% of the country's oil and gas wells are onshore. Estimates by the Oil and Gas Journal have placed the country's proven petroleum reserves at 100 million barrels, as of 1 January 2005. Production for 2004 was estimated at 35,541 barrels per day, with crude oil accounting for 35,000 barrels per day. However, recent finds and new production at several offshore fields and blocks may push the nation's proven reserves and output totals higher. For example, the Espoir field, which began producing in early 2002, is estimated to contain recoverable reserves of 93 million barrels of oil and 180 billion cubic feet of gas. Also, Block CI-40, which is jointly operated by Canadian Natural Resources, Svenska Petroleum and the state oil corporation, Société Nationale d'Opérations Pétrolières de la Côte d'Ivoire (Petroci), and which lies 5 miles to the south of the Espoir field, is estimated to have recoverable oil reserves of 200 million barrels. In Block CI-112, located off Côte d'Ivoire's western coast, is estimated by Vanco Energy Company to contain 2.7 billion barrels of oil in the block's San Pedro ridge and in other deposits.

Although natural gas was initially discovered in Côte d'Ivoire in the 1980s, it has only been recently developed As of 1 January 2005, the country is estimated to have of natural gas reserves of 1.00 trillion cu ft. In 2003, natural gas output and domestic consumption were each estimated at 46 billion cu ft.

Côte d'Ivoire's oil and gas industry is managed by Petroci. Founded in 1975, Petroci was restructured in 1998 into a holding company, Petroci Holding, with three subsidiaries: Petroci Exploration-Production which handles upstream gas and oil activities; Petroci Gaz, which is responsible for the natural gas sector; and Petroci Industries-Services which manages all other related services. Petroci Holding manages the three subsidiaries as well as the country's holdings in the gas and oil sectors.

Côte d'Ivoire uses hydroelectric and thermal generating facilities to provide all of its electrical power. As of 1 January 2002, the country's generating capacity stood at an estimated 0.90 million kW. Although hydropower accounts for around two-thirds of its generating capacity, it accounts for less than half of the power generated. In 2002, an estimated 4.8 billion kWh of electric power

was generated, of which 38% was hydroelectric and 62% thermal. Gas powered stations alone generated more than half of the total power produced The use of natural gas fueled power stations has also made Côte d'Ivoire into an exporter of electricity. In 2002, exports of electricity to neighboring countries totaled 1.6 billion kWh. Benin, Ghana, Burkina Faso, Mali, and Togo are among the countries connected to Côte d'Ivoire's power grid. Domestic consumption of electric power in 2002 is reported to total 3.109 billion kWh. Compangnie Ivoirienne d'Electriciti (CIE) is the sole supplier of power, and manages, not only the government-owned generating plants, but also the transmission and distribution of power. Although official estimates place the percentage of people living in urban areas that have access to electricity at 77%, less than 15% of those living in rural areas have such access. Rural electrification has become a major priority with the government.

²⁸INDUSTRY

Côte d'Ivoire's industrial activity is substantial by African standards. It accounted for 29% of GDP in 2000. The development of processing industries, especially in the Abidjan region, has been significant. Bouaké has become a large industrial center, and numerous thriving industries have been built up in the forest zone of the southern coastal region. These include palm oil mills, soap factories, a flour mill, fruit canning factories, a tuna canning factory, breweries, beer and soft drink plants, rubber processing plants, sugar mills, cotton ginning plants, and coffee- and cocoabean processing plants. The chemical and lubricant industries are also significant. In 1998, industrial GDP grew 12% with increased capacity utilization and plant expansion and renovation. Exports of light manufactured goods had increased by 2002.

The lumber industry, producing largely for export, included plywood factories and numerous sawmills. The construction materials industry, comprised of brick works, quarries, and cement plants, experienced an approximate 25% growth rate from 1996 to 1999. The Abidjan airport was completely renovated in 2001, and there are plans to expand the Port of Abidjan.

Recoverable oil reserves in the country amount to 100 million barrels. Petroleum products account for more than 11% of export earnings. The oil refinery at Abidjan produces enough refined petroleum products for the country to be self-sufficient in them. Côte d'Ivoire is known more as an oil-refining country than an oil-producing one. The Abidjan refinery was scheduled for privatization by 2000. Recoverable gas reserves amount to 1.1 trillion cubic feet (Tcf), and the country is destined to become a gas exporter.

Cotton production is expanding in the north of the country, and a thriving textile industry has developed around it, including such activities as ginning, spinning, weaving, and printing.

The civil war that began in 2002 inhibited growth in all sectors, from large industry in Abidjan to small artisan work. Fighting prevented raw materials from the north of the country to make their way to businesses and ports in the south.

In 2004, industry made up 19.4% of the economy, agriculture, 27.8%, and services, 52.8%. Most (68%) of the 6.7 million laborable population was employed by the agricultural sector. Côte d'Ivoire continues to be one of the most industrialized sub-Saharan countries, but the precarious political situation prevents the country from exploiting this position fully.

Principal Trading Partners - Côte d'Ivoire (2003)

(In millions of US dollars)

Country	Exports	Imports	Balance
World	5,493.4	3,536.3	1,957.1
France-Monaco	1,047.0	1,152.6	-105.6
Netherlands	974.3	117.2	857.1
United States	389.3	114.1	275.2
Spain	309.5	82.8	226.7
Italy-San Marino-Holy See	188.4	111.3	77.1
United Kingdom	169.1	247.6	-78.5
Nigeria	164.4	509.8	-345.4
Belgium	147.1	80.2	66.9
Equatorial Guinea	130.9		130.9
Ghana	124.4		124.4

(...) data not available or not significant.

SOURCE: 2003 International Trade Statistics Yearbook, New York: United Nations, 2004.

²⁹SCIENCE AND TECHNOLOGY

Scientific institutes in Côte d'Ivoire conduct research in such fields as tropical forestry, livestock and veterinary medicine, cotton and tropical textiles, coffee, cocoa, oils, rubber, savanna food crops, and citrus fruits. The French Institute of Scientific Research for Cooperative Development, founded in 1946, has a center in Abidjan and extensions in Bouaké and Man. The National University of Côte d'Ivoire in Abidjan includes faculties of sciences, medicine, and pharmacy; and an institute of renewable energy. A technical school in Bingerville offers training in electrical engineering, and a teachers' training college at Yamoussoukro includes schools of industrial technology and engineering. In 1987–97, science and engineering students accounted for 31% of college and university enrollments.

In 2002, high technology exports were valued at \$27 million, accounting for 3% of the country's manufactured exports.

³⁰DOMESTIC TRADE

European firms play an important part in the economy, and the French and Lebanese population has a strong influence in importing and marketing decisions. They buy and export lumber, coffee, cocoa, and palm oil products and import capital and consumer goods. Most European firms have their headquarters in Abidjan; many are also represented in Bouaké. In Abidjan and Bouaké there are specialty shops in such lines as dry goods, foodstuffs, hardware, electrical appliances, and consumer electronics. In the smaller towns of the interior, bazaars and individual merchants and peddlers deal in locally grown products and a few imported items.

Domestic trade is generally on a cash basis, but in the countryside, bartering is common. Many shopkeepers extend credit to farmers until the end of the harvest season. Major credit cards are not generally accepted. Installment purchase has been introduced for automobiles and major appliances. Prices and profit margins are regulated by the government for basic food products, many imported goods, and certain services.

Business hours are generally from 8 AM to noon and from 3 to 6 PM, Monday through Friday, and some businesses are open on

Saturday. Banks are normally open on weekdays from 8 to 11:30 AM and 2:30 to 4:30 PM. Many businesses close during the month of August for vacation.

³¹FOREIGN TRADE

Côte d'Ivoire has generally enjoyed a positive trade balance since independence. Cocoa is Côte d'Ivoire's largest export commodity (28%), cornering over a quarter of the world's exports in the market (26%). The country also exports wood (7.5%), coffee (8.4%), fruits and nuts (4.7%), fish (3.6%), and cotton (4.1%). Côte d'Ivoire's exports go to France, the Netherlands, and the United States.

In 2004, exports reached \$5.1 billion (FOB—free on board), while imports grew to \$3.4 billion (FOB). The bulk of exports went to the United States (11.6%), the Netherlands (10.3%), France (9.5%), Italy (5.5%), Belgium (4.7%), and Germany (4.7%). Imports included fuel, capital equipment, and foodstuffs, and mainly came from France (24.3%), Nigeria (19.2%), and the United Kingdom (4%).

³²BALANCE OF PAYMENTS

Côte d'Ivoire's exports have diversified over the years, ranging from a reliance on cocoa, coffee, and other tropical agricultural products, to new growth in exports of light manufactured goods, petroleum products, and electricity. The success of these exports has led to a positive foreign trade balance. The country, however, has external debt service arrears in the amount of \$415 million (2001). Total external debt stands at around \$11 billion, approximately the same amount as annual GDP, or more than three times annual export earnings. The country also has internal debt service payments of over \$2 billion, or approximately 18% of GDP.

The US Central Intelligence Agency (CIA) reported that in 2001 the purchasing power parity of Côte d'Ivoire's exports was \$3.6

(In millions of US dollars)			
Current Account			352.8
Balance on goods		2,524.0	
Imports	-3,320.0		
Exports	5,844.1		
Balance on services		-1,015.2	
Balance on income		-687.1	
Current transfers		-468.9	
Capital Account			5.
Financial Account			-1,099.2
Direct investment abroad			
Direct investment in Cote d'Ivoir	e (Ivory Coast)	179.9	
Portfolio investment assets	•	-35.0	
Portfolio investment liabilities		52.1	
Financial derivatives			
Other investment assets		-413.0	
Other investment liabilities		-883.1	
Net Errors and Omissions			-17.1
Reserves and Related Items			757.9
() data not available or not signifi			

billion while imports totaled \$2.4 billion resulting in a trade surplus of \$1.2 billion.

The International Monetary Fund (IMF) reported that in 2001 Côte d'Ivoire had exports of goods totaling \$3.95 billion and imports totaling \$2.41 billion. The services credit totaled \$487 million and debit \$1.23 billion.

Exports of goods and services reached \$6.9 billion (FOB—free on board) in 2004, up from \$5.8 billion (FOB) in 2003. Imports grew from \$3.2 billion in 2003, to \$4.2 billion in 2004. The resource balance was consequently positive in both years, hovering at around \$2.6 billion. The current account balance was also positive, slightly improving from \$295 million in 2003, to \$303 million in 2004. Foreign exchange reserves (excluding gold) grew to \$1.7 billion in 2004, covering almost five months of imports.

³³BANKING AND SECURITIES

Côte d'Ivoire is a part of the Communaute Financiere Africaine, in particular, the Union Economique et Monetaire de l'Afrique de l'Ouest (UEMOA). The central bank for all UEMOA members is the Banque Centrale des Etats de l'Afrique de l'Ouest (BCEAO) in Dakar. CFA francs (Communauté Financière Africaine francs), are guaranteed by France at a rate of 100:1 without limitation. There are 15 commercial banks in Côte d'Ivoire. These include SGBCI, BIAO, BOCICI, SIB, Citibank, Paribas, BHCI, Ecobank, Bank of Africa, and HSBC Equator Bank. The African Development Bank is headquartered in Abidjan.

In late 1996, the Banque internationale pour le commerce et l'industrie de la Côte d'Ivoire (BICICI) forecast growth of 7.3% for 1996. Banking activity had followed the improving national economic environment. BICICI expected credit in the economy to rise by 4.3% in 1996, and money supply by 20%, marked by further substantial growth in household savings.

Public credit institutions provide credit to farmers and agricultural cooperatives, mortgages and personal loans, real estate financing, and loans to small industries. The Ivoirian Industrial Development Bank was inaugurated in 1965 to provide medium- and long-term credit for industrial projects. The National Agricultural Development Bank, created in 1968, extends loans to the agricultural community. The National Bank for Savings and Credit is the state savings institution.

The International Monetary Fund reports that in 2001, currency and demand deposits—an aggregate commonly known as M1—were equal to \$1.8 billion. In that same year, M2—an aggregate equal to M1 plus savings deposits, small time deposits, and money market mutual funds—was \$2.5 billion. The money market rate, the rate at which financial institutions lend to one another in the short term, was 4.95%. The discount rate, the interest rate at which the central bank lends to financial institutions in the short term, was 6.5%.

As of 2004, a total of 39 companies were listed on the West African Stock Exchange. Total market capitalization as of that year was \$2.083 billion. As of that same year, the BRVM Composite Index rose 17.1% from the previous year to 87.6.

³⁴INSURANCE

There were over 30 insurance companies in Abidjan in 1999. Domestic companies accounted for almost 80% of the business. Third-party motor liability insurance is compulsory. In 2002, all

direct premiums written totaled \$162 million, of which nonlife premiums accounted for \$109 million. In 2000 (the latest year for which data was available), AXA was the country's top nonlife insurer, with \$16.5 million of nonlife premiums written. In that same year, Groupama Vie was the leading life insurer, with \$14.2 million in gross premiums written.

35 PUBLIC FINANCE

In the first quarter of 1999, the government admitted to a budget shortfall of \$125 million, which it explained as a loss of import duties and tax and customs fraud. The government has been accused repeatedly of corrupt practices and mismanagement of public revenues, including extra-budgetary spending. The government began a privatization program in 1990 that had succeeded in selling 56 out of 60 chosen national enterprises by 1999.

The US Central Intelligence Agency (CIA) estimated that in 2005 Côte d'Ivoire's central government took in revenues of approximately \$2.4 billion and had expenditures of \$2.8 billion. Revenues minus expenditures totaled approximately -\$396 million. Public debt in 2005 amounted to 70.4% of GDP. Total external debt was \$13.26 billion.

The International Monetary Fund (IMF) reported that in 2001, the most recent year for which it had data, central government revenues were CFA Fr1,375.3 billion and expenditures were CFA Fr1,297.3 billion. The value of revenues US dollars was us\$2 million, based on a official exchange rate for 2001 of us\$1 = CFA Fr711.98 as reported by the IMF.

³⁶TAXATION

From the end of May 2001, as some order was restored after the coup attempt in January, the government began instituting and planning reforms in tax structure and tax administration under the guidance of the IMF and the World Bank. The government wrote off tax arrears from prior to 1992 amounting to about €460 million. Most domestic state revenues come from indirect taxes

(In billions of CFA francs, central governmen	t figures)	
Revenue and Grants	1,375.3	100.0%
Tax revenue	1,172.8	85.3%
Social contributions	114.2	8.3%
Grants	40.3	2.9%
Other revenue	48	3.5%
Expenditures	1,297.3	100.0%
General public services	***	
Defense		
Public order and safety		
Economic affairs		
Environmental protection		
Housing and community amenities		
Health		
Recreational, culture, and religion		
Education		
Social protection		

on imports and exports, and on consumer products, and from business taxes. In 2002 the minimum 5% customs duty on all imports was extended.

The Côte d'Ivoire divides income into five categories according to its source-industrial and commercial profits, salaries and wages, marketable securities, land, and noncommercial profits. Each type is subject to its own specific tax. Individuals are taxed on their total income from all categories under the progressive Gen. Income Tax (IGR), which takes into account the number and type of persons in the taxpayer's household.

Companies pay a tax for Industrial and Commercial Benefits (BIC) at a rate of 35% of profits, with a 0.5% minimum rate on turnover. Water, oil, and electricity producers are subject to a minimum 0.1% rate. Individually-owned companies pay 25%. The tax on capital gains is included in the corporate tax. The New Code for Investments of 1995 offers programs of tax holidays, exemptions and reductions as incentives for foreign investment. Subsidiaries of foreign corporations are subject to withholding tax of 12% (18% if the profit is exempt from corporate tax). The withholding tax on income from royalties is 20% and from interest, 18%. Dividends to nonresidents are subject to 18% withholding, but this may be reduced to 10% or 12%. All withholding taxes may be reduced or eliminated by the terms of bilateral double-taxation prevention agreements. The Côte d'Ivoire has double-tax treaties with about 20 countries, the United States not included among them. There is a real estate tax and a tax on capital gains from securities. Otherwise capital and capital gains are not taxed.

The main indirect tax is the value-added tax (VAT), which, as of 2 July 2001, was set at the unified rate of 20% with the abolition of the reduced rate of 11%. Supplies to ships and aircraft are exempt from VAT. Also levied is a tax on service provided (TSP) of 10% on certain financial and other services, a business franchise tax, a petroleum products tax, a tax on automobiles (50%-100%).

³⁷CUSTOMS AND DUTIES

A fiscal import duty, applied to all incoming goods regardless of origin, serves primarily as a source of revenue. A customs duty is levied on all goods coming from places other than franc zone countries. Combined, they equal a maximum of 35%. Products from franc zone countries, especially France, receive preferential customs treatment. An excise tax is levied on alcoholic beverages and tobacco; export duties and taxes are imposed on specified commodities. There is also a 20% value-added tax (VAT), and a 2.6 % statistical tax that must be paid on all declarations. All imports valued at more than CFA Fr1 million need licenses, which are issued on a quota basis. Bilateral customs agreements have been concluded with Burkina Faso, Niger, Benin, and some other countries. A 1997 agreement with UEMOA countries established a reduction of 60% customs duties manufactured and marketed in the zone.

³⁸FOREIGN INVESTMENT

Foreign (that is, non-French) investment was negligible until the issuance of the 1959 investment code, which eliminated all special privileges for French companies. A new investment code was adopted in 1984. To finance national investment, all businesses had to lend 10% of their profits to the government, but this loan was rebated if they reinvested twice that sum in government-approved

industries. Investment incentives included tax holidays, export bonuses, duty-free imports of equipment and machinery, free repatriation of capital and profits, and tax stabilization clauses. The 1984 code was particularly intended to help small- and medium-sized enterprises, with greater incentives for firms locating outside the Abidjan area.

The New Investment Code of 1995 modified the code of 1984 to further encourage private sector investment for larger enterprises. Incentive packages were particularly aimed at attracting foreign investment in the petroleum, telecommunications, and mining sectors, which were being privatized. As a venue for foreign direct investment, Côte d'Ivoire had in its favor a well-developed infrastructure by third world standards (two ports with inland rail linkages, paved roads, advanced telecommunications facilities), a release from overwhelming external debt through the Paris Club and the HIPC (Highly Indebted Poor Countries) initiative of the IMF and World Bank, and, most famously, a long record of political stability. This last was broken in the coup of 1999, a popular uprising in 2000, and a troop mutiny in March 2002.

Annual foreign direct investment (FDI) inflow fell over 43% between 1997 and 2000–2001—from about \$450 million in 1997 to an average of about \$256 million in 2000 and 2001. The political turmoil has created uncertainty in the private sector, which due to recent privatizations has delayed planned infrastructure improvements in the railroads, the petroleum sector, telecommunications, and electricity and water supply.

FDI has come primarily from France, which is the source of 55–60% of accumulated FDI stock. FDI flows account for 40–45% of total capital in Ivorian firms, about 25% of which is French. Other important sources of FDI include the United States (8.4% in 1997), United Kingdom (7.3%), and Benelux countries (4.6%)

The economic downturn registered in 2004 has depleted the government's cash flow, reduced the tax base, and increased the country's debt. The political turmoil that followed towards the end of that same year has seriously deteriorated the business climate and has scared away potential foreign investors.

³⁹ECONOMIC DEVELOPMENT

Since independence, Côte d'Ivoire has engaged in an economic program aimed at ending its reliance on outside assistance and at achieving self-sustained growth. Its economy has remained one of the most developed on the African continent, and its religious, ethnic, and political stability was a model for other African nations. Under current conditions, however, the Côte d'Ivoire economy will remain highly vulnerable to commodity price variations and dependent upon outside assistance into the foreseeable future, a future mortgaged by its earlier levels of borrowing. Increased efforts to liberalize the economy by privatizing state-owned companies have also helped to improve economic performance, as has increased capital investment. The country's debt in 2000 was approximately \$13 billion. Côte d'Ivoire hoped to become classified as a "newly industrializing country" by the year 2025. In September 2002 mutineering soldiers attempted a coup, however, and the country was divided into government-controlled and rebel-held areas. After a cease-fire was declared in January 2003 and a government of national unity was formed, President Gbagbo declared

on 4 July 2003 that the civil war was over, and there were hopes that the disrupted economy would return to a state of stability.

In March 2002, Côte d'Ivoire negotiated a three-year \$366 million Poverty Reduction and Growth Facility Arrangement with the International Monetary Fund (IMF) to support the government's economic program.

Although it is one of countries with the highest potential in sub-Saharan Africa, Côte d'Ivoire remains a country divided in two, with a fragile political situation and a lot of social tension. The co-coa industry, although largely under government control, has suffered indirectly from this conflict and prospects for the 2005–06 crop are dim. Other sectors suffered permanent damages, notably the tourism sector and the goods hauling one (with much of the trade lost to neighboring Ghana and Togo).

⁴⁰SOCIAL DEVELOPMENT

The social insurance system covers all employed persons and there is a special program for civil servants. Contributions from employers and employees finance the system, and the retirement age is set at 55 years. Employed women are entitled to a maternity benefit equal to 100% of the person's last earnings for a total of 14 weeks. Work injury insurance is funded by employers at varying rates depending on the degree of risk in the job. A family allowance is available to all workers with children and there is also a birth grant and a maternity allowance.

Women play a subordinate role in society even though the constitution prohibits sex discrimination. Domestic abuse occurs frequently and is generally not reported due to the shame it brings upon the family. Women are often forced into marriage, and inheritance practices favor men. Women's advocacy groups are addressing the indifference of authorities to female victims of violent crimes. Female circumcision, also known as female genital mutilation, is illegal, but is still practiced in many areas of the country. The government took action against statutory rape of school girls by teachers, in part to combat low rates of enrollment due to teen pregnancies.

Security forces commit widespread abuses, including killings and arbitrary arrest and detention. Journalists are regularly beaten and harassed. The government restricts the freedom of press, assembly, speech, and movement.

⁴¹HEALTH

The public medical services are more important than the small number of private physicians and clinics. In 2004, there were an estimated 9 physicians, 31 nurses, and 15 midwives per 100,000 people. About 77% of the population had access to safe water in 2000. Total health care expenditures were estimated at 3.7% of GDP.

Malaria, yellow fever, sleeping sickness, yaws, leprosy, trachoma, and meningitis are endemic. A broad program was set up in 1961 to control these and other diseases; compulsory vaccination against smallpox and yellow fever was instituted, efforts by mobile health units to track down cases and provide treatment were intensified, and general health measures were tightened both within the country and at the borders. In 1999, the country immunized children up to one year old as follows: diphtheria, pertussis,

and tetanus, 62%, and measles, 62%. Malnutrition affected 24% of children under five years old.

The HIV/AIDS prevalence was 0.60 per 100 adults in 2003. As of 2004, there were approximately 570,000 people living with HIV/AIDS in the country. There were an estimated 47,000 deaths from AIDS in 2003.

The high incidence of HIV/AIDS is attributed to a lack of HIV education programs.

Approximately 60% of females underwent female genital mutilation. The birth rate in 1999 was 41.8 per 1,000. The infant mortality rate in 2005 was 90.83 per 1,000 live births, and 14% of all births were classified as low weight. In 2005, average life expectancy in Côte d'Ivoire was estimated at 48.62.

⁴²HOUSING

Housing remains an issue of major concern in Côte d'Ivoire, particularly in Abidjan, which has been the focus of continued migration from rural areas. Extensive slum clearance has been carried out in the former capital, but shantytowns still persist on the outskirts. About 70% of the housing in Abidjan are *habitats de cour*. These consist of a series of connected living units with shared outbuildings for kitchen and sanitation services. There is generally a shared courtyard as well. It has been estimated that about 60% of the residents in Abidjan live in slum settlements. Police officers, soldiers, customs officials, top-level bureaucrats, and foreign salaried government employees receive free housing.

According to the latest available figures, the housing stock totaled nearly two million units, with about six people per dwelling. In 1990, only about 49% of the total population had access to improved sanitation systems; 65% had access to improved water systems.

⁴³EDUCATION

Education is free at all levels. Primary education lasts for six years and secondary for seven years (four years of lower secondary followed by three years of upper secondary). Secondary students might choose a seven-year technical program instead of general studies.

Primary school enrollment in 2003 was estimated at about 61% of age-eligible students; 67% for boys and 54% for girls. In 2001, secondary school enrollment was about 19% of age-eligible students; 24% for boys and 14% for girls. It is estimated that about 51% of all students complete their primary education. The student-to-teacher ratio for primary school was at about 11:1 in 2003. The ratio for secondary school was about 36:1 in 1995.

In 1996, the National University of Côte d'Ivoire split into three separate universities: the Université de Cocody, the Université d'Abobo-Adjamé, and the Université de Bouaké. There are other universities and institutions offering a variety of higher education programs. In 1998, there were about 97,000 students enrolled in some type of higher education program. The adult literacy rate for 2004 was estimated at about 48.1%, with 60.1% for men and 38.2% for women.

As of 2003, public expenditure on education was estimated at 4.6% of GDP, or 21.5% of total government expenditures.

⁴⁴LIBRARIES AND MUSEUMS

The National Library, in Abidjan, was created in 1968 from the former library of the French Institute of Black Africa and has a primarily scientific collection; in 2002, it contained over 75,000 volumes. The library of the African Development Bank at Abidjan, was founded in 1970, and has 40,000 volumes. A Public Information Center of the World Bank is also located in Abidjan. Abidjan has a municipal library with 50,000 volumes, the National University library with 95,000 volumes, and several small research libraries. The French Cultural Center holds 43,000 volumes.

The Museum of Côte d'Ivoire in Abidjan features ethnological, sociological, artistic, and scientific exhibits. The Native Costume Museum was founded in 1981 in Grand Bassam. Regional museums are located in Bondoukou, Bingerville, Abengourou, Bonova, Duekoue, and Vavova. A general interest museum was founded in 1992 in Korhogo.

⁴⁵MEDIA

Telephone and telegraph services are government owned. In 2003, there were an estimated 14 mainline telephones for every 1,000 people; about 3,400 people were on a waiting list for telephone service installation. The same year, there were approximately 77 mobile phones in use for every 1,000 people.

All news media are owned or controlled by the government or the ruling PDCI. In 2002, daily newspapers included the Frenchlanguage daily *Fraternité Matin*, with a circulation of 80,000; *Ivoir'Soir* (50,000); *Le Jour* (16,000); and *La Voie*.

The government also controls radio and television broadcasting. Radio broadcasts are in French, English, and indigenous languages; television is in French only. Some international broadcasts are available, but transmission of some programming has been disrupted by the government in the past. In 1998, there were 2 AM and 9 FM radio stations, with 14 television stations reported in 1999. In 2003, there were an estimated 185 radios and 61 television sets for every 1,000 people. The same year, there were 9.3 personal computers for every 1,000 people and 14 of every 1,000 people had access to the Internet. There were three secure Internet servers in the country in 2004.

Though the constitution provides for free expression and a free press, the government is said to impose significant restrictions on print and electronic media.

⁴⁶ORGANIZATIONS

Chambers of commerce, industry, and agriculture have their head-quarters in Abidjan, including the National Federation of Industry of Côte d'Ivoire. The International Labour Organization Regional Office for Africa is also in Abidjan. There are a number of employers' associations and agricultural producers' cooperatives. Some multinational trade and professional organizations are based in the country, including the Inter-African Coffee Organization and the African Union of Sports Medicine. A consumer cooperative also functions.

The African Music Rostrum, also based in Abidjan, is a multinational cultural organization to promote African musical arts.

Côte d'Ivoire has many clubs devoted to various sports. There are at least three scouting organizations and several other youth organizations are active, many of which are related to religious organizations.

Amnesty International has chapters within the country. There are also national chapters of the Red Cross Society, Caritas, UNICEF, the Society of St. Vincent De Paul, and Habitat for Humanity.

⁴⁷TOURISM, TRAVEL, AND RECREATION

Due to political unrest, the small tourism industry has declined since 2002. Fine beaches, specially built tourist villages, and photo safaris through the wildlife preserves are the principal attractions.

Passports are required, but visas are not for stays of up to 90 days. A vaccination certificate for yellow fever is needed from all foreign visitors.

In 2005, the US Department of State estimated the cost of staying in Abidjan at \$241 per day, and in Yamoussoukro, \$218.

⁴⁸FAMOUS IVOIRIANS

Queen Abla Pokou (b.1720), the legendary heroine of the Baoulé people, led them to Côte d'Ivoire from the territory that is now Ghana. Félix Houphouët-Boigny (1905–1993) was the first African to be a French Cabinet minister (1956–69); he was elected as Côte d'Ivoire's first president in 1960 and was continually reelected until his death. Henri Konan-Bédié (b.1933) became president in 1993, a post he held until his ouster in a military coup in 2000 led by Robert Guéï. Laurent Koudou Gbagbo (b.1945) defeated Guéï in presidential elections held later in 2000. The nation's outstanding literary figure, Bernard Binlin Dadié (b.1916), is known abroad for several volumes of poetry and a novel; he has held many government posts, including minister of cultural affairs from 1977–86.

⁴⁹DEPENDENCIES

Côte d'Ivoire has no territories or colonies.

⁵⁰BIBLIOGRAPHY

Dun and Bradstreet's Export Guide to Côte d'Ivoire. Parsippany, N.J.: Dun and Bradstreet, 1999.

Kamoche, Ken M. (ed.). *Managing Human Resources in Africa*. New York: Routledge, 2004.

Mundt, Robert J. *Historical Dictionary of the Ivory Coast (Côte d'Ivoire*). 2nd ed. Metuchen, N.J.: Scarecrow Press, 1995.

——. Historical Dictionary of the Ivory Coast (Côte d'Ivoire). Boulder, Colo.: netLibrary, Inc., 2000.

Rapley, John. *Ivoirien Capitalism: African Entrepreneurs in Côte d'Ivoire*. Boulder, Colo.: L. Rienner Publishers, 1993.

Schneider, Hartmut. *Adjustment and Equity in Côte d'Ivoire*. Paris: Development Centre of the Organisation for Economic Cooperation and Development, 1992.

Sheehan, Patricia. *Côte d'Ivoire = Ivory Coast*. New York: Marshall Cavendish, 2000. [Juvenile]

Zeilig, Leo and David Seddon. *A Political and Economic Dictionary of Africa*. Philadelphia: Routledge/Taylor and Francis, 2005.





DJIBOUTI

Republic of Djibouti République de Djibouti Jumhouriyya Djibouti

CAPITAL: Djibouti

FLAG: A white triangle, with a five-pointed red star within, extends from the hoist; the remaining area has a broad light blue band over a broad light green band.

ANTHEM: No information available.

MONETARY UNIT: The Djibouti franc (DFr) of 100 centimes is the national currency. There are coins of 1, 2, 5, 10, 20, 50, 100, and 500 Djibouti francs, and notes of 500, 1000, 5000, and 10,000 Djibouti francs. DFr1 = 0.00563 (or 1 = 0.00563 (or 1 = 0.00563) as of 2004.

WEIGHTS AND MEASURES: The metric system is in use.

HOLIDAYS: New Year's Day, 1 January; Labor Day, 1 May; Independence Day, 27 June; Christmas Day, 25 December. Movable religious holidays are Milad an-Nabi, Laylat al-Miraj, 'Id al-Fitr, 'Id al-'Adha', and Muslim New Year (1st of Muharram).

TIME: 3 PM = noon GMT.

¹LOCATION, SIZE, AND EXTENT

Djibouti (formerly known as French Somaliland and then as the Territory of the Afars and the Issas) is situated on the east coast of Africa along the Bab al-Mandab, the strait that links the Red Sea with the Gulf of Aden. It is bordered by Eritrea to the N, Ethiopia N, W, and S, by Somalia on the SE, and by the Bab al-Mandab, Gulf of Tadjoura, and Gulf of Aden on the E. Djibouti encompasses approximately 22,000 sq km (8,494 sq mi) and has a total boundary length of 830 km (516 mi), which includes a coastline of 314 km (195 mi). Comparatively, the area occupied by Djibouti is slightly smaller than the state of Massachusetts.

Djibouti's capital city, Djibouti, is located in the eastern part of the country.

²TOPOGRAPHY

Originally formed by volcanic action that accompanied the uplifting and faulting of the East African shield and the Rift Valley system, Djibouti consists of a series of high, arid tablelands surrounding faults, within which are low plains. Many areas exhibit thick layers of lava flow. There are three principal regions: the coastal plain, less than 200 m (656 ft) above sea level; the mountains, averaging about 1,000 m (3,300 ft) above sea level; and the plateau behind the mountains, rising 300–1,500 m (984–4,921 ft). The highest point, Mt. Moussa Ali, rises to 2,028 m (6,654 ft) on the northern frontier. The saline Lake Assal, at 155 m (509 ft) below sea level, is the lowest point in Africa and the second-lowest in the world.

In general, the terrain is bare, dry, desolate, and marked by sharp cliffs, deep ravines, burning sands, and thorny shrubs. There is very little groundwater except in an area along the southern border with Somalia, and Djibouti is dependent on saline subterranean aquifers. Located above the meeting point of the Ara-

bian and African tectonic plates, low magnitude earthquakes are common.

³CLIMATE

The climate is torrid, and rainfall is sparse and erratic. During the hot season, from May to September, daytime temperatures in the capital average 31°C (87°F) and the northeastern monsoon blows. During the warm season, from October to April, average daytime temperatures moderate to 37°C (99°F). Humidity is high all year, but annual rainfall averages less than 13 cm (5 in).

⁴FLORA AND FAUNA

Over 90% of the land in Djibouti is desert. On Mt. Goda, near Tadjoura, there are rare giant juniper trees, acacias, and wild olive trees. However, most of the vegetation is typical of the desert and semidesert, consisting of thorn scrubs and palm trees.

In its animal reserves, Djibouti has antelopes, gazelles, hyenas, and jackals.

⁵ENVIRONMENT

Djibouti's most significant environmental problems are deforestation, desertification, water pollution, and the protection of its wildlife. Djibouti's forests are threatened by agriculture and the use of wood for fuel. The rare trees on Mt. Goda are protected within a national park. The water supply is threatened by increasing salinity. Underwater reserves have been established in the Gulf of Tadjoura to prevent overfishing of tuna, barracuda, grouper, and other species. No hunting of wild animals is permitted, but abuses continue. Haramous-Loyada is a Ramsar wetland site.

According to a 2006 report issued by the International Union for Conservation of Nature and Natural Resources (IUCN), the number of threatened species included four types of mammals,

six species of birds, nine species of fish, and two species of plants. Threatened species include the spotted eagle, several species of sharks, the green turtle, the spotted hyena, and Grevy's zebra.

⁶POPULATION

The population of Djibouti in 2005 was estimated by the United Nations (UN) at 793,000, which placed it at number 155 in population among the 193 nations of the world. In 2005, approximately 3% of the population was over 65 years of age, with another 41% of the population under 15 years of age. There were 100 males for every 100 females in the country. According to the UN, the annual population growth rate for 2005–2010 was expected to be 1.9%, a rate the government viewed as too high. The projected population for the year 2025 was 1,107,000. The population density was 34 per sq km (89 per sq mi). The vast majority lives in and around the capital, with much of the rest of the country inhabitable.

The UN estimated that 82% of the population lived in urban areas (primarily Djibouti) in 2005, and that urban areas were growing at an annual rate of 1.81%. The capital city, Djibouti, had a population of 502,000 in that year.

The prevalence of HIV/AIDS has had a significant impact on the population of Djibouti. The UN estimated that 7.1% of adults between the ages of 15–49 were living with HIV/AIDS in 2001, with an estimated 11% of those ages 15–24 infected with the virus. The AIDS epidemic causes higher death and infant mortality rates, and lowers life expectancy.

⁷MIGRATION

The peoples of Djibouti, Somalia, and Eritrea are historically nomadic, migrating with flocks of camels and goats across borders that now separate their nations. Somalis from Djibouti have also historically sought work across the Gulf of Aden in Yemen and the Persian Gulf sheikdoms.

In mid-1993, some 18,000 Afar refugees from Djibouti fled into northeastern Ethiopia because of ethnic clashes and the civil war. A peace agreement was signed in 1994. Almost all voluntarily repatriated to Djibouti by the end of 1997.

Between September 1994 and November 1996, the United Nations High Commissioner for Refugees (UNHCR) helped repatriate 31,617 Ethiopian refugees from Djibouti; 2,500 remained. In 2004, Somalian refugees numbered 25,444, of which 8,448 were voluntarily repatriated. At of the end of 2004, there were 18,035 refugees in Djibouti, and no asylum seekers. In 2005 the estimated net migration rate was zero migrants per 1,000 population, a considerable change from the -11.4 migrants per thousand in 1990.

⁸ETHNIC GROUPS

The Issa branch of the Somali people and related clans constitutes 60% of all Djibouti's inhabitants; most live in southern Djibouti or in the capital. The Afars, a related people of north and west Djibouti, who also live in the Danakil depression of neighboring Ethiopia, number about 35%. The remaining 5% consists of

French (about 3%), Arabs of Yemeni background, Ethiopians, and Italians

⁹LANGUAGES

Although French and Arabic are the official languages, the home languages of the vast majority of Djiboutians are Somali and Afar, both of Cushitic origin.

¹⁰ RELIGIONS

Over 99% of the population practices Islam, which is the state religion. However, the constitution provides for freedom of religion and there is not widespread discrimination against other faiths. A small number of Djiboutians are Roman Catholic, Protestant, or affiliated with the Baha'i Faith. A large foreign community also supports Greek and Ethiopian Orthodox churches. Proselytizing is not prohibited, but is discouraged. Christmas is the only non-Muslim holiday that is officially recognized. Religious groups must register with the Ministry of the Interior. The Ministry of Muslim Affairs oversees all Muslim activities.

¹¹TRANSPORTATION

Djibouti had about 100 km (62 mi) of single-track, narrow gauge railway in 2004, which linked the capital with Addis Ababa. It was closed during the Somali-Ethiopian War of 1977–78; by the time it reopened, the Ethiopians had developed their port of Assab (now part of Eritrea), so traffic did not return to its former level. However, in 1998, Djibouti and Ethiopia announced plans to revitalize the century-old railroad that links their capitals.

Djibouti had 2,890 km (1,796 mi) of road in 2002, 364 km (226 mi) of which was paved. A tarred road runs most of the distance from Djibouti city to Dikhil, Yoboki, and Galafi, on the Ethiopian border, where it connects with the main Assab-Addis Ababa highway. Except for the 40-km (25-mi) road from Djibouti city to Arta, all other roads are rough. A secondary road connects Obock and Tadjoura, on the northern side of the Gulf of Tadjoura, with Randa and Dorra in the northern interior. A highway between Djibouti city and Tadjoura was completed by 1991.

Djibouti's improved natural harbor consists of a roadstead, outer harbor, and inner harbor. The roadstead is well protected by reefs and the configuration of the land. The inner harbor has five outer and six inner berths for large vessels. A quarter of Ethiopia's imports and half of its exports move through the port. Car ferries ply the Gulf of Tadjoura from Djibouti city to Tadjoura and Obock, which are ports of minor commercial importance. As of 2005, Djibouti had one cargo ship totaling 1,369 GRT.

Also in 2004, there were an estimated 13 airports, only 3 of which had paved runways as of 2005. Ambouli Airport, about 6 km (4 mi) from the city of Djibouti, is the country's international air terminal. There are local airports at Tadjoura and Obock. Air Djibouti, partly government-owned and partly owned by Air France, provides domestic service to six centers and flies to a number of overseas destinations.

¹²HISTORY

Somali (Issa) and Afar herders, nomadic, Muslim and Cushiticspeaking, lived in and around Djibouti for hundreds of years before European explorers in the 19th century brought the region to the attention of the modern West. Obock and, later, Djibouti city

were recognized as ports of great usefulness on the sea routes to India, Mauritius, and Madagascar. The Italians and British were active colonizers farther south along the Somali coast, and Britain was gaining control in what are now Yemen, the Sudan, and Egypt. France decided to establish its colonial foothold in 1862 along what is now the northeastern coast of Djibouti. This tentative venture became in 1884–85 the protectorates of Obock and Tadjoura, which were merged to form French Somaliland.

The administrative capital of French Somaliland was moved from Obock to Djibouti in 1896, a year before the boundaries of the colony were officially demarcated between France and Ethiopia. In 1898, a French consortium began building the narrow-gauge railway that finally reached Addis Ababa in 1917. During the Italian invasion and occupation of Ethiopia in the 1930s and during the early part of World War II, there were constant border skirmishes between French and Italian forces. In December 1942, French Somaliland forces joined the Free French under Gen. Charles de Gaulle.

After World War II, French Somaliland gradually gained a measure of local autonomy. In 1957, it obtained a territorial assembly and a local executive council to advise the French-appointed governor-general. The following year, the voters of French Somaliland opted to join the French Community as an overseas territory, electing one deputy and one senator to the French National Assembly. In late 1958, the first elections to the local assembly were held under a system of proportional representation. In the second elections, held in 1963, plurality voting based on party lists in seven districts replaced proportional voting. The result was the election of an Afar leader as head of the executive council; the more numerous Issas felt they had been prevented by the new electoral procedures from gaining control of the council. In 1967, 60% of the voters in a special referendum opted to retain the colony's association with France, but the Issas again complained that the franchise lists had been unfairly restricted in a way that favored the Afars. After the referendum, French Somaliland became known as the Territory of the Afars and the Issas.

The country's independence movement had been led throughout the postwar period by the Issas, but their movement had been opposed by Ethiopia, which wanted French control to continue, and by the Afars, who feared Issa domination. Finally, in 1975, the French began to accommodate increasingly strident demands for independence. The territory's citizenship law, which had favored the Afar minority, was revised to admit more Issas. In a referendum in May 1977, the now-enlarged Issa majority voted decisively for independence, which was officially established on 27 June 1977, as the country officially became the Republic of Djibouti. Hassan Gouled Aptidon, the territory's premier, had been elected the nation's first president by the territorial Chamber of Deputies three days earlier. Although Gouled, an Issa, appointed Afar premiers and the cabinet was roughly balanced, the dominance of the Issas in administration led to political conflict, including cabinet crises. Gouled was reelected without opposition by universal suffrage in June 1981 and April 1987. A one-party Chamber of Deputies list, elected without opposition in May 1982, consisted of 26 Issas, 23 Afars, and 16 Arabs. Only 12 seats were won by newcomers in the April 1987 election of a one-party list.

A new constitution was voted on in 1992, although the vote was boycotted by opposition parties. In December, legislative elections



LOCATION: 10°54' to 12°43' N; 41°45' and 43°27' E. BOUNDARY LENGTHS: total coastline, 314 kilometers (196 miles); Somalia, 58 kilometers (36 miles); Ethiopia, 337 kilometers (210 miles); Eritrea, 113 kilometers (70 miles).

TERRITORIAL SEA LIMIT: 12 miles.

were held, which, according to the constitution, were to have been open to all parties. Due to administrative restrictions and opposition resolve not to participate, by election time only two parties had been officially allowed to contest seats: the ruling People's Rally for Progress Party (RPP) and the newly formed Democratic Renewal Party (PRD). Due to the antidemocratic nature of the electoral process, more than half the electorate refused to vote. The RPP was said to have won all 65 seats.

Presidential elections were held in March 1993. Five candidates contested the elections for president. The leader of the PDR, Mohamed Elabe, was Gouled's main opponent. But, again, fewer than half the electorate voted, and Gouled was reelected with officially 60% of the vote.

Dissatisfaction with Gouled grew in the late 1980s and contributed to an uprising by Afar guerrillas of the Front for the Restora-

tion of Unity and Democracy (FRUD) in late 1991. FRUD gained control of some areas of the north and west. In February 1992, France deployed forces in Djibouti, and the Afars declared unilaterally a cease-fire. Yet, fighting continued and a government counteroffensive checked the FRUD by July. Rebel bases in the north were occupied, and many opposition leaders were imprisoned, including Ali Aref Bourhan, for an alleged coup attempt. He was released in December 1993. By the end of 1993, about 35% of the central government's budgetary expenditures went toward maintaining "security"; that is, the military occupation of the north by troops of Somali origin.

In 1993, the FRUD suffered severe losses to a government offensive. In 1994, its leadership split over the issue of negotiations with the government. A more moderate wing then entered into negotiations and called a cease-fire. In March 1995, in compliance with the peace accords signed in December 1994, the majority of the FRUD disarmed, and the military integrated a segment of the insurgents into its ranks. Two FRUD leaders accepted ministerial posts. In March 1996 the FRUD was given legal recognition as a political party. A radical wing of the FRUD, (FRUD-Renaissance) led by Ahmed Dini, remains opposed to the cease-fire. Djibouti and Ethiopia jointly attacked the FRUD rebels in October 1997, and skirmishes continued in 1998.

The human rights record of the authoritarian Gouled regime came increasingly under attack in the late-1980s and 1990s, with allegations of beatings, rapes, arbitrary, prolonged, and incommunicado detentions, extra-judicial killings and disappearances of political/ethnic opponents of Gouled, and union leaders. Journalists have also been harassed, intimidated, and detained.

Gouled became ill in December 1995 and spent several months in hospital in France. During this period there appeared a succession struggle between Ismael Omar Guelleh and Ismael Godi Hared, both close advisors of the president. In part to cut down on inter-party fighting, Gouled elected to remain at the helm after his convalescence. In February 1999 he announced his intention to retire and that he would not be a candidate for the scheduled April 1999 elections. At that point the RPP named Guelleh, a key advisor and chief of staff to the former president for over 20 years, as its candidate. The FRUD, in alliance with the RPP, accepted Guelleh as its candidate, as well. An opposition coalition, which included the PRD (Democratic Renewal Party), the PND (National Democratic Party), and (unofficially) the FRUD-Renaissance slated Moussa Ahmed Idriss as their candidate. An estimated 60% of the electorate participated, with Guelleh garnering 74% of the votes cast to 26% for Idriss. There was no official boycott of the elections, for the first time since Djibouti's independence from France in 1977.

In January 2003 Djibouti held a new round of parliamentary elections that the opposition claimed was highly fraudulent. By the official tally, the UAD opposition coalition was only 4,939 votes away from beating the presidential movement. Yet because of Djibouti's winner-takes-all system, the RPP won all 65 seats. For the first time in Djibouti's history, seven women won seats in the parliament.

In the presidential elections that followed on 8 April 2005, the opposition alleged irregularities and intimidation in the run-up to the contest, and boycotted the polls on election day. With the absence of any opposition, President Guelleh was elected to another

six-year term. In an effort to validate his victory, Guelleh claimed a 79% voter turn-out. However, given a turnout of 48% in the parliamentary election just two years earlier, his claim was not credible. Following the election, Guelleh attempted to mend fences by announcing that he would step down after his second term and that he would not amend the constitution to seek a third term.

The electoral victories cemented a nearly complete domination of government by the President's sub-clan, the Issa Mamassans, and severely restricted political space and economic opportunities for the Afar people. In 2005 reports began to surface of rebel insurrections allegedly led by disaffected elements of the FRUD. Among the leaders of the insurgency was Aramis Mohamed Aramis, an Afar and the son of a former FRUD commander, who was killed in 1991.

Djibouti is situated in one of the least stable regions of the world, and it occupies a highly strategic location facing the Saudi Arabian peninsula, straddling the choke point between the Red Sea and the Gulf of Aden. President Guelleh maintained harmonious relations with neighbors and superpowers. In 2004, the government signed a bi-lateral treaty with Eritrea promising economic, political and social cooperation, and Djibouti continued to benefit from the significant transit of goods to and from land-locked Ethiopia via its well-developed seaport. Although a potential magnet for terrorists, the presence of French and American military bases in the country has served to dampen potential threats from Somalia's clan rivalries, which have destabilized greater Somalia and its self-declared autonomous states of Somaliland and Puntland.

¹³GOVERNMENT

Under the 1981 and 1992 constitutions, Djibouti is a parliamentary republic. The president, who according to the constitution must be an Issa, is elected by universal adult suffrage; the prime minister, who heads the cabinet, must be an Afar. The legislature consists of the unicameral Chamber of Deputies, whose 65 members are elected for five-year terms. Before 1992, candidates came from a single list submitted by the ruling party, the Popular Rally for Progress (RPP).

In January 1992, the Gouled government named a committee to draft a new constitution that would permit multiparty democracy, limit presidential powers, and establish an independent judiciary. On 4 September 1992, 75% of the voters approved the new constitution in a referendum. According to Djibouti's winner-takes-all electoral rules, the party obtaining a majority in a given district is awarded all the seats within that district, which explains how the FRUD won 36.9% of the vote in 2003, but took no seats in the parliament.

¹⁴POLITICAL PARTIES

Personalities and clan identities trump party labels, but the system is dominated by the ruling party and its coalition, the Union for the Presidential Majority (UMP), an alliance that includes the People's Rally for Progress (Rassemblement Populaire pour le Progrès—RPP), the Front for the Restoration of Unity and Democracy (FRUD), originally formed in 1991, PSD and PND. The opposition coalition, the Union for Democratic Changeover

(UAD) is composed of the ARD, MRDD, UDJ, and formerly the PDD (expelled in December 2004).

Ruling party dominance harks back to October 1981 when a law was enacted that restricted political activity to the ruling RPP. That year, the government temporarily detained the leaders of and banned the Djiboutian People's Party (Parti Populaire Djiboutien). Illegal Issa and Afar parties, including an Ethiopian-backed Afar party-in-exile and a Somali-backed Issa party-in-exile, waited in the wings. For the 1987 elections to the Chamber of Deputies, a single list of candidates was drawn up by the RPP, headed by President Gouled; about 90% of the nation's 100,985 voters cast ballots.

Despite the 1992 constitutional changes that legalized opposition parties, Djibouti remained tightly controlled by the RPP (People's Rally for Progress). On 18 December 1992, legislative elections were held, with the RPP gaining 74.6% of the vote and the Democratic Renewal Party (PRD) 25.4%. Other parties boycotted the elections on the grounds that Gouled did not consult the opposition in the "democratization" process. Most Afars did not vote. The RPP, therefore, won all 65 seats. Gouled was reelected, although not convincingly, on 7 May 1993. The four losing parties and FRUD, at the time a paramilitary organization in the north (Front for the Restoration of Unity and Democracy) accused the government of election fraud, a charge supported by international observers. Only 50% of the eligible voters were reported to have turned out.

In the December 1997 legislative elections, which generally were not considered to be credible, the RPP won 54 seats to the FRUD's 11, though their campaigns were supported by the RPP in alliance. The PRD and PND contested the elections and received 19.2% and 2.3% of the votes, respectively, but won no National Assembly seats. There were no female candidates in the election.

In February 1999 President Gouled designated his successor, longtime advisor Ismael Omar Guelleh, who was then duly elected president on 9 April 1999 and installed on 8 May 1999. His cabinets reflected the proportional ethnic composition required by the constitution, with continued dominance of his sub-clan of the Issas. Barkat Gourad Hammado, the prime minister, was replaced by Mohamed Dileita Dileita on 4 March 2001.

Two groups, the Democratic Renewal Party (PRD) and the Democratic National Party (PND) have contested elections since 1992. FRUD-Renaissance, which separated from the FRUD in 1996, signed a peace accord in Paris on 7 February 2000 with the government, which also included a general release of prisoners held by both sides. The Movement for Unity and Democracy (MUD) allegedly is associated with the Somali National Movement operating out of northern Somalia. It is a coalition of Afaroriented and Issa-oriented dissidents.

In the country's first full multiparty parliamentary elections held 10 January 2003, the UMP led by the RPP garnered 62.2% of the vote to 36.9% for the FRUD, which won no assembly seats. In the capital, Djibouti-Ville, the opposition Union pour une Alternance Démocratique (UAD) took 44.9% of the votes, and the UMP 55%. President Ismail Omar Guelleh ran unopposed in the 8 April 2005 elections, guaranteeing him another six-year term in office. His appointed prime minister was Mohamed Dileita, who held the position as head of government since 4 March 2001. The

next parliamentary elections were scheduled for January 2008, and the next presidential elections were due April 2011.

¹⁵LOCAL GOVERNMENT

There are five *cercles*, or districts, with councils and appointed administrators: Ali Sabîh, Obock, Dikhil, Tadjoura, and Djibouti.

¹⁶JUDICIAL SYSTEM

The judicial system consists of courts of first instance, a High Court of Appeal, and a Supreme Court. Each of the five administrative districts also has a customary court. The legal system is a blend of French codified law, Shariah (Islamic law) and customary law of the native nomadic peoples.

The 1992 constitution is modeled on the 1958 French constitution. The judiciary is not completely independent of the executive branch. A state security court handles political trials and cases involving purported threats to national security. Political trials may be applied to the Supreme Court.

The Constitutional Council rules on the constitutionality of laws. The constitution states that the accused enjoys a presumption of innocence and has the right to counsel.

¹⁷ARMED FORCES

In 2005, Djibouti's armed forces of 9,850 active members was divided into an 8,000-man army, an estimated 200-man navy with seven patrol craft, and a 250-man air force with no combat aircraft. Paramilitary forces included 1,400 personnel in the gendarmerie and a national security force of an estimated 2,500. A total of 2,850 French troops were based near the city of Djibouti to deal with threats to French interests in the region. The defense budget in 2005 totaled \$25.8 million.

¹⁸INTERNATIONAL COOPERATION

Admitted to the United Nations on 20 September 1977, Djibouti belongs to ECA and all the nonregional specialized agencies except the IAEA. It is also a member of the WTO, the African Development Bank, G-77, the Arab League, the ACP Group, the Arab Monetary Fund, the Intergovernmental Authority on Development (IGAD), the Organization of the Islamic Conference (OIC), COMESA, the Community of Sahel and Saharan States (CENSAD), and the African Union. Djibouti is part of the Nonaligned Movement. In 1981, treaties of friendship and cooperation were signed with Ethiopia, Somalia, Kenya, and the Sudan. In environmental cooperation, Djibouti is part of the Convention on Biological Diversity, CITES, the Kyoto Protocol, the Montréal Protocol, MARPOL, and the UN Conventions on the Law of the Sea, Climate Change and Desertification.

¹⁹ECONOMY

Djibouti has a market-based, free-enterprise economy. Its economy is dependent upon its strategic position at the narrow straits at the southern entrance to the Red Sea. The French military base in Djibouti is the country's largest single source of economic and commercial activity. The remainder of the money economy is service oriented and centered upon the free port of Djibouti, the railway terminus there, the airport, and government administration. The free port features a deep-water container terminal; France

has committed substantial funds to its continuing modernization. There is also an active construction industry.

There is little arable farm land in Djibouti, and the country is subject to periods of severe drought. As a consequence, Djibouti produces only 3% of its food needs. Over half of the population derives its income from livestock: goats, sheep, and camels. A fishing industry has emerged, and the Islamic Development Bank helped finance a canning factory.

Since 1990, recession, civil war, and a high population growth rate combined to reduce per capita consumption by 35%. The unemployment rate exceeded 50% as of 2004 (some estimates placed it at over 70%). The border conflict between Ethiopia and Eritrea disturbed the normal commerce in which Djibouti allowed Ethiopia the use of its port and conducted regular trade relations. As a consequence, average annual growth of GDP between 1988 and 1998 was -3.1%, and the economy was at zero growth in 2001. The GDP growth rate reached 3.5% in 2002; the inflation rate that year was 2%.

Due to the fact that Djibouti has few exploitable natural resources and little industry, it is heavily dependent upon foreign aid to finance development projects and support its balance of payments. The country has fallen behind on its debt payments and has had difficulty meeting the reform requirements set by foreign aid donors. Ethiopia has developed other trade routes, limiting Djibouti's port activity.

²⁰INCOME

The US Central Intelligence Agency (CIA) reports that in 2005 Djibouti's gross domestic product (GDP) was estimated at \$619.0 million. The CIA defines GDP as the value of all final goods and services produced within a nation in a given year and computed on the basis of purchasing power parity (PPP) rather than value as measured on the basis of the rate of exchange based on current dollars. The per capita GDP was estimated at \$1,300. The annual growth rate of GDP was estimated at 3.5%. The average inflation rate in 2002 was 2%. It was estimated that agriculture accounted for 3.5% of GDP, industry 15.8%, and services 80.7%.

It was estimated that in 2001 about 50% of the population had incomes below the poverty line.

²¹LABOR

Labor in the cash economy is concentrated in the city of Djibouti, particularly on the docks and in shipbuilding and building construction. In 2002, (the latest year for which data was available) the labor force numbered 282,000. The railway is a significant employer, as is the national government. However, there is no data available on the occupational breakdown. Unemployment and underemployment are widespread; unemployment was estimated at 50% in 2004.

As of 2005 workers were free to join unions and strik,e provided they complied with prescribed legal requirements. All unions must be legally sanctioned by the government and 48 hours advance notice must be given to the Ministry of the Interior of a planned strike. Independent unions continue to be suppressed. In addition, those who participate in strikes may be arrested. Collective bargaining rarely occurs.

In 2005, the monthly minimum wage for unskilled workers was approximately \$125, which had not changed since its inception in 1976. By law, the standard workweek is 40 hours, often spread over six days. A weekly rest period of 24 consecutive hours is also mandated by law, as is the provision of overtime pay. However, these regulations affect only the small fraction of the population that is involved in wage employment. The minimum age for child labor is 14 years old, although the lack of labor inspectors means that compliance is left largely to market forces. The government also lacks inspectors to enforce workplace safety standards, therefore many workers face hazardous work conditions.

²²AGRICULTURE

Agriculture in Djibouti is very limited, due to acute water shortages in rural areas. In 2003, agriculture contributed only a little more than 4% to GDP. In 2004, some 25,464 tons of vegetables were produced. Tomatoes are grown for domestic consumption. Date palms are cultivated along the coastal fringe. Famine and malnutrition in Djibouti have created a reliance on the distribution of food aid for millions of its people. In 2004, grain imports totaled 87,115 tons.

²³ANIMAL HUSBANDRY

Cattle, fat-tailed sheep, goats, and camels are grazed in the interior; hides and skins are exported. In 2004, Djibouti had an estimated 512,000 goats, 466,000 sheep, 297,000 cattle, and 8,800 asses. Meat production in 2004 totaled 11,244 tons, of which beef accounted for 6,050 tons. An estimated 13,950 tons of milk were produced in 2004, along with 1,990 tons of cattle hides, sheep-skins, and goatskins.

²⁴FISHING

There is no local tradition of commercial fishing or seafaring, although the Gulf of Tadjoura, the Gulf of Aden, and the Red Sea are potentially rich sources of commercial and game fish. The catch was 350 tons in 2003.

²⁵FORESTRY

There are protected forests on the slopes of the mountains north of the Gulf of Tadjoura. Less than 1% of the country's total land area is forested.

²⁶MINING

Mining and manufacturing accounted for 3% of the gross domestic product (GDP) in 2004, which stood at around \$1.6 billion. Djibouti has been known to produce occasional small quantities of clays, granite, limestone, marble, salt, sand and gravel, and crushed and dimension stone for domestic construction projects. There was no cement production in the country; most imports came from Persian Gulf countries. Other mineral occurrences of potential economic interest included diatomite, geothermal fluids and mineral salts, gold, gypsum, perlite, petroleum, and pumice. Salt was the only mineral produced in 2004. Extracted from evaporated pans by artisanal miners in the marshes of Tadjoura, salt production fell sharply from the 173,099 metric tons produced in

2001 to an estimated 30,000 metric tons in 2004. The government hoped to establish, by the end of 2002, a fiscal, institutional, and legal framework to support the development of domestic natural resources. The government also planned to promote the use of local materials in construction and public works. The outlook for the mineral industry was for little growth in the short run; constraints included small domestic markets, minimal known natural resources, and slow GDP growth.

²⁷ENERGY AND POWER

Located in the Horn of Africa region, Djibouti had no proven reserves of oil or natural gas, or refining capacity, as of 1 January 2003. In addition, Djibouti has no known reserves of coal. The country's energy and power sector is dominated by electrical power generation. According to an August 2003 Energy Information Administration (EIA) analysis brief, Djibouti has an installed electrical power generating capacity of 85 MW, which is generated from an oil-fired generating station in the capital. In 2002 electical power output was put at 0.232 billion kWh, with consumption at 0.216 billion kWh. All petroleum products are imported. In 2002, imports of refined petroleum products totaled 11,410 barrels per day, with consumption placed at 11,400 barrels per day. There were no natural gas imports for that year. The port in Djibouti's capital city is an important oil shipment and storage site. The Dubai Ports Authority, which in 2000 was awarded a longterm contract to manage the port, hoped to increase its handling capacity to 300,000 metric tons per year over the next 20 years through modernization and expansion of port facilities.

²⁸INDUSTRY

Shipbuilding and urban construction traditionally have been industrial undertakings. The two main factories in 2006 were a mineral-water bottling facility and a dairy, although small plants produce food, beverages, furniture, building materials, and bottled gas.

With the help of France, Italy, the World Bank, OPEC, and the United Nations Development Program, Djibouti was promoting a project to develop geothermal energy resources. Interest was focused on the Goubet-Lac Assal region and, through this project, Djibouti hoped to become self-sufficient in energy. Industry accounted for 15.8% of GDP in 2001.

²⁹SCIENCE AND TECHNOLOGY

Because Djibouti is an active volcanic zone, its two principal research organizations—the Higher Institute for Scientific and Technical Research and the Bureau of Geological and Mineral Research—concentrate on the earth sciences.

³⁰DOMESTIC TRADE

As of 2001, about 80.7% of the GDP was contributed by the service sector, primarily those services related to international import/export trade. The main commercial centers are around the Port of Djibouti, the international airport, and the railroad. Domestic trade is dominated by traffic in live sheep and camels, dates, and melons. The government maintains price controls on a number of essential commodities, including wheat flour, bread, sugar, and

petroleum products. French citizens dominate the commerce of the city of Djibouti. Business hours normally are 7:30 AM to noon and 3:30 to 6 PM, Sunday through Thursday. Banks are open Sunday—Thursday from 7 AM to 12 PM. Banks and offices are closed on Fridays and Saturdays.

³¹FOREIGN TRADE

About 75% of imports are consumed or used in Djibouti, while the remainder is forwarded to Ethiopia or northern Somalia. Exports include hides and skins, and coffee. Imports are vegetable products, foodstuffs, beverages, vinegar, tobacco, machinery and transportation equipment, and mineral products.

In 2004, Djibouti's primary export partners were: Somalia (63.8%), Yemen (22.6%), and Ethiopia (5%). The primary import partners were: Saudi Arabia (19.7%), India (12.4%), Ethiopia (11.8%), China (8.1%), France (5.6%), and the United States (4.8%).

³²BALANCE OF PAYMENTS

Since independence, Djibouti has run large trade deficits, which have been offset by surpluses on services and by transfers attributable to the French base, port receipts, the national airline, the national airport, and grants from donors.

In 2004, Djibouti's exports were valued at \$250 million, and imports at \$987 million. In 2002, the country had an external debt burden of \$366 million. In 2001, Djibouti received \$36 million in economic aid.

33BANKING AND SECURITIES

The Djibouti franc was created in 1949 by the government of France. The Djibouti Treasury was replaced in 1983 as the bank

(In millions of US dollars)			
Current Account		-23.0	
Balance on goods	-171.5		
Imports	-205.0		
Exports	33.5		
Balance on services	64.2		
Balance on income	17.2		
Current transfers	67.0		
Capital Account			
Financial Account		-2.1	
Direct investment abroad			
Direct investment in Djibouti	3.2		
Portfolio investment assets			
Portfolio investment liabilities			
Financial derivatives	•••		
Other investment assets	•••		
Other investment liabilities	-5.4		
Net Errors and Omissions		0.7	
Reserves and Related Items		24.	
) data not available or not significa	nt		

of issue and central bank by the new National Bank of Djibouti. There were five commercial banks in 1993 and a National Development Bank, 51% government owned. The International Monetary Fund reports that in 2001, currency and demand deposits—an aggregate commonly known as M1—were equal to \$161.2 million. In that same year, M2—an aggregate equal to M1 plus savings deposits, small time deposits, and money market mutual funds—was \$318.3 million.

There is no securities exchange.

Both the pace and content of economic reforms are inconsistent. Failures to meet the financial criteria established with the IMF led to a postponement of the disbursal of the second installment of a \$6.6 million credit agreed in April 1996. Wrangling over conditionality with France also delayed payment of part of the \$9.3 million assistance package agreed upon in September 1996. The attitudes of the IMF and France, combined with problems in rescheduling debts to France, provided a rather somber backdrop to the negotiation of the 1997 budget.

³⁴INSURANCE

The State Insurance Co. of Somalia and about 10 European insurance companies provide most of the insurance coverage.

³⁵PUBLIC FINANCE

Increased military expenditures, declining tax receipts, and political unrest in bordering countries have exacerbated the deterioration of public finance in recent years. France, a major provider of aid to Djibouti, has insisted that future aid packages be conditional on an overhaul of the country's muddled finances.

The US Central Intelligence Agency (CIA) estimated that in 1999 Djibouti's central government took in revenues of approximately \$135 million and had expenditures of \$182 million. Revenues minus expenditures totaled approximately -\$47 million. Total external debt was \$366 million.

³⁶TAXATION

The individual income tax, payable by the employer, is collected by withholding from wages and salaries. In addition, the employee and the employer contribute to a medical and pension fund. There is a separate system for civil servants and soldiers. Private corporations and personal companies, as well as public companies and limited companies, pay a flat tax. Other taxes include property, stamp, and registration taxes. There is also an ad valorem consumption tax of 8–30% (as of August 2003) with a surtax on luxury items.

³⁷CUSTOMS AND DUTIES

Formerly a "Free Zone," although the term only applied to the port, Djibouti now levies customs duties on most commodities, with most import taxes ranging from 5–40%. Luxury goods, such as cigarettes and alcoholic beverages, are taxed at higher rates, as

much as 160%. Additionally, Djibouti requires import licenses for all those wishing to import or sell in the country.

38 FOREIGN INVESTMENT

Foreign investment is predominantly French, largely in connection with the military base and the port. Saudi Arabia, Pakistan, China, Korea, and Uganda have cooperation agreements. Bilateral investment agreements (BITs) were concluded with Egypt and Malaysia in 1998 and with Switzerland in 200l. Official development assistance (ODA) was \$42 million in 2000 and \$36 million in 2001. There are no exchange controls and investors are allowed to transfer their profits freely without tax. Tax relief is offered to some investors.

In 1998, annual foreign direct investment (FDI) inflow rose from \$2.4 million in 1997 to \$3.5 million and then peaked at a record \$4.2 million in 1999. FDI inflow averaged \$3.35 million for 2000 and 2001. As of 2003, the total stock of inward FDI was \$52 million, and inward FDI flow in 2003 was \$11 million.

³⁹ECONOMIC DEVELOPMENT

In 1990, the Djibouti government significantly expanded its public investment program. Projects in communications, agriculture, and fisheries, as well as in social and environmental areas, were planned. Execution of these plans was put on hold as a result of subsequent domestic disturbances. The Persian Gulf War of 1991 also disrupted investment programs sponsored by Iraq, Kuwait, and Saudi Arabia.

French budgetary support of the Djibouti economy is crucial to its stability, providing some 45% of foreign aid. The long-standing French financial commitment has weakened since 1989, and the International Monetary Fund (IMF) has expressed serious concern over key budget and trade deficits. In 1999, Djibouti negotiated a three-year \$26 million Enhanced Structural Adjustment Facility (ESAF, subsequently Poverty Reduction and Growth Facility—PRGF) with the IMF.

Per capita consumption dropped an estimated 35% over the 1998–2005 period, due to recession, civil war, and a high population growth rate (including immigrants and refugees). The government has fallen in arrears on long-term external debt and struggles to meet the demands of foreign aid donors.

⁴⁰SOCIAL DEVELOPMENT

Despite full legal protection, women generally play a subordinate role in the workplace and in the household. Customary law favors men in areas of inheritance and property rights. Domestic violence against women is treated as a family problem. As many as 98% of women have undergone female circumcision, also known as female genital mutilation (FGM), a painful and potentially lifethreatening procedure. Although the procedure is illegal, no one has been prosecuted under those provisions. The government provides no funds to advance children's welfare.

Discrimination against minority ethnic clans in Djibouti is pervasive. The dominant clan, the Issa, control most government positions and are dominant in the military forces as well. Djibou-

Djibouti 213

ti's human rights record remains poor, despite the transition to a multiparty system. There are reports of police brutality, deplorable prison conditions, and illegal detentions.

⁴¹HEALTH

Malnutrition is severe and the incidence of tuberculosis high. Malaria is endemic. There were 3,111 reported cases of tuberculosis in 1994. The city of Djibouti's publicly supplied water is suspect because the system is in disrepair.

In 2004 there were an estimated 13 physicians, 2 dentists, 65 nurses, and 2 pharmacists per 100,000 people. Djibouti's government has developed plans to improve public health and the management of hospitals, train more staff, and rehabilitate existing facilities.

In 2005 life expectancy was estimated at 43.10 years, one of the lowest in the world. That year the infant mortality rate was 104.13 per 1,000 live births. The death rate was 14.4 deaths per 1,000 inhabitants. As of 2002, the birth rate was estimated at 40 births per 1,000 people.

The HIV/AIDS prevalence was 2.90 per 100 adults in 2003. As of 2004, there were approximately 9,100 people living with HIV/AIDS in the country. There were an estimated 690 deaths from AIDS in 2003.

There were 1,007 cases of malaria in 1994. Between the mid-1970s and the mid-1990s, 23% of children under five were underweight. In Djibouti nearly every woman has had female genital mutilation.

⁴²HOUSING

Djiboutian nomads generally live in branch-framed, transportable huts (*toukouls*), which are covered with woven mats or boiled bark pulled into fine strands and plaited; they are carried from place to place on camels. Good-quality urban housing is in short supply. Construction of 5,000 low-cost dwellings was planned for the 1981–86 period, but only 729 were built. In the past, housing costs have often been subsidized by the government, particular for government or civil employees. This status has begun to change since the late 1990s as the government has imposed housing taxes as part of a greater economic reform package sponsored in part by the International Monetary Fund. In 2000, nearly 100% of the total population had access to improved water sources; about 99% of urban and 50% of rural dwellers had improved sanitation systems.

⁴³EDUCATION

Education is compulsory for six years at the primary level followed by seven years of secondary education. Primary school enrollment in 2001 was estimated at about 32% of age-eligible students; 36% for boys and 28% for girls. The same year, secondary school enrollment was about 16% of age-eligible students; 20% for boys and 13% for girls. It is estimated that about 35% of all students complete their primary education. The student-to-teacher ratio for primary school was at about 34:1 in 2003; the ratio for secondary school was about 28:1. In 2003, private schools ac-

counted for about 15.5% of primary school enrollment and 21% of secondary enrollment.

The University of Djibouti is the primary institute of higher education. In 2003, only about 1% of the tertiary age population were enrolled in some type of higher education program. In 2003, the adult literacy rate was estimated at 67.9%; 78% for men and 58.4% for women.

As of 2003, public expenditure on education was estimated at 3.5% of GDP.

⁴⁴LIBRARIES AND MUSEUMS

No information is currently available.

⁴⁵MEDIA

From the city of Djibouti, telephone connections are available by satellite to Europe and the West and by land line to the main cities and towns of the interior; there were 9,500 mainline telephones and 23,000 cellular phones in use throughout the country in 2003.

All media are government controlled. In 1983, Djibouti inaugurated a powerful state-owned AM radio transmitting station, built with French and FRG funds. A television service was first introduced in 1967. Both are state run and broadcast in French, Afar, Somali, and Arabic. As of 2001, there were 1 AM and 2 FM radio stations and 1 television station. In 1997, there were 77 radios and 37 television sets per 1,000 population. Internet access was available to about 6,500 subscribers in 2003.

Djibouti has one primary weekly newspaper, the governmentowned *La Nation de Djibouti*, which had a circulation of 4,300 in 2000. Each political party is allowed to publish a public journal. There are several opposition-run weeklies and monthlies that operate freely. The constitution provides for freedom of speech and the press, and the government is said to generally uphold these rights.

⁴⁶ORGANIZATIONS

A chamber of commerce and industry, founded in 1912, has its headquarters in the capital. Youth organizations include the Association of Youth Homes in Djibouti, Djibouti Scout Association, and Red Crescent Youth of Djibouti (JCRD). There are some sports organizations in the country as well. The Eglise Protestante (Protestant Church) offers educational and social welfare programs as well as religious evangelism. Volunteer service organizations, such as the Lions Clubs International, are also present. There are national chapters of the Red Crescent Society, Caritas, and UNICEF.

⁴⁷TOURISM, TRAVEL, AND RECREATION

In addition to several seldom-visited sandy beaches along the Gulf of Tadjoura, tourist attractions include swimming and snorkeling off the islands in the Gulf of Tadjoura and the Bab al-Mandab. At Goubbet al-Kharab, at the western end of the Gulf of Tadjoura, there are steep cliffs and a bay turned dark green by black lava.

214 Djibouti

Inland from this point is Lake Assal with a number of active volcanoes nearby. The Forest of the Day is a national park for rare trees on Mt. Goda. In the south, the alkaline Lake Abbé is visited by flocks of flamingos, ibis, and pelicans. Near Ali Sabîh are the famous red mountains and a national park full of various gazelles. Passports and visas are required; visas must be secured in advance. Antimalarial precautions are advisable and yellow fever vaccinations are required if traveling from an infected area.

In 2005, the US Department of State estimated the cost of staying in Djibouti at \$278 per day, depending upon the choice of hotel.

⁴⁸FAMOUS DJIBOUTIANS

Hassan Gouled Aptidon (b.1916) was president from independence in 1977 until 1999, when he decided to step down; his nephew and handpicked successor, Ismael Omar Guelleh (b.1947) was elected to the office in April 1999.

⁴⁹DEPENDENCIES

Djibouti has no territories or colonies.

⁵⁰BIBLIOGRAPHY

Alwan, Daoud A. *Historical Dictionary of Djibouti*. Lanham, Md.: Scarecrow Press, 2000.

Kalb, Jon (ed.). *Bibliography of the Earth Sciences for the Horn of Africa: Ethiopia, Eritrea, Somalia, and Djibouti, 1620–1993.* Alexandria, Va.: American Geological Institute, 2000.

Koburger, Charles W. Naval Strategy East of Suez: The Role of Djibouti. New York: Praeger, 1992.

Woodward, Peter. *The Horn of Africa: Politics and International Relations.* New York: I.B. Tauris, 2003.

Zeilig, Leo and David Seddon. *A Political and Economic Dictionary of Africa*. Philadelphia: Routledge/Taylor and Francis, 2005.





EGYPT

Arab Republic of Egypt Jumhuriat Misr al-'Arabiyah

CAPITAL: Cairo (Al-Qahira)

FLAG: The flag is a tricolor of three horizontal stripes—red, white, and black—with the national emblem in the center white stripe.

ANTHEM: The Arab Republic of Egypt Hymn.

MONETARY UNIT: The Egyptian pound (E£) is a paper currency of 100 piasters or 1,000 milliemes. There are coins of 1, 5, 10, and 20 piasters and notes of 25 and 50 piasters and 1, 5, 10, 20, 50, and 1000 pounds. E£1 = Us\$0.17301 (or Us\$1 = E£5.78) as of 2005.

WEIGHTS AND MEASURES: The metric system is the official standard, but various local units also are used: 1 feddan, consisting of 333.3 kassabah, equals 0.42 hectare (1.038 acres).

HOLIDAYS: New Year's Day, 1 January; Evacuation Day, 18 June; Revolution Day, 23 July; Armed Forces Day, 6 October; Popular Resistance Day, 24 October; Victory Day, 23 December. Movable holidays include Sham an-Nassim (Breath of Spring), of ancient origin, as well as such Muslim religious holidays as 'Id al-Fitr, 'Id al-'Adha', and the 1st of Muharram (Muslim New Year).

TIME: 2 PM = noon GMT.

¹LOCATION, SIZE, AND EXTENT

Situated at the northeastern corner of Africa, the Arab Republic of Egypt has an area of 1,001,450 sq km (386,662 sq mi), extending 1,572 km (997 mi) se–nw and 1,196 km (743 mi) ne–sw. However, the cultivated and settled area (Nile Valley, Delta, and oases) constitutes only about 3.5% of Egypt's land area; the Libyan and Western deserts occupy about 75% of the total. Comparatively, the area occupied by Egypt is slightly more than three times the size of the state of New Mexico. Beyond the Suez Canal in the east, the Sinai Peninsula overlaps into Asia; the Sinai was occupied by Israeli forces from 1967 to 1982.

Egypt is bounded on the N by the Mediterranean Sea, on the E by Israel and the Red Sea, on the s by Sudan, and on the W by Libya. The total land boundary length is 2,665 km (1,656 mi) and its total coastline is 2,450 km (1,522 mi). Egypt's capital city, Cairo, is located in the northeastern part of the country.

²TOPOGRAPHY

The altitude of Egypt ranges from 133 m (436 ft) below sea level in the Libyan Desert to 2,629 m (8,625 ft) above in the Sinai Peninsula. The Nile Delta is a broad, alluvial land, sloping to the sea for some 160 km (100 mi), with a 250-km (155-mi) maritime front between Alexandria (Al-Iskandariyah) and Port Said. South of Cairo, most of the country (known as Upper Egypt) is a tableland rising to some 460 m (1,500 ft). The narrow valley of the Nile is enclosed by cliffs as high as 550 m (1,800 ft) as the river flows about 900 km (560 mi) from Aswan to Cairo. A series of cascades and rapids at Aswan, known as the First Cataract (the other cataracts are in the Sudan), forms a barrier to movement upstream.

The bulk of the country is covered by the Sahara, which north of Aswan is usually called the Libyan Desert. East of the Nile, the Arabian Desert extends to the Red Sea. The Western Desert consists of low-lying sand dunes and many depressions. Kharijah, Siwah, Farafirah, Bahariyah, and other large oases dot the land-scape; another lowland, the Qattara Depression, is an inhospitable region of highly saline lakes and soils covering about 23,000 sq km (8,900 sq mi). The outstanding topographic feature is the Nile River, on which human existence depends, for its annual floods provide the water necessary for agriculture. Before the completion of the Aswan High Dam in 1970, the floods, lasting generally from August to December, caused the river level to rise about 5 m (16 ft). Now, however, floodwaters can be stored, making it possible to provide year-round irrigation and to reclaim about 1 million feddans (about 1.04 million acres) of land. Damming the Nile resulted in the creation of Lake Nasser, a reservoir 292 km (181 mi) long and 9–18 km (6–11 mi) wide.

³CLIMATE

Most of Egypt is a dry subtropical area, but the southern part of Upper Egypt is tropical. Northern winds temper the climate along the Mediterranean, but the interior areas are very hot. The temperature sinks quickly after sunset because of the high radiation rate under cloudless skies. Annual rainfall averages 2.5 cm (1 in) south of Cairo and 20 cm (8 in) on the Mediterranean coast, but sudden storms sometimes cause devastating flash floods. Hot, dry sandstorms, known as khamsins, come off the Western Desert in the spring. In Cairo, average temperatures range from 14°C (57°F) in January to 28°C (82°F) in July. Relative humidity varies from 68% in February to over 70% in August and 77% in December.

⁴FLORA AND FAUNA

Plants are those common in dry subtropical and tropical lands, such as papyrus. Egypt has no forests but does have date palm and citrus groves; eucalyptus and cypress have been introduced.

Sheep, goats, and donkeys are found throughout the country, and camels are found in all the deserts. Egypt has some 300 types of birds, with about half of them being breeding species within the country. Wild animals are few, except for the hyena, jackal, lynx, mongoose, and wild boar, the last-named inhabiting the Nile Delta. The ibex may be found in the Sinai, and gazelles in the deserts. The Nile is adequately stocked with fish, but crocodiles have been reduced to a few along the shores of Lake Nasser. Reptiles include the horned viper and the hooded snake. In 2002, there were about 98 species of mammals,123 species of birds, and over 2,000 species of higher plants.

⁵ENVIRONMENT

Egypt's environmental problems stem from its aridity, extremely uneven population distribution, shortage of arable land, and pollution. Soil fertility has declined because of overcultivation and agricultural land has been lost to urbanization and desert winds. In addition, the nation's beaches, coral reefs, and wildlife habitats are threatened by oil pollution. Heavy use of pesticides, inadequate sewage disposal, and uncontrolled industrial effluents have created major water pollution problems. The expanded irrigation of desert areas after completion of the Aswan High Dam in 1970 has increased soil salinity and aided the spread of water-borne diseases.

With recent improvements, about 97% of the rural population and 100% of the urban population have access to improved water sources. The National Committee for Environment, within the office of the prime minister, is the principal agency with environmental responsibilities.

Centuries of human habitation in the Nile Valley have decimated Egypt's wildlife in that region. The hunting of any bird has been prohibited by law. As of 2003, about 9.7% of the total land area was protected. The Wadi Al-Hitan (White Valley) became a natural UNESCO World Heritage Site in 2005. According to a 2006 report issued by the International Union for Conservation of Nature and Natural Resources (IUCN), the number of threatened species included 6 types of mammals, 17 species of birds, 6 types of reptiles, 14 species of fish, and 2 species of plants. Endangered species include the Sinai leopard, northern bald ibis, and green sea turtle. The Sahara oryx has been listed as extinct.

⁶POPULATION

The population of Egypt in 2005 was estimated by the United Nations (UN) at 74,033,000, which placed it at number 16 in population among the 193 nations of the world. In 2005, approximately 5% of the population was over 65 years of age, with another 36% of the population under 15 years of age. There were 101 males for every 100 females in the country. According to the UN, the annual population rate of change for 2005–2010 was expected to be 2.0%, a rate the government viewed as too high. The projected population for the year 2025 was 101,092,000. The population density was 74 per sq km (191 per sq mi). However, populated areas constitute only 6% of Egypt's total area and density varies from 84,150 per sq km (32,500 per sq mi) in Cairo to 60 per sq km (23 per sq mi) in the Suez governate. Some 99% of all Egyptians live in the Nile Valley.

The UN estimated that 43% of the population lived in urban areas in 2005, and that urban areas were growing at an annual

rate of 2.39%. The capital city, Cairo (Al-Qahira), had a population of 10,834,000 in that year. Alexandria's metropolitan population was 12,036,000. Other large cities include Giza (Al-Jizah), 2,597,000; Shubra El-Khemia, 1,556,000; Port Said, 548,900; and Suez, 497,000.

⁷MIGRATION

In the early 1960s, most of the Greek population emigrated as the result of the government's nationalization measures; nearly all Jews, who formed less than 0.3% of the population in 1966, left the country after the 1967 war with Israel. With the completion of the Aswan High Dam in 1970, up to 100,000 Nubian tribesmen were moved from flooded parts of the upper Nile and resettled in the plain downstream. During the 1970s there was significant internal migration from rural to urban areas. During the 1970s and first half of the 1980s, more than three million workers took jobs in other countries. In 1992 some 2,850,000 Egyptians were living abroad, including about one million in Libya and 850,000 in Saudi Arabia. In 2003 worker remittances to Egypt were \$2.9 billion.

The Egyptian government estimates that there are 3–5 million Sudanese refugees, some of whom have lived in Egypt for over 30 years. In 2000 there were 169,000 migrants living in Egypt. In 2005, the net migration rate was estimated as -0.22 migrants per 1,000 population. The government views the immigration level as satisfactory, but the emigration level as too low.

⁸ETHNIC GROUPS

Ethnic groups of Eastern Hamitic stock make up about 99% of the population of Egypt; these include Egyptians, Bedouins, and Berbers. They are a product of the intermixture of ancient Egyptians with the invaders of many millennia from various parts of Asia and Africa. The remaining 1% of the population is made up of minorities, including mainly Nubians, Armenians, Greeks, and other Europeans, primarily Italian and French.

⁹LANGUAGES

The language of most of the population is Arabic, a Semitic tongue; the 1971 constitution declares Arabic to be Egypt's official language. Dialects vary from region to region and even from town to town. English and French are spoken by most educated Egyptians and by shopkeepers and others. The ancient language of Pharaonic Egypt, a Hamitic tongue, survives vestigially in the liturgy of the Copts, a sizable Christian sect dating back to the 5th century AD. The Nubians of Upper Egypt speak at least seven dialects of their own unwritten language. There are a small number of Berber-speaking villagers in the western oases.

¹⁰RELIGIONS

The majority religion is Islam, of which the Sunnis are the largest sect. According to official estimates, 90% of the population are Muslim and 8–10% are Christian, with the Coptic Orthodox Church being the largest Christian denomination. Other denominations represented include Armenian Apostolic, Greek and Syrian Orthodox, Catholics (including Armenian, Chaldean, Greek, Melkite, Roman, and Syrian), and a variety of evangelical Protes-



LOCATION: 21°35′ to 31°35′ n; 25° to 36° e. BOUNDARY LENGTHS: Total coastline, 2,450 kilometers (1,520 miles); Israel, 255 kilometers (160 miles); Gaza strip 11 kilometers (7 miles); Sudan: 1,273 kilometers (790 miles); Libya, 1,150 kilometers (716 miles). TERRITORIAL SEA LIMIT: 12 miles.

tant denominations. The Baha'i faith is also represented. The Jewish community is extremely small.

The 1971 constitution declares Islam to be the state religion. Though the constitution provides for religious freedom, the government has a long history of infringements upon this right. Any religious practices that can be considered in conflict to Shariah (Islamic law) are prohibited and Article 98(F) of the Penal Code allows for prosecution for unorthodox practices and beliefs that are considered to be "insulting heavenly religions." Government discrimination extends to both Muslim fundamentalists and

Christians. In 2001, two men were convicted and sentenced to five and three years imprisonment under Article 98(F) for allegedly advocating a tolerance of homosexuality in the Islamic faith. In 2002, eight individuals were convicted under the same article for holding unorthodox Islamic beliefs and practices. Sentences ranged from three years imprisonment for two of the offenders to a one year suspended sentence for those who were not accused of promoting their beliefs to others. Proselytizing is generally considered a violation of Article 98(F).

¹¹TRANSPORTATION

Egypt's transportation system is well developed, with 64,000 km (39,770 mi) of roads in 2002, of which about 50,000 km (31,070 mi) were paved. In 2003, there were 2,282,760 passenger cars and 688,300 commercial vehicles registered. In 1982, in an attempt to alleviate Cairo's notorious traffic congestion, work began on a city subway system. The first phase, 5 km (3 mi) long, was completed in 1987 at a cost of some \$370 million. Cairo Metro, modeled after the Paris Metro, is the first subway to be built in Africa. Alexandria and Cairo are connected by both the Western Desert Highway, a high-speed toll road and the busier Delta Road. Railroads are managed by the state-owned Egyptian Railways, founded in 1852. As of 2004, there was some 5,063 km (3,149 mi) of standard gauge railway that linked all parts of the country. Alexandria and Port Said are the principal ports. Egypt's oceangoing merchant fleet of 77 ships totaled 1,194,696 GRT in 2005.

As of 2004, Egypt had some 3,500 km (2,175 mi) of inland waterways that include the Nile River, the Alexandria-Cairo Waterway, Lake Nasser, the 193.5 km (120 mi) Suez Canal and many other smaller canals in the Nile River delta. However, the Nile River and the Suez Canal are the country's main inland waterways. Steamer service on the Nile is an important means of domestic transport. The modern Suez Canal was constructed between 1859 and 1869 under the supervision of the French engineer Ferdinand de Lesseps. In 1875 Great Britain became the canal's leading shareholder, and the guarantor of its neutrality in 1888 under the Constantinople Convention. Management of the canal was entrusted to the privately owned Suez Canal Co. British rights over the canal were reaffirmed in the Anglo-Egyptian Treaty of 1936, then repudiated by Egypt in 1951. In 1956, Egypt nationalized the canal and placed it under the management of the Suez Canal Authority, which had paid former stockholders \$64 million by 1963. The canal was closed during the 1967 war with Israel and remained closed until 5 June 1975, when it resumed operations after having been cleared of mines and debris by teams of US, UK, and Egyptian engineers. During its first six months after resuming operations, the canal provided passage for a substantial number of dry-cargo ships but was used by only a comparatively small number of oil tankers, since the newer supertankers could not navigate the canal's 38-ft depth. The first phase of a project to widen and deepen the canal was completed in 1980, permitting ships of 53-ft draft (up to 150,000 tons) to pass through. The second phase includes increasing the navigable depth to 67 ft (up to 270,000 tons). Egypt also announced plans to build five tunnels under the canal and dig a second channel to permit the two-way passage of convoys; the first tunnel at the southern end of the canal was opened to traffic in 1980.

Cairo International Airport is used by numerous international airlines, including Egypt's own Egypt Air. In 2003, about 4.2 million passengers were carried on scheduled domestic and international flights. As of 2004, Egypt had an estimated 87 airports. In 2005 a total of 72 had paved runways, and there were 2 heliports.

¹²HISTORY

Egypt has the oldest recorded history in Western civilization, dating back 5,000 years. In early times, the desert provided protection against marauders, while the Nile River provided bread. There-

fore, by 3400 BC the civilization of Egypt was well developed. The country was united about 3100 BC by Menes (or Narmer), king of Upper Egypt, who conquered Lower Egypt and established the first of some 30 dynasties, ruled over by a divine king, or pharaoh. Menes created a centralized state; under his dynastic successors, trade flourished, and the hieroglyphic form of writing was perfected. During the so-called Old Kingdom, the pharaohs of the fourth dynasty (c.2613–2494 BC), of whom Cheops (Khufu) was the most notable, began to build the great pyramids as royal tombs. The twelfth dynasty of the Middle Kingdom (c.1991-1786 BC) built vast irrigation schemes and developed a thriving civilization at Thebes; under their rule, a system of cursive writing was developed. After a century of domination by Semitic peoples known as the Hyksos, who introduced the horse-drawn chariot, ancient Egypt attained its apex during the eighteenth dynasty (c.1570-1320 BC) of the New Kingdom, under pharaohs Thutmose III, who extended the empire into Asia as far as the Euphrates; Amenhotep III and his son, Amenhotep IV (Akhenaten, or Ikhnaton), who, with his queen, Nefertiti, attempted forcibly to replace Egyptian polytheism with monotheistic worship of the sun god Aten, or Aton; and the boy-king Tutankhamen.

In subsequent centuries, political instability weakened the kingdom, and Egypt was invaded by Assyria (673–663 BC), annexed by Persia (525 BC), and conquered by Alexander the Great (332 BC). Alexander established the Macedonian dynasty of the Ptolemies, which ruled Egypt from 323 to 30 BC. During this period, the city of Alexandria flourished as the intellectual center of the Hellenistic world. The best-known ruler of this dynasty was Queen Cleopatra VII (sometimes designated as VI), who was defeated, together with her lover Mark Antony, at the Battle of Actium in 31 BC by Caius Octavius, later the Roman emperor Augustus. After the official division of the Roman Empire following the death of Theodosius in AD 395, Egypt became part of the Eastern Roman (Byzantine) Empire.

Egypt played an integral role in the Muslim world after the Arab conquest by 'Amr ibn-al-'As in 639–42. Egypt's conquerors brought in settlers from Arabia and established firm control under the Abbasid caliphate (established in 749) and the Fatimids (909–1171), who founded Cairo as their capital in 969. The Fatimids were overthrown by Saladin (Salah ad-Din), founder of the Ayyubid dynasty, which gave way about 1250 to a local military caste, the Mamluks. The Mamluks continued to control the provinces after the conquest of Egypt by the Ottoman Turks in 1517.

Egypt remained a Turkish satrapy for four centuries. In 1805, an energetic Albanian soldier, Muhammad 'Ali, was appointed ruler (wali) of Egypt. He succeeded in establishing his own dynasty, which ruled the country, first under nominal Ottoman control and later as a British protectorate. Muhammad 'Ali destroyed Mamluk feudalism (already weakened by Napoleon's Egyptian campaign in 1798), stabilized the country, encouraged the planting of cotton, and opened the land to European penetration and development.

After the completion of numerous ambitious projects, including the Suez Canal (1869), Egypt became a world transportation hub and heavily burdened by debt. Ostensibly to protect its investments, England seized control of Egypt's government in 1882 and, at the time of the outbreak of World War I, made Egypt a protectorate. After the war, in 1922, the United Kingdom took account of the gathering momentum of Egyptian nationalism and

recognized Egypt as a nominally sovereign country under King Fuad, but retained control over the conduct of foreign affairs, defense, security of communications, and the Anglo-Egyptian Sudan. Militant nationalism was represented by the Wafd Party, led by Sa'ad Zaghlul Pasha and, after his death, by Nahas Pasha. The conditions of association were revised in the 1936 Anglo-Egyptian Treaty, under which Britain maintained armed forces only in specified areas and especially along the Suez Canal. In that year, Faruk ascended the throne.

Egyptian nationalism gathered further momentum in World War II, during which Egypt was used as an Allied base of operations, and in 1951 the government in Cairo abrogated the 1936 treaty. Royal extravagance, government corruption, the unsuccessful Palestine campaign against Israel in 1948, and delays in long-expected social and political reforms motivated a successful coup on 23 July 1952 by a group called the Society of the Free Officers. Faruk was dethroned and replaced by his seven-month-old son. A republic was proclaimed on 18 June 1953, with Gen. Muhammad Naguib (Najib), the nominal leader of the officers, as its first president. He, in turn, was forced out of power in 1954 by a younger man, Lt. Col. Gamal Abdel Nasser (Jamal 'Abd al-Nasir), leader of the revolution.

To increase the productive capacity of his country, Nasser entered into preliminary agreements with the United States, the United Kingdom, and the UN to finance in part a new high dam at Aswan. At the same time, he also negotiated economic aid and arms shipments from the Soviet Bloc when he was unable to obtain what Egypt needed from the West. Financial backing for the dam was subsequently withheld by the United States, whereupon, on 26 July 1956, President Nasser proclaimed the nationalization of the Suez Canal and announced that profits derived from its operations would be used for the building of the dam. (The last British occupation troops had been evacuated from their Suez Canal bases a month earlier.) The dam was completed with aid and technical assistance from the USSR.

Simultaneously, a crisis erupted between Egypt and Israel. Incidents involving Egyptian and Palestinian guerrillas (*fadayin*) and Israeli border patrols multiplied. On 29 October 1956, as part of a three-nation plot to bring down Nasser and reassert control over the Canal, Israeli armed forces swept into Egypt's Sinai Peninsula. The United Kingdom and France then issued an ultimatum to the belligerents to cease-fire. When Egypt rejected the ultimatum, Britain and France took military action in the Port Said area, at the northern end of the canal, landing troops and bombing Egyptian cities from the air. However, the intervention of the United States and the USSR, acting through the UN, led to the withdrawal of the British, French, and Israeli forces by March 1957.

On 1 February 1958, Egypt and Syria proclaimed their union in the United Arab Republic (UAR), under one head of state, one flag, a common legislature, and a unified army. The proclamation was approved by a plebiscite vote of 99.9% in Egypt and 99.98% in Syria. Nasser became president of the UAR, and a new cabinet was formed in March 1958, consisting of 2 Egyptian and 2 Syrian vice presidents, as well as 22 Egyptian and 12 Syrian ministers. Differing economic and political conditions prevented a complete fusion of the two regions, however. Nasser's economic measures were generally accepted, but his program of socialism and nationalization of banks and other commercial establishments were re-

sented and opposed by Syrian businessmen. Syrian opposition to the union was crystallized when Nasser eliminated the separate regional cabinets and set up a unified cabinet in August 1961. On 28 September, the Syrian army revolted, and two days later it proclaimed Syrian independence. Even after the failure of the merger with Syria, Egypt, consistent with its Arab unity ideology, persisted in its attempts to form a union with other Arab states. Cooperation agreements were signed with Iraq, Yemen, Syria again, and Libya during the 1960s and early 1970s. None of these agreements produced a lasting, meaningful political union.

One reason for these political maneuverings was the continuing tension with Israel, which again erupted into open warfare on 5 June 1967, after the UN Emergency Force had on 19 May been withdrawn from the Egyptian-Israeli border at Egypt's demand; on 23 May, Egypt closed the Gulf of Aqaba to Israeli shipping. Israel quickly crippled the Egyptian air force and occupied the Gaza Strip and the Sinai to the Suez Canal, which was blocked and remained so until June 1975. A cease-fire was established on 8 June 1967. On 22 November 1967, the UN Security Council passed a resolution calling on Israel to withdraw from occupied Arab territories and for the recognition by the Arab states of Israel's right to independent existence within peaceful and secured frontiers. But neither side would agree to peace terms, and Israel continued to occupy the Gaza Strip and the Sinai. During the years after 1967, a "War of Attrition" was fought along the Canal with each side shelling the other and Israeli planes bombing Egyptian cities.

When Nasser died on 28 September 1970, his vice president, Anwar al-Sadat, became president. After a political crisis that resulted in the dismissal from office in May 1971 of 'Ali Sabri and other left-wing leaders who had been close to Nasser (they were subsequently convicted of treason), President Sadat firmly established his hold on the government and began to implement pragmatic economic and social policies. Beginning in July 1971 with the announcement of a 10-year development program, he quickly followed with the introduction in September of a permanent constitution and a series of financial measures designed to give more freedom to the banking system and to encourage investment of foreign and domestic capital. In a surprise move on 18 July 1972, Sadat ordered the expulsion of the 15,000 Soviet military advisers and 25,000 dependents who had come to Egypt after the 1967 war. After the ouster of the Russians, Egypt was able to improve relations with the United States, Europe, and the more conservative Arab states, which provided substantial financial assistance under the Khartoum Agreement to replace Suez Canal revenues (which had ceased when the Canal was closed by the 1967 war with Israel).

Frustrated in his ambition to recover the Sinai, President Sadat broke the 1967 cease-fire agreement on 6 October 1973 by attacking Israeli forces in the Sinai Peninsula; this assault was coordinated with a Syrian attack on Israeli forces occupying the Syrian Golan Heights. After initial successes, the Egyptian strike forces were defeated by the rapidly mobilized Israeli troops, who then crossed the Canal south of Isma'iliyah, destroyed Egypt's surface-to-air missile sites, and cut off the Egyptian 3d Army. A cease-fire that came into effect on 24 October left Egyptian troops in the Sinai and Israeli troops on the west bank of the Canal. A series of disengagement agreements negotiated by US Secretary of State Henry Kissinger left Egypt in full control of the Canal and established a

UN-supervised buffer zone in the Sinai between the Egyptian and Israeli forces. In November 1975, the Sinai oil fields at Abu Rudeis and Ra's Sudr were returned to Egypt.

President Sadat took a bold step toward establishing peace with Israel by going to Jerusalem in November 1977 and by receiving Israeli Prime Minister Menachem Begin at Isma'iliyah the following month. In September 1978, he entered into negotiations with Begin, mediated by US President Jimmy Carter, at Camp David, Md., where the two Middle East leaders agreed to a framework for a comprehensive settlement of the conflict. Following further negotiations, Sadat signed the Egyptian-Israeli Peace Treaty in Washington, DC, on 26 March 1979. The treaty provided for the staged withdrawal of Israeli forces from the Sinai, which was completed on schedule by 25 April 1982; set limits on forces and armaments for both sides; established a UN force to supervise the terms of the treaty; and called for full normalization of relations. However, the two nations were unable to agree on the question of autonomy for the Palestinians of the West Bank of the Jordan and in Gaza, as provided for in the Camp David framework. For their roles as peacemakers, Sadat and Begin were jointly awarded the 1978 Nobel Peace Prize. But other Arab leaders denounced the accords and sought to isolate Egypt within the Arab world.

Domestically, Sadat encouraged a shift from Nasser's socialism to greater free-market conditions and some political liberalization, one result of which was an upsurge of activity by religious extremists. In early September 1981, Sadat ordered the arrest of 1,536 Muslims, Christian Copts, leftists, and other persons accused of fomenting violent acts. One month later, on 6 October, Sadat was assassinated in Cairo by four Muslim fundamentalists. The vice president, Muhammad Hosni (Husni) Mubarak, who had been Sadat's closest adviser, succeeded him as president, instituted a state of emergency, and immediately pledged to continue Sadat's policies, particularly the terms of the peace treaty with Israel. Relations with Israel cooled during 1982, however, especially after Israeli troops moved into Lebanon. In 1986, renewed efforts at normalization of diplomatic relations with Israel led to the resolution in Egypt's favor of a dispute over Taba, a tiny sliver of land, which had not been returned with the rest of the Sinai.

As a result of Arab fears of an Iranian victory over Iraq in their eight-year war (1980–88), Egypt, which has the largest army in the Arab world as well as an important arms industry, was welcomed back into the Arab fold following the 'Ammān Arab summit conference in November 1987. Egypt quickly renewed diplomatic relations with a number of Arab states and in May 1989 ended its isolation by rejoining the Arab League, the headquarters of which returned to Cairo. Mubarak continued Sadat's policies of moderation and peacemaking abroad and gradual political liberalization and movement towards free market reforms at home. In July 1989, he became chairman of the Organization of African Unity for one year. In 1990, Egypt played a key role in the coalition to expel Iraq from Kuwait and in 1993 and 1994 was active in promoting the Israeli-Palestinian peace accord.

Mubarak was reelected president in 1987 and 1993. Parliamentary elections in 1987 were termed the fairest since 1952; 100 members of the opposition were elected to the 458-seat chamber. Opposition political forces, however, had become increasingly disenfranchised over the years and after Mubarak's third election, he conceded to their concerns and announced the government

would hold a National Dialogue to hear the grievances of any legal political party. Representatives of the Muslim Brotherhood, an illegal but tolerated political grouping with massive appeal, were not invited. Just before the meeting, the Nasserists and the New World Party announced they would not participate, essentially nullifying the work of the congress.

In 1995, legislative elections were again held, but, unlike the 1990 polling, the opposition parties announced they would not boycott these elections. The elections were held on 29 November and 6 December and the ruling National Democratic Party (NDP) won 316 seats, losing several but retaining a vast majority. Although independents won more than 100 seats, nearly all of them were in reality firmly allied with the NDP. In January 1996, Mubarak replaced the sitting prime minister, Dr. Alif Sidqi, with Kamal Ahmed al-Ganzouri.

The most serious opposition to the Mubarak government comes from outside the political system. Religious parties are banned and, as a consequence, Islamic militants have resorted to violence against the regime, singling out Christian Copts and posing a threat to tourism, a major source of foreign exchange earnings. Starting in the mid-1990s, security forces cracked down hard on the militants, resorting to authoritarian measures, including arbitrary arrest, imprisonment, and torture to subdue the movement. However, it continued to gather strength, fueled by discontent with poor economic conditions, political autocracy, corruption, secularism, and Egypt's ties with the United States and Israel. In November 1997, militants murdered over 70 persons at a popular tourist site in Luxor. It was alleged that Gamma Islamiyya, one of Egypt's Islamic groups, was responsible for the attacks. However, in 1998 and 1999 the number of violent incidents decreased, and the government began releasing some of the jailed members of Islamist groups, said to number 20,000 by that time.

In September 1999, weeks after surviving an assassination attempt, Mubarak was elected to a fourth six-year term as president, running unopposed. Political opponents and Western observers criticized the ruling NDP's refusal to open up the political system, one result of which, they said, would be to channel some of the political passion now given to outlawed Islamists into legal political parties, who could then use it to create a more open society—thus further marginalizing the extremists. However, the government refused to implement electoral reforms. In February 2003, the state of emergency first declared in 1981 was renewed for another three years by President Mubarak.

Following the 11 September 2001 terrorist attacks on the United States, the United States called upon all states to adopt counterterrorism measures. The attacks on the United States gave Egypt a reason for increasing its restrictions on the Islamic opposition, including members of the Muslim Brotherhood and Gamaa Islamiyya. After 11 September, Egyptian authorities referred increasing numbers of cases of Islamic militants to military courts. One of the leaders of the attacks on the World Trade Center and the Pentagon, Muhammad Atta, was Egyptian, as is Ayman al-Zawhiri, the leader of Egyptian Islamic Jihad who is considered to be Osama bin Laden's second in command. The high-profile positions of these Egyptians in the al-Qaeda organization caused some to place increased scrutiny on Egypt's ability to control Islamic extremism.

Terrorist attacks on tourists and others continued into 2004 and

2005. In October 2004, bomb attacks targeted Israeli tourists on the Sinai peninsula; 34 people were killed. In April 2005, a suicide bomber killed three tourists in Cairo; later that month, another bomb attack in Cairo killed an Egyptian man. On 23 July 2005, nearly 90 people were killed in bomb attacks in the Red Sea resort of Sharm el-Sheikh.

In 2005 Egypt changed its constitution to allow the opposition to contest presidential elections. Potential candidates must meet strict criteria for participation, however, and religious parties remain banned. The Muslim Brotherhood—the only opposition organization with broad popular support—remains outlawed. In the presidential election held on 7 September 2005, Mubarak gained a fifth consecutive term as president. The election was the first under the new system whereby multiple candidates may stand. In previous elections, Egyptians voted yes or no for a single candidate chosen by parliament. In this election, all candidates were permitted to campaign freely and were given equal time on television. Mubarak faced nine opponents in the September election, although only two—Ayman Nour of the Tomorrow party, and Noaman Gomaa of the Wafd party—had any real following. Without monitors in place in most of the nearly 10,000 polling stations, Mubarak supporters engaged in various acts of voter intimidation. Other voting irregularities existed as well. The opposition to Mubarak came largely from a movement called "Kifaya" or "Enough." Kifaya supporters were permitted to protest without police intervention on the day of the election. Different groups affiliated with the Kifaya movement staged demonstrations for several months prior to the election.

In parliamentary elections held in November and December 2005, the Muslim Brotherhood won 34 seats, doubling the number of seats its members held in all of the last parliament, elected in 2000. Nevertheless, the Muslim Brotherhood's candidates run as independents, due to the outlaw status of the group. The Muslim Brotherhood solidified its position as the strongest opposition group in Egypt by winning an additional 42 seats in the second round of voting, and 12 in the third, to make a total of 88 seats in the new parliament. In total, the ruling NDP won 315 seats, noticeably fewer than the 388 it held in the outgoing parliament, but nonetheless still above the two-thirds majority necessary to control legislation. The elections were marred by clashes between voters and security forces, leaving 12 dead.

In April 2006 the parliament voted to extend the state of emergency, in place since 1981, until 2008.

¹³GOVERNMENT

On 25 March 1964, President Nasser proclaimed an interim constitution; it remained in effect until a permanent constitution, drafted by the National Assembly, was approved by the electorate in a plebiscite on 11 September 1971. The 1971 constitution declares Egypt to be a democratic socialist state and an integral part of the Arab nation. The state of emergency, in effect since the Sadat assassination in 1981, and tough new antiterrorism laws against Islamists have given the government sweeping powers of repression, reminiscent of the Nasser era.

The president of the republic is the head of state and supreme commander of the armed forces. He appoints and retires as many vice presidents and cabinet members as he wishes; he also appoints the prime minister. In addition, he appoints and retires civil, military, and diplomatic personnel in accordance with the law. The president's power to declare war and conclude treaties with foreign countries is subject to the approval of the People's Assembly, a unicameral legislative body consists of 444 elected and 10 appointed members serving five-year terms. A 264-member advisory body, the Shura Council, was formed in 1980. Until 2005, the People's Assembly nominated the president, who had to be confirmed by plebiscite for a six-year term. The constitution was amended by popular referendum in 1980 to permit Sadat to serve more than two terms. Vice President Mubarak, who became president upon Sadat's assassination, was confirmed in that office in national referendums in October 1981, 1987, 1993, and 1999.

An amendment passed by parliament in May 2005 and approved in a public referendum provides that the president is to be elected in direct public elections to be contested by more than one candidate. In the presidential election held in September 2005, Mubarak was opposed by nine candidates. Official results had Mubarak winning 88.5% of the vote, with voter turnout at 23%. Ayman Nour of the Tomorrow party, who came in second place, took 7.3% of the vote, and Noaman Gomaa of the Wafd party came in third with 2.8%.

Suffrage is universal at age 18.

¹⁴POLITICAL PARTIES

Since the founding of the republic in 1953, the president and his army colleagues have dominated Egyptian politics. The Arab Socialist Union (ASU; founded by President Nasser as the Egyptian National Union in 1957) was the sole legal political party until 1976, when President Sadat allowed three minor parties to participate in parliamentary elections. In 1978, Sadat replaced the ASU with his own organization, the National Democratic Party (NDP), of which he became chairman. In elections held in June 1979, the NDP won 342 seats in the People's Assembly; the Socialist Labor Party (SLP), 29 seats; the Liberal Socialist Party, 3; and independents, 8. In 1980, however, Sadat denounced the SLP as the "agent of a foreign power," and 13 of the party's deputies defected either to join the NDP or to become independent members of the legislature, thus reducing the number of SLP seats to 16.

In January 1982, President Mubarak was elected without opposition as chairman of the NDP. In elections held in May 1984, the NDP won 390 seats in the National Assembly. The New Wafd (Delegation) Party, the middle class successor of the dominant party of the pre-Nasser period allied with the Muslim Brotherhood, won 58. In the 1987 Assembly elections, the ruling NDP again won about 70% of the vote. Seventeen percent voted for an alliance of Socialist Labor, Liberal Socialist and, under their banner (religious parties are banned), the Muslim Brotherhood; 11% voted for the New Wafd. Elections in 1990 drew only some 25% of eligible voters when the opposition boycotted the poll, charging unfair and undemocratic procedures.

In 1995, the opposition contested the elections, but to little effect. Balloting was held on 29 November and the NDP won a huge majority (317) of the body's 444 seats. Although independents won more than 100 seats, they are so closely allied with the NDP that nearly all of them joined the party after the elections. The New Wafd Party won 6 seats; the National Progressive Unionist Party won 5; the Socialists won 1; and the Nasserists won 1.

In elections for the National Assembly held in October and No-

vember 2000, the NDP took 353 of 444 elected seats. The New Wafd Party won 35; the New Delegation Party won 7; the National Progressive Unionist Party took 6; the Nasserists won 3; the Liberal Party took 1 seat; independents won 37 seats and 2 seats remained vacant.

Since the beginning of a campaign of terror against tourists and Egypt's Coptic minority, the government has clamped down on Islamist parties, notably the Muslim Brotherhood, which had always been technically illegal. The Mubarak regime has resorted to strict authoritarian measures and holds thousands of suspected Islamic militants in prison. In November and December 2005, the Muslim Brotherhood won a total of 88 seats in the parliamentary elections; the NDP took 315 seats. Non-Muslim Brotherhood-affiliated parties took 14 seats, including the neo-liberal Wafd Party, traditionally recognized as Egypt's largest opposition party. The rest of the seats were won by independents.

¹⁵LOCAL GOVERNMENT

Egypt traditionally has been divided into two regions: Lower Egypt (Wagh al-Bahari), north of Cairo, and Upper Egypt (As-Sa'id), south of the capital. Under the local government system established in 1960, Egypt is organized into 26 governorates, each headed by an appointed governor. The governorates are responsible for social, health, welfare, and educational services and for the social and economic development of their region. They are also required to supervise the city and village councils, which are constituted in a similar manner. Real authority resides in Cairo in a highly centralized regime, heavily burdened by bureaucracy. Since 1994, village mayors, who were previously elected, have been appointed by the Ministry of the Interior.

¹⁶JUDICIAL SYSTEM

The judicial system is based on English common law, Islamic law, and Napoleonic codes subject to judicial review by the Supreme Court and the Council of State, which oversees the validity of administrative decisions. A tension exists between civil law derived from France and competition from promoters of Islamic law. Islamic activists succeeded in amending the constitution to state that Shariah (Islamic) law is in principle the sole source of legislation. However, Shariah applies primarily to Muslims with regard to family, personal status, and inheritance matters, and non-Muslims have been allowed to maintain separate legislation in all matters except inheritance. Egypt accepts compulsory International Court of Justice (ICJ) jurisdiction, with reservations.

Simple police offenses, misdemeanors, and civil cases involving small amounts are subject to the jurisdiction of single-judge summary tribunals. The trial courts of the central tribunals, consisting of three justices each, sit in cases exceeding the jurisdiction of summary courts and also consider appeals. Traffic in narcotics and press offenses, considered serious crimes, are tried by the courts of appeals of the central tribunals in the first instance, sitting as assize courts. There are seven courts of appeals—at Cairo, Alexandria, Tantā, Al-Manşurah, Asyut, Bani-Souef, and Ismailia—which sit in chambers of three judges. The highest tribunal is the Court of Cassation, composed of 30 justices, which sits in panels of at least 5 justices.

The 1971 constitution declares that the judiciary is independent of other state powers and that judges are independent and

not subject to enforced retirement. The Supreme Constitutional Court is responsible for enforcing adherence to laws and regulations and for interpreting legislation and the constitution. The Office of the Socialist Public Prosecutor is responsible to the People's Assembly for the security of the people's rights, the integrity of the political system, and other matters.

The president appoints all civilian judges, from nominations by the Supreme Judicial Council, a body designed to assure the independence of the judiciary and composed of senior judges, lawyers, law professors, and the president of the Court of Cassation. Judges are appointed for life, with mandatory retirement at age 64. The judiciary has demonstrated a good degree of independence from the executive branch.

The state of emergency in place since 1981 after the assassination of President Anwar Sadat led to detention without due process for many persons. Emergency security courts try suspected terrorists whose only recourse upon conviction is an appeal for clemency to the president or prime minister.

¹⁷ARMED FORCES

Total active armed forces in Egypt numbered 468,500 in 2005. There were also 497,000 reservists divided among all services. The Army had 340,000 active personnel, equipped with 3,855 main battle tanks, 412 reconnaissance vehicles, 520 armored infantry fighting vehicles, 4,750 armored personnel carriers and 4,348 artillery pieces. The Egyptian Air Force in 2005 had 30,000 active personnel, which were equipped with 572 combat capable aircraft, including 218 fighters, 223 fighter ground attack aircraft and 115 attack helicopters. The Air Defense Command is a separate service. As of 2005, active personnel numbered 80,000. Equipment included both missile and gun-based air defense batteries. The Egyptian Navy had an estimated 18,500 active personnel, including 2,000 coast guard personnel. Major naval units included four tactical submarines, one destroyer, 10 frigates, 48 patrol/coastal vessels and 15 mine warfare ships. Egypt's paramilitary forces were estimated at 330,000 active members, including a national guard of 60,000, a central security force of 325,000, and 12,000 border guards. Egypt's defense budget in 2005 was \$2.5 billion.

¹⁸INTERNATIONAL COOPERATION

Egypt joined the United Nations as a charter member on 24 October 1945 and participates in ECA, ESCWA, and all the nonregional specialized agencies. The country is a member of the WTO. It belongs to the African Development Bank, the Arab Monetary Fund, COMESA, G-15, G-24, G-77, the Organization of the Islamic Conference (OIC), the Council of Arab Economic Unity, the New Partnership for Africa's Development (NEPAD), the Community of Sahel and Saharan States (CENSAD), and the African Union (AU). It is also a member in OAPEC, a permanent observer at the OAS, and a partner in the OSCE.

Between 1958 and 1973, Egypt made several attempts to establish united or federated states with its Arab neighbors. Egypt and Syria formed the United Arab Republic from February 1958 to September 1961, when Syria broke away; the United Arab States, consisting of Egypt, Syria, and Yemen, survived formally from March 1958 through December 1961, although never a political reality; and a federation between Egypt, Syria, and Iraq, officially established in April 1963, was never implemented. On 1 January

1972, Egypt, Syria, and Libya established the Federation of Arab Republics, but to little practical effect. A formal merger attempt between Egypt and Libya, nominally consummated on 1 September 1973, dissolved in practice when relations between the two countries soured. Egypt became the first Arab state to normalize relations with Israel following the conclusion of the 1979 peace treaty. As a result of this act, however, Egypt's membership in the League of Arab States was suspended; Egypt did not rejoin the League until 1989. Arab League headquarters are in Cairo. Egypt plays a key role in the peace process between Israel and the Palestinian Authority. Egypt is part of the Nonaligned Movement and a member of the Permanent Court of Arbitration.

In environmental cooperation, Egypt is part of the Basel Convention, the Convention on Biological Diversity, Ramsar, CITES, the London Convention, International tropical Timber Agreements, the Kyoto Protocol, the Montréal Protocol, MARPOL, the Nuclear Test Ban Treaty, and the UN Conventions on the Law of the Sea, Climate Change, and Desertification.

¹⁹ECONOMY

The Egyptian economy has been historically agricultural, with cotton as the mainstay. Land prices are extremely high because of the shortage of arable land, and output of food is not sufficient to meet the needs of a 1.9% population growth rate over the 2001–05 period. Although Egypt has expanded its private sector in recent years, industry remains centrally controlled and for the most part government owned; since the 1950s, the government has developed the petroleum, services, and construction sectors, largely at the expense of agriculture.

Egypt's significant economic growth rate from 1975 to 1981, made possible in large measure through foreign aid and credits, had declined to about 5% by 1986. Revenues for 1985–86 from petroleum exports, Suez Canal traffic, tourism, and remittances from Egyptians working abroad—all mainstays of the Egyptian economy—were eroded in the wake of sharp declines in international oil prices and developments in the Iran-Iraq war. The inflation rate grew from less than 5% annually in the 1960s to nearly 23% by 1986, reflecting worldwide price increases and the government's deficit spending. Egypt's economic position was strengthened when the Gulf states and the United States rewarded the Egyptians for their role in forming the Arab anti-Iraq coalition, reducing external debt to about \$40 billion in 1990.

In the early 1990s, the collapse of world oil prices and an increasingly heavy debt burden led Egypt into negotiations with the IMF for balance-of-payments support. As a condition of the support, Egypt embarked on a comprehensive economic reform and structural adjustment program, under the aegis of the IMF and the World Bank. Egypt succeeded in stabilizing the macroeconomic fundamentals necessary for sustained economic growth: the budget deficit was around 1.3% of GDP, and the inflation rate held steady at 3.8% in 1999. However, progress toward privatizing and streamlining the public sector and liberalizing trade policy was slow. Consequently, despite the improvements, the economy has not experienced the economic growth necessary to reduce unemployment (around 10.9% in 2004, but unofficial estimates are more than twice that figure) and generate the targeted 6-7% growth rates in the GDP (GDP growth averaged 3% over the 2001-05 period). The inflation rate over the 2001-05 period averaged 5.2%,

and the budget deficit had reached 6.2% of GDP in 2003.

Remittances from Egyptians working abroad have aided the Egyptian economy. Reform legislation in the areas of intellectual property rights, mortgage laws, and legislation developing banking and capital markets have made the business climate more favorable to investment. A more economically liberal cabinet was appointed in mid-2004, which announced far-reaching plans for economic reform. In September of that year, Egypt pushed through custom reforms, proposed income and corporate tax reforms, reduced energy subsidies, and privatized several enterprises. The tourism sector feared a downturn in tourist numbers when Islamic terrorists attacked resorts in the Sinai Peninsula in 2004 and 2005, but the industry performed better than expected. The development of an export market for natural gas is something for which Egypt strives, but improvement in the capital-intensive hydrocarbons sector does not ameliorate Egypt's chronic unemployment problem.

²⁰INCOME

The US Central Intelligence Agency (CIA) reports that in 2005 Egypt's gross domestic product (GDP) was estimated at \$337.9 billion. The CIA defines GDP as the value of all final goods and services produced within a nation in a given year and computed on the basis of purchasing power parity (PPP) rather than value as measured on the basis of the rate of exchange based on current dollars. The per capita GDP was estimated at \$4,400. The annual growth rate of GDP was estimated at 4.5%. The average inflation rate in 2005 was 5.4%. It was estimated that agriculture accounted for 15% of GDP, industry 36.7%, and services 48.4%.

According to the World Bank, in 2003 remittances from citizens working abroad totaled \$2.961 billion or about \$44 per capita and accounted for approximately 3.6% of GDP. Foreign aid receipts amounted to \$894 million or about \$13 per capita and accounted for approximately 1.1% of the gross national income (GNI).

The World Bank reports that in 2003 household consumption in Egypt totaled \$59.55 billion or about \$881 per capita based on a GDP of \$82.4 billion, measured in current dollars rather than PPP. Household consumption includes expenditures of individuals, households, and nongovernmental organizations on goods and services, excluding purchases of dwellings. It was estimated that for the period 1990 to 2003 household consumption grew at an average annual rate of 4.2%. In 2001 it was estimated that approximately 44% of household consumption was spent on food, 7% on fuel, 3% on health care, and 17% on education. It was estimated that in 2000 about 16.7% of the population had incomes below the poverty line.

²¹LABOR

Egypt's civilian labor force increased from 14.8 million in 1990 to 16.8 million in 1994, to an estimated 21.34 million in 2005. In 2002, agriculture accounted for 27.5% of the workforce, with 51.9% in services, and 20.6% in industry. Unemployment was estimated at 10% in 2005.

Egyptian workers obtained the legal right to organize trade unions in 1942. However, private sector unions remain the exception, rather than the rule. In 2005, there were 23 trade unions, all of which were required to be members of the Egyptian Trade Union Federation (ETUF). The ETUF in 2005 had four million

members. Approximately 25% of the Egyptian workforce were union members and were employed at state-owned companies. Collective bargaining is permitted, but is handled through a labor consultative council that includes employer, worker and government representatives. Strikes are prohibited while these procedures are in effect. So-called "wildcat strikes" are prohibited. The government sets wages, benefits and job classifications for government and other public sector employees. In the private sector, employee compensation is set according to the country's laws on minimum wages.

For children in the nonagricultural sector, the law sets the minimum working age at 14 or at the age when basic schooling is completed (which is 15), whichever is higher. In addition, minors under the age of 18 are legally limited to the type of work and the conditions under which it is performed. However, child labor remains a problem. In 2005, an estimated two million children were working. The minimum wage for public-sector employees differed among sectors. The maximum number of hours that can be worked was 48 hours per week. Overtime rates of pay begin at 36 hours, with an extra differential rate for daytime and nighttime hours. Minimum rates, in conjunction with a series of bonuses and other benefits generally triples the amount, thus offering a worker and a family with a decent living standard. Enforcement of health and safety regulations is sporadic.

²²AGRICULTURE

During the 1970s, despite substantial investment in land reclamation, agriculture lost its position as the dominant economic sector. Agricultural exports, which accounted for 87% of all merchandise export value in 1960, fell to 35% in 1974 and to 13% by 2004. In 2003, agriculture accounted for 16% of GDP and 34% of employment.

Cotton has been the staple crop, but it is no longer important as an export. Production in 1999 was 243,000 tons. Egypt is also a substantial producer of wheat, corn, sugarcane, fruit and vegetables, fodder, and rice; substantial quantities of wheat are also imported despite increases in yield since 1970, and significant quantities of rice are exported. Citrus, dates, and grapes are the principal fruits by acreage. Agricultural output in tons in 2004 included corn, 5,800,000; wheat, 7,199,000; rice, 6,150,000; potatoes, 1,950,000; and oranges, 1,750,000. The government exercises a substantial degree of control over agriculture, not only to ensure the best use of irrigation water but also to limit the planting of cotton in favor of food grains. However, the government's ability to achieve this objective is limited by crop rotational constraints.

Egypt's arable area totals about 3.4 million hectares (8.4 million acres), about one-quarter of which is land reclaimed from the desert. However, the reclaimed lands only add 7% to the total value of agricultural production. Even though only 3% of the land is arable, it is extremely productive and can be cropped two or even three times per year. Most land is cropped at least twice a year, but agricultural productivity is limited by salinity, which afflicts an estimated 35% of cultivated land, and drainage problems.

Irrigation plays a major role in a country the very livelihood of which depends upon a single river; 99.9% of the arable land is irrigated. Most ambitious of all the irrigation projects is that of the Aswan High Dam, completed in 1971. A report published in March 1975 by the National Council for Production and Eco-

nomic Affairs indicated that the dam was successful in controlling floodwaters and ensuring continuous water supplies, but that water consumption had been excessive and would have to be controlled. Some valuable land was lost below the dam because the flow of Nile silt was stopped, and increased salinity remains a problem. Further, five years of drought in the Ethiopian highlands—the source of the Nile River's water—caused the water level of Lake Nasser, the Aswan High Dam's reservoir, to drop to the lowest level ever in 1987. In 1996, however, the level of water behind the High Dam and in Lake Nasser reached the highest level since the completion of the dam. Despite this unusual abundance of water supply, Egypt can only utilize 55.5 billion cu m (1.96 trillion cu ft) annually, according to the Nile Basin Agreement signed in 1959 between Egypt and Sudan. Another spectacular project designed to address the water scarcity problem is the New Valley (the "second Nile"), aimed at development of the large artesian water supplies underlying the oases of the Western Desert. Total investment in agriculture and land reclamation for the government's Third Plan (1993-1997) was E£16,963 million.

The agrarian reform law of 1952 provided that no one might hold more than 190 feddans for farming and that each landholder must either farm the land himself or rent it under specified conditions. Up to 95 additional feddans might be held if the owner had children, and additional land had to be sold to the government. In 1961, the upper limit of landholding was reduced to 100 feddans, and no person was allowed to lease more than 50 feddans (1 feddan = 0.42 hectares). Compensation to the former owners was in bonds bearing a low rate of interest, redeemable within 40 years. A law enacted in 1969 reduced landholdings by one person to 50 feddans. By the mid-1980s, 90% of all land titles were for holdings of less than five feddans, and about 300,000 families, or 8% of the rural population, had received land under the agrarian reform program. According to a 1990 agricultural census, there were some three million small land holdings, almost 96% of which were under five feddans (2.1 hectares/5.2 acres). Since the late 1980s, many reforms attempting to deregulate agriculture by liberalizing input and output prices and by eliminating crop area controls have been initiated. As a result, the gap between world and domestic prices for Egyptian agricultural commodities has been closed.

The government plans massive irrigation and development projects to create new communities to alleviate population intensity in the valley, with the objective of increasing the percentage of populated areas from 5.3% to 25% of Egypt's total area. These projects are centralized in southern Egypt, by the Suez Canal, and Sinai. The government plans to create a new delta in the south of the Western Desert parallel to the Nile, adding 540,000 feddans (1,134,000 hectares/2,802,000 acres) to the cultivated area, to be irrigated by the Nile's water.

²³ANIMAL HUSBANDRY

Because of the very intensive cultivation of the soil, little land is available for animal husbandry, but efforts were made in the 1980s to increase the output of fodder per land unit and the productivity of livestock raising. In 2005, the estimated livestock population included 95,000,000 chickens, 3,960,000 goats, 5,150,000 sheep, 3,920,000 head of buffalo, 4,500,000 head of cattle, and 30,000

hogs. Livestock products in that year included 2,300,000 tons of cow milk, 1,433,000 tons of meat, and 240,000 tons of eggs.

²⁴FISHING

Fishing is concentrated in the Nile Delta and River and in the Mediterranean and Red seas. The catch of sea fish amounted to 160,319,174 tons in 2003. The inland catch was 715,074 tons. Mullet and eels are caught in the Delta and sardines in the Mediterranean. Egypt's production from aquaculture amounted to 445,181 tons. Total fish production from capture and aquaculture was 875,990 tons in 2003. There is a small-scale freezing and canning industry. Nevertheless, Egypt has been a net importer of fish. In the early 1980s, new fish-farming facilities were established at Maryut in the Delta.

²⁵FORESTRY

There are no forests in Egypt. In 2003, Egypt imported \$791.2 million in forest products. The construction and furniture-making industries rely on wood imports. Furniture production engages about 40,000 persons and is concentrated in the Damietta Governorate in the northern part of the Nile Delta. Softwood products come mostly from Russia, Sweden, and Finland; hardwood products from Romania, Croatia, and Bosnia.

²⁶MINING

In recent decades, crude oil, natural gas, and petroleum products have dominated Egypt's mineral industry. However Egypt is also a producer of ferroalloys, gold, iron ore, primary aluminum, steel, secondary copper, lead and zinc, and construction materials such as clay, gypsum, gemstones, dimension stone and raw materials to make glass. Among nonfuel minerals, phosphate rock (around the Red Sea, along the Nile, and in the Western Desert) and iron ore were the most important in terms of value and ore grade. In 2003 Egypt also produced manganese ore, titanium, ilmenite, asbestos, barite, cement, bentonite, fire clay, kaolin, crude feldspar, fluorspar, gypsum and anhydrite, lime, nitrogen, salt, soda ash, sodium sulfate, basalt, dolomite, granite, dimension stone, gravel, limestone, marble blocks (including alabaster), glass sand, construction sand, talc, soapstone, pyrophyllite, and vermiculite, and there were occurrences of gold, ocher, sulfate of magnesia, and nitrate of soda. The government was engaged in efforts to partially privatize mining and metal assets. Although mineral resources have been exploited in Egypt since antiquity, including gemstones and zinc, some regions of the country remained geologically unexplored. Extraction of limestone, clay, and gypsum during World War II rose in response to the Allied armies' urgent demand.

In 2003, Egypt produced 1.5 million metric tons of phosphate rock, unchanged from 2002, but up from 972,000 metric tons in 2001. Output of iron ore and concentrate was 2.5 million metric tons in 2003, unchanged since 2001. Development of an iron ore mine and steel plant near Aswan ceased in 2000 when the government charged the promoters with misappropriating public funds. Higher-quality deposits were being exploited in the Western Desert. Gold and copper deposits were not of sufficient grade to justify profitable extraction.

²⁷ENERGY AND POWER

Egypt is an important non-OPEC energy producer. (OPEC is the Organization of the Petroleum Exporting Countries.) Commercial quantities of oil were first found in 1908, and more petroleum was found in the late 1930s along the Gulf of Suez. Later, large oil fields were discovered in the Sinai Peninsula, the Gulf of Suez, the Western Desert, and the Eastern Desert. The Abu Rudeis and Ra's Sudr oil fields in the Sinai, captured by Israel in 1967, were returned to Egyptian control in November 1975, and the remaining Sinai oil fields reverted to Egyptian control by the end of April 1982. Egypt's proven crude oil reserves were estimated at 3.7 billion barrels as of 1 January 2005. Oil production in 2004 was estimated at 698,000 barrels per day, (down from 922,000 barrels per day in 1996), of which crude oil accounted for 594,000 barrels per day. Approximately 50% of Egypt's oil production comes from the Gulf of Suez, with the Western Desert, Eastern Desert, and the Sinai Peninsula as country's three other primary producing areas. Domestic consumption was estimated at 564,000 barrels per day in 2004. Net oil exports in that same year were estimated at 134,000 barrels per day. The Suez Canal and the 322-km (200-mi) Sumed Pipeline from the Gulf of Suez to the Mediterranean Sea are two routes for oil from the Persian Gulf, which makes Egypt a strategic point of interest in world energy markets. Although the Suez Canal Authority (SCA) has deepened the canal so that it can accommodate the largest bulk freight carriers, the canal was scheduled to be deepened a further 20 m (66 ft) by the end of 2006 to accommodate very large crude carriers (VLCCs).

Egypt operates nine refineries that are capable of processing crude oil at an estimated rate of 726,250 barrels per day, as of 1 January 2005. The largest refinery is the El-Nasr facility located at Suez. It is able to process 146,300 barrels per day.

Major discoveries in the 1990s have given natural gas increasing importance as an energy source. According to data from Egypt's Ministry of Petroleum, the country's reserves of natural gas are estimated at 66 trillion cu ft, as of 1 January 2005, but probable reserves have been placed at or more than 120 trillion cu ft. Since the early 1990s, significant deposits of natural gas have been found in the Western Desert, in the Nile Delta and offshore from the Nile Delta. Domestic consumption of natural gas has also risen as a result of thermal power plants converting from oil to natural gas. As of 2002, Egypt's production and consumption of natural gas are each estimated at 941 billion cu ft.

The Egyptian electric power system is almost entirely integrated, with thermal stations in Cairo and Alexandria and generators at Aswan. In 2002, output was estimated at 81.3 billion kWh, of which nearly 85% was from fossil fuels and 15% was from hydropower (mostly from the Aswan High Dam). In the same year, consumption of electricity totaled 75.719 billion kWh. Total installed capacity was estimated at 17.6 million kW, as of 1 January 2002.

A \$239 million electricity network link with Jordan was completed in 1998. In late 2002 Egypt announced that it would coordinate a regional energy distribution center to coordinate energy distribution among the nations of the region, including Egypt, Jordan, Syria, Lebanon, Iraq, Libya, Tunisia, Algeria, and Morocco.

²⁸INDUSTRY

Egypt at the time of the 1952 revolution was much further advanced industrially than any other Arab country or indeed any country in Africa except South Africa. Under the socialist Nasser administration, the government coordinated industrial expansion and the establishment of an industrial base. As a result, bureaucracy and a dependence on political directives from the government became common to Egyptian industry. Since the early 1990s the government has promoted privatization as a way to eventually increase industrial output.

Industry accounted for 33% of GDP in 2004, and employed 17% of the labor force. The industrial production growth rate in 2004 was 2.5%. Major industrial products included textiles, chemicals (including fertilizers, polymers, and petrochemicals), pharmaceuticals, food processing, petroleum, construction, cement, metals, and light consumer goods. The clothing and textiles sector is the largest industrial employer.

Greater Cairo, Alexandria, and Helwan are Egypt's main industrial centers, producing iron and steel, textiles, refined petroleum products, plastics, building materials, electronics, paper, trucks and automobiles, and chemicals. The Helwan iron and steel plant, 29 km (18 mi) south of Cairo, using imported coke, processes iron ore mined near Aswan into sheets, bars, billets, plates, and blooms.

The petroleum industry accounts for approximately 40% of export earnings. Egypt is encouraging oil exploration, but natural gas is becoming the focus of the country's oil and gas industries. In 2005, the country's first liquefied gas export terminal began operations. A large natural gas field off the Mediterranean coast of the Egyptian city of Damietta was discovered in 2002. Natural gas reserves in the country were estimated at 66 trillion cubic feet (Tcf) in 2005, based on new finds.

Egypt's industrial sector has undergone major reforms since World Bank adjustment programs went into effect during 1991, privatizing and restructuring state owned enterprises. Some of the companies in important non-oil industries are technically in the private sector, but control still remains with the government.

²⁹SCIENCE AND TECHNOLOGY

Founded in 1971, the Academy of Scientific Research and Technology in Cairo is the national body responsible for science and technology. Egypt also has 12 specialized learned societies in the fields of agriculture, medicine, science, and technology. The National Research Center, also in Cairo, carries out research in pure and applied sciences. The Ministry of Agriculture has 20 attached research institutes in Cairo and Giza. Twenty other institutes conduct research in medicine, science, and technology.

In 2000, (the latest year for which the following data is available) research and development (R&D) expenditures totaled \$438.522 million or 0.19% of GDP. In 2002, high technology exports totaled \$13 million, or 1% of manufactured exports. For the period 1990-01 there were 366 technicians and 493 researchers per million people actively engaged in R&D.

Located in Cairo are museums devoted to agriculture, geology, railways, and marine technology. In addition to polytechnic institutes in Cairo and Mansoura, Egypt in 1996 had 13 universities offering courses in basic and applied sciences. In 1987–97, science

and engineering students accounted for 12% of college and university enrollments.

³⁰DOMESTIC TRADE

Cairo and Alexandria are the most important commercial centers. Virtually all importers, exporters, and wholesalers have offices in one or both of these cities. Egypt's retail trade is dominated by a large number of small privately-owned shops and vendors. Government cooperatives with hundreds of outlets also combine wholesale and retail activities. The principal retail centers have general and specialized stores as well as large bazaars. Smaller bazaars and open markets are found in the towns and villages. There are large wholesaling markets for meat and produce in Cairo, Alexandria, and Mansoura. The franchising of fast food restaurants and retail chains continues to grow quickly, with both Americanand Egyptian-based companies holding franchises.

Though most farms are privately owned, manufacturing is largely controlled by the public sector. Domestic industries include textiles (especially in cotton), food processing, and vehicle assembly. In 2001, about 51% of the work force was employed in the service sector, which also accounts for about 50% of GDP.

Government hours are 8 AM to 2 PM, Saturday to Wednesday. Business hours vary widely. Typically, a business schedule in summer would be 8 AM to 2 PM; in the winter, from 9 AM to 1 PM and from 5 to 7 PM, Saturday through Wednesday. Friday is the Muslim holy day, and most people do not work on Thursdays. While the official language is Arabic, commercial firms frequently employ English or French for business correspondence. Haggling or in Arabic, *momarsa* (auction), is a standard business process for determining a fair price for goods and services in Egypt. The Cairo International Trade Fair, held every spring, has been an important promotional event for a number of years.

³¹FOREIGN TRADE

Before 1973, when Egypt was linked to the then-Soviet Union, 55% of its exports went to Soviet bloc countries, which supplied 30% of its imports. In 1999, the EU countries were the market for about 35% of Egypt's exports, and provided Egypt with 36% of its imports. The US provided some 14% of Egypt's imports and re-

(In millions of US dollars)					
Country	Exports	Imports	Balance		
World	6,160.7	10,892.7	-4,732.0		
Italy-San Marino-Holy See	757.7	537.8	219.9		
Bunkers, ship stores	566.7		566.7		
United States	520.9	1,272.9	-752.0		
India	465.0	146.6	318.		
Free zones	384.9	1,529.7	-1,144.8		
Spain	287.9	127.5	160.4		
Netherlands	228.0	178.9	49.		
Saudi Arabia	185.3	252.8	-67.		
France-Monaco	166.5	448.7	-282.		
United Kingdom	147.0	262.4	-115.4		

ceived over 12% of its exports. Trade with Libya and Saudi Arabia has increased in recent years. Petroleum replaced cotton and cotton products as Egypt's principal export in 1976. Fuel exports accounted for 37% of Egypt's estimated \$3.5 billion in merchandise exports in 1999. Other exports included textile yarn and cotton (7%), and fabric, and finished garments (7.9%).

In 2004, Egypt's major exports were: finished products (38.4% of all exports); petroleum and petroleum products (38.3%); semifinished products (7.1%); and cotton, textiles, and garments (4.1%). Major imports were intermediate goods (29.5% of all imports); investment goods (22%); petroleum and petroleum products (14.1%); and consumer goods (durables and nondurables, 14%).

Egypt's leading markets in 2004 were: the United States (35.7% of all exports); the EU (34.6%); Arab countries (12.3%); and Asia (8.7%). Leading suppliers that year were: the EU (30.5% of all imports); the United States (23.5%); Asia (14.7%); and Arab countries (7.9%).

³²BALANCE OF PAYMENTS

Structural reforms instituted in the early 1990s have helped Egypt to slowly try to take care of its debt. Total outstanding debt stood at \$33.75 billion in 2004. However, Egypt's annual trade deficit has increased steadily during the late 1990s and early 2000s. The structural trade deficit stood at \$9.3 billion in 2004. Merchandise exports, which continue to be dominated by oil, rose strongly to \$12.3 billion in 2004, from \$9 billion in 2003. However, imports soared by more than 40% to \$21.6 billion. The wider trade deficit was offset by a considerable strengthening of the services (fueled by tourism and Suez Canal revenues) and current transfers surpluses, leaving the current-account surplus little changed at 4.7% of GDP. The current-account surplus averaged 2.8% of GDP over the 2001–05 period.

The government has attempted in recent years to improve the balance of payments situation through monetary and foreign ex-

(In millions of US dollars)				
Current Account		3,743.0		
Balance on goods	-4,201.0			
Imports	-13,189.0			
Exports	8,987.0			
Balance on services	4,599.0			
Balance on income	-254.0			
Current transfers	3,599.0			
Capital Account				
Financial Account		-5,725.0		
Direct investment abroad	-21.0			
Direct investment in Egypt	237.0			
Portfolio investment assets	-25.0			
Portfolio investment liabilities	-18.0			
Financial derivatives				
Other investment assets	-4,651.0			
Other investment liabilities	-1,248.0			
Net Errors and Omissions		1,575.0		
Reserves and Related Items		407.0		

International Monetary Fund, 2004.

change policies that have kept interest rates high and made access to credit and foreign exchange for imports difficult. These policies, while improving the balance of payments situation, have had an overall negative impact on economic growth and the country's ability to encourage foreign investment.

33BANKING AND SECURITIES

The National Bank of Egypt, founded in 1898, had as a private institution the exclusive right to issue currency and act as the government's banker. In January 1961, although permitted to retain its commercial banking business, it was divested of its central banking function, which was given to the newly established Central Bank of Egypt. In 1957, when foreign banks refused to finance Egypt's cotton crop after the Suez Canal was nationalized, the government took over foreign banks and insurance companies. By the end of 1962, all banks had been nationalized. The number of registered banks dwindled to only four by 1971.

As of 1999, there were 69 banks operating in Egypt: 4 stateowned commercial banks; 29 commercial banks; 33 investment banks, and 7 specialized banks; including 20 foreign bank branches. The four state-owned commercial banks-the National Bank of Egypt, the Bank of Alexandria, the Banque du Caire, and the Banque Misr-dominate the sector due to their size in terms of assets, deposit base, and branches (an average of 200 branches each), accounting for 55% of the banking system's total assets. The Central Bank of Egypt supervises all banks in Egypt except for Misr African International Bank, the Arab International Bank, and the Egypt Export Development Bank. The national stronghold on the system becomes apparent when the public-sector banks' shares in joint-venture banks are taken into account, which reveals the big four to be holders of over 90% of the total assets of commercial banks. The dominance of the public sector is heightened if the National Investment Bank (NIB) is included. Holding the long-term resources mobilized by the social security system, the NIB possesses roughly 25% of total bank deposits. Private sector ownership accounted for less than 30% of the banking sector in 2002, while the total assets of Egypt's banks in the same year amounted to \$72 billion.

In 1975, the public sector was allowed to perform transactions freely with all banks, which became largely free to exercise all banking functions. The government's "open door" policy toward banking permitted international banks of good standing to establish branches in Egypt and exempted those banks from regulations governing the control of foreign exchange. In 1991, foreign exchange rates were liberalized. In 1992 and 1993, laws were passed allowing foreign bank branches to deal in Egyptian currency. In order to bring the Egyptian banking sector into line with international banking norms, banking law 155 of 1998 established a legal basis for the privatization of the four public-sector banks, but by 2002 this process was just getting started.

The International Monetary Fund reports that in 2001, currency and demand deposits—an aggregate commonly known as M1—were equal to \$14.9 billion. In that same year, M2—an aggregate equal to M1 plus savings deposits, small time deposits, and money market mutual funds—was \$65.8 billion. The discount rate, the interest rate at which the central bank lends to financial institutions in the short term, was 11%.

Egyptians habitually have invested their funds in real estate, in

foreign countries, or in gold. In June 1992, a comprehensive Capital Markets Law was passed, sparking a revival of the Cairo and Alexandria exchanges that had been dormant since 1961 nationalization. In 1994, Egypt had one of the world's best-performing stock markets, but the primary stock market remained thin. Most investors preferred to establish closed companies and to resort to bank loans. Stock trading in the secondary market was also limited. Nevertheless, Egypt's first corporate bond since 1951, issued by the German-Egyptian Hoechst Orient in May 1994, was almost three times oversubscribed. In 2004, the Egyptian stock market's capitalization totaled \$38.516 billion. In that same year, a combined total of 792 companies where listed on the Cairo and Alexandria Stock Exchanges. Trading volume (by value) in 2004 totaled \$5.608 billion, up from \$3.278 billion in 2003.

³⁴INSURANCE

Until the 1950s, insurance companies operating in Egypt were mostly branches of foreign institutions. In July 1961, Egypt promulgated laws nationalizing all insurance companies. From 1996, the insurance market was dominated by four public-sector insurance companies (one of which was a re-insurance company), although three private-sector companies existed. Two joint ventures with foreign firms operated in the free zones. The domestic insurance market was closed to foreign companies, although they were able to operate as minority partners in Egypt's eight free zones.

As part of its IMF agreement, the government pushed a new, if still restrictive, insurance law through the People's Assembly in early May 1995. This allowed foreign access to the domestic market on condition that the foreign company owned no more than a 49% stake in the insurance company, that the manager of the company was Egyptian, and that the company met the capitalization requirement of \$9 million. By 1998, the Egyptian parliament had passed a law allowing 100% ownership by foreign insurance companies, and complete privatization of public-sector insurance companies, but little progress has been made towards these goals. In 1999, there were 12 national insurance companies practicing in Egypt, and by 2003 there was \$566 million in direct insurance premiums written, with nonlife premiums accounting for \$386 million. Misr was the country's top nonlife insurer, with gross nonlife written premiums of \$139.2 million in 2003. Al Chark was the top life insurer in that same year, with gross life premiums written of \$55.2 million.

³⁵PUBLIC FINANCE

The US Central Intelligence Agency (CIA) estimated that in 2005 Egypt's central government took in revenues of approximately \$18 billion and had expenditures of \$24.5 billion. Revenues minus expenditures totaled approximately -\$6.5 billion. Public debt in 2005 amounted to 93.6% of GDP. Total external debt was \$28.95 billion.

The International Monetary Fund (IMF) reported that in 2002, the most recent year for which it had data, budgetary central government revenues were ££77,773 million and expenditures were ££100,739 million. The value of revenues in US dollars was us\$17,283 million and expenditures \$22,386 million, based on a market exchange rate for 2002 of us\$ = ££4.5000 as reported by the IMF. Government outlays by function were as follows: general public services, 35.7%; defense, 10.1%; public order and safety,

5.7%; economic affairs, 9.8%; housing and community amenities, 4.0%; health, 4.9%; recreation, culture, and religion, 9.6%; education, 19.2%; and social protection, 0.9%.

³⁶TAXATION

As of 2005, Egypt's standard corporate tax rate was 40%, although there was a reduced rate of 32% for industrial companies, and profits made through export operations. Branches of foreign companies are treated the same as domestic companies. Oil production and prospecting companies are subject to a 40.55% tax on their profits.

Personal income tax is assessed according to a progressive schedule with a top rate of 40%.

The main indirect tax is the general sales tax (GST), set at 10% for most products, and 25% on a few others. Services are taxed at lower rates of 5% and 10%. There are also stamp duties that range from ranging from ££100 to ££600 (roughly, \$15 to \$100).

³⁷CUSTOMS AND DUTIES

Customs duties in Egypt serve not merely for protection but also for revenue. Under-invoicing is common, prompting customs officials to add 10–30% of invoice value to calculate the true value. In September 2004, Egypt's president issued a decree that reduced administrative fees and tariffs on imported goods. Generally, primary foodstuffs and raw materials were subject to a 2% ad valorem duty, followed by a 5% duty on capital goods, a 12% duty on intermediate goods, a 22% duty on nondurable consumer goods, a 32% duty on nondurable consumer goods, a 32% duty on nondurable consumer goods. In addition, customs fees and tariffs on information technology machines, spare parts and equipment have been. However, items such as alcoholic beverages, tobacco and automobiles with engines larger than 2000 cc are subject to higher rates. Egypt assesses a 2% or 4% service fee on imports (depending on the cus-

(In millions of pounds, budgetary central government figures)				
Revenue and Grants	77,773	100.0%		
Tax revenue	51,726	66.5%		
Social contributions				
Grants	3,713	4.8%		
Other revenue	22,334	28.7%		
Expenditures	100,739	100.0%		
General public services	36,014	35.7%		
Defense	10,218	10.1%		
Public order and safety	5,759	5.7%		
Economic affairs	9,862	9.8%		
Environmental protection				
Housing and community amenities	4,068	4.0%		
Health	4,915	4.9%		
Recreational, culture, and religion	9,709	9.6%		
Education	19,305	19.2%		
Social protection	889	0.9%		
() data not available or not significant.				

toms duty assigned to the commodity) and a 5-25% sales tax is added to the final customs value of imports.

Free zones have been established in Alexandria, Cairo (Nasr City), Port Said, Ismailia, Damietta, Safaga, Sohag, and Suez; these are exempt from customs duties.

³⁸FOREIGN INVESTMENT

Egypt has declared that foreign private capital is both desired and welcome and that foreign capital investment has a place in the country's economic development. Investors in approved enterprises are assured of facilities for transfer of profits, withdrawal of capital, and employment of necessary foreign personnel. In 1974, Egypt sought specifically to encourage capital investments from multinational corporations in the West, so new projects financed with foreign capital were protected, capital was freed for reexport within five years of its investment in Egypt, and investment profits earned within Egypt were allowed transfer abroad. In 1991, all foreign exchange transfer restrictions were lifted.

The main laws governing foreign investment are the Capital Market Law of 1992, as amended to increase stock market regulation in 1998; the Investment Incentives and Guarantees Law of 1997, establishing the regime for free trade zones (FTZs); and a series of laws in 1998 setting conditions for private (including foreign) participation in public banks, insurance, maritime transport, electricity distribution, and telecommunications.

Depending on their size, location, and other characteristics, new projects financed with foreign capital are exempt from taxation for five to ten years; in addition, payments of interest on foreign loans are not taxable and investors are exempt from certain customs duties. There is one basic condition for approval: the project must be on an approved list in the fields of industrialization, mining, energy, tourism, transportation, reclamation and cultivation of barren land, or animal husbandry. Applications must be made to the General Authority for Arab Investment and the Free Zones, which consists of the minister of state for Arab and foreign economic cooperation and seven other members. The bidding process for contracts has been made more transparent, but Egyptian bids have preference up to 15% above foreign bids. Since 1991, Egypt has liberalized its foreign trade by reducing the number of items on its list of banned imports. In 1990, the list covered 37% of all imports; in 1992, 11%; and in 1999, only apparel was banned. The use of other nontariff barriers on imports and export restrictions has also been reduced. Bureaucratic barriers, however, still hamper investment. FTZs offer exemption from import duties, sales taxes, and taxes and fees on capital goods. A 1% tax is charged on warehoused goods and on exports from assembly plants. Investments are often located in the free zones of Alexandria, Cairo (Nasr City), Port Said, Ismailia, Damietta, Safaga, Sohag, and Suez. In 2003, to deal with the chronic shortage in foreign exchange, a law was passed requiring that 75% of foreign exchange earnings be converted into local currency.

A new Ministry of Investment was created in July 2004 to oversee investment policy, coordinating among the various ministries with investment-related areas of responsibility.

From 1992, foreign direct investment (FDI) inflow was about \$1 billion a year. As of 2005, FDI stock totaled \$15–\$20 billion. Inflows of FDI peaked in 1999 at nearly \$3 billion, but then fell to \$1.2 billion in 2000, to \$510 million in 2001, and to only \$184 mil-

lion in the first three quarters of fiscal year 2003/04. In terms of portfolio investment, the Egyptian stock market declined nearly 60% in 2001, and did not recover by 2004.

The United Kingdom is Egypt's largest foreign investor, followed by the United States; both countries are very active in investing in the oil and gas sector. Other major investing countries are France, Italy, and Arab countries.

³⁹ECONOMIC DEVELOPMENT

At the time of the 1952 revolution, Egypt presented the familiar picture of a dual economy, having a small modern sector developed within a tradition-bound society. A rapidly expanding population was pressing hard on limited agricultural resources; there were severe problems of poverty, unemployment, unequal distribution of income and wealth, disease, political corruption, and illiteracy. Rapid industrialization was viewed as essential to economic improvement. The revolution was both a national revolution, Egyptianizing the economy by ridding it of foreign influence, and a social revolution, developing a "democratic, cooperative, socialist" society. The promised "socialism" was not at that time doctrinaire; it was pragmatically selective in its application. A major objective was the diversion of private investment from land into industry. In this earlier period, industrialization also was fostered through government creation and expansion of industrial firms.

In July 1961, in a major policy shift, socialist decrees brought virtually all economic activity under government ownership or control. The Charter for National Action, which elaborated the philosophy of Arab socialism, was approved by the National Congress of Popular Forces on 1 July 1962. It is clear that the Egyptian government had decided that industrialization and improvement of living standards could come only through central planning and direct government ownership and control of virtually the entire system of production and foreign trade.

Egypt inaugurated its first five-year development program in 1960. By the end of 1965, national income had increased in the five-year period by 39.6%; 171,000 new jobs had been created; and wages and salaries had increased by 54%. A second five-year development plan (1966-70) was canceled in 1967 because of the Arab-Israeli war, and annual plans were instituted. Shortly after the 1973 war, President Sadat introduced an "open door" economic development program that confirmed Egypt's socialist policy but decentralized decision making in the public sector, removed government constraints on the private sector, and attracted foreign private capital by liberalizing financial and trade regulations. As a result, most public-sector industries developed rapidly during the 1973-79 period. A five-year development plan (1980-84) was replaced in 1982 by the new plan for 1982-87, of which the public sector was allocated 76.5% of the total funds. Of fixed investments in development projects, the industrial and mining sector was to receive 26%, transport and communications 16%, agriculture 12%, housing 11%, and electric power 8%. By 1987/88-1991/92 investment allocation for the public sector dropped to 62% and to 42% in the 1992/93-1996/97 plan. It aimed at the privatization of several sectors by encouraging the private sector to invest more capital. Egypt at the end of the 1990s was able to attract more foreign investment, cut the inflation rate, and decrease budget deficits.

As of the early 2000s, the state still controlled virtually all heavy industry, although agriculture was in private hands, and has been

deregulated, with the exception of the cotton and sugar sectors. This and other efforts at privatization have increased the growth of the economy. At the end of 2004, total public debt amounted to 102.74% of gross domestic product (GDP), and foreign debt amounted to \$33.75 billion. A general sales tax was extended to the wholesale and retail levels of business in 2001. Increased spending on infrastructure projects in the early 2000s widened budget deficits once more. In 2003, after a series of currency devaluations, Egypt adopted a floating exchange rate mechanism—the Egyptian pound was no longer pegged to the dollar.

Although such events as the 1997 terrorist attacks at Luxor, the 11 September 2001 terrorist attacks on the United States, and the wars in Afghanistan and Iraq dampened the growth of tourism in Egypt, which experienced below-average growth rates in this sector, tourist arrivals were 10 times higher than global averages over the 2000–03 period, and attracted some 25% of tourist arrivals to the Middle East. There were more than six million visitors to Egypt in 2003. This growth in arrivals generated \$4.6 billion in tourism receipts, accounting for 22% of total exports of goods and services, and 39% of services exports, making tourism the largest foreign currency earner in Egypt. In 2004, tourism was estimated to generate some \$6.1 billion in revenue, although terrorist attacks in the Sinai Peninsula in 2004 and 2005 contributed to below-target tourist arrivals.

⁴⁰SOCIAL DEVELOPMENT

Employees pay 10–13% of their wages toward old age, disability, and survivor pensions. Retirement is set at age 60. A death grant and a funeral grant is also available. Employed persons aged 18 or older are covered by work injury insurance, except for casual workers, domestic workers, and the self-employed. Unemployment legislation has been in place since 1959 and covers all employed persons in the public and private sectors. It is funded by contributions from employers with deficits covered by the government.

Equality of the sexes is provided by law, but many aspects of law and traditional practice discriminate against women. Under Egyptian law, only males can transmit citizenship to their children or spouses. Women have won employment opportunities in a number of fields, but Egyptian feminists fear these gains will be halted by resurgent Islamic fundamentalism. Muslim female heirs receive half of the amount of a male heir, and Christian widows of Muslims retain no inheritance rights. The government continues its efforts to eradicate the widespread practice of female genital mutilation (FGM). Domestic abuse and violence is common. Because the concept of family integrity supersedes the well-being of the woman, few women seek redress from authorities.

Christian minorities in Egypt are often subject to discrimination and harassment. Extremists have attacked churches and have killed Christians. They sometimes face discrimination in obtaining higher education and employment. Muslim converts to Christianity have been subject to harassment by police and have been charged under the Penal Code.

Human rights abuses of torture, extrajudicial killings, and prolonged pretrial detentions are on the decline. Arbitrary arrest and detention continue, and prison conditions remain poor. The government restricts freedom of press, assembly, religion, and expression. Islamic extremists also engaged in terrorist attacks, killing civilians. Human rights organizations do not have legal recognition,

but they do operate openly.

⁴¹HEALTH

Nearly all Egyptians have access to health care. Between 1982 and 1987 (during the first five-year plan), the government established 14 public and central hospitals, 115 rural health units, and 39 rural hospitals. The total number of beds increased by 9,257 during this period (to a total in 1985 of 96,700). In 1987, 190 general and central hospitals were established (26,200 beds), as well as 2,082 rural health units, and 78 village hospitals. In 2000, 95% of the population had access to safe drinking water and 94% had adequate sanitation. As of 2004, there were an estimated 212 physicians, 276 nurses, 27 dentists, and 68 pharmacists per 100,000 people.

Serious diseases in Egypt include schistosomiasis, malaria, hookworm, trachoma, tuberculosis, dysentery, beriberi, and typhus. Although malaria and polio cases were small in number, nearly 1,444 measles cases were reported in 1994. In 1999, Egypt vaccinated children up to one year old against tuberculosis; diphtheria, pertussis, and tetanus (94%); polio; and measles (95%). Of children under age five, 4% were malnourished as of 2000.

As of 2000, 56% of reproductive-age women practiced contraception. Abortion is legal only for medical reasons. The overall death rate was estimated at 7.6 per 1,000 inhabitants in 2002 and the infant mortality rate in 2005 was 32.59 per 1,000 live births. Life expectancy in 2005 was 71 years.

A full 80% of all Egyptian women undergo female genital mutilation. There are no specific laws against this practice. Egypt planned to expand its health insurance, with the target of covering 75% of the population. Total health care expenditure was estimated at 3.8% of GDP.

The HIV/AIDS prevalence was 0.10 per 100 adults in 2003. As of 2004, there were approximately 12,000 people living with HIV/AIDS in the country. There were an estimated 900 deaths from AIDS in 2003.

⁴²HOUSING

Prior to 1952, most Egyptians lived in mud huts. Post revolutionary governments, however, have actively concerned themselves with housing. In order to encourage rural housing activities on unfertile soil, "extension areas" have been allocated for villages. Efforts have been made to provide low-rent housing in towns; the units were constructed in cooperation with the Reconstruction and Popular Dwellings Co., in which the government held a share. Assisted by the state, which grants long-term and low-interest loans, cooperative societies also engage in housing construction. The state affords facilities for cooperatives to acquire land from the religious foundations.

Despite these efforts, Egypt's housing shortage remains acute, with about one million units needed in urban areas. Housing construction was a major priority of development plans in the 1980s, but it was considered likely that it would take many years for Egypt's housing deficit to be met. The greatest shortage is in low-cost housing.

According to the 1996 census, there were about 9.6 million apartments and 4.5 million rural homes throughout the country. About 2.6 million units were built in the period 1981–1999. There were nearly 400 slum/squatter areas housing over seven million people. In 1998, government subsidies helped build about 63,000

housing units. The new housing demand has been estimated at about 750,000 per year. In 2004, only about 260,000 units were available for sale. About 1.8 million housing units are vacant, partly because tenants can not afford the cost of rent, but also because rent controls translate into low rents in some areas and landlords feel that the cost of maintenance would be higher than their return.

⁴³EDUCATION

The Education Act of 1953 provided free and compulsory education for all children between the ages of 6 and 15. The nine years of basic education is split into six years of primary education and three years of preparatory studies. Secondary schools cover three-year programs in either general or technical studies. Some students opt for a five-year advanced technical studies program for secondary school. The curriculum was updated in 1995 and includes a greater emphasis on vocational training, as well as on physics and foreign languages. The general secondary education certificate entitles the holder to enter a university.

In 2001, about 13% of children between the ages of four and five were enrolled in some type of preschool program. Primary school enrollment in 2003 was estimated at about 91% of age-eligible students. In 2001, secondary school enrollment was about 78% of age-eligible students; 80% for boys and 76% for girls. It is estimated that about 91% of all students complete their primary education. The student-to-teacher ratio for primary school was at about 22:1 in 2003; the ratio for secondary school was about 17:1.

A decree of 23 July 1962 provided free tuition at all Egyptian universities. The traditional center for religious education in the Muslim world is Al-Azhar in Cairo, which in 1983 celebrated 1,000 years of teaching as the oldest continuously operating school in the world. Al-Azhar offers instruction in three faculties and 14 affiliated institutes and maintains its own primary and secondary schools. There are a total of 13 universities, and numerous institutes of higher learning.

There is also the American University in Cairo, which offers a wide range of undergraduate and graduate courses, as well as an American school in Cairo and one in Alexandria. The American Research Center in Cairo is supported by US universities and museums. It was established in 1948 to encourage the exchange of archaeologists and other researchers in almost all fields of interest.

Adult education, under the Ministry of Education, is increasingly important. Since 1993 the government conducted a campaign against illiteracy. Business firms are required to combat illiteracy among their employees. Recent university graduates are being hired to lead literacy classes, and armed forces recruits are also expected to teach. In addition, the government has set up 3,000 oneclass schools to teach a nontraditional study plan. These schools are aimed at girls who are unlikely to attend formal schooling, and as a result, are likely to remain illiterate. The schools provide vocational training and lessons on income generating businesses, in addition to the more traditional classes in Arabic, religion, sciences and arithmetic. In 2003, about 19% of the tertiary age population were enrolled in some type of higher education program. The adult literacy rate for 2004 was estimated at about 55.6%, with 67.2% for men and 43.6% for women. As of 1999, public expenditure on education was estimated at 4.7% of GDP.

⁴⁴LIBRARIES AND MUSEUMS

In 2003 the Bibliotheca Alexandria was established on the same site of the ancient library destroyed in a fire 2,000 years before. Bibliotheca Alexandria is the largest library in the Middle East and serves as a cultural center with exhibit areas, planetarium, and conference center. Egypt's other major libraries are the Egyptian National Library (2.5 million volumes), Alexandria University Library (with 15 collections, of which the largest—belonging to the Faculty of Arts—numbers 141,300 volumes), and the Cairo University Library (more than 1.4 million volumes). The National Library also functions as the main public library for the nation's capital and supervises 11 branch libraries located throughout the country. The Municipal Library in Alexandria contains one of the country's largest public library collections, with 23,390 Arabic and 35,400 European volumes.

One of the most important special libraries is the Scientific and Technical Documentation Division of the National Research Center at Cairo, which has the best collection of scientific and technical material in the Arab world. American University in Cairo sponsors a library system of nearly 400,000 volumes (primarily English language) and holds the Creswell Collection of Islamic art and architecture, comprising about 3,200 bound volumes. In all, Egyptian libraries affiliated with institutions of higher education hold over 35 million volumes. Assuit University sponsors 16 libraries with an approximate total of 177,274 Arabic volumes and 167,120 foreign books, as well as hundreds of periodicals.

The Egyptian National Museum, founded in 1902, contains unique exhibits from prehistoric times up to the 3rd century AD, and it also has a notable Department of Antiquities, established in 1835, which supervises excavations and administers archaeological museums. There are many specialized museums, including the Coptic Museum, devoted to the history of the old Christian Monophysites; the Museum of Islamic Art; the Greco-Roman Museum; the Agricultural Museum; the State Museum of Modern Art; the Islamic Archaeological Museum; the Railway Museum; and the Cotton Museum. There is a museum dedicated exclusively to the work of Mohmoud Mokhtar in Cairo. Several former royal palaces have been transformed into museums: the Al-Gawhara Palace in Cairo (a converted 19th-century Ottoman palace), Ras at-Tin Palace in Alexandria, and Al-Montazah Palace in Montazah-Alexandria.

⁴⁵MEDIA

Telephone, telegraph, radio, and television services are operated by the state-owned Telecommunication Organization. In 2003, there were an estimated 127 mainline telephones for every 1,000 people; about 99,500 people were on a waiting list for telephone service installation. The same year, there were approximately 84 mobile phones in use for every 1,000 people.

As of 1999, there were 42 AM and 14 FM radio stations and 42 television stations, broadcasting mostly in Arabic. In 2003, there were an estimated 339 radios and 229 television sets for every 1,000 people. The same year, there were 21.9 personal computers for every 1,000 people and 39 of every 1,000 people had access to the Internet. There were 28 secure Internet servers in the country in 2004.

The two leading newspapers, with their estimated 2002 daily

circulations, are *Al-Ahram* (*The Pyramid*; 900,000) and *Al-Akhbar* (*The News*; 780,000). *Al-Jumhuriyah* (*The Republic*; 900,000) is the official publication of the government; *Al-Ahram* is the unofficial publication. The leading evening paper is *Al-Misa'a* (405,000). There is also an English-language newspaper, the *Egyptian Gazette* (40,000). *Arev* is a daily Armenian paper. There are two weekly Greek publications, *Phos* (20,000) and *Tachydromos-Egyptos* (2,000). *Le Journal D'Egypte* (weekly, 72,000) and *La Reforme* (daily) are the leading French publications.

On 23 May 1960, all Egyptian newspapers were nationalized and subjected to censorship. President Sadat ended formal press censorship in 1974, but the following year he set up a government council to supervise the newspapers. In 1981, President Mubarak revoked the ban on opposition newspapers, but the press remains sensitive to the wishes of the government. The Middle East News Agency is under the supervision of the information section of the Ministry of National Guidance. The constitution does provide for freedom of speech and press, though the government exercises control through media ownership, oversight, and a monopoly on resources such as newsprint.

⁴⁶ORGANIZATIONS

Most organizations in Egypt serve occupational and professional (particularly agricultural) goals. The land reform law makes it compulsory for landholders who have obtained land under it to join cooperative societies (such as the Egyptian Seed Association) to help supply them with tested seeds, tools if available, and possibly markets. Several multinational organizations are based in Egypt, including the African Farmers Association and the Arab Labor Organization. The International Labour Organization has an office in Cairo. There are many chambers of commerce, representing various cities and various economic groups. The Federation of Egyptian Chambers of Commerce is in Cairo.

There are scholastic and archaeological, accounting, economic, historical, and other learned organizations. A national Academy of Scientific Research and Technology was established in 1971. The Egyptian Medical Association promotes research and education on health issues and works to establish common policies and standards in healthcare. There are also several associations dedicated to research and education for specific fields of medicine and particular diseases and conditions.

Egypt serves as a multinational center for many sports organizations, including Arab federations for boxing, fishing, basketball, judo, gymnastics, and fencing, to name a few. Many youth organizations are affiliated with religious institutions. Scouting programs are active, as are chapters of the YMCA/YWCA. The Egyptian Association of Women promotes higher education and professional training for women.

The multinational Arab Organization for Human Rights is based in Cairo. There are national chapters of the Red Crescent Society, CARE, the Society of Saint Vincent de Paul, UNICEF, and Caritas.

⁴⁷TOURISM, TRAVEL, AND RECREATION

Passports and visas are required of tourists. Visitors arriving from most African, American, and Caribbean countries need either a certificate of vaccinations against yellow fever or a location certificate from the Sudanese government stating that they have not been in southern Sudan within the previous six days.

Tourism has been a major foreign exchange earner. It grew steadily after the end of the Iran-Iraq war. There were 6,044,160 foreign visitors in 2003, almost 69% of whom came from Europe. The 136,510 hotel rooms with 273,020 beds had an occupancy rate of 59%. Tourism receipts totaled \$4.7 billion. The average length of stay that year was eight nights. Principal tourist attractions include the pyramids and Great Sphinx at Giza, the Abu Simbel temples south of Aswan, the Valley of the Kings at Luxor, and the Muhammad Ali Mosque in Cairo. Rides are available on *fellucas*, traditional sailing boats of the Nile. Popular pastimes among Egyptians include card playing, movie-going, and sports such as football (soccer), swimming, tennis, and horse racing.

In 2005, the US Department of State estimated the daily cost of staying in Cairo at \$239. Expenses in Alexandria were \$242 per day.

⁴⁸FAMOUS EGYPTIANS

Egypt's first recorded ruler, or pharaoh, was Menes (or Narmer, fl.3100? BC), who united the southern and northern kingdoms and founded the capital at Memphis. Notable successor pharaohs included Cheops (Khufu, fl.26th cent. BC), who built the Great Pyramid at Giza; Thutmose III (r.1504?–1450 BC), who greatly extended the empire through conquest; Amenhotep III (r.1417–1379 BC), who ruled at the summit of ancient Egyptian civilization and built extensive monuments; his son Amenhotep IV (Akhenaten, or Ikhnaton, r.1379–1362 BC), who, with his queen, Nefertiti, instituted a brief period of monotheism; and Tutankhamen (r.1361–1352 BC), whose tomb containing valuable treasures was found practically intact in 1922. Cleopatra VII (69–30 BC) was involved in the political conflicts of the Romans.

Philo Judaeus (13? BC-AD 50?) attempted to combine Greek philosophy with Judaism. Ptolemy (Claudius Ptolemaeus, fl.2d cent. AD) was the foremost astronomer of ancient times. Egyptian-born Plotinus (AD 205?–270) was a neoplatonic philosopher in Rome.

The most notable of Egypt's rulers under the Muslim caliphate was Saladin (Salah ad-Din, 1138–93), sultan of Egypt and Syria and founder of the Ayyubid dynasty. The founder of Egypt as a part of the Ottoman Empire was Muhammad 'Ali (1769–1849), of Albanian origin, the first of a dynasty that ended with the deposition of Faruk in 1952. 'Arabi Pasha (Ahmad 'Arabi, 1841?–1911) led a popular uprising against British intervention in 1882 but was defeated. Later, the fiery political fight against British rule was waged by Sa'ad Zaghlul Pasha (1860?–1927), a founder of the Nationalist Party, Wafd.

No one had greater influence on Egypt during the 1950s and 1960s than Gamal Abdel Nasser (Jamal 'Abd al-Nasir, 1918–70), the moving spirit of the army's revolt against the monarchy in 1952. As prime minister (1954–56) and president (1956–70), Nasser set Egypt on its socialist course and attempted to unify the Arab world through confederation. His successor as president, Anwar al-Sadat (as-Sadat, 1918–81), continued Nasser's policies but with important modifications, especially in relation to Israel; with Menachem Begin he shared the Nobel Peace Prize in 1978 and nego-

tiated the Egypt-Israel Peace Treaty of 1979. Upon Sadat's assassination in 1981, Muhammad Hosni (Husni) Mubarak (b.1928), who had been air force chief of staff (1969–72) and vice-president (1975–81), became president of Egypt. Mohamed ElBaradei (b.1942) is the Director General of the International Atomic Energy Agency (IAEA). ElBaradei and the IAEA were jointly awarded the Nobel Peace Prize in 2005.

The poet Sami al-Barudi (1839-1904) wrote popular and highly regarded verses about Islam's heroic early age. 'Abbas al-Aqqad (1889-1964) has been called the greatest contemporary Arab poet and the most original Arab writer. Involved in a political plot, he was jailed and composed an Arab "De Profundis" about his life in prison. Taha Husayn (1889-1973), the most widely known modern Egyptian intellectual leader, was minister of education from 1950 to 1952. The poet and essayist Malak Hifni Nasif (1886-1918) sought an improvement in the status of women. Ahmad Zaki Abu Shadi (1892-1955) was a renowned poet, essayist, and dramatist. Mahmud Taymur (1894-1973), a leading dramatist, wrote popular social satires and comedies. Um Kalthum (Fatma al-Zahraa Ibrahim, 1898?-1975) was the most famous singer of the Arab world. Mohammed Hassanein Heikal (b.1923), journalist and author, was the outspoken editor of the influential newspaper Al-Ahram (1957–74) until he was forced by the government to resign. In 1988, Naguib Mahfouz (b.1912) won the Nobel Prize for Literature. Ahmed Hassan Zewail (b.1946) is an Egyptian-American chemist, and the winner of the 1999 Nobel Prize in chemistry for his work on femtochemistry.

⁴⁹DEPENDENCIES

Egypt has no territories or colonies.

⁵⁰BIBLIOGRAPHY

Asante, Molefi K. *Culture and Customs of Egypt*. Westport, Conn.: Greenwood Press, 2002.

Bunson, Margaret. *Encyclopedia of Ancient Egypt*. New York: Facts on File, 2002.

Goldschmidt, Arthur. *Historical Dictionary of Egypt*. 3rd ed. Lanham, Md.: Scarecrow, 2003.

——. *Historical Dictionary of Egypt*. [computer file] Boulder, Colo.: netLibrary, Inc., 2000.

Harik, Iliya F. *Economic Policy Reform in Egypt*. Gainesville: University Press of Florida, 1997.

Rossellini, Ippolito. *The Monuments of Egypt and Nubia*. Cairo: American University in Cairo Press, 2003.

Shaw, Ian (ed.). *The Oxford History of Ancient Egypt*. Oxford: Oxford University Press, 2000.

Supples, Kevin. *Egypt*. Washington, D.C.: National Geographic Society, 2002.

Weiss, Dieter. *The Economics and Politics of Transition to an Open Market Economy: Egypt.* Paris: Organisation for Economic Cooperation and Development, 1998.

Zeilig, Leo and David Seddon. *A Political and Economic Dictionary of Africa*. Philadelphia: Routledge/Taylor and Francis, 2005. Zuehlke, Jeffrey. *Egypt in Pictures*. Minneapolis: Lerner, 2003.



EQUATORIAL GUINEA

República de Guinea Ecuatorial



CAPITAL: Malabo (formerly Santa Isabel)

FLAG: The flag is a tricolor of green, white, and red horizontal stripes; a blue triangle joins them at the hoist. The arms in the center of the white stripe hold a cotton tree (the national symbol), six stars—one for each physical division of the country—and the motto "Unidad, Justicia, Paz."

ANTHEM: *Himno Nacional*, beginning "Caminemos pisando la senda de nuestra inmensa felicidad" ("Let us walk on the path of our immense happiness").

MONETARY UNIT: Communauté Financière Africaine franc (CFA Fr), which was originally pegged to the French franc, has been pegged to the euro since January 1999 with a rate of 655.957 CFA francs to 1 euro. CFA Fr1 = \$0.00208 (or \$1 = CFA Fr480.56) as of 2005. There are coins of 1, 2, 5, 10, 25, 50, 100, and 500 CFA francs and notes of 50, 100, 500, 1,000, 5,000, and 10,000 francs.

WEIGHTS AND MEASURES: The metric system is the legal standard.

HOLIDAYS: New Year's Day, 1 January; Independence Day, 5 March; Labor Day, 1 May; OAU Day, 25 May; President's Birthday, 5 June; Armed Forces Day, 3 August; Human Rights Day, 10 December; Christmas, 25 December. Movable Christian holidays include Good Friday and Easter Monday.

TIME: 1 PM = noon GMT.

¹LOCATION, SIZE, AND EXTENT

Located on the west coast of Africa, Equatorial Guinea consists of a mainland enclave, Río Muni, and five inhabited islands: Bioko (between 1973 and 1979, Macías Nguema Biyogo, and before that Fernando Póo), Annobón (Pagalu during the 1970s), Corisco, Elobey Chico, and Elobey Grande. The total area is 28,051 sq km (10,831 sq mi), of which Río Muni, along with Corisco and the Elobeys, accounts for 26,017 sq km (10,045 sq mi) and Bioko, along with Annobón, 2,034 sq km (785 sq mi). Comparatively, the area occupied by Equatorial Guinea is slightly larger than the state of Maryland.

Río Muni is bounded on the N by Cameroon, on the E and S by Gabon, and on the w by the Gulf of Guinea (Atlantic Ocean), with a length of 248 km (154 mi) ENE—WSW and 167 km (104 mi) SSE—NNW. Bioko, situated 56 km (35 mi) w of Cameroon and about 259 km (161 mi) NW of Río Muni, extends 74 km (46 mi) NE—SW and 37 km (23 mi) SE—NW. Annobón is 686 km (426 mi) SW of Bioko; Corisco and the Elobeys are off the SW coast of Bioko, within sight of Gabon. The total boundary length of Equatorial Guinea is 835 km (519 mi), of which 296 km (183 mi) is coastline.

The capital city of Equatorial Guinea, Malabo, is located on the island of Bioko (Isla de Bioko).

²TOPOGRAPHY

Bioko and Annobón are volcanic islands that are part of the chain starting with the Cameroon Highlands and outcropping into the Atlantic as far as St. Helena. Río Muni is a fluvial mainland plateau, except for the sandy shore and the ridges of the Sierra Cristal range that separate the coast from the interior plateau. The Muni and Ntem rivers, on the south and north boundaries of Río Muni,

are estuaries navigable for about 20 km (12 mi); the Mbini River, midway between them, is typical of the cascading streams that drain all of Río Muni. Bioko has short cascading streams; Annobón has only storm arroyos. Most of the country, including the islands, is tropical rain forest. On Annobón, volcanic deposits restrict agriculture, and the Muni estuarial islands are sandy, but the rest of the country has tropical humus conducive to agriculture.

³CLIMATE

Equatorial Guinea has a tropical climate with distinct wet and dry seasons. From June to August, Río Muni is dry and Bioko wet; from December to February, the reverse exists. In between there is gradual transition. Rain or mist occurs daily on Annobón, where a cloudless day has never been registered. The temperature at Malabo, Bioko, ranges from 16°C to 33°C (61–91°F), though on the southern Moka Plateau normal high temperatures are only 21°C (70°F). In Río Muni, the average temperature is about 27°C (80°F). Annual rainfall varies from 193 cm (76 in) at Malabo to 1,092 cm (430 in) at Ureka, Bioko, but Río Muni is somewhat drier.

⁴FLORA AND FAUNA

Dense tropical rain forest vegetation prevails throughout Equatorial Guinea. There are 140 species of trees, especially palms and hardwoods. Yams and bananas were introduced by the early inhabitants and became staples. Monkeys, chimpanzees, elephants, and gray doves are common.

⁵ENVIRONMENT

Equatorial Guinea's most significant environmental problems are deforestation, water pollution, desertification, and the preserva-

tion of wildlife. The forests are threatened by agricultural expansion, fires, and grazing. The nation has about 30 cu km of renewable water resource with 6% used for farming purposes. There are three Ramsar wetland sites in the country.

The nation's wildlife is threatened by the expansion of population centers. According to a 2006 report issued by the International Union for Conservation of Nature and Natural Resources (IUCN), the number of threatened species included 17 types of mammals, 6 species of birds, 2 types of reptiles, 5 species of amphibians, 8 species of fish, 2 species of other invertebrates, and 61 species of plants. Endangered species include the drill (Papio leucophaeus), Preuss's monkey, and the green sea, hawksbill, and olive ridley turtles.

⁶POPULATION

The population of Equatorial Guinea in 2005 was estimated by the United Nations (UN) at 504,000, which placed it at number 160 in population among the 193 nations of the world. In 2005, approximately 4% of the population was over 65 years of age, with another 43% of the population under 15 years of age. There were 98 males for every 100 females in the country. According to the UN, the annual population rate of change for 2005–2010 was expected to be 2.3%, a rate the government viewed as satisfactory; however, because a high percentage of the population is under 15 years of age, increasing adolescent fertility was expected to become a significant problem. The projected population for the year 2025 was 762,000. The population density was 18 per sq km (47 per sq mi).

The UN estimated that 45% of the population lived in urban areas in 2005, and that urban areas were growing at an annual rate of 4.16%. The capital city, Malabo, had a population of 95,000 in that year.

⁷MIGRATION

As many as 45,000 Nigerian laborers served in Equatorial Guinea in the early 1970s, mostly working on Bioko cocoa plantations. In 1975, Nigeria began evacuating those contract laborers, charging the Equatorial Guinean government with a long history of mistreating them. These plantations are now short of labor.

The net migration for Equatorial Guinea in 2005 was zero. However, migration to Spain is a traditional and ongoing occurrence. Between 80–90% of Equatorial Guinean nationals who go to Spain do not return. There were approximately 1,000 migrants in Equatorial Guinea in 2000. The government views the migration levels as satisfactory.

⁸ETHNIC GROUPS

The largest single tribe is the Fang (Fon, or Pamúe), who entered Río Muni from the east largely between 1687 and 1926. The earlier Riomunians, who had probably arrived in the 14th century, were forced by the Fang to flee to the coast. The Bubi on Bioko are descendants of the indigenous African Bantu-speaking population that fled from the Cameroonian and Riomunian mainland in the 13th century; they are indigenous to Bioko island and account for about 15% of the population. Coastal tribes, sometimes referred to as Playeros, consist of Ndowes, Bujebas, Balengues, and Bengas. Fernandinos—descendants of mainland slaves liberated by the British navy in the 19th century—and Europeans, especially Spanish Asturians and Catalonians, have long dominated com-

merce and government. It is estimated that the 67 Fang clans represent 80% of the population. Europeans, mostly Spanish, number less than 1,000.

⁹LANGUAGES

Spanish is the official language of the government, commerce, and schools. French is also an official language. The principal vernacular is Fang, which, like all the country's indigenous languages, is a Bantu tongue. Bubi and Ibo are also spoken. Annobón uses the fād'Ambō, a pidgin form of Bantu speech with heavy 16th-century Portuguese inflection. Much petty commerce is conducted in pidgin English (Pichinglis).

¹⁰RELIGIONS

Although African traditional religion has left its vestiges among the indigenous tribes, about 93% of the population are Christian. Within the Christian population, 87% are Roman Catholic and about 4.5% are mainline Protestant, primarily Baptist and Episcopalian. Though there is no state religion, a 1992 law established an official preference for the Catholic Church and the Reform Church of Equatorial Guinea, based on the traditional importance of these two denominations in popular culture. Other religious groups must register through the Ministry of Justice and Worship. Religious study (primarily Catholic) is required in public schools.

¹¹TRANSPORTATION

There are 2,880 km (1,790 mi) of highways in Equatorial Guinea, none of which were paved in 2002. The chief ports are Bata and Mbini in Río Muni and Malabo and Luba on Bioko. Bata, modernized in the 1970s, can accommodate up to four vessels of 20,000 tons each. There is regular service between Malabo and Bata. In 2005, the country had one merchant ship (a cargo vessel of 1,000 GRT or over) in service, totaling 6,556 GRT.

Bata's airport was the first major air transport facility. Malabo's airport was raised to jet standards in 1964 and became the focus of regional air services. A landing strip was built on Annobón in 1968. As of 2004, there were only four airports, with three (as of 2005), having paved runways. Air transport between Bata, Malabo, and Douala, Cameroon, is provided by Equatorial Guinea Air Lines (Algesa). There is international air service to Gabon, Nigeria, Morocco, and Spain. In 1997 (the latest year for which data was available), about 21,000 passengers were carried on scheduled domestic and international airline flights.

¹²HISTORY

Although numerous archaeological discoveries indicate a very early Sangoan (modified Acheulean) culture throughout Equatorial Guinea, the earliest traceable inhabitants were Pygmies, remnants of whom remain in northeastern Río Muni. Bioko was apparently uninhabited when the Bubi came by sea from the mainland in the 13th century. Río Muni seems to have been occupied by the Bantu in a series of waves that superseded the Pygmies—first by the Bubi, before 1200; then by the Benga, Bujeba, and Combe, perhaps about 1300; and, finally, by the Fang from the Congo Basin, after 1687. Although Annobón was uninhabited in 1471 when the Portuguese discovered it, it was the only one of the territories later incorporated into Equatorial Guinea that they attempted to develop. The proprietorship of Annobón was ill administered, however,



LOCATION: 1°1′ to 3°48′ n; 8°26′ to 11°20′ E Annobón at 1°25′ s and 5°36′ E. BOUNDARY LENGTHS: Cameroon, 189 kilometers (118 miles); Gabon, 350 kilometers (218 miles); total coastline, 296 kilometers (183 miles). Territorial sea Limit: 12 miles.

and it was virtually self-governing for 250 years. In 1778, Portugal transferred its nominal claims over Annobón, Fernando Póo, and the entire coast from the Niger Delta to Cape López (in modern Gabon) to Spain, in return for Spain's renunciation of pirate claims in southern Brazil. Later that year, a Spanish expedition of occupation arrived from South America. The expedition withdrew in 1781 after disease and poor administration had cost the lives of 370 of the 547 Spaniards.

The primary Spanish mainland explorations were undertaken between 1875 and 1885. Catholic missionary efforts by the Claretians extended Spanish influence to Annobón (1884), completed the exploration of Fernando Póo (1883–1924), and began the penetration of Río Muni (1886–1925). The first effective efforts to penetrate the interior were undertaken in 1926–27 by Governor

Ángel Barrera, who reportedly employed considerable force to subjugate the Fang. The administrative procedure for the colony was defined as the process of reducción (conquest), repartimiento (resettlement), and encomienda (placing in trust) of the indigenous people—the policy followed in Mexico and Peru 400 years earlier—but this time, the people were encomendado (entrusted) not to private masters but to the Claretians. After World War II, the Franco government initiated a policy of heavy investment to turn Spanish Guinea into a model colony.

Spanish Guinea became a province of Spain in 1958. In 1964, two provinces (Fernando Póo and Río Muni) were created under an autonomous regional government. Political opposition and Protestant missions, both banned in Spain, were tolerated, and the regional regime of Bonifacio Ondó Edú was virtually self-govern-

ing internally. In 1966, independence was promised. Two years later, an opposition faction under Francisco Macías Nguema won the preindependence elections and organized a sovereign government on 12 October 1968, when the colony became the independent Republic of Equatorial Guinea. Within six months, hostility between Riomunians and Fernandinos had sharpened. The continued presence of Spanish civil servants, troops, and ships and the unchanged influence of Spanish plantation management provoked a crisis in 1969. Two coups failed, the Spanish were evacuated, medical services were suspended (until WHO restaffed them), and fiscal transactions ceased. However, within six weeks a new understanding was reached with Spain, under UN auspices, and Spanish subsidies were restored.

On 23 August 1972, Francisco Macías Nguema was proclaimed president for life; subsequently he assumed ministerial posts of defense, foreign affairs, and trade. An exile group, the Equatorial Guinean Liberation Front, and others charged in December 1974 that more than two-thirds of the National Assembly elected in 1968 had disappeared, and that many prominent persons, especially political opponents of the president, had been assassinated. It was estimated that a quarter of the country's population was in exile in Cameroon, Gabon, and Europe. On 3 August 1979, Macías Nguema was overthrown in a military coup led by his Spanishtrained nephew, Lt.-Col. Teodoro Obiang Nguema Mbasogo; the former president was tried shortly after the coup and executed on 29 September. International human rights organizations estimated that during his 11-year rule at least 50,000 people had been killed and 40,000 had been enslaved on state-owned plantations.

Under Obiang's leadership, the Supreme Military Council became the highest power in the country. The country continued to decay as corruption flourished and political opponents and others were imprisoned or put to death. Soviet influence was reduced, and economic and military cooperation with Spain was restored. A new constitution, approved in a referendum on 15 August 1982, provided that Obiang would remain head of state until 1989, when direct popular elections would take place. Parliamentary elections (based on a single list, with no political parties permitted) were held on 28 August 1983, and the PDGE won all 41 seats in the Chamber of People's Representatives in 10 July 1988 elections. Obiang was elected without opposition on 25 June 1989.

On 17 November 1991, a new constitution was adopted. Opposition parties began to be organized and sought official recognition in 1992. Eventually an election was held on 21 November 1993 and the PDGE won 68 of 80 seats. But the major opposition parties boycotted the election and as many as 80% of the eligible voters refused to participate. The new cabinet was expanded from 34 to 42 members. On 25 February 1996, Obiang was reelected to the presidency for another seven-year term, receiving 98% of the vote. The poll was declared farcical by foreign observers. Despite a boycott of the elections by the three main opposition parties, voter turnout was 86%. Obiang's plan to form a government of national unity failed because the opposition's conditions for participation had not been met.

New wealth from substantial oil and gas reserves discovered off the coast in 1996 boosted the tiny country's impoverished economy, but the wealth did not reach the poor. Government corruption and mismanagement were rampant and some 80% of the wealth was amassed by less than 5% of the population, mostly Obiang's family clan. Growing discontent resulted in at least two coups d'état (the government attributed one in May 1997 to opposition Progress Party leader, Severo Moto) and a rebellion on Bioko island by members of the disenfranchised Bubi ethnic group in January 1998. A military court sentenced 15 of the 215 Bubi activists to death. In September Obiang suspended the sentence, under international pressure.

The ruling PDGE won 65 of the 80 seats in the second multiparty parliamentary elections held on 7 March 1999. In July 1999, the prime minister, Angel Serafin Seriche Dougan, and his government resigned, apparently to pave way for a government of national unity. The president offered to give a cabinet position to each of the opposition parties. Second multiparty legislative elections were held on 7 March 1999. Mainstream opposition parties participated in the elections, but along with the international community, denounced the elections for serious irregularities. The ruling PDGE again won 75 seats. The Convergence for a Social Democracy (CPDS) and the People's Union (UP) respectively got one and four seats.

In elections held 15 December 2002 Obiang officially was reelected with 97.1% to 2.2% of the vote for Celestino Bonifacio Bacale, but as in the past, the elections were marred by fraud, and held little credibility either domestically or abroad.

The judiciary, which often has come under international scrutiny, scheduled a national conference in January 2003. The purpose of the meeting was to improve human rights and strengthen rule of law following criticism by rights groups, the opposition, and the Spanish government of the sentencing of 68 opposition activists for between six and 20 years in jail on charges of plotting to overthrow the president. Among those convicted were the leaders of three opposition parties. In August 2003, 31 of the condemned prisoners received amnesty. In elections held in April 2004, the PDGE and its allies won 98 of 100 seats and all but 7 of 244 municipal posts, but the results were judged not credible by international observers.

Political opponents twice attempted to overthrow the government in 2004. In March Zimbabwe police impounded a plane originating from South Africa with 64 mercenaries on board destined for Equatorial Guinea. Simon Mann, the president of Executive Outcomes and the apparent ringleader, was sentenced to seven years in jail in Zimbabwe for trying to buy arms. In all, 22 people were convicted, including 9 tried in absentia. Allegedly backing the operation were Sir Mark Thatcher, son of Margaret Thatcher, Severo Moto, an Equatorial Guinean politician in exile in Spain, and the Spanish government. In October 2004, the military staged an abortive coup leading to the conviction of 23 soldiers.

Equatorial Guinea ranked 152 out of 159 countries on *Transparency International's Corruption Perceptions Index 2005* with almost none of the economic benefits from the oil windfall trickling down to the average Equatorial Guinean. The judiciary was widely considered corrupt and dysfunctional. Further, Obiang's health appeared to be failing, and were he not to finish his third term, or not to seek a fourth term in 2009, his eldest son, commonly referred to as Theodorín, would be his heir apparent. Teodoro Nguema Obiang Mangue was also forestry minister, but was at odds with influential family members and factions within the elite.

¹³GOVERNMENT

By referendum on 11 August 1968, Equatorial Guineans approved a constitution that became effective on Independence Day, 12 October 1968. The constitution required the country to join the UN and to coordinate Spanish financial, technical, and administrative assistance until total "Africanization" was achieved. Separatist activities on Bioko led to the suspension of the 1968 constitution in May 1971. The president assumed all powers and ruled by decree until a second constitution was approved by referendum in July 1973. Under this constitution, the only legal party, the United National Workers Party, designated deputies to the National Assembly and had the power to remove them. An article requiring election of the president by direct, secret, universal suffrage was suspended for President Francisco Macías Nguema, who had been proclaimed president for life on 23 August 1972. After the 1979 coup, a new constitution was drafted with UN assistance. Approved by 95% of the voters in a referendum on 15 August 1982, this document provided for elections every five years to a National Assembly, for the establishment of a Council of State, and for a human rights, which in practice are poorly defended under the law.

Since adopting the 17 November 1991 constitution, Equatorial Guinea has been a self-declared constitutional democracy with judicial integrity and multiparty elections. In reality, President Obiang Nguema runs the country with an iron fist and his Democratic Party of Equatorial Guinea (PDGE) has no serious opposition. Lt.-Col. Obiang Nguema was inaugurated president on 12 October 1982, ran unopposed in 1989, and was reelected in 1996 and 2002. His term expires in 2009. Obiang appoints a prime minister, who nominally is head of government. A unicameral House of People's Representatives or Camara de Representantes del Pueblo with 100 seats performs little or no check on the powerful executive. Members directly elected by popular vote serve five-year terms. The constitution was modified in 1995.

¹⁴POLITICAL PARTIES

Other than the ruling Partido Democrático de Guinea Ecuatorial (PDGE), there are 12 other registered parties. However, given the dominance of the PDGE, the system functions like a one-party state.

Following an abortive coup in March 1969, all existing political parties were merged into the United National Party (Partido Único Nacional) under the leadership of President Macías Nguema. Political activity outside this party was made illegal. The name of the party was later modified to United National Workers Party (Partido Único Nacional de los Trabajadores—PUNT). After the 1979 coup, all political parties were banned and the ruling Democratic Party for Equatorial Guinea (PDGE) monopolized power and patronage. Among the opposition parties in exile in the mid-1980s were the National Alliance for the Restoration of Democracy and the Democratic Movement for the Liberation of Equatorial Guinea. A source of opposition is resentment by Biokans of mainland domination.

The 1991 constitution legalized political parties and a January 1992 law on party formation initiated the process of party organization. But it restricted party membership and activity to those who had lived continuously in Equatorial Guinea for 10 years. Since most opposition politicians had been in exile since inde-

pendence, the effect was to prohibit serious opposition. Small parties—the Liberal Democrat Convention, the Popular Union, and the Progressive Democratic Alliance—were recognized in 1992. The Equatorial Guinea Progress Party (PPGE) was legalized after a long delay and, in 1993, the Socialist Party of Equatorial Guinea (PSGE) was approved. By mid-1993, 13 legal opposition parties stood prepared to contest elections, scheduled for 12 September. A number of opposition leaders were even granted amnesty. In 1995, the government reduced the residency requirement for politicians to five years leading up to an election. Political parties, however, continued to face harassment as of 2006.

In June 1997 the Progress Party, perhaps the only party that could constitute an alternative government, was banned by presidential decree. The government accused journalist Severo Moto, leader of the Progress Party, of plotting a coup against Obiang, by linking him to arms intercepted by Angolan authorities on a Russian boat destined for Equatorial Guinea in mid-May. Moto exiled himself to Spain.

The remaining opposition parties participated in the 7 March 1999 elections but rejected the results due to serious irregularities, challenging them in court. They also refused to take up their seats in the House. Once again, the ruling PDGE won an overwhelming majority with 75 of the 80 seats to 4 seats for the People's Union (UP), and 1 seat for the Convergence for a Social Democracy (CPDS). The international community also criticized the conduct of the elections. The opposition's presence in the National Assembly was further reduced when the UP dismissed two of its four parliamentary delegates in April, accusing them of endorsing Obiang's dictatorial government.

In the 25 April 2004 parliamentary elections—amid allegations of fraud—the PDGE and its affiliates took all but two seats in the expanded 100-seat parliament. They also won all but seven of the municipal posts around the country. The next presidential elections were to be held December 2009 with parliamentary elections scheduled for March 2009.

¹⁵LOCAL GOVERNMENT

The country is divided into seven provinces, each headed by a governor appointed by the president. The provinces are divided into districts and 244 municipalities.

¹⁶JUDICIAL SYSTEM

The court system, based on Spanish civil law and tribal custom, includes a Supreme Court, two appeals courts, lower provincial courts (first instance), military courts, and customary (traditional) courts. The courts apply a blend of traditional law, military law, and Franco-era Spanish law, which leads to some unpredictability in results. Appeals from courts of first instance are rare. A five-member Constitutional Council established in 1993 decides constitutional issues and releases election results. The customary courts composed of tribal elders adjudicate civil claims and minor criminal matters.

Under the 1991 constitution, the judiciary is not independent from the executive branch. In fact, all judges and clerks and other judicial personnel are appointed and dismissed at the will of the President. In addition, corruption is a problem because of low wages for judicial personnel.

Defendants have constitutional rights to an attorney and to appeal. However, in practice, these rights are not always afforded.

In January 1998, the treatment of Bubi ethnic group activists who were arrested after a rebellion, and the conduct of the trial by a military court, which meted out 15 death sentences, was strongly criticized by Amnesty International and the European Parliament, respectively. Obiang suspended the death sentences in September 1998. Reports of serious and systematic human rights abuses in Equatorial Guinea continue.

¹⁷ARMED FORCES

In 2005, active military personnel numbered 1,320, of which the Army accounted for 1,100, the Navy 120, and the Air Force 100. The Army consisted of three infantry battalions, whose equipment included 10 armored personnel carriers and six reconnaissance vehicles. The Navy had two patrol/coastal vessels, while the Air Force operated five fixed-wing transports and two utility helicopters. Paramilitary forces included the Civil Guard and the Coast Guard. The defense budget in 2005 totaled \$7.3 million.

¹⁸INTERNATIONAL COOPERATION

Equatorial Guinea joined the United Nations on 12 November 1969; it participates in ECA and several nonregional specialized agencies. The nation is also a member of the African Development Bank, the ACP Group, the Central African States Development Bank (BDEAC), G-77, and the African Union. In December 1983, it joined the Central African Republic, the Congo, Chad, Cameroon, and Gabon in the Central African Customs and Economic Union (Union Douanière et Économique de l'Afrique Centrale— UDEAC); this organization is now known as the Monetary and Economic Community of Central Africa (CEMAC). The nation is part of the franc zone. Equatorial Guinea holds observer status in the WTO and the OAS. The country is part of the Nonaligned Movement. In environmental cooperation, Equatorial Guinea is part of the Convention on Biological Diversity, CITES, the Kyoto Protocol, MARPOL, and the UN Conventions on the Law of the Sea, Climate Change, and Desertification.

¹⁹ECONOMY

The agricultural industry employs the majority of the population. The country exports cocoa, coffee, and timber, and imports large quantities of foodstuffs. Production of oil began in 1991, and substantial new reserves were discovered in 1995. Trace deposits of a few minerals have been located. Industry is limited to a few processing facilities for agricultural products. In 1990, compliance difficulties with the IMF structural adjustment program and the government's repeated violations of human rights resulted in the suspension of most foreign economic assistance. The arrival of significant oil revenues, however, has caused the economy to be viewed with guarded optimism. Continuing fiscal mismanagement and the lack of economic reforms casts doubt on the government's ability to fully capitalize on the oil revenues. Nonetheless, oil accounts for 90% of exports and over 60% of GDP. Oil production rose from 120,000 barrels per day (bpd) in 2001 to 420,000

bpd in 2005. Other natural resources that are undeveloped are titanium, iron ore, manganese, uranium, and gold.

In 1985, Equatorial Guinea joined the CFA franc zone, improving the economic situation. In 1994, France devalued the CFA franc, causing its value to drop in half overnight, and raising the value of exports. Increased export revenue, together with newly exploited petroleum reserves, caused GDP to rise dramatically (over 50%) during 1996 and 1997. Between 2001 and 2005 GDP annual average growth rate was 27.78%, with a high of 65.6% in 2001 and a low of 6% in 2005. The growth rates in GDP were a result of discovery of new oil reserves and increases in the production of oil.

²⁰INCOME

The US Central Intelligence Agency (CIA) reports that in 2005 Equatorial Guinea's gross domestic product (GDP) was estimated at \$25.7 billion. The CIA defines GDP as the value of all final goods and services produced within a nation in a given year and computed on the basis of purchasing power parity (PPP) rather than value as measured on the basis of the rate of exchange based on current dollars. The per capita GDP was estimated at \$50,200. The average inflation rate in 2005 was 5%. It was estimated that agriculture accounted for 2.4% of GDP, industry 95.5%, and services 2.2%.

²¹LABOR

The majority of the population was engaged in subsistence agriculture in 2002. The unemployment rate in 1998 (the latest year for which data was available) was estimated at 30%. There was no data available on the size of the country's workforce.

As of 2005, workers had the right to form unions, but there was no legislation to prohibit antiunion discrimination in the workplace. In 2001, the Small Farmers Syndicate became the first legally recognized union. As of 2005, it was still the country's only legally recognized union, and there was no collective bargaining.

Wages are set by the government and employers, with little or no input by workers. There was a statutory monthly minimum wage of about \$100 in 2002 for unskilled workers, with the minimum for oil sector professionals set at 10 times that amount. The legal minimum age for employment is 14, but the government does not enforce this. The standard legal workweek is set at 35 hours, with a 48-hour rest period.

²²AGRICULTURE

Agriculture is the main economic activity, involving about 71% of the economically active population. An estimated 8% of the land is engaged in crop production. The island of Bioko has year-round rainfall, and the prevailing economic activity is cocoa cultivation. In Río Muni (on mainland Africa), where 80% of the population lives, food crops are the dominant economic activity, and cash crop cultivation is secondary. Agriculture (including forestry and fishing) accounts for about 50% of GDP and 60% of exports. The main food crop is cassava, of which 45,000 tons were produced in

2004. Sweet potatoes are the second-largest food crop, with 36,000 tons in 2004, followed by bananas (20,000 tons).

Before independence, the main cash crops were cocoa, coffee, and palm kernels for palm oil. Guinean cocoa, of excellent quality, had an annual production of 38,000 tons in 1967. However, production experienced a sharp drop in the 1970s, falling to 4,512 tons in 1980. In 2004, production was estimated at 2,400 tons. Coffee of comparatively poor quality is grown in northern Río Muni, along the Cameroon border. The preindependence production of 8,959 tons in 1967 fell to 500 tons in 1978; the decline was mainly caused by forcible transfer of coffee farmers to the Bioko cocoa plantations. Coffee production was an estimated 3,500 tons in 2004. Actual cocoa and coffee production is higher, but official figures do not take into account quantities smuggled abroad rather than delivered to state marketing agencies.

²³ANIMAL HUSBANDRY

Cattle and poultry production is rapidly reaching its preindependence levels of self-sufficiency with the financial help of the African Development Bank. However, production of domesticated animals is hindered by the presence of trypanosomiasis and other tropical deterrents. In 2005 there were 37,600 sheep, 9,000 goats, 6,100 hogs, and 5,000 cattle.

²⁴FISHING

The fishing industry gained strength through the 1980s and is now almost entirely modernized; a tuna processing plant went into operation in 1990. Annobón subsists almost entirely on fishing and retains its traditional preeminence in offshore whaling and turtle gathering. Bioko is also a major fishing center, the chief catches being perch, tuna, mackerel, cod, pike, shark, and crayfish. The country's own catch was about 3,500 tons in 2003.

²⁵FORESTRY

Timber from Río Muni is Equatorial Guinea's leading export. Forests cover over 62% of the land area. The Río Muni area on the mainland produces okoumé and akoga from rain forests of considerable age. Even though the government has given permission to foreign firms, exploitation is difficult due to infrastructural problems. The government enacted a new forestry action plan in 1990 in an effort to strengthen the sector's development. In 2004, roundwood production was estimated at 811,000 cu m (28.6 million cu ft). In 2004, exports of forest products amounted to \$97 million.

²⁶MINING

Petroleum, the country's leading industry and export commodity in 2004, was associated with Equatorial Guinea's rapid economic growth since 1996; natural gas was the country's fourth-leading industry. Geological surveys indicated occurrences of bauxite, alluvial gold, copper, diamond, titanium-bearing sands, ilmenite beach sands, lead, phosphates, zinc, iron, manganese, tantalum, and uranium in Río Muni; there has been no significant exploitation. A 1981 law stipulated that all mineral deposits were state

property. Artisanal miners produced 500 kg of gold in 2004, and clay, gravel, and sand were also presumably produced.

²⁷ENERGY AND POWER

As of 1 January 2003, electric power generating capacity stood at 15.4 MW, of which 20% was hydroelectric and 80% conventional thermal. Production in 2002 was estimated at 30 million kWh, while consumption was placed at 25 million kWh. However, poor management and aging equipment has resulted in prolonged power blackouts. As a result, small gasoline and diesel-powered generators are used as backup power sources.

Since 1995, when significant offshore oil discoveries were made in the Gulf of Guinea, oil has become Equatorial Guinea's most important export. According to World Oil, Equatorial Guinea's proven oil reserves were put at 1.28 billion barrels, as of 1 January 2005. In 2005, oil production was estimated at 420,000 barrels per day, of which crude oil accounted for over 90%. Domestic oil demand and net oil exports in 2004 were estimated at 2,000 barrels per day and 369,700 barrels per day, respectively.

Equatorial Guinea has proven natural gas reserves estimated, as of 1 January 2005, of 1.3 trillion cu ft, according to the Oil and Gas Journal. The country's natural gas reserves are located off Bioko island, which is the site of the nation's capital, Malabo, and mainly in the Zafiro and Alba oil and gas fields. Domestic consumption of natural gas is estimated for 2002 at 45 billion cu ft.

²⁸INDUSTRY

Equatorial Guinea's manufacturing sector is very small. Sawmilling leads industrial production, followed by cement, bleach, and tuna canning plants. Small-scale soap manufacturing and food processing operations round out the industrial sector. The petroleum mining industry is growing rapidly, as large oil reserves have been discovered. Oil in 2004 accounted for over 88.9% of GDP and over 97% of exports. Proven oil reserves are estimated at 563.5 million barrels. Oil production increased from 17,000 barrels per day in 1996 to around 420,000 barrels per day in 2005. There is a methanol plant on Bioko island that processes natural gas. Proven natural gas reserves are estimated at 68.53 billion cubic meters.

²⁹SCIENCE AND TECHNOLOGY

Spain, China, and several other countries have provided Equatorial Guinea with technological assistance.

³⁰DOMESTIC TRADE

Most interior wholesale and retail trade has been maintained through *factorias* (small general agencies) managed by individual Spanish owners or the representatives of small firms. Most trade occurs in the major cities of Malabo and Bata.

Consumer price inflation has fluctuated quite a bit throughout the last decade. During the 2001–2005 period, inflation averaged 6.8% per annum. Recent economic policies are designed to encourage foreign investment.

Normal business hours are 8 AM to 12 noon and 4 to 8:00 PM, Monday through Friday, and 9 AM to 2 PM on Saturday. Spanish is the dominant business language, while French and English are also spoken.

(In millions of US dollars)			
Current Account			-344.
Balance on goods		-116.7	
Imports	-292.0		
Exports	175.3		
Balance on services		-179.7	
Balance on income		-45.0	
Current transfers		-2.6	
Capital Account			
Financial Account			313.
Direct investment abroad			
Direct investment in Equatorial Guinea		376.2	
Portfolio investment assets			
Portfolio investment liabilities			
Financial derivatives			
Other investment assets			
Other investment liabilities		-62.4	
Net Errors and Omissions			24.
Reserves and Related Items			5.
() data not available or not significant.			
() data not available or not significant. SOURCE: Balance of Payment Statistics Year International Monetary Fund, 2004.	·book 2004,	Washington,	DC:

³¹FOREIGN TRADE

Exports were estimated at \$6.94 million in 2005, while imports came to \$2.92 million leading to a trade surplus of \$4.02 billion. Leading exports for 2004 were petroleum (98.7%), timber (1.2%), and cocoa (0.1%). Imports consisted primarily of machinery (77%), building material (7.1%), food and beverages (3.6%), and petroleum products (1.9%). Spain, the United States, and China are Equatorial Guinea's principal export markets. Recent figures from the IMF reveal that exports to China rose rapidly in 2004, from \$374 million in 2003 to \$889 million.

³²BALANCE OF PAYMENTS

New oil and natural gas production improved Equatorial Guinea's balance of payments situation since the mid-1990s. Additional oil production that came online in 2001, combined with methanol gas exports from the new CMS-Nomeco plant, increased export earnings in the early 2000s. Imports were growing as well: in 2004, purchases of equipment for the oil and gas sector accounted for over three-quarters of imports. The country's debt service ratio fell from 20% of GDP in 1994 to less than 1% in 2005. Although relatively low in terms of covering the payments of imports, foreign exchange reserves were increasing slightly in the early 2000s. Many of the aid programs Equatorial Guinea benefited from in the 1980s and 1990s had diminished or ceased altogether by 2000. Some project assistance continued to be provided by France and the EU, as well as by China and Cuba.

The Economist Intelligence Unit reported that in 2005 the purchasing power parity of Equatorial Guinea's exports was \$6.9 billion while imports totaled \$2.9 billion resulting in a trade surplus of \$4 billion.

33 BANKING AND SECURITIES

The Bank of Issue of Equatorial Guinea was established on 12 October 1969 as the central bank. In January 1985, the country joined

the CFA zone, and the Bank of the Central African States (Banque des États de l'Afrique Centrale-BEAC) became its central bank. In 1993, a supranational supervisory authority was created for BEAC states, called the Commission Bancaire de l'Afrique Centrale (CO-BAC). The story of commercial banking since independence has been a sorry one, and the lack of cheap and efficient commercial credit is blamed as a major obstacle to economic growth. Banking functions prior to independence were carried out mainly by the Banco Exterior de España (BEE), in association with two smaller Spanish institutions. Spanish banks almost stopped functioning after independence and withdrew altogether in 1972. As of 2002, there were only two banks operating in the country, with net holdings of \$53 million.

The International Monetary Fund reports that in 2001, currency and demand deposits—an aggregate commonly known as M1—were equal to \$65.9 million. In that same year, M2—an aggregate equal to M1 plus savings deposits, small time deposits, and money market mutual funds—was \$88.3 million. The discount rate, the interest rate at which the central bank lends to financial institutions in the short term, was 6.5%.

There are no securities exchanges.

³⁴INSURANCE

No information is available.

³⁵PUBLIC FINANCE

Equatorial Guinea made its first standby loan agreement with the IMF in 1985 and negotiated a structural adjustment agreement in 1988. Government problems with budget overruns and a continuing, structural imbalance of trade frustrated IMF technicians, who stopped payments in 1990. Nonetheless, the government reduced the 1990 budget and enacted key portions of the structural adjustment program: import price liberalization, economic diversification, utility rate increases, clarification of property rights, and private sector stimulus. With these steps taken and with petroleum revenues increasing, the IMF restarted the blocked structural adjustment program in December 1991. By 1994, however, repeated human rights violations and the failure to enact economic reform led to the suspension of most foreign economic assistance. In 1998, the government privatized distribution of petroleum products; petroleum revenues, along with sales taxes and duties, account for two-thirds of government revenues.

The US Central Intelligence Agency (CIA) estimated that in 2005 Equatorial Guinea's central government took in revenues of approximately \$1.9 billion and had expenditures of \$711.5 million. Revenues minus expenditures totaled approximately \$1.2 billion. Total external debt was \$248 million.

³⁶TAXATION

Equatorial Guinea has a standard corporate tax rate of 25%, with a minimum 1% rate on turnover. Capital gains are subject to a 25% tax rate, although the tax can be deferred if all of the proceeds are employed in the purchase of new fixed assets within the country within a three-year period or should a merger take place. Dividends paid to nonresidents are subject to a 40% tax. Interest and

royalties (such as from intellectual property and/or patents) are also subject to the 40% rate.

³⁷CUSTOMS AND DUTIES

As a member of the six-nation Central African Economic Community (CEMAC), Equatorial Guinea shares customs systems and practices with its neighbors. The CEMAC makes trade with Central African countries much easier and more efficient. The tariff system is based on the CIF (cost, insurance, freight) value of imported goods, and is divided into four simple categories: basic necessities are taxed at a rate of 5%, raw materials and capital goods at 10%, intermediate and miscellaneous goods at 20%, and consumer goods at 30%. There is also a fiscal tax of 15–40% charged on all imports except alcohol and tobacco, for which there is a different rate, and a turnover tax of 5–12%.

³⁸FOREIGN INVESTMENT

Spain and France are the major aid donor countries working with the Equatorial Guinean government. Spain conditioned aid, however, on improvements in the human rights record and progress in the democratization effort. Other donors include China, Nigeria, and several other Western and Middle Eastern countries.

Foreign investment in the petroleum and lumber industries increased sharply during the late 1990s. Timber production increased by 70% in 1997 and petroleum production reached 85,000 barrels per day in the same year. Offshore drilling operations began production in 2000. In 2001, Equatorial Guinea had the world's fastest-growing economy as oil production, with Exxon-Mobile as the main producer, reached 200,000 barrels per day. The inflow of foreign direct investment (FDI) jumped from an average of \$22 million a year in 1997 and 1998 to an average of \$120 million in 1999 and 2000. FDI inflow was \$88 million in 2001. However, between 2002 and 2004 FDI inflow averaged \$1.14 billion per year. According to figures from the UN Conference on Trade and Development (UNCTAD), Equatorial Guinea received the third-largest amount of foreign direct investment in sub-Saharan Africa in 2004, totaling \$1.66 billion.

³⁹ECONOMIC DEVELOPMENT

During the 1990s, in conjunction with Spain, Equatorial Guinea focused on education, health, administrative reform, and economic infrastructures with little success. According to a 1996 International Monetary Fund (IMF) report, the production base of Equatorial Guinea was extremely small, the level of human capital very weak, and the country had no basic infrastructure. Mismanagement and corruption were widespread in public administration. US oil companies have invested in development of the country's infrastructure.

New oil and gas exploration and development of existing fields resulted in rapid growth in energy exports in the early 2000s. The government sold some state-owned enterprises, and attempted to establish a more favorable investment climate. As of 2005, there had been no formal agreements or arrangements with the IMF since 1996.

⁴⁰SOCIAL DEVELOPMENT

Old age, disability, sickness, and work injury laws cover employees, public officials, and military personnel. These programs are funded primarily from employers and the government, with a small contribution from the employee. Family allowances are also paid. Workers' medical benefits include free medical care, hospitalization, and medicine. However, subsistence farmers and agricultural workers are not covered by formal social security systems. The great majority of the population goes without potable water, electricity, basic education, or even minimal health care.

Women have the same legal rights as men, but in practice face discrimination. Male-dominated traditions and customs lead many parents to withdraw their daughters from school. Men are accorded favorable inheritance and property rights. Polygamy is common within the Fang ethnic group. Domestic violence against women is commonplace, and the government does not prosecute perpetrators. As of 2004, forced marriages were customary.

Human rights violations are commonplace. Human rights abuses include incommunicado detention, extrajudicial killings, torture, arbitrary arrest and detention, and searches without warrants.

⁴¹HEALTH

The national health system of Equatorial Guinea consists of four levels: health posts in each village of 600 people, dispensaries in health centers with a qualified nurse at the intermediate level, district level hospitals, and two referral hospitals at the most centralized level. In 2004, there were an estimated 25 physicians, 40 nurses, 1 dentist, 1 pharmacist, and 2 midwives per 100,000 people.

In 2005, the infant mortality rate was estimated at 91.16 per 1,000 live births. The maternal mortality rate in 1990 was 820 women per 100,000 live births. Life expectancy in 2005 was 49.70 years, with an overall death rate of 12.9 per 1,000 people.

Major health problems (1992 data) are preventable diseases, mainly malaria (increasingly chloroquine resistant), parasitic disease, upper respiratory infections, gastroenteritis, and complications of pregnancy. In the continental zone, sickle cell anemia is common. Approximately 61% of the country's children were immunized against measles between 1991 and 1994.

The HIV/AIDS prevalence was 3.40 per 100 adults in 2003. As of 2004, there were approximately 5,900 people living with HIV/AIDS in the country. There were an estimated 370 deaths from AIDS in 2003.

⁴²HOUSING

In 1995 there were about 50,000 households with an average of eight persons per household.

⁴³EDUCATION

Education is free and compulsory from 6 to 11 years of age. Primary education is for five years followed by four years of secondary in the first stage and three subsequent years of secondary education in the second stage.

In 2001, about 35% of children between the ages of three and six were enrolled in some type of preschool program. Primary school enrollment in 2001 was estimated at about 87% of age-eligible students; 93% for boys and 81% for girls. The same year, secondary school enrollment was about 24% of all age-eligible students. It is estimated that about 45% of all students complete their primary education. The student-to-teacher ratio for primary school was at about 43:1 in 2000; the ratio for secondary school was about 23:1.

The Universidad Nacional de Guinea Ecuatorial is the primary institute of higher learning. The adult literacy rate for 2004 was estimated at about 84.2%, with 92.1% for men and 76.4% for women. As of 2003, public expenditure on education was estimated at 0.6% of GDP, or 1.6% of total government expenditures.

⁴⁴LIBRARIES AND MUSEUMS

The Malabo Public Library, housed in three branches, contains some 17,000 volumes. The Claretian Mission at Malabo has about 4,000 volumes of Africana and Guineana, and an archaeological-ethnographic museum. In Santa Isabel, the Mission Ethnological Museum houses a collection of the art of the Bubus people and stone sculptures of the Druids.

⁴⁵MEDIA

In 2003, there were only about 9,600 mainline telephones in use throughout the country. The same year, there were about 41,500 mobile phones in use nationwide.

Equatorial Guinea has two government-owned radio stations broadcasting in Spanish, French, and local languages, including Fang, Bubi, and Combe. The only privately owned radio station is held by Teodoro Nguema Obiang Mangue, the president's son. There is one television station, also government-owned. Cable television is also available. In 1997, there were about 180,000 radios and 4,000 televisions nationwide. In 2002, there were 1,800 Internet subscribers served by three service providers.

Poto Poto, published in Spanish and Fang, may be the only daily national newspaper. There were five general-interest newspapers published regularly in 2002. La Gaceta, a monthly publication with informal connections to the Government; El Correo Guineo Ecuatoriano, a bimonthly newspaper published by the Gaceta group; La Opinion, an opposition newspaper published every 2 to 3 weeks; El Tiempo, an opposition newspaper; and Ebano, a twice monthly publication of the Ministry of Information, Tourism, and Culture. Egyptian Mail is a national English-language publication.

Although the constitution of Equatorial Guinea provides for free speech and a free press, the government is said to severely restrict these freedoms in practice, censoring all criticism of the president and security forces. Access to foreign publications is limited.

⁴⁶ORGANIZATIONS

The government generally restricts the formation of nongovernmental organizations and associations. Apart from official and semiofficial organizations, most non government organizations are religious societies and sports clubs. In 2004, the only recognized labor union was the Small Farmers Syndicate. There is also and Equatorial Guinea Press Association. There is an International Lion's Club and the Red Cross has an active chapter.

⁴⁷TOURISM, TRAVEL, AND RECREATION

Because Equatorial Guinea has undergone many years of international isolation, its tourism industry is very undeveloped, with limited hotel space available in Malabo and Bata. Attractions include the Spanish colonial architecture of Malabo, the beaches, and the tropical rain forests. A certificate of vaccination against yellow fever is required. A valid passport is needed; there are no visa requirements.

In 2004, the US Department of State estimated the cost of staying in Equatorial Guinea at \$218 per day.

⁴⁸FAMOUS EQUATORIAL GUINEANS

Francisco Macías Nguema (1924–79) was president until his overthrow and execution in 1979. His successor, Lt.-Col. Teodoro Obiang Nguema Mbasogo (b.1946), has ruled Equatorial Guinea since 1979.

⁴⁹DEPENDENCIES

Equatorial Guinea has no territories or colonies.

⁵⁰BIBLIOGRAPHY

Dun and Bradstreet's Export Guide to Equatorial Guinea. Parsippany, N.J.: Dun and Bradstreet, 1999.

Fegley, Randall. *Equatorial Guinea*. Santa Barbara, Calif.: Clio, 1991.

Liniger-Goumaz, Max. *Historical Dictionary of Equatorial Guinea*. 3rd ed. Lanham, Md.: Scarecrow Press, 2000.

Sundiata, I. K. *Equatorial Guinea: Colonialism, State Terror, and the Search for Stability*. Boulder, Colo.: Westview Press, 1990.

Zeilig, Leo and David Seddon. *A Political and Economic Dictionary of Africa*. Philadelphia: Routledge/Taylor and Francis, 2005.



ERITREA

State of Eritrea *Hagere Ertra*



CAPITAL: Asmara

FLAG: A red triangle divides the flag into two right triangles; the upper triangle is green, the lower one is blue. A gold wreath encircling a gold olive branch is centered on the hoist side of the red triangle.

ANTHEM: Eritrea National Anthem beginning "Eritrea, Eritrea, Eritrea."

MONETARY UNIT: After establishing independence from Ethiopia, Eritrea used Ethiopian currency until November 1997. At this time the nafka was issued to replace the Ethiopian birr at approximately the same rate. 1 nafka = \$0.06897 (or \$1 = 14.5 nafka) as of 2005.

WEIGHTS AND MEASURES: The metric system is used.

HOLIDAYS: New Year's Day, 1 January; Independence Day, 24 May; Martyrs' Day, 20 June; Anniversary of the Start of the Armed Struggle, 1 September. Movable holidays include 'Id al-Fitr, 'Id al-Adha, and 'Id Milad al-Nabi. Movable Orthodox Christian holidays include Fasika and Meskel.

TIME: 3 PM = noon GMT.

¹LOCATION, SIZE, AND EXTENT

Eritrea is located in eastern Africa. The area occupied by Eritrea is slightly larger than the state of Pennsylvania with a total area of 121,320 sq km (46,842 sq mi). Eritrea shares boundaries with the Red Sea on the NE, Djibouti on the SE, Ethiopia on the S, and Sudan on the W, and has a total land boundary of 1,626 km (1,010 mi) and a coastline of 2,234 km (1,388 mi).

The capital city, Asmara, is located in the central portion of the country.

²TOPOGRAPHY

The topography of Eritrea is dominated by the extension of the Ethiopian north-south trending highlands, descending on the east to a coastal desert plain and on the northeast to hills and on the southwest to flat-to-rolling plains. Approximately 4% of the land is arable. Natural resources include gold, potash, zinc, copper, salt, and fish. Frequent droughts, soil erosion, deforestation, and overgrazing all present environmental challenges.

³CLIMATE

Highs of 60°C (140°F) are not uncommon in the Danakil Depression in Eritrea's southernmost province, Denkalia. This is reportedly the hottest spot in the world. It is cooler and wetter in the central highlands. The western hills and lowlands are semiarid. Heavy rainfall occurs during June, July, and August, except in the coastal desert.

⁴FLORA AND FAUNA

The giraffe and baboon are extinct in Eritrea. Populations of lion, leopard, zebra, species of monkey, gazelle, antelope, and elephant continue to thrive, however. The coastal areas are home to many

species of turtle, lobster, and shrimp. Plant life includes acacia, cactus, aloe vera, prickly pear, and olive trees. As of 2002, there were at least 112 species of mammals and 138 species of birds throughout the country.

⁵ENVIRONMENT

The most significant environmental problems in Eritrea are deforestation, desertification, soil erosion, overgrazing, famine, and damage to the infrastructure from warfare. In 2000, about 15.7% of the total land area was forested. In 2003, about 4.3% of the total land area was protected. According to a 2006 report issued by the International Union for Conservation of Nature and Natural Resources (IUCN), the number of threatened species included nine types of mammals, seven species of birds, six types of reptiles, nine species of fish, and three species of plants. Threatened species include the spotted eagle, the cheetah, the black crowned crane, the great white shark, the African wild ass, and the green turtle.

⁶POPULATION

The population of Eritrea in 2005 was estimated by the United Nations (UN) at 4,670,000, which placed it at number 113 in population among the 193 nations of the world. In 2005, approximately 3% of the population was over 65 years of age, with another 45% of the population under 15 years of age. There were 96 males for every 100 females in the country. According to the UN, the annual population rate of change for 2005–2010 was expected to be 2.6%, a rate the government viewed as too high. Although the fertility rate declined from 6.1 births per woman in 1995 to 4.8 in 2002, the government still considered the fertility rate too high, with only 5% of married women using contraception. The projected popula-

tion for the year 2025 was 7,244,000. The population density was 40 per sq km (103 per sq mi).

The UN estimated that 19% of the population lived in urban areas in 2005, and that urban areas were growing at an annual rate of 5.63%. The capital city, Asmara, had a population of 556,000 in that year.

⁷MIGRATION

During Eritrea's fight for independence, more than 750,000 fled the country, 500,000 of whom went to Sudan. Following Eritrea's liberation in 1991, many of these refugees returned voluntarily, although there were still some 315,000 in Sudan at the end of 1997. An Eritrean plan for repatriation from Sudan was implemented between 1994 and June 1995, with 25,000 refugees successfully repatriated. Another 80,000 returned on their own. Results of a data collection exercise conducted in Sudan in April 1998 suggested that 90% of Eritrean refugees (some 130,000) were willing to be repatriated. The Eritrean/Ethiopian border conflict had also displaced more than 300,000 people within Eritrea as of 1999. The United Nations High Commissioner for Refugees (UNHCR) began repatriating 150,000 Eritrean refugees from Sudan in 2001 due to renewed diplomatic relations between the two countries. In 2004 UNHCR assisted 9,893 voluntary returnees from Eritrea to Sudan.

In 2004, there were 131,119 refugees in Eritrea, mainly from Somalia and Sudan. Also in 2004, there were 58,953 internally displaced people. There were also 449 asylum seekers that year, mainly Ethiopians. However, over 6,000 Eritreans sought asylum in sixteen countries in 2004, mainly in Ethiopia, Sudan, the United Kingdom, Germany, and Sweden.

In 2005, the net migration rate for Eritrea was estimated as zero migrants per 1,000 population, a significant change from -22.5 per thousand in 1990.

⁸ETHNIC GROUPS

Ethnologists classify Eritreans by nine prominent language groups. The Afar live in the southeast, the Tigrinya in south central Eritrea, and the Tigre in the north. The Saho live in the south central/southeast. The Bilen live in central Eritrea, the Hadareb in the northwest, and the Kunama and Nara in the southwest. The ninth group, the Rashaida, inhabit the northwest. The Tigrinya (50% of the population), Tigre and Kunama (40%), Afar (4%), and Saho (3%) are believed to be the largest ethnic groups.

⁹LANGUAGES

No official language has been proclaimed. However, Arabic and Tigrinya are the working languages of the Eritrean government. Tigre is widely spoken in the western lowlands, on the northern coast, and in parts of the Sahel. Afar, Amharic, Kunama, and other minor ethnic group languages are also spoken.

¹⁰RELIGIONS

The largest religions in Eritrea are Sunni Muslim (approximately 50%), Orthodox Christian (approximately 40%), Eastern Rite and Roman Catholic (approximately 5%), and the Evangelical Church of Eritrea (approximately 2%). Other minority groups include Seventh-Day Adventists, Jehovah's Witnesses, Baha'is, Buddhists, and Hindus. Geographically, Islam predominates in the eastern

and western lowlands while Christianity is dominant in the highlands. Along ethnic lines, members of the Tigrinya group are primarily Orthodox Christian. Most of the Tigre, Nara, Afar, Saho, Beja, Rashaida, and Blen are Muslim. Over 50% of the Kunama are Roman Catholic.

Though the constitution provides for freedom of religion, the government has placed a number of restrictions on "Pente" groups, or all religious organizations other than the four government-sanctioned religions of Orthodox Christians, Muslims, Catholics, and the Evangelical Church of Eritrea. In 2001, the government began closing all Pente facilities and by 2002 had issued a degree that all religious groups must be officially registered in order to continue practices. This has effectively allowed for the closing of all facilities not belonging to the four principal groups. There is a standing law prohibiting political or other gatherings in private homes of more than five individuals, but it is unclear as to whether or not this law has been enforced against the members of the Pente groups.

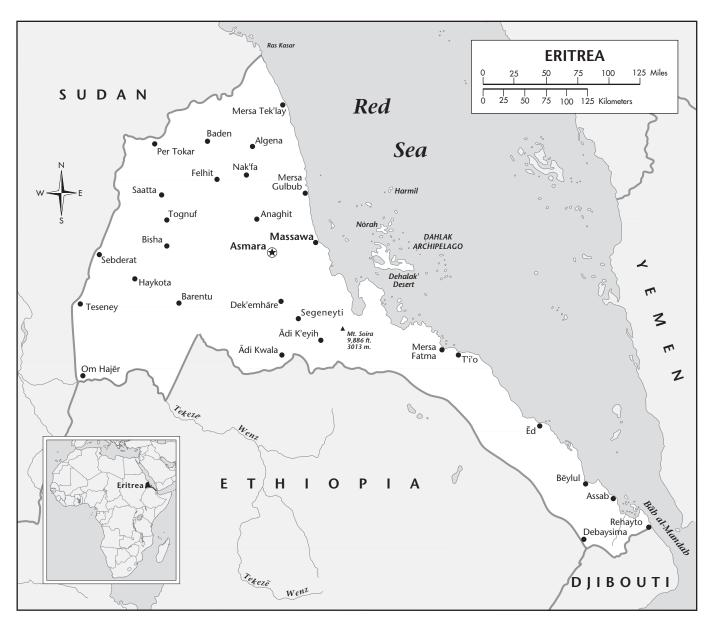
Jehovah's Witnesses are particularly subject to discrimination both socially and from the government since their refusal to participate in national service is considered unpatriotic. Besides receiving prison sentences for evading national service (up to three years), a number of Jehovah's Witnesses have been denied or have had trouble obtaining passports, exit visas, identification cards, and trading licenses. Some have been forced from government-subsidized housing.

¹¹TRANSPORTATION

The infrastructure suffered some damage during the war for independence with Ethiopia. Massawa, the principal port, serves Eritrea and northern Ethiopia. The port, which has a 7-m (24-ft) channel and pier facilities capable of accommodating five or six large vessels, was damaged by bombing raids from February 1990 to May 1991. In early 1992, agreements were concluded between the Eritrean and Ethiopian governments to make Assab a free port for Ethiopia, making Ethiopia dependent on Eritrean ports for its foreign trade. Assab has an oil refinery and facilities capable of handling more than one million tons of goods annually. As of 2005, Eritrea had six ships (1,000 GRT or over), totaling 16,069 GRT.

Eritrea had 3,859 km (2,392 mi) of roads, of which 810 km (503 mi) were paved in 2002. A railway, which was almost completely destroyed during the war, once extended 317 km (197 mi) from Massawa on the Red Sea to Asmara, terminating near the Sudanese border. Reconstruction work on this railway, starting from Massawa, began in summer 1994. As of 2004, Eritrea had 306 km (190 mi) of rail line, all of it narrow gauge.

There were 17 airports and airfields in the country as of 2004, only 4 of which had paved runways as of 2005. The airport at Asmara (Yohannes IV) handles international jet transportation. In 1997, (the latest year for which data is available) an estimated 174,000 passengers were carried on scheduled international and domestic flights. Repair of the railroad and highway network is necessary for the revival of agriculture and industry. The government of Eritrea has established a budget for transport rehabilitation, two-thirds of which is allocated for road repair to ensure that all parts of the country have access to modern roads.



LOCATION: 15° N; 39° E. BOUNDARY LENGTHS: Djibouti, 113 kilometers (70 miles); Ethiopia, 912 kilometers (566 miles); Sudan, 605 kilometers (375 miles); coastline, 1,151 kilometers (717 miles). TERRITORIAL SEA LIMIT: 12 miles.

¹²HISTORY

Eritrea's strategic location on the Red Sea has made the history of this country one dominated by colonial rule. Turks, Egyptians, Italians, British, and Ethiopians have all colonized Eritrea over the years. During the modern European scramble for Africa, Eritrea fell under the colonial rule of Italy in 1890. Sustained resistance to Italian rule developed into a unified sense of Eritrean nationalism among the various ethnic groups in the country. For the first time, Eritrea was welded into a single political entity with unified political and social structures, which cut across the traditional divisions. It broadly followed the pattern of political development experienced in all other European colonies in Africa and which, in the vast majority of cases, formed the basis for eventual independence. Between 1936 and 1941 Eritrea, along with Italian Somaliland as part of the Italian East African Empire, was ruled together

with Ethiopia for the first time. In 1941, after the Italians were defeated by Allied forces, Eritrea and Somaliland were placed under the British Military Administration while Ethiopia regained its independence under Emperor Haile Selassie. As a loser in the World War II, Italy relinquished its legal right to its colonies in a 1947 treaty. A Four Power Commission (Britain, France, the Soviet Union, and the United States) was set up to decide on how to dispose of the former Italian colonies through negotiations. The agreement was to submit the matter to the UN General Assembly if negotiations were unsuccessful. The four countries could not agree on Eritrea's future. Britain proposed partition of Eritrea, with the western parts to go to the Sudan and the highlands and coastal strip to go to Ethiopia, while the United States suggested complete union with Ethiopia. France proposed Trust Territory with Italian administration while the Soviet Union argued for Trust Territory under international administration. The problem

was referred to the United Nations (UN), which set up a commission of five countries (Burma, Guatemala, Norway, Pakistan, and South Africa) to study and propose a solution. The idea of partition was rejected outright. Guatemala and Pakistan proposed the standard formula of the UN Trusteeship leading to independence, but others favored close association with Ethiopia. For example, Norway wanted full union while Burma and South Africa favored federation with some autonomy. Meanwhile, Ethiopian emperor Haile Selassie was working hard on the diplomatic front to acquire Eritrea. The United States backed Eritrea's federation with Ethiopia and UN Resolution 390A was passed to that effect. This decision was made without giving due attention to the overwhelming presence of groups who were mobilizing the population for independence. From September 1951 Eritrea became an autonomous territory federated with Ethiopia. US strategic interests in the Red Sea and its close ties with the emperor played a major role in influencing the final decision. The United States put forth enormous pressure to have Ethiopia administer Eritrea, under "the Sovereignty of the Ethiopian Crown."

The federation lasted from September 1951 to 1962, but did not bring about harmonious integration of the entities. Ethiopia soon started to impose more direct rule at its will. The UN ignored Eritrea's protests against Ethiopia's intervention in their autonomous rule, and Ethiopia formally annexed Eritrea in 1962.

A year earlier, in September 1961, the Eritrean Liberation Front (ELF) launched an armed struggle for independence. By 1970, when the Eritrean People's Liberation Front (EPLF) was created from within the Eritrean Liberation Front (ELF), Eritrea had become the emperor's main preoccupation. EPLF is the organization that led Eritrea to independence in 1991. After the emperor was overthrown in 1974, the self-styled Marxist military dictatorship, called Dergue, stepped up its campaign against Eritreans. With the help of Soviet Union, Korea, Cuba, and other countries in the Eastern Bloc, the Dergue sustained a very bitter war over Eritrea between 1978 and 1991. The war left Eritrea in complete ruins and created enormous land-mine and population-displacement problems. In terms of infrastructure, all basic services were virtually disrupted. Most towns were without services—such as electricity, water, and transportation—for much of the war years. Industrial sectors were wiped out and the ports were destroyed. Ethiopian forces bombed Massawa extensively during the last days of the war, killing many civilians, destroying most of the buildings, and depopulating the area. Towards the end of the war, Ethiopia had 500,000 troops under arms, half of them in Eritrea. At no time did the Eritrean forces number more than 100,000. It is estimated that the Dergue had spent \$12 billion on military supplies for its war against Eritrea. In the 30 years of war, Eritrea lost more than 60,000 fighters and about 40,000 civilians. Hundreds of thousands were also forced into exile.

In May 1991, the EPLF captured the last Ethiopian outposts in Eritrea. Asmara, Eritrea's capital, was occupied on 24 May 1991. President Mengistu Haile Mariam fled Addis Ababa and the Tigrean People's Liberation Front (TPLF), which had also been fighting against the Dergue since 1975, took over the Ethiopian government. The EPLF created a provisional government for Eritrea, until a referendum was carried out to determine the choice of the Eritrean people. The referendum was scheduled to take place in 1993. Although Eritrea had been absorbed into Ethiopia in 1962,

Eritreans—unlike many Ethiopians—did not regard their struggle as one of secession. They never recognized Ethiopian legitimacy over their territory; rather, they viewed their struggle as anticolonial, seeking to gain the independence they were denied by the UN in 1952. The referendum on 23–25 April 1993 proved that this was indeed the case. The great majority—98.5% of the 1,173,000 registered voters—voted for independence. The UN certified the results and on 24 May 1993, Eritrea became Africa's 52nd independent state. Four days later it was admitted to the United Nations and the OAU.

The colonial boundary between Eritrea and Ethiopia, defined in a treaty between Italy and Ethiopia in July 1900, became the international boundary between the two sovereign states without modification, leaving Ethiopia a landlocked state once more. The decision was consistent with the cardinal article of an OAU charter adopted in 1963, stipulating that colonial boundaries were to be respected, and until May 1998, relations between the two countries were good. The Eritrean ports of Assab and Masawa remained open for Ethiopia free of charges.

In May 1998, disagreement over the sovereignty of border villages erupted into all-out war. Between 2 and 6 May 1998, Eritrean soldiers invaded and occupied Badme, in northeastern Ethiopia. Other areas were subsequently occupied in Tigray State. Ethiopia later recaptured Badme, but fighting continued for two and a half years, interspersed with periods of inactivity. A US- and Rwandasponsored peace plan proposed in early June 1998 failed; so did arbitration efforts by the OAU with each side claiming to accept an OAU framework agreement while accusing the other of making impossible preconditions to its implementation.

The war, which according to the UN claimed the lives of an estimated 70,000 people on both sides, ended officially with a peace treaty, the Algiers Agreement, on 12 December 2000. Under the Algiers Agreement, some 4,200 UN soldiers commanded under the UN Mission in Ethiopia and Eritrea (UNMEE) remained on the border to monitor the so-called Temporary Security Zone (TSZ) that separates the two countries. Experts from the Eritrea Ethiopia Boundary Commission (EEBC) established in April 2002 physically demarcated the internationally recognized boundary. However, Ethiopia rejected, as unjust and illegal, the ruling of the Permanent Court of Arbitration in The Hague following its decision on 13 April 2002. Legally, the ruling was binding and final. The Ethiopian government announced in November 2004 that it accepted the EEBC ruling and urged Eritrea to accept its full implementation, but Prime Minister Meles Zenawi later said he would accept border demarcation only in undisputed areas. In October 2005 the Eritrean government banned UN flights in the 25-kilometer demilitarized TSZ, and by mid-November 2005 the UN Security Council expressed deep concern over rising tension in the shaky peace agreement over military movements by both parties towards the TSZ. In the last week of November 2005, the 15-member UN Security Council unanimously adopted a resolution that threatened action, including possible sanctions, to Eritrea if it did not immediately rescind its flight ban, and to Ethiopia if it did not reverse its military build-up. As of 6 December 2005 the military situation in the TSZ remained tense and potentially volatile.

Fallout from the war exacerbated the famine. A four-year drought resulted in malnutrition rates of between 15% and 30% in the under-five population by November 2005.

¹³GOVERNMENT

After defeating the Ethiopian military government in May 1991, Eritrea functioned as a distinct political unit. Between the end of the war in May 1991 and the celebration of Independence Day in May 1993, the EPLF formed a provisional government to run the country. The provisional government was comprised of a 28-member executive council. This provisional government organized elections at the village, district, and provincial level throughout the country to broaden popular participation.

Following the referendum, in May 1993, an interim administration was created to govern for four years. In this government, a National Assembly was formed, consisting of the Central Committee of the EPLF and 60 other individuals. Ten out of the 60 seats were reserved for women. The assembly elected Isaias Afewerki president. He also served as commander-in-chief of the armed forces and chaired the executive branch—the State Council—whose members he nominated. The National Assembly ratified all of his nominations. This government was to serve until a constitutional commission prepared a constitution and the government organized elections.

In 1996, the 50-member constitutional commission submitted a draft document for public debate. It provided for multiparty democracy based upon Western standards featuring a full array of civil liberties. Ratified by referendum in 1997, the constitution called for national elections in May 1998, which were delayed by the war with Ethiopia, subsequently rescheduled for December 2001, and postponed indefinitely. By mid-2006, there were no elections in sight.

¹⁴POLITICAL PARTIES

The Eritrean Liberation Front (ELF) started the armed struggle for the independence of Eritrea in September 1961. In 1970, the Eritrean People's Liberation Front (EPLF) evolved from the ranks of the ELF with a new vision and program. Initially, both fronts intensified the war against Ethiopia. Both the ELF and the EPLF were mixed Muslim-Christian groups. However, they differed in the way they dealt with religious, ethnic, and regional differences inside their organizations. For example, the ELF organized itself into relatively autonomous separate units by regional, and therefore typically religious and ethnic, divisions. The EPLF on the other hand was comprised of units with mixed religion, ethnic, and regional backgrounds. By 1977, the two parties controlled most of the countryside. However, with their contradictions at the breaking point in 1978, the parties fought an all-out war against one another. By 1981, the EPLF had defeated and chased the ELF from Eritrea, leaving it the lone party operating in the country.

One still unsettled issue is the nature and role of political parties. The EPLF government has opposed the creation of parties based on race, religion, region, or ethnicity. A split between Christian and Muslim-based parties would be disastrous because the Christian-Muslim divide in the country is about fifty-fifty. The EPLF itself is a good example of a party free of religious, ethnic, or regional basis. Since its inception in 1970, it represented a united front of people with very diverse political views who shared the common goal of obtaining the right of self-determination for Eritreans.

Following its defeat in 1981, the ELF leadership divided into more than a dozen different factions. Some ELF members joined the EPLF while others fled to Sudan. After 1991, most of the former leadership returned to Eritrea to accept positions in the government or to form businesses. Others continued to discredit the government from outside the country. The Eritrean Islamic Jihad, a militant terrorist group, is a notable example.

At its third Congress on 10–17 February 1994, the EPLF adopted a new name, the People's Front for Democracy and Justice (PFDJ), and committed itself to widening its popular appeal to all sectors of the Eritrean society. The National Assembly, dominated by the PFDJ, declared a ban on opposition political activity until the implementation of the constitution, thereby giving the PFDJ a monopoly on power. Though a political party law was drafted by a committee of the National Assembly in January 2001, it had yet to be debated and approved by the Assembly. Hence Eritrea remains a one-party state, with only the PFDJ allowed to operate legally.

¹⁵LOCAL GOVERNMENT

During the years since independence in 1991, Eritreans have been participating in a process of electing governing councils for their villages, districts, and provinces. Between 1993 and 1997, both the central and local governments underwent a series of reorganizations. In 1996, Eritrea was restructured into six semiautonomous zones or regions, each consisting of several sub-zones. The change from ten provinces to six zones was controversial, but gradually won public acceptance.

Zones are administered by governors and have their own local assemblies. At the central level, the Ministry of Local Governments oversees local affairs, and concerns itself with formulating national policy, regulations, and research and manpower development, leaving implementation responsibilities to regional and local governments.

¹⁶ **JUDICIAL SYSTEM**

The legal system is a civil law system borrowed from Ethiopia's adaptation of the Napoleonic Code. The court system consists of courts of first instance, courts of appeals composed of five judges, and military courts, which handle crimes committed by members of the military. Traditional courts play a major role in rural areas, where village elders determine property and family disputes under customary law or in the case of Muslims, Shariah law.

Although the judiciary appears to function independently of the executive branch, it suffers from lack of resources and training and there are signs of executive interference. The new constitution promulgated in 1997 provides for democratic freedoms, such as free speech, free assembly, and free association.

The government clamped down on freedom of speech and the press, assembly, association, and religion, and in 2001 it closed all privately owned print media. According to international human rights agencies, including Human Rights Watch and Amnesty International, many journalists viewed as outspoken critics of the government have been arrested and held without trial. Eritrea also has a record of religious persecution over which the US State Department declared it a Country of Particular Concern in both 2004 and 2005. Human rights groups were not permitted to operate in the country, except for the International Committee of the Red Cross (ICR).

¹⁷ARMED FORCES

In 2005 active armed forces personnel numbered around 201,750 with a reported 120,000 reservists. The Army constituted an estimated 200,000 personnel, whose equipment included 150 main battle tanks, 40 reconnaissance vehicles, 40 armored infantry fighting vehicles/armored personnel carriers, and more than 170 artillery pieces. The Navy numbered 1,400 members. Primary naval units consisted of eight patrol/coastal vessels and three amphibious land craft. There were 800 members of the Air Force, which had 17 combat capable aircraft, including 13 fighters, in addition to 1 attack helicopter. The defense budget in 2005 totaled \$74 million.

¹⁸INTERNATIONAL COOPERATION

Eritrea won its independence from Ethiopia 24 May 1993 and joined the United Nations later that year. The country has since joined several specialized UN agencies, such as the FAO, ICAO, IAEA, IFC, UNESCO, UNIDO, the World Bank, and the WHO. Eritrea is a member of the African Union, the ACP Group, the African Development Bank, the New Partnership for Africa's Development (NEPAD), and G-77. It also belongs to COMESA and the Community of Sahel and Saharan States (CENSAD).

A border dispute with Ethiopia resulted in war from 1998–2000. The United Nations Mission in Ethiopia and Eritrea (UN-MEE) was established in 2000 to monitor the cessation of hostilities agreement made between the two countries, both of which later accepted a 2002 Boundary Commission delimitation decision. Eritrea is part of the Nonaligned Movement. In environmental cooperation, Eritrea is part of the Convention on Biological Diversity, CITES, and the UN Conventions on Climate Change and Desertification.

¹⁹ECONOMY

The Eritrean economy has yet to stabilize after years of armed struggle against the Ethiopian government. The population is still largely dependent on food aid. Agriculture and raising of livestock occupy over 80% of the population, taking place throughout the country, in both the highlands and lowlands. Long-term prospects for agricultural development appear to be strongest in the western lowlands. A small industrial sector shows signs of growth potential, but infrastructure and skilled labor is lacking.

The natural resource profile of Eritrea is not yet known with certainty. Known mineral resources include copper, zinc, lead, gold, silver, marble, granite, barite, feldspar, kaolin, talc asbestos, salt, gypsum, and potash. Petroleum resources are also suspected, located offshore.

The military regime that ruled Ethiopia from 1974 to 1991 nationalized all housing and all large- and medium-sized businesses and services, including banks, in Eritrea. The postindependence government has denationalized housing, and is committed to denationalization of business and services. As of 2002, there were approximately 2,000 manufacturing companies operating in Eritrea: all but 45 were private enterprises, and of the state-owned businesses, 35 had been sold to private interests and 10 were awaiting privatization.

Eritrea's most significant economic assets may be its unspoiled coastline, which offers some of the best fishing and underwater diving in the world, and its two ports on the Red Sea.

The two-year war with Ethiopia (1998–2000) halted foreign investment. Fears of a resurgence of hostilities, combined with poverty, illiteracy, and a weak transportation and communications infrastructure also hamper the investment climate. The war greatly slowed economic growth (the economy contracted by 9% in 2000), largely due to a disruption in trade relations between Eritrea and Ethiopia. Eritrea's expenditures on defense and relief amounted to 23.5% of GDP in 1999.

The GDP growth rate was 1.0% in 2004, down from 1.8% in 2002, and 2.0% in 2003; in 2005, the economy was estimated to have expanded by only 0.7%. The inflation rate has been fluctuating, and at 18.2% in 2004, it was a significant impediment for economic development. Other impediments to the economy were the erratic rainfall, the late demobilization of agriculturalists from the military, and a relatively unskilled workforce.

²⁰INCOME

The US Central Intelligence Agency (CIA) reports that in 2005 Eritrea's gross domestic product (GDP) was estimated at \$4.5 billion. The CIA defines GDP as the value of all final goods and services produced within a nation in a given year and computed on the basis of purchasing power parity (PPP) rather than value as measured on the basis of the rate of exchange based on current dollars. The per capita GDP was estimated at \$1,000. The annual growth rate of GDP was estimated at 2%. The average inflation rate in 2005 was 15%. It was estimated that agriculture accounted for 8.7% of GDP, industry 26.3%, and services 65%.

Foreign aid receipts amounted to \$307 million or about \$70 per capita and accounted for approximately 34.2% of the gross national income (GNI).

The World Bank reports that in 2003 household consumption in Eritrea totaled \$835 million or about \$190 per capita based on a GDP of \$751.0 million, measured in current dollars rather than PPP. Household consumption includes expenditures of individuals, households, and nongovernmental organizations on goods and services, excluding purchases of dwellings. It was estimated that for the period 1990 to 2003 household consumption grew at an average annual rate of -3.9%. It was estimated that in 2004 about 50% of the population had incomes below the poverty line.

²¹LABOR

Agricultural work accounted for approximately 80% of the labor force in 2002. The remaining 20% are engaged in industry and services. There is no data on the size of the Eritrean worforce or on its unemployment rate.

As of 2005, the right to form and join unions was limited by the government. All unions were run by the government and union leaders were usually government employees. Any union activity had to be sanctioned by the government. Workers could bargain collectively, but no collective bargaining agreements as of that date were known to exist. Strikes are also allowed, but as of 2005, that right had not been exercised by workers.

The minimum working age is 18, but apprentices may be hired at age 14. However, enforcement of the nation's child labor laws has been ineffective. It is common for children in rural areas who

were not in school to work on family farms, while in urban areas, some children worked as street vendors. Most wage earners are employed by the public sector. Although there is no minimum wage in the private sector, a minimum wage does exist for the civil service sector. In 2005 it stood at \$24 per month and is considered incapable of supporting a worker and family with a decent standard of living. The workweek is set at 44.5 hours, with one rest day every week. Health and safety standards are not regularly enforced.

²²AGRICULTURE

Eritrea has 565,000 hectares (1,396,000 acres) of arable land and permanent crops. Three-quarters of Eritrea's people are subsistence farmers dependent on unreliable rainfall to feed families that average seven children. Although these farmers have experienced relative peace and good harvests since May 1991, food production has not been able to keep pace with a rapidly expanding population. Harvests have been variable due to rainfall variations and pest infestations. The present government dissolved the former Ethiopian military regime's marketing board and reinstituted private markets for agricultural products. Principal crops in 2004 included sorghum, 56,700 tons; millet, 11,600 tons; barley, 16,900 tons; and wheat, 17,200 tons. Legumes, vegetables, fruits, sesame, and linseed are also grown. War, drought, deforestation, and erosion caused about 70-80% of the population to become dependent on food aid. Agricultural output, however, increased slightly during the 1990s, due to the ending of the war, favorable weather, and a newly developed seed and fertilizer distribution system. The army is involved in agricultural restoration, evidence of the government's commitment to agricultural reform.

²³ANIMAL HUSBANDRY

Sheep, goats, cattle (especially zebu), and camels make up the majority of Eritrea's livestock. In 2001, Eritrea had 2,100,000 sheep, 1,700,000 goats, 1,950,000 head of cattle, 75,000 camels, and 1.4 million chickens. Total meat production that year was 30,900 tons; cow's milk, 39,200 tons; and eggs, 2,000 tons. The government is emphasizing development of agriculture and animal husbandry in order to decrease the reliance on international relief, caused by war and drought.

²⁴FISHING

With Eritrea's independence from Ethiopia, access to about 1,011 km (628 mi) of Red Sea coastline was obtained. Because Eritrea now controls the coastline, long-term prospects for development of offshore fishing and oil are good. The total catch rose from 475 tons in 1993 to 6,689 tons in 2003. The Eritrean navy patrols the coastal waters to limit poaching by unauthorized nonnationals. The development of local fishing will decrease the dependence on foreign food aid, even though fish has not been a major source of Eritreans' protein intake.

²⁵FORESTRY

Eritrea's forested area covers 1,585,000 hectares (3,916,000 acres), or 13.5% of the total land area. Total roundwood production in 2004 was 1,266,000 cu m (44.7 million cu ft), nearly all of it used for fuel. Since 1993, the Eritrean People's Liberation Front army

has been involved in tree planting; the annual average rate of deforestation during 1990–2000 was 0.3%.

²⁶MINING

In 2002, mining and quarrying accounted for less than 1% of Eritrea's gross domestic product (GDP). Eritrea produced basalt, cement, common clay, kaolin, coral, gold, granite, gravel, gypsum, laterite, lime, limestone (for other than cement), marble, pumice, quartz, salt, sand, and silica sand. The country also had known resources of chromium, copper, magnesium, zinc, lead, silver, barite, feldspar, talc, asbestos, iron ore, nickel-chromite, potash, and potassium. Marine salt was produced at Massawa and Assab. Quarries for limestone, clay or shale, and gypsum were located near Massawa. Artisanal gold production, extracted over a large area in the southwestern hills, was 33 kg in 2004, up from 9 kg in 2003, but down from 107 kg in 2001. There was no recorded gold output in 2002. Production totals for 2004 included: basalt, 499,349 metric tons, up from 111,677 metric tons in 2003; granite, 192,803 metric tons, up from 140,418 metric tons in 2003; marble blocks, 780,733 cu m, down from 1,777,814 cu m in 2003; and sand, 611,000 tons, down from 788,000 tons in 2003. The outlook for Eritrea's mineral industry was for gradual recovery from the war, with demand for basalt, granite, gravel, limestone, marble, and sand likely to increase.

²⁷ENERGY AND POWER

Oil and gas exploration in the Red Sea off Eritrea began in the 1960s, when Eritrea was part of Ethiopia. Following independence, the country began awarding production contracts in 1995. However, as of 1 January 2003, Eritrea had no proven reserves of crude oil or natural gas. It also has no known reserves of coal. As a result, the country, as of 2001, has had no output of oil, natural gas or coal. Petroleum imports and consumption were estimated each at 4,590 barrels per day in 2002. In 1997, due to high costs, Eritrea and Ethiopia agreed to shut down their joint operations at the petroleum refinery at Assab and import refined petroleum products. The refinery had a capacity of 18,000 barrels per day. In 2000 an estimated 3.2 to 3.3 million barrels per day of oil were shipped through the Bab el-Mandeb, a narrow waterway between Eritrea, Yemen, and Djibouti that connects the Gulf of Aden with the Red Sea.

As of August 2003, about 80% of the population was without electricity, which was available only in the larger cities and towns, although the government was constructing additional electrical distribution lines. In 2002, net electricity generation was 243 million kWh, of which 100% came from fossil fuels. In the same year, consumption of electricity totaled 226 million kWh. As of August 2003 Eritrea had about 60 MW of diesel-fired generating capacity.

²⁸INDUSTRY

Ethiopia nationalized Eritrea's 42 largest factories and systematically dismantled the Eritrean industrial sector during the protracted civil war. By the end of the civil war, however, all production had stopped. Plants were generally inefficient, and most of these industries required significant investment to achieve productivity. Manufactured items in 2002 included beverages, processed foods, tobacco, leather, textiles, metal products, chemicals, print-

ing, nonmetallic minerals, construction materials, salt, paper, and matches. The government sought privatization of these industries, and issued incentives such as exemptions from income tax, preferential treatment in allocation of foreign exchange for imports, and provisions for remittance of foreign exchange abroad. In 2002, there were approximately 2,000 manufacturing companies operating in the country.

The oil industry has potential, as major oil deposits are believed to lie under the Red Sea. In 2001, the United States firm CMS Energy entered into an exploration agreement with Eritrea for exploration in the Dismin Block in northeastern Eritrea. Due to high operating costs, the country's sole oil refinery, at Assab, was closed in 1997. It had crude refining capacity of 18,000 barrels per day. The construction industry is growing, as projects range from the construction and expansion of power plants; road, airport, and dam construction; upgrading sea ports; and the construction of schools and hospitals.

In 2005, industry had a 26.3% share of the GDP; services were the largest sector with a 65% participation in the economy; agriculture was least economically important sector (with only an 8.7% share in the GDP), but was by far the largest employer (80% of the total labor force). Recent industries include food processing, beverages, clothing and textiles, salt, cement, and commercial ship repair.

²⁹SCIENCE AND TECHNOLOGY

The University of Asmara, whose Italian and English sections were founded in 1958 and 1968, respectively, is the only facility of higher education in Eritrea offering courses in basic and applied sciences. It issues its *Seismic Bulletin* twice a year. In 1987–97, science and engineering students accounted for 30% of college and university enrollments.

³⁰DOMESTIC TRADE

Nations, 2004.

Most of the population depends on subsistence farming and so domestic commerce is not a significant part of the economy. There are, however, a number of thriving small businesses and factories within the Asmara area. These include restaurants, bars, Internet cafes, auto repair shops, crafts, a brewery, cigarette factory, and

(In millions of US dollars)			
Country	Exports	Imports	Balance
World	51.8	537.9	-486.1
Sudan	43.4	9.0	34.4
Italy-San Marino-Holy See	1.8	70.4	-68.6
Israel	1.0		1.0
Djibouti	0.8	17.3	-16.5
Singapore	0.6	5.1	-4.5
India	0.5	18.6	-18.1
Germany	0.5	16.4	-15.9
France-Monaco	0.5	8.2	-7.7
United Kingdom	0.3	10.0	-9.7
Netherlands	0.3	17.4	-17.1

small glass and plastics producers. There are also several companies involved in making leather goods, and textile and sweater factories, operating primarily for domestic consumption. Most local industries rely on outmoded technology and suffer from a lack of capital investment.

Business hours are 9:00 Am to 1:00 PM, and 4:00 PM to 8:00 PM, Monday through Saturday in Asmara; and 6:30 Am to 12:00 PM and 5:00 PM to 10:00 PM Monday through Saturday in Massawa and Assab. Banks are open from 8 Am to 12 PM and 2 PM to 4 PM, Monday through Friday.

³¹FOREIGN TRADE

In 1996, exports were estimated at \$95 million, while imports came to \$514 million, resulting in a trade deficit of \$419 million. Main exports were livestock, sorghum, and textiles. Imports were mainly processed goods, machinery, and petroleum. Because Eritrea controlled the total coastline that was formerly part of Ethiopia, Ethiopia depended on Eritrean ports for its foreign trade. The recurring border war, though, ensured little usage of these ports.

In 2004, exports reached \$34 million (FOB—free on board), while imports grew to \$677 million (FOB). The bulk of exports went to Malaysia (21.4%), Italy (13.7%), Egypt (8.3%), India (7.8%), Japan (6.4%), Germany (5.3%), China (4.1%), and the United Kingdom (4%). Imports included machinery and transport equipment, food and live animals, manufactured goods, and chemicals, and mainly came from Ireland (25.7%), the United States (17.9%), Italy (16%), and Turkey (6.2%).

³²BALANCE OF PAYMENTS

Hard currency transactions represented about 90% of imports in 1996. In 1997, the Eritrean currency, the nafka, was introduced, changing the financial situation.

The US Central Intelligence Agency (CIA) reported that in 2000 the purchasing power parity of Eritrea's exports was \$34.8 million while imports totaled \$470.5 million resulting in a trade deficit of \$435.7 million. The trade gap is covered by external remittances from Eritrean expatriates, bank loans, and grants-in-aid; but mounting debt threatens the country. Eritrea's large trade gap results from a weak export base and the need to import large amounts of capital goods needed to rebuild the country's infrastructure and industrial base. Economic growth slowed substantially due to the war with Ethiopia, largely due to the disruption of trade between the two nations, Ethiopia's boycott of the port of Assab, an increase in military spending, and the drafting of a large percentage of the work force into military service.

Exports of goods and services reached \$80 million in 2004, same as in 2003. Imports decreased from \$577 million in 2003, to \$533 million in 2004. The resource balance was consequently negative in both years, improving however from -\$497 million in 2003, to -\$453 million in 2004. The current account balance was also negative, slightly improving from -\$89 million in 2003, to -\$45 million in 2004. Foreign exchange reserves (including gold) decreased to \$16 million, covering less than a month of imports.

33BANKING AND SECURITIES

After the end of the war in 1991, the Central Bank of Eritrea and the Commercial Bank of Eritrea were reestablished, having been nationalized by the Ethiopian military junta in 1984.

The status of the National Bank of Eritrea (NBE) as central bank was clarified by a proclamation of April 1993. The Commercial Bank of Eritrea has a dozen branches across the country. It is the main retail bank and now has corresponding relations with both the Ethiopian and international banking systems. The Housing and Commerce Bank of Eritrea and the Agriculture and Industry Development Bank are also functioning, albeit at a very low capacity. In 1997, the government issued the Financial Institutions Proclamation, liberalizing the banking and insurance sectors to the private sector.

The CBE recorded assets of \$800 million at the end of 2000. In mid-November 1994, the Housing and Commerce Bank of Eritrea started to issue dollar-denominated certificates of deposit with denominations of \$1,000 and above, while the Eritrean Development and Investment Bank started operations shortly thereafter.

Eritrea was also hoping to establish offshore banking services and facilities to cater to the Middle Eastern market.

³⁴INSURANCE

The National Insurance Corporation of Eritrea (NICE) was established after the end of the war. It engages in all classes of insurance and was the only insurance provider operating in Eritrea as of late 2005. Insurance coverage provided by NICE included life, motor, workers' compensation, and personal accident protection.

³⁵PUBLIC FINANCE

The state retains control over most of the land, mineral resources, and infrastructure of Eritrea. Most government revenues come from custom duties and taxes on income and sales. Massive infusions of foreign aid and investment are needed to restore the

(In millions of US dollars)		
Current Account		-104.
Balance on goods	-434.6	
Imports	-471.4	
Exports	36.8	
Balance on services	32.5	
Balance on income	-1.4	
Current transfers	298.8	
Capital Account		
Financial Account		63.
Direct investment abroad		
Direct investment in Eritrea	27.9	
Portfolio investment assets		
Portfolio investment liabilities		
Financial derivatives		
Other investment assets	-25.9	
Other investment liabilities	61.2	
Net Errors and Omissions		- <u>22</u> .
Reserves and Related Items		64.
() data not available or not significa	nt	

infrastructure and services and to develop private sector growth. Membership into the IBRD and IMF were approved in 1994. The government was set to invest heavily to upgrade and develop infrastructure and utilities.

The US Central Intelligence Agency (CIA) estimated that in 2005 Eritrea's central government took in revenues of approximately \$248.8 million and had expenditures of \$409.4 million. Revenues minus expenditures totaled approximately -\$160.6 million. Total external debt was \$311 million.

³⁶TAXATION

Customs duty and import and export taxes are 33.6% of government revenue; direct domestic tax (business and personal income taxes) are 27.8% of government revenue; domestic sales tax and taxes on services are 26.1% of government revenue. The main indirect taxes are municipal taxes, assessed at different local rates on goods and services. In the capital in 2002, the municipal tax on goods was 4%, and on services, 3.2%.

³⁷CUSTOMS AND DUTIES

As of 2005, customs tariffs are based upon the item's CIF (cost, insurance, freight) value. There is a 2–10% rate on most goods. Luxury goods, such as electronic equipment and automobiles, are assessed at 25–35%. Capital goods, industrial inputs, books, livestock and seeds, school supplies, and pharmaceuticals are assessed at rates of 2–10%. Also, the Eritrean Customs Service levies sales taxes of 2%, 5% and 15% on most goods.

³⁸FOREIGN INVESTMENT

Investment in Eritrea has come primarily from contributions of Eritrean exiles. International aid was restricted by the lack of international recognition of the Eritrean government's sovereignty, a problem resolved in the UN in April 1993. The government issued an investment code in December 1991 to encourage investment in the Eritrean economy. Incentives for investments in certain areas include exemption from customs and duties, exemptions from income tax, and special treatment regarding foreign currency exchange. While foreign direct investment reached \$61 million in 1997, it went down to \$14 million in 1998.

By 1998, the Eritrean investment center had licensed 661 investment projects worth \$562 million, of which \$235 million was foreign. Annual foreign direct investment (FDI) flows have remained remarkably steady, ranging from \$31.7 million in 1998 to \$38.7 million in 1997. In 2001, FDI inflow was \$34.2 million. Major investors included the United States, South Korea, Italy, and China.

³⁹ECONOMIC DEVELOPMENT

The development priorities of the Eritrean government are food security, the development of a market-style economy, and the privatization of formerly nationalized enterprises. Encouraging the return of Eritrean exiles abroad is also a government goal in the reconstruction effort. The Emergency and Recovery Action Program was launched in late 1991 to focus on recovery of the transportation system (roads, railroads, and port and airport facilities), agriculture and fishing (including reliable water sources), and industry. Plans for 2000 were to invest \$1 billion over the following decade to upgrade infrastructure and utilities. Some esti-

mates put food self-sufficiency for Eritrea within the decade, but drought conditions negate this forecast.

Regulatory requirements imposed by the government have discouraged investment in the early 2000s, as had the 1998–2000 war with Ethiopia. The port in Massawa was rehabilitated, and an airport constructed there. In 2003, the worst drought since Eritrea's independence threatened the lives of about a third of the population. Assistance from foreign donors was weak, and the country had to resort to borrowing to prevent starvation.

The humanitarian crisis is expected to hold down growth well into 2006. Other factors that will negatively influence the economy include the small production and population base, limited supplies of hard currency, and the country's dependence on foreign donor aid. Food insecurity is one of the main problems that the country is currently facing, and no solid economic development policies can be devised before this one is resolved.

⁴⁰SOCIAL DEVELOPMENT

During its struggle for independence, the EPLF created an elaborate system of social services. It launched a literacy program, a health care system (including hospitals), and a food distribution network. The provisional government mandated equal pay for equal work, and equal educational opportunities. However, in practice, traditional male privileges in education, employment, and the domestic sphere largely persist as a result of ingrained custom and uneven enforcement of the law. Domestic violence and abuse are pervasive and not addressed by the government. Officially the practice of female genital mutilation (FGM) is condemned, but it remains widespread. As of 2004, it was estimated that 95% of women and girls had been subjected to FGM.

The human rights record remains poor. The government does not allow international human rights organizations to monitor prison conditions, and freedom of the press and speech is restricted.

⁴¹HEALTH

Infant mortality was estimated to be 47.41 per 1,000 live births in 2005. At that time, the average Eritrean woman who lived through her childbearing years had 5.4 children. Of all children under five years of age, 38% were malnourished. As of 2002, the estimated crude birth rate of 42.2 per 1,000 people was higher than the crude death rate of 11.8. In 2004 there were an estimated 3 physicians, 16 nurses, and fewer than 1 dentist or pharmacist per 100,000 people. In 2000, 46% of the population had access to safe drinking water and only 13% had adequate sanitation. Average life expectancy was 58.47 years in 2005.

The immunization rates for children under one year old in 1997 were as follows: diphtheria, tetanus, and pertussis, 60%; polio, 60%; measles, 53%, and tuberculosis, 67%. There were 6,000 deaths of children under five years old of diarrheal diseases in 1995. Goiter appeared in 22% of all school-age children in 1996.

The HIV/AIDS prevalence was 2.70 per 100 adults in 2003. As of 2004, there were approximately 60,000 people living with HIV/AIDS in the country. There were an estimated 6,300 deaths from AIDS in 2003.

⁴²HOUSING

After 30 years of war, thousands of returning refugees experienced a severe housing shortage, particularly in urban areas. In the 2000 border conflict, about 100,000 homes were destroyed and at least 450,000 Eritreans were displaced. Government and economic reform are needed before the housing situation can be fully addressed. Some international aid and foreign programs have helped ease the situation; however, in 2004 there were an estimated 60,000 displaced persons still in shelter camps.

In highland rural communities, most housing is built as a joint project of community members. These homes are generally made from wood, stone, and straw. Rural lowland homes are also made of wood and straw. Nomads build temporary shelters of wood and leaves. Concrete block and wood is generally used in urban housing.

⁴³EDUCATION

Education is compulsory for children between the ages of 7 and 14. The educational system is comprised of five years of elementary school, followed by two years of junior secondary and four years of senior secondary school. At tenth grade, students may choose to attend a three-year technical school. The academic year runs from September through June.

In 2001, about 5% of children between the ages of five and six were enrolled in some type of preschool program. Primary school enrollment in 2003 was estimated at about 45% of age-eligible students, 49% for boys and 42% for girls. The same year, secondary school enrollment was about 22% of age-eligible students, 25% for boys and 18% for girls. It is estimated that about 40% of all students complete their primary education. The student-to-teacher ratio for primary school was at about 45:1 in 2000; the ratio for secondary school was about 52:1.

There is a university in Asmara. In 2003, about 2% of the tertiary age population were enrolled in some type of higher education program. The adult literacy rate for 2003 was estimated at about 58.6%, with 69.9% for men and 47.6% for women.

As of 2003, public expenditure on education was estimated at 4.1% of GDP.

⁴⁴LIBRARIES AND MUSEUMS

Asmara houses the library of the University of Asmara (60,000 volumes), the Asmara Public Library (28,000 volumes), and the library of the British Council (20,000 volumes).

The National Museum in Asmara—located in a former palace—and the Archeological Museum, operated by the Department of Culture in Asmara, are the country's two principal museums.

⁴⁵MEDIA

In 2003, there were an estimated nine mainline telephones for every 1,000 people; about 46,200 people were on a waiting list for telephone service installation.

The government controls all nonreligious media, including one radio station, one television station, and three newspapers. The law prohibits private ownership of broadcast media. Religious media are prohibited from reporting on political news and events. Television broadcasts are Monday, Wednesday, and Saturday evenings in Tigrinya and Arabic languages. Dimtsi Hafash radio broadcasts

daily in various local languages. In 2003, there were an estimated 464 radios and 53 television sets for every 1,000 people. The same year, there were 2.9 personal computers for every 1,000 people and seven of every 1,000 people had access to the Internet.

Private newspapers have been banned since 2001, as the government cited many journalists for endangering public security. The government-owned daily, *Asmara Herbet*, is published in Arabic and Tigrinya and had a 2002 circulation of 4,000. *Hadas Eritrea* is published three days a week. *Eritrea Profile* is a weekly English-language paper. *Tirigta* and *Geled* are weekly government youth papers.

⁴⁶ORGANIZATIONS

Professional organizations exist, such as the Teachers Union, Association of Eritreans in Agricultural Sciences, Eritrean Nurses Association, Eritrean Pharmacists Association, and the Eritrean Medical Association. There is an Association of War Disabled Veterans. Various trade unions formed the National Confederation of Eritrean Workers in September 1994. The Eritrean National Chamber of Commerce is in Asmara.

There are various religious humanitarian groups (Christian and Muslim), sports clubs, and art groups centered around music, theater, painting, and drawing.

The National Union of Eritrean Youth Students has branches throughout the country and around the world. Planned Parenthood Association, the Red Cross Society, Caritas, and a Regional Center for Human Rights and Development all operate in Eritrea.

⁴⁷TOURISM, TRAVEL, AND RECREATION

Because Eritrea inherited the entire coastline of Ethiopia, there is long-term potential for development of tourism. However, due to political unrest, the tourism industry is struggling to gain stability. In 2003, there were 80,029 visitors, a 20% decrease from 2002. There were 4,139 hotel rooms with 8,794 beds and an occupancy rate of 52%. Passports and visas are required. Proof of yellow fever vaccination may also be required if traveling from an infected area

In 2005, the US Department of State estimated the cost of staying in Asmara at \$219 per day. In other areas, the cost was estimated at \$81 per day.

⁴⁸FAMOUS ERITREANS

Isaias Afwerki (b.1946) has been president of Eritrea since its independence from Ethiopia 24 May 1993.

⁴⁹DEPENDENCIES

Eritrea has no territories or colonies.

⁵⁰BIBLIOGRAPHY

Birth of a Nation. Asmara, Eritrea: Government of Eritrea, 1993. Connell, Dan. *Against All Odds*. Trenton, N.J.: Red Sea Press, 1993.

Denison, Edward. Eritrea. Chalfont St. Peter: Bradt, 2002.

Gebremedhin, Tesfa G. Beyond Survival: The Economic Challenges of Agriculture and Development in Post-independent Eritrea. Lawrenceville, N.J.: Red Sea Press, 1996.

Iyob, Ruth. *The Eritrean Struggle for Independence: Domination, Resistance, Nationalism, 1941–1993.* New York: Cambridge University Press, 1995.

Killion, Tom. *Historical Dictionary of Eritrea*. Lanham, Md.: Scarecrow Press, 1998.

——. *Historical Dictionary of Eritrea*. [computer file] Boulder, Colo.: netLibrary, Inc., 2000.

Negash, Tekeste. *Brothers at War: Making Sense of the Eritrean-Ethiopian War.* Athens: Ohio University Press, 2000.

Pool, David. From Guerrillas to Government: The Eritrean People's Liberation Front. Athen: Ohio University Press, 2001.

Prouty, Chris. *Historical Dictionary of Ethiopia and Eritrea*. 2nd ed. Metuchen, N.J.: Scarecrow Press, 1994.

Tesfai, Alemseged and Martin Doornbos. *Post-Conflict Eritrea: Prospects for Reconstruction and Development.* Lawrenceville, N.J.: Red Sea Press, 1999.

United Nations Industrial Development Organization. *Eritrea: A New Beginning*. New York: United Nations Industrial Development Organization, 1996.

Woodward, Peter. *The Horn of Africa: Politics and International Relations.* New York: I.B. Tauris, 2003.

Zeilig, Leo and David Seddon. *A Political and Economic Dictionary of Africa*. Philadelphia: Routledge/Taylor and Francis, 2005.





ETHIOPIA

Federal Democratic Republic of Ethiopia Yeltyop'iya Federalawi

CAPITAL: Addis Ababa

FLAG: The national flag is a tricolor of green, yellow, and red horizontal stripes with a blue disk and a yellow outlined star and rays in the center.

ANTHEM: Traditional "Ityopia, Ityopia" is in use at the present time. A new anthem will be designated in the near future.

WEIGHTS AND MEASURES: The metric system is used, but some local weights and measures also are employed.

HOLIDAYS: Holidays generally follow the Old Style Coptic Church calendar. National holidays include Christmas, 7 January; Epiphany, 19 January; Victory of Adwa (1896), 2 March; Victory Day, 6 April; May Day, 1 May; New Year's Day, 11 September; Feast of the Holy Cross, 27 September. Movable Muslim holidays include 'Id al-Fitr and 'Id al-'Adha'.

TIME: 3 PM = noon GMT.

¹LOCATION, SIZE, AND EXTENT

Situated in eastern Africa, Ethiopia (formerly called Abyssinia) has an area of approximately 1,127,127 sq km (435,186 sq mi), with a length of 1,639 km (1,018 mi) E—w and a width of 1,577 km (980 mi) N—s. Comparatively, the area occupied by Ethiopia is slightly less than twice the size of the state of Texas. It is bounded on the N by Eritrea, on the NE by Djibouti, on the E and SE by Somalia, on the s by Kenya, and on the w by Sudan, with a total boundary length of 5,328 km (3,311 mi). The Ogaden region of eastern Ethiopia is claimed by Somalia and has been the subject of sporadic military conflict between the two nations since 1961; the southeastern boundary has never been demarcated. Ethiopia's capital city, Addis Ababa, is located near the center of the country.

²TOPOGRAPHY

Ethiopia contains a variety of distinct topographical zones. It is a country of geographical contrasts, varying from as much as 116 m (381 ft) below sea level in the Danakil depression to more than 4,600 m (15,000 ft) above in the mountainous regions. Ras Dashen, with an altitude of 4,620 m (15,158 ft), is the fourth-highest peak in Africa. The most distinctive feature is the northern part of the Great Rift Valley, which runs through the entire length of the country in a northeast-southwest direction, at a general elevation of 1,500–3,000 m (4,900–9,800 ft). Immediately to the west is the High Plateau region; this rugged tableland is marked by mountain ranges.

East of the Great Rift Valley is the Somali Plateau—arid and rocky semidesert, extending to the Ogaden, which covers the entire southeastern section of the country. In the north, the Denakil Desert reaches to the Red Sea and the coastal foothills of Eritrea. The western boundary of Ethiopia follows roughly the western escarpment of the High Plateau, although in some regions the Sudan

plains extend into Ethiopian territory. Also part of Ethiopia is the Dahlak Archipelago in the Red Sea.

Ethiopia's largest lake, Lake T'ana, is the source of the Blue Nile River. This river, which winds around in a great arc before merging with the White Nile in the Sudan, travels through great canyons, which reach depths of more than 1,200 m (4,000 ft). Several rivers in the southwest also make up a system of tributaries to the White Nile.

³CLIMATE

Ethiopian climate varies according to the different topographical regions. The central plateau has a moderate climate with minimal seasonal temperature variation. The mean minimum during the coldest season is 6°C (43°F), while the mean maximum rarely exceeds 26°C (79°F). Temperature variations in the lowlands are much greater, and the heat in the desert and Red Sea coastal areas is extreme, with occasional highs of 60°C (140°F). Heavy rainfall occurs in most of the country during June, July, and August. The High Plateau also experiences a second, though much milder, rainy season between December and February. Average annual precipitation on the central plateau is roughly 122 cm (48 in). The northern provinces receive less rainfall, and the average annual precipitation in the Ogaden is less than 10 cm (4 in). The westernmost region of Ethiopia receives an annual rainfall of nearly 200 cm (80 in). Severe droughts affected the country in 1982-84,1987-88, 1991, and 2002.

⁴FLORA AND FAUNA

Ethiopia has a large variety of indigenous plant and animal species. In some areas, the mountains are covered with shrubs such as pyracantha, jasmine, poinsettia, and a varied assortment of evergreens. Caraway, carcade, cardamom, chat, coriander, incense,

myrrh, and red pepper are common. The lakes in the Great Rift Valley region abound with numerous species of birds, and wild animals are found in every region. Among the latter are the lion, civet and serval cats, elephant, bush pig, gazelle, antelope, ibex, kudu, dik-dik, oribi, reed buck, wild ass, zebra, hyena, baboon, and numerous species of monkey. As of 2002, there were at least 277 species of mammals, 262 species of birds, and over 6,600 species of plants throughout the country.

⁵ENVIRONMENT

Overgrazing, deforestation, and poor agricultural practices have contributed to soil erosion so severe, particularly in the Tigray and Eritrea regions, that substantial areas of farmland have been lost to cultivation. As of 1994, 600,000 acres of arable land were washed away each year. The combined effects of severe drought and a 17-year civil war have also added to Ethiopia's environmental problems.

Ethiopia's forests are endangered. Each year, the nation loses 340 square miles of forest land. Its forests and woodland decreased by 3.4% between 1983 and 1993. From 1990–2000 the rate of deforestation was at about 0.8% per year. In 2000, only about 4.6% of the total land area was forested. The government did not begin afforestation and soil conservation programs until the early 1970s.

The nation's water supply is also at risk. Access to safe drinking water is available to 11% of the rural population and 81% of city dwellers. Ethiopia has 110 cu km of renewable water resources with 86% used in agriculture.

Agencies responsible for environmental matters include the Ministry of Agriculture, the Forestry and Wildlife Development Authority, and the Ministry of National Water Resources. In 2003, about 16.9% of Ethiopia's total land area was protected. Simien National Park is a natural UNESCO World Heritage Site.

According to a 2006 report issued by the International Union for Conservation of Nature and Natural Resources (IUCN), the number of threatened species included 35 types of mammals, 20 species of birds, 1 type of reptile, 9 species of amphibians, 3 types of mollusks, 3 species of other invertebrates, and 22 species of plants. Endangered species in Ethiopia included the simian fox, African wild ass, Tora hartebeest, Swayne's hartebeest, Waliaibex (found only in Ethiopia), waldrapp, green sea turtle, and the hawksbill turtle.

⁶POPULATION

The population of Ethiopia in 2005 was estimated by the United Nations (UN) at 77,431,000, which placed it at number 15 in population among the 193 nations of the world. In 2005, approximately 3% of the population was over 65 years of age, with another 44% of the population under 15 years of age. There were 99 males for every 100 females in the country. According to the UN, the annual population rate of change for 2005–2010 was expected to be 2.5%, a rate the government viewed as too high. The projected population for the year 2025 was 118,354,000. The population density was 70 per sq km (182 per sq mi), with the area of greatest density being the High Plateau, with more than 70% of the population.

The UN estimated that 15% of the population lived in urban areas in 2005, and that urban areas were growing at an annual rate of 4.27%. The capital city, Addis Ababa, had a population of

2,723,000 in that year. Other urban centers include Dirē Dawa, Dese, Hārer, Jima, Nazrēt, and Gonder.

The prevalence of HIV/AIDS has had a significant impact on the population of Ethiopia. The UN estimated that 6.5% of adults between the ages of 15–49 were living with HIV/AIDS in 2001. The AIDS epidemic causes higher death and infant mortality rates, and lowers life expectancy. Life expectancy in Ethiopia was 45 years.

⁷MIGRATION

Internal migration is from rural to urban areas. In the 1970s and early 1980s, up to 4.5 million people were displaced as a result of occasional drought, civil strife, and border fighting. In 1984–85, over 600,000 northern peasants were resettled, forcibly in some cases, in 77 sites in the more fertile west and south. Meanwhile, over 2.8 million rural inhabitants, mostly Oromo, were moved to collective villages. As the war for control of Ethiopia intensified between 1989 and 1991, more people were displaced.

After the change of government in 1991, 970,000 Ethiopian refugees returned home from neighboring countries. By November 1995, the United Nations High Commissioner for Refugees (UNHCR) had repatriated 31,617 Ethiopian refugees from Djibouti. Between 1993 and 1996, the UNHCR repatriated 62,000 from Sudan. In 1997, UNHCR had started planning the airlift of around 4,400 Ethiopian refugees remaining in Kenya.

As of 1997, there were still 70,000 Ethiopian refugees in neighboring countries. There were 60,000 in eastern Sudan, 5,700 in Kenya, 2,500 in Djibouti, and 450 in Yemen. As of March 1997, Ethiopia was home to more than 338,000 refugees, settled in 12 camps and urban areas. Of these, 285,000 were from Somalia, 35,500 from Sudan, 8,000 from Djibouti, and 8,600 from Kenya. In February 1997, the UNHCR started to repatriate Somalis; 2,600 refugees had returned to northwestern Somalia by the end of March. Repatriation of Somalis and Sudanese continued in 2002. As of 2004 the total of internally displaced people numbered 321,000, most residing in the Gambella region. As of the end of 2004, Ethiopia was home to more than 115,980 refugees, while 63,105 Ethiopians sought refuge elsewhere. Ethiopia had a total of 2,252 asylum applications in 2004, as over 13,000 Ethiopians sought asylum in 16 countries, mainly South Africa, Kenya, the United States, Eritrea, and Yemen. In 2003 remittances to Ethiopia were \$60.8 million.

In 2005, the net migration rate was estimated as zero migrants per 1,000 population for Ethiopia, a significant change from 3.5 per 1,000 in 1990.

⁸ETHNIC GROUPS

Ethiopia is a composite of more than 77 ethnic groups. The Oromo (Galla) group represents approximately 40% of the population and is concentrated primarily in the southern half of the nation. The Amhara and Tigrean groups constitute approximately 32% of the population and have traditionally been dominant politically. The Sidamo of the southern foothills and savanna regions account for 9%, while the Shankella make up about 6% of the population and reside on the western frontier. The Somali (6%) and Afar (4%) inhabit the arid regions of the east and southeast. Nilotic peoples live in the west and southwest along the Sudan border. The Gurage account for 2% of the population; the remaining 1% is made up of



LOCATION: 3°30′ to 18° n; 33° to 48° E. BOUNDARY LENGTHS: Eritrea, 912 kilometers (566 miles); Djibouti, 337 kilometers (210 miles); Somalia, 1,626 kilometers (1,016 miles); Kenya, 830 kilometers (518 miles); Sudan, 1,606 kilometers (1,003 miles).

other groups. The Falasha (who call themselves Beta Israel, and are popularly known as "black Jews") live in the mountains of Simen; they were reportedly the victims of economic discrimination before the 1974 revolution and of religious and cultural persecution after that time. Some 14,000 were secretly flown to Israel via the Sudan in 1984–85. About 14,000 more were flown out of Addis Ababa in 1991. Another 4,500 are believed to remain. The Beja of the northernmost region, the Agau of the central plateaus, and the Sidamo of the southern foothills and savanna regions are the remnants of the earliest known groups to have occupied Ethiopia.

⁹LANGUAGES

At least 77 different languages are spoken in Ethiopia. Most of these belong to the Semitic, Cushitic, and Omotic divisions of the

Afro-Asiatic linguistic family. Amharic, the official national language, is a Semitic tongue, the native language of perhaps 30% of the people. Tigrinya and Tigray, also Semitic, are spoken in the north. Orominga, a Cushitic tongue, is widely spoken in the south, perhaps by 40% of all Ethiopians. Somali and Afar, also Cushitic languages, are spoken in the east. Omotic tongues are spoken in the southwest. Nilo-Saharan language speakers live in the far southwest and along the western border. English is the principal second language taught in schools.

¹⁰RELIGIONS

Until 1974, the Ethiopian Orthodox Church, a Christian confession associated with the Coptic Church and incorporating elements of Monophysite Christianity, was the established church,

with the emperor as its titular leader. After the deposition of the emperor, the church lost most of its property (including an estimated 20% of all arable land) and political influence. In 2005, about 40–50% of Ethiopians were Ethiopian Orthodox Christians. Islam is practiced by about 45% of the population, most of whom inhabit the Somali, Afar, and Oromia regions of Ethiopia. About 10% of the population are Evangelical or Pentecostal Protestants, which is the fastest growing religion in the country. Prominent Protestant churches include Mekane Yesus (4.03 million members, associated with the Lutheran church) and Kale Hiwot (4.6 million members, associated with Service in Mission), both of which are Evangelical. There are about 7,000 Jehovah's Witnesses in the country and about 500,000 Roman Catholics (Oriental and Latin Rite). Other Christian denominations include Baptists, the Lutheran-Presbyterian Church of Ethiopia, Emnet Christos, Messeret Kristos (associated with the Mennonite mission), and Hiwot Berhan Church (associated with the Swedish Philadelphia Church. Animism, and other traditional indigenous religions are represented by small groups.

Although of Afro-Asiatic stock, the Falasha practice a form of Judaism that is of great antiquity and is traditionally attributed to ancient Arabian-Jewish or Egyptian-Jewish immigration. Few Falasha remain after massive immigration and evacuation to Israel in 1984–85 and 1991. The Feles Mora consists of a individuals who claim that their ancestors were Jews who were forced to convert to Ethiopian Orthodox. Many of these individuals are currently pursuing immigration to Israel. There are a large number of missionary groups working within the country.

The constitution provides for freedom of religion and this right is generally respected in practice. Though religious tolerance is generally widespread among established faiths, there have been instances of interfaith discrimination concerning newer religions. For instance, some tension has existed as both Orthodox Christians and Muslims have complained about the proselytizing of Jehovah's Witnesses and the Pentecostals. In some regions, there have also been incidents of violence between Orthodox Christians and Muslims. Religious groups, and all other nongovernmental organizations, must register with the Ministry of Justice and renew their membership every three years. Certain Christian and Muslim holidays are recognized as national holidays. The government mandates a two-hour lunch break on Fridays to allow for the Muslim obligation of prayer.

¹¹TRANSPORTATION

It has been estimated that more than half of Ethiopia's produce is transported by pack animals, reflecting the inadequacy of the country's road network and the rugged terrain. About 75% of Ethiopian farms are more than a one-day walk to the nearest road. The road system in 2003 comprised an estimated 33,856 km (21,058 mi), of which 4,367 km (2,716 mi) were paved. The number of passenger cars in use in 2003 was 63,200, and the number of commercial vehicles was 48,900. As of 2003, there was only one vehicle registered for every 1,101.7 inhabitants. Bus services link provincial centers to the capital.

Railways consist of a narrow gauge line from Djibouti to Addis Ababa that is 880 km (547 mi) long, of which 681 km (423 mi) are in Ethiopia, and is owned jointly by Djibouti and Ethiopia. Ethiopia's merchant fleet of eight ships of 1,000 GRT or over, to-

taled 81,933 tons as of 2005. Neighboring Djibouti also serves as a depot for Ethiopian trade. Only one river, the Baro, is used for transport.

There were an estimated 83 airports in 2004, only 14 of which had paved runways as of 2005. The Addis Ababa airport handles international jet transportation. Before the civil war, the national carrier, Ethiopian Airlines, flew to numerous African, Asian, and European cities, and had sole rights on domestic air traffic. In 2003, about 1.147 million passengers were carried on domestic and international flights.

¹²HISTORY

Humanlike fossils have been found in the Denakil depression dating back 3.5 million years; in 1981, the 4 million-year-old fossil bones of a direct ancestor of Homo sapiens were discovered in the Awash River Valley. Evidence of cereal agriculture dates back to about 5000 BC. Homer refers to the Ethiopians as a "blameless race," and Herodotus claims that they were known in his time as the "most just men"; to the Greeks, however, Ethiopia was a vague and semimythical area that did not exactly correspond to the modern country. Ethiopia first appears in written history as the Aksumite (or Axumite) Empire, which was probably established around the beginning of the Christian era, although national tradition attributes the foundation of the empire to Menelik I, the son of King Solomon and the Queen of Sheba. Christianity was introduced in the 4th century by Frumentius of Tyre, who was appointed bishop of the Ethiopian diocese by Patriarch Athanasius of Alexandria. The rise of Islam in the 7th century and the subsequent conquest of Egypt created a crisis for the Coptic Christian communities of northeast Africa. Ethiopia alone met the challenge, surviving until the 1970s as a Christian island in a Muslim sea.

The Aksumite dynasty suffered a slow decline. In 1137, the ruler of Lasta (now Lalibela), Tékla Haimanot, overthrew the Aksumite emperor, Del-Naad, and established the Zagwe dynasty. In 1270, the throne was again restored to the Solomonic dynasty, with the accession of Yekuno Amlak in the province of Shewa. Subsequently, Emperor Amda-Seyon 1 (r.1314–44) reestablished the Ethiopian suzerainty over the Muslim principalities along the Horn of Africa. The Muslim penetration of the highland regions resumed in the early 16th century and, from 1527 to 1543, the Muslims threatened to overrun the entire empire. In 1541, Ethiopia enlisted the assistance of several hundred Portuguese musketmen against a jihad led by Imam Ahmad (known as Gragn, or "the lefthanded"). With these superior weapons, Ahmad was defeated and killed in battle in 1543.

The 18th and 19th centuries formed a period of political decentralization and incessant civil war; this period is called the Zamana Masafint ("Era of the Princes"). A young general named Lij Kassa Haylu established a powerful army, which defeated the forces of his rivals. He was crowned Emperor Tewodros (Theodore II) in 1855 and succeeded in reunifying the empire, but he was defeated and killed by a British expeditionary force under Gen. Robert Napier in 1868. Italy occupied the Eritrean ports of Aseb (1869) and Mits'iwa (1885) and annexed Eritrea in 1890. The Italian advance was stopped by the defeat and total rout of a large Italian army by the Emperor Menelik II at Adwa in 1896, an Ethiopian victory that is still commemorated as a national holiday. Italy, however, maintained control of Eritrea and also occupied the coastal re-

gion of Banadir (Italian Somaliland) in 1900. Meanwhile, France and the United Kingdom had obtained Somali coastal enclaves through purchase and a series of protectorate treaties concluded in the past with local tribal chieftains.

Menelik died in 1913. Three years later, his grandson and successor, Lij Yasu, was deposed in favor of his aunt, Empress Zauditu (Judith). Ras Tafari Mekonnen of Shewa was selected as heir apparent and head of government. On 2 November 1930, he was crowned Emperor Haile Selassie I. Italy invaded and conquered Ethiopia in 1935–36. Forced to flee the country, the emperor returned in 1941 with the aid of British forces. By a UN decision, Eritrea, which had been under British administration since 1941, was federated to Ethiopia in 1952 and was incorporated into the empire 10 years later. By this time, an Eritrean secessionist movement was already stirring.

After an abortive coup in 1960, the emperor's political power began to lessen as political opposition increased. Guerrilla activity in Eritrea increased noticeably between 1970 and 1973; student and labor unrest also grew. After an official cover-up of catastrophic drought and famine conditions in Welo and Tigray provinces was uncovered in 1974, the armed forces overthrew the government. From 28 June to 12 September 1974, the emperor was systematically isolated and finally deposed. The monarchy was officially abolished in March 1975. Haile Selassie was killed while in the custody of security forces on 27 August 1975.

The new Provisional Military Administrative Council, also called the Dergue, came under the leadership of Maj. (later Lt. Col.) Mengistu Haile Mariam. The economy was extensively nationalized in 1975. Mengistu declared himself a Marxist-Leninist in 1976 and established close relations with Moscow. Perhaps 10,000 Ethiopians were killed in 1976–78, as the Dergue suppressed a revolt by civilian leftists that involved urban terrorism.

The war with Eritrean secessionists continued inconclusively until 1991. In mid-1977, Somalia invaded the Ogaden area to support the claims of ethnic Somalis there for self-determination. The assault was repulsed with the assistance of Soviet arms and Cuban soldiers in early 1978, when a 20-year treaty with the USSR was signed. Close links with Libya and the People's Democratic Republic of Yemen were established in 1981. In 1982, Ethiopian troops attempted without success to topple the Somali government by mounting an invasion of some 10,000 Ethiopian troops in support of the insurgent Somali Salvation Democratic Front. Hostilities with Somalia later eased and diplomatic relations were reestablished in 1988. But relations with the Sudan soured, as each country supported insurgent movements in the other.

A devastating drought and famine struck northern Ethiopia during 1982–84, taking an unknown toll in lives. Between November 1984 and October 1985 an international relief effort distributed 900,000 tons of food to nearly eight million people. Food aid continued on a reduced scale, while the government launched massive resettlement programs that critics said were really intended to hamper the operations of armed insurgents and to collectivize agriculture.

The Worker's Party of Ethiopia (WPE) was established as the sole legal political party in 1984. Two years later, a constitutional document was unveiled for discussion; after minor changes it was approved by 81% of the voters in a referendum held on 1 February

1987. Later that year, another devastating drought struck northern Ethiopia, continuing into 1988.

Despite mobilizing one million troops and receiving massive Soviet bloc military aid, the government was not able to defeat the Eritrean and Tigrayan insurgencies. Led by the Eritrean People's Liberation Front (EPLF) and the Tigre People's Liberation Front (TPLF), which is part of a larger coalition, the Ethiopian People's Revolutionary Democratic Front (EPRDF) triumphed.

On 21 May 1991, Mengistu was forced to resign as president and fled to Zimbabwe. His vice president surrendered to EPRDF forces on May 27. The next day, Meles Zenawi, leader of the EPRDF, established an interim government. In July, delegates from the three victorious guerrilla groups agreed on a structure of an interim coalition government and to grant Eritrea the right to hold an internationally supervised referendum on independence.

In 1992, the multiparty government split sharply. The Oromo Liberation Front (OLF), the second-largest partner, withdrew from the coalition on 23 June. It claimed that the regional elections held on 21 June had been rigged by the EPRDF. The OLF and five other political groups had boycotted the elections. Some OLF forces took up arms against the government.

Amid the turbulence, the transitional government pledged to oversee the establishment of Ethiopia's first multiparty democracy. During 1993, a new constitution was drafted. For the transitional government, a 65-member Council of Representatives was created by the four constituent parties of the EPRDF, which was dominated by the TPLF, a Tigrayan ethnic party.

In June 1994, elections were held for the newly established Constituent Assembly. The EPRDF won 484 of 547 seats in a contest judged free and fair by observers. However, the majority of opposition candidates boycotted the elections under the banner of the Coalition of Alternative Forces for Peace and Democracy in Ethiopia (CAFPDE). The OLF also boycotted the election. The Assembly's first order of business was to draft a new constitution. When completed, the document called for the establishment of a bicameral legislature, a directly elected president, regional autonomy, including the right to secession, and the division of the country into nine states. Elections were held in 1995 for the Federal Parliamentary Assembly, consisting of the directly elected Council of People's Representatives and the Council of the Federation. Opposition parties again boycotted the elections resulting in a commanding majority for the EPRDF—483 of 548 seats.

The political opposition's refusal to participate in elections has been a major problem for Ethiopia's fledgling democracy. Western governments and representatives of the OAU engaged the parties in talks prior to the 1995 balloting in the hopes of expanding participation, but opposition leaders insisted the government was impeding their efforts to fairly participate in the electoral process.

The Oromo Liberation Army (OLA), the armed wing of the OLF, has continued armed struggle against the Ethiopian government. Fighting intensified with a series of battles between May and August 1999. Both sides claimed victory, giving conflicting figures for the dead and injured. Over 2,000 OLA and government soldiers may have died in the fighting. Military forces also intensified operations against the Somali-based Al'Itthad terrorist organization, rebel elements of the Ogaden National Liberation Front, and Tokuchuma (another terrorist group operating in eastern Ethiopia), both in the country and southern Somalia and in Northern

Kenya. Ethiopia accused Eritrea and Somalia of financially supporting and training the OLF and Al'Ittihad.

Simmering tensions over border alignment with Eritrea came to a boil in 1998. Between 2 and 6 May 1998, Eritrean soldiers invaded and occupied Badme, in northeastern Ethiopia. Other areas were subsequently occupied in Tigray State. Ethiopia later recaptured Badme, but fighting continued, interspersed with periods of inactivity. A US- and Rwanda-sponsored peace plan proposed in early June 1998 failed; so did arbitration efforts by the then OAU. Each side claimed to accept an OAU framework agreement while accusing the other of making impossible preconditions to its implementation. The two and a half year war claimed the lives of an estimated 70,000 people on both sides, and cost both countries —two of the world's poorest—an estimated \$1 million a day, according to the United Nations. The bloody war formally ended on 12 December 2000 with a peace treaty, the Algiers Agreement.

Under the Algiers Agreement, some 4,200 UN soldiers commanded under the UN Mission in Ethiopia and Eritrea (UNMEE) remained on the border by July 2003. Their task was to monitor the so-called Temporary Security Zone (TSZ) that separates the two countries. Meanwhile, as part of the treaty, the Eritrea Ethiopia Boundary Commission (EEBC) demarcated the internationally recognized boundary. The EEBC, which was based in The Hague and comprised five international lawyers chosen by both countries, was established to resolve boundary claims between the two neighboring countries. In its ruling of 13 April 2002, the Hague-based Permanent Court of Arbitration awarded the key town of Badme, where the war first flared up, to Eritrea. Ethiopia labeled the ruling "unjust and illegal," refused to accept it, and would not withdraw from Badme. Legally, the ruling is binding and final. Rejection of the ruling resulted in five years of no war and no peace between the neighbors since formal cessation of hostilities in 2000; this stalemate raised concerns over a possible relapse in fighting.

Ethiopia's second multiparty elections took place on 14 May 2000, but were marred by irregularities and violence at a number of polling stations requiring the rescheduling of voting in certain constituencies. Voting was postponed in Somali regional state because of severe drought. The results gave parties the following number of seats: OPDO, 177; ANDM, 134; TPLF, 38; WG-GPDO, 27; EPRDF, 19; SPDO, 18; GNDM, 15; KSPDO, 10; ANDP 8, GPRDF 7, SOPDM 7, BGPDUF 6, BMPDO 5, KAT 4, other regional political groupings, 22; and independents, 8. Forty-three seats were unconfirmed. On 8 October 2001, the Council of People's Representatives elected Woldegiorgis Girma president. Girma received 100% of the vote for a six-year term.

By July 2003, Ethiopia suffered yet another drought and food shortfalls in 2003–04. During the previous 30 years, rainfall levels gradually fell by as much as 23 mm a year, leaving some \$12.6 million in need of food aid in 2003, or one in five of the population—at a cost of around \$800 million. In 2004, the government began a program to move more than two million people away from the arid highlands of the east as a strategy to reduce vulnerability to drought and reduce food shortages.

Since rejection of the border ruling of the Permanent Court of Arbitration by Ethiopia, Eritrea and Ethiopia have sent mixed messages and traded accusations as to which side is stalling implementation of the Algiers Agreement. For instance the Ethiopian Government announced in November 2004 that it finally accepted the EEBC ruling and urged Eritrea to accept its full implementation, but the Prime Minister Meles Zenawi later said he would accept border demarcation only in undisputed areas. Amidst rising tensions and international concerns over a military build-up on both sides of the border, the Eritrean government on 5 October 2005 banned UN flights in the 25 km demilitarized TSZ and UN night patrols by vehicle on its side of the TSZ. This action forced the UN mission in Eritrea (UNMEE) to vacate 18 of its 40 posts.

The UN Security Council passed a resolution in November 2005 imposing a one-month deadline for compliance, and demanding that Eritrea rescind its flight and vehicle ban on the UN mission, or face unspecified sanctions. Instead, Eritrea escalated the situation on 6 December 2005 by expelling 180 North America, Russian, and other international military observers, UN volunteers and international civilian personnel. No reason was given for the action. Eritrea has repeatedly accused the international community, in particular the UN, of failing to enforce the EEBC boundary ruling. The same UN Security Council Resolution 1640 required both Ethiopia and Eritrea to withdraw their troops to the levels of 16 December 2004, and to both take immediate steps to start demarcation of their disputed boundary in accordance with the 2002 EEBC ruling, by 23 December 2005.

On 22 December 2005, the EEBC ruled that Eritrea had caused the war with Ethiopia and violated international law when it invaded its neighbor in May 1998, and was "liable to compensate Ethiopia for damages caused by that violation of international law." However, both countries were likely to receive compensation from the other for breach of various international laws and for human rights abuses. This ruling did not change the separate EEBC ruling on boundaries between the two countries.

Ethiopia held its third multiparty elections on 15 May 2005. The elections resulted in the EPRDF's disputed return to power. The EPRDF retained its control of the government with 327 of the 547 parliamentary seats, or 59 % of the vote, while opposition parties shared 174 seats, or 32 % of the vote. The opposition charged that the ruling EPRDF coalition had rigged the vote and engaged in acts of voter intimidation and violence, necessistating the rescheduling of voting in certain constituencies. On 8 June 2005 demonstrations, mounted by unarmed university students in Addis Ababa protesting the alleged electoral fraud and demanding investigations or a rerun, turned violent when police opened fire killing some 42 people. At least one of the international observer groups, the European Union Election Observation Mission concluded that the election and electoral process had been below international standards. Both the Ethiopian government and electoral commission dismiss the report as biased, self-contradictory and lacking credibility. With the controversy surrounding the elections, final official election results were not released until nearly four months later on 5 September. By the end of December 2005, the main opposition party, CUD, was still boycotting the legislature.

Announcement of the final 2005 election results was followed by more violence starting November 1 when the opposition Coalition for Democracy and Unity led protests of the results and at least 46 people were killed when security forces opened fire. More than 60,000 arrests are reported to have resulted, and Prime Minister Zenawi announced that 3,000 of them would face charg-

es. On 28 December 2005, a Federal High Court judge remanded 129 opposition leaders, journalists, civil society members and a 15-year-old boy on charges related to violent demonstrations. The defendants claimed they were political prisoners, but the state charged the 129 with crimes ranging from treason to genocide, and blamed opposition leaders for the deaths of 34 people and damages allegedly worth \$110 million.

As of 29 December 2005, neither Eritrea nor Ethiopia had met their obligations under the UN resolution 1640, except for a partial withdrawal of troops from the border by Ethiopia. The military situation along the border remained tense and potentially volatile, and the Eritrea-Ethiopia conflict unresolved. The UN Security Council was to meet to review compliance in January 2006.

¹³GOVERNMENT

In name, Ethiopia was a constitutional monarchy between 1931 and 1974, but sovereignty was vested solely in the emperor, a hereditary monarch. The ruler appointed the prime minister, senators, judges, governors, and mayors. The emperor was assisted by the Council of Ministers and the Crown Council, whose members he appointed.

After the military takeover in 1974, the parliament was dissolved and the provisional military government (PMG) established. The PMG assumed full control of the government and continued to rule through its provisional military administrative council, also called the Dergue, whose chairmanship Mengistu seized in February 1977. Government decisions were made by Mengistu on an ad hoc basis, sometimes in consultation with members of the Dergue's Standing Committee. Control over government ministries was maintained by assigning Dergue representatives to oversee their operations. The Commission for Organizing the Party of the Working People of Ethiopia acted as the Dergue's political arm.

The constitution approved by referendum on 1 February 1987 declared Ethiopia to be a people's democratic republic. A national assembly (Shengo), with 835 members chosen by proportional representation for the various nationalities, theoretically had supreme power. The president, who was elected to a five-year term by Shengo, acted as chief executive and commander-in-chief of the armed forces and nominated and presided over the cabinet and the state council, which had legislative power when the Shengo was not in session. The president also appointed top officials of the Worker's Party of Ethiopia (WPE), which was called the leading force in the state and society. The assembly held its first meeting on 9 September; the next day, it elected Mengistu president. It also redrew the political map, creating five "autonomous regions" in order to weaken the appeal of the independence movements; it failed. Despite the trappings of representative government, all power remained in Mengistu's hands. He was head of state and government, leader of the only party and commander of the armed forces.

After Mengistu's defeat in May 1991, a transitional government was established, under the leadership of the Ethiopian People's Revolutionary Democratic Front, a coalition of parties opposed to the Dergue and led by President Meles Zenawi. Elections for a constituent assembly were held in June 1994. A new constitution was drafted, providing for a directly elected president, a bicameral legislature, regional autonomy with the right to secede, and

a nine-state national structure. Elections to the newly established Federal Parliamentary Assembly were held in 1995; they resulted in a huge victory for the EPRDF owing to opposition boycotts. In the May 2000 elections, Zenawi's coalition gained 368 of the 548 seats in the Council of People's Representative. The next presidential elections were scheduled for October 2007.

The Federal Parliamentary Assembly has two chambers. The Council of People's Representative (Yehizbtewekayoch Mekir Bet), the lower chamber, has 547 members, elected for a five-year term in single seat constituencies. The Council of the Federation (Yefedereshn Mekir Bet) or upper chamber has 117 members chosen by state assemblies to serve five-year terms.

The third multiparty parliamentary elections were held on 15 May 2005. These elections were marred by allegations of vote rigging, voter intimidation, and the death of at least 88 people in postelection violence during two major demonstrations to protest the results. The elections brought Zenawi's EPRDF coalition to power with 327 of the 547 parliamentary seats while opposition parties shared 174 seats. Meles Zenawi began his third five-year term as prime minister. The main opposition party, CUD, won 109 seats in the 547-member parliament but by the end of December 2005, was still boycotting the legislature. The EPRDF won state council elections in 5 of the 10 states.

¹⁴POLITICAL PARTIES

In the past, there were no established political parties, although political factions existed on the basis of religion, ethnicity, regionalism, and common economic interests. In the 1970s, a number of illegal separatist groups became active militarily. They included the Eritrean People's Liberation Front (EPLF), Eritrean Liberation Front (ELF), the Oromo People's Democratic Organization (OPDO), Tigray People's Liberation Front (TPLF), Oromo Liberation Front (OLF), and Western Somali Liberation Front (WSLF). Eventually, EPLF defeated the ELF in Eritrea.

Two civilian left-wing parties, the Ethiopian People's Revolutionary Party and the All-Ethiopian Socialist Movement, were crushed by the Dergue in 1976 and 1977, respectively. In 1979, the Dergue established the Commission for Organizing the Party of the Working People of Ethiopia (COPWE), in order to lay the groundwork for a Marxist-Leninist party along Soviet lines. The Worker's Party of Ethiopia (WPE) was established in 1984 as the sole legal political party. Its 11-man politburo was headed by Mengistu.

The separatists successfully defeated Mengistu's forces and after Mengistu fled in May 1991, they established a transitional government under their coalition banner, the Ethiopian People's Revolutionary Democratic Front (EPRDF). The TPLF is the most prominent member of the EPRDF, which also includes the Ethiopian People's Democratic Movement (EPDM) and the Afar Democratic Union. The OLF is not part of the coalition. There are also numerous small, ethnic-based groups and several Islamic militant groups. Following 1994 elections to a transitional national assembly, 30 opposition groups—not including the OLF—formed the Coalition of Alternative Forces for Peace and Democracy in Ethiopia (CAFPDE), and began pressing for electoral reform. New elections were held in 1995 for a newly created Federal Parliamentary Assembly (consisting of two chambers). The elections, despite being overseen by international observers, were boycotted

by the opposition and were won by the EPRDF, which secured substantial majorities.

The main parties contesting the 14 May 2000 elections were: Afar Democratic Association, Afar Democratic Union, Amhar National Democratic Movement, Ethiopia People's Revolutionary Democratic Front (EPRDF), Ethiopian Democratic Officers' Revolutionary Movement, Oromo People's Democratic Organization, and Tigre People's Liberation Front. There were approximately 58 national and regional parties, 29 of them belonging to the four-party coalition of the ruling EPRDF.

The People's Revolutionary Democratic Front (EPRDF) ruling coalition were returned to power in the contested elections of 15 May 2005 amidst opposition charges of widespread vote rigging and intimidation. A total of 10 parties and coalitions and one independent won the 547 parliamentary seats, which were split as follows: Ethiopian People's Revolutionary Democratic Front (EPRDF), 327; the Coalition for Unity and Democracy (CUD), 109; United Ethiopian Democratic Forces (UEDF) Alliance, 52; Oromo Federalist Democratic Movement, (OFDM) 11; Afar National Democratic Party (ANDP), 8; Gambela People's Democratic Movement (GPDM), 3; Sheko and Mezenger People's Democratic Unity Organization (SMPDUO), 1; Somali People's Democratic Party (SPDP), 24; Hareri National League (HNL), 1; Argoba Nationality Democratic Organization (ANDO), 1; and Independent,

¹⁵LOCAL GOVERNMENT

According to a 2006 CIA report, Ethiopia has nine ethnically based states and two self-governing administrations—Addis Ababa and Dirē Dawa. Until 1987, Ethiopia was divided into 15 administrative regions, which in turn were subdivided into 103 sub-regions and 505 districts. In 1976, peasant associations were empowered to collect taxes and form women's associations, cooperatives, and militias. In the mid-1980s, an estimated 25,000 such peasant groups were in existence. Urban dwellers' associations were established for a variety of functions, including law and order.

In 1987, at its first sitting, the Shengo redrew the political map. It created five "autonomous regions" (Eritrea, Assab, Dirē Dawa, Ogaden, and Tigre). The remaining provinces were further subdivided into 24 administrative zones.

The establishment of regions was altered with the creation of the transitional government in 1991. In 1993, Eritrea gained its independence. The new regime called for 14 regional governments, but the June 1992 elections for 11 of the 14 regional assemblies were challenged and widespread fraud was alleged. In the May 2000 elections, 3,300 regional and national seats were to be contested. Results of the third multiparty elections of 15 May 2005 were equally protested. The EPRDF alliance won half of the 10 state councils. According to the National Electoral Board of Ethiopia, a total of 1,920 Regional Council and City Administration seats were contested in 10 of the 11 regions. Results for the Dirē Dawa Region were still outstanding by the end of 2005.

¹⁶JUDICIAL SYSTEM

The government of Ethiopia is now putting into place a decentralized federal system of courts consisting of regional and district courts consistent with the 1994 constitution. Each region has district (woreda), higher, and supreme courts. There are also local

Shariah courts that hear religious and family cases involving Muslims. The Federal High Court and Federal Supreme Court have jurisdiction over cases involving federal laws, transregional issues, and issues of national import. The president and vice president of the Federal Supreme Court are recommended by the prime minister and appointed by the House of People's Representatives; for other federal judges, the prime minister submits to the House of People's Representatives for appointment candidates selected by the Federal Judicial Administrative Council.

The constitution provides for an independent judiciary; trials are public. Defendants have a right to legal counsel and a public defender's office provides counsel to indigent defendants. The law, however, does not allow the defense access to prosecutorial evidence before the trial, and the current judiciary suffers from a lack of trained personnel and financial constraints. In 1995, the government began training new judges and prosecutors. However, it is estimated that the creation of a fully independent and skilled judicial system will take several decades.

In 1992, a special prosecutor's office was established. In 1994 this office began trying defendants charged with crimes against humanity during the Mengistu regime. As of 1997, approximately 1,300 detainees were charged with war crimes. Up to 5,198 persons had been charged with war crimes by the end of 1999.

The Council of People's Representatives in October 1999 passed enabling legislation to meet the constitutional requirement for the creation of a human rights commission and office of the ombudsman. The commission has full powers to receive and investigate all complaints of human rights violations made against any person. By the end of 1999, neither entity was operational.

¹⁷ARMED FORCES

In 2005, Ethiopia had 182,500 active armed forces personnel. The Army, which was in the process of being organized into three military regions, was equipped with more than 250 main battle tanks and over 460 artillery pieces. The Air Force had an estimated 2,500 members and was equipped with 48 combat capable aircraft, including 31 fighters and 15 fighter ground attack aircraft. The service also had 25 attack helicopters. The military budget for 2005 was \$229 million.

¹⁸INTERNATIONAL COOPERATION

Ethiopia is a charter member of the United Nations (UN), having joined on 13 November 1945; it belongs to the ECA and all the nonregional specialized agencies. A participant in the African Development Bank, G-24, and G-77. The former Ethiopian emperor, Haile Selassie, was a founder of the Organization of African Unity (OAU), which is now known as the African Union (AU). The AU secretariat and the UN Economic Commission for Africa are located in Addis Ababa. The nation has observer status in the WTO. It is part of COMESA, the ACP Group, the New Partnership for Africa's Development (NEPAD), and the Intergovernmental Authority on Development, a Horn of Africa regional grouping.

Ethiopian troops fought under UN command in the Korean conflict and served in the Congo (now the Democratic Republic of the Congo) in the early 1960s. The nation also supports the UN Operation in Burundi (est. 2004). A border dispute with Eritrea resulted in war from 1998–2000. The United Nations Mission in Ethiopia and Eritrea (UNMEE) was established in 2000 to moni-

tor the cessation of hostilities agreement made between the two countries, both of which later accepted a 2002 Boundary Commission delimitation decision. Ethiopia has received UN technical assistance in the fields of public administration, telecommunications, vocational training, agriculture, animal husbandry, education, civil aviation, and health. Ethiopia is a member of the Nonaligned Movement and the Organization for the Prohibition of Chemical Weapons.

In environmental cooperation, Ethiopia is part of the Basel Convention, the Convention on Biological Diversity, CITES, the Montréal Protocol, and the UN Conventions on Climate Change and Desertification.

¹⁹ECONOMY

Ethiopia's economy has undergone major reforms since May 1991, when a market-oriented government came to power. Droughts, civil war, and cross-border conflicts have devastated the economy as much as socialist-style totalitarianism. The government continues to institute economic reforms designed to liberalize the economy and increase the role of private capital. Land, however, as of 2002 remained firmly in the hands of the government. A large trade deficit hampers economic development.

Agriculture, hunting, forestry, and fishing engaged 85% of the Ethiopian population and in 2002 accounted for over half of GDP and almost all exports. The agricultural sector is diverse, producing maize, sorghum, millet, other cereals (barley, wheat, and teff), tubers, and sugarcane. Coffee generated \$175 million in exports in 2001 (down from \$262 million in 2000), which was 60% of export earnings. Livestock production is also important, responsible for around 20% of export earnings.

The manufacturing sector, centered around Addis Ababa, produces construction materials, metal and chemical products, and basic consumer goods including food, beverages, leather, clothing and textiles. Over 90% of large-scale industry is state owned.

Ethiopia produces gold and has additional undeveloped deposits of platinum, marble, tantalite, copper, potash, salt, soda ash, zinc, nickel, and iron. Natural gas is found in the Ogaden.

To break the cycle of famine, the government has promoted extension services and fertilizers in the hope that farmers could realize their potential and poverty would be reduced. After the border war with Eritrea ended in 2000, however, bumper crops were offset by farmers' inability to find markets for their goods. The progress in the country's economic fortunes that began in the 1990s was largely quashed by the 1998–2000 war and a sharp decline in international coffee prices. Nonetheless, new building projects were due to begin in the early 2000s; dams, a new airport building, and a \$15 million sugar-processing factory numbered among them. Reforms are needed in the financial sector, telecommunications, land ownership, and a cumbersome bureaucracy. The World Bank granted Ethiopia \$450 million for postwar reconstruction, and the EU was an equally large contributor of development aid in 2003.

Economic growth was modest in 2002 (only 1.2%), and negative in 2003 (-3.8%), but by 2004 the economy recovered expanding at a whopping 11.6%; for 2005 the GDP growth rate is expected to be 5.7%. The yoyo effect that has plagued the Ethiopian economy is largely due to the finicky weather patterns—droughts in late 2002 led to the economic recess of 2003, whereas normal

weather patterns in late 2003 helped the economy recover in 2004. The inflation rate fluctuated in previous years (with the economy), growing from 1.5% in 2002, to 17.8% in 2003, and down to 3.2% in 2004.

²⁰INCOME

The US Central Intelligence Agency (CIA) reports that in 2005 Ethiopia's gross domestic product (GDP) was estimated at \$59.9 billion. The CIA defines GDP as the value of all final goods and services produced within a nation in a given year and computed on the basis of purchasing power parity (PPP) rather than value as measured on the basis of the rate of exchange based on current dollars. The per capita GDP was estimated at \$800. The annual growth rate of GDP was estimated at 6.5%. The average inflation rate in 2005 was 11.6%. It was estimated that agriculture accounted for 40.1% of GDP, industry 12.7%, and services 47.2%.

According to the World Bank, in 2003 remittances from citizens working abroad totaled \$46 million or about \$1 per capita and accounted for approximately 0.7% of GDP. Foreign aid receipts amounted to \$1,504 million or about \$22 per capita and accounted for approximately 22.8% of the gross national income (GNI).

The World Bank reports that in 2003 household consumption in Ethiopia totaled \$5 billion or about \$73 per capita based on a GDP of \$6.7 billion, measured in current dollars rather than PPP. Household consumption includes expenditures of individuals, households, and nongovernmental organizations on goods and services, excluding purchases of dwellings. It was estimated that for the period 1990 to 2003, household consumption grew at an average annual rate of 5.1%. It was estimated that in 2004 about 50% of the population had incomes below the poverty line.

²¹LABOR

In the latest years for which data was available, government estimates in 1998 indicated that about 26 million Ethiopians were economically active. This figure is subject to fluctuation because of the seasonal nature of much of the activity. In 1999, about 85% of the total were engaged in agriculture and livestock raising. In 1997, about 34,570 persons were classified as unemployed.

The 1993 Labor Law provides workers with the right to form and join unions and engage in collective bargaining. This right however, excludes many categories of employment, including teachers and civil servants. The right of workers to strike (and the employer's right to lockout) is also somewhat restricted. Both sides must seek conciliation efforts, provide 10 days' notice and give reasons for the strike or lockout. The government may refer labor disputes to arbitration, which is binding on the parties. As of 2005, about 300,000 workers were members of a union. Estimates by labor experts indicate that over 90% of union members were covered by collective bargaining agreements in that same year.

The legal minimum age for employment is 14, with special provisions for these workers up to age 18. However, child labor is widespread, in both rural and urban areas. As of 2005, Ethiopia did not have a national minimum wage rate, although some public enterprises and government institutions had set there own minimum wage rates. For that same year, employees in the public sector had a minimum wage of \$23 per month, while those in the insurance and banking sector had a rate of \$27 per month. In neither case were these wage rates sufficient to provide a decent

standard of living to a worker and family. The standard legal workweek was 48 hours with a 24 hour rest period. In addition there was premium pay for overtime, while compulsory and/or excessive overtime was prohibited.

²²AGRICULTURE

It has been estimated that nearly 70% of Ethiopia's land mass is cultivable, yet only 12% of the land is under cultivation and permanent crops. Agricultural and pastoral pursuits supported over 80% of the population and formed 42% of the GDP in 2003. Subsistence farming and livestock grazing, both inefficient, are the rule. Field crops account for 40% of gross agricultural output, cash crops for 20%, and livestock for the rest.

The coffee variety known as arabica may have originated in Ethiopia, and the word coffee is derived from Kaffa (Kefa), the region in the southwest that is still the largest coffee-producing area of the country. Coffee is the most valuable cash export crop, accounting for 10% of foreign exchange earnings. Coffee production was an estimated at 260,000 tons in 2004, the highest in Africa. Qat, the leaves from a shrub that are used to make tea and which have a mild narcotic effect, is another important cash export crop.

The most commonly produced cereal is teff (*Eragrostis abyssinica*), which is used to make the Ethiopian unleavened bread called injera. Corn and barley are the next most important grains, with an annual gross production of at least 1 million tons each. Sorghum, wheat, millet, peas, beans, lentils, and oilseeds are produced in substantial quantities; sugarcane and cotton are also grown. Production in 2004 included corn, 2,744,000 tons; wheat, 1,618,000 tons; sorghum, 1,784,000 tons; barley, 1,087,000 tons; dry beans, 175,000 tons; potatoes, 400,000 tons; yams, 310,000 tons; millet, 305,000 tons; and sugarcane, 2,454,000 tons.

The agricultural sector suffered severe damage from the civil war and its aftermath. Forced recruitment into the military led to a shortage of farm labor. Reforms aimed at introducing market-based incentives have been implemented, including freeing agricultural marketing and farm labor hiring practices. Emergency provisions of seeds, fertilizer, and other inputs have also been vital in rebuilding Ethiopia's agriculture. Since 1999, however, the border war with Eritrea and reduced harvests have caused Ethiopia to rely heavily on food donations from international organizations in order to ward off starvation.

²³ANIMAL HUSBANDRY

Ethiopia has the largest livestock population in Africa, and this subsector accounts for 40% of gross agricultural output. In normal years, animal husbandry provides a living for 75% of the population. The number of cattle (zebu type) was estimated at 38.5 million in 2005; about three-fifths of them primarily work animals. The country lacks facilities for fattening cattle brought in to slaughter, an adequate veterinary service, and breeding herds. Meat production was estimated at 606,500 tons in 2005. Milk production from cows was an estimated 1,500,000 tons in 2005; from sheep, 42,500 tons; and from goats, 17,250 tons. The number of sheep and goats was estimated at 17 million and 9.6 million, respectively, but periodic drought may have made the actual number much lower. The number of horses was estimated at 1,500,000,

mules at 325,000, donkeys at 3,800,000, and camels at 470,000. These were primarily pack animals.

Hides and skins constitute the country's second-largest export item and generally command high prices on the world market. In 2005, production of cattle hides was 65,100 tons; sheepskins, 10,800 tons; and goatskins, 16,100 tons. In 2005, Ethiopia produced 39,000 tons of honey, more than any other nation in Africa.

²⁴FISHING

With the secession of Eritrea, Ethiopia lost access to an estimated 1,011 km (628 mi) of Red Sea coastline. In 1992, the Ethiopian and provisional Eritrean governments agreed to make Assab a free port for Ethiopia. Most Ethiopians do not eat seafood; hunting and fishing accounts for only a tiny fraction of the GDP. The catch was 9,213 tons in 2003, up from 5,318 tons in 1994.

²⁵FORESTRY

In the 1930s, more than 30% of Ethiopia consisted of forests, but that total has fallen to 13%. Boswellia and species of commiphora produce gums used as the basis for frankincense and myrrh, respectively. A species of acacia is a source of gum arabic. Eucalyptus stands, introduced in the 19th century, are a valuable source of firewood, furniture, and poles. Roundwood production was an estimated 94 million cu m (3.3 billion cu ft) in 2003; all but 2.5 million cu m (87 million cu ft) was for fuel.

²⁶MINING

Ethiopia's main mineral export is gold, but the country has also been a producer of silver, tantalite, talc, soda ash, brick clay, feldspar, gemstones, diatomite, granite, anhydrite and gypsum, limestone, pumice, kaolin, salt, sand and scoria. The country also has metal deposits of manganese, iron ore, platinum and nickel. Despite this, little of Ethiopia's expected mineral potential has been exploited, although foreign investment was increasing. Gold mine output in 2003 was estimated at 5,300 kg, unchanged from 2002. Silver mine production in 2002 and 2003 each totaled 1,100 kg. Cement was the most important mineral industry in value and quantity. In 2003, hydraulic cement output totaled 1,200,000 metric tons, up from 900,000 metric tons the previous year. Substantial iron ore deposits were discovered in the Welega region in 1985. Other undeveloped resources included copper, semiprecious gemstones (agate, aquamarine, chalcedony, chrysoprase, emerald, garnet, jasper, obsidian, ruby, sapphire, spinel), molybdenum, mercury, palladium, rhodium, tungsten, zinc, apatite, bentonite, dolomite, potash, and quartz sand. Expected improvements in the general economic situation and the need to rebuild infrastructure were likely to increase demand for building materials and the viability of Eritrea's metals and industrial minerals deposits.

²⁷ENERGY AND POWER

Hydropower accounts for the bulk of Ethiopia's electric power generating capacity and output. In 2002, the country's generating capacity stood at 0.501 million kW, with hydropower accounting for 0.451 million kW, and conventional thermal at 0.050 million kW. Electricity production for that same year stood at 2.024 billion kWh, of which 2.003 billion kWh and 0.020 billion kWh came from hydroelectric and conventional thermal plants, re-

spectively. Electric power consumption in 2002 totaled 1.882 billion kWh. However, Ethiopia's heavy reliance upon hydropower to supply its electric power has made the country vulnerable to lengthy droughts.

Ethiopia has small reserves of oil and natural gas. As of 1 January 2003, the country's crude oil and natural gas reserves were placed at 0.428 million barrels and 880 billion cu ft, respectively. Ethiopia has no crude oil refining capacity and must import all refined petroleum products. Imports of refined petroleum products totaled 24,910 barrels per day, with consumption was an estimated 23,000 barrels per day in 2001. In 1997, due to high maintenance and operating costs, Eritrea and Ethiopia agreed to shut down their joint operations at the petroleum refinery at Assab and import refined petroleum products. In 2001, Ethiopia signed an agreement to import petroleum products from Sudan, which began in January 2003. Although Ethiopia has few proven hydrocarbon reserves, it is estimated to have considerable potential for oil and gas exploration.

²⁸INDUSTRY

While Ethiopia's industrial sector engages primarily in food processing, it also produces sugar, alcohol and soft drinks, cigarettes, cotton and textiles, footwear, soap, ethyl alcohol, and quicklime. Cement production is also significant. Industrial facilities are concentrated around Addis Ababa, depend heavily on agricultural inputs, and primarily serve the domestic market.

Since 1991, privatization of Ethiopia's industry has been a major objective of the government. In 1995, the government established the Ethiopian Privatization Agency to help privatize companies. By 1999, about 180 government enterprises had been privatized, including Pepsi-Cola and Coca-Cola bottling plants, the St. George Brewery, and the Lega Dembi Gold Mine. Other companies for sale included the Kenticha Tantalum Mine, the Calub Gas Company, and the Wonji-Shoa Sugar Factory, hotels, tanneries, textile mills, and garment factories.

Ethiopia has few proven oil and natural gas reserves, although the potential of these industries is seen as promising. Hydrocarbon exploration began in the Ogaden Basin in the 1920s, and in 1994, the World Bank approved a \$74 million loan to develop natural gas fields in the Ogaden Basin. As of 2002, there were plans to build an oil refinery.

One of the key components of Ethiopia's industrial success is its access to ports. Two-thirds of Ethiopia's goods passed through the Eritrean port of Assab prior to the 1998–2000 border war. Ethiopia subsequently shifted its trade to Djibouti, but Port Sudan and Berbera in Somaliland were targeted as future outlets for trade.

Industry made up 12.4% of the economy in 2004, and it employed only a fraction of the labor force; agriculture is by far the biggest employer and also the biggest contributor to the GDP (47%); services come in second with a 40.6% participation in the GDP. Whereas agricultural growth rates were influenced by the weather, industry has managed to register stable growth rates—5.8% in 2001–02, 4.6% in 2002–03, and 6.9% in 2003–04. Agriculture remained the country's main wealth producer.

²⁹SCIENCE AND TECHNOLOGY

Scientific societies and research institutes in Addis Ababa include the Association for the Advancement of Agricultural Sciences in Africa, the Desert Locust Control Organization for Eastern Africa, the Ethiopian Mapping Authority, the Ethiopian Medical Association, the Ethiopian Institute of Geological Surveys, the Geophysical Observatory, the National Herbarium, the Institute of Agricultural Research, and the International Livestock Center for Africa. Another Institute of Agricultural Research is located in Sidamo. The University of Addis Ababa, founded in 1950, maintains faculties of science, technology, and medicine, a college of agriculture, and a school of pharmacy. The Alemaya University of Agriculture, founded in 1952, has faculties of agriculture and forestry and a division of natural and social sciences. Also in Ethiopia are the Jimma Junior College of Agriculture and the Polytechnic Institute at Bahir-Dar. In 1987–97, science and engineering students accounted for 26% of college and university enrollments.

³⁰DOMESTIC TRADE

Addis Ababa is the paramount commercial and distribution center. Most of the economy is monetary, but transactions are still conducted by barter in some of the more isolated rural sectors. Underdeveloped transportation systems prohibit domestic trade, particularly in agriculture. As of 2001, about 75% of all farms were more than half a day's walk from the nearest all-weather road. Even so, about 80% of the work force is employed in agriculture, which accounts for about 52% of the GDP. The 1999–2000 war with Eritrea and recurring droughts have severely effected the economy. Growth in the industrial sector has been further prohibited by the land tenure system, through which the government owns and leases all land.

In general, business hours are from 8:30 or 9 AM to 1 PM and from 2 PM to 5 or 6 PM, Mondays through Fridays. Shops are open until 8 PM. The national language, Amharic, is spoken along with English, the second official language. Credit cards are not widely accepted.

³¹FOREIGN TRADE

Coffee exports generate more than half of Ethiopia's export returns (53%), but the country's coffee production only accounts for 2.2% of the world's coffee exports. Leather, animal hides, and skins also bring in export revenues (9.9%). Other agricultural products,

(In millions of US dollars)			
Country	Exports	Imports	Balance
World	512.7	2,686.0	-2,173.3
Djibouti	99.4	26.8	72.6
Germany	57.6	89.0	-31.4
Japan	43.7	195.8	-152.
Saudi Arabia	35.4	131.4	-96.0
Italy-San Marino-Holy See	31.7	246.0	-214.
Somalia	28.9		28.
United States	22.7	384.4	-361.
Yemen	16.1	5.8	10.3
Switzerland-Liechtenstein	16.1	14.1	2.
United Kingdom	15.6	150.6	-135.0

SOURCE: 2003 International Trade Statistics Yearbook, New York: United Nations, 2004.

including vegetables, oil seeds, and cotton reflect the remainder of major exports (10%).

Ethiopia is heavily dependent on imported manufactures. Machinery, petroleum, and petroleum products represent the leading import items.

In 2004, exports reached \$563 million (FOB—free on board), while imports grew to \$2.1 billion (FOB). The bulk of exports went to Djibouti (13.3%), Germany (10%), Japan (8.4%), Saudi Arabia (5.6%), the United States (5.2%), the UAE (5%), and Italy (4.6%). Imports included food and live animals, petroleum and petroleum products, chemicals, machinery, motor vehicles, cereals, and textiles, and mainly came from Saudi Arabia (25.3%), the United States (5.8%), China (6.6%), and India (4.0%).

³²BALANCE OF PAYMENTS

Ethiopia's balance of payments has been significantly affected by weather conditions, terms of trade, and emergency drought relief efforts provided by the international community.

The US Central Intelligence Agency (CIA) reported that in 2000 the purchasing power parity of Ethiopia's exports was \$442 million while imports totaled \$1.54 billion resulting in a trade deficit of \$1.098 billion.

The International Monetary Fund (IMF) reported that in 2001 Ethiopia had exports of goods totaling \$433 million and imports totaling \$1.63 billion. The services credit totaled \$523 million and debit \$526 million.

Exports of goods and services reached \$1.5 billion in 2004, up from \$1.2 billion in 2003. Imports grew from \$2.4 billion in 2003, to \$3.2 billion in 2004. The resource balance was consequently negative in both years, reaching -\$1.3 billion in 2003, and -\$1.7 billion in 2004. The current account balance was also negative, deteriorating from -\$402 million in 2003, to -\$620 million in 2004. Foreign exchange reserves (including gold) grew to \$1.4 billion in 2004, covering more than five months of imports.

(In millions of US dollars)		
Current Account		-199.
Balance on goods	-1,417.7	
Imports	-1,922.0	
Exports	504.3	
Balance on services	46.5	
Balance on income	-24.2	
Current transfers	1,196.4	
Capital Account		
Financial Account		264.
Direct investment abroad		
Direct investment in Ethiopia		
Portfolio investment assets		
Portfolio investment liabilities		
Financial derivatives		
Other investment assets	68.8	
Other investment liabilities	196.1	
Net Errors and Omissions		-275.
Reserves and Related Items		209.
() data not available or not significa	nt.	

33BANKING AND SECURITIES

All banking institutions were nationalized after the government's formal Declaration of Socialism on 20 December 1974. The country's three private commercial banks were placed under the management of the National Bank of Ethiopia (NBE) and, in 1981, under the state-owned Commercial Bank of Ethiopia (established in 1963), which had 170 branches and \$3 billion in total assets as of July 1999. It also holds \$1.4 in deposits. Other banks included the Agricultural and Industrial Development Bank and the Housing and Savings Bank. A proposal to deregulate the banking sector, giving greater autonomy to the NBE, was introduced by the Council of Ministers in September 1993. Legislation allowing for the establishment of private banks and insurance companies; but not the privatization of existing institutions, or the foreign ownership of such companies; was passed in January 1994. The first private bank, Awash International, started operations at the end of 1994, and had eight branches by 1999. Five other private banks have opened, including Dashen Bank, The Bank of Abyssinia, Wegagen Bank, NIB International, and United Bank. There are no securities exchanges, and Ethiopians are legally barred from acquiring or dealing in foreign securities. A private-sector initiative plans to establish a market for buying and selling company shares by 2000.

The International Monetary Fund reports that in 2001, currency and demand deposits—an aggregate commonly known as M1—were equal to \$1.4 billion. In that same year, M2—an aggregate equal to M1 plus savings deposits, small time deposits, and money market mutual funds—was \$2.8 billion.

³⁴INSURANCE

In January 1976, the 13 insurance companies operating in Ethiopia were nationalized and fused into an inclusive national insurance organization, the Ethiopian Insurance Corp. In 1994, the insurance industry was deregulated. Seven private insurance companies opened between 1994 and 1997: United, Africa, Nile, Nyala, Awash, National, and Global.

³⁵PUBLIC FINANCE

The Ethiopian fiscal year begins 8 July, in the Ethiopian month of Hamle. Ethiopia's public finances are under great budgetary pressure, as years of war and poverty have taken a heavy toll on the countryside, population, and infrastructure.

The US Central Intelligence Agency (CIA) estimated that in 2005 Ethiopia's central government took in revenues of approximately \$2.3 billion and had expenditures of \$2.8 billion. Revenues minus expenditures totaled approximately -\$542 million. Total external debt was \$2.9 billion.

The International Monetary Fund (IMF) reported that in 1999, the most recent year for which it had data, budgetary central government revenues were B9,707.3 million and expenditures were B12,993.7 million. The value of revenues in US dollars was us\$1,222 million and expenditures us\$1,689 million, based on a official exchange rate for 1999 of us\$1 = B7.9423 as reported by the IMF. Government outlays by function were as follows: general public services, 14.2%; defense, 33.0%; public order and safety, 4.3%; economic affairs, 29.2%; housing and community ameni-

Revenue and Grants	9,707.3	100.0%
Tax revenue	6,295.8	64.9%
Social contributions	0.2	0.0%
Grants	429.3	4.4%
Other revenue	2,982	30.7%
Expenditures	12,993.7	100.0%
General public services	1,846	14.2%
Defense	4,285.1	33.0%
Public order and safety	552.7	4.3%
Economic affairs	3,796.5	29.2%
Environmental protection		
Housing and community amenities	264.8	2.0%
Health	638.3	4.9%
Recreational, culture, and religion	119.5	0.9%
Education	1,702.8	13.1%
Social protection	206.5	1.6%

ties, 2.0%; health, 4.9%; recreation, culture, and religion, 0.9%; education, 13.1%; and social protection, 1.6%.

³⁶TAXATION

Ethiopia has a standard corporate tax rate of 30%. However, companies in the mining industry (excluding oil shale, petroleum and natural gas) are taxed at rates of 35% for small-scale mining operations, and at 45% for large-scale mining operations. Income generated from petroleum, oil shale and natural gas operations are subject to the 30% rate. Capital gains derived from the sale of buildings in municipal areas that are used for a business are subject to a 15% tax. Gains from the sale of company shares are taxed at 30%. A 5% tax is levied on royalties paid to residents and non-residents, and a 2% ad valorem turnover tax on domestic sales. On 1 January 2003, Ethiopia replaced its sales tax with a value-added tax (VAT). As of 2005, the standard rate was 15%. Exempt from the VAT were food and pharmaceuticals.

³⁷CUSTOMS AND DUTIES

The primary purpose of the tariff system is to provide revenues rather than to protect Ethiopian industry or to prohibit the importation of certain commodities. However, there are restrictions on importing certain goods that compete with domestically produced goods. Excise tax brackets range from 10% for textiles to 100% for vehicles with engines larger than 1,800 cc. Taxes on imports are based on the cost, insurance and freight (CIF) value. Imports of certain agricultural and industrial tools and parts and many raw materials are duty-free.

³⁸FOREIGN INVESTMENT

Since May 1991, the climate for foreign investment has improved dramatically. Private investment policies are more liberal, commercial performance standards have been applied to public enterprises, tax and tariffs have been reformed, and the currency has been devalued by 58%. The devaluation was the policy action re-

quired for the rescheduling of Ethiopia's foreign debt in 1992. Foreign exchange is now auctioned.

In 1996, a revised investment proclamation was approved that created additional incentives for foreign investors. Major provisions included duty-free entry of most capital goods and a cut in the capital gains tax from 40 to 10%. In addition, the government opened a number of previously closed sectors of the economy to foreign investment, although financial services, large-scale power production, telecommunications, and other public utilities remain off limits. Official estimates are that as of June 1996, 52 foreign investors had been given licenses. In 1998, amendments to the 1996 investment proclamation allowed Ethiopian expatriates and permanent residents the ability to invest in industries that had previously been reserved for nationals only.

The inflow of foreign direct investment (FDI) peaked in 1997 at \$288.5 million and has declined sharply since. In 2000, FDI inflow was \$134 million and in 2001, grew to \$349 million. Subsequent years brought with them significant levels of capital inflow (\$255 million in 2002, \$465 million in 2003, and \$545 million in 2004), but not enough for a country the size of Ethiopia. At the end of 2004, total FDI stocks amounted to only \$2.5 billion.

³⁹ECONOMIC DEVELOPMENT

The policy of the Ethiopian government is to create the conditions necessary for sustained economic growth. Farmers have reacquired the economic freedom of price, of production, and of settlement. The government aspires to an agriculture-led industrialization and focuses its attention on food security, rural savings, and labor formation issues. The government holds all land and issues long-term leases to tenants. The 1996 economic reform plan promoted free markets and liberalized trade laws as essential to economic growth. Increased military expenditures during 1999 and 2000 largely due to the war with Eritrea threatened stability.

Ethiopia's per capita income is the second lowest in the world, according to the International Monetary Fund (IMF), at about \$100. In 2001, Ethiopia reached its decision point under the IMF/ World Bank Heavily Indebted Poor Countries (HIPC) initiative, and was to receive \$1.9 billion in debt relief. Also in 2001, Ethiopia negotiated a three-year \$115 million Poverty Reduction and Growth Facility (PRGF) Arrangement with the IMF, due to expire in March 2004. Although there was a bumper crop in 2000–01, the prices of coffee and cereals fell in 2001–02, and agricultural output was lower. Since July 2002, a severe drought affected Ethiopia; over 15 million people in Ethiopia and Eritrea alone were at risk of starvation in 2003.

The economy recovered well in 2004 and continued to grow substantially in 2005, due to a good performance of the agriculture sector. Since weather patterns were stable and favorable in 2005, analysts expected 2006 to be another good year for the Ethiopian economy. However, rising oil prices were expected to tone down the positive effect of the weather. The fact that the government owns all of the land in the country, which it leases to interested tenants, means that economic growth is seriously hindered because entrepreneurs cannot use that land as collateral for loans.

⁴⁰SOCIAL DEVELOPMENT

Other than modest government allocations for pensions, labor and social welfare for public employees, Ethiopia has no compre-

hensive public welfare or social security programs. Retirement is set at age 55 for public employees. Retired employees receive 30% of their average monthly salary during the last three years of employment. Most of the population depends on subsistence agriculture in deprived rural areas and therefore falls outside the scope of this limited retirement system.

Women have traditionally been restricted to subordinate roles in society. In rural areas, women are burdened with most of the strenuous agricultural and domestic work, while in urban areas, women are limited in their job opportunities. The civil code discriminates against women in family law and property issues. Domestic abuse is pervasive; societal norms inhibit most women from seeking intervention from the authorities. However, in 2004 a court was created to try cases of sexual abuse. Young women are still abducted for the purpose of marriage. The majority of girls are subject to female genital mutilation.

Human rights abuses persist, including arbitrary arrests, lengthy pretrial detention, and mistreatment of prisoners. However, the government encourages international human rights groups to send observers.

⁴¹HEALTH

The availability of modern health services has been greatly extended since 1960, but these services still reach only a small portion of the population. Free medical care for the needy was introduced in 1977; however, in 1993, only 55% of the population had access to health care services. Ethiopia built a new hospital at Gore and a 500-bed hospital in Hārer was completed. The tuberculosis center in Addis Ababa was expanded and five new leprosariums were built in the provinces. Mental hospitals were built in Hārer and Asmera and the one in Addis Ababa was renovated. As of 2004, there were fewer than 3 physicians per 100,000 people, one of the lowest number of doctors per capita in the world. Additionally, there were only 19 nurses and 2 midwives per 100,000 people.

The wars, drought, political turmoil, and population pressures of the 1970s and early 1980s left their mark on the Ethiopian health situation. Between 1974 and 1992, there were 575,000 warrelated deaths. Hundreds of thousands of Ethiopians died during a famine in 1973 and as many as one million may have died between 1983 and 1985. Only 4% of women used any form of contraception. The fertility rate in 2000 was 5.6. Average life expectancy in 2005 was estimated at only 48.83 years; infant mortality was estimated at 95.32 per 1,000 live births.

Widespread diseases include malaria, tuberculosis, syphilis, gonorrhea, leprosy, dysentery, and schistosomiasis. In 2000, 24% of the population had access to safe drinking water and 15% had adequate sanitation. In 1999, there were 373 reported cases of tuberculosis per 100,000 people. Ethiopia made an effort to vaccinate children up to one year old against tuberculosis, 90%; diphtheria, pertussis, and tetanus, 63%; polio, 64%; and measles, 52%. As of 2000, an estimated 51% of all children under five years old were moderately or severely malnourished. Public health care expenditures were estimated at 4.1% of GDP.

The HIV/AIDS prevalence was 4.40 per 100 adults in 2003. As of 2004, there were approximately 1,500,000 people living with HIV/AIDS in the country. There were an estimated 1,200 deaths

from AIDS in 2003. Ethiopia is one of several African countries in which female genital mutilation is performed. About 90% of all Ethiopian women undergo the ritual; no specific law in the country prohibits it.

⁴²HOUSING

Except in Addis Ababa, Hārer, Dirē Dawa, and a few other urban centers, most houses are built of mud or mortar and have thatched or tin roofs. In the rural areas the traditional thatched hut (*tukul*) is still the most common dwelling. A 2005 Habitat for Humanity report indicated that about 85% of all houses are made with mud, sticks, and thatch. Only about 8% of all housing units are built with stone walls. Housing shortages and overcrowding were still major concerns as of 2005. Only about 27% of the population had access to safe drinking water and 10% had access to sanitation facilities. Homelessness is a big problem in urban areas; it has been estimated that 80% of the residents in Addis Ababa are homeless or in substandard housing. The housing deficit for urban areas alone has been estimated at over 699,000 units, about 42% of the total housing stock in the nation.

Housing development and finance are the joint responsibility of the Ministry of Housing and Urban Development and the Housing and Savings Bank, which was established in November 1975. The government has developed the Ethiopian Housing Cooperative to encourage Ethiopia emigrants to return and build homes.

⁴³EDUCATION

After the 1974 revolution, emphasis was placed on increasing literacy in rural areas. Practical subjects were stressed, as was the teaching of socialism. Public education is compulsory and free at the primary level, which covers eight years of study. The first cycle of secondary studies covers an additional two years. After this, students may choose another two years of preparatory studies or three-year technical or vocational studies. The academic year runs from September to July.

Primary school enrollment in 2003 was estimated at about 47% of age-eligible students; 52% for boys and 42% for girls. The same year, secondary school enrollment was about 17% of age-eligible students; 21% for boys and 12% for girls. It is estimated that about 39% of all students complete their primary education. The student-to-teacher ratio for primary school was at about 67:1 in 2003; the ratio for secondary school was about 48:1.

Addis Ababa University (formerly Haile Selassie I University) has extension centers in Alemaya, Gonder, Awasa, Bahir-Dar, and Debre Zeyit. The University of Asmara is a Roman Catholic institution. In 2003, about 2% of the tertiary age population were enrolled in some type of higher education program. The adult literacy rate for 2004 was estimated at about 41.5%, with 49.2% for men and 33.8% for women.

As of 2003, public expenditure on education was estimated at 4.6% of GDP, or 13.8% of total government expenditures.

⁴⁴LIBRARIES AND MUSEUMS

The Addis Ababa University Library contains 550,000 volumes. The National Library, established in 1944, holds 164,000 volumes. The Alemaya University of Agriculture in Dirē Dawa holds 47,000 volumes. The first children's library in Ethiopia opened in 2003 in Addis Ababa. Addis Ababa is also the site of the Ethiopia Public Information Center, a depository library of the World Bank.

Addis Ababa is home to the National Museum, which houses a general collection of regional archaeology, history, and art; the Ethnographic Museum at the Institute of Ethiopian Studies, which includes collections of religious art, musical instruments, and ancient coins; the archaeological museum; the Natural History Museum; the Museum at the Holy Trinity Church; and the War Museum. There are regional museums in Harar, Makale, Wollamo Sodo, and Yirgalem. Many provincial monasteries and churches, as well as municipal authorities, maintain collections of documents, art, and antiquities.

⁴⁵MEDIA

All telephone and telegraph facilities are owned by the government and operated by the National Board of Telecommunications. The principal population centers are connected with Addis Ababa by telephone and radio circuits, and there is an earth-satellite station. In 2003, there were an estimated 6 mainline telephones for every 1,000 people; about 146,100 people were on a waiting list for telephone service installation. The same year, there was approximately 1 mobile phone in use for every 1,000 people.

Radio and television stations are run by the government. The Voice of Ethiopia radio service broadcasts mostly on AM in Amharic, but also in English, French, Arabic, and local languages. Ethiopian Television broadcasts about four hours daily. In 2001 there were eight radio stations and one television station. In 2003, there were an estimated 189 radios and 6 television sets for every 1,000 people. The same year, there were 2.2 personal computers for every 1,000 people and 1 of every 1,000 people had access to the Internet. There was one secure Internet server in the country in 2004.

The two major daily newspapers (with estimated 2002 circulations) are *Addis Zeman* (40,000; Amharic) and the *Ethiopian Herald* (37,000; English), both published by the government at Addis Ababa. There are also several weeklies published by the government. There were about 28 private Amharic-language weeklies and 1 independent Tigrinya-language weekly. Most independently owned newspapers are printed at government-owned presses.

All newspapers are strictly censored by the Ministry of Information and National Guidance. A 1992 Press Law, along with the constitution of Ethiopia, provide for free speech and a free press. The government is reported to use legal mechanisms to repress press rights in practice.

⁴⁶ORGANIZATIONS

Since the 1974 revolution, peasants' and urban dwellers' associations, encouraged by the government, have been the chief voluntary societies. Ethiopia has a national chamber of commerce as

well as regional and local ones. Trade unions are encouraged and supported through the Confederation of Ethiopian Trade Unions. The African Economic Community has an office in Addis Ababa.

The Institute of Ethiopian Studies promotes interest and research in the nation's history and culture. The Association for Higher Education and Development is a multinational organization formed in 1999 to promote education in the country. The Ethiopian Medical Association promotes research and education on health issues and works to establish common policies and standards in health-care. There are also several associations dedicated to research and education for specific fields of medicine and particular diseases and conditions, such as the Ethiopian Diabetes Association.

The Ethiopian Youth League is a primary organization promoting education and job training. The National Union of Eritrean Youth and Students serves as an umbrella organization that develops local youth groups interested in promoting traditional culture and values. The Ethiopian Scouts Association is also active. There are several sports associations throughout the country. Branches of the YMCA/YWCA are also active. The African Center for Women is a multinational organization encouraging women's participation in development programs and providing various educational and training programs.

There are national chapters of the Red Cross Society, the Society of St. Vincent de Paul, UNICEF, and Habitat for Humanity.

⁴⁷TOURISM, TRAVEL, AND RECREATION

All visitors are required to have a valid passport and visa. Exit visas are required for visitors who stay more than 30 days. The chief tourist attractions are big-game hunting, early Christian monuments and monasteries, and the ancient capitals of Gonder and Aksum. There are seven national parks. In 2003, about 180,000 foreign visitors arrived in Ethiopia, a 15% increase from 2002. There were 3,497 hotel rooms with 5,419 beds and an occupancy rate of 60%. Tourism receipts totaled \$336 million. The average length of stay in Ethiopia was three nights.

In 2005, the US Department of State estimated the daily cost of staying in Addis Ababa at \$216.

⁴⁸FAMOUS ETHIOPIANS

The most famous Ethiopian in national legend is Menelik I, the son of the Queen of Sheba and King Solomon, regarded as the founder of the Aksumite Empire. This tradition is contained in the Kebra Negast, or Book of the Glory of Kings. The most famous Christian saint of Ethiopia is Frumentius of Tyre (b.Phoenicia, d.380?), the founder of the Ethiopian Church. The 15th-century composer Yared established the Deggua, or liturgical music, of the Ethiopian Church. A 13th-century monarch, Lalibela, is renowned for the construction of the great monolithic churches of Lasta (now called Lalibela). Emperor Amda-Seyon I (r.1313-44) reestablished suzerainty over the Muslim kingdoms of the coastal lowland regions. During the reign of King Zar' a-Ya'qob (1434-68), a ruler renowned for his excellent administration and deep religious faith, Ethiopian literature attained its greatest heights. Emperor Menelik II (1844-1913) is considered the founder of modern Ethiopia. Emperor Haile Selassie I (1891-1975) was not-

ed for his statesmanship and his introduction of many political, economic, and social reforms. Lt. Col. Mengistu Haile Mariam (b.1937) led the 1974 coup and was head of state from 1977 to 1991. Legesse ("Meles") Zenawi (b.1955) became prime minister in 1995.

⁴⁹DEPENDENCIES

Ethiopia has no territories or colonies.

⁵⁰BIBLIOGRAPHY

- Clapp, Nicholas. Sheba: Through the Desert in Search of the Legendary Queen. Boston, Mass.: Houghton Mifflin, 2002.
- Crummey, Donald. *Land and Society in the Christian Kingdom of Ethiopia: From the Thirteenth to the Twentieth Century*. Urbana: University of Illinois Press, 2000.
- Ethiopia: Accelerating Industrial Growth through Market Reforms. New York: United Nations Industrial Development Organization, 1996.
- Grierson, Roderick. *Red Sea, Blue Nile: The Civilisation of Ancient and Medieval Ethiopia*. London, Eng.: Weidenfeld and Nicolson, 2002.

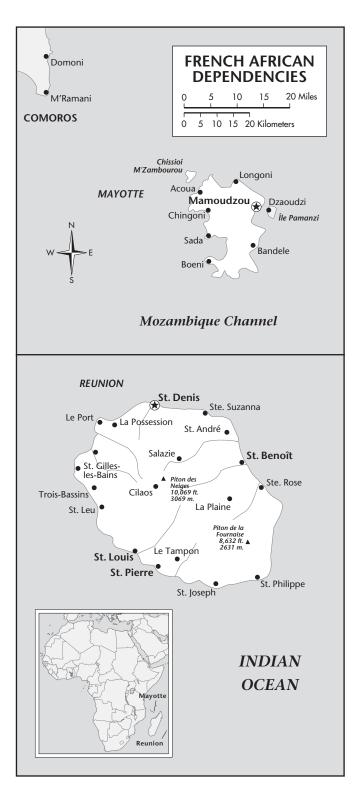
- Henze, Paul B. *Layers of Time: A History of Ethiopia*. New York: St. Martin's Press, 1999.
- Kamoche, Ken M. (ed.). *Managing Human Resources in Africa*. New York: Routledge, 2004.
- Marcus, Harold G. *A History of Ethiopia*. Berkeley, Calif.: University of California Press, 1994.
- McCann, James. *People of the Plow: An Agricultural History of Ethiopia*, 1800–1990. Madison, Wis.: University of Wisconsin Press, 1995.
- McPherson, E. S. P. Ethiopian Sovereignty and African Nationhood: Voice from the Ethio-Diaspora Call. Brooklyn, N.Y.: AandB Publishers, 2000.
- Morell, Virginia. *Blue Nile: Ethiopia's River of Magic and Mystery*. Washington, D.C.: Adventure Press, 2001.
- Shinn, David H. and Thomas P. Ofcansky. *Historical Dictionary of Ethiopia*. Lanham, Md.: Scarecrow Press, 2004.
- ——. Historical Dictionary of Ethiopia and Eritrea. Boulder, Colo.: netLibrary, 2000.
- Woodward, Peter. *The Horn of Africa: Politics and International Relations.* New York: I.B. Tauris, 2003.
- Zeilig, Leo and David Seddon. *A Political and Economic Dictionary of Africa*. Philadelphia: Routledge/Taylor and Francis, 2005.

FRENCH AFRICAN DEPENDENCIES

MAYOTTE

Mayotte, the southernmost of four main islands in the Comoros Archipelago, with an area of 374 sq km (144 sq mi), lies in the Mozambique Channel about 480 km (300 mi) Nw of Madagascar, at 12°49′ s and 45°17′ E. Mayotte is surrounded by a coral reef, which encloses the islets of M'Zambourou (Grand Terre) and Pamanzi. Beyond the island's coastal plain, a plateau reaches heights of 660 m (2,165 ft). The average daily high is 32° c (90° F); the average low is 17° c (63° F). Average annual precipitation is about 124 cm (49 in). The population was estimated at 193,633 in mid-2005; about 97% of the population was Muslim. Vanilla, ylangylang (perfume essence), coffee, and copra are among the leading agricultural products. Mayotte has a newly-created lobster and shrimp industry.

The island of Mayotte was originally ceded to France by its Malagasy ruler in 1843. Together with the other Comoro Islands, which became French colonies in 1912, it was attached to the French overseas territory of Madagascar until 1946, when the islands were given separate status within the French Republic. Mayotte is the only island in the Comoro chain that, by popular vote, chose to retain its link with France instead of joining an independent Comoro Islands state. This choice, indicated in the referendum of 22 December 1974, was confirmed in a separate referendum for Mayotte, conducted on 8 February 1976, when 99.4% favored remaining within France. The French vetoed a UN Security Council resolution of 7 February 1976 declaring the referendum "aggression" against the sovereignty and territorial integrity of the Comoros, which continues to claim the island. On 11 April, in a further referendum, 97.5% of those casting valid ballots (80% of the ballots were blank or declared invalid) voted for abandonment of the status of overseas territory; the vote was interpreted as indicating that Mayotte wished to become a French overseas department. The UN General Assembly called for incorporation of Mayotte within the Comoros on 21 October. Special status as a French "territorial collectivity," allowing for Mayotte eventually to become either an overseas department or independent, was conferred by the French government on 1 December 1976 and, as of 2006, was still in effect. France maintains a naval base at Dzaoudzi. Elections were held in March 2004, with the next scheduled for 2007. The Mahoran Popular Movement (Mouvement Populaire Mahorais—MPM) favors French departmental status. Mayotte is represented by one deputy in the French national assembly; in the elections held 16 June 2002, the deputy represented the UMP-RPR party. Mayotte also elects one member to the French senate; the elections are held every six years, with the next scheduled for September 2007.



RÉUNION

Réunion, about 675 km (420 mi) E of Madagascar in the Indian Ocean, is the largest island in the Mascarene Archipelago. Réunion lies between 20°52′ and 21°22′ s and between 55°13′ and 55°50′ E, is 55 km (34 mi) long and 53 km (33 mi) wide, and has a coastline of 207 km (129 mi). It has an area of 2,510 sq km (969 sq mi).

Volcanic in origin, Réunion is mountainous, with 10 peaks—one of them, Piton de la Fournaise, still an active volcano—rising above 2,600 km (8,500 ft). The highest, Piton des Neiges, has an altitude of 3,069 m (10,066 ft). Rosewood, ebony, ironwood, and other tropical hardwoods are represented in the forests near the coast. Torrential rivers are numerous. The mean annual temperature is 23° c (73° F) at sea level, but the climate, generally tropical, varies with orientation and altitude. The east coast receives almost daily precipitation, totaling some 350 cm (140 in) annually, but on the north coast, annual rainfall is only about half that. Cyclones, which threaten from December to April, have devastated Réunion several times. The tropical cyclone monitoring center at Saint-Denis serves the entire Indian Ocean area. Sea fauna is rich and varied.

The population was estimated to be 776,948 in mid-2005. One-fourth of the islanders are of French origin, including those in the military; Réunion is the headquarters for French military forces in the Indian Ocean area. The vast majority of the population is Roman Catholic, with the remainder practicing Hinduism, Islam, or Buddhism.

There are about 2,724 km (1,703 mi) of roads, about 1,300 km (810 mi) of which were paved as of 2002. Only the sugar plantations have functioning rail service. Pointe des Galets is the chief port, Saint-Pierre the main fishing port. Air France maintains a service from Gillot-Sud Airfield, near Saint-Denis, to Madagascar, and there are regular steamer services.

Réunion had 300,000 main telephone lines and 489,800 mobile cellular telephones in service in 2002. As of 2001, there were 35 television stations, 2 AM, and 55 FM radio stations. There were 150,000 Internet users as of 2002. The newspapers *Journal de l'Île de la Réunion*, *Quotidien de la Réunion*, and *Témoignages* are published daily.

At the time of its discovery on 9 February 1513 by the Portuguese explorer Pedro de Mascarenhas, Réunion was uninhabited. A few French colonists came in the 16th century to Bourbon Island, as it was then known. It was settled by the French as a penal colony in the early 17th century, and in 1665, it became an outpost of the French East India Company. Coffee and, after 1800, sugarcane, helped make the colony relatively prosperous. French immigration continued from the 17th to the 19th century, supplemented by influxes of Negroes, Malays, Indochinese, Chinese, and

Malabar Indians. The island received its present name in 1793. With the mid-19th century came a decline in Réunion's prosperity: slavery was abolished in 1848, and the opening of the Suez Canal in 1869 cost the island its importance as a stopover on the East Indies route.

An overseas department of France since 1946, and elevated to regional status in 1973, Réunion is represented in the French parliament by five deputies and three senators. Local administration is patterned on that of metropolitan France. There are a regional council of 45 elected members and a general council of 49. Elections were held in 2004; the next elections were scheduled for 2010.

The GDP was estimated at us\$4.802 billion in 2005, or us\$6,200 per capita. Sugarcane, vanilla, tobacco, tropical fruit, vegetables, and corn are the primary agricultural products. Sugarcane is an important crop, accounting for up to 85% of exports. In addition to sugar, rum and molasses, perfume essences, and lobster are among the exports. Manufactured goods, food, beverages, tobacco, machinery and transportation equipment, raw materials, and petroleum products are the main imports.

The monetary unit is the euro. Approximately three-quarters of exports and two-thirds of imports are traded with France. Exports totaled \$214 million in 1997; imports totaled \$2.5 billion (the last figures available).

The infant mortality rate was 7.78 deaths per 1,000 live births in 2005, up from 6.9 per 1,000 live births in 1999, but still an improvement over the rate 13 per 1,000 live births in the mid-1980s. The Université de la Réunion is in Saint-Denis.

In 1968, certain islands that had previously been administered from Madagascar, and later by the French Southern and Antarctic Territories, were placed under the direct administration of the commissioner residing in Saint-Denis. Europa Island (22°21' s and 40°21′ E), in the Mozambique Channel about 340 km (210 mi) west of Madagascar, is heavily wooded and has a meteorological station and airstrip. Bassas da India (21°27′ s and 39°45′ E), in the Mozambique Channel, is a volcanic rock 2.4 m (8 ft) high, surrounded by reefs, which disappears under the waves at high tide. Juan de Nova (also known as Saint-Christophe, at 17°3' s and 42°43′ E), also in the Mozambique Channel, about 145 km (90 mi) west of Madagascar, is exploited for its guano and other fertilizers. The Glorioso Islands (Îles Glorieuses), in the Indian Ocean 213 km (132 mi) northwest of Madagascar, at about 11°34' s and 47°17' E, consist of Grande Glorieuse, the Île du Lyse, and three tiny islets—the Roches Vertes; principal products are coconuts, corn, turtles, and guano. Tromelin Island (15°53' s and 54°31' E) has an important meteorological station.



GABON

Gabonese Republic République Gabonaise



CAPITAL: Libreville

FLAG: The flag is a tricolor of green, golden yellow, and royal blue horizontal stripes.

ANTHEM: La Concorde (Harmony).

MONETARY UNIT: The Communauté Financière Africaine franc (CFA Fr), which was originally pegged to the French franc, has been pegged to the euro since January 1999 with a rate of 655.957 CFA francs to 1 euro. The CFA franc is issued in coins of 1, 2, 5, 10, 25, 50, 100, and 500 CFA francs, and notes of 50, 100, 500, 1,000, 5,000, and 10,000 CFA francs. CFA Fr1 = \$0.00192 (or \$1 = CFA Fr521.74) as of 2005.

WEIGHTS AND MEASURES: The metric system is the legal standard.

HOLIDAYS: New Year's Day, 1 January; Day of Renewal, 12 March; Labor Day, 1 May; Africa Freedom Day, 25 May; Assumption, 15 August; Independence Day, 17 August; All Saints' Day, 1 November; Christmas, 25 December. Movable religious holidays include Easter Monday, Ascension, Pentecost Monday, 'Id al-Fitr, and 'Id al-'Adha'.

TIME: 1 PM = noon GMT.

¹LOCATION, SIZE, AND EXTENT

Situated on the west coast of Africa and straddling the equator, Gabon has an area of 267,667 sq km (103,347 sq mi), extending 717 km (446 mi) NNE-ssw and 644 km (400 mi) ESE-WNW. Comparatively, the area occupied by Gabon is slightly smaller than the state of Colorado. It is bordered on the N by Cameroon, on the E and S by the Republic of the Congo (ROC), on the W by the Atlantic Ocean, and on the NW by Equatorial Guinea, with a total boundary length of 3,436 km (2,135 mi), of which 885 km (550 mi) is coastline.

Gabon's capital city, Libreville, is located on the country's northwestern coast.

²TOPOGRAPHY

Rising from the coastal lowlands, which range in width from 30-200 km (20-125 mi), is a band more than 96 km (60 mi) wide forming a rocky escarpment, which ranges in height from 450-600 m (1,480-1,970 ft). This plateau covers the north and east and most of the south. Rivers descending from the interior have carved deep channels in the face of the escarpment, dividing it into distinct blocks, such as the Crystal Mountains (Monts de Cristal) and the Chaillu Massif. There are mountains in various parts of Gabon, the highest peak being Mt. Iboundji (1,575 m/5,167 ft). The northern coastline is deeply indented with bays, estuaries, and deltas as far south as the mouth of the Ogooué River, forming excellent natural shelters. Farther south, the coast becomes more precipitous, but there are also coastal areas bordered by lagoons and mangrove swamps. Virtually the entire territory is contained in the basin of the Ogooué River, which is about 1,100 km (690 mi) long and navigable for about 400 km (250 mi). Its two major tributaries are the Ivindo and the Ngounié, which are navigable for 80–160 km (50–100 mi) into the interior.

³CLIMATE

Gabon has the moist, hot climate typical of tropical regions. The hottest month is January, with an average high at Libreville of 31°C (88°F) and an average low of 23°C (73°F). Average July temperatures in the capital range between 20° and 28°C (68° and 82°F). From June to September there is virtually no rain but high humidity; there is occasional rain in December and January. During the remaining months, rainfall is heavy. The excessive rainfall is caused by the condensation of moist air resulting from the meeting, directly off the coast, of the cold Benguela Current from the south and the warm Guinea Current from the north. At Libreville, the average annual rainfall is more than 254 cm (100 in). Farther north on the coast, it is 381 cm (150 in).

⁴FLORA AND FAUNA

Plant growth is rapid and dense. About 85% of the country is covered by heavy rain forest. The dense green of the vegetation never changes, since the more than 6,000 species of plants flower and lose their leaves continuously throughout the year according to species. Tree growth is especially rapid; in the more sparsely forested areas, the trees tower as high as 60 m (200 ft), and the trunks are thickly entwined with vines. There are about 300 species of trees. In the coastal regions, marine plants abound, and wide expanses are covered with tall papyrus grass.

Most tropical fauna species are found in Gabon. Wildlife includes elephants, buffalo, antelope, situtungas, lions, panthers, crocodiles, and gorillas. As of 2002, there were at least 190 species of mammals and 156 species of birds throughout the country.

⁵ENVIRONMENT

Gabon's environmental problems include deforestation, pollution, and wildlife preservation. The forests that cover 84% of the country are threatened by excessive logging activities. Gabon's coastal forests have been depleted, but there is a reforestation program, and most of the interior remains under dense forest cover. There are two national parks and four wildlife reserves in which hunting is banned. In 2003, only about 0.7% of Gabon's total land area was protected, including three Ramsar wetland sites.

Pollution of the land is a problem in Gabon's growing urban centers due to industrial and domestic contaminants. The nation's water is affected by pollutants from the oil industry. Gabon has 164 cu km of renewable water resources. About 47% of the country's rural dwellers and 95% of its urban population have pure drinking water. As a result of population expansion accompanied by an increased demand for meat, poaching has become a significant threat to the nation's wildlife.

According to a 2006 report issued by the International Union for Conservation of Nature and Natural Resources (IUCN), the number of threatened species included 11 types of mammals, 5 species of birds, 1 type of reptile, 2 species of amphibians, 12 species of fish, 1 species of invertebrates, and 107 species of plants. Threatened species included Shelley's eagle owl, the thresher shark, the sun-tailed monkey, the clawless ofter, and the black crowned crane. Gabon had the world's largest gorilla population.

⁶POPULATION

The population of Gabon in 2005 was estimated by the United Nations (UN) at 1,384,000, which placed it at number 146 in population among the 193 nations of the world. In 2005, approximately 4% of the population was over 65 years of age, with another 40% of the population under 15 years of age. There were 99 males for every 100 females in the country. According to the UN, the annual population rate of change for 2005–2010 was expected to be 2.1%. The projected population for the year 2025 was 1,809,000. The population density was 5 per sq km (13 per sq mi). Most of the people live on the coast or are concentrated along rivers and roads; large areas of the interior are sparsely inhabited.

The UN estimated that 81% of the population lived in urban areas in 2005, and that urban areas were growing at an annual rate of 2.42%. The capital city, Libreville, had a population of 611,000 in that year. Another major population center is Port-Gentil, with about 164,000 inhabitants.

⁷MIGRATION

Because of its limited population and booming economy, Gabon has relied heavily on laborers from other African nations, including Benin, Cameroon, Equatorial Guinea, Mali, São Tomé and Príncipe, and Senegal. About 100,000–200,000 non-Gabonese Africans were believed to be in Gabon, many of them from Equatorial Guinea or Cameroon. Foreigners made up at least 20% of the population in Gabon. However, in September 1994 Gabon enacted laws requiring foreigners to pay residence fees or leave the country. By the deadline in February 1995 some 55,000 foreign nationals left the country, and 15,000 legalized their residency.

In addition to some 1,500 urban refugees, Gabon has received two waves of refugees from the Republic of Congo. The first group, mainly government officials, arrived in 1997 following the departure of President Lissouba; the second group, comprised of several thousand refugees, arrived in 1999 as a result of continued fighting in the Congo.

In 2000 remittances to Gabon from citizens working abroad totaled \$2 million or about \$2 per capita. In 2004, migrants numbered 18,626, including 13,787 refugees, and 4,839 asylum seekers. In 2005, the net migration rate was estimated as zero per 1,000 population, down from 7.9 per 1,000 in 1990.

⁸ETHNIC GROUPS

There are at least 40 distinct tribal groups in Gabon. The Pygmies are said to be the original inhabitants. Only about 3,000 of them remain, scattered in small groups in the heart of the forest. The largest tribal group, the Fang (about 30% of the population), came from the north in the 18th century and settled in northern Gabon. In the Woleu-Ntem part of Gabon, their direct descendants may be found almost unmixed with other Bantu ethnic strains. The Nzebi, Obamba, Eshira, Bapounou, and Batéké are other major groups. Smaller groups include the Omyènè, a linguistic group that includes the Mpongwe, Galoa, Nkomi, Orungu, and Enenga; these peoples live along the lower Ogooué, from Lambaréné to Port-Gentil. The Kota, or Bakota, are located mainly in the northeast, but several tribes have spread southward; they are wellknown for their carved wooden figures. Other groups include Vili and the Séké. These other African groups and Europeans number about 154,000, including about 6,000 French and 11,000 persons of dual nationality.

9LANGUAGES

French is the official language of the republic. The Fang language is spoken in northern Gabon, and other Bantu languages (Myene, Batéké, Bapounou/Eschira, Bandjabi) are spoken elsewhere in the country.

¹⁰ RELIGIONS

About 73% of the total population are Christian, with a majority of the people being Roman Catholic. About 12% are Muslim; with a majority of these being foreigners. About 10% practice traditional indigenous religions exclusively, but it is believed that a large number of Christians and Muslims also incorporate some elements of traditional religions within their practice. About 5% of the population are atheists or claim no religious affiliation.

The constitution provides for freedom of religion and this right is generally respected in practice. While religious organizations are not required to register with the government, many do so in order to be assured of full protection of their constitutional rights. The government has banned the registration of Jehovah's Witnesses since 1970, but the government has allowed the group to assemble and practice their faith. Certain Christian and Muslim holidays are celebrated as national holidays.

¹¹TRANSPORTATION

Until the 1970s, Gabon had no railroads. A 936-km (582-mi) railroad construction program, the Trans-Gabon Railway, began in October 1974. In its first stage, completed in 1983, the project linked the port of Owendo with the interior city of Booué (332 km/206 mi). The second stage, completed in December 1986,

linked Booué with Franceville (357 km/222 mi) via Moanda, thus facilitating exports of manganese from the southeast and forestry exploitation in the same region. A proposed third stage would continue the line from Booué to Belinga in the northeast, where there are iron ore deposits. As of 2004, Gabon State Railways totaled 814 km (506 mi) of standard-gauge track.

Main roads connect virtually all major communities, but maintenance work is difficult because of heavy rainfall. In 2002, the road network comprised 8,454 km (5,253 mi), of which 838 km (521 mi) were paved, including 30 km (19 mi) of expressways. A north-south road runs the length of the country, from Bitam to Ndendé. This main north-south link continues into Cameroon in the north and the Congo in the south. An east–west road connects Libreville and Mékambo. Farther south, another road runs from Mayumba to Lastoursville and Franceville. In 1995 there were about 23,000 automobiles and 10,000 commercial vehicles in use.

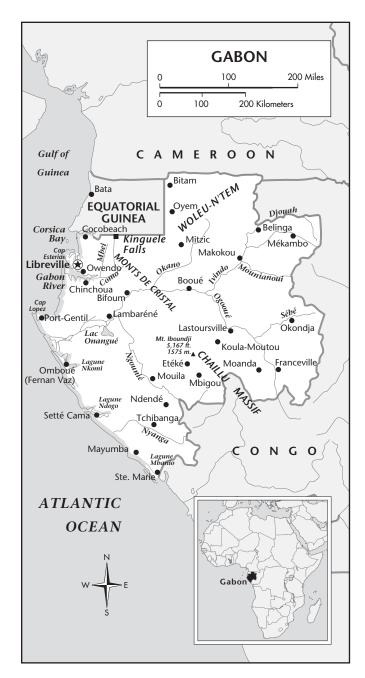
The busiest ports are Port-Gentil, the center for exports of petroleum products and imports of mining equipment, and Owendo, a new port that opened in 1974 on the Ogooué estuary, 10 km (6 mi) north of Libreville. Owendo's capacity, initially 300,000 tons, reached 1.5 million tons in 1979, when the port was enlarged to include timber-handling facilities. The smaller port at Mayumba also handles timber, and a deepwater port is planned for the city. In 1998, Gabon's merchant marine owned two vessels totaling 13,613 GRT. As of 2002, there was no merchant marine. As of 2003, Gabon had 1,600 km (994 mi) of perennially navigable waterways, including 310 km (193 mi) on the Ogooué River.

Gabon had an estimated 56 airports in 2004, but only 11 of which had paved runways as of 2005. There are three international airports: Libreville (Leon M'Ba), Port-Gentil, and Franceville. Air Gabon is the national airline, serving European, West and Central African, and domestic destinations. Numerous other airlines also provide international flights. Air Affaires Gabon handles scheduled domestic service. In 2003, about 386,000 passengers were carried on scheduled domestic and international airline flights.

¹²HISTORY

Bantu peoples began to migrate to what is now Gabon from Cameroon and eastern Nigeria at least 2,000 years ago. The Portuguese, who had sighted the coast as early as 1470, gave Gabon its name because the shape of the Río de Como estuary reminded them of a "gabao," a Portuguese hooded cloak. They also founded permanent outposts, notably at the mouth of the Ogooué River, and their missionaries followed shortly. After the Portuguese, the region was visited by the English, Dutch, and French. During the 17th century, the great French trading companies entered the slave trade. French Jesuit missionaries were active along the coast during this period, and their influence eventually extended to the powerful native kingdoms inland.

The abolition of the slave trade by France in 1815 ruined many merchants; but it did not end French interest in the Gabon coast. French vessels were entrusted to prevent the illegal slave trade; the search for new products for trade also led to French occupation of the coastal ports. In 1839, the French concluded a treaty with Denis, the African king whose authority had extended over the northern Gabon coast. The treaty ceded the kingdom to France in return for French protection. A similar treaty gave France much of the southern coast below the Ogooué, and gradually other coast-



LOCATION: 2°19′ N to 3°55′ s; 9°18′ to 14°32′ E. BOUNDARY LENGTHS: Cameroon, 302 kilometers (188 miles); Republic of the Congo, 1,656 kilometers (1,029 miles); Atlantic coastline, 739 kilometers (459 miles); Equatorial Guinea, 386 kilometers (240 miles). TERRITORIAL SEA LIMIT: 12 miles.

al chiefs accepted French control. The present capital, Libreville ("place of freedom"), was founded in 1849 by slaves who had been freed from a contraband slave runner.

French explorers gradually penetrated the interior after 1847. During 1855–59, Paul du Chaillu went up the Ogooué River, where he became the first European to see a live gorilla. He was followed by the Marquis de Compiègne, Alfred Marche, and other explorers, who mapped out its tributaries. Pierre Savorgnan de Brazza explored almost the entire course of the river during 1876–78. In 1880, he founded Franceville. In 1885, the Congress of Berlin recognized French rights over the right bank of the Congo, an area

that Brazza had explored extensively. In 1890, Gabon formally became a part of French Congo. It was separated into a district administrative region in 1903 and in 1910 was organized as a separate colony, part of French Equatorial Africa. In 1940, Free French forces ousted the Vichy government from Gabon.

Léon Mba and Jean-Hilaire Aubame had led the early independence movement in Gabon, but each had distinct political inclinations. Mba led the Gabon Democratic Bloc; Aubame led the Gabonese branch of the Party of African Reunion. The latter actively sought the formation of federal, supranational groupings in Africa, whereas the former was strongly opposed to such associations. Underlying the attitude of Mba was the belief that Gabon, with the greatest economic potential in the region, would end up supporting its poorer neighbors in any federal system.

In a referendum on 28 September 1958, the territory of Gabon voted to become an autonomous republic within the French Community. On 19 February 1959, a constitution was adopted, and a provisional government headed by Mba became the first official government of Gabon. Independence was formally proclaimed on 17 August 1960.

On 12 February 1961, Mba was elected president of the republic, heading a government of national unity in which Aubame served as foreign minister. Friction continued between Mba and Aubame, however, and after several years of political maneuvering, Aubame led a successful coup d'état on 18 February 1964. Mba was reinstated on the very next day through French military intervention, as provided for by a treaty signed between the Mba government and the French in 1960.

Mba created the post of vice president in February 1967, and at his death on 28 November of that year, power was transferred peacefully to his vice president, Albert-Bernard Bongo. On 12 March 1968, Bongo announced the formal institution of a one-party system and the creation of the Gabon Democratic Party (PDG) as the country's sole legal political organization. He was reelected without opposition in 1973, 1979, and 1986. (It was announced in 1973 that Bongo had taken the name of Omar and converted to Islam.)

During the 1970s and early to mid-1980s, the exploitation of Gabon's huge natural resources progressed rapidly, and in 1975, the country became a full member of OPEC. In 1986, depressed oil prices caused a sharp decline in oil earnings, resulting in severe austerity measures in 1986 and 1987.

These austerities in the face of Bongo's ostentations led to internal pressures for reform in the late 1980s. In 1989, Bongo began talks with some elements of the underground Movement for National Recovery (MORENA). This divided MORENA, but it failed to stem the emergence of new movements calling for the establishment of multiparty democracy.

In March-April 1990, Gabon convened a national political conference to discuss changes to the political system. The PDG and 74 other organizations that attended essentially divided into two loose coalitions, the ruling PDG and its allies on one hand; and the United Front of Opposition Associations and Parties on the other. The conference approved sweeping reforms, including the creation of a national senate, decentralization of the budgetary process, and freedom of assembly and of the press. However, the killing of an opposition leader on 23 May 1990 led to riots in

Port-Gentil and Libreville, which required France to send troops to protect its expatriates and corporate property.

Multiparty legislative elections were held in September-October 1990, but they were marred by violence and suspected fraud. Opposition parties had not yet been formally declared legal. In January 1991, the Assembly passed by unanimous vote a law legalizing opposition parties. Throughout 1991 and 1992, there was endemic unrest, government clamp-downs, and economic disruption. Still, the PDG reaffirmed its commitment to multiparty democracy. On 5 December 1993, multiparty presidential elections confirmed Bongo, who ran as an independent against Father Paul Mba Abessole, as president with 51% of the vote. Opposition parties protested the result and forced a postponement of the 26 December 1993 legislative elections. International observers complained of widespread procedural irregularities but found no evidence of deliberate fraud. Independent observers, however, reported that a governmental policy of limitations on freedoms of speech, press, association and assembly, as well as the harassment of its critics.

Paul Mba Abessole, angry at the outcome, announced the formation of a rival government. Its core concerns included new presidential elections, the restoration of peace, and the maintenance of national unity. The rival administration was supported by a High Council of the Republic, later called the High Council of Resistance, composed mostly of defeated presidential candidates.

Bongo was harshly critical of the opposition government and appealed to its members to join his government in a show of unity. In January 1994, Gabon's Constitutional Court ruled that the elections had been fair. Civil unrest continued, however, as the country suffered from the devaluation of the CFA franc. Trade union demands for higher salaries led Bongo to impose a curfew, ostensibly to quell labor unrest but he also ordered security forces to destroy a radio transmitter operated by his political opponents and to attack a leading opposition figure's private house. The labor unrest lasted less than a week, but resulted in between 9 and 68 deaths, depending on whose figures are to be believed.

Negotiations on the creation of a unified government were held throughout 1994 to little effect. In September, the Organization for African Unity sponsored multilateral talks in Paris, which finally resulted in a tentative power-sharing agreement among Bongo's PDG and the main opposition parties. Legislative elections, which had been postponed in December 1993, were rescheduled for 1995 and Bongo agreed to bring opposition party members into a new government. The agreement essentially fell apart, however, when Bongo gave only 6 of 27 ministries to opposition members. At least two opposition members refused to participate in the government. By mid-1995, Bongo formed a functioning government with a modicum of opposition representation.

In July 1996, the Gabonese overwhelmingly approved a new constitution, calling for, among other things, a 91-member Senate. Legislative elections were held in December of that year, fully three years after they were scheduled. The PDG won a substantial majority (85 of 120 seats). When elections for the Senate were held in January and February 1997, the PDG again emerged as the dominant party, winning 54 of the 91 seats.

Opposition parties declared Paul Mba Abessole, head of the National Rally of Woodcutters (RNB), the real winner and they attempted to set up a rival government. In 1998 Omar Bongo was

reelected president for a seven-year term with 66.6% of the votes. Pierre Mamboundou of UPG took a distant second with 16.5%, while Paul Mba Abessole (RNB) came third with 13.4%.

In 2002 Bongo announced his decision to set aside 10% of the country to protect its ecosystems as part of the Congo Basin Initiative. He also closed three newspapers after they reported allegations of corruption in his government. His appointment in January 2003 of Paul Mba Abessole to the post of third deputy prime minister suggested a clever move to co-opt the opposition. In November 2005, Bongo was reelected for a third seven—year term, thus reinforcing his status as the last of Africa's "Big Men." Facing a divided opposition, Bongo won 79.2% of the votes cast. The runner-up, Pierre Mamboundou won 13.6% while Zacharie Myboto polled only 6.6%. The next presidential election was scheduled for 2012.

¹³GOVERNMENT

Gabon is a parliamentary democracy with a presidential form of government. Elected for a seven-year term by direct universal suffrage, the president, who is chief of state, appoints the prime minister, who in consultation with the president, selects and may dismiss members of the Council of Ministers. In 1967, the constitution was modified to provide for the election of a vice president, but in 1975, the office was abolished and replaced by that of a prime minister. In 1983, the constitution was amended officially to declare Gabon a one-party state. However, opposition parties were legalized in 1991.

The bicameral legislature consists of the Senate comprising 91 members who are elected by members of municipal councils and departmental assemblies. The National Assembly or Assemblée Nationale has 120 members who are elected by direct, popular vote to serve five-year terms. Legislation may be initiated by the president or by members of the assembly. The president may dissolve the assembly and call for new elections within 40 days and may also prorogue the body for up to 18 months. Legislation is subject to presidential veto and must then be passed by a two-thirds vote to become law. The voting age is 18.

¹⁴POLITICAL PARTIES

When Gabon became independent in 1960, there were two major political parties. The Gabon Democratic Bloc (Bloc Démocratique Gabonais—BDG), led by Léon Mba, was an offshoot of the African Democratic Rally (Rassemblement Démocratique Africain), created by Félix Houphouet-Boigny of Côte d'Ivoire. The Gabon Democratic and Social Union (Union Démocratique et Sociale Gabonaise—UDSG), led by Jean-Hilaire Aubame, was affiliated with the Party of African Reunion (Parti de Regroupement Africain), an international movement created by Léopold-Sédar Senghor of Senegal. In the first elections after independence, neither party won a majority in the Assembly, and in the elections held in 1961, the leaders of the two parties agreed upon a single list of candidates; this joint list polled 99% of the votes. Mba became president and Aubame became minister of foreign affairs in a "government of national amity." This government lasted until February 1963, when the BDG element forced the UDSG members to choose between a merger of the parties and resignation from the government. The UDSG ministers all resigned, but Aubame was later appointed president of the newly created Supreme Court. He

resigned from this post in December 1963 and resumed his seat in the National Assembly.

In January 1964, Mba dissolved the Assembly and called for new elections on 23 February 1964. The UDSG was unable to present a list of candidates that would meet the electoral law, and when it seemed that the BDG list would be elected by default, the Gabonese military revolted and toppled the Mba government in a bloodless coup led by Aubame on 18 February 1964. French military forces intervened and reestablished the Mba government on 19 February. In the parliamentary elections held on 12 April 1964, the BDG list won 31 seats; the reorganized opposition gained 16 seats

Another election was held in March 1967, in which Mba was reelected president and Albert-Bernard Bongo was elected vice president. Mba died on 28 November 1967, and Bongo became president on 2 December of that year. On 12 March 1968, the Democratic Party of Gabon (Parti Démocratique Gabonais— PDG), headed by Bongo, became the sole political party. On 25 February 1973, President Bongo was elected to his first full seven-year term. On 30 December 1979, Bongo was reelected with 99.85% of the more than 700,000 votes cast, a total that exceeded by far the number of registered voters. He was reelected again on 9 November 1986, reportedly receiving all but 260 of 904,039 votes cast. The single list of PDG National Assembly candidates was elected in February 1980, although independents were also allowed to run. In 1985, the list consisted of all PDG members, chosen by party activists from 268 nominated; only 35 incumbent deputies were retained. Thirteen women were elected. In 1983, three generals were elected to the central committee of the PDG, the first such admission of the military into high party ranks.

The Movement for National Reform (Mouvement de Redressement National—MORENA), an opposition group, emerged in 1981 and formed a government in exile in 1985. A number of persons were sentenced to long jail terms in 1982 for alleged participation in MORENA. All were released by mid-1986. In 1989, Bongo began talks with elements within MORENA, playing on division within their ranks. The resulting split ushered in the Rassemblement National des Bûcherons, National Rally of Woodcutters (RNB), and the MORENA-Original or Fundamental.

Emerging from the legalization of opposition party activity in March 1991 was the Association for Socialism in Gabon (APSG), the Gabonese Socialist Union (USG), the Circle for Renewal and Progress (CRP), and the Union for Democracy and Development (UDD).

Legislative elections were held in 1991, just prior to the legalization of political parties; the resulting National Assembly was constituted as follows: PDG, 64; Gabonese Party for Progress (PGP), 19; RNB, 17; MORENA-Originals, 7; Socialists, 9; others, 2. Presidential and legislative elections were scheduled for 1993, but only the presidential ballot was held, on 5 December. Protests over the fairness of the presidential election caused the government to postpone legislative elections.

Elections were delayed several times over the next three years, but were finally held on 15 and 29 December 1996, resulting in a National Assembly comprised as follows: PDG, 85; PGP, 10; RNB, 7; Circle of Liberal Reformers (CLR), 7; Socialists, 2. Elections for the newly created Senate were held on 19 January and 23 February 1997, resulting in a 91-seat chamber situated as follows:

PDG, 54; RNB, 19; PGP, 4; Republican and Democratic Alliance, 3; CLR, 1; Rally for Democratic Progress, 1; independents, 9; 2 seats undeclared.

National Assembly elections were held on 9 and 23 December 2001 with the resulting composition: PDG 86, RNB-RPG 8, PGP 3, ADERE 3, CLR 2, PUP 1, PSD 1, independents 13, others 3. Next Assembly elections were scheduled for 2006.

Elections into the Senate took place in January and February 2003. The results amounted to a repeat of the strength of parties after the 1997 poll. The PDG got 53 seats, RNB 20, PGP 4, ADERE 3, RDP 1, CLR 1, and Independents 9. Next elections were expected in January 2009.

¹⁵LOCAL GOVERNMENT

Gabon is divided into nine provinces, administered by governors, which are subdivided into 37 prefectures, headed by prefects. There are eight separate sub-prefectures, governed by sub-prefects. These officers are directly responsible to the government at Libreville and are appointed by the president. In some areas, the traditional chiefs still retain power, but their position has grown less secure.

¹⁶JUDICIAL SYSTEM

The civil court system consists of three tiers: the trial court, the appellate court, and the Supreme Court. The Supreme Court has three chambers: judicial, administrative, and accounts. The 1991 constitution, which established many basic freedoms and fundamental rights, also created a Constitutional Court, a body which considers only constitutional issues, and which has demonstrated a good degree of independence in decision-making. Some of its decisions on election freedoms were integrated into the electoral code of 1993, which formed the framework for the first multiparty presidential election held that year. In July 1995, the agreements to reform electoral procedures and to assure greater respect for human rights were approved by a national referendum.

The judiciary also consists of a military tribunal, which handles offenses under military law, a state security court (a civilian tribunal), and a special criminal court for cases of fraud and corruption involving government officials. There is no longer recognition of traditional or customary courts, although village chiefs continue to engage in informal dispute resolution.

The constitution provides for the right to a public trial and the right to counsel, but there is no right to a presumption of innocence. In addition, although the constitution ensures protection from arbitrary interference with privacy and correspondence, search warrants are easily obtained from judges, sometimes after the fact. A significant deterrent to political treason is the weak independence of the judiciary in state security trials where the influence of the executive may be of some import. The State Security Court is constituted by the government to consider state security matters; however, it had not met for years so its relevance is open to question.

¹⁷ARMED FORCES

In 2005, Gabon maintained active armed forces numbering 4,700 personnel. The Army numbered 3,200 including the Presidential Guard. The Navy consisted of an estimated 500 sailors with two patrol/coastal vessels and two amphibious landing craft. The Air

Force had 1,000 personnel and 10 combat capable aircraft, including 6 fighter ground attack aircraft and 5 attack helicopters. Paramilitary forces consisted of a 2,000-member gendarmerie. France maintained 1,560 personnel in Gabon. The defense budget in 2005 totaled \$19.1 million.

¹⁸INTERNATIONAL COOPERATION

Gabon was admitted to the United Nations on 20 September 1960 and has become a member of ECA and all the nonregional specialized agencies. Gabon is also a member of the African Development Bank, the ACP Group, G-24, G-77, the Central African States Development Bank (BDEAC), the African Union, the Organization of the Islamic Conference (OIC), the New Partnership for Africa's Development (NEPAD), and the WTO. Gabon is one of six members of the Monetary and Economic Community of Central Africa (CEMAC). Libreville is the headquarters for the 12-member African Timber Organization of timber exporters and for the Economic Community of Central African States. Gabon left OPEC in 1995. The nation is part of the Franc Zone. Gabon belongs to the Nonaligned Movement.

In environmental cooperation, Gabon is part of the Convention on Biological Diversity, Ramsar, CITES, the London Convention, International Tropical Timber Agreements, the Montréal Protocol, MARPOL, the Nuclear Test Ban Treaty, and the UN Conventions on the Law of the Sea, Climate Change, and Desertification.

¹⁹ECONOMY

Gabon's per capita income is over four times that of most sub-Saharan African countries. Over 50% of Gabon's GDP comes from petroleum and mining production. The petroleum industry generates 80% of export earnings and more than 50% of government revenues. The manufacturing sector accounts for 60% of GDP overall and services account for 30%. Inefficient parastatal enterprises restrain private sector growth. Gabon received close to 22% of its total revenues from state-owned enterprises and government ownership of property in 2000. As of 2005, fewer than 10 state-owned enterprises had been completely privatized since 1997.

Gabon imports the majority of its food; it is densely forested and only a fraction of the arable land is cultivated. Yet, in 2005, 60% of its population gained their livelihood in the agricultural sector, where the staple food crops are cassava, plantains, and yams.

Gabon's cash crops are palm oil, cocoa, coffee, and sugar. Palm oil is the most important of the four. The coffee sector was hard hit in the 1980s by low world prices and lower producer prices; coffee prices strengthened again in the mid-1990s but sank again in the early 2000s. Gabon is self-sufficient in sugar, which it exports to the United States and other countries. Rubber production has been promoted in recent years.

Rich in resources, Gabon is a country that realized growth rates of 9.5% in the 1970s and early 1980s before succumbing to oil-price instability and international borrowing. In 1986 Gabon saw its GDP drop by half after a dramatic fall in the world price for oil. The economy suffered a second dramatic shock in 1994 when France suddenly devalued the CFA franc, causing its value to drop in half overnight. Immediately, prices for almost all imported goods soared as the inflation rate shot up to 35%. In the face of dramatically escalating prices, uncertainty and anger led petroleum workers to strike for a doubling of their wages. The

government reacted by imposing a national "state of alert." Lootings and burnings were reported as government troops tried to silence opposition parties. High inflation was short-lived as the government's tight monetary policy helped reduce inflation to 11% in 1995 and 1.5% in 2001. During the 2001–2005 time period inflation averaged 1.1% per year. Unfortunately, because there is little value-added to Gabon's exports (oil and minerals), the devaluation has not helped Gabon's economy, which continues to post growth rates of between 1–2%.

Content to remain dependent on oil and its other primary product exports, the government has not taken the steps necessary to diversify the economy. High labor costs, an unskilled workforce, and poor fiscal management continue to inhibit economic growth. In 2000, the government signed an agreement with the Paris Club to reschedule its official debt; however, because the country's per capita income is higher than the eligibility levels set by the World Bank/IMF Heavily Indebted Poor Countries Initiative, it failed to qualify for debt relief under that program in 2003.

²⁰INCOME

The US Central Intelligence Agency (CIA) reports that in 2005 Gabon's gross domestic product (GDP) was estimated at \$8 billion. The CIA defines GDP as the value of all final goods and services produced within a nation in a given year and computed on the basis of purchasing power parity (PPP) rather than value as measured on the basis of the rate of exchange based on current dollars. The per capita GDP was estimated at \$5,800. The annual growth rate of GDP was estimated at 2.1%. The average inflation rate in 2005 was 1.5%. It was estimated that agriculture accounted for 6% of GDP, industry 58.8%, and services 35.1%.

According to the World Bank, in 2003 remittances from citizens working abroad totaled \$4 million or about \$3 per capita and accounted for approximately 0.1% of GDP.

The World Bank reports that in 1990 household consumption in Gabon totaled \$2.96 billion or about \$2,202 per capita based on a GDP of \$6.1 billion, measured in current dollars rather than PPP. Household consumption includes expenditures of individuals, households, and nongovernmental organizations on goods and services, excluding purchases of dwellings. It was estimated that for the period 1990 to 2003 household consumption grew at an average annual rate of 2.2%. In 2001 it was estimated that approximately 40% of household consumption was spent on food, 9% on fuel, 3% on health care, and 7% on education.

²¹LABOR

Gabon's labor force numbered approximately 640,000 in 2005. Of these workers, 60% were engaged in agriculture, 25% were in the services sector, and the remaining 15% in industry. In 1997 (the latest year for which data was available) the unemployment rate was estimated at 21%.

In 1992, the former monopoly of the Gabonese Labor Confederation (COSYGA) was abolished and disassociated from the ruling Democratic Party of Gabon. COSYGA's main union competitor is the Gabonese Confederation of Free Unions (CGSL). Since the 1990 National Conference, many small company-based unions have been started, resulting in sporadic and often disruptive strikes. Almost all private sector workers are union members. Workers have the right to strike provided that attempts at arbitra-

tion have failed and eight days notice of the intent to strike is given. The government observes the resolution of labor disputes and takes an active interest in labor-management relations. Unions in each sector of the economy negotiate with employers over pay scales, working conditions, and benefits.

As of 2002, the minimum wage was the equivalent of \$61 per month. This wage does not provide a decent living for a worker and family, although many Gabonese earn significantly more. The minimum working age is 16 and in the case of Gabonese children this law is rigorously enforced. However, there have been reports that the children of the many foreign workers in Gabon work at much younger ages. The Labor Code provides many protections for workers, including a 40-hour workweek with a minimum rest period of 48 uninterrupted hours.

²²AGRICULTURE

Since independence, the dominant position of the petroleum sector has greatly reduced the role of agriculture. Only 1.9% of the total land area is estimated to be under cultivation, and agriculture contributes only about 8% of the GDP on the average. In 2004, agricultural imports by Gabon accounted for nearly 19% of all imports. Gabon relies heavily on other African states and Europe for much of its food and other agricultural needs. Until World War II (1939-45), agriculture was confined primarily to subsistence farming and the cultivation of such crops as manioc, bananas, corn, rice, taro, and yams. Since independence there has been an intensive effort to diversify and increase agricultural production. Experimental stations and demonstration farms have been set up, and cooperatives have been established by consolidating rural communities. However, agriculture received low priority until the 1976-81 development plan, and laborers prefer to seek employment in urban areas. The development of agriculture and small business has been hindered by a lack of international competition. Another problem is lack of transportation to markets.

In 2004, Gabon produced about 230,000 tons of cassava, 155,000 tons of yams, 61,800 tons of other roots and tubers, 270,000 tons of plantains, 35,410 tons of vegetables, and 31,000 tons of corn. Sugarcane production was about 235,000 tons. Cocoa production in 2004 was 600 tons.

A state-owned 7,500 hectare (18,500 acre) palm oil plantation near Lambaréné began production in 1986. Palm oil production was 6,400 tons in 2004. A 4,300 hectare (10,600 acre) rubber project was being developed; rubber production in 2004 was 11,000 tons.

²³ANIMAL HUSBANDRY

Animal husbandry is limited by the presence of the tsetse fly, though tsetse-resistant cattle have recently been imported from Senegal to a cattle project. In 2005 there were an estimated 212,000 hogs, 195,000 sheep, 90,000 goats, 35,000 head of cattle, and 3.1 million chickens. In an effort to reduce Gabon's reliance on meat imports, the government set aside 200,000 hectares (494,000 acres) in Gabon's unpopulated Savannah region for three ranches at Ngounie, Nyanga, and Lekabi. Currently, however, frozen imports are the most important source of beef, costing four times less than locally produced beef. Poultry production satisfies

about one-half of Gabon's consumption demand. Typical annual production of poultry amounts to 3,600 tons.

²⁴FISHING

While there have been recent improvements in the fishing industry, it is still relatively undeveloped. Traditional fishing accounts for two-thirds of total catch. The waters off the Gabonese coast contain large quantities of fish. Gabonese waters are estimated to be able to support an annual catch of 15,000 tons of tuna and 12,000 tons of sardines. The fishing fleet was formerly based chiefly in Libreville. A new fishing port, however, was built at Port-Gentil in 1979. Port-Gentil is now the center of operations for the industrial fleet. Plans for a cannery, fish-meal factory, and refrigerated storage facilities are underway. The total catch in 2003 was 44,855 tons, 80% from the Atlantic. By international agreement and Gabonese law, an exclusive economic zone extends 200 mi off the coast, which prohibits any foreign fishing company to fish in this zone without governmental authorization. However, since Gabon has no patrol boats, foreign trawlers (especially French and Spanish) often illegally capture tuna in Gabonese waters.

²⁵FORESTRY

Gabon's forests, which cover an estimated 77% of its land surface, have always supplied many of the necessities of life, especially fuel and shelter. The forests contain over 400 species of trees, with about 100 species suitable for industrial use. Commercial exploitation began as early as 1892, but only in 1913 was okoumé, Gabon's most valuable wood, introduced to the international market. Forestry was the primary source of economic activity in the country until 1968, when the industry was supplanted by crude oil as an earner of foreign exchange. Gabon is the largest exporter of raw wood in the region, and its sales represent 20% of Africa's raw wood exports. Forestry is second only to the petroleum sector in export earnings, at \$319.4 million in 2003. Gabon's reserves of exploitable timber include: okoumé, 100 million cu m (3.5 billion cu ft); ozigo, 25-35 million cu m (882 million-1.2 billion cu ft); ilomba, 20-30 million cu m (706-1,060 million cu ft); azobe, 15-25 million cu m (530-882 million cu ft); and padouk, 10-20 million cu m (350-706 million cu ft).

Gabon supplies 90% of the world's okoumé, which makes excellent plywood, and also produces hardwoods, such as mahogany, kevazingo, and ebony. Other woods are dibetou (tigerwood or African walnut), movingui (Nigerian satinwood), and zingana (zebrano or zebrawood). Roundwood removals were estimated at 4 million cu m (143 million cu ft) in 2004, with 13% used as fuel wood

Exploitation had been hampered, to some extent, by the inadequacy of transportation infrastructure, a deficiency now alleviated by the Trans-Gabon Railway and Ndjole-Bitam highway. Reforestation has been continuously promoted, and selective thinning and clearing have prevented the okoumé from being forced out by other species. Over 50 firms are engaged in exploitation of Gabon's forests. Logging concessions covering about five million hectares (12.3 million acres) have been granted by the government, with the development of the least accessible areas largely carried out by foreign firms. Traditional demand in Europe for African lumber products has declined in recent years; during the 1980s, European demand for okoumé dropped by almost one-third. Markets in Japan, Morocco, and Israel, however, have become more receptive to African imports.

²⁶MINING

Gabon was the richest of the former French Equatorial African colonies in known mineral deposits. In addition to oil, which accounted for 80% of the country's exports in 2004, Gabon was a world leader in manganese. Potash, uranium, columbium (niobium), iron ore, lead, zinc, diamonds, marble, and phosphate have also been discovered, and several deposits were being exploited commercially. Ownership of all mineral rights was vested in the government, which has increased its share of the profits accruing to foreign companies under development contracts.

The high-grade manganese deposits at Moanda, near Franceville, are among the world's richest. Reserves were estimated at 250 million tons with a metal content of 48%-52%. Production had been limited to a ceiling of 2.8 million tons a year, corresponding closely to the capacity of the cableway—at 76 km, Africa's longest overhead cable—used to transport the mineral to the Congo border, from where it was carried by rail to the port of Pointe Noire. The Trans-Gabon Railway provided an export outlet through the Gabonese port of Owendo. Use of the railroad has cut shipping costs by \$20 million per year. Manganese was exploited by the Mining Co. of L'Ougoué (Comilog, an international consortium), which ranked among the world's lowest-cost producers. In 2004, an estimated 2.4 million metric tons of metallurgical-grade ore were extracted, up from 1.95 million metric tons in 2003. Annual production capacity at the Moanda Mine was 2.5 million tons, with reserves estimated to last 100 years.

Gabon also produced an estimated 350,000 metric tons each of clinker and hydraulic cement in 2004. Also in that year an estimated 500 carats of diamonds (gem and industrial) were produced, along with 70 kg of gold.

The Mékambo and Belinga iron fields in the northeastern corner of Gabon were ranked among the world's richest. Reserves were estimated as high as 1 billion tons of ore of 60%–65% iron content, and production could reach 20 million tons a year. Although iron was discovered there in 1895, it was not until 1955 that a full-scale commercial license was issued. Exploitation still awaited the establishment of a 225 km extension of the Trans-Gabon Railroad from Booué to Belinga; construction has been considered unprofitable, because of unfavorable market conditions.

The potential for new developments in columbium, gold, manganese, and possibly phosphate suggested a continued role for mining in the economy. The lack of adequate infrastructure inhibited new grassroots exploration and remained a major constraint on development of the well-defined iron ore deposit at Belinga.

²⁷ENERGY AND POWER

Gabon is the fourth-largest oil producer in sub-Saharan Africa, and has the region's third-largest oil reserves. Oil prospecting began in 1931. Deposits were found on the coast or offshore in the vicinity of Libreville and Port-Gentil, in the northwestern part of the country. Later, large deposits were found in the south. Oil from the northwest is channeled by pipeline to Cape Lopez, where there are loading facilities for export. Huge additional deposits were found on Mandji Island in 1962. The Rabi Kounga oil field is Gabon's largest oil field. In 1997, it produced a peak of 217,000

barrels per day. As of November 2004, it was producing 55,000 barrels per day.

Although Gabon's proven petroleum reserves rose from 1.3 billion barrels in 1996 to 2.5 billion barrels in 2004, the government is concerned about long-term depletion of resources. Total production of crude oil fell from a peak of 371,000 barrels per day to an estimated 289,700 barrels per day in 2003. Gabon's production goes primarily to Argentina, Brazil, France, the United States, and, more recently, Taiwan. Net oil exports in 2003 are estimated at 289,680 barrels per day.

As of 1 January 2004, reserves of natural gas reserves estimated at 1.2 trillion cu ft, by the Oil and Gas Journal. Production and consumption of natural gas in 2002 were estimated at 3 billion cu ft, each. Gross output stood at 81.22 billion cubic feet in 2002, of which 55.09 cu ft was flared or vented off, and 19.42 billion cu ft was reinjected.

Hydropower accounts for 76% of Gabon's electric power output. In 2002 there were hydroelectric stations at the Kinguélé and Tchimbélé dams on the Mbei River and at the Petite Poubara Dam, near Makokou on the Ogooué. Production and distribution of electricity are maintained by the Energy and Water Company of Gabon (SEEG), which was formed in 1963 and incorporates a number of smaller private and quasi-public entities. In 2002, electric power output totaled an estimated 1.16 billion kWh, with capacity estimated as of 1 January 2002 at 0.406 million kW. Consumption of electricity was 1.275 billion kWh in 2002. Natural gas is the principal fuel for the thermal plants.

²⁸INDUSTRY

Gabon's industry is centered on petroleum, manganese mining, and timber processing. Most industrial establishments are located near Libreville and Port-Gentil. Virtually all industrial enterprises were established with government subsidies in the oil boom years of the 1970s. Timber-related concerns include five veneer plants and a large 50-year-old plywood factory in Port-Gentil, along with two other small plywood factories. Other industries include textile plants, cement factories, chemical plants, breweries, shipyards, and cigarette factories. Gabonese manufacturing is highly dependent on foreign inputs, and import costs rose significantly in 1994 when the CFA franc was devalued. Increased costs and oversized capacity have made the manufacturing sector less competitive and it mainly supplies the domestic market. The government has taken steps to privatize parastatal enterprises.

Due to the fact that the Gabonese economy is dependent upon oil (crude oil accounts for over 80% of the country's exports, 43% of GDP, and 65% of state revenue), it is subject to worldwide price fluctuations. Gabon is sub-Saharan Africa's third-largest crude oil producer and exporter, although there are concerns that proven reserves are declining and production has declined as well. Thus the country has taken steps to diversify the economy, and to engage in further petroleum exploration. The Sogara oil refinery at Port-Gentil is the sole refinery in Gabon. The country produced 302,000 barrels of oil per day in 2001, which was a decrease of 9% from 1999 production levels. Gabon's proven oil reserves were estimated at 2.5 billion barrels in 2002, and its proven natural gas reserves were estimated at 1.2 trillion cubic feet (Tcf).

²⁹SCIENCE AND TECHNOLOGY

Gabon has a shortage of trained scientists and technicians and relies heavily on foreign-mostly French-technical assistance. In Libreville there are a French bureau of geological and mineral research, a technical center for tropical forestry, a research institute for agriculture and forestry, and a center for technical and scientific research. A laboratory of primatology and equatorial forest ecology is at Makokou, and an international center of medical research, concentrating on infectious diseases and fertility, is at Franceville. The University Omar Bongo, founded in 1970, has a faculty of sciences, schools of engineering and of forestry and hydraulics, and a health science center. The University of Sciences and Techniques of Masuke, at Franceville, founded in 1986, has a faculty of sciences. The Interprovincial School of Health is located in Mouila. In 1987-97, science and engineering students accounted for 29% of college and university enrollments. The African Institute of Information, at Libreville, trains computer programmers and analysts. In 1986, research and development expenditures totaled CFA Fr380 million.

In 2004 there were 61 scientists and engineers per million people that were engaged in research and development.

³⁰DOMESTIC TRADE

Most local produce is sold directly to consumers or to intermediaries at local markets in villages and towns, while imported goods are disposed of at the same time. Company agents and independent middlemen buy export crops at local markets or directly from the producers for sale to large companies. Both French and domestic companies carry on wholesale and retail trade in the larger cities. Nearly 70% of food products are imported. Large commercial companies generally sell hardware, food, clothing, tools, electrical goods, durable consumer goods, and cars. Medium-sized merchandise retail establishments are mostly operated by Syrian, Lebanese, or Asian expatriates. Small private companies are often owned by expatriates from elsewhere in West Africa and operate from market stalls. Gabonese have been trained in retailing in newly built stores. Those who qualify after training have been encouraged to buy the stores with government-sponsored loans. Advertising is carried by local newspapers, company publications, handbills, billboards, and radio and television stations.

Business hours are 8 AM-noon and 3-6 PM, Monday through Friday, and 8 AM-1 PM, Saturday. Banks are open 7:30-11:30 AM and 2:30-4:30 PM, Monday through Friday. Mainly French is spoken.

³¹FOREIGN TRADE

Gabon has a record of trade surpluses. Until the late 1960s, timber was Gabon's main export. By 1969, however, crude petroleum had become the leader, accounting for 34% of total exports. Petroleum's share increased to 40.7% in 1972 and to 81.9% in 1974; it stood at 82.5% in 1985 and currently hovers around 80%.

Gabon's most lucrative export commodity is crude petroleum (81% in 2005). Wood accounts for a substantial amount of export revenues (9.3% in 2005), as does manganese (6.2% in 2005). Most of Gabon's oil goes to the United States.

Principal Trading Partners - Gabon (2000)

(In millions of US dollars)

Country	Exports	Imports	Balance
World	2,600.2	956.1	1,644.1
United States	1,628.0	106.4	1,521.6
China	175.3	7.1	168.2
Australia	143.8		143.8
France-Monaco	116.6	421.4	-304.8
Korea, Republic of	96.7	5.3	91.4
Trinidad and Tobago	82.6		82.6
Areas nes	59.2	84.8	-25.6
Korea (DPRK)	39.2		39.2
India	32.3	5.7	26.6
Spain	27.8	29.7	-1.9

(...) data not available or not significant.

SOURCE: 2003 International Trade Statistics Yearbook, New York: United Nations, 2004.

³²BALANCE OF PAYMENTS

Gabon's traditionally favorable trade balance does not always result in a favorable balance on current accounts, largely because of dividend payments and other remittances by foreign enterprises but also because of payments on large debts accumulated in the 1970s. Generally, however, an increasingly strong export performance and rising inflows of private and government capital have made Gabon's payments position one of the strongest of any African country.

The Economist Intelligence Unit reported that in 2005 the purchasing power parity of Gabon's exports was \$5.78 billion while imports totaled \$1.53 billion resulting in a trade surplus of \$4.25 billion.

33BANKING AND SECURITIES

The bank of issue is the Bank of the Central African States (Banque des Etats de l'Afrique Centrale-BEAC), the central bank for UDEAC members.

Commercial banking in Gabon is largely controlled by French and other foreign interests. At the end of 1999 there were five major commercial banks, including the Banque International de Commerce et d'Industrie du Gabon (BICIG, a branch of BNP France), the Union Gabonaise de Banque (UGB, a branch of Credit Lyonnais), the Banque Gabonaise et Francaise Internationale (BGFI, formerly Banque Paribas), Citibank, and The French Intercontinental Bank (FIBA).

The Gabonese Development Bank (BDG), 69% Gabonese-owned, is the nation's development bank. Other institutions concerned with development are the Credit Foncier du Gabon (CRE-FOGA, for housing), the Fund for Development and Expansion (FODEX, for small, to medium-sized firms), and the Banque Gabonaise de Credit Rural (loans for agriculture).

The International Monetary Fund reports that in 2001, currency and demand deposits—an aggregate commonly known as M1—were equal to \$453.2 million. In that same year, M2—an aggregate equal to M1 plus savings deposits, small time deposits, and money market mutual funds—was \$773.1 million. The discount rate, the

interest rate at which the central bank lends to financial institutions in the short term, was 6.5%.

There is no securities market in Gabon, but in 1999, President Bongo spoke of opening a Gabon stock exchange.

³⁴INSURANCE

In 1974, a national company known as SONAGAR was created, 36% owned by the government. In 1986, there were four French insurance companies represented in Gabon. As of 1995, at least ten insurance companies were doing business in Gabon.

³⁵PUBLIC FINANCE

The oil sector brings in over 50% of government revenues. Government finances are generally poorly managed. Large deficits have required borrowing from foreign creditors, although the government's failure to privatize state-owned enterprises and to fully account for oil revenues has soiled its reputation with international financial institutions. After the 1994 devaluation of the currency, Gabon was forced to rescheduled its debt with the World Bank/IMF, the London Club of creditors, the African Development Bank, and the Paris Club. In April 2002, an 18-month stand-by arrangement with the IMF expired, without Gabon fulfilling its responsibilities.

The US Central Intelligence Agency (CIA) estimated that in 2005 Gabon's central government took in revenues of approximately \$2.4 billion and had expenditures of \$1.6 billion. Revenues minus expenditures totaled approximately \$845 million. Public debt in 2005 amounted to 29.5% of GDP. Total external debt was \$3.857 billion.

³⁶TAXATION

A graduated income tax ranging from 5–55% is imposed on civil servants and others who are paid fixed salaries or who have suf-

Balance on goods 1,588.3 Imports -910.5 Exports 2,498.8 Balance on services -586.1 Balance on income -568.9 Current transfers -43.0 Capital Account 5.	In millions of US dollars)		
Imports	Current Account		390.4
Exports 2,498.8	Balance on goods	1,588.3	
Balance on services -586.1 Balance on income -568.9 Current transfers -43.0 Capital Account 5. Financial Account -686. Direct investment abroad -73.9 Direct investment in Gabon -156.6 Portfolio investment assets 22.4 Portfolio investment liabilities -0.7 Financial derivatives Other investment assets -109.0 Other investment liabilities -369.1 Net Errors and Omissions -106.	Imports	-910.5	
Balance on income -568.9 Current transfers -43.0 Capital Account 5. Financial Account -686. Direct investment abroad -73.9 Direct investment in Gabon -156.6 Portfolio investment liabilities 22.4 Portfolio investment liabilities -0.7 Financial derivatives Other investment assets -109.0 Other investment liabilities -369.1 Net Errors and Omissions -106.	Exports	2,498.8	
Current transfers -43.0 Capital Account 5.	Balance on services	-586.1	
Capital Account Financial Account Direct investment abroad Direct investment in Gabon Portfolio investment assets Portfolio investment liabilities Financial derivatives Other investment assets Other investment liabilities Other of investment liabilities Vet Errors and Omissions 5.686. -73.9 -75.6 -75.7 -	Balance on income	-568.9	
Financial Account Direct investment abroad Direct investment in Gabon Portfolio investment assets Portfolio investment liabilities Financial derivatives Other investment liabilities Other investment liabilities Vet Errors and Omissions -686. -73.9 -75.66 -75.7 -	Current transfers	-43.0	
Direct investment abroad -73.9 Direct investment in Gabon -156.6 Portfolio investment assets 22.4 Portfolio investment liabilities -0.7 Financial derivatives Other investment assets -109.0 Other investment liabilities -369.1 Net Errors and Omissions -106.			5.4
Direct investment in Gabon -156.6 Portfolio investment assets 22.4 Portfolio investment liabilities -0.7 Financial derivatives Other investment assets -109.0 Other investment liabilities -369.1 Net Errors and Omissions -106.			-686.
Portfolio investment assets Portfolio investment liabilities Portfolio investment liabilities Pinancial derivatives Other investment assets Other investment liabilities Other investment liabilities Pother investment assets Pother investment assets Pother investment liabilities	Direct investment abroad		
Portfolio investment liabilities -0.7 Financial derivatives Other investment assets -109.0 Other investment liabilities -369.1 Net Errors and Omissions -106.			
Financial derivatives Other investment assets -109.0 Other investment liabilities -369.1 Net Errors and Omissions -106.	i di ti dila ilivadamont dadata		
Other investment assets -109.0 Other investment liabilities -369.1 Net Errors and Omissions -106.		-0.7	
Other investment liabilities -369.1 Net Errors and Omissions -106.			
Net Errors and Omissions -106.	• • • • • • • • • • • • • • • • • • • •		
		-369.1	
Reserves and Related Items 397.			
	Reserves and Related Items		397.8

ficient income. A complementary tax is levied at 1% for incomes up to CFA FR100,000 per month and 5.5% on incomes over that figure. Additional taxes are levied on business transactions and on real property. There is a value-added tax on all goods and services at rates ranging from 5–14%. In April 1995, a value-added tax (VAT) was introduced, replacing three turnover taxes. The standard VAT rate in 2005 was 18%,. Other taxes include a 2.6% payroll tax, a property tax, and a financial transactions tax.

The standard corporate tax rate is 35% after deduction for business expenses, with a minimum of 1.1% on turnover. There is a 20% withholding tax on dividends. Payments of interest, royalties, and for services are taxed at 10%. Government oil revenues are derived from royalty payments, a tax on petroleum company profits, a tax on exploration permits, and dividends paid by the petroleum companies.

³⁷CUSTOMS AND DUTIES

Gabon, Cameroon, the Central African Republic, and the Congo are joined in a customs union, the Union Douanière et Economique de l'Afrique Centrale (UDEAC). Gabon is a part of the franc zone, within which goods and capital flow without obstruction.

Import duties consist of a fiscal duty applied to all goods entering the UDEAC area, whatever their origin. Customs duties and taxes are based on the cost, insurance and freight (CIF) value. Basic products are taxed at 7.2%, raw materials at 29.8%, intermediate products and most food products at 53.4%, and luxury items 99.42%. In addition, there is an entry fee, a value-added tax (VAT) of 18% payable by all companies with a turnover of more than \$400,000, a complementary import tax, and a special fee on postal and border imports. Imports from outside the franc zone and the European Union are subject to licensing fees and prior authorization is required. Export duties and taxes are levied on specific commodities.

³⁸FOREIGN INVESTMENT

Gabon has benefited from considerable private investment centered on the development of petroleum resources. French investments predominated, accounting for over 73% of foreign investment, with the United Kingdom (21%) following. Since independence, however, Gabon has sought additional sources of investment and US companies have invested in the lumber industry, oil exploration, and mining. French influence by sector is estimated at 63% in construction, 50% in petroleum, 30% in timber, 20% in chemicals, and 29% in transportation. The biggest French company in Gabon is Shell Gabon. Foreign direct investment ranged from \$30 million in 2002 to \$323 million in 2004.

Gabon's investment code of 1989 gives preferential treatment with regard to taxation, duties, importation of certain equipment and raw materials, and royalties to all enterprises considered important for the development of Gabon's economy. The government reserves the right to give preferential treatment to Gabonese-owned industry. Free transfer of capital is guaranteed and there are no restrictions on area of activity. All new industrial, mining, farming, or forestry operations are exempt from income tax for the first two years.

In January 1996, the government passed a new law on privatization that resulted in the sale of the electricity and water monopoly (SEEG) in 1997 to a French firm. Other companies to be privatized include Transgabonese Railway (OCTRA) and the International Telecommunications Office (OPT).

³⁹ECONOMIC DEVELOPMENT

Economic liberalism tempered by planning is the basic policy of the Gabonese government, which seeks to make the most of the country's rich natural resources. Priority is being given to the agricultural sector, to reduce imports, and to diversify the economy. Limiting migration to the cities is also an important element in this strategy. Industrial development efforts are centered on resource processing industries. Building the infrastructure is also an identifiable priority.

The devaluation of the CFA (Communauté Financière Africaine) franc in 1994 did not stimulate local production and discourage imports as expected. Realizing the need for structural adjustments to restore economic competitiveness, the government developed a new strategy in 1995 that encouraged private sector development, promoted privatization of state-owned enterprises, and increased the government's efforts in providing health and education services. A 1997 International Monetary Fund (IMF) report on Gabon criticized the government of overspending and failing to meet structural reform schedules. The government negotiated an 18-month stand-by arrangement with the IMF in 2000, which expired in 2002; Gabon met few of its targets.

Oil production fell in 2001, and non-oil activity rose by 4%. Oil prices were high in the early 2000s, and Gabon's current account balance improved from a deficit of 8.8% of GDP in 1999 to a surplus of 3.2% in 2000; it fell to a deficit of 1% of GDP in 2001, in part due to lower oil exports. The IMF in 2003 encouraged Gabon's government to develop the non-oil sector as a way of replacing the oil and government sectors as the primary catalysts for economic growth and development. According to the IMF's staff report on the fourth review of Gabon's stand-by arrangement, Gabon's exports are expected to increase modestly in 2006–07, even though oil production is forecast to remain constant, at 13.4 million tons (266,928 barrels/day).

⁴⁰SOCIAL DEVELOPMENT

Old age, disability, and survivor pensions are available to all employees and are funded by contributions from employees and employers. Special systems are in place for civil servants, military personnel, the self-employed, and state contract workers. Other benefits include maternity and medical coverage, and workers' compensation. A family allowance is available to all salaried workers with children under the age of 16. Agricultural workers and subsistence farmers are not covered by these programs.

Women have many legal protections and participate in business and politics, although they face discrimination in many areas. Polygamy is still common, and the property rights of women in polygamous marriages are limited. Women are required by law to obtain permission from their husband before leaving the country. Domestic abuse is prevalent, especially in rural areas. There is limited legal and medical assistance for rape victims.

Minority Pygmies maintain their indigenous community and decision-making structures. However, they suffer societal discrimination and severe poverty. Gabon's human rights record has improved in recent years, although there continue to be reports of the use of abuse by security forces. Prison conditions are harsh and life threatening.

⁴¹HEALTH

Most of the health services are public, but there are some private institutions, of which the best known is the hospital established in 1913 in Lambaréné by Albert Schweitzer. The hospital is now partially subsidized by the Gabonese government.

Gabon's medical infrastructure is considered one of the best in West Africa. By 1985 there were 28 hospitals, 87 medical centers, and 312 infirmaries and dispensaries. As of 2004, there were an estimated 29 physicians per 100,000 people. Approximately 90% of the population had access to health care services. In 2000, 70% of the population had access to safe drinking water and 21% had adequate sanitation.

A comprehensive government health program treats such diseases as leprosy, sleeping sickness, malaria, filariasis, intestinal worms, and tuberculosis. Rates for immunization of children under the age of one were 97% for tuberculosis and 65% for polio. Immunization rates for DPT and measles were 37% and 56% respectively. Gabon has a domestic supply of pharmaceuticals from a large, modern factory in Libreville.

The total fertility rate has decreased from 5.8 in 1960 to 4.2 children per mother during childbearing years in 2000. Ten percent of all births were low birth weight. The maternal mortality rate was 520 per 100,000 live births as of 1998. In 2005, the infant mortality rate was 55.35 per 1,000 live births and life expectancy was 55.02 years. As of 2002, the overall mortality rate was estimated at 17.6 per 1,000 inhabitants.

The HIV/AIDS prevalence was 8.10 per 100 adults in 2003. As of 2004, there were approximately 48,000 people living with HIV/AIDS in the country. There were an estimated 3,000 deaths from AIDS in 2003.

World Health Organization specialists and the government of Gabon took immediate action against the mid-1990s reemergence of the Ebola virus.

⁴²HOUSING

Credit institutions make small loans for the repair of existing houses and larger loans (amounting to almost the total cost of the house) for the construction of new houses, but the cost of homeownership and maintenance has still been beyond the reach of most average citizens. Because of their higher credit rating, salaried civil servants and employees of trading companies receive most of the loans. The government has established a national habitation fund, and there have been a number of urban renewal projects. As of 2000, 73% of urban and 55% of rural dwellers had access to improved water sources. About 25% of urban and 4% of rural dwellers had access to improved sanitation systems. It has

been estimated that the housing deficit within Libreville alone is about 100,000 dwellings.

⁴³EDUCATION

The educational system is patterned on that of France, but changes are being introduced gradually to adapt the curriculum to local needs and traditions. The government gives high priority to education, especially the construction of rural schools. Education is free and compulsory between the ages of 6 and 16. Primary school covers five years of study. Students then choose either general secondary courses or a technical school program, each of which cover seven years. The academic year runs from October to June. The primary language of instruction is French.

In 2001, about 13% of children between the ages of three and five were enrolled in some type of preschool program. Primary school enrollment in 2001 was estimated at about 78% of age-eligible students. The same year, enrollment in secondary schools was at less than 50% of age-eligible students. It is estimated that about 74% of all students complete their primary education. The student-to-teacher ratio for primary school was at about 49:1 in 2003; the ratio for secondary school was about 28:1. In 2003, private schools accounted for about 29% of primary school enrollment and 30% of secondary enrollment.

Omar Bongo University, at Libreville, includes faculties of law, sciences, and letters; teachers' training schools; and schools of law, engineering, forestry and hydraulics, administration, and management. In 1999, about 7% of the tertiary age population were enrolled in some type of higher education program. The adult literacy rate for 1995 was estimated at about 63.2%, with 73.7% for men and 53.3% for women.

As of 2003, public expenditure on education was estimated at 3.9% of GDP.

⁴⁴LIBRARIES AND MUSEUMS

The National Library (founded in 1969), National Archives (1969), and Documentation Center (1980) together form a collection of 25,000 volumes. The Omar Bongo University in Libreville has 12,000 volumes. The Information Center Library in Libreville has 3,500 volumes. There are also American and French Cultural Centers in Libreville housing modest collections. The Museum of Arts and Traditions at Libreville is a general interest museum. The National Museum of Gabon is also in Libreville.

⁴⁵MEDIA

The Ministry of Information, Posts, and Telecommunications provides domestic services for Gabon and participates in international services. There are direct radiotelephone communications with Paris and other overseas points. In 2003, there were an estimated 29 mainline telephones for every 1,000 people. The same year, there were approximately 224 mobile phones in use for every 1,000 people.

Radio-Diffusion Télévision Gabonaise (RTG), which is owned and operated by the government, broadcasts in French and indigenous languages. Color television broadcasts have been introduced in major cities. In 1981, a commercial radio station, Africa No. 1, began operations. The most powerful radio station on the continent, it has participation from the French and Gabonese governments and private European media. In 2004, the govern-

Gabon 287

ment operated two radio stations and another seven were privately owned. There were also two government television stations and four privately owned. In 2003, there were an estimated 488 radios and 308 television sets for every 1,000 people. About 11.5 of every 1,000 people were cable subscribers. Also in 2003, there were 22.4 personal computers for every 1,000 people and 26 of every 1,000 people had access to the Internet. There were six secure Internet servers in the country in 2004.

The national press service is the Gabonese Press Agency, which publishes a daily paper, *Gabon-Matin* (circulation 18,000 as of 2002). *L'Union* in Libreville, the government-controlled daily newspaper, had an average daily circulation of 40,000 in 2002. The weekly *Gabon d'Aujourdhui*, is published by the Ministry of Communications. There are about nine privately owned periodicals which are either independent or affiliated with political parties. These publish in small numbers and are often delayed by financial constraints. Foreign newspapers are available.

The constitution of Gabon provides for free speech and a free press, and the government is said to support these rights. Several periodicals actively criticize the government and foreign publications are widely available.

⁴⁶ORGANIZATIONS

There is a chamber of commerce at Libreville. UNIGABON, a national organization established in October 1959, conducts liaison work among mining companies, labor unions, public works societies, and transportation companies. There are some professional organizations, such as the Association of Editors of a Free and Independent Press and the Association of Sports Medicine.

Church organizations are active in the country and have a sizable following. They operate several mission schools and health centers. In rural areas, cooperatives promote the production and marketing of agricultural products. Among the tribes, self-help societies have grown rapidly, particularly in the larger towns, where tribal members act together as mutual-aid societies. There are youth and women's organizations affiliated with the PDG. The Alliance of YMCA's is also a major youth organization in the country, as are several scouting programs.

Volunteer service organizations, such as the Lions Clubs International and Rotary Clubs, are also present. There are national chapters of the Red Cross Society and Caritas.

⁴⁷TOURISM, TRAVEL, AND RECREATION

Gabon's tourist attractions include fine beaches, ocean and inland fishing facilities, and scenic sites, such as the falls on the Ogooué River and the Crystal Mountains. Many visitors come to see the

hospital founded by Albert Schweitzer at Lambaréné. In addition, there are two national parks and four wildlife reserves. Hunting is allowed in certain areas except during October and November.

Tourism accommodations are limited. In 2002 there were only 2,450 hotel rooms with a 70% occupancy rate. An estimated 222,257 tourists arrived in Gabon in 2003. Visitors must have a valid passport, visa, and evidence of yellow fever immunization.

In 2005, the US Department of State estimated the daily expenses of staying in Libreville at \$246. Elsewhere, expenses were as low as \$135 per day.

⁴⁸FAMOUS GABONESE

The best-known Gabonese are Léon Mba (1902–67), the president of the republic from 1960 to 1967, and Omar Bongo (Albert-Bernard Bongo, b.1935), president since Mba's death. Born in Alsace (then part of Germany but now in France), Albert Schweitzer (1875–1965), a world-famous clergyman, physician, philosopher, and musicologist and the 1952 winner of the Nobel Prize for peace, administered a hospital that he established in Lambaréné in 1913.

⁴⁹DEPENDENCIES

Gabon has no territories or colonies.

⁵⁰BIBLIOGRAPHY

Barnes, James Franklin. *Gabon: Beyond the Colonial Legacy*. Boulder, Colo.: Westview Press, 1992.

Decalo, Samuel. *The Stable Minority: Civilian Rule in Africa*, 1960–1990. Gainesville, Fla.: FAP Books, 1998.

Dun and Bradstreet's Export Guide to Gabon. Parsippany, N.J.: Dun and Bradstreet, 1999.

Gardinier, David E. *Gabon*. Santa Barbara, Calif.: Clio Press, 1992.

——. Historical Dictionary of Gabon. 2nd ed. Metuchen, N.J.: Scarecrow Press, 1994.

——. *Historical Dictionary of Gabon.* Boulder, Colo.: netLibrary, Inc., 2000.

Gray, Christopher J. Colonial Rule and Crisis in Equatorial Africa: Southern Gabon, c. 1850–1940. Rochester, N.Y.: University of Rochester Press. 2002.

McElrath, Karen (ed.). *HIV and AIDS: A Global View*. Westport, Conn.: Greenwood Press, 2002.

Zeilig, Leo and David Seddon. *A Political and Economic Dictionary of Africa*. Philadelphia: Routledge/Taylor and Francis, 2005.



THE GAMBIA

Republic of The Gambia



CAPITAL: Banjul (formerly Bathurst)

FLAG: The flag is a tricolor of red, blue, and green horizontal bands, separated by narrow white stripes.

ANTHEM: For The Gambia, Our Homeland.

MONETARY UNIT: In 1971, the dalasi (D), a paper currency of 100 butut, replaced the Gambian pound. There are coins of 1, 5, 10, 25, and 50 butut and 1 dalasi, and notes of 1, 5, 10, 25, and 50 dalasi. D1 = \$0.03096 (or \$1 = D32.3) as of 2004.

WEIGHTS AND MEASURES: Both British and metric weights and measures are in use.

HOLIDAYS: New Year's Day, 1 January; Confederation Day, 1 February; Independence Day, 18 February; Labor Day, 1 May; Assumption, 15 August; Christmas, 25 December. Movable religious holidays include Good Friday, Easter Monday, 'Id al-Fitr, 'Id al-'Adha', and Milad an-Nabi.

TIME: GMT.

¹LOCATION, SIZE, AND EXTENT

Located on the west coast of Africa, The Gambia has an area of 11,300 sq km (4,363 sq mi), extending 338 km (210 mi) E-W and 47 km (29 mi) N-s. Comparatively, the area occupied by The Gambia is slightly less than twice the size of the state of Delaware. Bounded on the N, E, and s by Senegal (with which it is joined in the Confederation of Senegambia) and on the w by the Atlantic Ocean, The Gambia has a total boundary length of 820 km (510 mi), of which 80 km (50 mi) is coastline. The Gambia's capital city, Banjul, is located on the Atlantic coast.

²TOPOGRAPHY

The Gambia River, the country's major waterway, rises in Guinea and follows a twisting path for about 1,600 km (1,000 mi) to the sea. In its last 470 km (292 mi), the river flows through the Republic of The Gambia, narrowing to a width of 5 km (3 mi) at Banjul; during the dry season, tidal saltwater intrudes as far as 250 km (155 mi) upstream. Brown mangrove swamps line both sides of the river for the first 145 km (90 mi) from the sea; the mangroves then give way to more open country and, in places, to red ironstone cliffs. The land on either side of the river is generally open savanna with wooded areas along the drainage channels. Elevation reaches a maximum of 73 m (240 ft).

³CLIMATE

The Gambia has a subtropical climate with distinct cool and hot seasons. From November to mid-May there is uninterrupted dry weather, with temperatures as low as 16°C (61°F) in Banjul and surrounding areas. Hot, humid weather predominates the rest of the year, with a rainy season from June to October; during this period, temperatures may rise as high as 43°C (109°F) but are usually lower near the sea. Mean temperatures range from 23°C (73°F)

in January to 27°C (81°F) in June along the coast, and from 24° C (75°F) in January to 32°C (90°F) in May inland. The average annual rainfall ranges from 92 cm (36 in) in the interior to 145 cm (57 in) along the coast.

⁴FLORA AND FAUNA

The countryside contains many flowers, including yellow cassias and scarlet combretum. The tropical shrub area contains bougain-villea, oleander, and a dozen varieties of hibiscus. Distinctive fauna includes several varieties of monkeys. As of 2002, there were at least 117 species of mammals, 154 species of birds, and over 900 species of plants throughout the country.

⁵ENVIRONMENT

The Gambia's environmental concerns include deforestation, desertification, and water pollution. Deforestation is the most serious problem, with slash-and-burn agriculture the principal cause. In the 1950s, 34,000 hectares (84,000 acres) were set aside as forest parks, but by 1972, 11% of these reserves had been totally cleared. During 1981–85, deforestation averaged 2,000 hectares (5,000 acres) per year. Reforestation programs have been set in place, so that from 1990–2000, reforestation took place at a rate of about 1% per year. In 2000, 48% of the total land area was forested.

A 30% decrease in rainfall over the last 30 years has increased the rate of desertification for The Gambia's agricultural lands. Water pollution is a significant problem due to lack of adequate sanitation facilities. Impure water is responsible for life-threatening diseases that contribute to high infant mortality rates. The Gambia has 3 cu km of renewable water resources with 91% used for farming activity. Only about 53% of the people in rural areas have pure drinking water.

As of 2003, only 2.3% of the total land area was protected. Baobolon Wetland Reserve is a Ramsar wetland site. The Gambia's wildlife has been threatened by changes in habitat and poaching. According to a 2006 report issued by the International Union for Conservation of Nature and Natural Resources (IUCN), the number of threatened species included 3 types of mammals, 2 species of birds, 1 type of reptile, 11 species of fish, and 4 species of plants. Threatened species include the African slender-snouted crocodile and the West African manatee.

⁶POPULATION

The population of The Gambia in 2005 was estimated by the United Nations (UN) at 1,595,000, which placed it at number 144 in population among the 193 nations of the world. In 2005, approximately 3% of the population was over 65 years of age, with another 45% of the population under 15 years of age. There were 98 males for every 100 females in the country. According to the UN, the annual population rate of change for 2005–2010 was expected to be 2.8%, a rate the government viewed as too high. A National Policy for the Advancement of Gambian Women, established in 1994, provides services aimed at lowering the fertility rate, which was about five births per woman. The projected population for the year 2025 was 2,625,000. The population density was 141 per sq km (366 per sq mi). The majority of the population lives near the Atlantic coast with the interior of the country sparsely populated.

The UN estimated that 26% of the population lived in urban areas in 2005, and that urban areas were growing at an annual rate of 2.66%. The capital city, Banjul (formerly Bathurst), had a population of 372,000 in that year.

⁷MIGRATION

Each year, some 20,000–30,000 migrants from Senegal, Mali, and Guinea come to The Gambia to help harvest the groundnut crop. Gambians, in turn, move freely over national borders, which are poorly marked and difficult to police in West Africa. The Gambia also has an open-door policy for professionals, so it is used as a gateway to Europe and the Unites States.

In 2000 there were 185,000 migrants living in The Gambia. The migrants' stock made up approximately 14% of the population. By the end of 2004 there were 7,343 refugees and 602 asylum seekers, mainly from Senegal, in The Gambia. In addition, in 2004 over 500 Gambians sought asylum in Austria, Spain, the United Kingdom, and the United States. In 2005 the net migration rate was estimated as 1.27 migrants per 1,000 population, down from 13.3 per 1,000 in 1990.

⁸ETHNIC GROUPS

Africans comprise 99% of the population in The Gambia. The Mandinka (Malinké), who make up an estimated 42% of the African population, came to The Gambia by the 13th century. The Fula account for about 18% of the population and live predominately in the eastern part of the country; other major African groups include the Wolof (16%), Jola (10%), Serahuli (9%), and others (4%).

Only 1% of the population is non-African, including Syrians, Lebanese, and British.

⁹LANGUAGES

English is the official language, but there are 21 distinct languages spoken. The principal vernaculars are Wolof, Fula, and Mandinka, the latter spoken by the Mandingo.

¹⁰ RELIGIONS

Islam, which was introduced in the 12th century, is followed by about 90%. The main Muslim branches are Tijaniyah, Qadiriyah, Muridiyah, and Ahmadiyah. About 9% of the population are Christians, mostly Roman Catholics; they live primarily in the Banjul area. Protestant denominations include Anglicans, Methodists, Baptists, Seventh-Day Adventists, and Jehovah's Witnesses, along with other small evangelical groups. About 1% of Gambians practice traditional indigenous religions. In some areas, practices of animism are blended with Christianity or Islam. There is a small group of Baha'is.

The constitution provides for freedom of religion and this right is generally respected in practice. Certain Muslim and Christian holidays are officially observed. Both Biblical and Koranic studies are offered in public and private schools; participation is voluntary.

¹¹TRANSPORTATION

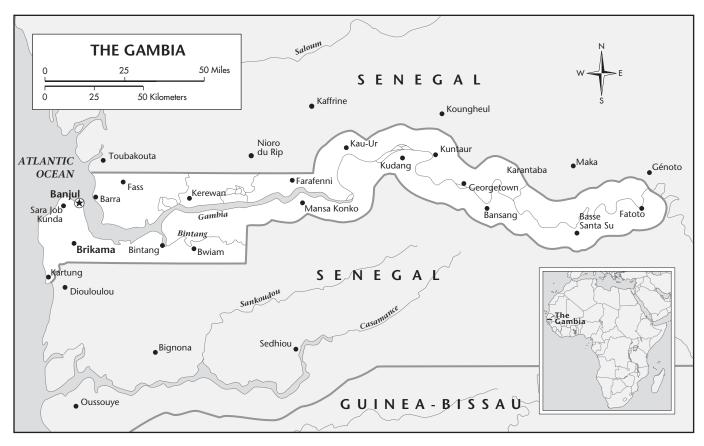
The Gambia River not only provides important internal transport but is also an international commercial link. Oceangoing vessels can travel 240 km (150 mi) upstream. In 2004 there were 390 km (243 mi) of total waterways. Banjul, the principal port, receives about 300 ships annually. Ferries operate across the river and between Banjul and Barra.

With the construction of major all-weather roads on both sides of the Gambia River, the waterway has become less significant for passenger traffic. As of 2002, there were 2,700 km (1,678 mi) of roads, including 956 km (594 mi) of paved roads. There were 106,600 passenger cars and 142,300 commercial vehicles were in use. The Gambia has no railroads. In 2005, Gambia's merchant marine totaled four vessels of 1,000 GRT or more, with 30,976 GRT. There is an international airport (the country's only one) at Yundum, 26 km (16 mi) from Banjul. Air Gambia, 60% state owned, acts as an agent only. Foreign air carriers provide international service.

¹²HISTORY

Archeological evidence in the form of stone axes and broken pottery points to the existence of early habitation in the Gambia River region around 2000 BC. In 470 BC, Carthaginian sailors visited the River Gambia. Hannon the Carthaginian referred to The Gambia in his writings, making The Gambia known to the outside world. In AD 300, West African trading networks expanded as early empires established trading networks for peoples living in the Gambia River area. Later kingdoms of the Foni, Kombo, Sine-Salom and Fulladou in The Gambia became trading partners of West Africa's great empires. Islam reached the Ghana Empire in the early 8th century, following the Arab conquest of North Africa.

Around AD 750, at Wassu, a large concentration of stone pillars was placed on the north bank of the River Gambia, the largest of



LOCATION: 13°10′ to 13°35′36″ n; 13°43′5″ to 16°49′31″ w. BOUNDARY LENGTHS: Senegal, 756 kilometers (470 miles); Atlantic coastline, 71 kilometers (44 miles).

TERRITORIAL SEA LIMIT: 12 miles.

which weigh about ten tons and stand about eight and a half feet above the ground. The stones likely mark the burial sites of kings and chiefs similar to burial grounds of royalty in the Ghana Empire. In the 11th century, Islamic leaders (Karamos) were buried like this, making some of the circles holy places.

Eastern Gambia was part of the great West African empires that flourished for a millennium beginning with Ghana after AD 300. The relative political stability guaranteed by the empires permitted trade and movement of peoples throughout the region. Powerful kingdoms organized as families and clans of Wolof, Mandingo, and Fulbe (Fulani) peoples formed larger social and political units. Small groups of Mandingos had settled in The Gambia by the 12th or 13th century, and a Mali-based Mandingo empire was dominant in the 13th and 14th centuries.

Portuguese sailors discovered the Gambia River in 1455; its navigability made it uniquely important for European traders seeking to penetrate the interior. In 1587, English merchants began to trade in the area. The Royal African Company acquired a charter in 1678 and established a fort on James Island, a small island in the river estuary. In 1765, the forts and settlements in The Gambia were placed under the control of the crown, and for the next 18 years The Gambia formed part of the British colony of Senegambia, with headquarters at Saint-Louis. In 1783, the greater part of Senegambia was handed back to France; The Gambia section ceased to be a British colony and was returned to the Royal African Company.

In 1816, Capt. Alexander Grant entered into a treaty with the chief of Kombo for the cession of Banjul Island. He renamed it St. Mary's Island and established on it a settlement that he called Bathurst (now Banjul). In 1821, the British settlements in The Gambia were placed under the administration of the government of Sierra Leone. This arrangement continued until 1888, except for the period 1843–66, when The Gambia had its own colonial administration. In 1888, The Gambia again became a separate colony. Its boundaries were defined following an agreement with France in 1889.

After 1888, The Gambia was administered by a governor assisted by an Executive Council and a Legislative Council. In 1902, St. Mary's Island was established as a crown colony, while the rest of the territory became a protectorate. In 1960, universal adult suffrage was introduced in the protectorate, and a 34-member House of Representatives replaced the Legislative Council. The office of prime minister was created in 1962, and the Executive Council was reconstituted to include the governor as chairman, the prime minister, and eight other ministers. Dr. (later Sir) Dawda Kairaba Jawara, the leader of the Progressive People's Party (PPP), became the first prime minister. The Gambia attained full internal self-government on 4 October 1963, with Jawara as prime minister. An independence constitution, which came into force in February 1965, established The Gambia as a constitutional monarchy within the Commonwealth.

On 23 April 1970, after a referendum, The Gambia became a republic with Jawara as the first president. He and the ruling PPP

remained in power into the 1980s, weathering an attempted left-wing coup and paramilitary rebellion in July 1981, which was quashed by Senegalese troops under a mutual defense pact signed in 1965. An estimated 500–800 people died in the uprising, and there was much property damage. In February 1982, the Confederation of Senegambia was formally constituted. Jawara was reelected to a new term as president that May, receiving 72.4% of the vote. He was reelected in March 1987, defeating two opponents with 59.2% of the vote, and again in April, 1992. He gained 59% of the vote to 22% for Sheriff Mustapha Dibba, his nearest of four rivals. His PPP was also returned to legislative power but with a reduced majority. It fell from 31 to 25 of the elected seats, in the 36-seat House of Representatives.

In March 1992 Jawara accused Libya of arming a force led by Samba Samyang, the leader of the 1981 coup attempt. Libya denied involvement. He also made similar accusations against Libya and Burkina Faso in 1988. In May 1992 Jawara announced an amnesty for most members of the Movement for Justice in Africa (MOJA) which had been linked to the failed 1981 coup. And in April 1993, two of MOJA's leaders returned from exile to organize as a political party.

Jawara was expected to retire in midterm, but on 22 July 1994 he was overthrown in a bloodless military coup led by Lt. Yahya Jammeh, who had studied in the United States and held an honorary post in the Alabama National Guard. President Jawara took shelter in an American warship which, at the time, had been on a courtesy call. The junta of junior officers and a few civilians suspended the constitution, banned all political activity, detained its superior officers, and placed ministers of the former government under house arrest. The European Union and the United States suspended aid and pressed for a quick return to civilian rule. In 1995, Vice President Sana Sebally attempted another coup, ostensibly to return civilian rule, but it failed. Isolated from the west, Jammeh sought diplomatic ties with other marginalized nations. In 1994, he established relations with Libya and, in 1995, he did so with Taiwan (incurring China's wrath and a break in relations). Economic accords were signed with Cuba as well as Iran.

On 26 September 1996, presidential elections were held in which Jammeh won 55.76% of the vote. Ousainou Darboe took 35.8% and Amath Bah won 5.8%. Three former contenders, the PPP, The Gambia People's Party and the National Convention Party, blamed for The Gambia's problems, were barred from competing. Two days later, Jammeh dissolved the Armed Forces Provisional Ruling Council, which he had formed upon taking power in 1994, and called for legislative elections in January 1997. The Alliance for Patriotic Reorientation and Construction won 32 of 45 contested seats (4 of the body's 49 are appointive). The elections were considered to have been relatively fair, although opposition candidates were harassed and there was almost no media exposure of any but the ruling party.

In 1998, tourism, the most important source of foreign currency, had risen to near precoup levels as Jammeh suppressed grumbling in the army, reestablished stability, and allowed some democratic reforms to move ahead. In February 1998, Jammeh made his first official visit to France. He signed a technical, cultural and scientific accord in Paris designed to reinforce Franco-Gambian cooperation. In 1999, Jammeh raised The Gambia's international profile by mediating between Casamance rebels and the Sen-

egalese government. The ADB, OPEC, and the Islamic Bank approved a round of loans and credits for building and equipping schools and hospitals, and the IMF agreed to a second annual loan worth \$11.8 million under the ESAF.

However, in March 2000 the government was reeling from accusations of embezzlement of some \$2–\$3 million of Nigerian oil aid, the siphoning off of millions of dollars of a Taiwanese loan, and money laundering in connection with the privately held peanut processing and marketing company, Gambian Groundnut Corporation (GGC). The government stepped up security measures and controls over the private media, which it justified on the grounds of an alleged coup attempt on 15 January 2000. The coup may have been stage-managed as a pretext for increased security measures. In mid-April, student protests ended with the deaths of 14 people. Local elections, scheduled for November 2000 were repeatedly postponed.

The 18 October 2001 presidential elections were conducted amidst charges of fraud, and thousands of Diola—members of Jammeh's ethnic group living across the border in Senegal—reportedly helped reelect Jammeh who took 52.96% of the vote. Ousainou Darboe of the United Democratic Party (UDP), who had formed a coalition with the People's Progressive Party (PPP) and with The Gambia People's Party (GPP) of Hassan Musa Camara, came in second. Despite his allegations of voting and identity card fraud, Darboe conceded defeat. The EU, the Commonwealth, the United Kingdom, the UN, and Transparency International observers said they were relatively satisfied with the conduct of the election.

In 1999, the HIV/AIDS adult prevalence rate was estimated to be below 2%, one of the lowest rates in sub-Saharan Africa. The 2002 UN Human Development Report ranked The Gambia 160th out of 173 countries on the basis of real GDP per capita, adult literacy, and life expectancy. In February 2004, government announced the discovery of large oil deposits, raising expectations of better economic times in The Gambia.

Freedom of expression was under severe strain as shown in December 2004 when a new press law imposed jail terms for sedition and libel. A few days later, newspaper editor and outspoken critic of the law Deyda Hydara was shot and killed. In March 2005, over 30 senior officials were arrested on suspicion of corruption.

¹³GOVERNMENT

Under the republican constitution of 24 April 1970, as amended, the president, popularly elected for a five-year term, was the head of state. Presidential powers included designating a vice president, who exercised the functions of a prime minister, and appointing cabinet members. The House of Representatives had 36 members elected by universal adult suffrage (at age 18), five chiefs elected by the Chiefs in Assembly, and eight appointed nonvoting members; the attorney general was also a member ex officio.

The military junta suspended the constitution on 22 July 1994, but following presidential elections two years later, a unicameral National Assembly was instituted, consisting of 49 members, four of whom were appointed by the president with the remainder standing for election. As of 2005, the Assembly consisted of 53 members, 48 of which were popularly elected, and five of which were appointed by the president. They serve a five-year term. Presidential elections were due October 2006 and legislative elections

in January 2007. In late 2005, the five main opposition parties resolved to form the National Alliance for Development and Democracy (NADD). NADD is envisage as the single platform that would help the opposition overcome its differences and capture power from the ruling APRC. Its plans include the Save The Gambia Democracy Project (STGDP), by which NADD hoped to mobilize resources from home as well as from abroad to lay new institutional foundations for democracy in The Gambia.

¹⁴POLITICAL PARTIES

The first Gambian political party, the Democratic Party, was formed in 1951 by Rev. John C. Faye. The Muslim Congress Party (CP) and the United Party (UP), led by Pierre S. N'Jie, were formed in 1952. The People's Progressive Party (PPP), under the leadership of Dawda Kairaba Jawara, was formed in 1958 and has governed the country since independence. The CP and the PPP merged in 1968. Two other parties were formed to compete in the 1977 elections, the National Liberation Party and the National Convention Party (NCP). In the elections of May 1982, the PPP won 27 seats (the same as in 1977), the NCP 3, and independents 5; in March 1987, the PPP won 31 seats and the NCP 5; and in April, 1992, PPP won 25 seats and the NCP 6. Other parties included The Gambia People's Party (GPP), the People's Democratic Organization for Independence and Socialism (PDOIS), the Gambian People's Democratic Party (PDP), and the Movement for Justice in Africa (MOJA).

After the 1994 coup political parties were barred. The ban was lifted in August 1996, but three precoup parties, the People's Progressive Party, The Gambia People's Party, and the National Convention Party remained proscribed. An independent electoral commission lifted the ban on these parties in August 2001. Elections for the House of Assembly were held on 2 January 1997 with members installed on 16 January 1997. Jammeh's Alliance for Patriotic Reorientation and Construction took 33 of 45 contested seats, the United Democratic Party took 7 seats, the National Reconciliation Party 2 seats, the PDOIS 1 seat, and independents 2 seats.

Members of opposition parties were harassed during Jammeh's annual tour in 1999 when he lashed out at them as a "gang of alcoholics." His own party weathered rough seas in early 2000 as its secretary-general, Phodey Makalo, disappeared with most of its funds. The July 22 Movement, which served Jammeh as a militia and political vehicle to launch his campaign, was reintegrated into the APRC.

Parliamentary elections were held on 17 January 2002 giving the APRC 45 of 53 seats. The PDOIS took three seats. Citing elections bias on the part of the Independent Electoral Commission (IEC), the main challenger to the APRC, the United Democratic Party boycotted the elections. APRC candidates ran unopposed in 33 of 48 constituencies. Former head of state Sir Dawda Jawara returned from exile in September 2002 upon condition that he resign from his party.

Presidential elections were due in October 2006; new political alliances were in formation. In early 2006 Nigeria's President Olusegun Obasanjo, acting in his capacity as Chairman of the Commonwealth, visited Banjul in an effort to reconcile government and opposition politicians. The result was a Memorandum of Understanding in which the ruling APRC and NADD, or Na-

tional Alliance for Democracy and Development pledged to forget the past and to work to create a level playing field for the 2006 elections. If implemented faithfully, the accord could expand opportunities for opposition parties, such as the National Alliance for Democracy and Development that had suffered from government control of the print as well as electronic media.

¹⁵LOCAL GOVERNMENT

There are five administrative divisions, each with a council, the majority of whose members are elected. The divisions—Central River, Lower River, North Bank, Upper River, and Western—are subdivided into 35 districts administered by chiefs with the help of village mayors and councilors. Banjul has a city council.

¹⁶JUDICIAL SYSTEM

The judicial system is based on a composite of English common law, Koranic law, and customary law. It accepts compulsory ICJ jurisdiction with reservations, and includes subsidiary legislative instruments enacted locally. The constitution provides for an independent judiciary, and although the courts are not totally free from influence of the executive branch, they have demonstrated their independence on occasion.

The Supreme Court, presided over by a chief justice, has both civil and criminal jurisdiction. Formerly, appeals from any decision of the Supreme Court went before the Court of Appeals, whose judgments could be taken to the UK Privy Council. The January 1997 constitution provided for a reconfiguration of the courts with the Supreme Court replacing the Privy Council.

Muslim courts apply Shariah law in certain cases involving Muslim citizens, and in traditional matters, chiefs rule on customary law and local affairs. District tribunals serve as appeals courts in cases of tribal law and custom. Cases of first instance in criminal and civil matters are handled by administrative officers who function as magistrates in courts located in each of the five administrative regions and Banjul.

¹⁷ARMED FORCES

The Gambia's armed forces had 800 members in 2005, all of whom comprised the Gambian National Army, which was made up of two infantry battalions, one engineer squadron and a company of the Presidential Guard. The 70-member naval arm had three coastal patrol boats. The Gambia provided observers to five other African nations. The defense budget in 2005 totaled \$2.3 million.

¹⁸INTERNATIONAL COOPERATION

The Gambia was admitted to the United Nations on 21 September 1965 and is a member of ECA and all the nonregional specialized agencies except IAEA. It also belongs to the WTO, the African Development Bank, the ACP Group, the Commonwealth of Nations, the Organization of the Islamic Conference (OIC), ECOW-AS, G-77, the Community of Sahel and Saharan States (CENS-AD), the New Partnership for Africa's Development (NEPAD), and the African Union. The government is participating in efforts to establish a West African Monetary Zone (WAMZ) that would include The Gambia, Ghana, Guinea, Liberia, Nigeria, and Sierra

Leone. The union, has been scheduled to come on-stream in January 2003, but has been rescheduled for December 2009.

An agreement of confederation with Senegal, signed on 17 December 1981 and effective 1 February 1982, called for integration of the security services and armed forces of the two countries under the name Senegambia. The presidents of Senegal and The Gambia became president and vice president of Senegambia, respectively. The confederation was dissolved in 1989. The Gambia has played an active role in ECOWAS efforts to resolve the civil wars in Liberia and Sierra Leone. The country contributed troops to cease-fire monitoring groups in 1990 (ECOMOG) and in 2003 (ECOMIL). The Gambia has also supported UN operations and missions in Ethiopia and Eritrea (est. 2000), Burundi (2004), and Côte d'Ivoire (2004). The Gambia is a part of the Nonaligned Movement and participates in the Organization for the Prohibition of Chemical Weapons.

In environmental cooperation, The Gambia is part of the Basel Convention, the Convention on Biological Diversity, Ramsar, CITES, the Kyoto Protocol, the Montréal Protocol, MARPOL, the Nuclear Test Ban Treaty, and the UN Conventions on the Law of the Sea, Climate Change, and Desertification.

¹⁹ECONOMY

The Gambia's light sandy soil is well suited to the cultivation of groundnuts, which is the country's principal agricultural export. About 75% of the population is engaged in crop production and livestock raising. However, groundnut production has fallen in recent years, and in 1990, tourism overtook groundnut exports as the nation's number one export earner. Significant export revenues are earned from fishing and reexport trade.

The military's takeover of the country in 1994 resulted in a loss of \$50 million in aid from the West, equal to about 10% of national income. In addition, tourism declined dramatically; and Senegal, which surrounds The Gambia on three sides, closed the borders because of smuggling. As a result of the 1994 CFA franc devaluation, The Gambia's goods were no longer competitive in the reexport trade. During the late 1990s, the tourism industry rebounded, as did trade. Tourism declined in 2000, but record crops supported healthy economic growth in 2001. Tourism in 2002 accounted for 10–15% of GDP.

Average annual growth of GDP was at 2.7% for 1988 to 1998, but GDP growth was 5.7% in 2001. The GDP growth rate in 2005 was estimated at 7.1%. Corruption remains an ongoing problem, and the pace of privatization was slow in 2006. The inflation rate stood at 8.8% in 2005. Unemployment and underemployment rates remained extremely high.

²⁰INCOME

The US Central Intelligence Agency (CIA) reports that in 2005 The Gambia's gross domestic product (GDP) was estimated at \$3.1 billion. The CIA defines GDP as the value of all final goods and services produced within a nation in a given year and computed on the basis of purchasing power parity (PPP) rather than value as measured on the basis of the rate of exchange based on current dollars. The per capita GDP was estimated at \$1,900. The annual growth rate of GDP was estimated at 7.1%. The average inflation

rate in 2005 was 8.8%. It was estimated that agriculture accounted for 35.5% of GDP, industry 12.2%, and services 52.3%.

According to the World Bank, in 2003 remittances from citizens working abroad totaled \$40 million or about \$28 per capita and accounted for approximately 10.9% of GDP. Foreign aid receipts amounted to \$60 million or about \$42 per capita and accounted for approximately 16.2% of the gross national income (GNI).

The World Bank reports that in 2003 household consumption in Gambia, The totaled \$293 million or about \$206 per capita based on a GDP of \$366.0 million, measured in current dollars rather than PPP. Household consumption includes expenditures of individuals, households, and nongovernmental organizations on goods and services, excluding purchases of dwellings. It was estimated that for the period 1990 to 2003 household consumption grew at an average annual rate of 3.8%. It was estimated that in 1998 about 57.6% of the population had incomes below the poverty line.

²¹LABOR

In 2002, Gambia's workforce numbered about 300,000. Approximately 75% of workers were engaged in agriculture, with industry, commerce and services accounting for 19% of the labor force. The government provided jobs to 6% of the workforce in 2002. There was no unemployment data available.

The Labor Act of 1990 allows all workers (except civil servants, police, and military personnel) to form associations and trade unions. Approximately 10% of the workforce is unionized, which is about 30,000 workers. Strikes are permitted with 14 days' notice (21 days for essential services) to the Commissioner of Labor. Collective bargaining occurs even though unions are small and fragmented. Minimum wages and hours of employment are set by six joint industrial councils (commerce, artisans, transport, the port industry, agriculture, and fisheries), but only 20% of the labor force is covered by minimum wage legislation. The minimum wage was \$.66 per day in 2002. Most Gambians pool their resources within extended families in order to meet their basic needs. The statutory working age is 18, but because of limited opportunities for secondary schooling, most children begin working at age 14.

²²AGRICULTURE

The soil is mostly poor and sandy, except in the riverine swamps. On upland soils the main food crops, besides groundnuts, are millet, manioc, corn, and beans. Most landholdings range between five and nine hectares (12 and 22 acres). Agriculture supports about 80% of the active population, and contributed about 30% of GDP in 2003. Irregular and inadequate rainfall has adversely affected crop production in recent years.

The principal cash crop is groundnuts, grown on some 111,000 hectares (275,000 acres). Production totaled 73,000 tons in 2004. That year, the paddy rice crop was estimated at 22,000 tons. Other food crops in 2004 included an estimated 25,000 tons of corn and 90,000 tons of millet. Mangos, bananas, oranges, pawpaws, and limes are grown mainly in the Western Division. Oil palms provide oil for local consumption and kernels for export; palm oil production was estimated at 2,500 tons in 2004, and kernels at 2,000 tons.

²³ANIMAL HUSBANDRY

The livestock population in 2005 was estimated at 330,000 head of cattle, 270,000 goats, 148,000 sheep, and 19,000 hogs. Total production of meat in 2005 was 6,845 tons; cow's milk, 7,700 tons; and eggs, 748 tons.

²⁴FISHING

In 2003, the catch was 36,864 tons, as compared with 4,100 tons in 1967. Bonga shad accounted for about 60% of the 2003 catch. Exports of fish products amounted to \$1.1 million in 2002. A 1982 agreement with Senegal allows nationals of each country to operate fishing companies in the other's waters.

²⁵FORESTRY

Portions of The Gambia are covered by mangrove forest, open woodland, or savanna with woodland or bush. Wood resources are used for fuel (84%), poles, and rural housing construction. Roundwood removals were estimated at 750,000 cu m (26 million cu ft) in 2004.

²⁶MINING

The mineral industry was a minor component of Gambia's economy. Clays for bricks, laterite, silica sand, cockleshell, and sand and gravel were exploited for domestic construction needs. Production of silica sand was estimated at 1,530,000 metric tons in 2004, down slightly from 1,534,000 metric tons in 2003. The Gambia had significant glass and quartz sand deposits, and resources of ilmenite, rutile, tin, and zircon. The government has encouraged exploration for gold. Large deposits of ilmenite were discovered along the coast in 1953, and were exploited by UK interests from 1956 to 1959. A new mineral and mining act was being developed.

²⁷ENERGY AND POWER

In February 2004, the government announced the discovery of large oil deposits. The country must import all of the fossil fuels it consumes. In 2002, consumption and imports of refined petroleum products each came to 1,980 barrels per day. There were no known imports or consumption of natural gas products or coal. All electric power is produced at thermal stations. Installed capacity in 2002 totaled 29,000 kW, with electricity output at 135 million kWh in that year. Electric power consumption that same year came to 126 million kWh.

²⁸INDUSTRY

There is little industry in The Gambia. Industries include ground-nut processing, fish processing, the processing of hides, building and repair of river craft, village handicrafts, and clothing manufacture. There are candle factories, oil mills, a soft drink factory, a distillery, a shoe factory and a soap and detergent plant. Although the government provides incentives for industrial development, progress on that front has been slow. In February 2004, the government announced the discovery of large oil deposits. The Gambia produces industrial minerals for local consumption. Privatization has been slow, except in the tourism and banking sectors. The largest industrial complex in the country, the Gambia Groundnut Company, formerly owned by the Alimenta group based in Switzerland, was taken over by the government in 1999. This led to

a protracted legal battle and out-of-court settlement, after which the parties agreed to a compensation plan. The government subsequently re-privatized the company.

²⁹SCIENCE AND TECHNOLOGY

The United Kingdom's Medical Research Council operates a field station (of its Dunn Nutrition Unit Laboratory in Cambridge) at Keneba, West Kiang, and a research laboratory on tropical diseases at Fajara, near Banjul. Gambia College, founded in 1978, has schools of agriculture, nursing and midwifery, and public health. The Gambia Ornithological Society, founded in 1974, is devoted to bird watching.

³⁰DOMESTIC TRADE

The marketing of the groundnut crop for export is handled by the Gambia Produce Marketing Board. About 75% of the population is employed in subsistence farming. Manufacturing is primarily based on agriculture and serves a domestic market. Cooperative banking and marketing unions finance the activities of a network of cooperatives in the groundnut-growing areas. Reexportation of goods through the port of Banjul is a major contributing factor to the economy. Normal business hours are from 8 AM to 4 PM, Monday through Thursday, and 8 AM to 12:30 PM on Friday. Banking hours are from 8 AM to 1 PM, Monday through Thursday, and from 8 to 11 AM on Friday. Shopping takes place between the hours of 9:30 AM and noon, and 2:30 to 6 PM, Monday through Friday, and from 9 AM to noon on Saturday.

³¹FOREIGN TRADE

Peanut products are by far The Gambia's leading export. However, peanut exports were depressed in the early 1980s, first by drought and then by low world prices. Other exports include fish, cotton lint, and palm kernels. The leading imports are food, manufactured goods, raw materials, fuel, machinery, and transport equipment.

In 2004, The Gambia's primary export partners were: India (23.7%), the United Kingdom (15.2%), France (14.2%), Germany (9.6%), Italy (8.3%), Thailand (5.9%), and Malaysia (4.1%). The

(In millions of US dollars)				
Country	Exports	Imports	Balance	
World	16.2	189.4	-173.2	
Senegal	6.4	5.2	1.3	
Guinea-Bissau	1.9		1.	
Belgium	1.7	6.6	-4.	
Germany	1.4	42.5	-41.	
South Africa	1.4		1.4	
United Kingdom	1.1	14.5	-13.	
Netherlands	0.4	11.8	-11.4	
Spain	0.4	3.7	-3.	
United States	0.3	7.6	-7.	
Cameroon	0.3	1.4	-1.	

 ${\color{red} \textbf{SOURCE:}}~2003~International~Trade~Statistics~Yearbook,~\text{New York:}~\text{United Nations,}~2004.$

primary import partners in 2004 were: China (23.7%), Senegal (11.6%), Brazil (5.9%), the United Kingdom (5.5%), the Netherlands (4.5%), and the United States (4.4%).

³²BALANCE OF PAYMENTS

In 2005, the value of The Gambia's exports was estimated at \$140.3 million, and imports were valued at \$197 million. The current-account balance was estimated at -\$20.54 million. In 2005, The Gambia had \$81.55 million in reserves of foreign exchange and gold. The external debt burden was estimated at \$628.8 million in 2003.

³³BANKING AND SECURITIES

The Central Bank of Gambia (CBG), the bank of issue, was established in 1971. The largest commercial bank is Standard Chartered Bank Gambia, which is incorporated locally, with branches in Banjul, Bakav, Serrekunda, and Basse. The government no longer has an equity interest in the bank, in which the parent company holds 75% and Gambian shareholders 25%. The Gambia Commercial and Development Bank (GCDB) was wholly owned by the government but now has been sold to private interests, and the other commercial bank, the International Bank for Commerce and Industry (BICI), is, as of 1997, also privately owned.

The International Monetary Fund reports that in 2001, currency and demand deposits—an aggregate commonly known as M1—were equal to \$72.5 million. In that same year, M2—an aggregate equal to M1 plus savings deposits, small time deposits, and money market mutual funds—was \$151.9 million.

³⁴INSURANCE

Among the insurance companies listed as doing business in The Gambia as of 1995 were the Gambia National Insurance Co., the Great Alliance Insurance Co., and the Senegambia Insurance Co.

³⁵PUBLIC FINANCE

The fiscal year extends from 1 July to 30 June. In the 1980s, expansionary fiscal policies exacerbated a weakening economy; by 1985, the budget deficit reached 30% of GDP. An economic recovery program was initiated to reduce public expenditures, diversify the agricultural sector, and privatize the parastatal sector. This step preceded the 1988 agreement with the IMF for a structural adjustment program which helped the economy grow at an annual rate of 4% between 1990 and 1993.

The US Central Intelligence Agency (CIA) estimated that in 2005 The Gambia's central government took in revenues of approximately \$46.63 million and had expenditures of \$62.6 million. Revenues minus expenditures totaled approximately -\$16.03 million. Total external debt was \$628.8 million.

³⁶TAXATION

Direct taxes provide only a small proportion of revenues, the greater proportion being derived from customs and excise duties and from foreign loans and grants-in-aid. Individuals are taxed on the basis of a graduated scale; companies are taxed at a flat rate on undistributed profits. The government revised the income tax system in March 1988 and enacted new sales taxes in April 1988

(In millions of US dollars)		
Current Account		-23.0
Balance on goods	-87.5	
Imports	-207.1	
Exports	119.6	
Balance on services	34.7	
Balance on income	-7.6	
Current transfers	36.8	
Capital Account		5.
Financial Account		39.
Direct investment abroad		
Direct investment in The Gambia	12.0	
Portfolio investment assets		
Portfolio investment liabilities		
Financial derivatives		
Other investment assets	10.3	
Other investment liabilities	17.2	
Net Errors and Omissions		-14.
Reserves and Related Items		-7.4
() data not available or not significant.		
SOURCE: Balance of Payment Statistics Y International Monetary Fund, 2004.	Yearbook 2004, Washington,	DC:

to broaden the tax base, improve tax collection, and rationalize the tax system.

³⁷CUSTOMS AND DUTIES

Customs duties are assessed by CIF (cost, insurance, and freight) value, as is the 10% national sales tax, from which some imports are exempt. Some commodities may be subject to excise taxes.

³⁸FOREIGN INVESTMENT

Joint ventures have been encouraged in The Gambia, but with the stipulation that a portion of the profits must be reinvested. Under an ordinance passed in 1964, developing industries are exempt from profits tax for five years.

In 2002 the government embarked on a new effort to attract foreign investment, called the Gateway Project, financed by a World Bank loan. The Gambia Investment Promotion and Free Zone Agency (GIPZA) was established, with the first free zone planned for Banjui Airport. Gambia's foreign investment regime is open door and nondiscriminatory, with foreign companies treated the same as local companies. Incentives for locating in the free zones include exemptions from taxes and customs duties, a ten-year tax holiday, and a reduced 10% corporate income tax rate for investments in the tourist sector. The government's priorities for foreign investment are agriculture, fisheries, tourism, light manufacture and assembly, energy, mineral exploration and exploitation, and telecommunications.

³⁹ECONOMIC DEVELOPMENT

Development goals have been focused on transport and communications improvements, increases in rice and groundnut yields, and production diversity.

The historical importance of Great Britain to The Gambia has declined, as Gambia has turned increasingly to the IDA and the European Development Fund, France, Germany, Switzerland,

Japan, and Arab donors for aid. When Western aid ceased after the 1994 military takeover, The Gambia turned to Taiwan, Libya, Cuba, Nigeria, and Iran for economic support.

In 1999, the EU intended to spend \$20 million on poverty alleviation, and the African Development Bank sponsored a \$1 million rehabilitation program for the fishing industry. In 2000, The Gambia was slated to receive \$91 million in debt relief under the International Monetary Fund (IMF)/World Bank Heavily Indebted Poor Countries (HIPC) initiative, intended to reduce poverty and stimulate economic growth. The IMF began a three-year \$27 million Poverty Reduction and Growth Facility (PRGF) Arrangement with The Gambia in 2002. As of January 2005, the World Bank had approved a total of 31 IDA credits for The Gambia for a total of approximately \$272.7 million. The government has directed spending to social sectors in recent years, including agriculture, education and health. A girls' scholarship program began in 2001 and was met with great success, enrolling girls from poor households in school.

⁴⁰SOCIAL DEVELOPMENT

A national pension and disability system covers employed persons in quasi-government institutions and in participating private companies. The retirement age is 55, with early retirement at 45. Worker's compensation laws have been in effect since 1940. Benefits include medical, surgical, hospital and nursing care, and medication. A special scheme exists for civil servants and the military. Agricultural workers and subsistence farmers are excluded from coverage.

Women play little part in the public life of this conservative Islamic country. Arranged marriages are common, and polygamy is practiced. Women face discrimination in education and employment. Inheritance rights, moreover, favor men. The painful and often life-threatening practice of female genital mutilation continues to be widespread and is opposed by organized women's rights groups. Domestic violence is widespread, and considered a family issue. Education for children is compulsory, in theory, but this provision is not enforced in practice. Child labor and trafficking children persists.

Human rights are improving but there are still significant problems in many areas. There were reports of arbitrary arrest, detention and torture. The court system remained inefficient and corrupt.

⁴¹HEALTH

The Gambia has hospitals in Banjul (Royal Victoria) and Bansang and a health clinic in Konbo, St. Mary. The country provided 62% of its people with safe water and 37% with adequate sanitation in 2000. Health conditions are poor: in 2005, average life expectancy was estimated at only 53.75. Nearly half of all children die by age five, primarily because of malaria and diarrheal diseases. Malaria, tuberculosis, trypanosomiasis, and schistosomiasis are widespread.

In 2005 the infant mortality was estimated at 73.07 deaths per 1,000 live births. The Gambia has a higher than average maternal mortality rate, with an estimated 1,100 maternal deaths during childbirth or pregnancy per 100,000 live births. Contraceptives were used by 12% of married women ages 15–49. As of 2004,

there were fewer than 4 physicians per 100,000 people. There were as few as 12 nurses per 100,000 population. Dentists and pharmacists were also scarce, numbering fewer than 1 per 200,000 people. Total health care expenditure was estimated at 3.7% of GDP.

Female genital mutilation is performed on nearly every woman in The Gambia. The government published a policy opposing female genital mutilation, but there had been no specific laws prohibiting it. The most recent immunization rates available for children under one year old were as follows: tuberculosis, 98%; diphtheria, pertussis, and tetanus, 90%; polio, 29%; and measles, 87%.

The HIV/AIDS prevalence was 1.20 per 100 adults in 2003. As of 2004, there were approximately 6,800 people living with HIV/AIDS in the country. There were an estimated 600 deaths from AIDS in 2003.

⁴²HOUSING

A Housing Finance Fund provides low-cost housing and related assistance. As of 2000, 80% of urban and 52% of rural dwellers had access to improved water sources. The government has been looking into the use of alternative building materials to cut housing expenses. In 2001, about 75% of building materials were imported.

⁴³EDUCATION

Primary school is free but not compulsory and, as of 2002, lasts for nine years. Secondary schooling covers six years in two stages of three years each. The academic year runs from September to July. Primary school enrollment in 2003 was estimated at about 79% of age-eligible students. The same year, secondary school enrollment was about 33% of age-eligible students; 39% for boys and 27% for girls. It is estimated that about 68% of all students complete their primary education. The student-to-teacher ratio for primary school was at about 38:1 in 2003; the ratio for secondary school was about 26:1. In 2003, about 21% of all secondary students were enrolled in private schools.

The University of The Gambia was established in 1999 with four faculties and Gambia College, which in turn has four schools (agriculture; science; education; and nursing, midwifery, and public health). The adult literacy rate for 2003 was estimated at about 40.1%, with 47.8% for men and 32.8% for women.

As of 2003, public expenditure on education was estimated at 2.8% of GDP, or 8.9% of total government expenditures.

⁴⁴LIBRARIES AND MUSEUMS

The Gambia National Library in Banjul contains 115,000 volumes; it serves as both a national archive and a public library. School libraries are organized through the National Library. Gambia College in Brikoma has a library of 23,000 volumes. The Yundum College Library at Banjul has 4,000 volumes, and the library of the Gambia Technical Training Institute has 3,880. Gambia Library and Information Services Association was formed in 1987. The Gambia National Museum, founded in 1982, is also in Banjul and features primarily archaeological and historical exhibits. The African Heritage Centre in Bakau serves as an art museum and gallery for local artists. The exhibits change as items are sold and new

ones are offered. Tanje Village Museum offers exhibits on natural history as well as glimpses of village culture.

⁴⁵MEDIA

In 2003, there were an estimated 28 mainline telephones for every 1,000 people; about 10,600 people were on a waiting list for telephone service installation. The same year, there were approximately 73 mobile phones in use for every 1,000 people.

In 2004, the government operated one radio station and one television station. There is one private satellite TV station available. There were four private radio stations broadcasting throughout the country. In 2003, there were an estimated 394 radios and 15 television sets for every 1,000 people. Also in 2003, there were 13.8 personal computers for every 1,000 people.

There is one daily newspaper, *The Daily Observer*, with a 2002 circulation of 2,000. Though nominally independent, there have been allegations that editorial content was swayed toward promotion of the Alliance for Patriotic Reorientation and Construction (APRC). Other newspapers include *The Gambia Daily*, which, in spite of its name, is actually published three mornings per week, by the Ministry of Information and Broadcasting; the *Foroyaa*, a weekly with a circulation of 1,500; *The Gambia News and Report*, another weekly, also with a circulation of 1,500; and *The Point*, published twice a week, with a 2002 circulation of 4,000.

The old and new constitutions provide for free expression, but the government is said to prohibit all dissenting political publication and broadcasting.

⁴⁶ORGANIZATIONS

The Gambia Chamber of Commerce and Industry represents many of the principal Gambian, British, and French firms. A network of cooperative societies functions within the ground-nut-growing region. The Association of Farmers, Educators and Traders represents about 70,000 individuals. There are some professional associations, such as the Gambia Nurses Association, the Gambia Medical and Dental Association, and the Gambia Teachers Union. The Gambia Women's Finance Association helps promote business ownership among women. Youth organizations in-

clude the Gambia Scout Association, Girl Guides, and branches of YMCA/YWCA. There are several sports organizations in the country, including active branches of the Special Olympics. There are national chapters of the Red Cross Society, Caritas, and Amnesty International.

⁴⁷TOURISM, TRAVEL, AND RECREATION

All visitors need a valid passport and visa. Vaccinations against yellow fever are required if traveling from an infected area. Tourism significantly increased during the 1990s; however, outside of Banjul, facilities are limited and very basic. Main attractions are the 19th-century architecture in Banjul and the ecotourism along the Gambia River. Popular sports are football (soccer) and wrestling.

In 2005, the US Department of State estimated the daily expenses for staying in Banjul from November through April at \$185. Outside the capital, travel costs were significantly less expensive, averaging \$20 per day.

⁴⁸FAMOUS GAMBIANS

The first prime minister of the independent Gambia and the first president of the republic until 1994 was Alhaji Sir Dawda Kairaba Jawara (b.1924). Col. Yahya A. J. J. Jammeh (b.1965) seized power from Jawara in a bloodless coup in 1994.

⁴⁹DEPENDENCIES

The Gambia has no territories or colonies.

⁵⁰BIBLIOGRAPHY

Dun and Bradstreet's Export Guide to The Gambia. Parsippany, N.J.: Dun and Bradstreet, 1999.

Ebron, Paulla A. *Performing Africa*. Princeton, N.J.: Princeton University Press, 2002.

Hughes, Arnold and Harry A. Gailey. *Historical Dictionary of The Gambia*. Rev. ed. Metuchen, N.J.: Scarecrow Press, 1999.

Zeilig, Leo and David Seddon. *A Political and Economic Dictionary of Africa*. Philadelphia: Routledge/Taylor and Francis, 2005.



GHANA

Republic of Ghana



CAPITAL: Accra

FLAG: The national flag is a tricolor of red, yellow, and green horizontal stripes, with a five-pointed black star in the center of the yellow stripe.

ANTHEM: Hail the Name of Ghana.

MONETARY UNIT: The cedi (ϕ) is a paper currency of 100 pesewas. There are coins of ½, 1, 2½, 5, 10, 20, and 50 pesewas and 1, 5, 10, 20, 50, and 100 cedis, and notes of 1, 2, 5, 10, 20, 50, 100, 200, 500, and 1,000 cedis. ϕ 1 = ϕ 1.27.42) as of 2005.

WEIGHTS AND MEASURES: The metric system is the legal standard.

HOLIDAYS: New Year's Day, 1 January; Anniversary of the Inauguration of the Fourth Republic, 7 January; Independence Day, 6 March; Labor Day, 1 May; Republic Day, 1 July; Christmas, 25 December; Boxing Day, 26 December. Movable religious holidays include Good Friday and Easter Monday.

TIME: GMT.

¹LOCATION, SIZE, AND EXTENT

Situated on the southern coast of the West African bulge, Ghana has an area of 238,540 sq km (92,100 sq mi), extending 458 km (284 mi) NNE–ssw and 297 km (184 mi) ESE–WNW. Bordered on the E by Togo, on the s by the Atlantic Ocean (Gulf of Guinea), on the w by Côte d'Ivoire, and on the NW and N by Burkina Faso, Ghana has a total boundary length of 2,633 km (1,635mi), of which 539 km (334 mi) is coastline. Comparatively, the area occupied by Ghana is slightly smaller than the state of Oregon. Ghana's capital city, Accra, is located on the Gulf of Guinea coast.

²TOPOGRAPHY

The coastline consists mostly of a low sandy shore behind which stretches the coastal plain, except in the west, where the forest comes down to the sea. The forest belt, which extends northward from the western coast about 320 km (200 mi) and eastward for a maximum of about 270 km (170 mi), is broken up into heavily wooded hills and steep ridges. North of the forest is undulating savanna drained by the Black Volta and White Volta rivers, which join and flow south to the sea through a narrow gap in the hills. Ghana's highest point is Mount Afadjato at 880 m (2,887 ft) in a range of hills on the eastern border.

Apart from the Volta, only the Pra and the Ankobra rivers permanently pierce the sand dunes, most of the other rivers terminating in brackish lagoons. There are no natural harbors. Lake Volta, formed by the impoundment of the Volta behind Akosombo Dam, is the world's largest manmade lake (8,485 sq km/3,276 sq mi).

³CLIMATE

The climate is tropical but relatively mild for the latitude. Climatic differences between various parts of the country are affected by the

sun's journey north or south of the equator and the corresponding position of the intertropical convergence zone, the boundary between the moist southwesterly winds and the dry northeasterly winds. Except in the north, there are two rainy seasons, from April through June and from September to November. Squalls occur in the north during March and April, followed by occasional rain until August and September, when the rainfall reaches its peak. Average temperatures range between 21–32°C (70–90°F), with relative humidity between 50% and 80%. Rainfall ranges from 83–220 cm (33–87 in) a year.

The harmattan, a dry desert wind, blows from the northeast from December to March, lowering the humidity and causing hot days and cool nights in the north; the effect of this wind is felt in the south during January. In most areas, temperatures are highest in March and lowest in August. Variation between day and night temperatures is relatively small, but greater in the north, especially in January, because of the harmattan. No temperature lower than 10°C (50° F) has ever been recorded in Ghana.

⁴FLORA AND FAUNA

Plants and animals are mainly those common to tropical regions, but because of human encroachment, Ghana has fewer large and wild mammals than in other parts of Africa. Most of the forest is in the south and in a strip along the border with Togo. Except for coastal scrub and grassland, the rest of Ghana is savanna. As of 2002, there were at least 222 species of mammals, 206 species of birds, and over 3,700 species of plants throughout the country.

⁵ENVIRONMENT

Slash-and-burn agriculture and overcultivation of cleared land have resulted in widespread soil erosion and exhaustion. Over-

grazing, heavy logging, overcutting of firewood, and mining have taken a toll on forests and woodland. About one-third of Ghana's land area is threatened by desertification. Industrial pollutants include arsenic from gold mining and noxious fumes from smelters. Water pollution results from a combination of industrial sources, agricultural chemicals, and inadequate waste treatment facilities.

The nation has 30 cu km of renewable water resource with 52% used for farming activity and 13% used for industrial purposes; about 93% of all urban dwellers and 68% of the rural population have access to pure water.

Ghana has five national parks and four other protected areas; there are six Ramsar wetland sites. In 2003, 5.6% of the country's total land area was protected. The ban on hunting in closed reserves is only sporadically enforced, and the nation's wildlife is threatened by poaching and habitat destruction. According to a 2006 report issued by the International Union for Conservation of Nature and Natural Resources (IUCN), the number of threatened species included 15 types of mammals, 8 species of birds, 2 types of reptiles, 10 species of amphibians, 8 species of fish, and 117 species of plants. Threatened species included the white-breasted guinea fowl, the hartebeest, Pel's flying squirrel, the black crowned crane, the red-capped monkey, and the great white shark.

⁶POPULATION

The population of Ghana in 2005 was estimated by the United Nations (UN) at 22,019,000, which placed it at number 49 in population among the 193 nations of the world. In 2005, approximately 3% of the population was over 65 years of age, with another 40% of the population under 15 years of age. There were 102 males for every 100 females in the country. According to the UN, the annual population rate of change for 2005–2010 was expected to be 2.3%, a rate the government viewed as too high. The government has become involved in programs aimed at slowing population growth, especially by educating adolescents about reproductive health. The projected population for the year 2025 was 32,846,000. The population density was 92 per sq km (239 per sq mi), with approximately 80% of the population residing in the south or in the far northeast and northwest.

The UN estimated that 44% of the population lived in urban areas in 2005, and that urban areas were growing at an annual rate of 3%. The capital city, Accra, had a population of 1,847,000 in that year. Other large cities and their estimated populations were Kumasi (862,000) and Tema (209,000).

⁷MIGRATION

For generations, immigrants from Burkina Faso and Togo did much of the manual work, including mining, in Ghana; immigrant traders from Nigeria conducted much of the petty trade; and Lebanese and Syrians were important as intermediaries. In 1969, when many foreigners were expelled, Ghana's alien community was about 2,000,000 out of a population of about 8,400,000. In 1986, the government estimated that at least 500,000 aliens were residing in Ghana, mostly engaged in trading.

Ghanaians also work abroad, some as fishermen in neighboring coastal countries. Many Ghanaians were welcomed in the 1970s by Nigeria, which was in the midst of an oil boom and in need of cheap labor. In early 1983, as the oil boom faded, up to 700,000 Ghanaians were expelled from Nigeria; soon after, however, many

deportees were reportedly being invited back by Nigerian employers unable to fill the vacant posts with indigenous labor. But in May 1985, an estimated 100,000 Ghanaians again were expelled from Nigeria.

The United Nations High Commissioner for Refugees (UNHCR) organized a plan for the voluntary repatriation of some 15,000 Liberian refugees; since June 1997, 3,342 have repatriated under the plan. Of those Liberian refugees remaining in Ghana, another 4,000 have expressed willingness to return to their homeland; however, the majority wish to stay in Ghana or be resettled in third countries. Repatriation efforts for both Liberian and Togolese refugees were ongoing in 1999. Also in 1999, both Liberian and Sierra Leonean refugees were still arriving in Ghana in sizable numbers. In 2000 the number of migrants living in Ghana was 614,000.

In 2004, Ghana hosted some 42,053 refugees, almost all Liberians. Asylum seekers numbered 6,010, mainly from Togo, Liberia, Sierra Leone and Côte d'Ivoire.

The level of remittances in Ghana increased appreciably from \$201.9 million in 1990 to \$1,017 million in 2003. As a percentage of GDP this increase is even more significant, 2.24% in 1990 to 13.4% in 2003. In 2005 the net migration rate was estimated as 0.59 migrant per 1,000 population. The government views the migration levels as satisfactory.

⁸ETHNIC GROUPS

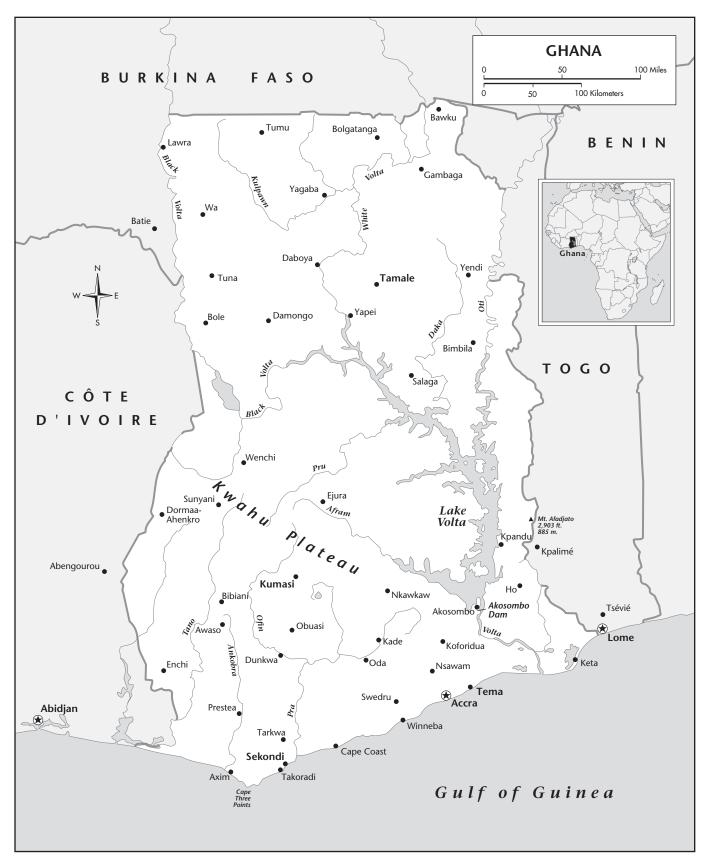
It is fairly certain that Ghana has been occupied by Negroid peoples since prehistoric times. Members of the Akan family, who make up about 44% of the population, include the Twi, or Ashanti, inhabiting the Ashanti Region and central Ghana, and the Fanti, inhabiting the coastal areas. In the southwest, the Nzima, Ahanta, Evalue, and other tribes speak languages related to Twi and Fanti. The Moshi-Dagomba constitute about 16% of the population, the Ewe 13%, the Ga 8%, the Gurma 3%, and the Yoruba 1%. The Accra plains are inhabited by tribes speaking variants of Ga, while east of the Volta River are the Ewe living in what used to be British-mandated Togoland. All these tribes are fairly recent arrivals in Ghana, the Akan having come between the 12th and 15th centuries, the Ga-Adangbe in the 16th century, and the Ewe in the 17th century. Most of the inhabitants of the Northern Region belong to the Mole-Dagbani group of Voltaic peoples or to the Gonja, who appear to bear some relation to the Akan. European and other groups account for only 1.5% of the population.

⁹LANGUAGES

Of the 56 indigenous languages and dialects spoken in Ghana, 31 are used mainly in the northern part of the country. The languages follow the tribal divisions, with the related Akan languages of Twi and Fanti being most prominent. Also widely spoken are Moshi-Dagomba, Ewe, and Ga. English is the official language and is the universal medium of instruction in schools. It is officially supplemented by five local languages.

¹⁰RELIGIONS

An estimated 69% of the population belong to various Christian denominations, 15.6% are Muslims (though Muslim leaders claim the number is closer to 30%), and about 15.4% of the population follow traditional indigenous beliefs or other religions, includ-



LOCATION: 4°45′ to 11°10′ n; 1°12′E to 3°15′ w. BOUNDARY LENGTHS: Togo, 877 kilometers (545 miles); Atlantic coastline, 539 kilometers (335 miles); Côte d'Ivoire, 668 kilometers (415 miles); Burkina Faso, 544 kilometers (338 miles). Territorial sea limit: 12 miles.

ing the Baha'i Faith, Buddhism, Judaism, Hinduism, Shintoism, Ninchiren Shoshu Soka Gakkai, Sri Sathya Sai Baba Sera, Sat Sang, Eckanker, the Divine Light Mission, Hare Krishna, and Rastafarianism. Christian denominations include Roman Catholics, three branches of Methodists, Anglicans, Mennonites, two branches of Presbyterians, Evangelical Lutherans, the Church of Jesus Christ of Latter-Day Saints, Seventh-Day Adventists, Pentecostals, Baptists, and Society of Friends. Some Christians also include elements of indigenous religions in their own practices, particularly magic and divination. There are three primary branches of Islam within the country: Ahlussuna, Tijanis, and Ahmadis. A small number of Muslims are Shia. Zetahil, a religion that is unique to Ghana, combines elements of both Islam and Christianity.

The indigenous religions generally involve a belief in a supreme being along with lesser gods. Veneration of ancestors is also common. The Afrikan Renaissance Mission, also known as Afrikania, is an organization which actively supports recognition and practice of these traditional religions.

In many areas of the country, there is still a strong belief in witchcraft. Those suspected of being witches (usually older women) have been beaten or lynched and occasionally banished to "witch camps," which are small villages in the north primarily populated by suspected witches. The law does provided protection for alleged witches. Among the Ewe in the Volta Region, there are still some who practice a form of religious servitude known as Trokosi (or Fiashidi). In this practice a virgin girl, usually in her early teens, is placed as a servant at a local shrine for a period of time that may extend from a few weeks to three years. The girl's service is meant to atone for crimes committed by a member of the girl's family. After the set period of service is completed, many girls continue to visit the shrine on a voluntary basis as a matter of maintaining family honor. Involuntary servitude is prohibited by law.

Although there is no state religion, attendance at assemblies or devotional services is required in public schools, with a service that is generally Christian in nature. However, this requirement is not always enforced.

¹¹TRANSPORTATION

The government's development program has been largely devoted to improving internal communications; nevertheless, both road and rail systems deteriorated in the 1980s. Rehabilitation began in the late 1980s, with priority being given to the western route, which is the export route for Ghana's manganese and bauxite production and also serves the major gold-producing area. Rail lines are also the main means of transportation for such products as cocoa, logs, and sawn timber; they are also widely used for passenger service. There were 953 km (592 mi) of narrow-gauge railway in 2004, with the main line linking Sekondi-Takoradi with Accra and Kumasi.

Ghana had about 47,787 km (29,723 mi) of roads in 2003, of which about 8,563 km (5,326 mi) were paved. Good roads link Accra with Tema, Kumasi, Takoradi, and Akosombo. In 2003, Ghana had 104,550 private automobiles and 53,450 commercial vehicles. The government transport department operates a cross-country bus service; municipal transport facilities are available in all main towns.

The Black Star Line, owned by the government, operates a cargo-passenger service to Canada, the United States, the United Kingdom, Italy, and West Africa. In 2005, Ghana had a merchant shipping fleet comprising four vessels of 1,000 GRT or over, totaling 19,086 GRT. Lake transport service between Akosombo and Yapei is operated by Volta Lake Transport Co.

Ghana has no natural harbors. An artificial deepwater port was built at Sekondi-Takoradi in the 1920s and expanded after World War II. A second deepwater port, at Tema, was opened in 1962, and in 1963 further extensions were made. At a few smaller ports, freight is moved by surfboats and lighters. The major rivers and Lake Volta provide about 1,293 km (803 mi) of navigable waterways.

In 2004, there were an estimated 12 airports in Ghana, 7 of which had paved runways as of 2005. Accra's international airport serves intercontinental as well as local West African traffic. Smaller airports are located at Sekondi-Takoradi, Kumasi, Tamale, and Sunyani. Ghana Airways, owned by the government, operates domestic air services and flights to other African countries and to the Federal Republic of Germany (FRG), London, and Rome. In 2003, approximately 241,000 passengers were carried on scheduled domestic and international flights.

¹²HISTORY

Oral traditions indicate that the tribes presently occupying the country migrated southward roughly over the period 1200–1600. The origins of the peoples of Ghana are still conjectural, although the name "Ghana" was adopted on independence in the belief that Ghanaians are descendants of the inhabitants of the empire of Ghana, which flourished in western Sudan (present-day Mali), hundreds of miles to the northwest, more than a thousand years ago.

The recorded history of Ghana begins in 1471, when Portuguese traders landed on the coast in search of gold, ivory, and spices. Following the Portuguese came the Dutch, the Danes, the Swedes, the Prussians, and the British. Commerce in gold gave way to the slave trade until the latter was outlawed by Great Britain in 1807. The 19th century brought a gradual adjustment to legitimate trade, the withdrawal of all European powers except the British, and many wars involving the Ashanti, who had welded themselves into a powerful military confederacy; their position as the principal captors of slaves for European traders had brought them into conflict with the coastal tribes. British troops fought seven wars with the Ashanti from 1806 to 1901, when their kingdom was annexed by the British crown.

In 1874, the coastal area settlements had become a crown colony—the Gold Coast Colony—and in 1901 the Northern Territories were declared a British protectorate. In 1922, part of the former German colony of Togoland was placed under British mandate by the League of Nations, and it passed to British trusteeship under the UN after World War II. Throughout this period, Togoland was administered as part of the Gold Coast.

After a measure of local participation in government was first granted in 1946, the growing demand for self-government led in 1949 to the appointment of an all-African committee to inquire into constitutional reform. Under the new constitution introduced as a result of the findings of this committee, elections were held in 1951, and for the first time an African majority was granted

a considerable measure of governmental responsibility. In 1954, further constitutional amendments were adopted under which the Gold Coast became, for practical purposes, self-governing. Two years later, the newly elected legislature passed a resolution calling for independence, and on 6 March 1957 the Gold Coast, including Ashanti, the Northern Territories Protectorate, and the Trust Territory of British Togoland, attained full independent membership in the Commonwealth of Nations under the name of Ghana. The Gold Coast thus became the first country in colonial Africa to gain independence. The nation became a republic on 1 July 1960.

During the period 1960–65, Ghana's first president, Kwame Nkrumah, steadily gained control over all aspects of Ghana's economic, political, cultural, and military affairs. His autocratic rule led to mounting but disorganized opposition. Following attempts on Nkrumah's life in August and September 1962, the political climate began to disintegrate, as government leaders accused of complicity in the assassination plots were executed or removed from office. A referendum in January 1964 established a one-party state and empowered the president to dismiss Supreme Court and High Court judges. Another attempt to assassinate Nkrumah occurred that month.

In February 1966, Nkrumah was overthrown. A military regime calling itself the National Liberation Council (NLC) established rule by decree, dismissing the civilian government and suspending the constitution. A three-year ban on political activities was lifted 1 May 1969, and after elections held in August, the Progressive Party, headed by Kofi A. Busia, formed a civilian government under a new constitution. During his two years in office, Busia lost much of his public following, and Ghana's worsening economic condition was the pretext in January 1972 for a military takeover led by Lt. Col. Ignatius Kutu Acheampong, who formed the National Redemption Council (NRC). Unlike the military rulers who came to power in 1966, however, the NRC made no plans for a rapid return to civilian rule. The NRC immediately repudiated part of the foreign debt remaining from the Nkrumah era and instituted an agricultural self-help program dubbed Operation Feed Yourself. By July 1973, the last 23 of some 2,000 persons arrested during the coup that brought the NRC to power had been released.

The NRC was restructured as the Supreme Military Council in 1976. A military coup on 5 July 1978 ousted Acheampong, who was replaced by Lt. Gen. Frederick Akuffo. Less than a year later, on 4 June 1979, a coup by enlisted men and junior officers brought the Armed Forces Revolutionary Council to power, led by a young flight lieutenant, Jerry Rawlings. Acheampong, Akuffo, and another former chief of state, A. A. Afrifa (who had engineered Nkrumah's overthrow in 1966), plus five others, were found guilty of corruption and executed in summary proceedings. Dozens of others were sentenced to long prison terms by secret courts. The new regime did, however, fulfill the pledge of the Akuffo government by handing over power to civilians on 24 September 1979, following nationwide elections. The Nkrumah-style People's National Party (PNP) won 71 of 140 parliamentary seats in the balloting, and PNP candidate Hilla Limann was elected president.

Ghana's economic condition continued to deteriorate, and on 31 December 1981 a new coup led by Rawlings overthrew the civilian regime. The constitution was suspended, all political parties were banned, and about 100 business leaders and government officials, including Limann, were arrested. Rawlings became chairman of the ruling Provisional National Defense Council. In the following 27 months there were at least five alleged coup attempts. Nine persons were executed in 1986 for attempting to overthrow the regime, and there remained concern over the activities of exile groups and military personnel.

A new constitution was approved by referendum on 28 April 1992 and Rawlings was elected with about 58% of the vote in a sharply contested multiparty election on 3 November 1993. The legislative elections in December, however, were boycotted by the opposition, and the ruling National Democratic Congress (NDC) was able to capture 190 of the 200 seats.

On 4 January 1993, the Fourth Republic was proclaimed and Rawlings was inaugurated as president. Opposition parties, assembled as the Inter-Party Coordinating Committee (ICC), issued a joint statement announcing their acceptance of the "present institutional arrangements" on 7 January, and further stated that they would continue to act as an elected opposition even though they had won no seats in the assembly.

Throughout the 1990s, Ghana's Northern Region has been the site of ethnic/tribal strife. The Kankomba, a landless, impoverished people, began to fight for economic rights against the dominant Nanumbia. In 1995, a curfew was imposed on the region amid massive strife.

Legislative elections were again held in 1996. By maintaining power throughout his elected term (1992–96), Rawlings became the head of the first Ghanian government to serve a full term without being overthrown. In 1995, Rawlings set up an Electoral Commission charged with setting up and conducting free elections complete with international observers. The Commission enlisted the help of all registered opposition parties and conducted a massive drive to register voters. In the balloting, held 7 December 1996, 77% of the electorate turned out, a substantial improvement over the turnout in 1992. Most observers credited the increase with the Rawlings government's increased transparency.

1n 1996, Rawlings was reelected to a second four-year term, having received about 58% of the vote to the Great Alliance Party candidate John Kufour's 40%. The NDC took 133 seats in the 200member assembly. The NPP emerged as the leading opposition, taking 60 of the remaining seats. The next presidential elections were held on 7 and 28 December 2000, with Rawlings barred by law from serving a third term. Kufour won the election, taking 57.4% of the vote to NDC candidate and Rawlings' vice president John Atta Mills's 42.6% in the second round of voting (Kufour won 48.4% of the vote in the first round, and Mills took 44.8%). Five other candidates contested the elections, and Rawlings relinquished power willingly. When Kufour took office in January 2001, he began investigations into alleged corruption and human rights violations during the time Rawlings was in power, which caused consternation on Rawlings' part. Also on 7 December, parliamentary elections were held; the second round of voting was held on 3 January 2001, and the NPP took 100 of the 200 seats, to the NDC's 92. The elections were judged by international observers to be generally free and fair, although there were reports of government pressure on the media and voter intimidation.

Tension between Kufour and Rawlings continued throughout 2001, and came to a head on 4 June when Rawlings, who was celebrating the anniversary of his 1979 takeover of power, gave

a speech that implied Kufour did not have the confidence of the military. This was seen as a threat of another coup, and thousands marched in protest of Rawlings' statement. One of Kufour's first acts as president was to abolish the national holidays commemorating 4 June 1979 and the 31 December 1981 anniversary of the second coup that began the Rawlings era. Following Rawlings' speech, the military leadership stated its support of the Kufour government.

One of the most well-known Ghanaians is Kofi Annan, the seventh secretary general of the United Nations. Born in Kumasi, Ghana, on April 8, 1938, Koffi Annan rose as a UN bureaucrat and was elected by the UN Security Council as Secretary General on 13 December 1996 and confirmed by the UN General Assembly four days later. Annan was the first black African to become Secretary General. Annan's tenure as Secretary General was renewed on 1 January 2002 for another five-year term. Annan and the United Nations jointly received the Nobel Peace Prize for "their work for a better organized and more peaceful world" on 10 December 2001.

In early 2003, Kufour was host to talks between Côte d'Ivoire's new prime minister, Seydou Diarra, and representatives of the country's northern-based rebels in an attempt to reach an accord on a power-sharing agreement with President Laurent Gbagbo's government, after the civil war that broke out in the country in September 2002.

Ghana's leaders and citizens face unprecedented social threats. The National AIDS Control Programme (NACP) in Accra expects that by 2014 AIDS will account for 35% of all deaths. In 1994, AIDS accounted for an estimated 3.5% of all deaths with some 200 people being infected daily. In February 2000, the estimated HIV prevalence was between 4% and 5% nationwide. HIV/AIDS affects the development of all sectors including health, education, the labor force, economy, transport and agriculture. To curb the pandemic, Ghana has launched a national crusade against it. In August 2005 Ghana started producing antiretroviral (ARV) drugs in the capital Accra as part of government plans to expand distribution of the life prolonging treatment for its HIV-positive citizens. This was achieved in a joint venture between Danpong Pharmaceuticals of Ghana and Adams Pharmaceuticals of China. The venture was expected to decrease the government bill for providing ARVs to some 2,600 patients by 45%, according to official sources.

Despite this setback to Ghana's development, in August 1999, representatives of Shell and Chevron signed a memorandum of understanding with representatives of Nigeria, Benin, Togo, and Ghana specifying that a gas pipeline traversing the four countries would be built. In February 2003, the heads of state of the four countries signed a treaty on establishing a legal and fiscal framework and a regulatory authority for the \$500 million West African Gas Pipeline (WAGP). The pipeline will be designed to carry an initial volume of 195 million cubic feet of gas. In 2004 the US mining company Newmont entered Ghana's mining sector; it was projected they would invest up to \$1 billion.

On 15 July 2004 the National Reconciliation Commission (NRC) formally wrapped up public hearings after 18 months and over 2,000 accounts of human rights violations. Modeled on South Africa's Truth and Reconciliation Commission, Kufour's government set up the NRC on 3 September 2002 in order to foster na-

tional healing after human rights abuses and atrocities committed under Jerry Rawlings' and previous military regimes. Witnesses in the \$5 million process included ordinary Ghanaians and highprofile individuals, such as former President Rawlings. Rawlings appeared before the commission in February to answer questions about his role in specific atrocities, including murder. The NRC submitted its final report and recommendations in October 2004. The government accepted many of the commission's recommendations through a White Paper that was produced in April 2005, including establishment of a Reparation and Rehabilitation Fund for victims of abuse, training and much-needed reform in operation of the security forces.

John Agyekum Kufour won a mandate for a second term at the polls held on 7 December 2004. Kufour defeated NDC's Atta Mills, winning 52.45% of the vote to Mills' 44.64%. Grand Coalition's Edward Mahama and the Convention People's Party (NPP) George Aggudey, polled 1.92 % and 1 %, respectively. Government claims of a coup attempt raised fears of unrest. One month before the elections the government arrested and questioned a group of people, including seven former soldiers, who were allegedly found with military helmets, body armor, a firearm and ammunition. However, the Electoral Commission reported a remarkable turnout of 85.1%, about 8.5 million Ghanaians, credited to an aggressive voter registration campaign mounted by the Electoral Commission. For the first time registration included issue of picture identity cards and sought to eliminate fraud and build confidence in the electoral process. Both domestic and international observers pronounced the elections generally free, fair, and peaceful. There were a few incidents of intimidation and violence in which three people were reported killed. Eight political parties contested parliamentary elections that were run concurrently and four fielded presidential candidates. The 2004 election saw 30 new parliamentary constituencies added to the 2000 election, making a 230-member parliament. In the parliamentary elections, the ruling New Patriotic Party (NPP) won 128 seats, the National Democratic Congress (NDC), 94; the People's National Convention (PNC), 4; the Convention People's Party (CPP), 3; and an independent won 1 seat.

¹³GOVERNMENT

Since independence, Ghana has experienced four military coups and ten changes of government. The military ruled Ghana by decree from 1972 to 1979, when an elected constituent assembly adopted a new constitution establishing a unicameral parliament and an executive branch headed by a president. On 31 December 1981, a military coup installed the Provisional National Defense Council (PNDC) as the supreme power; the constitution was suspended and the national assembly dissolved.

A consultative assembly, convened late in 1991 to draw up a new constitution, completed its work in March 1992. The government inserted a controversial amendment indemnifying officials of the PNDC from future prosecution for all acts of commission and omission during their term in office. In an April 1992 referendum, the constitution was approved by 92.5% of voters in a low turnout (58% of those eligible). It provides for a presidential system and a legislature (national assembly) of 200 members. Since the 1992 referendum, the government introduced multiparty competition, with the 1996 and 2000–2001 and 2004 elections

receiving high marks for fairness from international observers. In March 2004 Kufour's government averted a crisis by shelving an attempt to fast-track a bill seeking to allow all Ghanaians living abroad to register for the 2004 general elections. This action followed an outcry from opposition, which claimed the amendment was designed and timed to give the NPP an unfair electoral advantage in the 2004 elections, and threatened street protests if the bill was rushed through parliament.

Rawlings was both chief of state and head of government until his second term expired in December 2000. The president is elected for a four-year term, and the constitution bars a third term. John Agyekum Kufour was elected president in 2000 over Rawlings's vice president and hand-picked would-be successor, John Atta Mills. Kufour defeated Mills again in the 2004 elections winning a second and final term based on the country's constitution. Earlier, the opposition had supported the move to increase the number of seats in the national assembly from 200 in the 2000 elections to 230 for the 2004 elections.

¹⁴POLITICAL PARTIES

The United Gold Coast Convention (UGCC) was established in 1947 with the declared aim of working for self-government at the earliest possible date. In 1949, as most of the UGCC leadership came to accept constitutional reform as an alternative to immediate self-government, the party secretary, Kwame Nkrumah, broke away and formed his own group, the Convention People's Party (CPP). In January 1950, Nkrumah announced a program of "positive action" for which he and the main leaders of the party were prosecuted and sentenced for sedition. At the first elections held in 1951 under a new constitution, the CPP obtained 71 of the 104 seats, and Nkrumah and his colleagues were released from prison to enter the new government. In May 1952, Kofi A. Busia, of the University College, founded the Ghana Congress Party (GCP), which continued the UGCC position of trying to form alliances with traditional chiefs. The GCP's leadership was a mixture of dissatisfied former CPP members and the professional-oriented leadership of the UGCC. In 1953, Nkrumah was elected life chairman and leader of the CPP.

In 1954, the assembly and cabinet became all African. A new party, the Ashanti-based National Liberation Movement (NLM), was formed to fight the general centralizing tendencies of the CPP and also to maintain the position of the traditional rulers; the NLM leadership, except for Busia, consisted of former CPP members. In the elections held in 1956, however, the CPP retained its predominant position, winning 72 of 108 seats in the Legislative Assembly.

One of the first acts of independent Ghana under Nkrumah was the Avoidance of Discrimination Act (1957), prohibiting sectional parties based on racial, regional, or religious differences. This led the opposition parties to amalgamate into the new United Party (UP), opposing the government's centralization policies and the declining power of the traditional rulers. The effectiveness of the opposition was reduced following the 1960 election by the withdrawal of official recognition of the opposition as such and by the detention of several leading opposition members under the Preventive Detention Act (1958). In September 1962, the National Assembly passed by an overwhelming majority a resolution call-

ing for the creation of a one-party state; this was approved by referendum in January 1964.

After the military takeover of February 1966, the National Liberation Council outlawed the CPP along with all other political organizations. The ban on political activities was lifted on 1 May 1969, and several parties participated in the August 1969 balloting. The two major parties contesting the election were the Progress Party (PP), led by Busia, which was perceived as an Akandominated party composed of former members of the opposition UP; and the National Alliance of Liberals (NAL), a Ewe- and CPP-dominated group under the leadership of the former CPP minister Komla Gbedemah. The PP won 105 seats in the 140-member National Assembly; 29 seats were captured by the NAL, and 6 by the five minor parties. In October 1970, the NAL merged with two of the smaller groups to form the Justice Party.

All political parties in Ghana were again disbanded following the January 1972 military coup led by Col. Acheampong. When political activities resumed in 1979, five parties contested the elections. The People's National Party (PNP), which won 71 of 140 seats at stake, claimed to represent the Nkrumah heritage; the Popular Front Party (PFP) and the United National Convention (UNC), which traced their lineage back to Busia's Progress Party, won 43 and 13, respectively. The Action Congress Party (ACP), drawing primary support from the Fanti tribe, won 10 seats, while the leftist Social Democratic Front won 3. After the elections, the PNP formed an alliance with the UNC. In October 1980, however, the UNC left the governing coalition, and in June joined with three other parties to form the All People's Party. The coup of December 1981 brought yet another dissolution of Ghana's political party structure. Opposition to the Provisional National Defense Council (PNDC) was carried on by the Ghana Democratic Movement (organized in London in 1983) and a number of other groups.

With adoption of a new constitution in April 1992, the long-standing ban on political activity was lifted on 18 May 1992. Ghanaians prepared for the presidential and legislative elections to be held in November and December. The parties that emerged could be grouped into three clusters. The center-right group was the most cohesive and it consisted of followers of Kofi Busia. They formed the New Patriotic Party (NPP) and chose Adu Boaheu as their presidential candidate. The center-left group was Nkrumahists. Ideological and leadership differences kept them divided into five separate parties, of which the People's National Convention, a party led by ex-President Limann, was best organized. PNDC supporters comprised the third grouping. They favored continuity and, after forming the National Democratic Congress (NDC), were able to draft Rawlings as their candidate.

Rawlings eventually defeated Boaheu (58% to 30%) for the presidency. Opposition parties boycotted the December 1992 legislation elections, and the NDC carried 190 of the 200 seats. But the fear of one-party control prompted a split in the NDC. The official opposition in parliament was a faction of the ruling NDC.

Meanwhile, the NPP provided the most serious challenge to the NDC. It sees itself as defender of the new constitution. The NPP broke away from the opposition, the Inter-Party Coordinating Committee, by announcing in August 1993 its recognition of the 1992 election results, which the ICC had refused to accept.

On 7 December 1996, parliamentary elections were again held and while Rawlings's NDC maintained a majority, it fell from 190

seats in 1992 to 133 seats. The NPP, leading the opposition, won 60 seats. The People's Convention held 5 seats and the People's National Convention held 1. The elections were preceded by a massive voter registration drive and judged to be free and fair by international observers.

Leading up to the 2000 elections, the four main opposition parties formed the Joint Action Committee (JAC) to monitor the electoral register and campaign activities to ensure transparency. The elections for the National Assembly were held on 7 December 2000 and 3 January 2001. The NPP emerged the winner by a slim margin, taking 100 seats to the NDC's 92. The socialist People's National Convention took three seats, the socialist Convention People's Party took one seat, and independents won four seats. In the 7 and 28 December 2000 presidential elections, in addition to the NPP's candidate John Kufour and the NDC's candidate John Atta Mills, the following five parties put presidential candidates forward: the People's National Convention, the Convention People's Party, the National Reform Party, the Great Consolidated Popular Party, and the United Ghana Movement.

On 7 December 2004, presidential and parliamentary elections were held simultaneously. Eight political parties competed in the parliamentary elections and four parties fielded candidates in the presidential elections. John Kufour won a second four-year term as president in elections which had an turnout of 85.1% of registered voters, and was judged to be generally free, fair, and peaceful by both domestic and international observers. For a second time, Kufour standing for the ruling NPP defeated his main challenger, NDC's Atta Mills. Kufour won 52.45% of the vote to Mills' 44.64%. Grand Coalition's Edward Mahama and the Convention People's Party (NPP) George Aggudey, won 1.92% and 1%, respectively.

In the parliamentary elections, only half of the eight parties contesting won seats in parliament. The ruling New Patriotic Party (NPP) won 128 seats, the National Democratic Congress (NDC), 94; the People's National Convention (PNC), 4; the Convention People's Party (CPP), 3; and independent, 1. The next elections were scheduled for December 2008.

¹⁵LOCAL GOVERNMENT

As of early 2003, Ghana was divided into 10 regions: Eastern, Western, Ashanti, Northern, Volta, Central, Upper East, Upper West, Brong-Ahafo, and Greater Accra. In 1994, the 10 regions were further subdivided into 267 local administrative units. Local government in Ghana has traditionally been subject to the central government because responsibilities between the two were not well-defined. In late 1982, the government announced that town and village councils, which had been dissolved after the 1981 coup, would be run by peopl's and workers' defense committees. They were replaced by Committees for the Defense of the Revolution in 1984. The Local Government Law of 1988 and the Local Government Act of 1993 further empowered local governments, and set the stage for efforts to assist them with development planning, working with civil society, and less dependence on central government for resources.

Elections for 103 district assemblies, 4 municipal assemblies, and 3 metropolitan assemblies were conducted in March 1994. In April 2000, the World Bank approved a Us\$11-million credit for infrastructure development in Ghana's smaller cities. The Urban 5 Project is intended to support Ghana's decentralization program

through capacity building, improvement of urban infrastructure, and delivery of services at the levels of the district assemblies. The project is part of an 11-year program. Local assembly elections were held in August 2002; 14,079 candidates competed in the elections, which were peaceful but marked by low voter turnout. The next local assembly elections were scheduled for 2006.

¹⁶ JUDICIAL SYSTEM

The 1992 constitution established an independent judiciary and a number of autonomous institutions such as the Commission for Human Rights to investigate and take actions to remedy alleged violations of human rights. The new system is based largely on British legal procedures. The new court system consists of two levels: superior courts and lower courts. The superior courts include the Supreme Court, the Appeals Court, the High Court, and regional tribunals. Parliament has the authority to create a system of lower courts. The old public tribunals are being phased out as they clear their dockets.

The 1971 Chieftaincy Act gives the traditional courts powers to mediate local matters. Traditional courts in which village chiefs enforce customary tribal laws in resolving local divorce, child custody, and property disputes continue to operate alongside the new courts.

The constitution provides for an independent judiciary. However, in practice the judiciary is influenced on occasion by the executive branch, and is hampered by a lack of staff and financial resources. The government nominates any number beyond a minimum of nine members to the Supreme Court, subject to parliament's approval.

Defendants have the right to have a public trial, to be presumed innocent, to have an attorney, and to cross-examine witnesses. Under Kufour's office there were improvements in human rights, freedom of expression, freedom of the press and independence of the judiciary from the executive.

¹⁷ARMED FORCES

In 2005, Ghana's active defense forces numbered 7,000 personnel. The Army had 5,000 members including the Presidential Guard. The 1,000-member Navy operated six patrol/coastal vessels. The Air Force had 1,000 personnel. Equipment included 19 combat capable aircraft, including 3 fighter ground attack aircraft and another 16 that were also used as training aircraft. The Ghanaian military provides support to UN and peacekeeping missions in eight countries or regions. The defense budget in 2005 totaled \$49.5 million.

¹⁸INTERNATIONAL COOPERATION

On 8 March 1957, Ghana was admitted to the United Nations; the nation belongs to ECA and several nonregional specialized agencies. Ghana is also a member of the African Development Bank, the ACP Group, Commonwealth of Nations, G-24, G-77, the New Partnership for Africa's Development (NEPAD), and African Union. The nation is also a member of the WTO and holds observer status in the OAS.

In November 1974, Ghana was admitted as a member of the International Bauxite Association and in June 1975 it ratified the treaty creating ECOWAS. From 2003–05, President John Agyekum Kufuor served as the chairperson of ECOWAS heads of state.

In this capacity, he lead the country in taking on a strong role in the Côte d'Ivoire and Liberian peace process. The government is participating in efforts to establish a West African Monetary Zone (WAMZ) that would include The Gambia, Ghana, Guinea, Liberia, Nigeria, and Sierra Leone.

In 2003, Ghana sent troops to Côte d'Ivoire as part of the ECOWAS stabilization force. Ghana has also offered support to UN missions and operations in Kosovo (est. 1999), Lebanon (est. 1978), the Western Sahara (est. 1991), Ethiopia and Eritrea (est. 2000), Liberia (est. 2003), Sierra Leone (est. 1999), Burundi (est. 2004), Côte d'Ivoire (est. 2004), and the DROC (est. 1999). Ghana is part of the Nonaligned Movement.

In environmental cooperation, Ghana is part of the Convention on Biological Diversity, Ramsar, CITES, International Tropical Timber Agreements, the Kyoto Protocol, the Montréal Protocol, MARPOL, the Nuclear Test Ban Treaty, and the UN Conventions on the Law of the Sea, Climate Change, and Desertification.

¹⁹ECONOMY

Ghana's economy is led by the agricultural sector, which accounted for about 35% of GDP and employed 65% of the labor force in 2001. Its key crops are cassava, coco-yams (taro), plantains, and yams. Maize, millet, sorghum, rice, and groundnuts are also important staple crops. Agricultural crops which are sold for export include coffee, bananas, palm nuts, copra, limes, kola nuts, shea nuts, rubber, cotton, and kenaf. Cocoa, however, is the dominant export crop; in 2000–2001, cocoa production was estimated to be around 400,000 metric tons. The civil war in Côte d'Ivoire that began in 2002 contributed to a marked rise in cocoa prices, but it was unknown if this development would result in a long-term shift in the cocoa market.

Ghana produces meat, but not enough to satisfy local demand. The fishing industry, likewise, produces only about half of local demand.

Ghana has significant deposits of gold, and important new investments were made in this sector in 1992. In that year, earnings from gold exports exceeded those of cocoa for the first time, and continued to do so as of 2003. Industrial diamonds are also produced. Ghana is a modest oil producer and refines petroleum products. Bauxite deposits are substantial but largely unexploited: the aluminum smelter at Tema uses bauxite imported from Jamaica. Significant manganese production occurs at Nsuta.

In addition, tourism and timber are growth areas. Timber reserves, however, are declining due to large-scale deforestation that is both legally approved and illegal. With respect to tourism, infrastructure and communications outside the main cities are poor, but tourism has become the country's third-largest source of foreign currency.

Prior to 1990, the economy was dominated by over 300 state-owned enterprises. Although over 150 of these firms had been privatized by 1996, the overall pace of privatization has been slow. The economy is also hampered by poor roads and an inadequate telecommunications sector. Inflation has also been a problem peaking at 70% in 1995 before receding to about 21% by the end of 2001. Inflation has been fueled by undisciplined spending by parastatals and large public sector wage increases, which have added substantially to the government's budget deficit. In an attempt to contain inflation, the government has pursued a high interest rate

policy. The economy grew at 4.5% in 1995, up from 3.8% in 1994, due to increased gold production and a good cocoa harvest. The economy continued at a growth rate of 4.2% in 2001. Ghana remains heavily reliant on international assistance from the World Bank, its largest donor. Most aid is tied to progress in the privatization program. Ghana in 2001 applied for a debt reduction package under the Heavily Indebted Poor Countries Initiative set up by the World Bank and the IMF; Ghana was to receive \$875 million over three years.

The 600 km (373 mi) West Africa Gas Pipeline, for which Ghana will provide a supply point in Tema, was to be constructed in 2003, with an estimated capacity of 11 million cu m (400 million cu ft) a day.

The government under John Agyekum Kufuor that came to power in 2000 was dedicated to privatization and encouraging foreign investment. Kufuor declared his administration to usher in the "Golden Age of Business."

In 2004, the economy expanded by a significant 5.8%, up from 5.2% in 2003, and 4.5% in 2002; the GDP growth rate was expected to be 4.8% in 2005. This economic upsurge was sustained by a booming gold sector. Also there was a higher demand for cocoa as a result of political turmoil in neighboring Côte d'Ivoire (the world's biggest cocoa producer prior to 2002). Inflation, although on a downward spiral (it decreased from 26.7% in 2003 to 12.6% in 2004), remained a problem and was expected to grow again in coming years.

²⁰INCOME

The US Central Intelligence Agency (CIA) reports that in 2005 Ghana's gross domestic product (GDP) was estimated at \$51.8 billion. The CIA defines GDP as the value of all final goods and services produced within a nation in a given year and computed on the basis of purchasing power parity (PPP) rather than value as measured on the basis of the rate of exchange based on current dollars. The per capita GDP was estimated at \$2,500. The annual growth rate of GDP was estimated at 4.3%. The average inflation rate in 2005 was 15%. It was estimated that agriculture accounted for 35.5% of GDP, industry 25.6%, and services 39%.

According to the World Bank, in 2003 remittances from citizens working abroad totaled \$65 million or about \$3 per capita and accounted for approximately 0.9% of GDP. Foreign aid receipts amounted to \$907 million or about \$44 per capita and accounted for approximately 12.2% of the gross national income (GNI).

The World Bank reports that in 2003 household consumption in Ghana totaled \$6.17 billion or about \$298 per capita based on a GDP of \$7.6 billion, measured in current dollars rather than PPP. Household consumption includes expenditures of individuals, households, and nongovernmental organizations on goods and services, excluding purchases of dwellings. It was estimated that for the period 1990 to 2003 household consumption grew at an average annual rate of 1.7%. It was estimated that in 1999 about 39.5% of the population had incomes below the poverty line.

²¹LABOR

In 2005, Ghana's workforce was estimated at 10.62 million. As of 2000 (the latest year for which data was available), agriculture accounted for 55% of the workforce, with 14% in industry, and 31.1% in services. According to a survey conducted in 2000 (the

latest year for which data was available), Ghana's unemployment rate was estimated at 8.2%.

Although freedom of association is provided by law, the government controls the right to unionize. Government has not, however, prevented the formation of unions. Less than 9% of workers in the formal economy are union members partially due to the weak economy. More workers, up to 86%, are entering the informal sector which is not organized. The law protects the right to strike after mandatory arbitration, but this has not been utilized. Workers are also permitted to engage in collective bargaining.

The minimum working age is 15, but local custom and economic necessity encourage many children to work at much younger ages. The government, labor, and employers set a daily minimum wage of \$.78 which was still in effect in 2002. This amount does not provide a living wage for a family. The legal maximum workweek is set at 45 hours, but most collective bargaining agreements allow for a 40-hour week. Health and safety regulations are difficult to enforce due to lack of resources.

²²AGRICULTURE

Agriculture, especially cocoa, forms the basis of Ghana's economy, accounting for 36% of GDP in 2003. Cocoa exports in 2004 contributed 35% (\$812.6 million) to total exports. About 28% of the total area, or 6,385,000 hectares (15,777,000 acres), was cultivated in 2003. About 85% of all agricultural land holders in Ghana are small scale operators who primarily farm with hand tools.

Cocoa beans were first introduced to Ghana in 1878 by Tettah Quarshie. Thereafter, the cultivation of cocoa increased steadily until Ghana became the world's largest cocoa producer, supplying more than one-third of world production by the mid-1960s. By the early 1980s, production was less than half that of two decades before; market conditions were aggravated by a drop of nearly 75% in world cocoa prices between 1977 and 1982. In 1983/84, cocoa production totaled 158,000 tons, the lowest since independence; by 2004, production had rebounded to about 736,000 tons (second highest after Côte d'Ivoire). The Ghana Cocoa Marketing Board purchases and (at least in theory) exports the entire cocoa crop, as well as coffee and shea nuts. Cocoa smuggling was made punishable by death in 1982.

Ghana continued to be a net food importer. Ghana's Ministry of Food and Agriculture estimated that Ghanaian agriculture may be operating at just 20% of its potential. The grain harvest in 2004 included corn, 1,157,600 tons; paddy rice, 241,800 tons; sorghum, 399,000 tons; and millet, 144,000 tons. Other crops were cassava, 9,738,000 tons; plantains, 2,380,000 tons; coco-yams (taro), 1,800,000 tons; yams, 3,892,000 tons; peanuts, 389,000 tons; tomatoes, 200,000 tons; sugarcane, 140,000 tons; coconuts, 315,000 tons; chilies and peppers, 270,000 tons; oranges, 300,000 tons; palm kernels, 37,000 tons; and palm oil, 114,000 tons. Considerable potential exists for the development of agricultural exports including pineapples, tomatoes, soybeans, and cut flowers.

²³ANIMAL HUSBANDRY

Livestock can be raised only in the tsetse-free areas, mainly in the Northern Region and along the coastal plains from Accra to the eastern frontier. Ghana's indigenous West African shorthorn is one of the oldest cattle breeds in Africa. Ghanaian livestock farms which can be termed ranches are few; average livestock population

for these outfits is about 400 animals. The elimination of deadly epizootic diseases by prophylactic inoculation of cattle (especially with the help of mobile immunization centers) resulted in a rise of the cattle population from 100,000 head in 1930 to 662,000 in 1968 and 1,385,000 in 2005. There were also about 3,631,000 goats, 3,211,000 sheep, 305,000 hogs, and 30,000,000 poultry. Total meat production in 2005 was 177,450 tons. Many live animals and much meat are imported (mainly from Nigeria) to satisfy local demand. A serious problem for the livestock industry continues to be the provision of adequate feed for animals during the dry season. Almost every household in Ghana rears a few animals for home consumption and as capital saving in case of crop failures.

²⁴FISHING

In 2003, the total marine fish catch was 315,756 tons, and the freshwater catch (not including subsistence fishing) about 75,938 tons. Round sardinella and European anchovies together accounted for 41% of the total catch. Exports of fish products amounted to \$118.4 million in 2003. In 1973, an industrial fishing complex at Tema began production of canned pilchards and sardines. Lake Volta accounts for about half the freshwater catch. Considerable potential exists for the development of shrimp and fish exports.

²⁵FORESTRY

The forest area (primarily in the south) covers about 28% of the country. Since October 1972, the government has acquired a majority share in a number of foreign-owned timber companies. The Timber Marketing Board has a monopoly on the export of timber and timber products.

Among the roughly 300 timber-producing species are the warwa obech, mahogany, utile, baku, and kokrodua; species such as avodire, sapale, and makuri are considered the best in Africa. A ban on the export of 21 species was established in 1979 in order to encourage the production of sawn timber and timber products. The total production of roundwood in 2004 was 22,078,000 cu m (779,353,000 cu ft), with 95% burned as fuel. Sawn wood production was 496,000 cu m (17,500,000 cu ft), with exports of \$104.9 million. Total exports of forest products in 2004 amounted to \$190.6 million. After cocoa and minerals, sawn timber and logs constitute the third-largest export item. The government is encouraging a shift to value-added timber exports in order to strengthen Ghana's position in the global market, create more employment, and bring in more foreign revenue.

²⁶MINING

Ghana's mining and quarrying sector in 2003, accounted for about 25% of the country's gross domestic product (GDP) and around 10% of the government's revenues. Employment in this sector is about 14,000 workers or under 1% of the country's labor force. Ghana was Africa's second-largest gold producer, behind South Africa, and was the continent's third-largest producer of aluminum metal and manganese ore. In 2003, exports of gold accounted for \$830 million out of total exports valued at \$2.471 billion. Extensive smuggling of gold, the top export of the Gold Coast, and of diamonds through the years has cut into government revenues, as well as high energy costs, which negated increased prices for gold

and cocoa. In 2003, Ghana also produced hydraulic cement, salt, diamonds, silver, and bauxite.

Gold production in 2003, not including smuggled or undocumented production was 68,700 kg, down from 69,271 kg in 2002.

Production of processed manganese ore, all from the Nsuta-Wassaw open-pit mine, was 1,509,000 metric tons in 2003, up from 1,136,000 metric tons in 2002. Only one relatively small bauxite deposit was worked, at Awaso. The site has been in production since 1941 by Ghana Bauxite Company (20% government owned); reserves have been estimated to last 30 years, and other ore reserves nearby were adequate to support mine life for a century. In 2003, production amounted to 495,000 metric tons, down from 684,000 metric tons in 2002. Akwatia, was the only formal operating diamond mine. However, over two-thirds of the diamonds produced were recovered by artisanal miners from alluvial and raised terrace gravel workings in the Birim Valley. Total production in 2003 (gem and industrial), and not including unreported artisanal production, amounted to 927,000 carats, down from 963,000 carats in 2002; total formal-sector production peaked in the 1970s at more than 2.5 million carats.

²⁷ENERGY AND POWER

Output of electricity totaled 5.858 million kWh in 2002, of which 89% was from hydroelectric sources and 11% was from fossil fuels. As of 2002 total installed capacity was 1,200 MW. The greatest single source of power is the Volta River Project, begun in 1962 and based on a hydroelectric installation at Akosombo, about 100 km (60 mi) northeast of Accra. Work on the Akosombo (or Volta River) Dam was finished in 1965. The first stage of the electrification project was completed in mid-1967 and had a capacity of 512,000 kW; by 1990, the plant's capacity had been expanded to 912 MW. Ghana's other major hydroelectric plant is at Kpong (160 MW). The Volta River Authority supplies 99% of the total national electricity consumption, 50–60% of which is absorbed by aluminum refining. Excess electricity is sold to Togo, Benin, and Côte d'Ivoire. A \$150 million project to extend the main grid to northern Ghana was completed in 1991.

Beginning in the 1970s, oil exploration was conducted offshore and in the Volta River Basin. In 1979, an offshore field developed by Agri-Petco, a US company, began operations; it was later taken over by Primary Fuel, also a US company, but production ceased in 1986. The Ghana National Petroleum Corporation, which was established in 1984, reported production of oil at the rate of 6,000 barrels per day at the South Tano Basin in 1991. By 1994, total Ghanaian crude oil production totaled only 1,400 barrels per day, but it rose to 7,000 barrels per day by 2002, compared with consumption totaling at 40,490 barrels per day in the same year. Nigerian oil accounts for the bulk of petroleum imports. Recoverable oil reserves were estimated at 16.2 million barrels, with refining capacity at 45,000 barrels per day, as of 1 January 2002. Refinery production in 2002 was put at 26,370 barrels per day. Natural gas reserves, located primarily in the Tano fields, were estimated as of 1 January 2003 at 23.7 billion cu m (840 billion cu ft).

²⁸INDUSTRY

Food, cocoa, and timber processing plants lead a list of industries that include an oil refinery, textiles, vehicles, cement, paper, chemicals, soap, beverages, and shoes. As part of its chemicals industry,

Ghana produces rubber, aluminum, and pharmaceuticals. Much of Ghana's industrial base was nationalized over the years. Encouraged by the IMF, however, Ghana has largely ended its parastatal era. Between 1991 and 1999, more than two-thirds of the 300 public sector companies were divested, and the government decided to speed up privatization by contracting private consultants to manage the process.

In 2000, industry annually accounted for about 25% of GDP. Recent industrial activity has included a reopened glass factory, a new palm oil mill, a locally supplied cement plant, and facilities for milling rice, distilling citronella, and producing alcohol. Industry in Ghana is now oriented towards the fabrication of value-added semi-manufactured and finished products rather than just primary commodities for export—items such as furniture, jewelry, beer bottles, aluminum cooking utensils, fruit juice, and chocolate bars. The Tema industrial estate includes the Tema Food Complex, comprised of a fish cannery, flour and feed mills, a tincan factory, and other facilities. The aluminum smelter at Tema is owned by Kaiser Aluminum and is one of Ghana's largest manufacturing enterprises.

The construction industry in 2002 included projects geared toward the building of roads, bridges, coastal works, and residential housing.

Ghana produces no oil or natural gas, but it has an oil refinery with a capacity of 45,000 barrels per day. The Tema refinery operates on crude oil imported from Nigeria. Ghana has natural gas reserves of 24 billion cu m (847 billion cu ft). The 600 km (373 mi) West African Gas Pipeline was due to be completed in 2003, with a supply point in Tema. The pipeline was to have an estimated capacity of 11.33 cu m (400 cu ft) a day.

In 2004, industry made up 24.2% of the economy and employed and estimated 15% of the working population; the service sector was the most important contributor to the GDP, while the agriculture sector was the biggest employer.

²⁹SCIENCE AND TECHNOLOGY

The Council for Scientific and Industrial Research founded in 1958 at Accra, advises the government on scientific matters, coordinates the national research effort, and disseminates research results. Attached to the council are 14 research institutes, many of which deal with land and water resources. Other learned societies and research institutions include the Ghana Institution of Engineers, the Pharmaceutical Society of Ghana, and the Geological Survey of Ghana, all at Accra; and the Ghana Science Association, the Ghana Meteorological Services Department, and the West African Science Association, all at Legon; and the Cocoa Research Institute at Tafo-Akimo. The Ghana Academy of Arts and Sciences was founded in 1959.

The University of Ghana, at Legon, has faculties of agriculture and science, a medical school, and institutes for medical research and for Volta River Basin studies. The University of Cape Coast has a faculty of science and a school of agriculture. The University of Science and Technology at Kumasim has faculties of agriculture, environmental and development studies, pharmacy and science, and schools of engineering and medical science. The country also has a computer science institute in Accra and eight technical institutes and polytechnics in various cities. In 1987–97, science

and engineering students accounted for 32% of college and university enrollments.

In 2002, high technology exports totaled \$3 million, or 3% of manufactured exports.

³⁰DOMESTIC TRADE

Subsistence farming is still the primary basis of the domestic economy, with nearly 60% of the work force employed in agriculture. Although there are retail stores in all towns and main trading centers, most retail trade, particularly of food products, is still carried on in local markets, mainly by women. Larger wholesale and retail outlets (including supermarkets) are primarily located in Accra. The overseas marketing of primary agricultural products is effected through governmental marketing boards, which use trading companies and cooperatives as agents to purchase commodities from the producers. A value added tax of 12.5% applies to all consumer goods and services. An excise tax applies for certain products such as cigarettes and alcohol.

Normal business hours are from 8 AM to noon and 2 to 4:30 or 5 PM, Monday through Friday; some companies also open on Saturday morning. Banks are open from 8:30 AM to 2 PM, Monday through Thursday, and to 3 PM on Friday. English is widely spoken.

³¹FOREIGN TRADE

Cocoa exports from Ghana produce almost a fifth of commodity export revenues (18%), and a competitive percentage of world cocoa exports (7.8%). The mining industry receives the largest percentage of export money, by selling gold, diamonds, base metals (37%), and aluminum (9.1%). Wood exports were also substantial (5.6%). Imports included capital equipment, petroleum, consumer goods, and foods, most notably rice.

In 2004, exports reached \$3.01 billion (FOB—free on board), while imports grew to \$3.7 billion (FOB). The bulk of exports went to Mexico (69.8%), the Netherlands (3.7%), and the United Kingdom (3%). Imports mainly came from Nigeria (12.6%), China (11.4%), the United Kingdom (6.6%), the United States (6.4%), France (4.9%), and the Netherlands (4.2%).

2,720.1 18.0 239.3 202.4	-1,004.0 408.5 72.4 -81.6
18.0 239.3 202.4	408.5 72.4
239.3 202.4	72.4
202.4	,
202	-81.6
107.0	
137.9	-41.9
124.2	-40.9
	82.9
190.0	-118.6
104.7	-41.5
101.6	-42.0
14.0	38.9
	190.0 104.7 101.6

	-713.7 76.1 62.4 -273.7 -156.9 1,399.2	254. 347.
Imports 3,2 Exports 2,5 Balance on services Balance on income Current transfers Capital Account Financial Account Direct investment abroad Direct investment in Ghana	76.1 62.4 -273.7 -156.9	347.
Exports 2,5 Balance on services Balance on income Current transfers Capital Account Financial Account Direct investment abroad Direct investment in Ghana	62.4 -273.7 -156.9	347.
Balance on services Balance on income Current transfers Capital Account Financial Account Direct investment abroad Direct investment in Ghana	-273.7 -156.9	347.
Balance on income Current transfers Capital Account Financial Account Direct investment abroad Direct investment in Ghana	-156.9	347.
Current transfers Capital Account Financial Account Direct investment abroad Direct investment in Ghana		347.
Capital Account Financial Account Direct investment abroad Direct investment in Ghana	1,399.2	347.
Financial Account Direct investment abroad Direct investment in Ghana		347.
Direct investment abroad Direct investment in Ghana		347.
Direct investment in Ghana		
2. Cot invocanione in Grana		
Dantfalia increator and accepts	136.7	
Portiono investment assets		
Portfolio investment liabilities		
Financial derivatives		
Other investment assets	68.0	
Other investment liabilities	142.6	
Net Errors and Omissions		-46.
Reserves and Related Items		-555.
() data not available or not significant.		

³²BALANCE OF PAYMENTS

The US Central Intelligence Agency (CIA) reported that in 2000 the purchasing power parity of Ghana's exports was \$1.94 billion while imports totaled \$2.83 billion resulting in a trade deficit of \$890 million.

The International Monetary Fund (IMF) reported that in 2000 Ghana had exports of goods totaling \$1.9 billion and imports totaling \$2.74 billion. The services credit totaled \$504 million and debit \$597 million.

Exports of goods and services reached \$3.3 billion in 2004, up from \$3.1 billion in 2003. Imports grew from \$4 billion in 2003, to \$5 billion in 2004. The resource balance was consequently negative in both years, reaching -\$905 million in 2003, and -\$1.6 billion in 2004. The current account balance was positive, slightly decreasing from \$124 million in 2003, to \$107 million in 2004. Foreign exchange reserves (including gold) grew to \$1.5 billion in 2004, covering less than four months of imports.

³³BANKING AND SECURITIES

The Bank of Ghana, established in 1957, is the central bank. Commercial banking services are rendered mainly by the Commercial Bank of Ghana (worth approximately \$30 million in 1999); and SSB Bank Limited (worth about \$80 million in 1999). Two British banks, Barclays Bank of Ghana Ltd. and the Standard Chartered Bank of Ghana Africa Ltd. (both 40% state-owned), together had 67 branches in 1993. Other commercial banks include The Trust Bank Limited, The Agricultural Development Bank, Agricultural Bank Limited, Bank for Housing and Construction Limited, National Investment Bank Limited, Cooperative Bank Limited, Prudential Bank Limited, and International Commercial Bank Limited

Merchant banks include the Merchant Bank of Ghana Limited, Ecobank Ghana Limited, CAL Merchant Bank Limited, First At-

lantic Merchant Bank Limited, and Metropolitan and Allied Bank Limited.

The International Monetary Fund reports that in 2000, currency and demand deposits—an aggregate commonly known as M1—were equal to \$478.0 million. In that same year, M2—an aggregate equal to M1 plus savings deposits, small time deposits, and money market mutual funds—was \$975.6 million. The discount rate, the interest rate at which the central bank lends to financial institutions in the short term, was 27%.

A stock exchange was opened in Accra in 1987. By 1994, the tiny exchange was up nearly 300%. International mutual fund managers and other foreign investors have shown increasing interest in Ghana, and in 1998, the Ghana Stock Exchange (GSE) was judged the best performing bourse in emerging markets. In 2004, a total of 29 companies were listed on the GSE, which had a market capitalization that same year of \$2.644 billion. The GSE rose 91.3% from the previous year in 2004 to 6,798.5.

³⁴INSURANCE

In 1962, the government set up the State Insurance Corp. (SIC) with the primary aims of tightening control over the activities of insurance companies (including their investment policies) and providing insurance coverage for the government and governmental bodies. In 1972, the SIC started a new subsidiary, the Ghana Reinsurance Organization, to curb the outflow of reinsurance premiums from the country. Insurance services were available as of 1997 through 16 companies, five of them classified as foreign (although a 1976 law required the latter to distribute 20% of equity to the government and 40% to Ghanaian partners). In 1999, there were 21 insurance companies operating in Ghana.

³⁵PUBLIC FINANCE

Ghana turned to the IMF as the economy approached bankruptcy in 1983. The IMF-sponsored stabilization program, known as the ERP (Economic Recovery Program), was pursued vigorously through its several phases, and borrowing from the IMF came to a temporary end in 1992. Many changes took place in the ten years of the program. The currency was devalued repeatedly; foreign exchange was auctioned. The cocoa sector was revamped, starting with higher producer prices, and privatized. Ghana's civil service was one of Africa's largest, therefore the number of civil service employees was reduced; and the state attempted to unburden itself of its parastatals. A systematic program removed government subsidies, and tax collection procedures were strengthened. From 1995 to 1997, another IMF-backed structural adjustment program continued privatization, but public sector wage increases and defense spending countered austerity measures. Ghana's budgets have habitually been in deficit, financed mainly through the domestic banking system, with consequent rapid increases in the money supply and the rate of inflation. The third phase of the IMF program began in 1998, focusing on financial transparency and macroeconomic stability. In 2001, Ghana sought debt relief under the Heavily Indebted Poor Country (HIPC) program and reached decision point in early 2002.

The US Central Intelligence Agency (CIA) estimated that in 2005 Ghana's central government took in revenues of approximately \$3.2 billion and had expenditures of \$3.5 billion. Revenues

minus expenditures totaled approximately -\$290 million. Public debt in 2005 amounted to 80.1% of GDP. Total external debt was \$7.084 billion.

³⁶TAXATION

The basic corporate tax rate is 30% for all companies. However, companies that are listed for the first time on the Ghana Stock Exchange are given a 25% rate for three years. The 25% rate also is applied to hotels. Income from nontraditional exports is taxed at an 8% rate. Dividends and capital-gains are each taxed at 10%. A personal income tax ranging from 5%, to 35% for foreign nationals and rich citizens is also levied. As of 30 December 1998, Ghana's sales tax of 15% was replaced by value-added tax (VAT) with a standard rate of 10%. As of 6 January 2000, the standard VAT rate was increased to 12.5%. Exempt from the VAT are vaccines, other specified drugs, and salt. A salary tax of 5% on employees and 12.5% on employers finances the Social Security and National Insurance Trust pension program. There are also property (.05%) and excise taxes, a 0-15% gift tax, and a 2.5% national Health Insurance levy on all goods and services except those that are exempted.

³⁷CUSTOMS AND DUTIES

Ghana uses the Harmonized Commodity Coding System (HS) to classify goods. The ad valorem tax is assessed with the Customs Valuation Code (CVC) formulated by the World Trade Organization. In 1999, duty on most machinery and capital goods was 0%, the duty for raw materials and intermediate goods 10%, and the duty on most consumer goods 20%. The 12.5% VAT is also applied to imports on the basis of cost, insurance and freight (CIF) plus the duty. There are import restrictions on cigarettes, narcotics, mercuric medicated soap, toxic waste, contaminated goods, foreign soil, and counterfeit notes and coins of any country. The import license system was abolished in 1989, but a permit is still required for the import of drugs, communications equipment, mercury, gambling machines, handcuffs, arms and ammunition, and live plants and animals. There are no controls on exports.

Ghana is a member of ECOWAS. The country also created free zones in May 1996, one located in the Greater Accra Region and two other sites at Mpintsin and Ashiem. The seaports and airport also qualify as free zones, as do companies that export more than 70% of products. These companies receive a ten-year corporate tax holiday and zero import tax.

³⁸FOREIGN INVESTMENT

Before the 1983 Economic Recovery Program, nationalized enterprise was the cornerstone of Ghanaian investment policy. Under the supervision of the IMF and World Bank, the government styled its policies on the model of a number of Asian countries where encouragement of the private sector and foreign direct investment (FDI) are considered essential to sustained economic growth. The principal law on FDI is the Ghana Investment Promotion Center (GIPC) Law of 1994, which governs investments in all sectors except minerals and mining (under the Minerals and Mining Act of 1986 as amended in 1994 and administered by the Minerals Commission), oil and gas (under the Petroleum Exploration and Production Law of 1984 administered by the Ghana Na-

tional Petroleum Corporation—GNOC), and the free trade zones, established in 1996. The 1994 investment code guarantees the free transferability of dividends, loan repayments, licensing fees, and the repatriation of capital; provides guarantees against expropriation; and provides for dispute arbitration. Foreign investors are not subject to differential treatment on taxes, prices, or access to foreign exchange, imports, and credit.

The GIPC is responsible for promoting direct investment in Ghana. The only performance requirements are that a foreign investor must have at least \$10,000 in capital for joint ventures, \$50,000 for wholly foreign-owned ventures, and \$300,000 for trading companies, and that the latter must employ at least 10 Ghanaians. The free trade zone consists of land near the seaports of Tema and Takoradi and the Kotoka Airport. To qualify for free zone incentives—a year corporate tax holiday and zero duty on imports—the business must export at least 70% of its output. Small enterprises—petty trading, taxi services with less than 10-car fleets, beauty and barber shops, small scale mining, pool betting businesses, and lotteries besides soccer—are reserved for Ghanaians.

Since 2000, the government has transformed its general foreign investment promotion strategy to specific firm target promotion directed at production centers of Europe and Asia. The objectives of the program are to attract firms that seek to local and sub-regional markets and which contribute to value-added production using raw materials available in Ghana.

Because a number of different agencies are involved in the promotion and monitoring of FDI in Ghana, published statistics tend to be unreliable and unreconciled. For the period 2000 to 2002, the GIPC reported it had licensed 510 projects representing a total investment of \$351.2 million, \$297.9 million of which was FDI and \$53.3 million local funds. Of these, 342 were joint ventures and 169 wholly foreign-owned. From 1997 to 1999, FDI averaged \$66.7 million a year (UNCTAD estimates), compared to the \$100 million a year 2000 to 2002. In the first quarter of 2003, FDI was reported at a record-setting pace of \$56.7 million, \$49.7 million of which was for projects in the service sector. By the end of the year, capital inflows reached \$88 million. In the first three quarters of 2004, FDI levels jumped to \$85 million.

The major foreign investment projects in Ghana have been in mining and manufacturing. The United Kingdom has been the largest foreign investor, with investments exceeding \$750 million, primarily through Lonmin Plc's 32% stake in the Ashanti Goldfields Corporation, In 2003, Lonmin was in the process of selling its stake to Anglogold of South Africa, which was negotiating taking over the Ashanti Goldfields. The largest firm operating in Ghana is Valco, operated by the American company, Kaiser and Reynolds Aluminum, whose guaranteed use of electric power for aluminum refining made possible the building of the Volta Dam and its hydroelectric generating plant. In early 2003, a drought caused an energy crisis in Ghana and brought Valco's operations to a near standstill. Other American companies operating in Ghana include Teberebie Golfields Limited, CMS Generation (independent power producer), Affiliated Computer Services (since 2000, involved in developing offshore business process outsourcing projects), Regimanuel-Gray Limited (construction), Coca-Cola Company, Phyto-Riker (pharmaceuticals), Westel (ICT company formed by the partnership of Western Wireless International and Ghana National Petroleum Company), Pioneer Foods (Star-Kist Tuna), Union Carbide, Amoco, ChevronTexaco, and ExxonMobile.

³⁹ECONOMIC DEVELOPMENT

Recent economic policy has aimed at correcting basic problems in every phase of the economy: unemployment (20% in 1997), low productivity, high production costs, the large foreign debt (\$5.96 billion in 2001), low savings and investing, inflation (25% in 2001), and high private and government consumption. The country relies heavily on financial assistance from international lenders including the World Bank and the International Monetary Fund (IMF). Conditions of the loans include progress in privatizing state-owned enterprises and achieving macroeconomic performance targets.

The government's recently launched Vision 2020 plan aims at making Ghana a middle-income country through free-market reforms over the course of the next 25 years. Key elements of the plan include increased privatization of parastatals, a friendlier environment for foreign investment, renewed efforts to facilitate private-sector growth, and improvements in infrastructure and social welfare. By 2003, about two-thirds of 300 state-owned enterprises had been sold to private owners. During 1999, Japan announced the donation of \$16.5 million to import machinery, spare parts, and industrial materials. The US energy firm CMS announced planned to build a new electric generating unit, alleviating fears of further power outages.

In 2002, Ghana reached decision point on the IMF/World Bank's Heavily Indebted Poor Countries (HIPC) initiative, and was to receive \$3.7 billion in debt relief. The relief will allow Ghana to increase spending on education, health, programs to benefit rural areas, and improved governance. Ghana raised electricity, fuel, and municipal water rates, and raised taxes to stabilize its fiscal position, as part of the agreed-upon debt relief plan. In 2003, Ghana negotiated a three-year \$258 million Poverty Reduction and Growth Facility (PRGF) Arrangement with the IMF, to support the government's economic reform program for 2003–05.

The economic growth from previous years was expected to continue in coming years. Agricultural production was expected to pick up, particularly in cocoa and food crops. The service sector was also anticipated to expand with improvements in the telecommunications, transport, and tourist sectors. The mining sector will benefit from increased investments in the gold production. The manufacturing sector, on the other hand, will continue to suffer because of the high inflation, increasing imports, and the strong exchange rate.

⁴⁰SOCIAL DEVELOPMENT

A social insurance system, initiated in 1965, covers all employed persons, with a special system for the military. There is voluntary coverage for the self-employed. Pensions are funded by 5% contributions from employees and 12.5% contributions from employers. The minimum pension is set at 50% of the average annual salary. There are no sickness or maternity benefits provided, however, employed persons receive worker's compensation. Agricul-

tural workers and subsistence farmers are excluded from coverage in these programs.

Women play a prominent role in agriculture and domestic trade, and are represented at the highest levels of political life. Traditional courts, however, often deny women inheritance or property rights. Traditional customs also violate the human rights of children, including facial scarring and female genital mutilation. Violence against women is common and seldom reported. Among the Ewe ethnic group, a traditional practice called trokosi allows an individual or family to enslave a virgin daughter to a local priest or shrine for as long as three years as a means of assuring atonement for crimes committed by members of the family. In 2004 there were reports of 100 girls enslaved in that tradition. Child labor and forced marriage continue.

Ethnic tensions and violence continue in the northern region. Some human right abuses continue, although significant improvements were made. Discrimination against persons with HIV/AIDS remains a problem, thus discouraging people from seeking testing.

⁴¹HEALTH

Waterborne parasitic diseases are a widespread health hazard and the creation of Lake Volta and related irrigation systems has led to an increase in malaria, sleeping sickness, and schistosomiasis. The upper reaches of the Volta basin are seriously afflicted with onchocerciasis, a filarial worm disease transmitted by biting flies. Lymphatic filians in some remote villages of Ghana affect between 9.2 to 25.4% of the population. Control of filariasis in remote areas has been difficult. In 1997, efforts were made to vaccinate children up to one year old against tuberculosis, 72%; diphtheria, pertussis, and tetanus, 60%; polio, 61%; and measles, 59%. Total health care expenditure was estimated at 4.7% of GDP. In 2000, 64 % of the population had access to safe drinking water and 63% had adequate sanitation.

As of 2004, there were an estimated 9 physicians, 64 nurses, and 20 midwives per 100,000 people. Approximately 60% of the population had access to health care services.

In 2002, Ghana's estimated birth rate was 28 per 1,000 people. About 22% of Ghana's married women (ages 15 to 49) used contraception as of 2000. The total fertility rate in 2000 was 4.2 children for each woman's childbearing years. An estimated 8% of all births in 1999 were low birth weight. In 2005, the infant mortality rate was 56.36 per 1,000 live births, and the overall death rate in 2002 was estimated at 10.3 per 1,000 people. Life expectancy in Ghana was estimated at 58.47 years in 2005.

Twenty-six percent of all children under five were malnourished in 2000. Goiter was present in 33% of school-age children. The HIV/AIDS prevalence was 3.10 per 100 adults in 2003. As of 2004, there were approximately 350,000 people living with HIV/AIDS in the country. There were an estimated 30,000 deaths from AIDS in 2003. Two other common diseases were tuberculosis and measles. Cholera is still prevalent.

Thirty percent of all women in Ghana have undergone female genital mutation. Currently, Ghana's government has prohibited this under specific laws.

⁴²HOUSING

About 72% of all housing in Ghana are traditional compound houses, which consist of a large U-shaped structure with a shared central courtyard. There are usually seven or more rooms per structure. There are some flats and other types of housing in urban areas. In rural areas, wood, mud, or cement huts with sheet iron or mud roofs are more common. Overcrowding, defined as 2.5 persons or more per room, affects about 44.5% of all households. In rural areas, about 52% of the population use latrine sewage systems; 47% have no specific sewage systems. About 51% of rural dwellings are owner occupied. These are typically mud or mud brick huts. In urban areas, less than 20% of all housing units are owner occupied. As of 2001, about 76% of urban and 46% of rural households had access to adequate water supplies. According to the latest available information, housing units in the 1980s numbered 2,458,000, with 5.2 people per dwelling.

Ghana's housing needs have been increasing as the main towns grow in population. In 1982, the government established the State Housing Construction Co. to help supply new low-cost dwelling units. The Bank for Housing and Construction finances private housing schemes on a mortgage basis. Under another housing ownership scheme, civil servants may acquire accommodations on purchase-lease terms. The Cocoa Marketing Board, the Social Security and National Insurance Trust, and other organizations have also invested in housing projects; nevertheless, most houses continue to be built without government assistance. Foreign mining companies provide housing for all their overseas employees and many of their African workers.

Recognizing that most private homes are too expensive for many citizens, the government has been working on programs addressing land and material costs and long-term financing for constructions. From 2001–2004, the government had planned to build about 20,000 housing units.

⁴³EDUCATION

Most of the older schools, started by Christian missions, have received substantial financial help from the government, but the state is increasingly responsible for the construction and maintenance of new schools. Primary education has been free since 1952 and compulsory since 1961. Primary school lasts six years and is followed by six years of secondary schooling (at junior and senior levels). At the upper secondary level, students may choose to attend a three-year technical school. The academic year runs from September to June.

In 2001, about 41% of children between the ages of three and five were enrolled in some type of preschool program. Primary school enrollment in 2003 was estimated at about 63% of age-eligible students. The same year, secondary school enrollment was about 33% of age-eligible students. It is estimated that about 62% of all students complete their primary education. The student-to-teacher ratio for primary school was at about 32:1 in 2003; the ratio for secondary school was about 19:1. In 2003, private schools accounted for about 18% of primary school enrollment and 11% of secondary enrollment.

Ghana has three main universities: the University of Ghana, in Legon, outside Accra; the University of Science and Technology in Kumasi; and the University of Cape Coast. In 2003, about 3% of

the tertiary age population were enrolled in some type of higher education program. The adult literacy rate for 2004 was estimated at about 54%, with 62.9% for men and 45.7% for women.

As of 2003, public expenditure on education was estimated at 4.1% of GDP.

⁴⁴LIBRARIES AND MUSEUMS

The Ghana Library Board maintains the Accra Central Library, 13 regional libraries, 47 branch libraries, mobile units, and children's libraries, with combined holdings of over three million volumes in 2002. The University of Ghana (Balme Library) in Legon has holdings of around 362,000 volumes and is the largest research library in Ghana. The University of Science and Technology Library has 310,000 volumes. The Research Library on African Affairs (formerly the George Padmore Memorial Library), which opened in Accra in 1961, maintains a collection of publications on various aspects of Africa.

The Ghana National Museum, in Accra, founded by the University College of Ghana and now operated by the Museum and Monuments Board, contains hundreds of exhibits illustrating the culture, history, and arts and crafts of Ghana and West Africa. The West African Historical Museum at Cape Coast, sponsored by the Museum and Monuments Board and the University of Cape Coast, opened in 1971. The Ghana National Museum of Science and Technology is at Accra. There are regional museums at Ho and Kumasi, which is also home to the Ghana Armed Forces Museum. The University of Ghana has several museums in Legon, maintained by the departments of geology and archaeology, and a teaching museum run by the Institute of African Studies.

⁴⁵MEDIA

In 2003, there were an estimated 13 mainline telephones for every 1,000 people; about 154,800 people were on a waiting list for telephone service installation. The same year, there were approximately 35 mobile phones in use for every 1,000 people.

The National Communications Authority (NCA) is responsible for broadcast media licensing. The government-owned Ghana Broadcasting Corp. makes radio services available throughout the country in English and six other languages; an international radio service beams programs in English, French, and Hausa to all parts of Africa. A government-owned television service was established in 1965. In 2004, there was a total of 12 state-owned and 117 privately owned radio stations nationwide. There were 3 semiprivate television stations, 1 government station, and 3 cable networks. In 2003, there were an estimated 695 radios and 53 television sets for every 1,000 people. The same year, there were 3.8 personal computers for every 1,000 people and eight of every 1,000 people had access to the Internet. There was one secure Internet server in the country in 2004.

In 2004, there were 50 newspapers throughout the country including 3 government-owned dailies, 2 government-owned weeklies, and many smaller privately owned newspapers. Most newspapers circulated only in regional capitals. The most prominent papers, with 2002 circulation figures, were *The Daily Graphic* (circulation 100,000) and *Ghanaian Times* (40,000), both government owned. *The Daily Telegraph* (10,000) is independent. Weeklies, with their 2002 circulation, include the *Weekly Spectator* (165,000), *The Mirror* (90,000), *The Ghanaian Chronicle* (60,000), *Graphic Sports*

(60,000), *Echo* (40,000), and *Evening News* (30,000). All papers are printed in English.

The government dominates all media, and though it is said to tolerate the small independent print media, it is reported to repress dissenting opinions during election times. The constitution does provide for free speech and press.

⁴⁶ORGANIZATIONS

Cooperatives have played an important role in marketing agricultural produce, especially cocoa. The Cocoa Research Institute of Ghana promotes growth and development in the national cocoa industry and sponsors research in techniques for processing cocoa, coffee, shea, and kola. Their work is extended through the Ghana Cocoa Marketing Board. The National Chamber of Commerce, with headquarters in Accra, has 13 district chambers. The Ghana Employers' Association strives to promote better relations between workers and business owners. There are unions for a variety of occupations.

There are professional organizations for a number of careers and many of these are dedicated to research and education within their field, such as the Ghana Medical Association. National cultural associations—including associations of writers, musicians, artists, dancers, and dramatists—have been established. The Ghana Science Association was founded in 1958. The Ghana Academy of Arts and Science was founded in 1959.

National youth organizations include the Agricultural Youth Association, the Democratic Youth League of Ghana, the Ghana Scout Association, National Union of Ghanaian Students, Presbyterian Young People's Guild of Ghana, Student Christian Movement of Ghana, Green Earth Youth Organization, and groups of the YMCA/YWCA. There are several sports associations promoting amateur competition in such pastimes as tennis, squash, baseball and track and field.

Ghana Wildlife Society is active in matters of conservation and environmental protection. The Environmental Protection Association of Ghana supports conservation and resource management efforts, but also serves as an advocate for community health and rural development issues.

Volunteer service organizations, such as the Lions Clubs and Kiwanis International, are also present. Ghana has active chapters of the Red Cross, Habitat for Humanity, and Amnesty International.

⁴⁷TOURISM, TRAVEL, AND RECREATION

Tourism has become a leading industry in Ghana due to the support of the government. Attractions include casinos, fine beaches, game reserves, and old British, Dutch, and Portuguese trading forts and castles. Indigenous dance forms and folk music thrive in rural areas, and there are many cultural festivals. The National Cultural Center is in Kumasi, the capital of the Ashanti region, an area rich in traditional Ghanaian crafts. There is an Arts Center in Accra, as well as the National Museum, the Alwri Botanical Gardens, and the burial place of W.E.B. Du Bois. Football (soccer) is the main sport of Ghana, although cricket, boxing, body building, golf, basketball, and track and field are also popular. Visas, proof of sufficient funds, and an onward/return ticket are required of all visitors, as well as proof of yellow fever vaccination. In 2002, about 483,000 tourists arrived in Ghana. There were 15,453 hotel rooms

with 19,648 beds. Tourism expenditure receipts totaled \$441 million in 2003.

In 2005, the US Department of State estimated the cost of staying in Accra at \$171 per day. Daily expenses in Kumasi and other areas were less at \$132.

⁴⁸FAMOUS GHANAIANS

J. E. Casely Hayford (1867–1930), for 13 years a member of the Legislative Assembly, is remembered as a leading public-spirited citizen. Dr. J. E. K. Wegyir Aggrey (1875–1927), noted educational reformer, played a large part in the development of secondary education. Sir Henley Coussey (1891–1958) and Sir Emmanuel Quist (1882–1959) were distinguished jurists.

Persons from overseas who played a great part in the progress of Ghana were the Rev. Alexander Gordon Fraser (1873–1962), the first principal of Achimota School; Sir (Frederick) Gordon Guggisberg (1869–1930), who took the first steps toward Africanization of the public service and was instrumental in founding Achimota School; and Sir Charles Noble Arden-Clarke (1898–1962), who was governor of the Gold Coast during the preparatory years of independence (1948–57) and the first governor-general of Ghana. The writer, sociologist, and civil rights leader W(illiam) E(dward) B(urghardt) Du Bois (b.US, 1868–1963) settled in Ghana in 1961 and is buried in Accra.

Kwame Nkrumah (1909–72), the first president of the republic, served in that capacity until the military coup of February 1966; he died in exile in Guinea. J. B. Danquah (1895–1965), a lawyer, was named vice-president of the UGCC at the time of its founding in 1947. Detained along with Nkrumah after the Accra riots in 1948, he later helped to found the GCP. Arrested by Nkrumah in 1961, and again in 1964, he died in prison in 1965. Kofi Abrefa Busia (1913–78), a noted sociologist, was prime minister from October 1969 to January 1972. Flight-Lieut. Jerry (John) Rawlings (b.1947), the son of a Scottish father and a Ghanaian mother, led successful military coups in 1979 and 1981. He was elected president in 1992, and reelected in 1996. John Kufuor (b.1938) became president in 2001. Kofi Annan (b.1938) became secretary general of the United Nations in 1996.

⁴⁹DEPENDENCIES

Ghana has no territories or colonies.

⁵⁰BIBLIOGRAPHY

Bowditch, Nathaniel H. *The Last Emerging Market: from Asian Tigers to African Lions?: The Ghana File*. Westport, Conn.: Praeger, 1999.

Conrad, David C. Empires of Medieval West Africa: Ghana, Mali, and Songhay. New York: Facts On File, 2005.

Edgerton, Robert B. The Fall of the Asante Empire: The Hundredyear War for Africa's Gold Coast. New York: The Free Press, 1995.

Greene, Sandra E. Sacred Sites and the Colonial Encounter: A History of Meaning and Memory in Ghana. Bloomington: Indiana University Press, 2002.

Kamoche, Ken M. (ed.). *Managing Human Resources in Africa*. New York: Routledge, 2004.

Lentz, Carola and Paul Nugent (eds.). *Ethnicity in Ghana: The Limits of Invention*. New York: St. Martin's Press, 2000.

Newell, Stephanie. *Literary Culture in Colonial Ghana*. Bloomington: Indiana University Press, 2002.

Osei, Akwasi P. Ghana: Recurrence and Change in a Post-Independence African State. New York: P. Lang, 1999.

Owusu-Ansah, David. *Historical Dictionary of Ghana*. 3rd ed. Lanham, Md.: Scarecrow Press, 2005.

——. *Historical Dictionary of Ghana*. [computer file] Boulder, Colo.: netLibrary, Inc., 2000.

Salm, Steven J. *Culture and Customs of Ghana*. Westport, Conn.: Greenwood Press, 2002.

Zeilig, Leo and David Seddon. *A Political and Economic Dictionary of Africa*. Philadelphia: Routledge/Taylor and Francis, 2005.

Zuboff, Shoshana. The Support Economy: Why Corporations Are Failing Individuals and the Next Episode of Capitalism. New York: Viking, 2002.





GUINEA

Republic of Guinea République de Guinée

CAPITAL: Conakry

FLAG: The national flag is a tricolor of red, yellow, and green vertical stripes.

ANTHEM: Liberté (Liberty).

MONETARY UNIT: The syli (s), of 100 cauris, was introduced in October 1972, replacing the Guinea franc (GFr); s1 = 10 old Guinea francs. In January 1986 the Guinea franc (GFr) of 100 centimes was restored on a one-to-one basis with the syli. There are notes of 25, 50, 100, 500, 1,000, and 5,000 GFr. GFr1 = \$0.00036 (or \$1 = GFr2,810) as of 2005.

WEIGHTS AND MEASURES: The metric system is the legal standard.

HOLIDAYS: New Year's Day, 1 January; Labor Day, 1 May; Anniversary of Women's Revolt, 27 August; Referendum Day, 28 September; Independence Day, 2 October; Armed Forces Day, 1 November; Day of 1970 Invasion, 22 November; Christmas, 25 December. Movable religious holidays include 'Id al-Fitr, 'Id al-'Adha', and Easter Monday.

TIME: GMT.

¹LOCATION, SIZE, AND EXTENT

Guinea, on the west coast of Africa, has an area of 245,857 sq km (94,926 sq mi), extending 831 km (516 mi) se–nw and 493 km (306 mi) NE–sw. Comparatively, the area occupied by Guinea is slightly smaller than the state of Oregon. Bordered on the N by Senegal, on the N and NE by Mali, on the E by Côte d'Ivoire, on the s by Liberia and Sierra Leone, on the w by the Atlantic Ocean, and on the NW by Guinea-Bissau, Guinea has a total boundary length of 3,719 km (2,311 mi), of which 320 km (199 mi) is coastline.

Guinea's capital city, Conakry, is located on the country's Atlantic coast.

²TOPOGRAPHY

Guinea owes its frontiers mainly to the accidents of the late 19th-century partition of Africa and has no geographic unity. The country can be divided into four regions: Lower Guinea (Guinée Maritime), the alluvial coastal plain; Middle Guinea, the plateau region of the Futa Jallon (Fouta Djalon), deeply cut in many places by narrow valleys; Upper Guinea (Haute Guinée), a gently undulating plain with an average elevation of about 300 m (1,000 ft), savanna country broken by occasional rocky outcrops; and the forested Guinea Highlands (Guinée Forestière), composed of granites, schists, and quartzites, including Mt. Nimba (1,752 m/5,747 ft), the highest peak in the country, at the juncture of Guinea, Liberia, and Côte d'Ivoire. The Niger River and its important tributary the Milo have their source in the Guinea Highlands; the Gambia River and Senegal River (whose upper course is called the Bafing in Guinea) rise in the Futa Jallon.

³CLIMATE

The coastal region and much of the inland area have a tropical climate with a long rainy season of six months, a relatively high and uniform annual temperature, and high humidity. Conakry's year-round average high is 29°C (84°F), and the low is 23°C (73°F); its average rainfall is 430 cm (169 in) per year. April is the hottest month; July and August are the wettest. Rainfall in the Futa Jallon is much less (about 150–200 cm/60–80 in) and more irregular, and temperatures are lower; moreover, the daily temperature range is much greater, especially during the dry season. In Upper Guinea, rainfall is lower than in the Futa Jallon. Rainfall in the highlands averages about 280 cm (110 in) annually; temperatures are relatively equable owing to the altitude.

⁴FLORA AND FAUNA

Dense mangrove forests grow along the river mouths. Farther inland, the typical vegetation of Lower Guinea is woodland dominated by parinari, with many woody climbers and bushes below. Gum copal is common near streams. The Futa Jallon has been subject to excessive burning, and the lower slopes are characterized by secondary woodland, much sedge (catagyna pilosa), and expanses of laterite; the higher plateaus and peaks have dense forest, and some plants found nowhere else in the world have been reported on them. Savanna woodland characterizes Upper Guinea, with only tall grass in large areas; trees include the shea nut, tamarind, and locust bean. There is rain forest along the border with Liberia.

The elephant, hippopotamus, buffalo, lion, leopard, and many kinds of antelope and monkey are to be found in Guinea, as well as crocodiles and several species of venomous snakes. Birds are plentiful and diverse. As of 2002, there were at least 190 species of mammals, 109 species of birds, and over 3,000 species of plants throughout the country.

⁵ENVIRONMENT

Centuries of slash-and-burn agriculture have caused forested areas to be replaced by savanna woodland, grassland, or brush. Dur-

ing 1981–85, some 36,000 ha (89,000 acres) of land were deforested each year. Between 1990-1995, Guinea lost an average of 1.14% of its forest and woodland area each year. Mining, the expansion of hydroelectric facilities, and pollution contribute to the erosion of the country's soils and desertification.

Water pollution and improper waste disposal are also significant environmental problems in Guinea. In 1994, water-borne diseases contributed to an infant mortality rate of 145 per 1,000 live births. The nation has 226 cu km of renewable water resources with 87% used in farming activity. Only about 35% of the people living in rural areas do not have pure water.

In 2003, less than 1% of the total land area was protected by the state. Human encroachment and hunting have reduced Guinea's wildlife, especially its large mammals, and overfishing represents a threat to the nation's marine life. A nature reserve has been established on Mt. Nimba as a UNESCO World Heritage Site. There are also 12 Ramsar wetland sites. According to a 2006 report issued by the International Union for Conservation of Nature and Natural Resources (IUCN), the number of threatened species included 18 types of mammals, 10 species of birds, 1 type of reptile, 5 species of amphibians, 8 species of fish, 3 species of invertebrates, and 22 species of plants. Threatened species included the African elephant, Diana monkey, and Nimba otter-shrew.

⁶POPULATION

The population of Guinea in 2005 was estimated by the United Nations (UN) at 9,453,000, which placed it at number 83 in population among the 193 nations of the world. In 2005, approximately 3% of the population was over 65 years of age, with another 44% of the population under 15 years of age. There were 105 males for every 100 females in the country. According to the UN, the annual population rate of change for 2005–2010 was expected to be 2.7%, a rate the government viewed as too high. Fertility was six births per woman in 2005. The projected population for the year 2025 was 15,806,000. The population density was 39 per sq km (100 per sq mi).

The UN estimated that 33% of the population lived in urban areas in 2005, and that urban areas were growing at an annual rate of 4.59%. The capital city, Conakry, had a population of 1,366,000 in that year. Other large towns include Kankan (100,192), Labé, Nzérékoré, Boké, and Siguiri.

⁷MIGRATION

After independence from France in 1958, Guineans left the country in increasing numbers, mostly for Senegal and Côte d'Ivoire. In the early and mid-1980s, probably two million Guineans were living abroad, perhaps half of them in Senegal and Côte d'Ivoire. Many of them returned after the end of the Sékou Touré regime in 1984.

In 1997, Guinea had the highest number of refugees of any West African nation. There were around 420,000 Liberians and around 250,000 from Sierra Leone in Guinea. These refugees escaped from the fighting in their respective countries. The voluntary repatriation program begun for Liberians in March 1998 was suspended at the resumption of fighting. Out of the 120,000 who opted for repatriation, some 80,000 were returned before the Guinean-Liberian border was closed. In 2000, conditions in Sierra Leone were not yet conducive to repatriation and 150,000 refugees from that nation remained in Guinea. The total number of refugees remaining

in Guinea in 2000 was 427,200. By the end of 2004, this number decreased to 139,252 refugees, mainly from Liberia and Sierra Leone, and 6,310 asylum seekers from Liberia, Côte d'Ivoire, and Sierra Leone. However, 4,700 Guineans applied for asylum, mainly to France, the United Kingdom, Canada, and the United States. In that same year 22,473 Liberians were voluntarily repatriated from Guinea. However, a population of 145,569 people, more than half living in camps, remained of concern to the United Nations High Commissioner for Refugees (UNHCR). In 2005, the net migration rate was estimated as -2.99 migrants per 1,000 population. The government views the migration levels as satisfactory.

⁸ETHNIC GROUPS

Of Guinea's two dozen ethnic groups, three predominate: the Fulani, Malinké, and Soussou. The Fulani (sometimes called Peul), perhaps the largest single group (40% of the population), live mainly in the Futa Jallon. The Malinké, referred to in other parts of West Africa as Mandingo, and related peoples of the so-called Nuclear Mandé group (30%), live in eastern Guinea and are concentrated around Kankan, Beyla, and Kouroussa. The Soussou (20%), with related groups, are centered farther west and along the coast in the areas around Conakry, Forécariah, and Kindia. Related to them are the Dialonké, living farther east in Middle Guinea and western Upper Guinea. Smaller tribes make up the remaining 10% of the population. Toward the southeast, in the Guinea Highlands near the borders of Liberia and Côte d'Ivoire, are various Kru or peripheral Mandé groups; among them are the Kissi around Quéckédou, the Toma around Macenta, and the Koranko near Kissidougou. Notable among the 3,500 or so non-Africans are Lebanese and Syrians.

⁹LANGUAGES

French is the official language and the language of administration. In 1967, a cultural revolution was announced for the purpose of "de-Westernizing" Guinean education. A literacy program begun in 1968 sought eventually to teach all citizens to speak and write one of the eight principal local languages: Malinké (Maninkakan), Fulani (Poular), Soussou, Kpelle (Guerzé), Loma (Toma), Kissi, Coniagui, and Bassari, all of which belong to the Niger-Congo language group. After the fall of the Touré regime in 1984, French was again emphasized; however, the tribal languages are still spoken.

¹⁰ RELIGIONS

About 85% of all Guineans, particularly the Fulani and Malinké, are Muslims; about 10% follow various Christian faiths; and most of the remaining 5% practice traditional African religions. Most Muslims belong to the Sunni sect, and practices, particularly public prayers and the prescribed fasts, are often combined with animist beliefs and ceremonies. Christian missions were established in the 19th century, but converts have been few. About 10% of the population are Christian. Among Christian groups are Roman Catholics, Anglicans, Baptists, Jehovah's Witnesses, Seventh-Day Adventists, and various other evangelical churches. There are a small number of Baha'is, Hindus, Buddhists, and observers of traditional Chinese religions. About 5% of the population follow traditional indigenous practices and beliefs.

The constitution provides for freedom of religion and this right is generally respected in practice. Though there is no state religion, some have claimed that Islam is generally favored by the



LOCATION: 8° to 15° w; 7°35′ to 12°30′ N. BOUNDARY LENGTHS: Senegal, 330 kilometers (205 miles); Mali, 932 kilometers (579 miles); Côte d'Ivoire, 605 kilometers (376 miles); Liberia, 563 kilometers (350 miles); Sierra Leone, 652 kilometers (405 miles); Atlantic coastline, 352 kilometers (219 miles); Guinea-Bissau, 386 kilometers (240 miles). TERRITORIAL SEA LIMIT: 12 miles.

government. Certain holidays of both Islam and Christianity are recognized as public holidays. The government has met with the Interreligious Council, a group of Anglican, Catholic, and Protestant leaders, to open a dialogue on electoral and governmental reform issues.

¹¹TRANSPORTATION

Lack of an adequate transportation network has hindered the country's development. As of 2004, Guinea's railroad system totaled 837 km (675 mi) of standard and narrow gauge lines, of which the largest part consisted of a 662 km (412 mi) long, single track narrow gauge (1.000-m) line. Owned by the state, the line runs from Conakry to Kankan and was built between 1900 and 1914. There is also a 175 km (109 mi) standard gauge line. Of 30,500 km (18,953 mi) of roads, some 5,033 km (3,128 mi) were

tarred in 2002. There were 23,155 automobiles and 13,000 commercial vehicles in 1995.

Conakry has a natural deepwater harbor that handles foreign cargo (mostly bauxite and alumina). Port modernization is scheduled with aid from the IDA, the African Development Bank, and the Federal Republic of Germany (FRG). A deepwater port at Kamsar, completed in 1973, handles the output of the Boké bauxite mine, as much as nine million tons a year. There are lesser ports at Kassa, Benty, and Kakande. Most rivers are of little value for navigation. A national shipping line is jointly owned with a Norwegian company. As of 2003, Guinea had 1,295 km (805 mi) of navigable inland waterways accessible by shallow draft native boats.

In 2004, there were an estimated 16 airports in Guinea, only 5 of which had paved runways as of 2005. Conakry's airport, Gbeesia, handles international jet traffic. Gbeesia, three smaller air-

fields at Labé, Kankan, and Faranah, and a number of airstrips are served by the national carrier, Air Guinée, which also flies to other West African cities and carried 36,000 passengers on domestic and international flights in 1997 (the latest year for which data was available).

¹²HISTORY

Archaeological evidence indicates that at least some stone tools found in Guinea had been made by peoples who had moved there from the Sahara, pushed perhaps by the desiccation that had occurred in the Saharan region by 2000 BC. Agriculture had been practiced along the coast of Guinea by AD 1000, with rice the staple crop.

Most of Upper Guinea fell within the area influenced by the Ghana empire at the height of its power, but none of present-day Guinea was actually within the empire. The northern half of present-day Guinea was, however, within the later Mali and Songhai empires.

The Malinké did not begin arriving in Guinea until the 13th century; nor did the Fulani come in considerable numbers until the 17th century. In 1725, a holy war (jihad) was declared in Futa Jallon by Muslim Fulani. The onslaught was directed against the non-Muslim Malinké and Fulani; and it led ultimately to the independence of the Fulani of Futa Jallon. It also gave effect to their unity within a theocratic kingdom under Almamy Karamoka Alfa of Timbo.

Meanwhile, European exploration of the Guinea coast had begun by the middle of the 15th century; it was led by the Portuguese. By the 17th century, French, British, and Portuguese traders and slavers were competing with one another. When the slave trade was prohibited during the first half of the 19th century, Guinean creeks became hiding places for slavers harried by the ships of the British Royal Navy. French rights along the coast were expressly preserved by the Peace of Paris (1814), and French—as well as British and Portuguese—trading activities expanded in the middle years of the 19th century, when trade in peanuts, palm oil, hides, and rubber replaced that in slaves. The French established a protectorate over Boké in 1849 and consolidated their rule over the coastal areas in the 1860s. This inevitably led to attempts to secure a more satisfactory arrangement with the Fulani chiefs of Futa Jallon. A protectorate was established over the region in 1881, but effective sovereignty was not secured for another 15 years.

Resistance to the French advance up the Senegal and the Niger, toward Lake Chad, came from Samory Touré, a Malinké born in Upper Guinea. He had seized Kankan in 1879 and established his authority in the area southeast of Siguiri; but his attacks had spurred the inhabitants of the area to seek aid from French troops already established at Kita in the French Sudan (Soudan Français, now Mali) in 1882. Samory had signed treaties with the French first in 1886, and also in 1890. But on various pretexts both he and the French later renounced the treaties; so hostilities resumed. His capture in 1898 marked the end of concerted local resistance to the French occupation of Guinea, Ivory Coast (now Côte d'Ivoire), and southern Mali.

In 1891, Guinea was reconstituted as a French territory separate from Senegal, of which it had hitherto been a part. Four years later, the French territories in West Africa became a federation under a governor-general. The federation remained substantially

unchanged until Guinea attained independence. In 1946, Africans in Guinea became French citizens, but the franchise was at first restricted to the Europeanized évoulés; it was not replaced by universal adult suffrage until 1957.

The End of Colonial Rule

In September 1958, Guinea participated in the referendum on the new French constitution. On acceptance of the new constitution, French overseas territories had the option of choosing to continue their existing status, to move toward full integration into metropolitan France, or to acquire the status of an autonomous republic in the new quasi-federal French Community. If, however, they rejected the new constitution, they would become independent forthwith. French president, Charles de Gaulle, had made it clear that a country pursuing the independent course would no longer receive French economic and financial aid or retain French technical and administrative officers. Anyway, the electorate of Guinea rejected the new constitution overwhelmingly. Guinea accordingly became an independent state on 2 October 1958, with Ahmed Sékou Touré, then the leader of Guinea's strongest labor union, as president.

During its first three decades of independence, Guinea evolved to become a slightly militant socialist state. The functions and membership of the ruling Parti Démocratique de Guinée (PDG) were merged with the various institutions of government, including the state bureaucracy. Thus, the unified party-state had nearly complete control over the country's economic and political life. Guinea expelled the US Peace Corps in 1966 because of alleged involvement in a plot to overthrow President Touré. Similar charges were directed against France, with which diplomatic relations were severed in 1965 and not resumed until 1975. An ongoing source of contention between Guinea and its French-speaking neighbors was the estimated half-million expatriates in Senegal and Côte d'Ivoire. Some of these were active dissidents who, in 1966, had formed the National Liberation Front of Guinea (Front de Libération Nationale de Guinée—FLNG).

International tension rose again in 1970 when some 350 men, including FLNG partisans and Africans in the Portuguese army, invaded Guinea under the leadership of white Portuguese officers from Portuguese Guinea (now Guinea-Bissau). The invasion was repulsed after one day, but this was followed by waves of arrests, detentions, and some executions. Between 1969 and 1976, according to Amnesty International, 4,000 persons were detained for political reasons, with the fate of 2,900 unknown. After an alleged Fulani plot to assassinate Touré was disclosed in May 1976, Diallo Telli, a cabinet minister and formerly the first secretary-general of the OAU, was arrested and sent to prison, where he died without trial in November.

In 1977, protests against the regime's economic policy, which dealt harshly with unauthorized trading, led to riots in which three regional governors were killed. Touré responded by relaxing restrictions, offering amnesty to exiles (thousands of whom returned), and releasing hundreds of political prisoners. Ties with the Soviet bloc were relaxed as Touré sought increased Western aid and private investment in Guinea's sagging economy.

Single-list elections for an expanded National Assembly were held in 1980. Touré was elected unopposed to a fourth seven-year term as president on 9 May 1982. According to the government

radio, he received 100% of the vote. A new constitution was adopted that month, and during the summer Touré visited the United States as part of an economic policy reversal that saw Guinea seeking Western investment to develop its huge mineral reserves. New measures announced in 1983 brought further economic liberalization; private traders were even allowed to engage in produce marketing.

Touré died on 26 March 1984 while undergoing cardiac treatment at the Cleveland Clinic; he had been rushed to the United States after being stricken in Saudi Arabia the previous day. Prime Minister Louis Lansana Béavogui then became acting president, pending elections that were to be held within 45 days. On 3 April, however, just as the Political Bureau of the ruling Guinea Democratic Party (PDG) was about to name its choice as Touré's successor, the armed forces seized power, denouncing the last years of Touré's rule as a "bloody and ruthless dictatorship." The constitution was suspended, the National Assembly dissolved, and the PDG abolished. The leader of the coup, Col. Lansana Conté, assumed the presidency on 5 April, heading the Military Committee for National Recovery (Comité Militaire de Redressement National—CMRN). About 1,000 political prisoners were freed.

Conté suppressed an attempted military coup led by Col. Diarra Traoré on 4 July 1985. Almost two years later, it was announced that 58 persons, including both coup leaders and members of Touré's government, had been sentenced to death. However, it is believed that many of them, as well as Traoré, had actually been shot days after the coup attempt. All were identified with the Malinké, who were closely identified with the Touré regime. The military regime adopted free-market policies in an effort to revive the economy.

Multiparty Democracy Initiated

Under pressure locally and abroad, Guinea embarked on a transition to multiparty democracy, albeit with considerable reluctance from the military-dominated government. Government legalized parties in April 1992, but it did not really allow them to function freely. It postponed presidential elections for over a year (until 19 December 1993) and then annulled the results from two Malinké strongholds, claiming victory with 51.7% of the vote. The Supreme Court upheld the Ministry of the Interior's decision despite official protest from the opposition. Though international opinion on the elections was divided, it was generally conceded that the elections administration had been widely manipulated in favor of the PUP candidate, and in several instances the voting process was fraudulent.

The legislative elections were delayed until 11 June 1995. These elections were supposed to have preceded the presidential elections, but the regime switched the order in 1993. The opposition felt that scheduling the presidential election first gave the incumbent an unfair advantage in both elections. International observers found significant flaws in these elections as well, and afterwards, the opposition vowed to boycott the Assembly. Factionalism within the opposition alliance, CODEM, shattered this resolve, and by the time the Assembly was convened, 71 PUP representatives and 43 members representing 8 other parties assumed their seats.

The greatest threat to Conté's power came in February 1996, when mutineers commanded tanks, fired upon the presidential palace, and seized the president. The palace was all but destroyed,

and some 30 to 50 people were killed, many of them civilians by stray bullets. Conté did strike a deal with the mutineers, agreeing to establish a multiparty grievance committee; but the committee was disbanded before it could issue its final report. No one received a death sentence, though 38 soldiers received sentences, 34 of them colonels, majors, captains, and lieutenants. Only six were Susu, and four of them received the lightest sentences. Conté gave in to the mutineers' demands by doubling soldiers' pay and taking over the defense department himself.

In December 1998, Guinea held its second round of multiparty elections. Though it was technically more acceptable than previous polling, the PUP marshaled the resources of the state and the public bureaucracy to conduct its campaign up-country. The opposition submitted a report detailing fraudulent and illegal election and campaign practices by the ruling party. Further, the Guinean Human Rights Organization and Amnesty International accused the government of routine torture—stripping, tying up, and beating opposition militants.

Before the international borders were reopened, the government seized Malinké RPG leader Alpha Condé for allegedly attempting to cross into Côte d'Ivoire. He and four RPG parliamentarians, and some 70 RPG militants were jailed. The Condé trial was repeatedly delayed, and the charges were changed to "recruitment of mercenaries with intent to overthrow the government." It was suspended shortly after it began in April 2000 when Condé's lawyers and the Court failed to agree on the legality of the arrest and the charges. Condé was being tried along with 48 others in the Cour de Sûreté de l'Etat (State Security Court).

The political climate in May 2000 was uneasy with fear that the Alpha Condé affair would drag on unresolved. Legislative and local elections were scheduled for later in the year, but the opposition renewed its calls to boycott them. Despite this adversity, municipal elections were held in June 2000 accompanied by violence in at least seven cities leading to several civilian deaths. Reports of arrests, beatings, rapes, and torture of protesters followed. The opposition indicated that it would boycott the legislative elections unless a neutral arbiter, such as an independent electoral commission, was established.

In mid-September 2000, the State Security Court convicted Condé of sedition and sentenced him to five years hard labor in prison, though later he was granted clemency. Seven of his 47 co-accused received lighter sentences, while the others were acquitted. The international community overwhelmingly condemned the trial as a mockery of justice. Condé's five-year sentence would eliminate him from running in the presidential elections slated for 2003

What amounted to a constitutional coup took place in November 2001. In one fell swoop, Conté and the PUP-dominated National Assembly amended the constitution to increase the length of a presidential term from five years to seven, and to remove term limits. The amendment also allowed the president to nominate local government officials. In June 2002 flawed parliamentary elections resulted in the ruling party's gain of a two-third's majority in the Assembly.

Conte's declining health once fueled speculation that that he might not stand for reelection in 2003. Guinea, it was also argued, risked political chaos if Conte failed to run. The army, which is deeply divided by age, ethnicity and other factors, was thought

likely to intervene. Conté did run in elections held on 21 December however; and official results indicated that he won a massive 95.3% of the vote. In turn, Mamadou Boye Barry of the UPR captured 4.6%. Since then the Conté administration continued on as it were. As of 2005, soldiers had yet to oust the elected régime. In April 2004, former Prime Minister Sidya Toure and Ba Mamadou of the Union of Democratic Forces (UFDG) were barred from traveling to neighboring Senegal. Both claimed they were on a private mission. In January 2005, Conté survived an apparent assassination attempt, when shots were fired on his motorcade in the capital. Six months later in July 2005, Alpha Condé, head of the opposition Guinean People's Rally (or RPG), returned from exile and was welcomed by thousands of supporters. The next presidential election was due in December 2010.

¹³GOVERNMENT

Guinea is a multiparty republic with a semi-authoritarian executive. Guinea's first constitution took effect on 12 November 1958 and was substantially amended in 1963 and 1974. Under the new constitution promulgated in May 1982 (but suspended in the military coup of April 1984), sovereignty was declared to rest with the people and to be exercised by their representatives in the Guinea Democratic Party (PDG), the only legal political party. Party and state were declared to be one and indivisible. The head of state was the president, elected for a seven-year term by universal adult suffrage (at age 18). A national assembly of 210 members was elected in 1980 from a single national list presented by the PDG; the announced term was five years, although the 1982 constitution and its precursors stipulated a term of seven (the assembly was dissolved after four years, in 1984). The constitution gave Assembly members control of the budget and, with the president, the responsibility to initiate and formulate laws.

Under the Touré regime there was no separation of functions or powers. The legislature, the cabinet, and the national administration were subordinate to the PDG in the direction and control of the nation. The assembly served mainly to ratify the decisions of the PDG's Political Bureau, headed by Touré, who was also president of the republic and secretary-general of the PDG. The assembly and the cabinet (appointed by Touré) implemented the decisions and orders of the party arrived at by the party congress, national conference, and the Political Bureau. Locally, PDG and government authority were synonymous.

The armed forces leaders who seized power after Touré's death ruled Guinea through the Military Committee for National Recovery (CMRN). Following the adoption by referendum of a new constitution on 21 December 1990, the CMRN was dissolved and a Transitional Committee of National Recovery (CTRN) was set up in February 1991 as the country's legislative body.

In 1993, the government created a 114-member national assembly. The assembly members are elected for a term of four years, 38 members in single-district constituencies, and 76 members by proportional representation. In July 1996, Lansana Conté created the post of prime minister; he also appointed his confidante, former Supreme Court chief justice Lamine Sidimé to the post. In December 2002, Conté reshuffled his cabinet. On 4 December 2004, Cellou Dalein Diallo became prime minister following the resignation of Lounseny Fall. Fall had resigned while on a visit to the United States.

¹⁴POLITICAL PARTIES

From 1945, when political activity began in Guinea, until about 1953, the political scene was one of loose electoral alliances that relied more on the support of traditional chiefs and of the French administration than on political programs or organized memberships. After 1953, however, these alliances rapidly lost ground to the Guinea section of the African Democratic Rally (Rassemblement Démocratique Africain-RDA), an interterritorial organization founded in 1946. This section, known as the Guinea Democratic Party (Parti Démocratique de Guinée-PDG), was formed by Marxists determined to develop an organized mass political movement that cut across ethnic differences and had a strongly nationalist outlook. Their leader was Ahmed Sékou Touré, a prominent trade union leader in French West Africa. Regarded as the great-grandson of the warrior-chief Samory who had fought the French in the late 19th century, Touré had much support in areas where Samory had fought his last battles. But his strongest backers were the Susu in Lower Guinea. In 1957, the PDG won 57 of 60 seats in Territorial Assembly elections.

Convinced that the French Community proposed by De Gaulle would not result in real independence for the people of French West Africa, Touré called for a vote against joining the Community in the referendum of 28 September 1958. Some 95% of those voting in Guinea supported Touré in opting for Guinea's complete independence. In December 1958, the opposition parties fused with Touré's PDG, making it the only political party in the country. The precipitous withdrawal of the French bureaucracy in 1958 led, almost of necessity, to the PDG's inheritance of much of the structure of government.

During the 1960s, the PDG's party machinery was organized down to the grassroots level, with local committees replacing tribal authorities, and sectional, regional, and national conferences ensuring coordination and control. In 1968, a new local unit within the PDG, the Local Revolutionary Command (Pouvoir Révolutionnaire Local—PRL) was organized. By 1973, the PRL had assumed complete responsibility for local economic, social, and political affairs. There were 2,441 PRLs in 1981, each directed by a committee of seven members and headed by a mayor. Each of the 35 regions had a party decision-making body called a Federal Congress, headed by a secretary. A 13-member Federal Committee, headed by the regional governor, was the executive body. The 170 districts had similar bodies, called sections, congresses, and committees.

The Political Bureau, nominally responsible to a Central Committee, was the PDG's chief executive body. Until the military coup that abolished the PDG in April 1984, the Political Bureau was the focus of party and national power, and its members were the most important government ministers and officials, with Touré as chairman. The PDG and its mass organizations were outlawed after the 1984 coup.

Political parties were legalized in April 1992. Within a month, more than 30 parties had been formed, a number by government ministers who helped themselves to state funds and used the state agencies to promote their campaigns. The use of government vehicles for partisan activities and the disbursement of state monies to supporters were commonplace.

By July 1992, government had banned all political demonstrations. This hampered opposition parties preparing for National

Assembly elections then scheduled for late 1992 and presidential elections scheduled for early 1993. Elections were delayed. By October 1993, 43 political parties were legally registered. At least a dozen were allied with the government Party for Unity and Progress (PUP) while nearly thirty belonged to a loose coalition, the Democratic Forum, whose objective was to present a common candidate to run against Conté. The Forum dissolved when two of its members admitted they had already made their campaign deposit, which legally entitled them to enter the race. At that point, the field of candidates widened pitting seven opposition leaders against Conté. In December 1993, despite official protests by the opposition, Lansana Conté officially won 51.7% of the vote. International observers noted isolated incidents of violence and destruction of ballot boxes, and further declared the campaigning and balloting unsatisfactory.

In 1993, the most significant national opposition parties were the Rally for the Guinean People (RPG), the Union for a New Republic (UNR), and the Party for Renewal and Progress (PRP). The PRP and the UNR later merged to form the UPR, which presented Mamadou Ba as its candidate in the December 1998 elections. In these elections, Ba took second place with 24.6% of the vote, Alpha Condé (RPG) received 16.9%, Jean-Marie Doré received 1.7% (UPG), and Charles Pascal Tolno (PPG) claimed 1.0%. Again, under protest from the opposition, Conté won on the first round with 54.1% officially. In the elections of December 2003, Conté's share rose to a massive 95%. The next presidential election was due in 2010.

In the National Assembly, 38 seats are elected by single-member district, and 76 are assigned by proportional voting. In elections held in June 2002, all 114 members of the national assembly were elected directly for five-year terms. The PUP won 61.6% of the vote and controlled 85 seats; the UPR captured 26.6% of the votes and 20 seats; while other parties shared 11.8% of the vote and 9 seats between them. The next legislative elections were expected in 2007.

¹⁵LOCAL GOVERNMENT

Under the Touré regime, the local units of the PDG, the local revolutionary commands (PRLs), were responsible for the political and economic administration of rural areas. In principle, the PRLs regulated all commerce, farming, distribution of land, public works, and communications, as well as civil life and the people's courts in communities under their authority. Each PRL had a company of militia of 101 members, subdivided into 4 platoons and 12 groups.

In the early 1990s, Guinea embarked upon an ambitious decentralization program. Three hundred and three rural development communities (CRDs) were created each comprising several districts (groupings of villages). The 303 CRDs were divided proportionately among the existing 33 prefectures, and four natural regions. In 1994, the number of regions was increased to seven headed by governors appointed by the president. The prefectures are under the tutelage of appointed prefects, who in turn supervise sub-prefects. A sub-prefecture is the location for public services within a CRD.

CRDs and the districts within them represent the most decentralized political and financial public authority. Elections for CRD councils were last held in 1991, and little investment has made

in them. However, through training and other investments, some CRDs have begun collecting hut, market, truck-stop, gravel pit, forestry, and other taxes. They have also begun to establish local development plans for schools, clinics, and mosques.

On 25 June 2000, the government organized municipal elections, which had been postponed from 29 June 1999 to December 1999, and then to June 2000 reportedly for budgetary reasons. The PUP ruling party claimed victory in 31 of Guinea's 38 communes, the Union for Progress and Renewal (UPR) won five local councils, the Assembly of Guinean People (RPG) one, and the Fight for Common Cause (LCC)—allied with the PUP—took one. Voter turnout was only 54%, or less than one-third of the adult population.

¹⁶JUDICIAL SYSTEM

The judicial system is based on French civil law, customary law, and decree; legal codes are under revision, and Guinea has not accepted compulsory ICJ jurisdiction. In 1958 and 1965, the government introduced some customary law, but retained French law as the basic framework for the court system.

The system is composed of courts of first instance, two Courts of Appeal (in Kankan and in Conakry) and the Supreme Court. There is also a State Security Court (Cour de Sûreté de l'Etat), which tried the 1985 coup plotters, and conducted the Alpha Condé trial in 1999/2000. The legality of this court was debated in the February 1996 putsch. The Supreme Court ruled in favor of its validity since it predated the 1990 constitution, and the constitution failed to specifically address its existence. A military tribunal exists to handle criminal cases involving military personnel.

A traditional system of dispute resolution exists at the village and neighborhood level. Cases unresolved at this level may be referred to the courts for further consideration. The traditional system has been found to discriminate against women.

Although the 1990 constitution guarantees the independence of the judiciary, magistrates have no tenure and are susceptible to influence by the executive branch. The penal code provides for the presumption of innocence, the equality of citizens before the law, the right to counsel, and the right to appeal a judicial decision. This code is supported by the constitution, which provides for the inviolability of the home; judicial search warrants are required by law. In reality, police and paramilitary personnel often ignore these legal protections.

In September 1996, the government announced the creation of a discipline council for dealing with civil servants who abuse their positions in the government. In June 1998, a special arbitration court was established to resolve business disputes.

¹⁷ARMED FORCES

The armed forces numbered about 9,700 active personnel in 2005, including 8,500 in the Army, 400 in the Navy, and 800 in the Air Force. The Army had 12 battalions with 38 T-34 and T-54 main battle tanks among its predominantly Soviet-made equipment. The Navy had 2 patrol/coastal craft, and the Air Force 8 combat capable aircraft, including 4 Soviet-made MiG-21 and MiG-17 fighters. There was a People's Militia of 7,000 and a combined 2,600 in

the gendarmerie and Republican Guard. The defense budget in 2005 totaled \$72 million.

¹⁸INTERNATIONAL COOPERATION

Guinea was admitted to the United Nations on 12 December 1958 and is a member of ECA and several nonregional specialized agencies. It is a member of the WTO. Guinea also belongs to the African Development Bank, the ACP Group, ECOWAS, G-77, the New Partnership for Africa's Development (NEPAD), and the African Union. Guinea became a partner with Sierra Leone and Liberia in the Mano River Union in 1980, when it also joined Gambia and Senegal as a member of the Gambia River Development Organization. The government is participating in efforts to establish a West African Monetary Zone (WAMZ) that would include The Gambia, Ghana, Guinea, Liberia, Nigeria, and Sierra Leone. In addition, Guinea belongs to the Niger Basin Authority and the Organization of the Islamic Conference (OIC). The International Bauxite Association was established in Conakry in 1974 with Guinea as a charter member. Guinea is part of the Nonaligned Movement.

In environmental cooperation, the country is part of the Basel Convention, Conventions on Biological Diversity and Whaling, Ramsar, CITES, the Kyoto Protocol, the Montréal Protocol, and the UN Conventions on the Law of the Sea, Climate Change, and Desertification.

¹⁹ECONOMY

Guinea has extensive mineral deposits, primarily bauxite, and hydroelectric resources, along with soils and climate favorable for producing a diverse array of food and export crops. The country has wide expanses of both natural and cultivated forests, and it has begun to exploit its potential as a producer of timber. Guinea is rich in fishery resources, and has an as-yet untapped potential to increase industrial fishing. Still, Guinea is one of the poorest countries in the world.

For two decades after French withdrawal in 1958 the country was governed according to socialist-style economic management. Agriculture was collectivized and private commerce and industry repressed. In 1984, a major reform movement gained political power and reforms were instituted aimed at developing a modern market economy. The collective farms were abolished, state-owned enterprises were liquidated, compulsory marketing through state agencies was abolished, food prices were decontrolled, and the government began actively to seek foreign investment for sectors other than mining and energy. Although the reforms were largely successful, the economy has been restrained by an underdeveloped infrastructure, including poor transportation and communications systems. High levels of debt, unemployment, and underemployment also hamper economic progress.

As of 2000, 80% of the population engaged in subsistence agriculture. The mining sector accounted for about 75% of exports. Real growth in the GDP was 3.3% in 2001 and was expected to reach 6.5% in 2004. Despite a rise in the world price for bauxite, Guinea's primary export, earnings in the mining sector have been weak. In 2000, Guinea qualified for debt relief under the Heavily Indebted Poor Countries Initiative established by the World Bank and the IMF, and it was to use the savings for improvements in education, health, rural roads and rural water access. Fighting

in Liberia and Sierra Leone has spilled over into Guinea and disrupted its economy.

The economy expanded by 2.7% in 2004, up from 1.2% in 2003, but down from 4.2% in 2002; in 2005, the GDP growth rate was estimated at 2.0%. The inflation has been on the rise since 2002 (when it hovered around 3.0%), and in 2005 it was estimated to have reached 35%. This development was triggered by panic buying after the Liberian and Sierra Leonian conflicts, and it posed serious problems to the economy. In addition, Guinea is not receiving any multilateral aid after the World Bank and the IMF cut off most of the assistance in 2003.

²⁰INCOME

The US Central Intelligence Agency (CIA) reports that in 2005 Guinea's gross domestic product (GDP) was estimated at \$20.7 billion. The CIA defines GDP as the value of all final goods and services produced within a nation in a given year and computed on the basis of purchasing power parity (PPP) rather than value as measured on the basis of the rate of exchange based on current dollars. The per capita GDP was estimated at \$2,200. The annual growth rate of GDP was estimated at 2%. The average inflation rate in 2005 was 35%. It was estimated that agriculture accounted for 23.7% of GDP, industry 36.2%, and services 40.1%.

According to the World Bank, in 2003 remittances from citizens working abroad totaled \$111 million or about \$14 per capita and accounted for approximately 3.1% of GDP. Foreign aid receipts amounted to \$238 million or about \$30 per capita and accounted for approximately 6.6% of the gross national income (GNI).

The World Bank reports that in 2003 household consumption in Guinea totaled \$3.09 billion or about \$391 per capita based on a GDP of \$3.6 billion, measured in current dollars rather than PPP. Household consumption includes expenditures of individuals, households, and nongovernmental organizations on goods and services, excluding purchases of dwellings. It was estimated that for the period 1990 to 2003 household consumption grew at an average annual rate of 3.7%. In 2001 it was estimated that approximately 29% of household consumption was spent on food, 5% on fuel, 2% on health care, and 9% on education. It was estimated that in 2003 about 40% of the population had incomes below the poverty line.

²¹LABOR

In the latest year for which data was available, over 80% of Guinea's labor force of about three million in 2000 were engaged in agriculture. Services and industry accounted for the remaining 20% of the workforce, that same year. Most of the population relies on subsistence farming. Most of the wage and salary earners work in the public sector; mining is the other major source of salaried employment. Unemployment data was unavailable.

Guinea's Labor Code permits all workers (except military and paramilitary) to create and participate in labor organizations. The General Workers Union of Guinea (UGTG) and the Free Union of Teachers and Researchers of Guinea (SLECG) have emerged since the code ended the previously existing trade union monopoly system. However, the National Confederation of Guinean Workers (CNTG) remains the largest labor organization. Collective bargaining is protected by law. Salaried workers, including public sector civilian employees, have the right to strike, provided that they

have given 10 days' notice of an intent to strike and that they are not engaged in an essential service. About 5% of the workforce is unionized.

The minimum working age is 16, and is enforced for large firms working in the formal economy. However, most children work, either in the informal economy or in agriculture. The workweek is technically 48 hours, but most people work longer hours. The labor code has provisions for a minimum wage but the government has yet to establish one, and most workers do not earn a living wage.

²²AGRICULTURE

Only 2.6% of Guinea's arable land area is cultivated. Agriculture accounts for 22% of GDP and engages 84% of the active population. The agricultural sector of the economy has stagnated since independence. The precipitate withdrawal of the French planters and removal of French tariff preference hurt Guinean agriculture, and drought conditions during the 1970s also hindered production. Since 1985, however, the free market policies of the Second Republic have encouraged growth in agricultural production, with slow but steady increases in output. Guinea is a net food importer, however, importing some 30% of its food needs.

Price controls have also had a dampening effect on output. In theory, until the reforms of the early 1980s, the state controlled the marketing of farm produce. However, even during the late 1970s, when all private trade in agricultural commodities was illegal, only a small amount of agricultural production actually passed through the state distribution system; some 500,000 private smallholders reportedly achieved yields twice as high as government collectives, despite having little or no access to government credit or research and extension facilities. During the 1970s and early 1980s, agricultural exports fell markedly, and food production decreased, necessitating rice imports of at least 70,000 tons a year. (In 1984, a drought year, 186,000 tons of cereal had to be imported.) However, some restrictions on marketing were removed in 1979 and 1981; more recently, prices were decontrolled and many state farms and plantations dissolved. These steps appeared to bring improvements.

The principal subsistence crops (with estimated 2004 production) are manioc, 1,350,000 tons; rice, 900,000 tons; sweet potatoes, 60,000 tons; yams, 40,000 tons; and corn, 90,000 tons. Cash crops are peanuts, palm kernels, bananas, pineapples, coffee, coconuts, sugarcane, and citrus fruits. In 2004, an estimated 430,000 tons of plantains, 280,000 tons of sugarcane, 210,000 tons of citrus fruits, 150,000 tons of bananas, 300,000 tons of peanuts, 53,000 tons of palm kernels, and 22,500 tons of coconuts were produced. That same year, coffee production was estimated at 20,500 tons, compared to 14,000 tons on average annually from 1979 to 1981. Prior to the reforms, a large portion of the coffee crop was smuggled out of the country. Guinea's trade deficit in agricultural products was \$164.3 million in 2004.

²³ANIMAL HUSBANDRY

In 2005, there were an estimated 3,400,000 head of cattle, 1,140,000 sheep, 1,361,000 goats, 67,500 hogs, and 15,000,000 chickens. Almost all the cattle are the small humpless Ndama variety kept by the Fulani in Futa Jallon and Upper Guinea, where sheep and goats also are herded. The Ndama cattle are not susceptible to ani-

mal trypanosomiasis and, although very small, their yield in meat is good. Total meat production in 2005 was 58,435 tons.

²⁴FISHING

Guinea's annual ocean fisheries potential exceeds 200,000 tons, according to World Bank estimates. The total catch in 2003 was 118,845 tons, 97% from marine fishing. Domestic artisanal fisherman only catch about 13% of the estimated annual yield. Tuna is the most important catch. Many species found in Guinean waters are among the richest in West Africa and command high value. Exports of fish products in 2003 were valued at \$2.3 million. A 1990 agreement with the European Union reflected a growing investment interest in the fishing sector. Since then, several small scale fishing ventures have been established, including a shrimp farming project financed by the African Development Bank, and development of private cold storage facilities in 14 different prefectures.

²⁵FORESTRY

Forests and woodland make up about 28% of Guinea's land area. The nation's forest resources offer great promise, the major constraint on development being lack of adequate transportation. Logging and sawmill facilities have been built in the Nzérékoré area. Removal of roundwood was estimated at 12.2 million cu m (431 million cu ft) in 2004; about 95% of the harvest was used for fuel. Exports of forestry products totaled \$6.0 million in 2004, while imports amounted to \$4.5 million.

²⁶MINING

Guinea's mineral production in 2004 consisted primarily of bauxite, cement, diamonds, gold, and salt. The country also had deposits of graphite, iron, limestone, uranium, nickel and manganese. However, these deposits remained undeveloped. In 2004, Guinea was one of the world's top five bauxite producers and a major source of foreign currency.

The government has claimed that Guinea had 20 billion tons of bauxite reserves, with proven reserves of 18 billion tons. In 2004, Guinea's mine output of bauxite totaled an estimated 17.0 million metric tons wet-basis bauxite (metallurgical plus calcinable ore estimated to be 13% water), and 15.0 million metric tons dry-basis bauxite (wet-basis ore reduced to dry-basis, estimated to be 3% water). There was no recorded production from 2002 through 2004 of calcined bauxite.

In 2004, Guinea produced an estimated 10,700 kg of gold, including artisanal production, down from 16,622 kg in 2003. Artisanal production of gold was sold either directly to the Central Bank of Guinea, or to collectors. Diamond production, including artisanal, in 2004 totaled 740,000 carats, of which 70–80% were of gem quality. Artisanal production of diamonds that year accounted for about 700,000 carats. Hydrate alumina production in 2004 was estimated at 9,000 metric tons, with calcined alumina production estimated at 770,000 metric tons. The country also produced cement, clays, salt, sand and gravel, and stone.

Iron ore was mined at Kaloum until 1967. Larger, richer deposits have been found in the Mount Nimba and Simandou mountain areas, along the Liberian border. In 1974, the Mifergui-Simandou and Mifergui-Nimba mining companies were formed to exploit the deposits, with the government retaining half interest in the

firms. Reserves were estimated at 300–600 million tons. There was no iron ore production recorded in 2004.

The less-than-expected foreign investment was attributed to the country's perceived political and economic risks and decreased availability of financing for junior mining companies, as well as civil disturbances in neighboring countries Guinea-Bissau, Senegal, and Sierra Leone.

²⁷ENERGY AND POWER

Guinea has no known proven reserves of oil or natural gas (as of 1 January 2003), coal, or any oil refining capacity. As a result the country must import whatever refined petroleum products or fossil fuels it consumes. In 2002, consumption and imports of refined petroleum products each averaged 8,730 barrels per day. There were no imports or consumption of natural gas or coal in that year.

Guinea's electric power sector relies on hydropower and conventional thermal fuel to generate power. In 2002, electric power generating capacity stood at 0.284 million kW, of which almost 49% was hydroelectric, with the remainder, based on conventional thermal fuels. In that same year, electric power output totaled 0.773 billion kWh, of which hydroelectric generation supplied 0.443 billion kWh and fossil fueled sources 0.340 billion kWh. Total electric power consumption in 2002 came to 0.719 billion kWh.

²⁸INDUSTRY

Industry accounted for 38% of GDP in 2000, 9% of which consisted of manufacturing. The manufacturing growth rate for 2000 was 4.3%. During the socialist years, a sizeable parastatal industrial sector emerged. Guinea had 234 state-run enterprises in 1985, but fewer than 60 remained in the government's portfolio a decade later. Manufacturing in Guinea consists of three elements: public enterprises with large staffs, producing below capacity; small private businesses, mostly engaged in producing beverages, bread, bricks, carpentry, and boilers/metalwork; and small non-industrial units informally employing persons in a wide variety of occupations.

The alumina smelter at Fria operated at over 90% capacity, producing 660,000 tons in 1994. Among Guinea's other plants are agro-food processors, including a fruit cannery at Mamou, a fruit juice factory at Kankan, a tea factory at Macenta, a palm oil works at Kassa, a small tobacco factor at Beyla, two peanut oil works, at Dabola and at Agola, rice mills, a sugar complex consisting of two dams, a plantation, and a refinery. A textile complex at Sanoyah, a cement and plastics factories at Conakry, and a number of construction material plants are in operation. There is potential to develop a pharmaceuticals industry in Guinea.

Industry accounted for 36.2% of the GDP in 2005, and was bested by services with a 40.1% share; agriculture was the smallest economic sector (23.7%) and by far the largest employer, with an 80% share in the labor force. Global Alumina, a US based mining company is planning to open a \$2.5 billion alumina refinery in Sangaredi. By 2008, the refinery was expected to reach full production and produce 2.8 million tons of alumina per year.

²⁹SCIENCE AND TECHNOLOGY

The National Directorate for Scientific and Technical Research is in Conakry. The Center for Rice Research is in Kankan. The Pasteur Institute for Animalculture Research and the Institute for Fruit Research are in Kindia. Five colleges and universities, including the University Gamal Abdel Nasser in Conakry, offer degrees in basic and applied sciences. In 1987–97, science and engineering students accounted for 34% of college and university enrollments.

In 2000, there were 286 researchers and 104 technicians per million people, engaged in research and development (R&D).

³⁰DOMESTIC TRADE

Commerce was severely controlled through state trading enterprises until the end of the socialist era in 1984. Private Guinean traders can now import freely, the government having ended in 1992 its monopoly on imports of petroleum and pharmaceuticals. Prices for all goods other than imported rice and petroleum products were deregulated in 1986 and the private sector was permitted to engage in all levels of internal and external marketing. However, internal corruption and political conflicts have dissuaded foreign investment which is sorely needed to jump start commercial activity.

Business hours are 7:30 AM to 3 PM, Monday through Thursday, 7:30 AM to 1 PM on Friday, and 7:30 AM to 1 PM on Saturday. Banks are normally open from 8 AM to 12:30 PM, Monday through Saturday. French is the official language of businesses.

³¹FOREIGN TRADE

Export figures for 2000 show that the mining industry accounted for 70% in export earnings, including mostly bauxite and alumina, but also gold. Unused postage, stamp-impressed papers, and checkbooks made up 12% of Guinea's total exports, and aluminum hydroxide exports represented another 11%.

Petroleum products, machinery and equipment, and food top the list of imports at 25%, 19%, and 18%, respectively, while vehicles (8.7%), and chemicals (8.4%) also contributed to total imports, worth approximately \$612 million in 2000.

Technically, the government no longer permits counter-trade or barter in international trade. Guinea retains its postcolonial ties with France, importing the large portion of goods from that country (following Côte d'Ivoire as leading provider), and exports the majority of its minerals to France, other European countries, and the United States.

In 2005, exports totaled \$612 million (FOB—free on board), while imports grew to \$680 million. In 2004, most of the exports went to France (17.7%), Belgium (14.7%), the United Kingdom (14.7%), Switzerland (12.8%), and the Ukraine (4.2%). Imports primarily came from Côte d'Ivoire (15.5%), France (9%), Belgium (6.1%), China (6%), and South Africa (4.8%).

³²BALANCE OF PAYMENTS

At the beginning of 1999, external debt totaled \$3.4 billion, representing 74% of GDP. The country relies on mining exports for

Principal Trading Partners - Guinea (2002)

(In millions of US dollars)

Country	Exports	Imports	Balance
World	525.4	666.5	-141.1
France-Monaco	127.9	107.7	20.2
Ireland	53.5		53.5
Spain	53.4	12.6	40.8
United States	46.3	55.3	-9.0
Germany	42.1	21.7	20.4
Russia	33.8		33.8
Switzerland-Liechtenstein	30.9	8.9	22.0
United Kingdom	29.1	15.7	13.4
Canada	21.6	1.5	20.1
Belgium	20.5	42.6	-22.1

(...) data not available or not significant.

SOURCE: 2003 International Trade Statistics Yearbook, New York: United Nations, 2004.

revenue. Significant debt relief programs are working towards alleviating debt servicing commitments.

The US Central Intelligence Agency (CIA) reported that in 2000 the purchasing power parity of Guinea's exports was \$694.5 million while imports totaled \$555.2 million resulting in a trade surplus of \$139.3 million.

The International Monetary Fund (IMF) reported that in 2001 Guinea had exports of goods totaling \$731 million and imports totaling \$562 million. The services credit totaled \$103 million and debit \$319 million.

Exports of goods totaled an estimated \$725 million in 2004, up from \$609 million in 2003. Imports grew from \$644 million in 2003, to an estimated \$688 million in 2004. The resource balance was consequently negative in 2003 (-\$35 million), and positive in 2004 (\$37 million). The current account balance improved from -\$187 million in 2003, to -\$174 million in 2004. Foreign exchange reserves (excluding gold) increased to \$3.5 billion in 2003.

³³BANKING AND SECURITIES

At independence, central banking functions were carried out by the Central Bank of the West African States (Banque Centrale des États de l'Afrique de l'Ouest-BCEAO), and commercial banking by branches of five French banks. On 1 March 1960, Guinea withdrew from the franc zone. The Guinean branch of the BCEAO was abolished, and the Central Bank of Guinea was established. Later that year, four of the five private banks were closed down, and the fifth was nationalized in 1961. All banking activities were taken over by the Central Bank, but by 1962 its functions were decentralized and three new state-owned banks were added.

The National Credit Bank for Commerce, Industry, and Housing, with branches throughout Guinea, handled all commercial banking and made loans to finance commerce, industry, and housing. The Guinean Foreign Trade Bank performed functions related to foreign trade. The National Agricultural Development Bank granted medium and long-term loans for agricultural development. There was also a National Savings Bank. All these institutions except the Central Bank were abolished in late 1985 and were replaced by commercial banks.

There are six commercial banks in Guinea, including the Banque Internationale pour le commerce et l'industrie de la Guinée (BICIGUI); the Societe Generale des Banques en Guinee (SGBG); the Banque Islamique de Guinee (BIG); the Unione Internationale des Banques en Guinee (UIBG); and the International Commercial Bank de Guinée (ICBG), which was launched in Conakry in early November 1996. All involve French or US participation. The government has offered for sale to the general public shares in the BICIGUI. The bank controls roughly 45% of the country's banking resources, supplying one-third of all credits to the private sector and up to 60% of those awarded for international trade. BICIGUI has 12 branches (3 in Conakry).

In 1997, due to financial instability and lack of capital, the government was considering making obligatory the direct transfer of public-sector wages and salaries to designated accounts within the commercial banks. New regulations were created to stabilize the banking system by 2000, but those reforms have been delayed, leaving the banking system in the same state.

The International Monetary Fund reports that in 2001, currency and demand deposits—an aggregate commonly known as M1—were equal to \$287.1 million. In that same year, M2—an aggregate equal to M1 plus savings deposits, small time deposits, and money market mutual funds—was \$353.6 million. The discount rate, the interest rate at which the central bank lends to financial institutions in the short term, was 16.25%.

Local currency may not be exported or imported. There are no securities exchanges in Guinea.

³⁴INSURANCE

International Monetary Fund, 2004.

All insurance companies were nationalized in January 1962. There is a national insurance company, the National Society of Insurance

(In millions of US dollars)				
Current Account		-187.		
Balance on goods	-35.0			
Imports	-644.3			
Exports	609.3			
Balance on services	-173.6			
Balance on income	-111.7			
Current transfers	132.9			
Capital Account		57.0		
Financial Account		58.0		
Direct investment abroad				
Direct investment in Guinea	79.0			
Portfolio investment assets	-4.6			
Portfolio investment liabilities				
Financial derivatives				
Other investment assets	-4.4			
Other investment liabilities	-11.4			
Net Errors and Omissions		-157.		
Reserves and Related Items		228.		

and Reinsurance, and at least five other major companies based in Conakry.

³⁵PUBLIC FINANCE

Guinea did not have a formal government budget until 1989. Since then, overly optimistic revenue projections, increasing civil service salaries and military expenditures, and diversion of public funds have resulted in deficits. The government took control of the problematic electricity and water utilities in 2001, giving itself one year to fix the structural shortfalls and then find new partners to operate them.

The US Central Intelligence Agency (CIA) estimated that in 2005 Guinea's central government took in revenues of approximately \$305.6 million and had expenditures of \$590.4 million. Revenues minus expenditures totaled approximately -\$284.8 million. Total external debt was \$3.46 billion.

The International Monetary Fund (IMF) reported that in 1999, the most recent year for which it had data, budgetary central government revenues were GFr895,400 million and expenditures were GFr1,010 million. The value of revenues US dollars was us\$645 million, based on a official exchange rate for 1999 of us\$1 = GFr1,387.4 as reported by the IMF.

³⁶TAXATION

Personal income and capital gains are taxed at 35%, which is also the corporate tax rate. A 15% withholding tax is levied on dividends. Both employees (5%) and employers (18%) contribute to Social Security. In 1996, the government introduced a value-added tax (VAT). In 2003, the standard rate was set at 18%. Exports, international transportation, and basic food items are exempted.

³⁷CUSTOMS AND DUTIES

Since 1994, import taxes have steadily increased. Import licenses are required for all imports regardless of country of origin and import duties are levied uniformly. Prohibited imports included

Public Finance – Guinea (1999f)

(In millions of Guinean francs, budgetary central government figures)

Revenue and Grants	895,400	100.0%
Tax revenue	534,450	59.7%
Social contributions	5,260	0.6%
Grants	320,500	35.8%
Other revenue	35,190	3.9%
Expenditures	1,010,060	100.0%
General public services		
Defense		
Public order and safety		
Economic affairs	•••	
Environmental protection		
Housing and community amenities		
Health		
Recreational, culture, and religion		
Education		
Social protection		

^(...) data not available or not significant. f = forecasted or projected data.

 ${\bf SOURCE:}\ Government\ Finance\ Statistics\ Yearbook\ 2004,\ Washington,\ DC:\ International\ Monetary\ Fund,\ 2004.$

arms, military equipment, and narcotics. There was also an 18% VAT on all imported products. With the exception of gold and diamonds, no export taxes were levied.

³⁸FOREIGN INVESTMENT

Guinea's national identity rests on its proud refusal to enter the French community in 1958 and its offers of economic assistance in exchange for political independence. Even though the country has gone through substantial political and economic liberalization since the passing of independence hero, Sékou Touré, in 1984, the legacy still inhibits the embrace of foreign investment. The only sectors of the economy in which private foreign investment were originally allowed after independence were mining and energy, but in the early 1980s agricultural investment was also being sought. During 1983–85, direct foreign investment amounted to \$2.2 million.

An investment code following the 1984 coup indicated a new emphasis on private investment and incentives. It was replaced by the currently applicable investment code of 1987, as amended in 1995, which pledged national treatment, free repatriation of capital, special incentives for small and medium-size enterprises, nonmining exports, enterprises using over 70% local inputs, and those locating outside of Conakry. In 1989, under donor pressure, the government leased the operation of Conakry's water supply in a 10-year contract to a consortium led by the SARU and Vivendi companies of France operating as the management company SEEG (Société de Exploitation des Eaux de Guinée). After initial gains in efficiency, SEEG could not make further headway against nepotism and corruption and could not devise a way to get the government to pay its bills. Although the contract was renewed in June 2001, the private companies left in frustration. In 2003, under drought conditions, repeated riots in Conakry have protested the scarcity of water and electricity.

In 1992, investment policies were liberalized to permit private ventures in most sectors, including mining and telecommunications, and the Office of Private Investment Promotion (OPIP) was established as a one-stop shop to facilitate the process. By the revised mining code of 1995, foreigners could own up to 85% of mining ventures. The main bauxite mining company in Guinea, CBG (Compagnie des Bauxites de Guinée), is owned 49% by the government and 51% by Halco, which is a consortium of foreign companies made up of Alcan (Canada, 33%); Alcoa and its subsidiary, Reynolds (United States, 13%); Pechiney (France, 10%); VAW (Germany, 10%); and Comalco (Australia, 4%). In 2003, the smaller state-owned SBK (Société des Bauxites de Kindia-Debelé) mine, built in the 1970s as part of a barter agreement with the USSR to pay off loans by providing bauxite to a smelter in the Ukraine, was being managed by Russian Aluminum (RusAl). In 2003, RusAl also planned to acquire the Friguia mine, site of the first aluminum smelter in Africa and now badly in need of privatization and modernizing.

In 1992, the postal service was separated from telecommunications to allow outside participation in the latter. In December 1995 Telekom Malaysia Berhad acquired a 60% stake in SOTELGUI, the state telecommunications company. In the mobile sector, SOTELGUI competes against Spacetel (Israel) and Telecel (US-based).

Diamond mining in Guinea has recently attracted explorations by De Beers (South Africa), Hymex and Trivalence Mining Corporations (Canadian), and Aredor Holding Company (Australia). Aredor has a reputation for nontransparent operations in gold mining in Guinea, leaving a few government officials wealthy and the local population with only a degraded and polluted environment. Gold mining in Guinea, like diamond mining, has until recently been mainly traditional and informal (illegal), but the Ghanaian company, Ashanti Goldfields, has operations in Guinea.

In 1995, revisions to the investment code divided the country into four administrative zones to better service foreign investment projects. Significant foreign direct investment projects for 1997 to 1998 included a \$200 million railway repair by Slovak Railways, a \$45 million gold exploration by Ashanti Goldfields, a \$24 million diamond exploration by Société Aurifere de Guinée and Hymex Diamant, a \$20 million expansion and modernization project by the government of Iran, and an \$8 million diamond operation by De Beers. Foreign direct investment (FDI) averaged \$17.55 million in 1997–98. In May 1999, the government, with the support of OPIP and UNIDO, hosted an investors' forum to which 500 potential investors were invited and over 100 potential investment projects were presented. In 1999, FDI peaked at \$63.4 million, whereas for 2000 and 2001, the average was \$35.5 million

In 2004, Societe de Miniere de Dinguiraye and Societe Aurifere de Guinee (two expatriate gold-mining companies) made major investments in the mining sector. Global Alumina, a US based company, is planning to open a \$2.5 billion alumina refinery in Sangaredi, while Alcoa and Alcan are looking into starting a jointly owned alumina refinery of similar magnitude. Some of the main concerns of foreign investors are the need for a stable judicial and economic framework, and increased stability along Guinea's southern borders.

³⁹ECONOMIC DEVELOPMENT

After independence, French-held financial, commercial, industrial, and distributive organizations were expropriated, and the national economy was divided into three sectors: a state sector, a mixed sector, and a sector for guaranteed private investment. By the mid-1970s, the private sector had become insignificant, and government policy increasingly leaned toward greater government control of the mixed enterprises and the state-sector companies. The 1987–91 recovery program called for \$670 million in spending through 1989, with 42% for infrastructure and 24% for rural development. A major aim was to diversify the economy and reduce the heavy reliance on bauxite.

By 1990, the government had privatized the majority of its 180 public enterprises and closed over 300 state farms. From 1990 to 2000, the pace of structural reform slowed and debts increased as the economy failed to diversify. The Islamic Development Bank (IDB) granted two new loans to Guinea in 1997, and the Paris Club rescheduled a large portion of Guinea's bilateral debt, forgiving 50% of debt to France, and Russia forgave 70% of bilateral debt

The government in recent years has taken steps to stimulate investment, encourage private-sector commercial activity, reduce the role of the state in the economy, and improve administrative and judicial frameworks. The government has also increased spending on education, health, infrastructure, banking, and jus-

tice sectors, and cut the government bureaucracy. Corruption and nepotism hamper economic development.

In 2000, Guinea was granted \$800 million in debt relief under the International Monetary Fund (IMF)/World Bank Heavily Indebted Poor Countries (HIPC) initiative. In 2001, Guinea negotiated a three-year \$81.3 million Poverty Reduction and Growth Facility (PRGF) Arrangement with the IMF, geared to support the country's efforts to stabilize the economy, promote growth, improve social services, and reduce poverty.

In 2003, the World Bank and the IMF cut off most of the financial assistance, and currently Guinea is not receiving any multilateral aid. The modest growth registered in 2005 was primarily caused by an increase in global demand and commodity prices on world markets. Although the inflation rate rose rapidly in 2004 and 2005 (to 35%), it was expected to taper off starting 2006. Mining was expected to continue to be the primer growth engine, with most of the other sectors expected to stagnate in the short term period.

⁴⁰SOCIAL DEVELOPMENT

There was a regression of social services during the Touré years. Although government sought to establish extensive social programs, they were badly organized and managed and, in the end, the treasury was empty. In 1994, social security legislation was updated, providing pensions at age 55 and cash sickness benefits for employed persons. Work injury laws, initiated in 1932, covers employed persons including agricultural salaried workers, domestic workers, apprentices, interns, and students at technical school. Officially, free medical treatment is available, as well as free care for pregnant women and for infants. In reality, health service is poor, and life expectancy is among the lowest in the world.

Women traditionally play a subordinate role in family and public life. The law prohibits discrimination based on gender, but is not effectively enforced. Violence against women is common, but the courts rarely intervene in domestic disputes. Inheritance customs favor male children over female children. Divorce laws favor men in awarding property and custody of children. Female genital mutilation (FGM), a practice that is both painful and often lifethreatening, continues to be practiced in all parts of the country. In 2004 there was an increase in adherence to conservative Islamic beliefs, which further threatened the rights of women.

Human rights abuses include police abuse of prisoners, arbitrary detention, and torture. The government exercises its power to restrict unwanted political gatherings.

⁴¹HEALTH

As of 2004, there were an estimated 9 physicians, 43 nurses, and 18 dentists per 100,000 people. Approximately 80% of the population had access to health care services.

The Republic of Guinea lies along the "goiter belt" of the Atlantic coast from west to central Africa. Low iodine intake has led to goiter in predominantly rural areas. Malaria, yaws, leprosy (3,580 cases in 1995), and sleeping sickness (in the forest areas in the Guinea Highlands) have been the major tropical diseases; tuberculosis and venereal diseases are also prevalent. There were 255 cases of tuberculosis in 1999 per 100,000 people. Yellow fever and smallpox have been brought under control, but schistosomiasis remains widespread. In 2000, 48% of the population had access to

safe drinking water and 58% had adequate sanitation. The most common diseases for children under five years old in 1994 were diarrhea, respiratory infections, helminthiasis, and malaria. Children up to one year old were vaccinated against tuberculosis, 69%; diphtheria, pertussis, and tetanus, 53%; polio, 53%; and measles, 56%. Total health care expenditures were 3.8% of GDP.

In 2002 Guinea had an estimated birthrate of 39.5 per 1,000 people. In 2000 the total fertility rate was 5.2 births per woman. Only 2% of Guinean women used some form of contraception. Malnutrition affected 26% of all children under five years old as of 1999. Goiter was found in 62.6% of school-age children in 1996. Infant mortality in 2005 was 91.45 per 1,000 live births and the overall mortality rate was estimated at 17 per 1,000 people in 2002. Average estimated life expectancy was 49.36 years in 2005.

The HIV/AIDS prevalence was 3.20 per 100 adults in 2003. As of 2004, there were approximately 140,000 people living with HIV/AIDS in the country. There were an estimated 9,000 deaths from AIDS in 2003.

Since 1986, Guinea has been revamping its health care system. Using the Bamako Initiative previously used by other sub-Saharan African nations, Guinea has set up several smaller health centers that offer immunization services, AIDS prevention and control, family planning, and tuberculosis control.

⁴²HOUSING

The most common rural dwelling is round, windowless, and made of wattle and daub or sun-dried mud bricks, with a floor of packed earth and a conical thatched roof. Urban dwellings are usually one-story rectangular frame or mud-brick buildings, generally without electricity or indoor plumbing. Conakry has a serious housing shortage. According to the latest available information (1980–88), the housing stock numbered over one million units, with 5.4 people per dwelling. In 2000, 72% of urban and 36% of rural households had access to improved water sources. About 94% of urban and 41% of rural households had access to improved sanitation systems.

⁴³EDUCATION

Before Guinea became independent, its educational system was patterned on that of France and French was the primary language of instruction. All schools were nationalized in 1961. In 1968, a "cultural revolution," aimed at de-Westernizing Guinean life, was inaugurated; since then, eight vernaculars have been added to the school curriculum, and village-level programs have been set up to assist in the implementation of the plan. Although the French educational structure and its traditional degrees have been retained, African history and geography are now stressed. Education is free and compulsory between the ages of 7 and 13. Children go through six years of primary and seven years of secondary school. After this, students may choose to attend a three-year vocational school to complete their education. The academic year runs from October to June.

Primary school enrollment in 2003 was estimated at about 65% of age-eligible students; 73% for boys and 58% for girls. The same year, secondary school enrollment was about 21% of age-eligible students; 28% for boys and 13% for girls. It is estimated that about 41% of all students complete their primary education. The student-to-teacher ratio for primary school was at about 44:1 in 2000;

the ratio for secondary school was about 30:1. In 2003, private schools accounted for about 20% of primary school enrollment and 12% of secondary enrollment.

The Gamal Abdel Nasser Polytechnic Institute was established at Conakry in 1963. The Valéry Giscard d'Estaing Institute of Agro-Zootechnical Sciences was founded in 1978 at Faranah. The University of Conakry was founded in 1984. The adult literacy rate for 1995 was estimated at about 35.9%, with 49.9% for men and 21.9% for women.

As of 2003, public expenditure on education was estimated at 1.8% of GDP, or 25.6% of total government expenditures.

⁴⁴LIBRARIES AND MUSEUMS

The chief book collection and main exhibition center are in the National Institute of Research and Documentation (67,000 volumes) at Conakry. The National Library (40,000 volumes) and the National Archives are also located in Conakry. There are also small university libraries in Kankan and Conakry.

The National Museum, at Conakry, has displays of the ethnography and prehistory of Guinea, as well as a collection of art, fetishes, and masks of the Sacred Forest. The capital also has two natural history museums, covering botany and geology. There are regional museums in Kissidougou, Nzérékoré, Youkounkoun, Beyla, and Boké.

⁴⁵MEDIA

Telephone, telegraph, and postal services are government-owned. Submarine cables connect Conakry with Dakar, Freetown, and Monrovia; telecommunication links by satellite are also available. In 2003, there were an estimated 3 mainline telephones for every 1,000 people; about 1,400 people were on a waiting list for telephone service installation. The same year, there were approximately 14 mobile phones in use for every 1,000 people.

Radiodiffusion-Télévision Guinéenne broadcasts in French, English, Portuguese, Arabic, Creole, and local languages, as does TV-Nationale, the one television station in Guinea. In 2001, there were 4 AM and 1 FM radio stations. In 2003, there were an estimated 52 radios and 47 television sets for every 1,000 people. The same year, there were 5.5 personal computers for every 1,000 people and 5 of every 1,000 people had access to the Internet.

The government-owned *Horoya* is the only daily paper, with an estimated circulation of 20,000 in 2002. There are also a number of private press weeklies, including *La Lance, L'Oeil, Le Democrat, L'Independant, La Nouvelle Tribune, L'Observateur*, and the satirical newspaper *Le Lynx*.

The constitution provides freedom of the press, though in practice the government imposes broad control and censorship. All media are owned or controlled by the government.

⁴⁶ORGANIZATIONS

Regional farm organizations are leagued in a national union of planters' cooperatives. Mass organizations associated with the RDA include the Youth of the Democratic African Revolution and the Revolutionary Union of Guinean Women. The Guinea Chamber of Commerce, Industry, and Agriculture has 70 affiliates.

National women's organizations include the Association Guinéenne des Femmes Diplômées des Universitiés and Commission Nationale des Femmes Travailleuses de Guinée. Scouting organi-

zations are active for youth. Volunteer service organizations, such as the Lions Clubs International, are present. There is a national chapter of the Red Cross Society.

⁴⁷TOURISM, TRAVEL, AND RECREATION

Visitors to Guinea must have a valid passport, visa, and international vaccination record (World Health Organization card). A certificate of vaccination against yellow fever is also required. Malaria precautions are recommended. An annual cultural festival that includes theatrical and dance groups is held in October. In 2003, there were 3,634 tourist arrivals. Tourist receipts totaled \$8.1 million in 2001, and in 2002 there were 3,774 hotel rooms with 4,518 beds and a 70% occupancy rate. The average length of stay that same year was three nights.

In 2005, the US Department of State estimated the average daily expenses to stay in Conakry at \$143.

⁴⁸FAMOUS GUINEANS

A revered figure of the 19th century is Samory Touré (1830?–1900), a Malinké born in Upper Guinea, who conquered large areas and resisted French military forces until 1898. The founder of modern Guinea was his alleged great-grandson Ahmed Sékou Touré (1922–84), a prominent labor leader and political figure who be-

came Guinea's first president in 1958. Guinea's best-known writer, Camara Laye (1928–80), wrote the novel *The Dark Child* (1953). Col. Lansana Conté (b.1934) became president in 1984. In 2004, he appointed Cellou Dalein Diallo (b.1953?) prime minister.

⁴⁹DEPENDENCIES

Guinea has no territories or colonies.

⁵⁰BIBLIOGRAPHY

Arulpragasam, Jehan. *Economic Transition in Guinea: Implications for Growth and Poverty*. New York: Cornell University Food and Nutrition Press, 1997.

D and B's Export Guide to Guinea. Parsippany, N.J.: Dun and Bradstreet, 1999.

Dhada, Mustafah. Warriors at Work: How Guinea was Really Set Free. Niwot, Colo.: University Press of Colorado, 1993.

Nkrumah, Kwame. Kwame Nkrumah: The Conakry Years, His Life and Letters. Atlantic Highlands, N.J.: PANAF, 1990.

O'Toole, Thomas. *Historical Dictionary of Guinea*. 4th ed. Lanham, Md.: Scarecrow Press, 2005.

Zeilig, Leo and David Seddon. *A Political and Economic Dictionary of Africa*. Philadelphia: Routledge/Taylor and Francis, 2005.





GUINEA-BISSAU

Republic of Guinea-Bissau República da Guiné-Bissau

CAPITAL: Bissau

FLAG: The flag has equal horizontal stripes of yellow over green, with a red vertical stripe at the hoist bearing a black star.

ANTHEM: Esta é a Nossa Pátria Bem Amada (This Is Our Well-Beloved Land).

MONETARY UNIT: The Communauté Financière Africaine franc (CFA Fr) replaced the Guinean peso (PG) as official currency in May 1997. The CFA franc, which was originally pegged to the French franc, has been pegged to the euro since January 1999 with a rate of 655.957 CFA francs to 1 euro. The CFA franc comes in coins of 1, 2, 5, 10, 25, 50, 100, and 500 CFA francs, and notes of 50, 100, 500, 1,000, 5,000, and 10,000 CFA francs. CFA Fr1 = \$0.00189 (or \$1 = CFA Fr528.28) as of 2005.

WEIGHTS AND MEASURES: The metric system is used.

HOLIDAYS: New Year's Day, 1 January; Death of Amilcar Cabral, 20 January; Labor Day, 1 May; Anniversary of the Killing of Pidjiguiti, 3 August; National Day, 24 September; Anniversary of the Movement of Readjustment, 14 November; Christmas Day, 25 December. Movable religious holidays include Korité (end of Ramadan) and Tabaski (Feast of the Sacrifice).

TIME: 11 AM = noon GMT.

¹LOCATION, SIZE, AND EXTENT

Situated on the west coast of Africa, Guinea-Bissau, formerly Portuguese Guinea, has a total area of 36,120 sq km (13,946 sq mi), about 10% of which is periodically submerged by tidal waters. Comparatively, the area occupied by Guinea-Bissau is slightly less than three times the size of the state of Connecticut. Besides its mainland territory, it includes the Bijagós Archipelago and various coastal islands—Jeta, Pecixe, Bolama, and Melo, among others. Extending 336 km (209 mi) N-s and 203 km (126 mi) E-w, Guinea-Bissau is bordered on the N by Senegal, on the E and SE by Guinea, and on the sw and w by the Atlantic Ocean, with a total boundary length of 1,074 km (667 mi).

Guinea-Bissau's capital city, Bissau, is located on the country's Atlantic coast.

²TOPOGRAPHY

The country is swampy at the coast and low-lying inland, except in the northeast. At high tide, approximately 10% of the land in the coastal region is submerged. There are no significant mountains but there is a central plateau rising to a couple hundred feet in elevation. Where the plateau stretches to the eastern frontier, it is called the Planalto de Gabú. This region has the nation's highest point, an unnamed point at 300 meters (984 feet). The lowest point is at sea level (Atlantic Ocean). The most important rivers include the Cacheu, Mansoa, Geba, and Corubal.

³CLIMATE

Guinea-Bissau has a hot, humid, typically tropical climate, with a rainy season that lasts from mid-May to mid-November and a cooler dry season occupying the rest of the year. The average temperature in the rainy season ranges from 26–28°c (79–82°F).

Rainfall generally exceeds 198 cm (78 in), but droughts occurred in 1977, 1979, 1980, and 1983. The rainiest months are July and August. During the dry season, when the harmattan (dust-laden wind) blows from the Sahara, average temperatures do not exceed 24°C (75°F). The coldest months are December and January.

⁴FLORA AND FAUNA

Guinea-Bissau has a variety of vegetation, with thick jungle in the interior plains, rice and mangrove fields along the coastal plains and swamps, and savanna in the north. Parts of Guinea-Bissau are rich in game, big and small. Several species of antelope, buffalo, monkeys, and snakes are found. As of 2002, there were at least 108 species of mammals, 235 species of birds, and over 1,000 species of plants throughout the country.

⁵ENVIRONMENT

One of the most significant environmental problems in Guinea-Bissau is fire, which destroys 40,000 ha of land per year and accelerates the loss of the nation's forests at a yearly rate of about 220 sq mi. In addition, Guinea-Bissau had lost over 75% of its original mangrove areas by the mid-1980s, with the remaining swamps covering about 236,000 hectares. Only about 79% of city dwellers and 49% of the people living in rural areas have access to pure drinking water. The nation has 16 cu km of renewable water resources, with 36% used for farming activity. Only 46% of the population have adequate sanitation.

Another environmental issue is soil damage, caused by drought and erosion, as well as acidification and salinization. The Ministry of Natural Resources, created in January 1979, is responsible for making and enforcing environmental policy.

According to a 2006 report issued by the International Union for Conservation of Nature and Natural Resources (IUCN), the number of threatened species included 5 types of mammals, 1 species of birds, 1 type of reptiles, 10 species of fish, 1 species of invertebrates, and 4 species of plants. Threatened species included the Pygmy hippopotamus and the West African manatee.

⁶POPULATION

The population of Guinea-Bissau in 2005 was estimated by the United Nations (UN) at 1,586,000, which placed it at number 145 in population among the 193 nations of the world. In 2005, approximately 3% of the population was over 65 years of age, with another 46% of the population under 15 years of age. There were 98 males for every 100 females in the country. According to the UN, the annual population rate of change for 2005–2010 was expected to be 3.0%, a rate the government viewed as too high. Only an estimated 6% of women use contraception and the fertility rate was seven births per woman. The projected population for the year 2025 was 2,875,000. The population density was 44 per sq km (114 per sq mi).

The majority of the population lives in small farming communities or fishing towns. The UN estimated that 32% of the population lived in urban areas in 2005, and that urban areas were growing at an annual rate of 5%. The capital city, Bissau, had a population of 336,000 in that year.

⁷MIGRATION

Centuries ago, the largely Muslim pastoral tribesmen to the east tended to migrate toward coastal regions, but this movement was inhibited to some degree by Portuguese colonization. In 1975, after the settlement of the guerrilla war against the Portuguese colonial administration, approximately 100,000 refugees returned from neighboring Senegal and Guinea.

In 1998, a civil war erupted in Guinea-Bissau, prompting tens of thousands to flee the capital for the surrounding countryside and several thousands to cross into neighboring countries. By June, some 300,000 people in the capital had been displaced. In July, several thousand local inhabitants and other nationalities left the country. Most refugees fled to Senegal and Guinea; others went as far as The Gambia and Cape Verde. By the end of 2004, there were 7,536 refugees, almost all of whom were from Senegal, and 141 asylum seekers. Populations of concern to the United Nations High Commissioner for Refugees (UNHCR) at the end of 2004 numbered 7,677, mainly in border regions. In that same year 284 Guineans sought asylum in France and Spain.

In 2005, the net migration rate was estimated as -1.54 per 1,000 population. The government views the immigration level as satisfactory, but the emigration level as too high.

⁸ETHNIC GROUPS

About 99% of the population is African; the largest ethnic groups are the Balante (an estimated 30% of the African population), living mainly in the central region; the Fulani (20%), in the north; the Manjaca (14%); the Mandinga (13%); and the Pepel (7%), in the coastal areas. The remaining 1% of the population are primarily European or mulatto.

Of the nonindigenous people, the Cape Verdean mulatto community, which originated in the Cape Verde Islands, is the largest

group, accounting for about 2% of the total population of Guinea-Bissau. Resentment over the disproportionate political and commercial influence held by this group played a role in the 1980 coup. There is also a small foreign community, consisting mainly of Portuguese and of Lebanese and Syrian merchants.

⁹LANGUAGES

Wide differences prevail in languages, since each tribe has its own vernacular, subdivided into numerous dialects. A Guinean "crioulo," or Africanized Portuguese patois, is the lingua franca, while Portuguese is the official language.

¹⁰RELIGIONS

About 49% of the population has retained traditional religious beliefs or animism. An estimated 38% of the population adhere to the Islamic faith. The Fulani and Mandinka ethic groups are Muslim for the most part. Between 5% and 13% of the population are Christians with a majority being Roman Catholic. Freedom of religion is provided for in the constitution and this right is generally respected in practice.

¹¹TRANSPORTATION

Transportation facilities remain undeveloped, a factor that has hampered economic development as a whole, especially the exploitation of mineral deposits in the interior. There is no rail line in Guinea-Bissau. In 2002, the country had an estimated 4,400 km (2,735 mi) of roads, of which 453 km (282 mi) were tarred. These, however, consisted mostly of military penetration roads unfit for regular passenger and commercial traffic.

Bissau is the main port. Expansion and modernization projects costing at least \$48 million were undertaken there in the early 1980s. Secondary ports and harbors include Buba, Cacheu, and Farim. As of 2004, the country's four largest rivers are navigable for some distance, with shallow water access possible to much of the interior via creeks and inlets. Bissau is also the site of a modern international airport, while several aerodromes and landing strips serve the interior. In 2004 there were an estimated 28 airports, of which only 3 had paved runways (as of 2005). Linhas Aéreas da Guiné-Bissau (LIA), the national airline, also has service to Dakar, Senegal. Transportes Aéreos Portuguéses (TAP), Air Guinée, Aeroflot, Air Senegal, Cape Verde Airlines, and Air Algérie provide international service. In 1997 (the latest year for which data is available) it carried 21,000 passengers on domestic and international flights.

¹²HISTORY

The earliest inhabitants had been hunters and fishermen who were replaced by the Baga and other peoples who came from the east. The Portuguese explorer Nuno Tristão arrived in the region in June 1446 and established the first trading posts. The slave trade developed during the 17th century; at its center was the port of Bissau, from which thousands of captive Africans were sent across the Atlantic to Latin America. Portugal retained at least nominal control of the area, and British claims to coastal regions were dismissed by arbitration in 1870. Nine years later, the area became a separate Portuguese dependency, administratively subordinate to the Cape Verde Islands. Portuguese Guinea's boundaries with neighboring French possessions were delimited in an 1886 trea-

ty, and formal borders were demarcated by a joint commission in 1905. However, the interior was not effectively occupied until about 1920; nor did the Portuguese settle in the colony in large numbers. In 1951, together with other Portuguese holdings in Africa, Guinea was named a Portuguese overseas province.

In September 1956, a group of dissatisfied Cape Verdeans founded an underground movement to work for independence from Portugal. It was named the African Party for the Independence of Guinea and Cape Verde (Partido Africano de Independência da Guiné e Cabo Verde—PAIGC), and Amilcar Cabral became its secretary-general. On 19 September 1959, after more than 50 Africans had been killed during a dock strike that turned into a violent clash with police, Cabral called for an all-out struggle "by all possible means, including war." By 1963, large-scale guerrilla warfare had broken out in the territory.

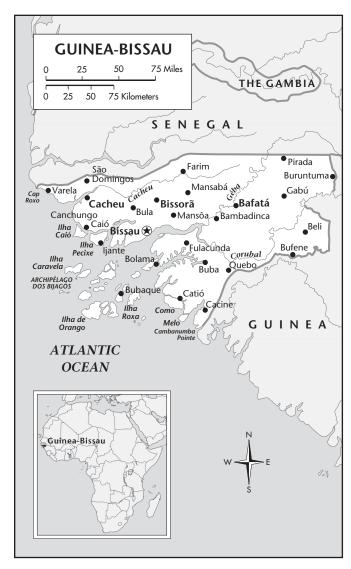
During the ensuing years, PAIGC guerrillas, fighting a Portuguese force of about 30,000, increased their hold on the country-side. When Cabral was assassinated on 20 January 1973, reportedly by a PAIGC naval officer, Aristides Pereira took over the leadership of the movement, which on 24 September 1973 unilaterally proclaimed the independence of the Republic of Guinea-Bissau.

A PAIGC victory became near certain after 25 April 1974, when the Lisbon government was overthrown in a coup. The leader of the new regime, Gen. António de Spínola, was a former governor-general and military commander in Portuguese Guinea, and had become an advocate of peaceful settlement of the war. On 26 August 1974, the Portuguese government and the PAIGC signed an agreement in Algiers under which Guinea-Bissau was to attain independence from 10 September. The same agreement also provided for the removal of all Portuguese troops by 31 October as well as a referendum to determine the future status of the Cape Verde Islands.

The new government, under President Luis de Almeida Cabral, brother to Amilcar Cabral, had to deal with extensive economic dislocations brought about by the war. On 27 September 1974, the government announced its intention to control all foreign trade, and in May 1975, the legislature approved a program to nationalize all land and to confiscate property belonging to persons who had "collaborated with the enemy" during the war.

In the first postindependence elections held in December 1976– January 1977, 80% of the population approved the PAIGC list of candidates for Regional Council membership. The 150-member National Assembly, selected by these representatives, convened on 13 March 1977. Luis Cabral was reelected president of Guinea-Bissau and of the 15-member Council of State, and Major João Bernardo Vieira was confirmed as the nation's vice president and as president of the National Assembly.

On 14 November 1980, President Cabral, a mestiço with close ties to Cape Verde, was overthrown by a group of Guinean blacks under Vieira's command. Severe food shortages and tensions in the alliance between Guinea-Bissau and Cape Verde had precipitated the bloody military coup, which led to the dissolution of the National Assembly and Executive Council, suspension of the constitution, arrest of the president, and temporary abandonment of the goal of unification with Cape Verde. A Revolutionary Council composed of nine military officers and four civilian advisers was named on 19 November, and a provisional government was ap-



LOCATION: 10°52′ to 12°42′ N; 13°38′ to 16°43′ W. BOUNDARY LENGTHS: Senegal, 338 kilometers (210 miles); Guinea, 386 kilometers (240 miles); Atlantic coastline, 398 kilometers (247 miles). TERRITORIAL SEA LIMIT: 12 miles.

pointed the following day. Diplomatic relations with Cape Verde, suspended at the time of the coup, were resumed in June 1982.

The National People's Assembly, reestablished in April 1984, adopted a new constitution in May. It also elected a 15-member Council of State to serve as the nation's executive body. As president of this council, Vieira served as both head of state and head of government. An abortive military coup took place in November 1985; in the aftermath, six persons were executed in July 1986 while another five died in detention. After ruling Guinea-Bissau as a one-party state for ten years, Vieira denounced single-party rule as elitist, inherently undemocratic, and repressive. In April 1991, Guinea-Bissau formally embraced multipartyism and adopted a new constitution. Four major opposition parties formed the Democratic Forum in January 1992 and sought to unseat PAIGC.

Elections scheduled for November 1992 were postponed until March 1993, giving the 11 opposition parties time to campaign and the multiparty electoral commission time to work out electoral procedures. They were again postponed until March 1994.

On 17 March 1993, João da Costa, the leader of the Party for Renovation and Development (PRD), was implicated in an attempted coup. On 4 February 1994, the supreme military court acquitted him.

In July 1994, Guinea-Bissau held its first multiparty legislative and presidential elections. João Bernardo Vieira was elected president, narrowly defeating Koumba Yala with 52% to 48% of the vote. The PAIGC led decisively in the Assembly elections with 46% of the vote. In October, Vieira appointed Manuel Saturnino da Costa prime minister. In 1995, a coalition of opposition parties reformed the Democratic Forum, appointing da Costa as its leader.

The PAIGC reelected Vieira as party leader in May 1998, but he was nearly overthrown in June when army mutineers staged an unsuccessful coup. The coup attempt triggered a brief but devastating civil war. Upon Vieira's request, Senegal and Guinea sent 3,000 troops to restore order. Bombardments destroyed the main hospital, damaged schools and markets, and displaced thousands. The World Food Program and the Red Cross provided emergency services to an estimated 130,000 of these victims. Under a peace agreement signed in Abuja in November, presidential and legislative elections were to be held before March 1999.

In May 1999, following the dismissal of General Ansumane Mané, troops loyal to the general stormed the presidential palace. Some 70 people died in the assault. Vieira took refuge at the French Cultural Center, and later sought asylum at the Portuguese Embassy. He was allowed to leave for Lisbon after renouncing the presidency and promising to return for trial. Malam Bacai Sanha presided over the interim government, which ended the 11-month civil war.

In November 1999, National Assembly elections took place, and in January 2000, Sanha lost to Koumba Yala in presidential elections judged free and fair. On 24 January, President Yala appointed his close friend, Caetano N'tchama, prime minister. Despite the elections, the country had a parallel government in the form of the military junta. In November 2000, Mané revoked Yala's military appointments and fighting erupted between forces loyal to the government and supporters of the junta. After regaining control, loyalist forces announced on 30 November that Mané had been killed.

Yet another crisis ensued in January 2001 when the Guinea-Bissau Resistance (or RGB/MB) withdrew from the government, charging that it had not been consulted over a cabinet reshuffle and calling for N'tchama's dismissal. N'tchama was fired in March, leaving a number of issues for his successor including the detention of about 130 members of the military accused of supporting Mané, and the alleged involvement of Guinea-Bissau in the Casamance conflict in neighboring Senegal. Health, education, and other social sectors were seriously underfunded, and underpaid civil servants were demanding higher wages. In addition, thousands of weapons were in private hands, and newly graduated young people had few or no prospects of employment after leaving school. Yala announced in December 2001 that his government had foiled yet another coup attempt.

In November 2002, Yala dissolved the parliament and named Mario Pires prime minister. Yala arrested his defense minister on 30 April 2003 on charges of plotting a coup, and in June he held emergency talks with disgruntled military leaders and key

ministers to prevent the collapse of his government. Under pressure from the UN Security Council to hold clean elections, Yala announced in June 2003 that parliamentary elections originally scheduled for 23 February and then pushed back to 20 April and then 6 July would be postponed yet again to August or September pending revision of the electoral roll. By July 2003, Yala's government owed six months in pay arrears to the army and civil service. In lieu of monetary remuneration, government workers were receiving payment in rice. In the words of the UN Secretary General Kofi Annan, the economy and government of Guinea-Bissau were on a precarious downward course.

Relations with Senegal have been strained over issues stemming from the Casamance conflict in Senegal, and over demarcation of the Bissauan-Senegalese border established by an agreement between Portugal and France in 1960. In 1992 and 1995, Senegalese warplanes bombed suspected rebel bases in Guinea-Bissau alleged to be safe havens for Casamance rebels. In March 1996, the two governments reached an initial accord, and in 1999 through the mediation of President Jammeh of The Gambia, leaders of the two sides concluded an agreement. However, skirmishes continued into 2001 necessitating the intervention of the UN Secretary General.

The dramas of political life in Guinea-Bissau would continue however. In September 2003, agreement was reached among the military and political parties to hold presidential and legislative elections. An interim civilian administration was also established, headed by President Henrique Rosa with Antonio Artur Rosa as prime minister. Elections followed in March 2004, which the PAIGC won. In October, the head of the armed forces was killed over problems that included outstanding wages. April 2005 saw the return from exile in Portugal of ex-president Joao Vieira, who had been toppled one decade earlier. The following month another former president, Koumba Yala deposed in 2003, declared he was still president; he also occupied the presidency building albeit briefly. The run-up to presidential elections in July 2005 was as uncertain as it was tempered by high-stakes intervention by international bodies. In the event, former military ruler Vieira was elected for a five-year term; he won 52% of the vote to defeat Malam Bacai Sanha, who polled 47.6%. The next presidential election was due in 2010.

¹³GOVERNMENT

The 1973 constitution was suspended following the 1980 coup. A constitution was ratified on 16 May 1984 by the reestablished National People's Assembly. In April 1991 a new constitution, providing for a multipary system, was adopted.

The Assembly and the regional councils are the nation's representative bodies. The popularly elected councils elect the 100-member Assembly from their own ranks, and the Assembly in turn elects a 15-member Council of State as the nation's executive body. The president of this council, whom the Assembly also elects, automatically becomes head of state, head of government, and commander-in-chief of the armed forces. Before multiple parties were authorized in 1991, all Assembly members had to be members of the ruling African Party for the Independence of Guinea and Cape Verde (PAIGC).

The president appoints the prime minister, who presides over the Council of Ministers. In March 2000, President Yala decid-

ed to assign five cabinet portfolios to the military junta to defuse tensions. He reshuffled and enlarged the cabinet in June 2003 ostensibly to broaden his political support. In September 2003, Yala was ousted in a bloodless coup led by the military chief, who complained about worsening economic and political conditions, including increasing hostility to media houses as well as journalists perceived to be opposed to government. Legislative elections held in March 2004 left PAIGC in control. Shortly after taking power in November 2005, President Vieira sacked the government of Prime Minister Carlos Gomes Junior. Aristides Gomes became prime minister.

¹⁴POLITICAL PARTIES

Prior to 1991, the ruling African Party for the Independence of Guinea and Cape Verde (Partido Africano de Independência da Guiné e Cabo Verde—PAIGC) was the sole legal party in the Republic of Guinea-Bissau. During the presidency of Luis Cabral, hundreds of political opponents of the regime were reportedly murdered and buried in mass graves.

The 1980 coup was condemned by Cape Verdean leaders of the PAIGC, and in January 1981 they broke with the Guinea-Bissau branch to form the African Party for the Independence of Cape Verde. The following November, Guinean party officials decided to retain the name PAIGC for their branch and to expel Cape Verdean founder-members from the party.

Opposition parties were legalized by a new constitution adopted in April 1991. A dozen parties were recognized. Among them were: the Party for Renewal and Development (PRD), which was composed of educated dissidents who quit the PAIGC because of its authoritarianism; the Social Democratic Front (FDS), led by one of the founders of the PAIGC, Raphael Barbosa; the Front for the Struggle for Guinea-Bissau's National Independence, which predates PAIGC and was led by Mindy Kankoila, an early independence leader who had been in exile for 40 years; the National Convention Party (mainly Muslims and FDS dissidents); and the League for the Protection of the Ecology (LPE). The most important opposition party was Bafata, the Guinea-Bissau Resistance-Bafata Movement. Many parties prior to the general elections of 1994 formed a coalition, including the PRD, the FDS, the LPE, the Movement for Unity and Democracy (MUD), and the Democratic Party for Progress (PDP).

Free and fair legislative elections on 3 July 1994 gave the PAIGC a majority of 62 seats. The Guinea-Bissau Resistance (RGB-MB) was second in balloting with 19 seats, 12 for the Social Renovation Party (PRS), 10 for the Front for the Liberation and Independence of Guinea-Bissau, and 6 for the Union for Change Coalition.

In the November 1999 Assembly elections, the Partido da Renovacao Social (PRS), won 38 seats, the Resistencia da Guine-Bissau-Movimento Ba-Fata (RGB-MB) 28 seats, and the PAIGC 24 seats. Five parties garnered the remaining 12 seats in this election, which were part of the second consecutive set of free and fair competitive elections in Guinea-Bissau. Despite Yala's promises to form a government of national unity, the PRS and its ally, RGB-MB dominated the cabinet.

In the Assembly elections held on 28 March 2004, the PAIGC captured 31.5% of the vote, followed by PRS with 24.8%, and United Social Democratic Party with 16.1%. The Electoral Union won only 4.1% of the vote; APU got 1.3% and 13 other parties shared

22.2% between them. In terms of seats in the Assembly, PAIGC won 45, PRS got 35, and PUSD won 17. In turn, UE got 2 seats while APU won only 1 seat. The next Assembly elections were to be held in 2008.

¹⁵LOCAL GOVERNMENT

Guinea-Bissau has 8 regions, not including the capital, and 37 sectors. Each region has a regional council, as does the capital, with membership consisting of elected representatives from the various sectors.

¹⁶JUDICIAL SYSTEM

The civilian court system is essentially a continuation of the Portuguese colonial system. Nine Supreme Court judges are appointed by the president and serve at his pleasure. The Supreme Court has jurisdiction over serious crimes and serves as an appeals court for the regional military courts. State security cases are tried by civilian courts. Military courts try only cases involving armed personnel under the code of military justice. In rural areas, persons are often tried outside the formal system by traditional law. Dispute resolution before traditional counselors avoids the costs and congestion of the official courts.

The 1991 constitution guarantees many civil rights and fundamental freedoms, including freedom of speech and freedom of religion. The constitution provides for an independent judiciary, but its functioning is hampered by a lack of training, resources and by corruption. The president has authority to grant pardons and reduce sentences.

¹⁷ARMED FORCES

In 2005, the armed forces had 9,700 active personnel, including a 2,000-man gendarmerie. The Army numbered 6,800 and was equipped with 10 main battle tanks and 15 light tanks. The 350-member Navy operated three patrol/coastal vessels. The 100-member Air Force had three combat capable aircraft that consisted of three fighters. The defense budget in 2005 was \$8.6 million.

¹⁸INTERNATIONAL COOPERATION

Guinea-Bissau was admitted to the United Nations on 17 February 1974 and is a member of ECA and all the nonregional specialized agencies except IAEA. The nation is a member of the WTO and participates in the African Development Bank, the ACP Group, the African Union, ECOWAS, G-77, the West African Economic and Monetary Union, the Community of Sahel and Saharan States (CENSAD), the Alliance of Small Island States (AOSIS), the New Partnership for Africa's Development (NEPAD), and the Organization of the Islamic Conference (OIC). The nation is part of the franc zone and belongs to the Nonaligned Movement. In environmental cooperation, Guinea-Bissau is part of the Convention on Biological Diversity, Ramsar, CITES, and the UN Conventions on the Law of the Sea, Climate Change, and Desertification. The country is also part of an Interstate Committee for Drought Control in the Sahel (CILSS).

¹⁹ECONOMY

Guinea-Bissau is one of poorest countries in the world with 82% of the population relying on fishing and subsistence agriculture, and 88% of the population below the poverty line in 2002. The in-

dustrial sector is small, and mining is undeveloped. Offshore oil reserves that have not been exploited may be a source of income in the long term. Although firmly committed to market-style economic policies after an initial decade of socialist central planning, the government is burdened by a heavy external debt. Under the World Bank/IMF Heavily Indebted Poor Countries (HIPC) initiative, the net present value of Guinea-Bissau's total debt was to be reduced by 80% by 2003. By 2013, the level of debt was to be 43% lower than it would have been without help under the HIPC.

Cashews are the biggest cash crop, bringing in 95% of export revenues. The country is now the world's sixth-largest producer of cashews. Livestock produces adequate supplies of meat, and hides are among Guinea-Bissau's exports. Fishing prospects are excellent, but illegal fishing prevents a fuller realization of potential in this sector. Production and trade in forest products have been halted while implementation of reforestation policies occurs. In 1998, fighting between the government and a military junta brought chaos to the economy and halted most production: that year, GDP fell by 28%. Although the civil war had ended by 1999, in 2001 a fall in cashew prices and a decline in foreign assistance exacerbated the ailing state of the economy.

In 2002, the economy fell by -7.2%, but it bounced back in 2003, and by 2004 the GDP growth rate was 4.3%; in 2005, the economy was expected to expand by 2.3%. The inflation rate remains fairly stable and it does not pose a problem to the economy. The economic growth in recent years is largely due to emergency budgetary support funds, provided by the World Bank, the IMF, and the UNDP. In January 2005, the government announced that the country's vital cashew crop was threatened by a locust swarm.

²⁰INCOME

The US Central Intelligence Agency (CIA) reports that in 2005 Guinea-Bissau's gross domestic product (GDP) was estimated at \$1.1 billion. The CIA defines GDP as the value of all final goods and services produced within a nation in a given year and computed on the basis of purchasing power parity (PPP) rather than value as measured on the basis of the rate of exchange based on current dollars. The per capita GDP was estimated at \$800. The annual growth rate of GDP was estimated at 2.8%. The average inflation rate in 2002 was 4%. It was estimated that agriculture accounted for 62% of GDP, industry 12%, and services 26%.

According to the World Bank, in 2003 remittances from citizens working abroad totaled \$18 million or about \$12 per capita and accounted for approximately 7.5% of GDP. Foreign aid receipts amounted to \$145 million or about \$98 per capita and accounted for approximately 63.6% of the gross national income (GNI).

The World Bank reports that in 2003 household consumption in Guinea-Bissau totaled \$210 million or about \$141 per capita based on a GDP of \$239 million, measured in current dollars rather than PPP. Household consumption includes expenditures of individuals, households, and nongovernmental organizations on goods and services, excluding purchases of dwellings. It was estimated that for the period 1990 to 2003 household consumption grew at an average annual rate of 2.3%.

²¹LABOR

Guinea-Bissau's labor force numbered $480,\!000$ in 2002, of which an estimated 82% of workers in 2000 were engaged in agricultural

activity. Primarily this consisted of subsistence farming. There was no data available on the country's unemployment rate.

The constitution grants workers the freedom to join and form trade unions, however, this affects a very small percentage of the population. Few workers outside of the public sector are organized. There were 11 registered labor unions in 2002. Workers are allowed to strike provided that they have given notice of their intention to do so. Collective bargaining is permitted but in practice does not occur.

Minimum wages are established but are not regularly enforced. The lowest legal monthly wage in 2002 was \$20, and this did not support a family. The minimum age for employment is 14 years but this is not enforced outside of the small formal economy. Many children work as street vendors or on farms in rural communities. Health and safety standards set by the government are not regularly enforced.

²²AGRICULTURE

The agricultural sector employs 83% of the labor force and contributes 64% of the GDP. Only 12% of the total land area is under permanent or seasonal cultivation. The country is divided into three major regions according to the water requirements of the major crops. On the coast and in river estuaries is the palm-tree (coconut) zone; rice is the predominant crop of the intermediary marshy areas; and peanuts are grown in the sandy areas of the interior. Rice is the major staple crop; corn, millet, and sorghum are also produced and consumed very widely. In the 1950s, Guinea-Bissau exported about 40,000 tons of rice per year; since 1962, rice has been imported, as frequent droughts often cause crop failure. In 2004, Guinea-Bissau produced 127,000 tons of rice, 22,000 tons of millet, 20,000 tons of peanuts, 45,000 tons of coconuts, 81,000 tons of cashew nuts, and 8,000 tons of palm kernels. Palm kernels, cashew nuts, and peanuts are the most important export crops. The war that culminated with independence in 1974 left the economy in shambles, reducing crop output by over onethird. Public investment, financed heavily by external borrowing, neglected agriculture to focus on the manufacturing sector. Agricultural recovery was hampered by inappropriate pricing policies, an overvalued exchange rate, and an inefficient marketing system. This policy has now been changed through price liberalization, so that some important goods like rice are now traded informally with neighboring countries. In 2004, trade in agricultural products consisted of \$40.5 million in imports and \$62.3 million in exports.

²³ANIMAL HUSBANDRY

Despite the damage wrought by the tsetse fly, cattle raising occupies many Guineans, especially among the Balante in the interior. In 2005, there were an estimated 530,000 head of cattle and 370,000 hogs, as well as 300,000 sheep and 335,000 goats.

²⁴FISHING

Fishing is slowly growing into a viable industry. Agreements allow the European Union countries to fish in national waters. Guinea-Bissau's own catch was an estimated 5,000 tons in 2003, with mullet accounting for 44%.

²⁵FORESTRY

Guinean forests and savanna woodland, covering about 60% of the country, primarily supply wood and timber for domestic consumption and fuel and construction material. Roundwood production was about 592,000 cu m (21,000,000 cu ft) in 2004, 71% used as fuel wood. Timber has become a feasible export, accounting for \$719,000 in 2004.

²⁶MINING

Mineral production (excluding natural gas and refined petroleum products) was not significant in 2004, and was limited to small-scale production of basalt, cement, clay, gold, limestone, salt, sand, silica sand, zircon, and laterites. Bauxite, diamonds, gold, and phosphate were economically promising minerals being explored; the Farim deposit had a phosphate resource of 166 million tons. Large deposits of bauxite, amounting to 200 million tons, were discovered in the Boé area in the late 1950s; lack of capital and transportation has hindered exploitation. The bauxite and phosphate resources were of low grade. Election of a new government in 2000 was seen as a step toward ending military conflicts that followed a 1998 military coup. The 1999 Mines and Minerals Act reformed mineral exploration and mine development and production, setting sizes and terms for exploration, mining, and prospecting leases.

²⁷ENERGY AND POWER

Guinea-Bissau has no known proven reserves of oil or natural gas (as of 1 January 2003), coal, or any oil refining capacity. As a result the country must import whatever fossil fuels it consumes. In 2002, refined oil imports and consumption averaged 2,400 barrels per day. There were no imports of natural gas or coal in that year.

Guinea-Bissau's electric power is generated entirely by conventional thermal fuels. Electric generating capacity in 2002 came to 0.021 million kW, with output at 0.056 billion kWh and consumption at 0.052 billion kWh for that same year.

²⁸INDUSTRY

Industry constitutes a small part of Guinea-Bissau's economy, contributing approximately 15% a year to GDP. Industries include a sugar refinery and a rice and groundnut processing plant. Guinea-Bissau ranks sixth in the world in cashew production. Brewing and urban construction are also represented in the industrial sector.

In the late 1980s, Guinea-Bissau attempted to attract foreign interest in several enterprises—a fish-processing plant, a plywood and furniture factory, and a plastics factory. The government moved to raise producer prices and to partially privatize parastatal trading companies during the 1990s, but civil war in 1998 disturbed these plans. In 1999, production resumed with foreign aid

Oil exploration began in the 1960s, and the oil industry presents hopeful prospects for the country. Guinea-Bissau is in the midst of a border dispute with Senegal over an offshore exploration area, and under a 1995 agreement, the area in dispute is jointly managed by the two countries. Proceeds from the area are divided between Senegal and Guinea-Bissau on an 85:15 ratio, and in the early 2000s, Guinea-Bissau was negotiating for better terms to the agreement.

In 2003, the industrial production growth rate was 4.7%, with industry contributing 12.1% to the overall GDP. Agriculture represents the largest sector in the country, with a 63.6% share in the GDP, and with an 83% share in the labor force; services come in second, with a 24.3% in the economy.

²⁹SCIENCE AND TECHNOLOGY

No information is available.

³⁰DOMESTIC TRADE

Under Portuguese rule, commercial activities were significant only in the cities. The PAIGC introduced chains of all-purpose "people's stores," communally owned and managed; some of these were handed over to private traders beginning in 1985. Product distribution to inland areas is conducted by private carriers and by barge via the Geba River.

The military conflict of 1998–1999 caused a great deal of damage to the nation's land and infrastructure, which in turn had a severe effect on the agriculturally based economy. Normal business hours in the capital are 8 AM to 12 noon and 3 to 6 PM, Monday–Friday.

³¹foreign trade

Cashew nuts account for 70% of exports in terms of revenue, followed by fish, peanuts, palm kernels, and sawed lumber. The lumber trade shrunk in the late 1990s due to deforestation, but the fish sector was expected to grow. Imports include industrial and commercial supplies, fuels and lubricants, and transport equipment. Imported foods, beverages, and tobacco often surpass in value that of all of Guinea-Bissau's exports.

In 2004, exports reached \$116 million (FOB—free on board), while imports grew to \$176 million (FOB). The bulk of exports went to India (52.2%), the United States (22.2%), and Nigeria (13.2%). Imports included food products, capital equipment, and petroleum products, and mainly came from Senegal (44.6%), Portugal (13.8%), and China (4.2%).

³²BALANCE OF PAYMENTS

Like Portuguese Guinea, Guinea-Bissau has had chronic balanceof-payments problems because of its huge annual trade deficit, which has persisted despite efforts to restructure trade by diversifying the range of commodities available for export and by establishing new trading partners and more favorable trade agreements. Foreign assistance is an essential element in meeting payments needs.

The US Central Intelligence Agency (CIA) reported that in 2000 the purchasing power parity of Guinea-Bissau's exports was \$80 million while imports totaled \$55.2 million resulting in a trade surplus of \$24.8 million.

The International Monetary Fund (IMF) reported that in 1997 Guinea-Bissau had exports of goods totaling \$49 million and imports totaling \$62 million. The services credit totaled \$8 million and debit \$26 million.

Exports of goods and services reached \$98 million in 2004, up from \$77 million in 2003. Imports grew from \$104 million in 2003 to \$138 million in 2004. The resource balance was consequently negative in both years, worsening from -\$10 million in 2003, to -\$11 million in 2004. The current account balance was also negative, slightly improving from -\$18 million in 2003 to -\$9 million

in 2004. Foreign exchange reserves (including gold) grew to \$204 million, covering almost a year and a half of imports.

33BANKING AND SECURITIES

A savings and loan bank and a postal savings bank, both domestically owned, operate in Bissau. There are no securities exchanges in Guinea-Bissau. On 2 May 1997, the Guinea-Bissau escudo was replaced by the CFA franc. A team of technical experts from the Banque central des états de l'Afrique de l'ouest (BCEAO, the regional central bank) trained senior officials from the Banco Central de Guiné-Bissau (BCGB) in the management and accounting methods required by UEMOA (the monetary union of the West African subregion of the franc zone).

The first investment bank in Guinea-Bissau, Banco Africano Ocidentale (BAO), was established in the first quarter of 1997 with joint Portuguese and Guinea-Bissau capital, and became the countries first commercial bank in 2001. In 1999, three executives at the BCGB were accused of embezzling \$4.3 million since Guinea-Bissau joined the Franc Zone.

The International Monetary Fund reports that in 2001, currency and demand deposits—an aggregate commonly known as M1—were equal to \$81.2 million. In that same year, M2—an aggregate equal to M1 plus savings deposits, small time deposits, and money market mutual funds—was \$82.3 million. The money market rate, the rate at which financial institutions lend to one another in the short term, was 4.95%. The discount rate, the interest rate at which the central bank lends to financial institutions in the short term, was 6.5%.

³⁴INSURANCE

No recent information is available.

³⁵PUBLIC FINANCE

The IMF-sponsored structural adjustment program in Bissau began in 1987 and projected the achievements of a 3.5% growth rate, reforms to the economy, and public administration. Petroleum subsidies were reduced in 1988. In January 1989, customs duties and taxes on imports were lowered to reduce inflation. At the end of that year, the debt-service ratio stood at 43% of exports. The foreign debt was rescheduled by all major donors that fall. Early in the 1990s, failure to meet adjustment goals stopped payments, and progress in the mid-1990s brought the resumption of aid. Foreign aid literally supported the incumbent government of 1999. At the end of 2000, the country qualified for almost \$800 million in debt relief. It will continue to receive assistance under the Heavily Indebted Poor Countries (HIPC) initiative. The currency was devalued in May 1987. In January 1990, Guinea-Bissau agreed with Portugal to adopt the escudo. Reform of the national banking system was underway after 1989. In 1997, the escudo was replaced by the CFA franc. Bank officials siphoned off millions of dollars from reserves. External debt totaled \$931 million.

The US Central Intelligence Agency (CIA) estimated that Guinea-Bissau's total external debt was \$941.5 million.

(In millions of US dollars)		
Current Account		-8.
Balance on goods	-4.1	
Imports	-58.5	
Exports	54.4	
Balance on services	-21.0	
Balance on income	-8.8	
Current transfers	25.2	
Capital Account		38.
Financial Account		-21.
Direct investment abroad	-1.0	
Direct investment in Guinea-Bissau	3.6	
Portfolio investment assets	1.2	
Portfolio investment liabilities	0.7	
Financial derivatives		
Other investment assets	-6.9	
Other investment liabilities	-18.9	
Net Errors and Omissions		-2.
Reserves and Related Items		-5.
() data not available or not significa	nt.	
() data not available or not significa SOURCE: Balance of Payment Statistic International Monetary Fund, 2004.		DC:

³⁶TAXATION

Current information is unavailable.

³⁷CUSTOMS AND DUTIES

Import licenses are freely issued for most goods. Most imports are taxed, but luxury goods are more heavily taxed, while capital goods enjoy special treatment. Duties are applied ad valorem; some common ones are rice (10%), gasoline (55%), diesel (15%), automobiles (40–95%), auto parts (36%), furniture (30%), and household appliances (25%). A 15–20% value-added tax (VAT) is also applied, as well as a 1% statistical tax and a 1% community solidarity tax.

³⁸FOREIGN INVESTMENT

As of June 1990, the government of Guinea-Bissau took new steps to encourage additional domestic and foreign investment. While key telecommunications, electricity, and infrastructure sectors remained under state control, others were to be privatized, including the brewery, the fishing industry, and the "people's shops" for retail trade. Bilateral and multilateral investment programs continue in each of the key productive sectors.

Guinea-Bissau's already low level of foreign direct investment (FDI) inflows (\$11 million in 1997) fell further with outbreak of civil war in 1998. FDI inflows were \$4.4 million in 1998 and \$8.6 million in 1999. With the return of an elected government in 2000, FDI inflows improved to \$23 million in 2000 and \$30 million in 2001.

³⁹ECONOMIC DEVELOPMENT

A main objective of the Guinea-Bissau government is the development of agriculture and infrastructure. Foreign aid averaged \$64.3

million per year from 1982–85. Multilateral aid accounted for almost half this sum, chiefly from the IDA. The first development plan (1983–88) called for self-sufficiency in food supplies, with 25% of a \$403.3 million investment going for construction and public works, 18% for rural development, and 14% for transport.

The second development plan (1988–91) was to be totally financed by foreign aid. Numerous countries and intergovernmental organizations have provided food aid, technical assistance, and balance-of-payments support.

In 1999, the prime minister toured Europe in search of aid. Portugal contributed \$4 million, Sweden \$2.3 million, and the total of the donor community's commitments reached over \$200 million. Rebuilding of the capital city, replacement of one-quarter of a million refugees, investment in infrastructure, and financing of the external debt, were among the goals of foreign aid slated for economic development.

In 2000, Guinea-Bissau qualified for almost \$800 million in debt service relief under the International Monetary Fund (IMF)/ World Bank Heavily Indebted Poor Countries (HIPC) initiative, geared toward reducing poverty and stimulating economic growth. That year, it negotiated a three-year \$18 million Poverty Reduction and Growth Facility (PRGF) Arrangement with the IMF to support the government's 2000–03 economic reform program. Following approval of the assistance, the IMF stated the country had lost budgetary control, with large unauthorized expenditures, particularly on defense. A drop in world cashew prices and a loss of foreign program financing in 2001 resulted in a decrease in economic activity. The country in 2003 had yet to fully recover from the 1998–99 civil war.

Economic growth prospects for 2006–2007 are relatively modest, and are to a large extent dependent on the availability of international donor assistance, and on good weather for the cashew crop. Food prices, the largest component of the consumer price index, will have to be kept in check or they will negatively affect the inflation rate.

⁴⁰SOCIAL DEVELOPMENT

Provision of health services, including maternal and child care, nutrition programs, environmental sanitation, safe water distribution, and basic education, is a social goal of the Guinea-Bissau government. There is no formal social welfare system in place.

Although officially prohibited by law, discrimination against women persists, especially in areas where Islamic law is dominant. Women have little access to education, and are responsible for most of the work on subsistence farms. The illiteracy rate for women is 82%. Domestic abuse against women is not only widespread, but also socially acceptable as a means of settling domestic disputes. As of 2004, female genital mutilation was an increasingly common practice.

Some cases of arbitrary detention and the use of excessive force were reported, and members of the security forces were not held accountable for abuses of detainees' rights.

⁴¹HEALTH

The health care system is inadequate. Aid from UNICEF and the World Health Organization has enabled Guinea-Bissau, one of the poorest countries in the world, to strengthen its health management and decentralize the health system in the country. The emphasis is on preventive medicine, with small mobile units serving the rural areas. Children were vaccinated against tuberculosis, 95%; diphtheria, pertussis, and tetanus, 74%; polio, 68%; and measles, 65%. Approximately 53% of the population had access to safe water and only 21% had adequate sanitation. As of 2004, there were an estimated 17 physicians, 109 nurses, 1 dentist, and 1 pharmacist per 100,000 people. The birthrate was an estimated 38.9 per 1,000 people as of 2002 and the general mortality rate was 15.1 per 1,000 people. Infant mortality was estimated at 107.15 deaths per 1,000 live births in 2005. Life expectancy was 46.61 years in that year. An estimated 20% of all births are low birth weight. The fertility rate was 5.8 children for each woman during her childbearing years.

The HIV/AIDS prevalence was 10.00 per 100 adults in 2003. As of 2004, there were approximately 17,000 people living with HIV/AIDS in the country. There were an estimated 1,200 deaths from AIDS in 2003.

⁴²HOUSING

Most traditional housing units are made of adobe, mud, and/or *quirinton*, a combination of woven branches and straw. Most of these units use petrol lamps for lighting; they do not have a sewage system or septic tank and water is usually available from wells or springs. Though most of the population lives in rural areas, recent migration to urban areas has accounted for urban housing shortages. In 1998, civil unrest in the capital forced about 300,000 residents out of their homes and about 5,000 homes were destroyed. As of the end of 1999, 50,000 of these people were still displaced. In 2001, there were about 7,000 refugees in the country as well, mostly from Senegal. Many of these have been placed in temporary camp shelters.

⁴³EDUCATION

The 1998–99 civil war severely disrupted education, closing schools and keeping most of the country's children out of school for at least half a year. In 2000, UNICEF requested \$5.22 million to rebuild and refurbish damaged primary schools, buy teaching materials and school supplies, train teachers, and provide other types of aid. Education is compulsory between the ages of 7 and 13. Primary school studies cover six years, followed by five years of secondary school.

In 2001, about 3.2% of children between the ages of four and six were enrolled in some type of preschool program. Primary school enrollment in 2001 was estimated at about 45% of age-eligible students, 53% for boys and 37% for girls. The same year, secondary school enrollment was about 9% of age-eligible students, 11% for boys and 6% for girls. It is estimated that about 27.7% of all students complete their primary education. The student-to-teacher ratio for primary school was at about 44:1 in 2000; the ratio for

secondary school was about 14:1. In 2000, private schools accounted for about 19% of primary school enrollment and 12.8% of secondary enrollment.

Amilcar Cabral University, the first public university in the nation, was established in 2003. The University of Colinas de Boe. a private university, also opened in 2003. The adult literacy rate for 2003 was estimated at about 42.4%, with 58.1% for men and 27.4% for women.

As of 2003, public expenditure on education was estimated at 2.1% of GDP, or 4.8% of total government expenditures.

⁴⁴LIBRARIES AND MUSEUMS

The National Institute of Studies and Research (Instituto Nacional de Estudos e Pesquisa—INEP) in Bissau maintains a collection of 40,000 volumes and includes national archives and a museum. The Museum of Guinea-Bissau, also in Bissau, has a library of 14,000 volumes and maintains collections of interest in the fields of ethnography, history, natural science, and economics. There are municipal libraries in major cities. There are two museums in Bissau, the Museum of Portuguese Guinea and the National Ethnographic Museum.

⁴⁵MEDIA

In 2003, there were an estimated 8 mainline telephones for every 1,000 people. The same year, there was 1 mobile phone in use for every 1,000 people.

The main radio network is the government's Radiodifusão Nacional de Guiné-Bissau. There are however, several independent radio stations. One national television station broadcasts from 7 pm to midnight on weekdays and 5 pm to midnight on weekends. In 2000, there were 44 radios for every 1,000 people. In 2003, there were an estimated 178 radios and 36 television sets for every 1,000 people. The same year, about 15 of every 1,000 people had access to the Internet.

The government-owned daily, *Voz da Guine*, in Portuguese, had an estimated circulation of 6,000 in 2002. Privately owned newspapers (published once or a few times a week) include *Diario de Bissau, Banobero, Gazeta de Noticias, Fraskera*, and *No Pintcha*. These newspapers often delay publications due to financial constraints and dependence on the state-owned printing house, which often lacks supplies.

The constitution provides for free speech and free press, though journalists are said to practice self-censorship to avoid government pressures.

⁴⁶ORGANIZATIONS

The constitution of 1991 made freedom of association for non-government organizations legal for the first time. Since that time, several human rights organizations have formed, including the Center for Judicial Information and Orientation, the Guinean Association for Studies and Alternatives, and the Guinean League for Human Rights, which emphasizes women's rights. Youth organizations are coordinated by the umbrella organization of the National Network of Youth Organizations of Guinea Bissau. Sports

associations are also active. There are national chapters of the Red Cross Society and Caritas.

⁴⁷TOURISM, TRAVEL, AND RECREATION

Game shooting, a major attraction for many travelers in Africa, is popular in Guinea-Bissau. Game is abundant in the open country, as well as in the more hazardous forest and jungle areas. The traditional practices of various ethnic groups also interest and attract tourists. The island of Bubaque and the town of Bolama are cited for their charm and beauty. All visitors need a valid passport and a visa secured in advance to enter Guinea-Bissau, as well as an onward/return ticket. Travelers from an infected area and most of Africa and South America are required to have evidence of a yellow fever vaccination.

⁴⁸FAMOUS GUINEANS

The best-known Guinean of recent years was Amilcar Cabral (1921–73), a founder of PAIGC, its first secretary-general, and a key figure in the war for independence until he was assassinated. Luis de Almeida Cabral (b.1931), a cofounder of the liberation movement in September 1956 and the younger brother of Amilcar Cabral, subsequently became the first president of Guinea-Bissau; after release from detention by the Revolutionary Council in December 1981, he left the country. João Bernardo Vieira (b.1939), leader of the Revolutionary Council, came to power in the 1980 coup. Vieira was deposed by rebels in 1999, but made a political comeback in 2005, winning election as president.

⁴⁹DEPENDENCIES

Guinea-Bissau has no territories or colonies.

⁵⁰BIBLIOGRAPHY

Adebajo, Adekeye. Building Peace in West Africa: Liberia, Sierra Leone, and Guinea-Bissau. Boulder, Colo.: Lynne Rienner, 2002.

Bowman, Joye. Ominous Transition: Commerce and Colonial Expansion in the Senegambia and Guinea, 1857–1919. Aldershot, England: Avebury, 1997.

D and B's Export Guide to Guinea-Bissau. Parsippany, N.J.: Dun and Bradstreet, 1999.

Dhada, Mustafah. Warriors at Work: How Guinea Was Really Set Free. Niwot, Colo.: University Press of Colorado, 1993.

Lobban, Richard, and Peter Karibe Mendy. *Historical Dictionary of the Republic of Guinea-Bissau*: 3rd ed. Lanham, Md.: Scarecrow Press, 1997.

-----. Historical Dictionary of the Republic of Guinea-Bissau. [computer file] Boulder, Colo.: netLibrary, Inc., 2000.

Zeilig, Leo and David Seddon. *A Political and Economic Dictionary of Africa*. Philadelphia: Routledge/Taylor and Francis, 2005.





KENYA

Republic of Kenya Jamhuri ya Kenya

CAPITAL: Nairobi

FLAG: The flag is a horizontal tricolor of black, red, and green stripes separated by narrow white bars. At the center is a red shield with black and white markings superimposed on two crossed white spears.

ANTHEM: Wimbo Wa Taifa (National Anthem), beginning "Ee Mungu nguvu yetu, ilete baraka Kwetu" ("O God of all creation, bless this our land and nation").

MONETARY UNIT: The Kenya shilling (SH) is a paper currency of 100 cents; the Kenya pound (κ £) is a unit of account equivalent to 20 shillings. There are coins of 5, 10, and 50 cents, and 1 and 5 shillings; and notes of 5, 10, 20, 50, 100, and 200 shillings. SH1 = \$0.01309 (or \$1 = SH76.38) as of 2005.

WEIGHTS AND MEASURES: The metric system is used.

HOLIDAYS: New Year's Day, 1 January; Labor Day, 1 May; Madaraka Day, 1 June; Kenyatta Day, 20 October; Uhuru (Independence) Day, 12 December; Christmas, 25 December; Boxing Day, 26 December. Movable holidays include Good Friday, Easter Monday, 'Id al-Fitr, and 'Id al-'Adha'.

TIME: 3 PM = noon GMT.

¹LOCATION, SIZE, AND EXTENT

Situated on the eastern coast of Africa, Kenya lies astride the equator. Its total area, including 11,230 sq km (4,336 sq mi) of water, is 582,650 sq km (224,962 sq mi), with a maximum length of 1,131 km (703 mi) SSE–NNW and a maximum width of 1,025 km (637 mi) ENE–WSW. Comparatively, the area occupied by Kenya is slightly more than twice the size of the state of Nevada. Kenya is bounded on the N by Sudan and Ethiopia, on the E by Somalia, on the SE by the Indian Ocean, on the S by Tanzania, and on the W by Lake Victoria and Uganda, with a total land boundary length of 3,477 km (2,161 mi) and a coastline of 536 km (333 mi).

Kenya's capital city, Nairobi, is located in the south-central part of the country.

²TOPOGRAPHY

Kenya is notable for its topographical variety. The low-lying, fertile coastal region, fringed with coral reefs and islands, is backed by a gradually rising coastal plain, a dry region covered with savanna and thornbush. At an altitude of over 1,500 m (5,000 ft) and about 480 km (300 mi) inland, the plain gives way in the southwest to a high plateau, rising in parts to more than 3,050 m (10,000 ft), on which most of the population and the majority of economic activities are concentrated. The northern section of Kenya, forming three-fifths of the whole territory, is arid and of semidesert character, as is the bulk of the southeastern quarter.

In the high plateau area, known as the Kenya Highlands, lie Mt. Kenya (5,199 m/17,057 ft), Mt. Elgon (4,310 m/14,140 ft), and the Aberdare Range (rising above 3,962 m/13,000 ft). The plateau is bisected from north to south by the Great Rift Valley, part of the geological fracture that can be traced from Syria through the Red Sea and East Africa to Mozambique. In the north of Kenya the valley is broad and shallow, embracing Lake Rudolf (Lake Tur-

kana), which is about 207 km (155 mi) long; farther south the valley narrows and deepens and is walled by escarpments 600–900 m (2,000–3,000 ft) high. West of the Great Rift Valley, the plateau descends to the plains that border Lake Victoria. The principal rivers are the Tana and the Athi, both flowing southeastward to the Indian Ocean, and the Ewaso Ngiro, which flows in a northeasterly direction to the swamps of the Lorian Plain.

³CLIMATE

The climate of Kenya is as varied as its topography. Climatic conditions range from the tropical humidity of the coast through the dry heat of the hinterland and northern plains to the coolness of the plateau and mountains; despite Kenya's equatorial position, Mt. Kenya is perpetually snowcapped. The coastal temperature averages 27°C (81°F), and the temperature decreases by slightly less than 2°C (3°F) with each 300 m (1,000 ft) increase in altitude. The capital, Nairobi, at 1,661 m (5,449 ft), has a mean annual temperature of 19°C (66°F); at 2,740 m (9,000 ft) the average is 13°C (55°F). The arid northern plains range from 21°–27°C (70–81°F).

Seasonal variations are distinguished by duration of rainfall rather than by changes of temperature. Most regions of the country have two rainy seasons, the long rains falling between April and June and the short rains between October and December. Average annual rainfall varies from 13 cm (5 in) a year in the most arid regions of the northern plains to 193 cm (76 in) near Lake Victoria. The coast and highland areas receive an annual average of 102 cm (40 in).

⁴FLORA AND FAUNA

The vegetation and animal life of Kenya reflect the variety of its topography and climate. In the coastal region coconut trees flourish, with occasional mangrove swamps and rain forest. The vast plains

of the hinterland and the northern regions are covered with grass, low bush, and scrub, giving way in the high-lying plains to typical savanna country of open grass dotted with thorn trees, and in the more arid regions to bare earth and stunted scrub. The highland areas are in parts densely forested with bamboo and valuable timber, the predominant trees being African camphor, African olive, podo, and pencil cedar.

Wildlife of great variety is to be found in Kenya, both in the sparsely populated areas and in the national parks and reserves that have been created for its protection. Elephant, rhinoceros, lion, zebra, giraffe, buffalo, hippopotamus, wildebeest, and many kinds of buck are among the large mammals that abound on the plains and along the rivers. Kenya's diverse bird species include cranes, flamingos, ostriches, and vultures.

As of 2002, there were at least 359 species of mammals, 344 species of birds, and over 6,500 species of plants throughout the country.

⁵ENVIRONMENT

Deforestation and soil erosion are attributed to growing population pressure, which creates increased demands for food production and firewood. Drought and desertification (to which 83% of Kenya's land area is vulnerable) threaten potential productive agricultural lands. By the mid 1980s, Kenya had lost 70% of its original mangrove areas, with the remainder covering an estimated 53,000–62,000 hectares. Also of concern is the drop in water level at Lake Victoria. Some reports estimate that in the period of 1995–2005, the water level dropped by one meter. Around Lake Nakuru, there has been a great loss of vegetation and deforestation, which, like the situation of Lake Victoria, has likely been caused by drought and desertification.

Water pollution from urban and industrial wastes poses another environmental problem. Kenya has 20 cu km of renewable water resources with 76% used in farming activity and 4% used for industrial purposes. Only about 46% of the residents in rural areas and 89% of city dwellers have pure drinking water.

In an effort to preserve wildlife, the government has set aside more than 3.5 million hectacres as national parks and game preserves. In 2003, 8% of Kenya's total land area was protected, including Mount Kenya National Park, which is listed as a natural UNESCO World Heritage Site. Kenya has five Ramsar wetland sites. Game hunting and trade in ivory and skins have been banned, but poaching threatens leopards, cheetahs, lions, elephants, rhinoceroses, and other species. It is illegal to kill an animal even if it attacks. According to a 2006 report issued by the International Union for Conservation of Nature and Natural Resources (IUCN), the number of threatened species included 33 types of mammals, 28 species of birds, 5 types of reptiles, 4 species of amphibians, 29 species of fish, 16 types of mollusks, 11 species of other invertebrates, and 103 species of plants. Endangered species included the Sokoke scops owl, Taita blue-banded papilio, Tana River mangabey, Tana River red colobus, the green sea turtle, and the hawksbill turtle. There are 45 extinct species including the Kenyan rocky river frog and the Kenya oribi.

⁶POPULATION

The population of Kenya in 2005 was estimated by the United Nations (UN) at 33,830,000, which placed it at number 34 in popula-

tion among the 193 nations of the world. In 2005, approximately 2% of the population was over 65 years of age, with another 43% of the population under 15 years of age. There were 100 males for every 100 females in the country. According to the UN, the annual population rate of change for 2005–2010 was expected to be 2.2%, a rate the government viewed as too high. The projected population for the year 2025 was 49,357,000. The population density was 58 per sq km (151 per sq mi), but density varies significantly by region. About 75% of the population lives on only 10% of the land.

Kenya's population increased with remarkable rapidity in recent decades. According to UN estimates, the national total rose by 28% from 6,416,000 in 1950 to 8,189,000 in 1960; by 37% to 11,253,000 in 1970; by 46% to 16,466,000 in 1980; by 36% to 22,400,000 in 1987; by 24% to an estimated 27,885,000 in 1995; and by 21% to an estimated 33,830,000 in 2005.

The UN estimated that 36% of the population lived in urban areas in 2005, and that urban areas were growing at an annual rate of 3.67%. The capital city, Nairobi, had a population of 2,575,000 in that year. Mombasa, the chief seaport, had an estimated 900,000. Other large cities and their estimated populations were Nakuru, 333,800; Kisumu, 322,724; Eldoret, 246,900; Nyeri, 218,600; Machakos, 144,109; and Meru, 78,100.

The prevalence of HIV/AIDS has had a significant impact on the population of Kenya. The UN estimated that 15% of adults between the ages of 15–49 were living with HIV/AIDS in 2001. The AIDS epidemic causes higher death and infant mortality rates, and lowers life expectancy.

⁷MIGRATION

Throughout Kenya there is a slow but steady movement of the rural population to the cities in search of employment. Some Kenyans have emigrated to Uganda, and ethnic Somalis are present in significant numbers in Kenya's Northeastern Province.

Far-reaching migratory changes took place in the years immediately preceding and following independence. By 1961, the post-1945 trend of net European immigration was reversed, and in the three years that followed, approximately 29,000 Europeans left Kenya. Permanent emigration in 1964 reached 9,860, while permanent immigration totaled 5,406. In the first year of independence, some 6,000 Britons renounced their citizenship and applied for Kenyan citizenship; during the same period, approximately 70,000 persons living in Kenya—the majority of them Asians—were granted British passports. After the United Kingdom limited immigration by Asians in 1967, a crisis situation developed in Kenya. Work permits, without which Asians could not stay in the country beyond a limited period, were not issued, and the United Kingdom denied entry to Asians from Kenya who wanted to work in the United Kingdom. In 1973, the Kenya government served 1,500 notices of termination to Asian employees (there were 300 in 1972) and announced that by the end of 1974 it aimed to completely Kenyanize the country's retail and wholesale trade. In 1975, the Ministry of Commerce and Industry ordered the closing of 436 businesses, most of which belonged to Asians. Some 80,000 Asians were still living in Kenya at the time of the 1979 census, down from an estimated 180,000 in 1968.

In 2005, the net migration rate was -0.08 migrants per 1,000 population. The government views the immigration level as too high.

Kenya's refugee population includes Somalis, Sudanese, Ethiopians, Ugandans, and a smaller group comprised of various other nationalities. The total number of refugees was reduced from 420,000 in 1992 to 187,000 in June 1998. The decrease is mainly attributable to the repatriation of more than 155,000 refugees to Somalia and 70,000 to Ethiopia.

In 2004, Kenya was host to 249,310 refugees and asylum seekers. Of these, some 239,906 were refugees, 153,620 were from Somalia, over 64,000 from Sudan, and the remainder from Ethiopia. In that same year there were also 9,404 asylum seekers from Somalia, Ethiopia, the Democratic Republic of the Congo, and Uganda. Also in 2004, over 9,000 Kenyans sought asylum in South Africa, and more than another 1,000 in the United States, Canada, and the United Kingdom. According to *Migration News*, in December 2005 some 700,000 Sudanese refugees living in northwestern Kenya began to return. Since an agreement to end the fighting between southern Christians and Muslims who control the government in Sudan was signed in January 2005, already 250,000 refugees have returned.

⁸ETHNIC GROUPS

African peoples indigenous to Kenya, who now form 98% of the population, fall into three major cultural and linguistic groups: Bantu, Nilotic, and Cushitic. Although most of the land area is occupied by Cushitic and Nilotic peoples, over 70% of the population is Bantu. The Luo, a Nilotic people, live in an area adjacent to Lake Victoria. Other Nilotes-Turkana, Maasai, Pokot, Nandi, Kipsigis, and Tugen—occupy a broad area in the west from Lake Rudolf to the Tanzania border. Cushites such as the Galla and Somali live in the eastern and northeastern parts of the country. The Bantu reside mainly in the coastal areas and the southwestern uplands; the most significant Bantu peoples are the Kikuyu, Kamba, and Luhya. The Kikuyu, who constitute the largest single ethnic group in Kenya, live for the most part north of Nairobi and have played a major role in the nation's political and social development. The estimated proportions of the major groups are Kikuyu 22%, Luhya 14%, Luo 13%, Kalenjin 12%, Kamba 11%, Kisii 6%, and Meru 6%. Other Africans constitute 15% of the total population. These smaller groups include the Bajuni, Kijikenda, Digo, and Nubians.

Non-Africans (Arabs, Asians, and Europeans) account for no more than 1% of the population. The Arab community is centered on the Indian Ocean coast. The Swahili, a group of mixed Arab-Africans with a cultural affinity to the Arabs, also live in the coastal region. Most Asians in Kenya have origins traceable to the Indian subcontinent; living primarily in urban centers, they consist of at least 31 culturally separate groups but make up less than 0.4% of the nation's population. The European community, which has rebounded since the 1960s, is primarily of British origin. About 12% of the Europeans hold Kenyan citizenship. A 1984 law provides that people born in Kenya of non-Kenyan parents can no longer claim Kenyan citizenship.

9LANGUAGES

Although there are linguistic groupings of very similar dialects, nearly all the African ethnic groups have their own distinct languages. Swahili, however, increasingly has become an East African lingua franca, and in 1974 it became Kenya's official language, along with English. English remains in wide use in business and government, and parliamentary bills must be drafted and presented in that language. Both Gujarati and Punjabi are widely used among the Asian community.

¹⁰ RELIGIONS

An estimated 66% of the population are Christians with about 28% belonging to the Roman Catholic church and 38% belonging to Protestant churches. About 7% are Muslim, with many living in the Northeastern Province, the Coast Province, and the northern region of the Eastern Province. About 1% are Hindu and the remainder practice traditional religions or local branches of Christianity. As in other African states with complex religious histories and some renewal of cultural self-consciousness, it is likely that a majority of ethnic Kenyans also hold some traditional African beliefs. Foreign missionary groups include the African Inland Mission (Evangelical Protestant), the Pentecostal Assembly of Kenya, the Southern Baptist Church, and the Missionary Society of Britain (Anglican).

The current constitution provides for freedom of religion and this right is generally respected in practice. The Constitution of Kenya Review Commission submitted a draft for a new constitution in March 2004 that would specifically recognize a separation between state and religion. Christians and Muslims were debating the possibility that the new constitution would grant special recognition to the Islamic court system. Religious organizations must register with the government Registrar of Societies; some small splinter groups have had their applications denied. Certain Muslim and Christian Holidays are celebrated as national holidays.

¹¹TRANSPORTATION

Kenya's railway system in 2004, operated by the Kenya Railways Corp., consisted of 2,778 km (1,726 mi) of narrow gauge railway, of which over half was made up by the main line between the Ugandan border and Mombasa, the chief port.

A modern installation, the port at Mombasa serves Uganda, Tanzania, Rwanda, Burundi, the DROC, and the Sudan as well as Kenya. A national shipping line, 70% state owned, was created in 1987. There is steamer service on Lake Victoria. In 2005, the merchant marine had three ships (1,000 GRT or over), totaling 6,049 GRT.

As of 2002, the road system comprised an estimated 63,942 km (39,771 mi), of which about 7,737 km (4,812 mi) were paved. The major road from Nairobi to Mombasa is well paved, and the government has undertaken a campaign to widen and resurface secondary roads. All-weather roads linking Kenya with the Sudan and Ethiopia have been completed. Over 80% of Kenya's total passenger and freight traffic use road transport. In 2003, there were 261,920 private passenger automobiles and 110,540 commercial vehicles.

In 2004, there were an estimated 221 airports in Kenya, only 15 of which had paved runways as of 2005. There are major inter-

national airports at Nairobi (Jomo Kenyatta) and Mombasa (Moi International). The Nairobi air terminal, opened in 1958 and expanded in 1972 to receive jumbo jets, is a continental terminus for international services from Europe, Asia, and other parts of Africa. Air travel and air freight also are accommodated at Malindi, Kisumu, and numerous smaller airstrips. Kenya Airways flies to other nations of East Africa, the Middle East, Europe, and the Indian subcontinent. In 2003, about 1.678 million passengers were carried on scheduled domestic and international airline flights.

¹²HISTORY

Fossil remains show that humanlike creatures lived in the area of Lake Rudolf perhaps two million years ago. As early as the third millennium BC, cattle were being herded in what is now northern Kenya. Sometime in the first millennium BC, food-producing Cushitic-speaking peoples, possibly from the Ethiopian highlands, appeared in Kenya. During the Iron Age (c.AD 1000), the first Bantu speakers arrived, probably from points south and west, resulting in the retreat of Cushitic speakers. The Nilotic speakers entered at the end of the 16th century from the north or northwest, from southern Sudan, and perhaps from the western Ethiopian borderland.

After their arrival, most groups settled into a pattern of slow and gradual movement highlighted by spurts of expansionist activity. For example, the Eastern Bantu (Kikuyu, Meru, Kamba, Pokomo, Teita, and Bajuni), possibly after settling in the area between Lamu and the Juba River, dispersed throughout southern and coastal Kenya. By 1400, the Kikuyu had reached the area near Mt. Kenya; they were joined there by the Meru in the 1750s. The Western Bantu (Luhya and Gusii) developed from an influx of Kalenjin (1598–1625) and Bantu (1598–1733) migrants. Other peoples, including the Luo, developed a strong ethnic identity and protected themselves from intruders. But as their population increased between 1750 and 1800, conflict arose, clans broke down, and another wave of migration ensued.

The Cushitic and Nilotic peoples (represented by Kalenjin ancestors of the Pokot, Nandi, Kipsigis, Kony, and Tugen) and others (such as the Turkana, Teso, and Galla) participated in independent movements beginning in the 16th century and lasting into the 18th. By 1800, the Kamba, acting as the chief carriers and gobetweens, dominated an extensive intergroup long-distance trade network that linked the interior to the East African coast. The last migrants into the country were the Somali, who did not enter northeastern Kenya in great numbers until the late 19th and early 20th centuries.

Meanwhile, another set of migrants settled on the Indian Ocean coast. As in the interior, the newcomers replaced the original hunter-gatherer inhabitants. In the period prior to the birth of Christ, Egyptians, Phoenicians, Persians, and possibly even Indonesians visited the coast. By the 10th century the Bantu had settled the coastal region in what the Arabs called the Land of the Zenj (blacks). As the area flourished, a mixed population of Arabs and Africans combined in creating the Swahili culture, a culture marked by its own language, a devotion to Islam, and the development of numerous coastal trade centers. Swahili cities such as Kilwa, Mombasa, and Pate remained independent of one another and of foreign control and, although they had little contact with

the interior, grew wealthy from their mercantile contacts with India and Arabia.

Throughout the 16th century, following Vasco da Gama's landing at Malindi in 1498, the coastal cities struggled to remain independent of the external threats posed first by the Portuguese and then by the Omani Arabs. Although the Portuguese established posts and gained a monopoly of the trade along the Kenya coast, the Arabs eventually succeeded in driving out the Portuguese and reestablishing Arab authority in 1740. Independent Arab settlements persisted for a century until, during the rule (1806–56) of Sayyid Sa'id, a kind of unity was established. Arab control even in the 19th century continued to be confined to the coastal belt, however. In 1840, Sayyid Sa'id moved the capital of his sultanate to Zanzibar.

Europeans began to assert their influence in East Africa. After jostling with the Germans and the Italians for Zanzibari favors, the British emerged with a concession for the Kenya coast in 1887. European penetration of the interior had begun decades earlier with the explorations of two German missionaries, Johannes Rebmann and Johann Ludwig Krapf, in 1847-49, and by the English explorer John Hanning Speke at Lake Victoria in 1858. In 1886, the United Kingdom and Germany reached agreement on their respective spheres of influence in East Africa, and the Imperial British East African Company, a private concern, began establishing its authority in the interior two years later. In 1890, a definitive Anglo-German agreement was signed, and arrangements were made with the sultan of Zanzibar for protection to be extended to his mainland holdings. When the company failed in 1895, the United Kingdom assumed direct control over the "East African Protectorate". In December 1901, the railway linking Mombasa with Lake Victoria was completed, and in the following year the boundary between Kenya and Uganda was shifted some 320 km (200 mi) westward to its present position. European and Asian settlement followed the building of the railway, and by World War I the modern development of Kenya was clearly evident. In 1920 the protectorate, with the exception of the coastal strip (later ceded by Zanzibar), was declared a crown colony.

In the interwar years, the major challenge to European political power came from Asians who wanted equality with Europeans in governmental representative institutions. This challenge was successfully resisted, but in the postwar period a more dynamic threat came from African nationalism.

The Struggle for Independence

Africans made use of both legal and nonlegal methods in their struggle for power with the Europeans. The first efforts ended in the eruption of the Mau Mau movement, and a state of emergency was declared in October 1952. Supported primarily by the Kikuyu, Embu, and Meru tribes of Central Province, Mau Mau was a secretive insurrectionary movement that rejected the European domination over Kenya. The emergency lasted until late 1959, and cost over UK£55 million. At one time, more than 79,000 Africans were detained, and about 13,000 civilians (almost all African) were killed.

During the initial period of the emergency in 1954, the "Lyttelton" multiracial constitution was imposed on Kenyan political groups unable to agree among themselves. It provided both for African and Asian participation in a council of ministers with Eu-



LOCATION: 4°30′ N to 4°30′ s; 34° to 42° E. BOUNDARY LENGTHS: Sudan, 306 kilometers (190 miles); Ethiopia, 779 kilometers (484 miles); Somalia, 682 kilometers (424 miles); Indian Ocean, 523 kilometers (325 miles); Tanzania, 769 kilometers (478 miles); Lake Victoria, 138 kilometers (86 miles); Uganda, 772 kilometers (480 miles).

TERRITORIAL SEA LIMIT: 12 miles.

ropeans and a system of communal representation for each racial group, with a formula of equality of representation in legislative and executive institutions between Europeans and non-Europeans. The introduction of direct elections for Africans to the Leg-

islative Council in 1957 was their first outstanding political gain. With the 1960 "Macleod" constitution came an African-elected majority in the Legislative Council; this represented a decisive shift in the direction of an African-controlled state of Kenya. Rap-

id advancement toward self-government and independence under African leadership was delayed, however, because of conflicts between the two major African political parties over the future constitutional structure of the country. A constitutional conference in London in early 1962 produced a "framework" constitution, which included formation of a national government representing both political parties. Following new national elections under this constitution in May 1963, Kenya became self-governing on 1 June. On 12 December 1963, Kenya became independent. Exactly one year later it became a republic within the Commonwealth of Nations, with Jomo Kenyatta as the country's first president. His political party, the Kenya African National Union (KANU), dominated the government, and leaders of a rival party, banned in 1969, were detained. On the other hand, some electoral choice was permitted: although all parliamentary candidates in 1969, 1974, and 1979 were KANU members, more than half the incumbents were unseated in the balloting.

An East African Community united Kenya, Tanzania, and Uganda in a common market and customs union until it was dissolved in 1977. Kenya has maintained remarkable political stability, despite territorial disputes with the Somali Democratic Republic, which resulted in sporadic fighting (1963–1968); and with Uganda (1970s). Tanzania closed its borders with Kenya between 1978 and 1983 because Kenya allegedly harbored Idi Amin's supporters after his fall.

Kenyatta died on 22 August 1978 and was succeeded by his vice president, Daniel Arap Moi, who was elected president without opposition a month later. In June 1982, the National Assembly voted unanimously to make Kenya formally a one-party state. On 1 August 1982, a group of junior air force officers, supported by university students and urban workers, attempted a military coup. Looting in Nairobi, particularly of Asian-owned stores, continued for days. This resulted in more than 500 people reported killed, dissolution of the entire 2,100-member air force, closing of Nairobi University, jailing of almost 1,000 persons, conviction and sentencing to death of 12 conspirators in the following months, and their reported execution in 1985. President Moi ran unopposed in the elections of September 1983; in the National Assembly voting during the same month, five cabinet ministers and 40% of all incumbents went down to defeat.

In 1986, Moi declared that KANU was above government, the parliament and the judiciary. Critics of Moi, even within KANU, were expelled from the party and government repression widened. Many opposition leaders were detained in July 1990 and in 1991 (including former vice president, Oginga Odinga), and clashes between pro-democracy demonstrators and police left five dead.

The Advent of Multiparty Democracy

As pressures mounted for political reform, the United States and 11 other donor nations pressed Moi to reduce government corruption, to improve its poor human rights record, and to institute economic reforms. In 1991, these donors withheld more than \$350 million in aid. In December 1991, Moi and his party legalized multiparty politics, but opposition to Moi and civil unrest continued. Ethnic violence from 1991 to 1994 in the Rift Valley left over 3,000 Kikuyu and Luo dead, allegedly the work of "trained warriors" from Moi's ethnic group. In 1993, Africa Watch, a US-based human rights group, reported that as many as 1,500 Kenyans have

been killed and over 300,000 displaced as a result of ethnic violence instigated by Moi's regime in the Rift Valley. In the lead-up to the 1997 general elections, ethnic fighting flared up in Mombassa, claiming over 42 lives. The death toll of these clashes pales in comparison to the Hutu-Tutsi genocide, but the social friction they have caused provided Moi with what he termed "proof" that the country is too fractured along tribal lines to allow true multiparty democracy.

In Nairobi in January 1992, more than 100,000 attended the first legal antigovernment rally in 22 years. Through the years, the Forum for the Restoration of Democracy (FORD) had emerged as the main opposition. But a conflict between Kenneth Matiba and Odinga signaled ethnic divisions in the run-up to elections required by 21 March 1993. Moi, exploiting those weaknesses, delayed the elections until December. The opposition, divided into eight parties, saw its initial support fade away. Although the late December elections were generally peaceful, Matiba, Odinga, and Mwai Kibaki, of the Democratic Party of Kenya, refused to accept the results. Moi was reelected with 37% of the vote; Matiba had 26%, Kibaki 19%, and Odinga 17%. For the National Assembly, KANU won 100 of the 188 seats; FORD-Kenya, 31; FORD-Asili, 31; and DP, 23. However, many of Moi's cabinet ministers were defeated in their parliamentary contests.

Moi continued to demonstrate his authoritarianism in 1994 and 1995, as opposition groups struggled among themselves to present a united front. Moi's overtly heavy security apparatus stepped up internal oppression, leading the Kenyan Human Rights Commission to report that in the first nine months of 1995, security forces murdered 74 Kenyans in detention, 12 of whom were killed by torture. Violence conducted by unofficial Moi-supported gangs continued as well.

Despite this, opposition forces became vocal as the 1997 elections neared, demanding constitutional reform. Primary among the demands was a constitutional convention and at the very least parliamentary action limiting the powers of the president, and an electoral reform providing for a runoff election if no presidential candidate received more than 50% of the vote—a virtual certainty. Moi, elected with only 36% of the vote in 1992, publicly acknowledged the need for such reforms, but repeatedly postponed any action. This further inflamed opposition parties, and as protests grew more violent, Moi's repression followed suit. By 9 September 1997, over 70 people had been killed in demonstrations, including 7 protestors killed by police in July in a massive Nairobi demonstration that saw police beating religious leaders inside the Kenya Presbyterian Church at midday. Images of bloodied clerics fleeing armed mobs in the international media outlets led to harsher criticism, further marginalization, escalating civil unrest, and violence. Moi refused to concede to opposition demands, insisting that democratic reforms would lead to the splintering of the country.

On 29 and 30 December 1997, Kenyans went to the polls without constitutional or electoral reform. Again, early hopes of a united opposition victory were dashed as divisions reemerged. Over nine parties split the opposition vote. Moi was reelected with 40% of the vote; Mwai Kibaki of the Democratic Party (DP) had 31%; National Democratic Party's (RDP) Raila Odinga had 11%; FORD-Kenya's M.K. Wamalwa had 8%; and Charity Kaluki Ngilu of the Social Democratic Party (SDP) had about 8%. Of the 210

seats of the National Assembly, KANU won 108; DP, 39; NDP, 21; FORD-Kenya, 17; SDP, 15; Safina and three other parties shared 7 seats.

Following the 1997 elections, civil unrest continued, crime and corruption increased, while the AIDS pandemic claimed at least 600 lives per day. In February 2000 the British Foreign Office minister in charge of Africa, Peter Hain, referred to corruption in Kenya as "the economic equivalent of AIDS". Still, Moi managed to survive a vote of no confidence moved by opposition MPs in October 1998. After 30 months of snubbing the IMF, the Kenyan government finally resumed formal relations with the IMF and in mid-January 2000, the IMF Board voted to resume aid to Kenya. The reestablishment of the East African Common Market was expected to increase trade among the three sister countries.

The opposition and civil society coalesced over the issue of constitutional reform. Bowing to mounting pressure and civil unrest, Moi finally consented to a Constitutional Review Commission Amendment Act, which became effective on 29 January 1999. However, squabbling over who should lead the review process delayed action into 2003.

Following much speculation, Moi went on record saying he would retire at the end of his term in 2002. Although it appeared in April 2002 that elections would be postponed for a year to allow for the drafting of the constitution, the polls were held on 27 December 2002. Mwai Kibaki's landslide victory with 62.2% of the vote over Moi's hand-picked candidate Uhuru Kenyatta with 31.3% ended 24 years of KANU rule under Moi. In the parliamentary vote, Kibaki's National Rainbow Coalition (NARC) won 125 directly elected and seven appointed seats for a total of 132 seats, compared to 64 directly elected and 4 appointed seats for KANU in a parliament of 224 seats. Overall the polls were judged peaceful, free, and fair. The next elections were scheduled to be held in 2007.

President Kibaki campaigned on a policy of generating economic growth, improving education, combating corruption, and implementing a new constitution. With international aid flowing back into Kenya, there have been some major achievements with reference to economic growth and improvements in the educational system. However, the constitutional process proceeded much slower due to disagreements between the partners in the current coalition government. The Democratic Party (DP) led by Kibaki and National Alliance Party of Kenya (NAK) faction allied with Kibaki, favored a strong centralized presidential system, while the Liberal Democratic Party (LDP) faction—with fewer parliamentary seats in the coalition than the other two parties—prefered a federal parliamentary system with a strong prime minister while weakening the role of the president.

Raila Odinga, the leader of LDP, had hopes to become prime minister but the proposed new constitution was modified by the government during the Moi regime. The amendments retain a strong president, who controls a weaker prime minister. This resulted in a split between NAK and LDP, with the former campaigning for a "Yes" vote in the referendum on the constitution and the latter a "No". Uhuru Kenyatta's KANU party, which ruled Kenya for most of the postindependence era until its ouster in the 2002 elections was also vigorously campaigning for a "No" vote to the modified constitution. It was thought by some that the political wrangling and alignment over the referendum for the new consti-

tution would imply a wider realignment before the 2007 elections. In addition to these disagreements, there was also a lack of progress in tackling the problem of corruption and the donor nations, particularly the British, strongly criticized the Kibaki government for lack of progress on this front.

¹³GOVERNMENT

According to the constitution of 1963, as subsequently amended, the government of Kenya is led by a president who is chief of state, head of government, and commander-in-chief of the armed forces. The president is elected to serve a five-year term; he may, however, dissolve the National Assembly during his term, or the National Assembly may dissolve itself by a vote of no confidence, in which case a new presidential election must also be held. The president appoints the members of the cabinet (the vice president and the heads of the various ministries) from among members of the Assembly. The Assembly is barred by edict of the speaker from debating the conduct of the president. The cabinet is carefully balanced to maintain a multiethnic image, and the allocation of assistant ministerships is part of the communally arranged patronage system.

The unicameral National Assembly—established when the Senate and House of Representatives were merged by constitutional amendment in 1967—consisted in October 2005 of 210 members elected for a maximum term of five years, plus 12 national members nominated by the president and selected by parties in proportion to their parliamentary vote totals. In addition, the speaker of the Assembly and the attorney general are ex-officio members. Technically, MPs are allowed to introduce legislation, but in fact it is the attorney general who does so. Suffrage is universal at age 18.

The constitution recognizes the principle of maximum allocation of governmental powers to local authorities, and provision is made for the establishment of provincial assemblies with local administrative powers. The central government may abridge or extend the powers of local government in the national interest. The next elections were scheduled to take place in 2007.

¹⁴POLITICAL PARTIES

Following a constitutional conference at Lancaster House in London in February 1960, two national African parties were formed, the Kenya African National Union (KANU) and the Kenya African Democratic Union (KADU). The fundamental difference between the two parties resided in the fact that KANU tended to represent those persons and tribes that were most closely associated with an urban-oriented nationalism and sought a highly centralized political system for Kenya, while KADU represented the more rural and pastoral tribes, who feared a concentration of power by any central government. The political conflicts between these two parties tended to become identified with tribalism, since each party had a core group of tribes committed to it. In the national elections of May 1963, KANU won a majority of seats in both houses of parliament, and its leader, Jomo Kenyatta, assumed power. KADU dissolved itself voluntarily in 1964 and joined KANU.

Since 1964, KANU has dominated Kenyan politics. In March 1966, 30 KANU members of the House announced that they had formed an opposition party, later named the Kenya People's Union (KPU), led by Oginga Odinga, a Luo, who had resigned his post as

vice president. By-elections for the 30 seats, held in June 1966, resulted in the KPU's retention of only 9. In July 1969, Tom Mboya, the minister of economic planning, was assassinated. His death touched off old animosities between his tribe, the Luo, and the politically dominant Kikuyu, to which Kenyatta belonged. The government used the pretext of the assassination to ban the KPU and jail Odinga and other opposition leaders. In the 1969 elections, Kenyatta—who ran unopposed—and the KANU slate were returned to power. All parliamentary candidates also were KANU members in 1974 and 1979; however, there were many more candidates than constituencies, and in all three elections a majority of incumbents were unseated.

Following reports that Odinga, who had been freed in 1971, was planning to form a new, Socialist-oriented party, the National Assembly on 9 June 1982 declared Kenya a one-party state. In the wake of the attempted coup that August, Odinga was again detained, and treason charges were brought against his son, Raila Odinga, dean of the engineering school of the University of Nairobi. The treason charges were later dropped, but Oginga Odinga remained under house arrest from November 1982 to October 1983. By that time, presidential and parliamentary elections had been held, with some 900 KANU members vying for the 158 elective seats.

A clandestine dissident group known as Mwakenya was founded in 1981. In 1986, 44 persons were being held in connection with this group, 37 of whom were convicted of sedition. Other underground opposition groups emerged in the 1980s and in 1987 many joined to form the United Movement for Democracy (UMOJA, Swahili for unity).

In December 1991, the Moi government decided to end KA-NU's monopoly on legal political activity. A grand coalition known as the Forum for the Restoration of Democracy (FORD) was formed, but, before the December 1992 election, it fragmented into two factions—FORD-Kenya, headed by Oginga Odinga and FORD-Asili, led by Kenneth Matiba. The Democratic Party of Kenya (DP) was headed by Mwai Kibaki and the Kenya National Congress (KNC) by Chilube wa Tsuma. Three other parties were active, even in the face of persecution by Moi's police. In particular, government prevented opposition MPs, domestic and international human rights figures, and journalists from entering the security zones of the Rift Valley, where the government conducted a policy of ethnic cleansing against the area's non-Kalenjin population. In 1993 alone, the KANU-led government arrested 36 of the 85 opposition MPs.

In the run-up to the scheduled 1997 elections, opposition parties made a brief attempt at unity with the formation in 1995 of the united National Democratic Alliance. Factional bickering, however, rendered it stillborn. Also in 1995, the Safina Party was founded by Richard Leakey, the world-renowned paleoanthropologist and former head of the Kenya Wildlife Service, a post for which he was handpicked by President Moi. Leakey intended to organize an umbrella opposition party, but Moi promptly banned Safina. By 1996, however, several opposition parties had tentatively acknowledged their support of Safina. By March 1997 there were 26 registered political parties, but only 10 won parliamentary seats in the 1997 elections judged as fairly credible.

In the run-up to the 27 December 2002 elections, the opposition led by Mwai Kibaki organized a grand electoral alliance of

four parties, the National Rainbow Coalition (NARC). The four parties in this coalition were Democratic Party led by Mwai Kibaki, Forum for the Restoration of Democracy-Kenya, Liberal Democratic Party, and National Party of Kenya. This coalition was victorious in the December 2002 elections, which saw Mwai Kibaki being elected president of Kenya, defeating Uhuru Kenyatta. The seats won by party were as follows: NARC 125, KANU 64, FORD-P 14, and other 7; ex-officio 2; seats appointed by the president: NARC 7, KANU 4, and FORD-P 1.

¹⁵LOCAL GOVERNMENT

Kenya is divided into seven provinces: Coast, Northeastern, Eastern, Central, Rift Valley, Nyanza, and Western. (The Nairobi area is separate and has special status.) These are subdivided into 63 districts, each headed by a presidentially appointed commissioner; provincial administration is closely supervised by the central government. There are two types of upper local authorities (municipalities and county councils) and four types of lower authorities (urban councils, township authorities, area councils, and local councils). The Nairobi area, administered by a city council, is the direct responsibility of the central government. Many of the councils raise their own revenues by taxes, construct and maintain roads, carry out public health schemes, construct and improve housing, support education, and provide agricultural and social welfare services.

¹⁶JUDICIAL SYSTEM

The legal system is based on the 1963 constitution, the Judicature Act of 1967, and common law court precedent. Kenya accepts compulsory ICJ jurisdiction with reservations. Customary law, to the extent it does not conflict with statutory law, is used as a guide in civil matters concerning persons of the same ethnic group.

The judicial system consists of the Court of Appeal, which has final appellate jurisdiction, and subordinate courts. The High Court, sitting continuously at Nairobi, Mombasa, Nakuru, and Kisumu, and periodically at Eldoret, Kakamega, Nyeri, Kitale, Kisii, and Meru, consists of a chief justice and 24 associate judges, who are appointed by the president of the republic. The High Court has both civil and criminal jurisdiction, serving as an appellate tribunal in some cases and as a court of first instance in others. Lower courts are presided over by resident magistrates and district magistrates. Questions of Islamic law are determined by qadis' courts. Military courts handle court-martials of military personnel.

Although the constitution provides for an independent judiciary, the president has considerable influence over the judiciary. The president appoints the High Court Judges with the advice of the Judicial Service Commission. The president also has authority to dismiss judges, the attorney general, and other officials upon recommendation of a tribunal appointed by the president.

¹⁷ARMED FORCES

Until 1963, Kenya's defense was the responsibility of the United Kingdom. On 10 December 1963, the withdrawal of British armed forces from Kenya was completed.

In 2005, Kenyan armed forces had 24,120 active personnel. The Army of 20,000 was equipped with 78 main battle tanks. The Navy had 1,620 personnel, including 120 Marines, and was equipped

with four patrol/coastal vessels. The Air Force had 2,500 personnel, 29 combat capable aircraft, including 9 fighters, and 11 attack helicopters. The 5,000-member national police had general service, air, and naval paramilitary units. Kenya contributed personnel to nine international peacekeeping missions, mainly in other African nations. In 2005, the defense budget totaled \$288 million.

¹⁸INTERNATIONAL COOPERATION

On 16 December 1963, Kenya became a member of the United Nations; the nation participates in ECA and several nonregional specialized agencies, such as UNESCO UNHCR, IAEA, FAO, IRC, IMO, the World Bank, and WHO. Kenya is also a member of the African Development Bank, the ACP Group, the Commonwealth of Nations, COMESA, G-15, G-77, the WTO, the New Partnership for Africa's Development (NEPAD), and the African Union. President Daniel Arap Moi was OAU chairman during 1981–82 and 1982–83. Nairobi has become increasingly important as a headquarters for international agencies (including the secretariat of the UN Environment Program) and as a convention center for world organizations.

On 26 June 1980, Kenya signed an agreement with the United States allowing the latter access to air and naval facilities at Mombasa. Since the US embassy bombings in August 1998, the World Trade Center attacks on 11 September 2001, and the November 2002 hotel bombing in Mombasa, the two nations have solidified their common front against international terrorism. The administration of US president George W. Bush designated Kenya a strategic regional pillar in the American national security strategy, and renewed airbase, port access, and overflight agreements with the Kenyan government. In December 2002, US Secretary of Defense Donald Rumsfeld traveled to the region. Kenya receives 75% (\$15 million of \$20 million) of the funding authorized by the US Congress for counterterrorism in Africa.

The Kenyan government has played a key role in peace negotiations regarding the civil war in Sudan. On 9 January 2005, a Sudan North-South Comprehensive Peace Accord was signed in Nairobi. Likewise, the government has participated in negotiations to reinstate a central government authority in Somalia.

In environmental cooperation, Kenya is part of the Basel Convention, the Convention on Biological Diversity, Ramsar, CITES, the London Convention, the Kyoto Protocol, the Montréal Protocol, MARPOL, the Nuclear Test Ban Treaty, and the UN Conventions on the Law of the Sea, Climate Change and Desertification.

¹⁹ECONOMY

Kenya's is an agricultural economy supported by a manufacturing sector, much of which dates from the pre-independence period, and a tourism sector, which is an important foreign exchange earner. Kenya has few mineral resources. Although Kenya is one of the most industrialized countries in East Africa, industry only accounts for around 13% of GDP. Kenya has a drought-prone agricultural sector in which maize is a principal staple crop, along with tubers—cassava, potatoes, and sweet potatoes. There is a shortage of arable land—only 12% is first-quality farm land—and little irrigation. Nonetheless, the country exports tea, coffee, cut flowers, and vegetables. Tea exports provide the largest share of foreign exchange earnings, followed by tourism. Horticultural produce and

tea are Kenya's two single most valuable exports, accounting for 25% and 23% respectively of domestic exports in 2004. Coffee exports were the third-largest source of foreign exchange earnings in 2002, due to a decline in world coffee prices and a decline in production, which was caused in part by mismanagement. However, coffee has declined in importance owing to the slump in world prices, and accounted for just 4.4% of domestic exports in 2004.

Kenya had one of Africa's strongest economies in the 1980s, posting growth rates of 5% annually. Kenya's economic performance was below potential in the 1990s owing to a variety of problems, including intermittent drought, poor economic management, rampant corruption, a lack of investment, a deteriorating infrastructure, and on-off donor relations. GDP per capita fell and poverty climbed. In the early 1990s, political turmoil and poor harvests slowed growth. Disagreements over the direction of future investments led to a suspension of foreign aid in 1992 resulting in low growth and high inflation. Under a structural adjustment program supported by the World Bank and International Monetary Fund (IMF) in 1993, Kenya strengthened its free market by abolishing price controls, removing import licensing requirements, and floating the currency. The end of most financial controls occurred in 1995. These reforms, together with a strong harvest, helped the economy to expand by 3% in 1994, 5% in 1995, and 4% in 1996.

In 1997 a drought caused continuing power interruptions, slowed business and manufacturing, and cast doubts on the country's ability to sustain growth. Flooding during 1998 caused industry slowdowns. At the same time, government corruption was threatening \$200 million in direct aid from the IMF and World Bank. The donor agencies' concern with official corruption was heightened in early 1996 when they learned that the government's request for a \$50-million low interest loan coincided with its purchase of a \$50-million private jet for the president. The purchase of the jet was a nonbudgeted expenditure hidden from the World Bank auditors. In August 1997, the IMF and World Bank, tired of Kenya's failure to clamp down on graft, ended talks on resuming aid, a move that resulted in cuts in bilateral aid programs. The government initiated its own Economic Recovery Strategy in September 1999 to improve public sector management.

Another drought in 1999-2000 caused water and energy to be rationed and reduced agricultural output. The IMF again provided loans to guide Kenya through the drought, but suspended them in 2001 when the government failed to implement anticorruption measures. Although ample rains returned in 2001, corruption compounded with low investment and weak commodity prices prevented any increase in economic growth. The new government installed after the elections of December 2002 committed itself to providing adequate education, a zero tolerance for corruption, and an economic environment conducive to domestic and foreign investment. However, the Kenyan economy continued to stagnate in 2002, real GDP growing by just 1.1%, compared with 1.2% in 2001. The sluggish performance was blamed on a number of factors, including election uncertainties, the continued suspension of donor assistance, low investor confidence, and the continuing deterioration in Kenya's infrastructure, which inflates business costs. The rise in oil prices in the second half of 2002 also did not help.

Despite hopes of an economic revival under the reform-minded Kibaki regime, economic growth continued to be sluggish in

2003, partly because of delays in securing a new agreement with the IMF. Real GDP growth increased to 2.8% in 2003, compared with 0.4% in 2002. In 2004 official data indicated that real GDP growth had increased to 4.3%. However, the average GDP growth for 2000–04 still remains modest, at 2.5% annually. The main contributors to real GDP growth of 4.3% in 2004 were transport and communications, wholesale and retail trade, and restaurants and hotels, all of which grew considerably faster than in 2003. The recovery continued to gain ground in 2005 with a 5.2% growth in GDP. This reflected a solid rise in international trade, the rapid roll-out of mobile phones, and a strong recovery in tourism.

²⁰INCOME

The US Central Intelligence Agency (CIA) reports that in 2005 Kenya's gross domestic product (GDP) was estimated at \$39.5 billion. The CIA defines GDP as the value of all final goods and services produced within a nation in a given year and computed on the basis of purchasing power parity (PPP) rather than value as measured on the basis of the rate of exchange based on current dollars. The per capita GDP was estimated at \$1,200. The average inflation rate in 2005 was 12%. It was estimated that agriculture accounted for 16.3% of GDP, industry 18.8%, and services 65.1%.

According to the World Bank, in 2003 remittances from citizens working abroad totaled \$494 million or about \$15 per capita and accounted for approximately 3.4% of GDP. Foreign aid receipts amounted to \$483 million or about \$15 per capita and accounted for approximately 3.4% of the gross national income (GNI).

The World Bank reports that in 2003 household consumption in Kenya totaled \$10.60 billion or about \$332 per capita based on a GDP of \$14.4 billion, measured in current dollars rather than PPP. Household consumption includes expenditures of individuals, households, and nongovernmental organizations on goods and services, excluding purchases of dwellings. It was estimated that for the period 1990–2003 household consumption grew at an average annual rate of 2.1%. In 2001 it was estimated that approximately 31% of household consumption was spent on food, 21% on fuel, 2% on health care, and 8% on education. It was estimated that in 2000 about 50% of the population had incomes below the poverty line.

²¹LABOR

In 2005, Kenya's labor force numbered an estimated 11.85 million. In 2003, agriculture accounted for an estimated 75% of the workforce in this impoverished country. As of 2001 (the latest year for which data was available), the unemployment rate was estimated at 40%.

The trade union movement is strong in Kenya and continues to pressure the government for better wages and improved living standards. However, union activity can result in dismissal or discrimination for employees. Complex rules severely limit the right to strike. The principal labor federation is the Central Organization of Trade Unions (COTU). Except for the 150,000–200,000 teachers believed to be members of Kenya National Union of Teachers and three other smaller unions, all unions are affiliated with the COTU. COTU, however, does little to pursue workers' rights. There were some 41 unions in Kenya with approximately 600,000 workers in 2001, or about 33% of the country's industrialized workforce.

The minimum legal working age is 16, however this does not apply to the agricultural segment which accounts for 80% of the labor force. The number of child laborers was estimated at five million in 2002. The minimum wage ranged between \$25 and \$42 per month in 2002, depending on location, age, and skill level.

²²AGRICULTURE

Agriculture remains the most important economic activity in Kenya, although less than 8% of the land is used for crop and feed production. Less than 20% of the land is suitable for cultivation, of which only 12% is classified as high potential (adequate rainfall) agricultural land and about 8% is medium potential land. The rest of the land is arid or semiarid. About 80% of the work force engages in agriculture or food processing. Farming in Kenya is typically carried out by small producers who usually cultivate no more than two hectares (about five acres) using limited technology. These small farms, operated by about three million farming families, account for 75% of total production. Although there are still important European-owned coffee, tea, and sisal plantations, an increasing number of peasant farmers grow cash crops.

From independence in 1963 to the oil crisis in 1973, the agricultural sector expanded by undergoing two basic changes: first, widespread acceptance of private ownership (replacing tribal ownership) and cash crop farming; second, the success of intensive nationwide efforts to expand and upgrade the production of African smallholders. Before World War II (1939–45) ended, agricultural development occurred almost exclusively in the "White Highlands," an area of some 31,000 sq km (12,000 sq mi) allocated to immigrant white settlers and plantation companies. Since independence, as part of a land consolidation and resettlement policy, the Kenya government, with financial aid from the United Kingdom, has gradually transferred large areas to African ownership. European-owned agriculture remains generally large-scale and almost entirely commercial.

After the 1973 oil crisis, agricultural growth slowed as less untapped land became available. Government involvement in marketing coupled with inefficient trade and exchange rate policies discouraged production during the 1970s. Coffee production booms in the late 1970s and in 1986 have in the past temporarily helped the economy in its struggle away from deficit spending and monetary expansion. Although the expansion of agricultural export crops has been the most important factor in stimulating economic development, much agricultural activity is also directed toward providing food for domestic consumption. Kenya's agriculture is sufficiently diversified to produce nearly all of the nation's basic foodstuffs. To some extent, Kenya also helps feed neighboring countries.

Kenya is Africa's leading tea producer, and was fourth in the world in 2004, behind China, India, and Sri Lanka. Black tea is Kenya's leading agricultural foreign exchange earner. Production in 2004 reached 295,000 tons. Tea exports were valued at \$463.7 million in 2004, or over 17% of total exports. The tea industry is divided between small farms and large estates. The small-scale sector, with more than 260,000 farmers, is controlled by the parastatal Kenya Tea Development Authority. The estates, consisting of 60–75 private companies, operate on their own.

Coffee is Kenya's third leading foreign exchange earner, after tourism and tea. In 2004, coffee earnings totaled \$89.1 million.

Production in 2005/06 amounted to an estimated 60,120 tons. Similar to the tea sector, coffee is produced on many small farms and a few large estates. All coffee is marketed through the parastatal Coffee Board of Kenya. The suspension of the economic provisions of the International Coffee Agreement in July 1989 disrupted markets temporarily, driving coffee prices to historical lows.

Kenyan horticulture has become prominent in recent years, and is now the third leading agricultural export, following tea and coffee. Fresh produce accounted for about 30% of horticultural exports, and included green beans, onions, cabbages, snow peas, avocados, mangoes, and passion fruit. Flowers exported include roses, carnations, statice, astromeria, and lilies.

Kenya is the world's largest producer and exporter of pyrethrum, a flower that contains a substance used in pesticides. The pyrethrum extract, known as pyrethrin, is derived from the flower's petals. A drop in production during the mid-1990s was due to increasing production costs, disease damage, and slow payment by the parastatal Pyrethrum Board of Kenya. The growing demand for "organic" and "natural" pesticides has increased international demand for pyrethrin, despite the existence of synthetic chemical substitutes. Kenya also produces sisal, tobacco, and bixa annatto (a natural food coloring agent) for export. In 2004, Kenya's pyrethrum production was 8,000 tons, 60% of the world total.

Other important crops in 2004 were sugarcane, 4,661,000 tons; corn, 2,138,000 tons; wheat, 300,000 tons; rice, 50,000 tons; and cotton, 5,000 tons. Smallholders grow most of the corn and also produce significant quantities of potatoes, beans, peas, sorghum, sweet potatoes, cassava, bananas, and oilseeds.

²³ANIMAL HUSBANDRY

In 2005 there were an estimated 12 million head of cattle, 10 million sheep, and 12 million goats. The number of chickens was estimated at 26 million. Kenya is self-sufficient in red meat production. Most of the beef comes from culling the dairy cattle, and from zebu breeds used by pastoralists moving their herds around Kenya's vast arid and semiarid areas. Total meat production in 2005 was 495,000 tons, with beef accounting for 65%.

Milk production is adequate for domestic needs; in 2005, fresh whole cow milk production amounted to 2,964,700 tons. Milk production is concentrated in the Rift Valley and Central Provinces. Together, these two provinces contain about 80% of Kenya's dairy cattle population. Dairy production accounts for about 12% of the total value of agricultural output. About 300,000 small dairy farmers produce 80% of the milk.

²⁴FISHING

Commercial fishing takes place on the coast of the Indian Ocean and on the shores of lakes Baringo, Naivasha, Rudolf, and Victoria. In the Victoria region, commercial companies process and package filleted and frozen lake fish, which are sold throughout East Africa. Fish farms have been established in various parts of Kenya. Sportsmen who fish in the highland lakes and streams provide a small amount of government revenue in the form of licenses and fees. The total fish catch for 2003 was 120,799 tons. Freshwater fish, particularly from Lake Victoria, predominated;

the inland catch was 113,704 tons. Exports of fish products were valued at \$57.3 million in 2003.

²⁵FORESTRY

Both hardwoods and softwoods are produced in Kenya. The chief hardwoods are musheragi, muiri, mukeo, camphor, and musaise. The chief softwoods are podo, cedar, and cypress. The supply of softwoods is adequate for local needs, both for building and other purposes. Wattle, grown mainly on small African plantations, provides the base of an important industry. Kenya maintains some 2,320,000 hectares (5,733,000 acres) in indigenous forests, mangroves, and forest plantations, about 4% of the total land area. Total forest and woodland coverage is about 30%. The timber cut in 2004 was 22.2 billion cu m (784 billion cu ft) of roundwood, of which 92% went for fuel. Production that year included 147,000 tons of paper and paperboard and 98,000 tons of wood pulp. In 1975, production of the first Kenya-made paper began at the Pan-African Paper Mills in Webuye.

²⁶MINING

Kenya is chiefly known for its production of fluorspar, limestone, gemstones, salt, soapstone, and soda ash. Cement was a leading industry and export commodity in 2003. National output of crude salt was estimated at 19,000 metric tons in 2003. Fluorspar (acid-grade) production was reported at 95,278 metric tons in the same year. Also in 2003, an estimated 750,000 tons of limestone were produced for cement. Kenya also produced secondary aluminum, anhydrite, barite, natural carbon dioxide gas, hydraulic cement, diatomite, feldspar, precious and semiprecious gemstones (amethyst, aquamarine, Iolite cordierite, green garnet, ruby, sapphire, and tourmaline), gold, gypsum, kaolin, refined secondary lead, lime, petroleum refinery products, crude steel, coral, granite, marble, industrial sand (glass), shale, sulfuric acid, and vermiculite. There are several gold deposits in the country.

²⁷ENERGY AND POWER

Kenya has no known reserves of oil, natural gas, or coal. As a result, the country must rely upon imports to meet its fossil fuel needs.

In 2002, Kenya's imports of petroleum products, including crude oil, averaged 56,830 barrels per day, of which crude oil accounted for 29,860 barrels per day. Domestic production of refined petroleum products averaged 33,390 barrels per day. Domestic demand averaged 51,170 barrels per day. Petroleum products are refined at Mombasa both for export and for domestic use. Oil prospecting continues along the Indian Ocean coast and offshore, but prospects of a commercially viable strike seem remote after roughly 40 years of exploration.

There were no imports of natural gas in 2002. Imports and the consumption of coal (all hard coal), each came to 109,000 short tons in 2002.

The majority of Kenya's electric power generating capacity is based upon hydropower. In 2002, the country's generating capacity came to 1.129 million kW, of which hydropower accounted for 0.675 million kW, and conventional thermal for 0.409 million kW. Geothermal/other capacity came to 0.045 million kW. Kenya's geothermal resources along the Great Rift Valley have been tapped by a plant near Lake Naivasha. National generation of electricity

in 2002 totaled 4.417 billion kWh, of which 21.7% was from fossil fuels, about 70% from hydropower, and the remainder from other renewable sources. Consumption of electricity in 2000 was 4.4 billion kWh. In 2002, demand declined slightly to 4.346 billion kWh.

²⁸INDUSTRY

Industry accounted for 13% of GDP in 2000, which in 2005 had declined to 10%. The reason for the decline or slow growth in manufacturing was an increasingly high-cost environment, owing to the deterioration in the transport infrastructure, expensive electricity, and poor governance (including overregulation and corruption). In order to bolster manufacturing, the government of Mwai Kibaki introduced favorable tax measures in the 2003/04 budget (including the removal of duty on capital equipment and other raw materials).

Although Kenya's manufacturing industries are small, they are the most sophisticated in East Africa. The manufacturing sector has been growing since the late 1990s and into the new century. The manufactures Kenya produces are relatively diverse. The transformation of agricultural raw materials, particularly of coffee and tea, remains the principal industrial activity. Meat and fruit canning, wheat flour and cornmeal milling, and sugar refining are also important. Electronics production, vehicle assembly, publishing, and soda ash processing are all significant parts of the sector. Assembly of computer components began in 1987. Kenya also manufactures chemicals, textiles, ceramics, shoes, beer and soft drinks, cigarettes, soap, machinery, metal products, batteries, plastics, cement, aluminum, steel, glass, rubber, wood, cork, furniture, and leather goods. It also produces a small number of trucks and automobiles. One quarter of Kenya's industrial sector is owned by UK investors; American investors are the next larg-

Kenya has no known oil or natural gas reserves, although the government had spent \$1.6 million on oil exploration by 2000. The oil refinery in Mombasa, built in 1959 and half-owned by the government, and major oil companies, typically operates at around 65% of its total capacity (averaging 95,000 barrels per day) and is supposed to serve Kenya, Tanzania, Uganda, the DROC, Rwanda, Burundi, and offshore islands. Kenya deregulated its oil industry in 1994. Refinery products include gasoline, jet/turbo fuel, light diesel oil and fuel oil. The refinery's future is an important domestic issue in Kenya, and management is considering upgrading the facility rather than allowing the refinery to close.

²⁹SCIENCE AND TECHNOLOGY

Notable scientific institutions in Kenya include the UNESCO Regional Office for Science and Technology for Africa, in Nairobi; coffee and tea research foundations; grasslands and plant-breeding research stations; and numerous centers for medical, agricultural, and veterinary research. Medical research focuses on the study of leprosy and tuberculosis. The National Council for Science and Technology advises the government on scientific matters, and the Kenya National Academy of Sciences promotes advancement of learning and research; both organizations were founded in Nairobi in 1977. The University of Nairobi, founded in 1956, has colleges of agriculture and veterinary sciences, health sciences, architecture and engineering, and biological and physi-

cal sciences. Kenyatta University, founded in 1939 at Nairobi, has faculties of science and environmental education. Moi University, founded in 1984 in Eldoret, has faculties of forest resources and wildlife administration, science, technology, information sciences, environmental studies, health sciences, and agriculture. Edgerton University, founded in 1939 at Njoro, has faculties of agriculture and science. Other higher-education institutions include Jomo Kenyatta University College of Agriculture and Technology, Kenya Medical Training College, and Kenya Polytechnic, all in Nairobi, and five other institutes of science and technology elsewhere in the country.

In 1987–97, science and engineering students accounted for 19% of college and university enrollments. In 2002, high technology exports totaled \$35 million, or 10% of manufactured exports.

³⁰DOMESTIC TRADE

Mombasa and Nairobi, the two principal distribution centers for imported goods, are linked by rail or highway to the towns in their immediate areas. The head offices of all the leading import and export firms, mining companies, and banks, not only for Kenya but also for East Africa as a whole, are in one or the other of these two cities. Warehousing facilities are extensive in both cities. Retail outlets are generally small and are often owned and operated by a wholesaler.

Office and shop hours are generally from 8 AM to 5 PM, Monday–Friday, with lunchtime closing from 1 to 2 PM. Normal banking hours are 9 AM to 3PM, Monday–Friday. The languages of business correspondence are English, Gujarati, and Swahili.

There are a number of advertising firms. Newspapers and trade magazines are the principal advertising media, but radio and cinema advertising are increasingly used. The annual, six-day Nairobi International Trade Fair is sponsored by the Agricultural Society of Kenya for the exhibition and promotion of products from all aspects of the agricultural, food processing, and construction industries.

³¹FOREIGN TRADE

Kenya has a relatively diverse export profile, led by tea (28%) and horticultural products. Tea alone accounts for 17% of the world's

(In millions of US dollars)			
Country	Exports	Imports	Balance
World	2,551.1	3,475.1	-924.0
Uganda	401.2		401.2
United Kingdom	313.1	241.3	71.8
Tanzania	199.6		199.6
Netherlands	189.3	81.4	107.9
Areas nes	185.5		185.
Pakistan	130.9	57.3	73.0
Rwanda	79.9		79.9
Egypt	78.0	59.3	18.7
Germany	77.6	134.6	-57.0
Afghanistan	69.8		69.8

SOURCE: 2003 International Trade Statistics Yearbook, New York: United Nations, 2004.

tea export market. Coffee follows closely (10%). Other key exports include garments, coffee, iron and steel, soda ash, fish, petroleum products, and plastics. Tourism is also an important source of revenues from foreigners.

³²BALANCE OF PAYMENTS

The US Central Intelligence Agency (CIA) reported that in 2001 the purchasing power parity of Kenya's exports was \$1.8 billion while imports totaled \$3.1 billion resulting in a trade deficit of \$1.3 billion. In 2004, exports climbed by 11.4%, but imports rose faster, by 21.9%, pushing the trade deficit from \$1.11 billion in 2003 to \$1.65 billion in 2004. According to published data, covering the 12 months to April 2005, the trade deficit widened further, to just over \$2 billion as imports grew faster than exports.

³³BANKING AND SECURITIES

Kenya acquired its first separate currency on 14 September 1966, when the initial par value for the Kenya shilling was announced by the IMF. The new coin replaced, at par value, the East African shilling, previously issued for Kenya, Tanzania, and Uganda by the East African Currency Board, whose assets were divided by those nations following a June 1965 agreement.

The Central Bank of Kenya (CBK) was established in May 1966, taking over the administration of exchange control. Because the Kenya shilling soon became the strongest currency in East Africa, a black market for it developed. A complete ban on the export or import, or destruction of hard Kenyan currency was imposed in 1971 to discourage speculation.

The powers of the CBK were greatly reduced in the early 1990s with the liberalization of the financial sector. The commercial banks are free to set their own interest and exchange rates. The shilling has effectively been a convertible currency since the government signed Article VIII of the IMF Articles of Agreement in June 1994, and thereby pledged not to permit any restrictions on current international transactions. Foreign exchange is bought and sold in the interbank market in which the CBK is merely one player, although it intervened frequently with several large transaction in late 1994 and again in mid-1995, first to halt the appreciation of the shilling and then to stem its fall. The CBK retains responsibility for issuing treasury bills and bonds to cover the government deficit.

Of the 29 commercial banks operating in Kenya in 1985, several folded during a banking crisis in 1986. In 1992, there were 15 commercial banks operating in Kenya, and in 2002, there were 48 domestic and foreign commercial banks, 6 building societies, 37 insurance companies, 7 development finance companies, over 1,500 credit unions, and the Post Office Savings Bank. The financial sector is dominated by two multinational banks—the Standard Chartered Bank and Barclays Bank of Kenya; and the parastatal banks—Kenya Commercial Bank and National Bank of Kenya. They have branches in Nairobi and Mombasa and at least 25 other locales throughout the country. Other commercial banks include Citibank N.A., Euro Bank, and First American Bank.

Although they depend largely on the commercial sector for credit outlay, banks have started to turn to agriculture as an outlet. Land and agricultural banks provide financial assistance to farmers in the form of long-term loans for the discharge of onerous

(In millions of US dollars)			
Current Account			67.7
Balance on goods		-1,142.6	
Imports	-3,554.8		
Exports	2,412.2		
Balance on services		482.3	
Balance on income		-88.2	
Current transfers		816.3	
Capital Account			163.0
Financial Account			406.3
Direct investment abroad		-2.1	
Direct investment in Kenya		81.7	
Portfolio investment assets		-38.6	
Portfolio investment liabilities		0.9	
Financial derivatives			
Other investment assets		-67.4	
Other investment liabilities		431.7	
Net Errors and Omissions			-211.9
Reserves and Related Items			-425.2
() data not available or not significa	ınt.		
SOURCE: Balance of Payment Statistic International Monetary Fund, 2004.	s Yearbook 2004	, Washington,	DC:

mortgages and the purchase of livestock, implements, fertilizer, and so forth. Short-term loans are granted for seasonal expenses.

The reputation of the banking sector has suffered from a series of scandals. The largest financial scandal in Kenyan history broke in 1993 when the CBK closed down Exchange Bank and a related company, Goldenberg International, a gold and jewelry firm. Exchange Bank was accused of failing to honor foreign exchange contracts and Goldenberg of securing privileged access to the now-scrapped export compensation scheme. The auditor-general has questioned billions of shillings of payments to Goldenberg under the scheme for gold exports that have not been proven.

In 1997, the total assets of Kenya's four largest banks was \$2.8 billion, representing half of the total assets of all commercial banks. Banking sector fragility in 1999 resulted from poor management, and worsening economic conditions. In 1998, several major Kenyan banks collapsed, including Trust Bank, Reliance Bank, Prudential Bank, Bullion Bank; and the giant National Bank almost folded. In 1999, Richard Leaky was named director of the Central Bank of Kenya under pressure from the World Bank in order to stem corruption in the banking system.

The International Monetary Fund reports that in 2001, currency and demand deposits—an aggregate commonly known as M1—were equal to \$1.6 billion. In that same year, M2—an aggregate equal to M1 plus savings deposits, small time deposits, and money market mutual funds—was \$4.5 billion. The discount rate, the interest rate at which the central bank lends to financial institutions in the short term, was 16.81%.

The Nairobi Stock Exchange (NSE) was founded in 1965 with six members. It was one of the largest stock markets in the sub-Saharan Africa (with South Africa, Nigeria, and Zimbabwe), with market capitalization of \$1.05 billion and 57 listed companies in 2001. The market received a small boost from the decision of the government to allow direct foreign investment in January 1995, but the limit on foreign ownership was 40%. The NSE index fell

from 1,913.4 in 2000 to 1,355.1 at the end of 2001. As of 2004, a total of 47 companies were listed on the NSE, which had a market capitalization that year of \$3.891 billion. In 2004, the NSE rose 7.6% from the previous year to 2,945.6.

³⁴INSURANCE

Insurance companies must be registered and licensed. Categories of compulsory insurance include motor third-party liability for bodily injuries and cargo insurance for imports. The insurance regulatory body is the Ministry of Finance and Planning. There were 37 insurance companies operating in Kenya in 1999. As of 2003, the value of all direct premiums written totaled \$411 million, of which nonlife premiums accounted for \$304 million. Kenya's top nonlife insurer in 2001 (the latest year for which data was available) was Kenindia, with gross written nonlife premiums of \$28.5 million. In that same year, the country's leading life insurer was ICEA, with gross written life premiums of \$22.4 million.

³⁵PUBLIC FINANCE

The fiscal year extends from 1 July to 30 June. Due to mismanagement of public funds, government expenditures are closely watched. Nevertheless, government spending has remained around 30% of GDP since 1995. While in the past Kenya has had some problems meeting loan obligations with the IMF and the World Bank, the country was set to receive over \$300 million in aid from those organizations in 2000. However, problems with internal reform forced the IMF and the World Bank to suspend those programs, and as of mid-2002 they have not been reinstated.

The US Central Intelligence Agency (CIA) estimated that in 2005 Kenya's central government took in revenues of approximately \$3.7 billion and had expenditures of \$3.8 billion. Revenues minus expenditures totaled approximately -\$165 million. Public debt in 2005 amounted to 67.4% of GDP. Total external debt was \$7.349 billion.

Public Finance – Kenya (2000)

(In millions of shillings, budgetary central government figures)

Revenue and Grants	218,443	100.0%
Tax revenue	181,924	83.3%
Social contributions	451	0.2%
Grants	24,080	11.0%
Other revenue	11,989	5.5%
Expenditures	198,019	100.0%
General public services	67,406	34.0%
Defense	16,847	8.5%
Public order and safety	13,615	6.9%
Economic affairs	35,734	18.0%
Environmental protection	1,302	0.7%
Housing and community amenities	6,039	3.0%
Health	10,744	5.4%
Recreational, culture, and religion	1,136	0.6%
Education	51,616	26.19
Social protection	12,548	6.39

(...) data not available or not significant.

SOURCE: Government Finance Statistics Yearbook 2004, Washington, DC: International Monetary Fund, 2004.

The International Monetary Fund (IMF) reported that in 2000, the most recent year for which it had data, budgetary central government revenues were SH218,443 million and expenditures were SH198,019 million. The value of revenues in US dollars was us\$2,868 million and expenditures us\$2,831 million, based on a principal exchange rate for 2000 of us\$1 = SH 76.176 as reported by the IMF. Government outlays by function were as follows: general public services, 34.0%; defense, 8.5%; public order and safety, 6.9%; economic affairs, 18.0%; environmental protection, 0.7%; housing and community amenities, 3.0%; health, 5.4%; recreation, culture, and religion, 0.6%; education, 26.1%; and social protection, 6.3%.

³⁶TAXATION

The resident corporate income tax rate tax in 2005 was 30%, with the rate for branches of foreign companies at 37.5%. The withholding tax on dividends payable to residents was 5%. Dividend and interest income (except on bearer instruments) paid to nonresidents, the withholding tax rates were 10% and 15%, respectively. These rates may be reduced or eliminated by the terms double tax treaties, which Kenya has with the United Kingdom, Germany, Denmark, Norway, and Sweden, Canada, India and Zambia. In 2002 the capital gains tax had been suspended but there was a compensating tax on companies which paid dividends out of untaxed profits. Royalties paid to nonresidents are subject to a 20% withholding tax. For residents, the rate falls to 5%. Insurance commissions, management and professional fees, sports and entertainment fees, and rents are also subject to taxation. Various tax incentives are offered to companies which develop and/or operate in export processing zones (EPZs).

Income tax rates on individuals are graduated, rising to a top marginal rate of 30%, down from 35% in 1996.

Since 1990, a value-added tax (VAT) has been applied to most goods and services. The standard rate as of 2005 was 16%. However, restaurant and hotel services are taxed at 14%, while medicines, newspapers, educational equipment, certain agricultural inputs and exports are zero-rated. Live animals, building materials, foodstuffs, certain financial services, some types of entertainment, land and building rentals and leases, passenger transport, and insurance are exempt. There are also local authority service taxes and a hospital insurance tax.

³⁷CUSTOMS AND DUTIES

Most import license controls were dismantled in 1993. In 1997, an ad valorem import duty of 70% was imposed on rice, sugar, and milk. Priority items such as raw materials, spare parts, agricultural equipment, and medicines had an import tariff of only 5% in 1999. Most capital goods were imported at a tax rate of 15%. Other goods received specific allocations on the international harmonized system of product classification. The maximum tariff rate was 35%. Imports were also subject to a 18% value-added tax based on a free on board (FOB) plus duty valuation. There were also excise-taxes on alcohol and tobacco. There were few export duties. In 1999, Kenya, Uganda, and Tanzania signed the East Af-

rican Community (EAC) treaty providing for the removal of trade barriers by 2003.

Kenya operates six export processing zones, where manufacturers gain a 10-year corporate tax holiday (25% thereafter), a 10-year withholding tax holiday on dividend remittance, duty and VAT exemption on all imports except motor vehicles, and exemption from most other regulatory schemes. The Manufacturing Under Bond (MUB) program gives similar incentives to companies not located in the export processing zones.

³⁸FOREIGN INVESTMENT

In 1964, in the wake of independence, foreign investment in Kenya went down considerably. In a move to reverse this trend, the government issued a white paper in 1965 welcoming foreign investment and encouraging joint ventures. Foreign investments in 1965 totaled \$30 million, rising to \$52 million in 1971. The pace of investment accelerated during the 1970s, and by 1984 it was estimated that US investment alone had a value of \$350 million. In 1987, tax treaties with the United Kingdom, Germany, Zambia, Denmark, Norway, and Sweden were in force, but private foreign investment stagnated.

In the early 1990s, the government moved to encourage investment by liberalizing trade policies and removing impediments to the development of a free market. It was estimated in 1994 that foreign direct investment totaled more than \$1 billion. The foreign direct investment stock in Kenya has remained at the \$1 billion mark but increased slightly by 5% from \$1 billion in 2001 to \$1.1 billion in 2002; while outward stock remained insignificant. While in the 1990s flows of foreign direct investment (FDI) had stabilized at about \$50 million, they drastically declined to \$5 million in 2001 and \$28 million in 2002, as confidence in the government of the president, Daniel Arap Moi, reached an all-time low. Investors were also deterred by widespread corruption, overregulation, and the government's on-off relations with donors. FDI picked up to \$82 million in 2003, according to the World Investment Report by the UN Conference on Trade and Development (UNCTAD), reflecting a recovery in confidence under the new NARC government, but still remained significantly lower than in Tanzania and Uganda. FDI outflows, on the other hand, had grown continuously since 1997, and in 2002 outflows surpassed inflows.

The three largest affiliates of foreign transnational corporation investment in Kenya in the industrial sector were all from the United Kingdom and focused on tobacco, pharmaceutical, and food production. Other investments come from Germany and the United States. Regardless of the government's intentions to attract investment, power interruptions, poor roads, political turmoil, and rampant government corruption dissuaded most serious foreign investment. However, as the government of Kibaki attempted to bring political stability and to root out corruption, foreign direct investment was expected to rise, although as of 2004 this had not happened due to the fact that investors were cautious of the Kibaki regime's resolve.

³⁹ECONOMIC DEVELOPMENT

Central to Kenyan government planning is a continuing expansion of the level of exports and diversification of products. Moreover, Kenya has sought the orderly introduction of large numbers

of African farmers into former European agricultural areas. With the goal of full economic independence, the government continues to pursue Africanization of the private sector, particularly in commerce

Kenya continues to assist private industry by tariff structures that permit the import of raw materials duty-free or at low rates; allow rebates or suspension of customs duties under certain conditions; and establish protective customs barriers. The 1979–83 development plan, Kenya's fourth, had as its main objective the alleviation of rural poverty. The 1984–88 development plan also emphasized the rural sector in calling for an annual real GDP growth of 4.9%.

Kenya has depended on external assistance for development financing, but the extent of that dependence has varied with domestic conditions. Whereas in the mid-1960s Kenya depended on external sources for 82% of its total development resources, by the early 1970s the proportion had fallen to only 45%. The late 1970s and 1980s brought renewed reliance on external loans, as the proportion of foreign financing needed to cover the annual government budget deficit rose from 28% in 1978–79 to 67% in 1981–82 and an estimated 89% in 1985–86.

Development in Kenya now depends on the private sector and on foreign and domestic investment as the parastatal sector is dismantled. Foreign exchange earnings were key to the sixth development plan (1989–93). Because of government mismanagement of funds during the period between 1996 and 1999, most development agencies (including the IMF and World Bank) refused to extend loans and gave up on structural reform programs. The government initiated its own Economic Recovery Strategy in 1999 to increase public sector management reliability, but there were doubts as to the effectiveness of the plan.

In 2000, the IMF renewed lending, in the amount of a three-year \$193 million Poverty Reduction and Growth Facility (PRGF) Arrangement, which was further augmented due to the impact of severe drought conditions. An anticorruption authority set up by the government was declared unconstitutional in December 2000, and other Kenyan reforms stalled. The IMF and World Bank once again suspended their programs. In July 2003, the IMF indicated it would resume lending to Kenya, as the Fund was encouraged by the country's efforts to fight corruption and promote good governance.

⁴⁰SOCIAL DEVELOPMENT

The National Social Security Fund operates a limited pension fund for employed persons. Retirees (age 55) are entitled to a lump sum equal to total contributions plus accrued interest. Disability and survivor benefits are also paid. Medical coverage for employees is available in government hospitals for certain illnesses including AIDS. Employers are also obligated to obtain private worker's injury insurance.

Facilities for social welfare have been largely in the hands of private and voluntary organizations. The government assists many of the voluntary organizations financially. The private and voluntary agencies are highly developed. There are societies that care for the blind, the deaf and mute, and the physically disabled, and voluntary organizations that care for the poor and destitute. Homes and

hostels have been established throughout the country for the care of orphans, young offenders, and juvenile prostitutes.

In 2003 the government outlawed violence against women, although domestic violence is a widespread problem affecting over half of the women in Kenya. Rape is an increasing problem in the country. Women also lack the legal rights provided to men. Women must obtain written permission from their husbands or fathers in order to obtain a passport. In practice, permission is also required for women applying for credit. Although the Law of Succession stipulates that sons and daughters should receive equal inheritances, traditional custom continues to benefit male children. Boys greatly outnumber girls in higher education. Female genital mutilation is widely practiced, especially among certain ethnic groups. Children are forced to marry against their will.

Ethnic tensions between Kenyan tribal groups are pronounced. Tribal violence has occurred in the Rift Valley, as well as ethnically motivated fighting between Nubian and Luo populations erupted in Nairobi. Although most ethnic groups are represented in the government, Kikuyus sometimes face discrimination and harassment by government officials. Kenya's human rights record remains poor. There are many reports of extrajudicial killings, the use of excessive force, and arbitrary arrest. Prison conditions are poor, and there are lengthy pretrial detentions. Defendants do not have the right to appointed lawyers except for capital cases.

⁴¹HEALTH

The National Hospital Insurance Fund is the most important health insurance program in Kenya. Membership is compulsory for all civil servants. The government is attempting to improve and upgrade existing health facilities and opening new ones. Kenya produces cotton wadding domestically, but all other medical equipment and supplies are imported. High-quality private practitioners require sophisticated medical equipment, but the public sector acquires less expensive equipment. Kenya also has a well-developed pharmaceutical industry that can produce most medications recommended by the World Health Organization.

The government is attempting to reduce malnutrition and combat deficiency diseases. Among Kenya's major health problems are tuberculosis and protein deficiency, the latter especially among young children. Although the incidence of malaria has been reduced, it still is endemic in some parts of Kenya and is responsible for anemia in children. Water supply, sanitation, bilharzia, and sleeping sickness also pose major problems. Schistosomiasis is endemic to some areas. In 2000, 49% of the population had access to safe drinking water and 86% had adequate sanitation.

As of 2003, the crude birth rate and overall mortality rate were estimated at 27.6 and 14.7 per 1,000 people respectively. As of 2000, 39% of married women (ages 15 to 49) were using contraception. Average life expectancy was 47.99 years in 2005 and infant mortality was 61.47 per 1,000 live births. The fertility rate was 4.4 children per childbearing years of a Kenyan woman as of 2000. Immunization rates for children up to one year old were fairly low: tuberculosis, 42%; diphtheria, pertussis, and tetanus, 36%; polio, 36%; and measles, 32%. Malnutrition affected an estimated 33% of children under five.

As of 2004, there were an estimated 13 physicians, 90 nurses, 2 dentists, and 5 pharmacists per 100,000 people. Health care expenditure was estimated at 7.8% of GDP. The government was

also encouraging the development of the private health care sector through tax incentives as well as other plans.

There has been a rapid spread of AIDS since the 1980s. The HIV/AIDS prevalence was 6.70 per 100 adults in 2003. As of 2004, there were approximately 1,200,000 people living with HIV/AIDS in the country. There were an estimated 150,000 deaths from AIDS in 2003.

⁴²HOUSING

Rapid urbanization has made it difficult for the government to keep pace in providing adequate housing for those in need. In Nairobi, the population density is 3,079 persons per sq km (almost 8,000 per sq mi). More than half of the city's residents live in temporary shelters, generally in one of over 100 slum communities throughout the city. One-room shanties in the slum areas of Nairobi, Mombasa, and Nakuru are typically about 3 to 5 sq m and house 5 to 6 people. A high level of poverty paired with the high cost of available land mean fewer urban dwellers are in a position to purchase property of their own. In the mid-1990s, some slum dwellers, facing forced evictions, began to form federations as a means of protesting poor housing conditions and calling for better government housing regulations to provide for both adequate housing and home ownership.

Most housing in rural areas is privately built and owned by the residents. But many of these homes are built with traditional materials of mud and thatch and deteriorate in a relatively short time.

The central government is responsible for all housing projects and works closely with local authorities. Many new housing projects have been undertaken with financial aid from the National Housing Corp. According to the latest government information available, total housing stock in the 1980s stood at 3,470,000, with 6.1 people per dwelling.

⁴³EDUCATION

Primary education is free and compulsory for eight years. Children start school at the age of five or six and spend eight years at primary school; four years at secondary school; and a further four years at the university. The academic year runs from October to July.

In 2001, about 44% of children between the ages of three and five were enrolled in some type of preschool program. Primary school enrollment in 2003 was estimated at about 66% of age-eligible students. The same year, secondary school enrollment was about 25% of age-eligible students. It is estimated that about 73% of all students complete their primary education. The student-to-teacher ratio for primary school was at about 34:1 in 2003.

There are four main universities in Kenya. Kenyatta University was founded in 1972 and is located in Nairobi. The University of Nairobi was founded in 1956 as the Royal Technical College of East Africa. The Moi University was founded in 1984 at Eldoret. The Egerton University, located at Njoro, was founded in 1939. The language of instruction in all the universities is English. In 2001, about 3% of the tertiary age population were enrolled in some type of higher education program. The adult literacy rate for 2004 was estimated at about 73.6%, with 77.7% for men and 70.2% for women.

As of 2003, public expenditure on education was estimated at 7% of GDP, or 22% of total government expenditures.

⁴⁴LIBRARIES AND MUSEUMS

The Kenya National Library Service, founded in 1965 and located in Nairobi, maintains over 25 provincial and community branches. The largest public library is the McMillan Memorial Library, formerly a private institution, which was taken over by the Nairobi City Council in 1962; it contained 275,000 volumes in 2002, including a collection of Africana, and had two branches. In 1996, Kenya National Library Service launched the Camel Mobile Service to transport books to villages and settlements between 5 and 10 km away from the main regional libraries. The libraries of the University of Nairobi, with 500,000 volumes, are the best supported in Kenya. Kenyatta University in Nairobi has 166,000 volumes. The British Council maintains three branch libraries, and the National Archives in Nairobi holds 40,000 volumes.

The National Museum in Nairobi and the Ft. Jesus Museum in Mombasa are the largest in Kenya. There are numerous local museums, including the Kiriandusi Prehistoric Site in Gilgil, founded in 1928, the Gedi Ruins Museum south of Malindi, and museums in Kabarnet, Lamu, Meru, Narak, and Olergesailie. The Kapenguria Museum, opened in 1993, details Kenya's political development and struggle for independence.

⁴⁵MEDIA

The Ministry of Transport and Communications is responsible for telecommunications. In 2003, there were an estimated 10 mainline telephones for every 1,000 people; about 134,000 people were on a waiting list for telephone service installation. The same year, there were approximately 50 mobile phones in use for every 1,000 people.

Kenya Broadcasting Corporation (KBC), the country's government-owned broadcaster, is the only station with a national network for television and radio programming. In 2004, there were 12 independent radio stations. Kenya Television Network was the leading privately owned broadcaster. There were eight television stations in 2002. In 2003, there were an estimated 221 radios and 26 television sets for every 1,000 people. The same year, there were 6.4 personal computers for every 1,000 people and 13 of every 1,000 people had access to the Internet. There were eight secure Internet servers in the country in 2004.

In 2002, there were five major daily newspapers, all published in Nairobi. *The Daily Nation*, an independent paper founded in 1960, had a daily circulation of 170,000. The *Standard* (circulation 70,000) has ties to the KANU party. The other dailies include: *Taifa Leo*, a Swahili newspaper, circulation 57,000; the *Kenya Times*, associated with KANU, 52,000; and the *Kenya Leo*, (in Swahili, 40,000 in 1995).

While there is no formal censorship, the press is sometimes subject to harassment from public officials who have been treated unfavorably.

⁴⁶ORGANIZATIONS

Voluntary societies are numerous. Some are affiliated with parent bodies in the United Kingdom; a few, such as the Rotary Club, the Round Table, Kiwanis, and the Lions Club, are affiliated internationally. The Red Cross, Habitat for Humanity, and Caritas are also active. African women's clubs, called Maendeleo ya Wanawake, have been organized throughout Kenya. Some are members of the

umbrella organization of National Council of Women of Kenya. National youth organizations include the Kenya Scouts Association, YMCA/YWCA, Kenya United Nations Youth and Student Association, and 4-K Clubs (a branch of 4-H Clubs). There are several sports associations and clubs representing amateur athletes competing in such pastimes as cricket, lawn tennis, squash, tae kwon do, yachting, and badminton.

National organizations promoting arts and science include the Kenya National Academy of Sciences (est. 1983), the Kenya Medical Association, and the multinational African Academy of Sciences (est. 1985). Organizations dedicated to research and education include the African Medical and Research Foundation and the African Centre for Technology Studies.

The Kenya National Chamber of Commerce and Industry, founded in 1965, has its headquarters in Nairobi. The Central Organization of Trade Unions and the Federation of Kenya Employers are based in Nairobi. Organizations dedicated to promoting the concerns of industry, business, and labor include the Agricultural Society of Kenya, Tea Board of Kenya, Kenya Tea Growers Association, and Fresh Produce Exporters' Association of Kenya. The Kenya Consumer's Organization is also active.

The World Conservation Union has an office in Nairobi. Other nature conservancy organizations include the Wildlife Clubs of Kenya Association and Save the Elephants.

⁴⁷TOURISM, TRAVEL, AND RECREATION

Since Kenya attained independence in 1963, tourism has become the leading source of foreign exchange revenue. In 2003, there were 1,146,099 visitors, almost 60% of whom came from Europe. The hotels had an occupancy rate of 33% and the average length of stay was eight nights. Tourism expenditure receipts totaled \$631 million.

Accommodations in the form of lodges and campsites are available in the more remote areas, as well as five-star hotels in the more popular regions. Safaris are the chief attraction, whether they are photographic, cultural, or even sport. Kenya also boasts over 30 national parks and game preserves. The largest game preserve is Tsavo National Park, home of over 500 bird species; covering an area of about 21,343 sq km (8,241 sq mi), it is one of the world's largest wildlife sanctuaries. Nairobi has a professional repertory theater and a National Theater; the capital hosts a Festival of African music in July. Other attractions include the mosques of Mombasa, the spectacular scenery of the Great Rift Valley, the coffee plantations at Thika, and the world-renowned Tree Hotels. Tourists also enjoy the dramatic view of Mt. Kilimanjaro, which rises in neighboring Tanzania; as of 2006, scientists were predicting that Kilimanjaro's ice cap, which had visibly shrunk during the 1990s, would completely disappear by 2015.

Travelers from infected countries must carry a certificate of vaccination against yellow fever. Precautions are also recommended against typhoid and malaria. A valid passport, visa, and onward/return ticket are required for entry into Kenya.

In 2005, the US Department of State estimated the daily expenses of traveling in Nairobi at \$230. Mombasa averaged \$99 to \$152 per day, depending on the time of year.

⁴⁸FAMOUS KENYANS

The leading African figure in the modern history of Kenya was Jomo Kenyatta (1893?–1978). From the 1920s to the 1970s he was in the forefront of African nationalism. Imprisoned and restricted during the Mau Mau revolt for his alleged role in its organization, he was released in August 1961 and was president of independent Kenya from 1964 until his death. Another dominant African personality was Tom Mboya (1930–69), who commanded an international reputation as a political and labor leader. Oginga Odinga (1911–94), usually at odds with the ruling establishment, was vice-president from 1964 to 1966. Daniel arap Moi (b.1924), a son of poor farmers, was vice-president for 11 years before succeeding Kenyatta as president in 1978. He served until 2002, when he was succeeded by Mwai Kibaki (b.1931).

Sir Michael Blundell (1907–93), a leader of the European community after World War II, came to be identified with those who sought to create a nonracial political society; he was a director of Barclays Bank of Kenya from 1968 to 1981. Richard Leakey (b.1944) is a leading paleoanthropologist.

⁴⁹DEPENDENCIES

Kenya has no territories or colonies.

⁵⁰BIBLIOGRAPHY

Ahluwalia, D. P. S. *Post-Colonialism and the Politics of Kenya*. New York: Nova Science Publishers, 1996.

Assensoh, A. B. African Political Leadership: Jomo Kenyatta, Kwame Nkrumah, and Julius K. Nyerere. Malabar, Fla.: Krieger Pub., 1998.

- Broch-Due, Vigdis (ed.). Violence and Belonging: The Quest for Identity in Post-Colonial Africa. New York: Taylor and Francis, 2005.
- Kamoche, Ken M. (ed.). *Managing Human Resources in Africa*. New York: Routledge, 2004.
- Maxon, Robert M., and Thomas P. Ofcansky. *Historical Dictionary of Kenya*. Lanham, Md.: Scarecrow Press, 2000.
- McElrath, Karen (ed.). *HIV and AIDS: A Global View.* Westport, Conn.: Greenwood Press, 2002.
- Mwakikagile, Godfrey. *Ethnic Politics in Kenya and Nigeria*. Huntington, N.Y.: Nova Science Publishers, 2001.
- Ogot, Bethwell A. *Decolonization and Independence in Kenya*, 1940–93. London: Curry, 1995.
- Sobania, N. W. Culture and Customs of Kenya. Westport, Ct.: Greenwood Press, 2003.
- Themes in Kenyan History. Athens: Ohio University Press, 1990.
- Thomas-Slayter, Barbara P. Gender, Environment, and Development in Kenya: A Grassroots Perspective. Boulder, Colo.: L. Rienner, 1995.
- —. *Multi-Party Politics in Kenya*. Athens: Ohio University Press, 1998.
- Watson, Mary Ann (ed.). *Modern Kenya: Social Issues and Perspectives*. Lanham, Md.: University Press of America, 2000.
- Widner, Jennifer A. *The Rise of a Party-state in Kenya: From "Harambee" to "Nyayo!"*. Berkeley: University of California, 1992.
- Zeilig, Leo and David Seddon. *A Political and Economic Dictionary of Africa*. Philadelphia: Routledge/Taylor and Francis, 2005.



LESOTHO

Kingdom of Lesotho

Muso oa Lesotho



CAPITAL: Maseru

FLAG: The flag is divided diagonally from the lower hoist side corner; the upper half is white bearing the brown silhouette of a large shield with crossed spear and club; the lower half is a diagonal blue band with a green triangle in the corner.

ANTHEM: Lesotho Fatse La Bo-nata Rona (Lesotho, the Country of Our Fathers).

MONETARY UNIT: Lesotho is part of the South African monetary area; the maloti of 100 lisente, introduced in 1980, is on a par with the South African rand (R), which also is legal tender. There are coins of 1, 2, 5, 10, 25, and 50 lisente, and notes of 2, 5, 10, 20, and 50 maloti (M). M1 = \$0.16129 (or \$1 = M6.2) as of 2005.

WEIGHTS AND MEASURES: British and metric weights and measures are in general use.

HOLIDAYS: New Year's Day, 1 January; Moshoeshoe's Day, 12 March; Family Day, 1st Monday in July; King's Birthday, 17 July; Independence Day, 4 October; National Sports Day, 6 October; Christmas, 25 December; Boxing Day, 26 December. Movable Christian holidays include Good Friday, Easter Monday, and Ascension

TIME: 2 PM = noon GMT.

¹LOCATION, SIZE, AND EXTENT

Lesotho is an enclave within the Republic of South Africa, with an area of 30,355 sq km (11,720 sq mi), extending 248 km (154 mi) NNE-SSW and 181 km (112 mi) ESE-WNW. Comparatively, the area occupied by Lesotho is slightly smaller than the state of Maryland.

It is bordered on the E by the South African province of Natal, on the s by Cape Province, and on the w and N by the Orange Free State, with a total boundary length of 909 km (565 mi). Lesotho claims that Basotho lands now part of South Africa were unjustly taken by force in the 19th century.

Lesotho's capital city, Maseru, is located on the country's northwest border.

²TOPOGRAPHY

Three distinct geographical regions, demarcated by ascending altitude, extend approximately north-south across Lesotho. The western quarter of the country is a plateau averaging 1,500–1,850 m (4,900–6,100 ft). The soil of this zone is derived from sandstone and, particularly in the westernmost region, is poor and badly eroded. The remainder of the country is highland. A zone of rolling foothills, ranging from 1,800–2,200 m (5,900–7,200 ft), forms the border between the lowlands and the mountains in the east.

The Drakensberg Range forms the entire eastern and southeastern border. A spur of this range, the Maluti Mountains, runs north and south. Where it joins the Drakensberg Range there is a high plateau ranging from 2,700–3,200 m (8,900–10,500 ft) in elevation. The highest point is Thabana Ntlenyana, 3,482 m (11,425 ft), in the east. The rich volcanic soils of the foothills and mountains are some of the best in the country.

The sources of two of the principal rivers of South Africa, the Orange and the Tugela, are in these mountains. Tributaries of the

Caledon River, which forms the country's western border, also rise here. The Orange and Caledon rivers, together with their tributaries, drain more than 90% of the country.

³CLIMATE

Temperatures vary widely from one geographical zone to another, and frequently within zones, depending on the altitude. In the lowlands, temperatures reach 32°C (90°F) or more in the summer and rarely fall below -7°C (19°F) in the winter. The range in the highlands is greater; temperatures sometimes fall below -18°C (0°F), and frost and hail are frequent hazards. Rainfall, which is mostly concentrated in the months from October to April, averages 71 cm (28 in) annually, varying from 191 cm (75 in) in parts of the mountains to as little as 60 cm (24 in) in the lowlands. Most of the rainwater is lost through runoff, and droughts are common.

⁴FLORA AND FAUNA

Grass is the natural vegetation in this virtually treeless country. The high plateau is covered with montane or subalpine grassland. Red oat grass forms a dry carpet in much of the Drakensberg foothill region. The country's small size, high elevation, and limited range of habitats restrict the variety of fauna. The African lammergeier, a bird common in the mountains of Ethiopia but nowhere else in Africa, and the bald ibis, both of which are near extinction, are found in small numbers in the Drakensberg Range. As of 2002, there were at least 33 species of mammals, 123 species of birds, and over 1,500 species of plants throughout the country.

⁵ENVIRONMENT

Much of the country has become denuded of its natural grass cover through uncontrolled grazing and rushing surface water. Related problems are severe soil erosion, soil exhaustion, and de-

sertification. In response to these problems, the Highlands Water Project has the goals of controlling, storing, and redirecting water to South Africa. More than 3.5 million trees, mostly eucalyptus, have been planted as part of a gully control program, and for production of fuel and poles. Among the agencies with environmental responsibility is the National Environmental Secretariat of the prime minister's office.

Unlike neighboring South Africa, Lesotho is not rich in game and other wildlife. The famous Basuto pony, of almost pure Arabian stock, reached its peak of quality and quantity around the turn of the century. After suffering a decline because of ruinous trading practices, overstocking, overgrazing, disease, and drought, the pony has begun to make a comeback through a selective breeding program and improved feeding methods. Other vanishing species, like the wildebeest and blesbok, have been reintroduced in areas where they formerly were numerous. According to a 2006 report issued by the International Union for Conservation of Nature and Natural Resources (IUCN), the number of threatened species included 3 types of mammals, 7 species of birds, 1 species of fish, 1 species of invertebrate, and 1 species of plant. Threatened species included the blue crane, the brown hyena, the African lion and the lesser flamingo.

⁶POPULATION

The population of Lesotho in 2005 was estimated by the United Nations (UN) at 1,804,000, which placed it at number 142 in population among the 193 nations of the world. In 2005, approximately 5% of the population was over 65 years of age, with another 38% of the population under 15 years of age. There were 87 males for every 100 females in the country. According to the UN, the annual population rate of change for 2005–2010 was expected to be -0.1%. The projected population for the year 2025 was 1,604,000. The population density was 59 per sq km (154 per sq mi). Some 70% of the total population lives in the fertile lowlands, where the land can be most readily cultivated; the rest is scattered in the foothills and the mountains.

The UN estimated that 13% of the population lived in urban areas in 2005, and that urban areas were growing at an annual rate of 0.75%. The capital city, Maseru, had a population of 170,000 in that year. Other large towns are Leribe, Berea, and Mafeteng.

The prevalence of HIV/AIDS has had a significant impact on the population of Lesotho. The UN estimated that 30.1% of adults between the ages of 15–49 were living with HIV/AIDS in 2001. The AIDS epidemic causes higher death and infant mortality rates, and lowers life expectancy.

⁷MIGRATION

In 1996, around 60% of active male wage earners in Lesotho worked in South Africa. Lesotho reported that 25,000 miners were sent to South African gold mines in the first six months of 2001. There were 6,000 migrants living in Lesotho in 2000, and virtually no refugees. According to *Migration Information Source*, Lesotho led the world's nations with the highest total remittances received as a percentage of GDP in 2001, with remittances as 26.2% of GDP, equivalent to \$112.80 per capita. In 2003 remittances were \$2.17 million. In 2004, the United Nations High Commissioner for Refugees (UNHCR) reported no refugees or asylum seekers. In 2005,

the net migration rate was an estimated -0.74 per 1,000 population. The government views the migration levels as satisfactory.

⁸ETHNIC GROUPS

Lesotho is ethnically homogeneous. At least 99.7% of the people are Sotho. Europeans, Asians, and other groups make up the remaining population.

⁹LANGUAGES

The Sesotho (southern Sotho) language is spoken by virtually all the indigenous population. English shares with Sesotho the position of official language. Zulu and Xhosa are also spoken.

¹⁰RELIGIONS

Christian missions have long been active in Lesotho. As a result, about 90% of the population are Christian, with about 70% being Roman Catholic. The primary Protestant denominations are the Lesotho Evangelical Church and the Anglican Church. Muslims, members of other non-Christian religions, and atheists make up the remaining 10%. The indigenous population, including many of its Christian members, follow African traditional religions. Some of the Catholic churches in the country incorporate traditional customs into worship, including traditional music, language, and dress. Christians are found throughout the country, while Muslims tend to be concentrated in the northeastern part of the country. Many of the Muslims are of Asian descent, while most of the Christians are indigenous Basotho. Certain Christian holidays are celebrated as national holidays.

¹¹TRANSPORTATION

In 2002 there were 4,995 km (3,104 mi) of roadway in Lesotho, 887 km (551 mi) of which were paved. A 2.6-km (1.6-mi) South African railway connects Maseru's industrial park to the Bloemfontein-Natal line, providing a valuable freight link to South Africa.

In 2004, there were an estimated 28 airports, of which only 3 had paved runways as of 2005. Lesotho Airways and South African Airways maintain scheduled passenger service between Johannesburg and Moshoeshoe International, the new international airport 19 km (12 mi) outside of Maseru. Lesotho Airways also has regular service to Swaziland, Zimbabwe, and Mozambique, and to 28 domestic airstrips. In 1997 (the latest year for which data was available), about 29,000 passengers were carried on scheduled domestic and international airline flights. Air taxis and chartered planes serve airstrips at Maseru and other centers.

¹²HISTORY

What is now Lesotho was inhabited by hunter-gatherers, called the San Bushmen by the whites, until about 1600, when refugees from Bantu tribal wars began arriving. In 1818, Moshoeshoe, a minor chief of a northern tribe in what was to become Basutoland, brought together the survivors of the devastating Zulu and Matabele raids and founded the Basotho nation. During the early days of its existence, the Basotho also had to contend with incursions by Boers from the Orange Free State. Moshoeshoe sought UK protection, but not before much land had been lost to white settlers. His urgent appeals for assistance went unheeded until 1868, when Basutoland became a crown protectorate. Moshoeshoe died in 1870. The following year, Basutoland was annexed to the Cape

Colony, over the protests of both Basotho and Boer leaders. In 1880, the so-called Gun War broke out between the Basotho and the Boers over the attempt to disarm the Basotho in accordance with the provisions of the Cape Peace Preservation Act of 1878. A high point in Basotho history was the successful resistance waged against the Cape's forces.

In 1884, Basutoland was returned to UK administration under a policy of indirect rule. Local government was introduced in 1910 with the creation of the Basutoland Council, an advisory body composed of the British resident commissioner, the paramount chief, and 99 appointed Basotho members. In effect, for the next 50 years the chiefs were allowed to govern. Under a new constitution that became effective in 1960, an indirectly elected legislative body, the Basutoland National Council, was created.

A constitutional conference held in London in 1964 approved the recommendations for a pre-independence constitution that had been made by a constitutional commission. The new constitution went into effect on 30 April 1965, following the general election. The resident commissioner became the British government representative, retaining powers for defense, external affairs, internal security, and the public service.

In April 1966, a conflict arose in parliament between the government and the opposition over Prime Minister Leabua Jonathan's motion requesting that Britain set a date for independence. To forestall passage of the motion, Paramount Chief Moshoeshoe II replaced 5 of his 11 senatorial appointees with 5 opponents of the government. The High Court subsequently invalidated that action, declaring that his right to appoint 11 senators did not entail the right of dismissal. The Senate and National Assembly eventually passed the independence motion, the latter by a vote of 32 to 28, but the dispute foreshadowed a constitutional crisis that was not conclusively resolved at independence. The final independence conference was held in June 1966. Charging that the United Kingdom was granting independence to a minority government, and demanding a more significant role for the paramount chief, delegates representing the opposition withdrew. Moshoeshoe II himself declined to sign the final accord.

Independence

The United Kingdom granted independence to the newly named Kingdom of Lesotho on 4 October 1966; Moshoeshoe II was proclaimed king on that date. The first general election following the attainment of independence was held in January 1970. When it appeared that the ruling party, the Basotho National Party (BNP), would be defeated, Prime Minister Jonathan, its leader, declared a state of emergency and suspended the constitution. The Basotho Congress Party (BCP), led by Ntsu Mokhehle, claimed that it had won 33 seats to the BNP's 23. Leabua Jonathan admitted he had lost the election but nevertheless arrested the opposition leaders. The unrest, he said, was due to Communist influence, and since the majority of the people were behind him he would suspend the constitution and hold new elections later. King Moshoeshoe II was placed under house arrest and in April 1970 the Netherlands gave him asylum. He was permitted to return in December.

Scattered attacks on police posts occurred in January 1974 in an alleged attempt by supporters of the BCP to overthrow the government of the ruling BNP. The abortive coup d'etat resulted in the arrest, killing, imprisonment, or exile of many people. In



LOCATION: 28°35′ to 30°40′ s; 27° to 29°30′ E.

March 1975, 15 BCP followers were found guilty of high treason. The struggle against the Jonathan government continued through the late 1970s and early 1980s, with the Lesotho Liberation Army (LLA), the military arm of the BCP in exile, claiming responsibility for periodic bombings in Maseru, ambushes of government officials, and attacks on police stations. The Lesotho government charged that South Africa was allowing the LLA to use its territory as a base of operations.

Relations with South Africa deteriorated after that nation granted independence in 1976 to the Bantu homeland of Transkei, on Lesotho's southeastern border. When Lesotho (like all other nations except South Africa) declined to recognize Transkei, the Transkeian authorities closed the border with Lesotho, which also angered South Africa by harboring members of the banned African National Congress (ANC), an exiled South African insurgent group. On 9 December 1982, South African troops raided private residences of alleged ANC members in Maseru; 42 persons were

killed, including at least 12 Basotho citizens. In the early 1980s, South Africa used economic pressures against Lesotho.

Parliamentary elections scheduled for August 1985 by the Jonathan government were called off because all five opposition parties refused to take part, charging that the voters' roll was fraudulent. Later that year, South Africa stepped up its destabilization activities, conducting a commando raid and aiding antigovernment elements. On 1 January 1986, South Africa imposed a neartotal blockade of Lesotho that resulted in severe shortages of food and essential supplies. On 20 January, a military coup led by Maj. Gen. Justin Metsing Lekhanya overthrew the government. All executive and legislative powers were vested in the king, acting on the advice of a six-man military council. On 25 January, a number of ANC members and sympathizers were flown from Lesotho to Zambia, whereupon South Africa ended its blockade of the country. All political activity was banned on 27 March.

There was widespread skepticism about the military government and its links to Pretoria, and agitation to return to civilian rule. In 1990, Lekhanya had Moshoeshoe II exiled (for a second time) after the king refused to agree to the dismissal of several senior officers. In November 1990, a new law was announced providing for a constitutional monarchy but barring Moshoeshoe from the throne. Later that month, Moshoeshoe's son (King Letsie III), was elected king by an assembly of chiefs.

In April 1991, rebel army officers staged a bloodless coup, forcing Lekhanya to resign. He was succeeded by Col. Elias Ramaema as leader of a military junta. In July 1992, the king was allowed to return to a hero's welcome.

Multiparty elections were scheduled for 28 November 1992, but they were postponed until 1993 because of delays in delimiting parliamentary constituencies. Finally, on 27 March 1993, in the first democratic elections in 23 years, the Basotho Congress Party, the major opposition party, won all 65 seats in the Assembly. The BCP formed a government under Prime Minister Dr. Ntsu Mokhehle. The BCP offered to nominate four BNP members but only one opposition politician accepted. Several cabinet members were appointed from opposition ranks.

On 25 January 1994, army troops mutinied in Maseru after the government refused their demands for a 100% pay increase. Prime Minister Mokhehle requested military assistance from South Africa, but that request was denied. After three weeks of sporadic fighting, the two factions within the military agreed to a Commonwealth-brokered deal for negotiations with the government.

In August 1994, Lesotho's first democratically elected government faced another challenge when King Letsie III suspended parliament and imposed a "Ruling Council." The king had been angered by the Mokhehle government's creation of a board of inquiry to investigate the dethroning of his father. Although Letsie had the support of the security forces, his royal coup was condemned internally and internationally, and the United States cut off aid. On 14 September the crisis was resolved when the king agreed to return the throne to his father. However, two years later King Moshoeshoe was killed in a car crash, and his son reclaimed the throne—much to the consternation of pro-democracy groups and Lesotho's neighbors.

Although the government increased military salaries in line with other government workers in 1995, an uprising three years later by a disgruntled faction of the Lesotho Defense Forces necessitated Botswana and South Africa military intervention. Over 50 soldiers were taken into custody and charged with mutiny in September 1998 on the heels of rioting and looting that destroyed parts of the capital following the May elections in 1998. The violence cost Lesotho untold millions as it sent the economy into a tailspin.

The Lesotho Congress for Democracy (LCD) won the majority in parliament in the 23 May 1998 general elections, leaving the once-dominant Basotho National Party (BNP) and Basotholand Congress Party (BCP) far behind in total votes. Although international observers as well as a regional commission declared the elections to have reflected the will of the people, many members of the opposition have accused the LCD of electoral fraud. The 1998 elections were the third multiparty elections in Lesotho's history. Nevertheless, after political riots following the disputed 1998, an all party forum called the Interim Political Authority was formed to level ground for the next poll. It proposed the restructuring of the Independent Electoral Commission, which happened, and the change of the model from winner takes all to mixed member proportional representation. In the 25 May 2002 general elections, the ruling Lesotho Congress for Democracy was reelected by majority, winning all but one of the 80 constituency based seats. Under the proportional representation system 40 compensatory seats were shared among nine opposition parties. In terms of popular vote in the 2002 elections, LCD won 54%, BNP 21%, LPC 7%, and other parties 18%.

As of 2005, the Lesotho government remained a modified form of constitutional monarchy. The prime minister, Pakalitha Mosisili, was head of government and had executive authority. The king serves a largely ceremonial function; he no longer possesses any executive authority and is proscribed from actively participating in political initiatives.

Lesotho remained among the poorest countries in Africa with the majority of the population living below the poverty line on less than \$1 a day. In June 2005, Lesotho had an HIV/AIDS prevalence rate of 28% among the adult population, and unemployment stood at 51%. Poverty, lack of jobs, and food shortages in the sub-region were driving rural to urban migration, and increasing the likelihood that young women and women heads of household would engage in commercial and risky sex to provide for their families.

¹³GOVERNMENT

According to the 1993 constitution, the Kingdom of Lesotho is a monarchy with a bicameral parliament consisting of a National Assembly of 120 members—80 elected by direct popular vote and 40 by proportional vote—for five-year terms, and a Senate consisting of 33 members—22 chiefs and 11 others appointed by the ruling party.

Until 1993 the king was official chief of state (*motlotlehi*), and was designated by the College of Chiefs, according to Basotho custom. The prime minister (head of government) was appointed by the king and was a member of the majority party in the National Assembly. The cabinet was also appointed by the king, in accordance with advice of the prime minister, from among members of both houses of parliament.

Under the 1993 constitution the monarch has become a figure-head, a "living symbol of national unity" with no executive or leg-

islative powers. He is selected by traditional law and the College of Chiefs, which holds the power to determine who is next in the line of succession, and who shall serve as regent in the event that the successor is a minor. The College also may depose the monarch.

The leader of the majority party in the Assembly automatically becomes prime minister. Since 1998, the prime minister has been Pakalitha Mosisili, the leader of the Lesotho Congress for Democracy (LCD).

¹⁴POLITICAL PARTIES

The Basotho National Party (BNP), formerly the Basutoland National Party, was founded in 1959 and was in the forefront of Lesotho's independence drive. The BNP long stood for maintaining diplomatic relations with South Africa and for a cautious approach to cooperation with other African states, in an attitude of "choose our friends but live with our neighbors." However, in the 1970s and early 1980s, the BNP played a more active role in opposing apartheid. By 1998, BNP had become the leading opposition party, as the Lesotho Congress for Democracy (LCD) took power.

The Basotho Congress Party (BCP), founded in 1952 and formerly known as the Basutoland African Congress, is an outspoken Pan-Africanist party. The first party to demand independence, it subsequently opposed the "premature" granting of independence to a minority government. The third major party is the Marematlou Freedom Party (MFP). This party was formed in 1965 by the merger of two parties that had supported the chieftaincy.

In the general election held on 29 April 1965, the BNP won 31 seats, the BCP 25 seats, and the MFP 4 seats in the National Assembly. Chief Jonathan was himself defeated in the election, and Sekhonyana Maseribane was appointed prime minister. Chief Jonathan won a by-election on 1 June and assumed the office of prime minister. The two opposition parties, which together had polled 56.2% of the vote to 41.6% for the BNP (with 2.2% of the vote going to others), in an election in which only 62% of those eligible had voted, joined forces to protest Britain's granting of independence to a minority government. They also called for a more even distribution of executive power between the prime minister and the chief of state, and appealed to the UN, the Commonwealth, and the OAU in an unsuccessful bid to have the independence agreement rescinded.

The BCP claimed it had won 33 seats in the 60-seat National Assembly in the January 1970 general elections; the BNP won 23 seats, and the ballots for 4 seats had not been counted. Confusion over the outcome of the 1970 election (in which the United Democratic Party and the Communist Party participated but won no seats) resulted in suspension of the constitution by Prime Minister Jonathan, and political activities of opposition parties were subsequently restricted. Prime Minister Jonathan appointed two members of opposition parties to his cabinet in November 1975. The BCP then split into two factions: members of one accepted government posts, while leaders of the other organized an armed insurgency in exile.

The March 1993 election was contested by more than a dozen parties, but the chief vote getters were the BCP, still headed by Dr. Mokhehle, and the BNP, led by Evaristus Sekhonyana. Among the others are the MFP, the United Democratic Party (UDP), and the Communist Party of Lesotho (CPL). The BCP held all elected

seats in the National Assembly, despite having won just over half the vote.

Since 1998, the dominant political party has been the ruling Lesotho Congress for Democracy (LCD) under the leadership of Dr. Pakalitha Mosisili. LCD won just over 60% of the votes in the May 1998 parliamentary elections. The major opposition parties included: the Basotho National Party (BNP); the Basotholand Congress Party (BCP) led by Molapo Qhobela (24% of the 1998 vote); the Lesotho Labor Party/United Democratic Party Alliance (LLP/UDP) led by Charles Mofeli and Mamolefi Ranthimo; the Marematlou Freedom Party (MFP); the National Progressive Party (NPP); and the Sefate Democratic Union (SDU).

In the 25 May 2002 parliamentary election, the LCD garnered 54% of the vote, the BNP 21%, the Lesotho People's Congress or LPC 7%, and other parties took 18%. With the number of seats expanded from 80 to 120, the breakdown by party was: LCD 76, BNP 21, LPC 5, and other parties 18. Although opposition parties objected to the results, independent observers described the elections as free, fair, peaceful, lawful, and transparent—a model for Southern Africa. Next elections were due in 2007.

¹⁵LOCAL GOVERNMENT

There are 10 districts, each headed by a centrally appointed district administrator. District councils, established in 1944, were abolished in 1966. Each district is subdivided into wards, most of them presided over by hereditary chiefs allied to the royal family. During the period of military rule, each district was headed by a district secretary and a district military officer appointed by the central government and the defense force, respectively.

¹⁶JUDICIAL SYSTEM

The legal system is based on English common law and Roman-Dutch law with judicial review of legislative acts in High Court and Court of Appeal. Lesotho has not accepted compulsory ICJ jurisdiction.

The judicial system consists of the High Court, the Court of Appeal, subordinate courts, and the Judicial Service Commission (JSC). The members of the High Court are the chief justice, who is appointed by the chief of state, acting on the advice of the prime minister, and an unspecified number of puisne judges appointed by the chief of state, acting on the advice of the JSC. The Court of Appeal, which meets semiannually, is headed by a president, appointed by the chief of state, acting on the advice of the prime minister, and includes an unspecified number of justices of appeal, appointed by the chief of state, acting on the advice of the JSC. Parliament has the power of establishing subordinate courts and courts-martial. The High Court has unlimited original jurisdiction over civil and criminal matters, as well as appellate jurisdiction from subordinate courts.

Subordinate courts, comprising resident magistrate's courts, judicial commissioner's courts, and central and local courts, administer statute laws, while chiefs administer customary and tribal laws. There is no trial by jury. Military courts have jurisdiction only over military cases and their decisions are final.

¹⁷ARMED FORCES

As of 2005, Lesotho's armed forces totaled an estimated 2,000 active personnel, all of which were members of the Army. The ser-

vice also had a 110-member air wing. Equipment included 22 reconnaissance vehicles and 12 artillery pieces. The air wing operated 1 patrol aircraft, 3 transport aircraft, and 4 utility helicopters. The defense budget in 2005 was \$32.3 million.

¹⁸INTERNATIONAL COOPERATION

Lesotho became a member of the United Nations on 17 October 1966 and participates in ECA and several nonregional specialized agencies, such as the FAO, IFC, ULP, IMF, the World Bank, UNESCO, UNHCR, and the WHO. Lesotho is also a member of the Commonwealth of Nations, the ACP Group, the African Development Bank, the African Union, and G-77. The country's close relationship with Southern Africa is a major factor in its economic survival. Lesotho belongs to the Southern African Customs Union (SACU) and the Southern African Development Community (SADC). Lesotho is also part of the Common Monetary Area (CMA) that includes Namibia, Swaziland, and South Africa.

The country is part of the Nonaligned Movement. In environmental cooperation, Lesotho is part of the Basel Convention, the Convention on Biological Diversity, the Kyoto Protocol, the Montréal Protocol, and the UN Conventions on Climate Change and Desertification.

¹⁹ECONOMY

Lesotho is an agricultural country, with modest industrial, tourism, and labor-remittance incomes. Its economic policy is closely tied to that of South Africa and the South African Rand is accepted as legal tender. Remittances from miners employed in South Africa plunged by half between 1990 and 1996. As 35% of male wage earners are employed in South Africa, 54% of households in Lesotho are headed by women. There is an illicit but thriving trade in marijuana grown in Lesotho for sale in South Africa. Land is controlled by the Chiefs of the Kingdom and cannot be privately owned. Textile/garment and agro-industrial enterprises dominate the industrial sector and tend to be state-owned, although privatization has increased. Manufacturing and construction businesses, however, are mostly privately owned.

Future economic growth is tied to the massive Lesotho Highlands Water Project (LHWP) completed in 1998. The project captures, stores, and transfers the headwaters of the Orange River system to industry clustered around Johannesburg, South Africa. Ancillary dams provide electricity.

Civil unrest in 1998 destroyed 80% of the commercial infrastructure in Maseru and two other towns. GDP was down by 3.6% in 1998, but was up to 3.2% in 2001, 3.8% in 2002, 3.3% in 2003, 3.0% in 2004, and down to 0.8% in 2005. Lesotho has a large trade deficit, and is a recipient of aid from the World Bank and Western countries. In 2001, the IMF approved a \$32-million Poverty Reduction and Growth Facility program for Lesotho.

²⁰INCOME

The US Central Intelligence Agency (CIA) reports that in 2005 Lesotho's gross domestic product (GDP) was estimated at \$6.1 billion. The CIA defines GDP as the value of all final goods and services produced within a nation in a given year and computed on the basis of purchasing power parity (PPP) rather than value as measured on the basis of the rate of exchange based on current dollars. The per capita GDP was estimated at \$3,300. The annual

growth rate of GDP was estimated at 2%. The average inflation rate in 2005 was 4.7%. It was estimated that agriculture accounted for 15.4% of GDP, industry 44.2%, and services 40.4%.

According to the World Bank, in 2003 remittances from citizens working abroad totaled \$184 million or about \$103 per capita and accounted for approximately 17.1% of GDP. Foreign aid receipts amounted to \$79 million or about \$44 per capita and accounted for approximately 5.7% of the gross national income (GNI).

The World Bank reports that in 2003 household consumption in Lesotho totaled \$1.09 billion or about \$606 per capita based on a GDP of \$1.1 billion, measured in current dollars rather than PPP. Household consumption includes expenditures of individuals, households, and nongovernmental organizations on goods and services, excluding purchases of dwellings. It was estimated that for the period 1990 to 2003 household consumption grew at an average annual rate of -0.8%. It was estimated that in 1999 about 49% of the population had incomes below the poverty line.

²¹LABOR

The economically active population was estimated at 700,000 in 2002. Approximately 86% of the resident population engages in subsistence farming, and as many as 35% of male wage-earners work in South Africa. In 2002, the unemployment rate was put at 45%.

With the exception of civil servants, workers have the right to unionize, but only about 10% of the workforce are union members. While strikes are technically legal, no legally sanctioned strikes have occurred since independence in 1966. The rights to bargain collectively and organize, while technically legal, are often restricted by the government. There are three small trade union federations: the Lesotho Trade Union Congress, the Lesotho Federation of Democratic Unions, and the Congress of Lesotho Trade Unions; these three organizations seldom cooperate with each other.

While there are restrictions on working hours and practices for children under 14, in practice enforcement of these restrictions is ineffectual. The minimum wage is set by the government and varies from sector to sector. The minimum wage for unskilled labor was \$73 per month in 2002. The law requires a maximum 45-hour workweek with 12 days of paid leave and paid holidays. Minimum occupational safety standards exist but are not effectively enforced.

²²AGRICULTURE

In 2003, 17% of GDP came from agriculture. Crop production in Lesotho is a high-risk, low-yield activity due to poor soil quality and a harsh climate. All land is held in trust for the Basotho nation by the king and may not be alienated. The local chiefs allocate farmland to individuals, and user rights are generally available to married males; nevertheless, one out of seven households is landless. A 1979 act increases security of tenure by recording rights of inheritance and allowing mortgaging and subletting of land. The average landholding per family head is 1.9 hectares (4.7 acres).

Only 11% of Lesotho's land area is arable, but less than 1% has high potential. Most cultivated land is in the western lowlands. The principal food crop is corn. Main agricultural production in 2004 included (in tons) corn, 150,000; sorghum, 46,000; wheat, 51,000; dry beans, 8,000; and vegetables and melons, 18,000. The

country suffered from recurrent drought conditions in the 1980s and early 1990s. Lesotho is a large importer of grains and other foodstuffs.

Lesotho has one of the most advanced soil conservation programs in Africa. Terracing, grass stripping, and the construction of dams and irrigation canals are widely employed to cope with the severe erosion problems.

²³ANIMAL HUSBANDRY

The raising of livestock is the principal economic undertaking in Lesotho. Grazing rights on all noncultivated land are communal, and no limits are placed on the number of livestock permitted to graze an area. Lesotho's main exports are wool and mohair; in general, however, the quality of the livestock is poor and yields are low. In 2005 there were an estimated 850,000 sheep, 650,000 goats, 540,000 head of cattle, 154,000 asses, 100,000 horses, 65,000 hogs, and 1,800,000 chickens.

A number of livestock improvement centers have been established, and Merino rams and Angora bucks have been imported from South Africa for breeding purposes. Cattle, sheep, and goats are exported on the hoof. Hides and skins, usually from animals that have died of starvation or disease or have been slaughtered for human consumption, are also exported.

²⁴FISHING

Fishing has not yet been popularized, although the Malutsenyane River is one of the best natural trout-fishing grounds in Africa. There is virtually no commercial fishing. In 2003, the total catch was 32 tons, including 16 tons of carp.

²⁵FORESTRY

Lesotho is almost devoid of natural woodland. Trees have been planted in conjunction with soil conservation programs. Roundwood production in 2004 was estimated at 2.046 million cu m, all nonconiferous logs for fuel.

²⁶MINING

Lesotho has long been known as a source of diamonds, mostly from alluvial deposits, and was seeing a revival of its diamond mining industry. Geological surveys have revealed a limited variety of other exploitable mineral resources. In 2004, diamond production was estimated at 4,000 carats, up from 2,099 carats in 2003. Artisanal miners also produced small amounts of fire clay, gravel, dimension stone, and crushed rock for domestic consumption. Commercial interest in the mineral resources of Lesotho was limited to diamonds. The Lesotho Geological Survey has identified 33 kimberlite pipes and 140 dikes, of which 24 were diamondiferous.

The economy of landlocked Lesotho was based on subsistence agriculture, livestock, and remittances from migrant Basotho miners employed in South African gold mines. However, the number of migrant miners has fallen from an average of 110,000 in 1994, to 61,400 in 2003, and to 58,000 in 2004. The revival of the diamond industry in Lesotho showed hope for some new opportunities for Basotho mineworkers and for replacing related lost government revenues. Exploration for iron, coal, and uranium continued.

²⁷ENERGY AND POWER

Lesotho, as of 1 January 2005, had no proven reserves of oil, natural gas, or coal, and totally lacked any petroleum refining capacity. It was therefore, completely reliant upon imports to meet its refined oil, natural gas, and coal needs.

In 2004, imports and demand for petroleum products averaged 2,000 barrels per day, each. In 2003, Lesotho had no recorded imports of natural gas or coal.

Lesotho's electric power is entirely hydroelectric, and is produced by the Muela hydroelectric facility, which came online in 1999. Muela is part of a jointly financed project with South Africa called the Lesotho Highlands Water Project. The project called for two 34-km (21-mi) tunnels to transport water from Lesotho's rivers to South Africa, with the first delivery in 1996 and maximum operation by 2020. Plans involved the construction of seven dams, as well as a hydroelectric plant that could meet almost all of Lesotho's power needs. In 1999, the first phase of this plant, the 80 MW Muela facility, came online. As of 1 January 2003, Lesotho's installed generating capacity totaled 0.076 GW. Output in 2003 totaled 0.35 billion kWh, with consumption for that year at 0.36 billion kWh.

²⁸INDUSTRY

Lesotho has a wide variety of light industries, which include, among others, tire retreading, tapestry weaving, diamond processing, and production of textiles, shoes, electric lighting, candles, ceramics, explosives, furniture, and fertilizers. Manufacturing depends largely on agricultural inputs to support milling, canning, leather, and jute industries. In the 1980s, the Lesotho National Development Corporation promoted industrial development in the production of fruits and vegetables, tires, beer and soft drinks, parachutes, steel, and wire. In 1991, Lesotho inaugurated a television assembly plant. As the number of mineworkers has declined steadily over the past several years, a small manufacturing base has developed based on farm products and a rapidly growing apparel-assembly sector. The garment industry has grown significantly, mainly due to Lesotho qualifying for the trade benefits contained in the Africa Growth and Opportunity Act. The economy is still primarily based on subsistence agriculture, especially livestock, although drought has decreased agricultural activity.

In the early 2000s, there was growth in the manufacturing sector of the economy. Industry held a strong average annual growth of 10% between 1988 and 1998, and accounted for 38% of GDP in 2001. The major industrial contributor in 2000 was the Highlands Water Project. Lesotho has no known oil or natural gas reserves. Oil exploration took place in the 1970s, but those efforts were unsuccessful and exploration ceased.

²⁹SCIENCE AND TECHNOLOGY

The Ministry of Agriculture, Cooperatives, and Marketing maintains a research station at Maseru, along with several experimental stations in the field. Lesotho's Geological Survey Department is headquartered in Maseru. The National University of Lesotho, founded in 1966 at Roma, has faculties of science and agricul-

ture. Lesotho Agricultural College, founded in 1955, is located in Maseru

In 1987–97, science and engineering students accounted for 19% of college and university enrollments. In 2002, Lesotho had 42 researchers and 26 technicians per million people that were actively engaged in research and development (R&D).

³⁰DOMESTIC TRADE

Except for the northern regions, where Indians monopolized trading activities, domestic trade was handled by Europeans before independence. The Taiwanese also played a role. Nevertheless, more and more Basotho are currently taking out trading licenses. Traders play a central role in wool and mohair marketing, often acting as wool classers as well. The expertise of the traders varies widely. Some have regular suppliers and customers and maintain high quality, while others are prone to careless handling practices, lowering the market value of wool.

As of 2005, nearly 85% of the workforce was employed in some level of subsistence agriculture. About 35% of male wage earners had jobs in South Africa.

Normal business hours in urban areas are from 8 Am to 1 PM and from 2 to 4:30 PM, Monday through Friday, and from 8 Am to 1 PM on Saturday. Banks are open from 8:30 AM to 1 PM Monday through Friday, and 9:30 to 11 AM on Saturday.

³¹FOREIGN TRADE

Lesotho's chief exports are clothing, shoes, and road vehicles. Manufacturing accounted for 65% of exports in 1996. Other exports include wool and mohair, and food and live animals (7% each). The main imports are food, building materials, vehicles, machinery, medicines, and petroleum products.

Exports grew an average of 18.1% from 1993 through 1996, but declined slightly in 1998. Between 2001 and 2005 exports grew dramatically from \$278.6 million to \$749.9 million, an increase of 169% within a four-year period. Merchandise imports grew by 16.2% in 1992, but then declined by 6.9% in 1993 and fell 7.4% in 1994. Imports picked up again between 1995 and 1997, but declined in 1998. Between 2001 and 2005 imports increased from \$678.6 million to \$1.4 billion, an increase of 103%. In 1996, 66% of exports went to the Southern African Customs Union, 26% to

(In millions of US dollars)					
Country	Exports	Imports	Balance		
World	358.0	799.6	-441.6		
United States	159.2	13.8	145.4		
South Africa	151.6	616.8	-465.2		
Canada	24.8	0.3	24.5		
Other Asia nes	13.7	44.6	-30.9		
Belgium	2.8	1.0	1.8		
France-Monaco	2.8	0.5	2.3		
Italy-San Marino-Holy See	2.8	1.7	1.1		
Ireland	0.1		0.1		

North America, and 4% to the EU. Increasingly, the United States has become a favorite destination for Lesotho's exports. In 2003 Lesotho sent 80.1% of its exports to the United States, while 19.2% went to the countries of the Southern African Customs Union and 0.1% to the European Union (EU). During the same year the Southern African Customs Union provided 86% of Lesotho's imports, Asia, 13.2%, and the EU, 0.1%.

³²BALANCE OF PAYMENTS

Lesotho's chronic balance-of-payments deficit was partially offset by the flow of cash and material goods from Basotho workers in South Africa, but the end of this system in 1999 caused a higher total debt than usual. Revenues from the highlands water project may offset losses.

The European Intelligence Unit reported that in 2005 the purchasing power parity of Lesotho's exports was \$749.9 million while imports totaled \$1380 million resulting in a trade deficit of \$630.1 million.

³³BANKING AND SECURITIES

Lesotho is a member of the Common Monetary Area. The 1974 agreement, which was revised in 1986, provided access to the South African capital market for the Lesotho banking system. Lesotho is responsible for its own monetary policy and controls its own financial institutions, but management of the rand currency and the gold and foreign exchange reserves of the rand area remains the sole responsibility of South Africa. In 1980, the Lesotho Monetary Authority (now the Central Bank of Lesotho) began issuing loti as the national currency, but the South African rand remained legal tender and the loti was pegged at par with the rand.

Demand for credit in the private sector was strong during the 1990s in response to growth in the manufacturing, services, and construction sectors. In contrast, claims on central government were reduced as a result of the IMF-supported Structural Adjust-

(In millions of US dollars)				
Current Account		-118.8		
Balance on goods	-381.2			
Imports	-736.0			
Exports	354.8			
Balance on services	-20.1			
Balance on income	161.4			
Current transfers	121.3			
Capital Account		23.4		
Financial Account		85.7		
Direct investment abroad				
Direct investment in Lesotho	80.8			
Portfolio investment assets				
Portfolio investment liabilities				
Financial derivatives				
Other investment assets	0.7			
Other investment liabilities	4.0			
Net Errors and Omissions		-115.7		
Reserves and Related Items		125.3		
() data not available or not significa	nt.			

ment Program; in fact, the government was a net saver with the domestic banking system in 1992. In the 1990s, interest rates remained positive in real terms and generally slightly higher than in South Africa due to higher margins.

The commercial bank sector is dominated by the government-owned Lesotho Bank and the South African-owned Stambic Bank which acquired Barclays Bank's interest in Lesotho. Lesotho Bank was privatized in 1999. The Lesotho Building Finance Corporation merged with Lesotho Bank in April 1993 to facilitate an increase in the scale of domestic mortgage lending. The Lesotho Agricultural Development Bank (LADB) had served to mobilize rural savings and provide agricultural credit, but it was liquidated in 2000.

The International Monetary Fund reports that in 2001, currency and demand deposits—an aggregate commonly known as M1—were equal to \$150.1 million. In that same year, M2—an aggregate equal to M1 plus savings deposits, small time deposits, and money market mutual funds—was \$231.5 million. The discount rate, the interest rate at which the central bank lends to financial institutions in the short term, was 13%.

No securities exchange was in operation in Lesotho as of 2003.

³⁴INSURANCE

In 1995, there were at least three insurance companies operating in Lesotho. During the 1998 destruction of commercial life, most firms were not covered by insurance, lengthening the rebuilding process.

³⁵PUBLIC FINANCE

Proceeds from membership in a common customs union with South Africa form the majority of government revenue. Lesotho receives aid from myriad sources, including the United States, World Bank, United Kingdom, EU, and Germany.

The US Central Intelligence Agency (CIA) estimated that in 2005 Lesotho's central government took in revenues of approx-

(In millions of maloti, central government figures)				
Revenue and Grants	3,617	100.0%		
Tax revenue	2,887	79.8%		
Social contributions				
Grants	178	4.9%		
Other revenue	552	15.3%		
Expenditures	3,564	100.0%		
General public services				
Defense				
Public order and safety	•••			
Economic affairs	•••			
Environmental protection	•••			
Housing and community amenities	•••			
Health	•••			
Recreational, culture, and religion	•••			
Education	•••			
Social protection				
() data not available or not significant.				

imately \$738.5 million and had expenditures of \$792.1 million. Revenues minus expenditures totaled approximately -\$53.6 million. Total external debt was \$735 million.

The International Monetary Fund (IMF) reported that in 2003, the most recent year for which it had data, central government revenues were M3,617 millionand expenditures were M3,564 million. The value of revenues in US dollars was us\$478 million, based on a principal exchange rate for 2003 of us\$1 = M7.56475 as reported by the IMF.

³⁶TAXATION

In 1960, a review of the tax structure was undertaken with a view toward ending the dual tax system, which made a distinction between Basotho and non-Basotho. It was decided that a basic tax, previously paid only by Basotho, would be paid by all male residents. A graded tax and a scaled income tax, both payable by all persons irrespective of race or sex, were subsequently imposed. The maximum tax rate for individuals is 35%, and corporations are taxed at a flat rate of 35%. Manufacturing companies are subject to a reduced 15% rate. A 25% withholding tax is paid on dividends, interest and royalties. However, manufacturing companies pay a 15% withholding rate on dividends and royalties. Lesotho has a value-added tax (VAT) system with a standard rate of 14%. However, the VAT for liquor is 15%, while electricity and telecommunications are subject to a 5% VAT.

³⁷CUSTOMS AND DUTIES

Customs and duties constitute the predominant source of ordinary revenue. Lesotho, together with Swaziland, Botswana, and Namibia, is a member of a customs union with South Africa; consequently, no tariffs exist on most goods moving among them. South Africa levies and collects the bulk of the customs, sales, and excise duties for the five countries, paying a share determined by an established formula of total customs collections to the other four. Imports from outside the customs union, regardless of ultimate destination, are subject to the same tariff rates.

38 FOREIGN INVESTMENT

The government actively encourages foreign investment, particularly investment in manufacturing plants and agricultural projects. The Lesotho National Development Corp. promotes industrial estates, with such attractions as a 15-year discretionary tax holiday or accelerated depreciation allowances, plus LNDC capital participation of up to 25%.

Annual foreign direct investment (FDI) inflow into Lesotho was \$269 million in 1997, but declined steadily for the rest of the decade, amounting to \$119 million in 2000. For the period 1997 to 2000, net FDI equaled over one-fifth (21.8%) of its GDP, the highest such ratio in the world. Most FDI is concentrated in textiles, garments, and light manufacture.

³⁹ECONOMIC DEVELOPMENT

The Lesotho government's development objectives are based on a food-security policy approach, built around small-scale irrigated agriculture projects and improved rural water supplies. Donors supported the fourth five-year plan (1988–91) with pledges of \$390 million. Lesotho receives development assistance from the United States, United Kingdom, Germany, South Africa, Canada,

Taiwan, the European Union, the World Bank, and various United Nations agencies.

In 2001, Lesotho negotiated a three-year \$35 million Poverty Reduction and Growth Facility (PRGF) Arrangement with the International Monetary Fund (IMF). Unemployment, poverty, and the HIV/AIDS pandemic are challenges facing further economic development. The sale of the state telecommunications company in 2001 stood as evidence of Lesotho's continuing privatization program. The government in 2003 was committed to public sector reform and market-friendly policies, as illustrated by its support for the Lesotho Public Sector Improvement and Reform Project.

A review of Lesotho's economic performance in 2005 by the IMF welcomed the marked improvement seen across a range of macroeconomic indicators in recent years, noting in particular the lower fiscal deficits and improved balance-of-payments position. It also welcomed the government's commitment to increasing institutional capacity in order to better implement and monitor public spending programs, which will now be formulated in the context of a poverty reduction strategy. However, the IMF indicated that there was room for improvements in the economic policies in order for Lesotho to enhance labor skills, clear bottlenecks in infrastructure and public-sector delivery, and remove legal and administrative impediments to investment.

⁴⁰SOCIAL DEVELOPMENT

In the past, many social welfare programs were organized on the local level or by missions. But the need for concerted action to alleviate hardships brought about by the severe droughts led to the creation in 1965 of a Social Welfare Department under the Ministry of Health (later the Ministry of Health and Social Welfare). Community development teams stimulate local initiative by conducting courses and forming voluntary community development committees. The Homemakers' Association, an organization long active in social welfare, has given family-management courses in remote areas under a grant from the Oxford Committee for Famine Relief (Oxfam).

The roles of women are limited by law and by tradition. Married women are considered legal minors under customary law. They are unable to sign any contract and have no legal standing in a court of law. Domestic violence is also a widespread problem although it is considered unacceptable behavior. The government has pledged to improve the rights of women. Limited resources limit the ability of government to implement child welfare programs.

Some human rights violations were reported, including excessive use of force by police, long pretrial delays, and poor prison conditions. Crime is a serious problem in Lesotho.

⁴¹HEALTH

Lesotho's major health problems, such as pellagra and kwashior-kor, stem from poor nutrition and inadequate hygiene. It was estimated that 44% of children under five years of age were considered malnourished. Famines have resulted from periodic droughts. Approximately 91% of the population had access to safe drinking water and 92% had adequate sanitation.

Tuberculosis and venereal diseases are also serious problems. Children up to one year old were vaccinated at the following rates: tuberculosis, 55%; diphtheria, pertussis, and tetanus, 58%; polio, 66%; and measles, 82%. Rates for DPT and measles were, respectively, 85% and 77%. About 43% of children suffered from goiter.

The government of Lesotho is working to rehabilitate two hospitals and is making an overall effort to strengthen health care services. In 2004, there were 5 physicians, 1 pharmacist, and 60 nurses per 100,000 people. Approximately 80% of the population had access to health care services.

As of 2002, the crude birth rate and overall mortality rate were estimated at, respectively, 30.7 and 16.8 per 1,000 people. The infant mortality rate per 1,000 live births was 88.75 in 2005. The total fertility rate has steadily declined to 4.4 children per woman. Of married women aged 15–49, contraceptives were used by 23%. Estimated life expectancy in 2006 was 34.47 years, the third shortest in the world.

The AIDS crisis in Lesotho is severe. The HIV/AIDS prevalence was 28.90 per 100 adults in 2003, the third highest in the world. As of 2004, there were approximately 320,000 people living with HIV/AIDS in the country. There were an estimated 29,000 deaths from AIDS in 2003.

⁴²HOUSING

The Lesotho Housing and Land Development Corp. builds new housing for sale and rent, and a government-supported development program is building low-cost housing. The government has also begun to encourage private investment and ownership of housing through privatization of banking and legal reforms, the latter of which include the Law Reform Commission and the Land Policy Review Commission, which have been working on legislation to allow women equal rights in access to credit and land ownership.

⁴³EDUCATION

A by-product of the long history of missionary activity in Lesotho was the relatively comprehensive development of education. Education is compulsory between the ages of 6 and 13. Primary school covers 7 years of study, followed by 3 years of junior secondary school, and 2 years of high school. Students may choose to attend craft schools after primary school instead of junior high. Those who complete junior high may opt for a two-year trade school instead of senior high. The languages of instruction are Sesotho and English. From the fifth year of primary school onwards, all instruction is conducted in English. The academic year runs from August to May.

In 2001, about 21% of children between the ages of three and five were enrolled in some type of preschool program. Primary school enrollment in 2003 was estimated at about 86% of age-eligible students. The same year, secondary school enrollment was about 22% of age-eligible students; 18% for boys and 27% for girls. It is estimated that about 67% of all students complete their primary education. The student-to-teacher ratio for primary school was at about 47:1 in 2003.

The University of Lesotho, Botswana, and Swaziland (formerly known as Pius XII College), founded in 1964 at Roma, was unilaterally dissolved in October 1975 by Prime Minister Leabua Jonathan, who then renamed it the National University of Lesotho.

Lesotho Agricultural College, at Maseru, was founded in 1955. In 2003, about 3% of the tertiary age population were enrolled in some type of higher education program. The adult literacy rate for 2004 was estimated at about 81.4%, with 73.7% for men and 90.3% for women.

As of 2003, public expenditure on education was estimated at 8.9% of GDP, or 18.5% of total government expenditures.

⁴⁴LIBRARIES AND MUSEUMS

The Government Archive in Maseru has records dating from 1869. The Lesotho National Library, also in the capital, holds 88,000 volumes. The Thomas Mofolo Library at the National University of Lesotho is the largest library in the country with more than 170,000 books. The British Council maintains a library in Maseru, with 6,270 volumes and there is a library of 10,000 volumes at the Lesotho Agricultural College. The National Teachers Training College in Maseru also has a notable library. The Lesotho National Library Service, founded in 1976, sponsors three public library branches: Leribe, Mafeteng, and Mokhotlong. The Lesotho Library Association was founded in 1978. The Lesotho National Museum, at Maseru, has collections on archaeology, ethnography, and geology. The Morija Museum has collections in the same fields.

⁴⁵MEDIA

The government operates postal and telephone services; the exchange at Maseru has been automatic since 1963. An earth-satellite station was opened in 1986. In 2003, there were an estimated 13 mainline telephones for every 1,000 people; about 21,000 people were on a waiting list for telephone service installation. The same year, there were approximately 42 mobile phones in use for every 1,000 people.

Government-owned Radio Lesotho broadcasts in English and Sesotho; it is the only station with a national range. There were seven privately owned radio stations in the country in 2005. The government-owned Lesotho Television is the only television station in the country. In 2003, there were an estimated 61 radios and 35 television sets for every 1,000 people. The same year, 10 of every 1,000 people had access to the Internet.

Mphatlalatsane is a daily Sesotho newspaper published in Maseru, with a 2002 circulation of 4,000. The Moeletsi oa Basotho is a weekly published by the Roman Catholic Church with a circulation of 20,000. The Lesotho Evangelical Church also publishes a newspaper, Leselinyana le Lesotho (The Light of Lesotho), which comes out every other week with a circulation of 15,000. Other newspapers, with their 2002 circulations, include Lentsoe la Basotho (14,000) and Lesotho Today (7,000), both weeklies published by the Department of Information; Mohlanka (6,000); Moafrika (3,500); Makatolle (2,000); and the English weekly, The Mirror (4,000).

The Constitution provides freedom of speech and the press, and the government is said to respect these rights in practice.

⁴⁶ORGANIZATIONS

Cooperative unions that are partly government-financed and government-sponsored, consumer cooperatives, artisan cooperatives, and the Progressive Farmers play an important part in economic and social development. There are also more than 100 active agricultural marketing and credit societies.

National youth organizations include the Association of Youth Cultural Clubs, Lesotho Scouts Association, Lesotho Work Camps Association, YMCA/YWCA, Lesotho Youth Federation, and the Student Representative Council of Lesotho. There are several sports organizations and clubs throughout the country, including branches of the Special Olympics. The Lesotho National Council of Women offers programs and activities to support and promote the development of women.

Volunteer service organizations, such as the Lions Clubs International, are present. The Red Cross, Caritas, the Society of St. Vincent de Paul, and Habitat for Humanity are active in the country.

⁴⁷TOURISM, TRAVEL, AND RECREATION

The Lesotho National Tourist Board promotes tourism, which is increasing but still underdeveloped.

Permanent tourist camps are established in remote scenic areas for pony-trekking parties. The first such camp, consisting of bath and kitchen-equipped grass huts, was built at Marakabeis, near the end of the Mountain Road. Although lacking in game, Lesotho has spectacular natural attractions in its mountains and in Malutsenyane Falls, as well as excellent trout-fishing grounds. The rock paintings near Teyateyaneng are also a potentially important tourist site. The country's first national park, Sehlabathebe Mountain National Park, was established in 1970 in the Qacha's Nek District. There is a gambling casino in Maseru, along with mountain resorts and lodges.

Visas are not required for stays of up to 30 days, but a valid passport, proof of sufficient funds, and onward/return ticket are necessary. Vaccination against yellow fever is highly recommended and sometimes required. In 2003, there were 360,955 foreign visitors who arrived in Lesotho. Of the visitors, 230,946 came from South Africa.

In 2005, the US Department of State estimated the daily expenses for travel in Maseru at \$181; in other areas, \$84.

⁴⁸FAMOUS BASOTHO

Moshoeshoe (or Moshesh, 1786–1870), a chief of the Bakoena tribe in what was then northern Basutoland, is acclaimed as the founder of the Basotho nation. Moshoeshoe II (1938–96) served as king of Lesotho from October 1966 until January 1996, when he was killed in an automobile accident. Crown Prince Letsie David Mohato (b.1963), who had served as king during his father's 1989–94 exile, returned to the throne in February 1996 as King Letsie III. Chief Leabua Jonathan (1914–87), prime minister of

Lesotho from its inception until 1986, was a leader in the drive for independence.

⁴⁹DEPENDENCIES

Lesotho has no territories or colonies.

⁵⁰BIBLIOGRAPHY

D and B's Export Guide to Lesotho. Parsippany, N.J.: Dun and Bradstreet, 1999.

Eldredge, Elizabeth A. A South African Kingdom: The Pursuit of Security in Nineteenth-century Lesotho. New York: Cambridge University Press, 1993.

Lundahl, Mats. *In the Shadow of South Africa: Lesotho's Economic Future*. Burlington, Vermont: Ashgate, 2003.

Machobane, L. B. B. J. Government and Change in Lesotho, 1800–1966: A Study of Political Institutions. New York: St. Martin's, 1990.

McElrath, Karen (ed.). *HIV and AIDS: A Global View.* Westport, Conn.: Greenwood Press, 2002.

Murray, Jon. *South Africa, Lesotho and Swaziland*. London, Eng.: Lonely Planet Publications, 2000.

Rosenberg, Scott, Richard F. Weisenfelder, and Michelle Frisbie-Fulton. *Historical Dictionary of Lesotho*. Lanham, Md.: Scarecrow, 2003.

Zeilig, Leo and David Seddon. *A Political and Economic Dictionary of Africa*. Philadelphia: Routledge/Taylor and Francis, 2005.



LIBERIA

Republic of Liberia



CAPITAL: Monrovia

FLAG: The national flag, dating from 1847, consists of 11 horizontal stripes, alternately red (6) and white (5), with a single five-pointed white star on a square blue field 5 stripes deep in the upper left corner.

ANTHEM: All Hail, Liberia, Hail.

MONETARY UNIT: The Liberian dollar (L\$) of 100 cents was linked to the US dollar until January 1998, when it switched to a floating market determined rate. There are no Liberian notes. US notes in the denominations of 5, 10, 20, 50, and 100 dollars are in circulation and are legal tender. Both US and Liberian coins of 1, 5, 10, 25, and 50 cents, and 1 dollar are in circulation; as of 1982, a \$5 Liberian coin was issued. L1 = \$0.01821 (or \$1 = L54.906) as of 2004.

WEIGHTS AND MEASURES: US and UK weights and measures are used.

HOLIDAYS: New Year's Day, 1 January; Armed Forces Day, 11 February; Decoration Day, 2nd Wednesday in March; Birthday of J. J. Roberts (first president), 15 March; Fast and Prayer Day, 2nd Friday in April; National Redemption Day, 12 April; Unification Day, 14 May; Independence Day, 26 July; Flag Day, 24 August; Thanksgiving Day, 1st Thursday in November; Anniversary of 1985 Coup Attempt, 12 November; President Tubman's Birthday, 29 November; Christmas, 25 December. Good Friday and Easter Monday are movable religious holidays.

TIME: GMT.

¹LOCATION, SIZE, AND EXTENT

Located on the west coast of Africa, Liberia has an area of about 111,370 sq km (43,000 sq mi), with a length of 548 km (341 mi) ESE-WNW and a width of 274 km (170 mi) NNE-SSW. Comparatively, the area occupied by Liberia is slightly larger than the state of Tennessee. On the N it is bounded by Guinea, on the E by Côte d'Ivoire, on the s and SW by the Atlantic Ocean, and on the NW by Sierra Leone, with a total land boundary length of 1,585 km (985 mi) and a coastline of 579 km (360 mi).

Liberia's capital city, Monrovia, is located on the Atlantic coast.

²TOPOGRAPHY

There are three distinct belts lying parallel to the coast. The low coastal belt is about 40 km (25 mi) wide, with tidal creeks, shallow lagoons, and mangrove marshes. The land then rises to rolling hills, with elevations of 60–150 m (200–500 ft). The third belt, comprising the bulk of Liberia, is marked by abrupt changes of elevation in a series of low mountains and plateaus, less densely forested than the hilly region. The Nimba Mountains are near the Guinea frontier. The Wologizi Mountains reach a maximum of about 1,380 m (4,528 ft) with Mt. Wutuvi, the nation's highest point. Of the six principal rivers, all of which are at right angles to the coast and flow into the Atlantic Ocean, only the Farmington is of much commercial importance. Sandbars obstruct the mouths of all rivers, making entrance hazardous, and upstream there are rocky rapids.

³CLIMATE

The climate is tropical and humid, with little change in temperature throughout the year. The mean is 27°C (81°F), with temperatures rarely exceeding 36°C (97°F) or falling below 20°C (68°F). On the coast the heat is tempered by an almost constant breeze. Yearly rainfall is as high as 510 cm (200 in) on the coast, decreasing to about 200 cm (80 in) in areas farthest inland. There are distinct wet and dry seasons, most of the rainfall occurring between late April and mid-November. Average relative humidity in the coastal area is about 82% during the rainy season and 78% in the dry, but it may drop to 50% or lower between December and March, when the dust-laden harmattan blows from the Sahara.

⁴FLORA AND FAUNA

Liberia, together with adjoining Sierra Leone and Côte d'Ivoire, includes the greatest of Africa's evergreen forests. There are about 235 species of trees; 90 varieties are present in potentially marketable quantities, including mahogany and ironwood. The bombex (cotton tree), the oil palm, and the kola tree are common. The wild rubber tree (Funtumia elastica) is indigenous, but the cultivated Hevea brasiliensis is the source of Liberia's commercial rubber. A variety of coffee peculiar to Liberia, Coffea liberica, was formerly common but has given way to the preferred Coffea robusta. Fruit trees include citrus varieties, the alligator apple, papaya, mango,

and avocado. Pineapples grow wild. Among the cultivated plants are cassava, cotton, cacao, indigo, and upland rice.

Elephant and buffalo, once common in Liberia, have largely disappeared, but several species of antelope are found in the interior; two of these, the white-shouldered duiker and the zebra antelope, are peculiar to Liberia. A lemur called Bosman's potto and several species of monkey, including the long-haired and the Diana, are found in the forests. Wild pigs and porcupines exist in sparsely settled areas, and several members of the leopard group are also found. Most of the 15 species of snakes are venomous. Termites build lofty nests throughout the country. In some areas the tsetse fly is found, and driver ants and mosquitoes are common. Several varieties of snail act as hosts in the propagation of certain enteric diseases. Among the birds are the hornbill, wild guinea fowl, cattle egret (cowbird), flamingo, woodpecker, and weaver. As of 2002, there were at least 193 species of mammals, 146 species of birds, and over 2,200 species of plants throughout the country.

⁵ENVIRONMENT

The nation lacks regulatory agencies to supervise the preservation of the environment. As the 1980s began, Liberia was one of the last West African countries with significant primary forest reserves, but recent estimates suggest that deforestation continues at a rate of about 2% per year. Commercial logging, firewood cutting, and a government land-clearing program all threaten primary forestland. Forests currently account for less than 40% of Liberia's land. By the mid-1980s, the country had lost over 70% of its mangrove swamps. Hunting and loss of habitat have decimated wildlife along the coastal plain, and there are no longer any large herds of big game in the interior.

The water supply is usually limited to open sources such as streams, swamps, and shallow, uncovered wells; the result, especially during the rainy season, is that insects and parasites thrive, creating a major health hazard. Safe drinking water is available to 72% of Liberia's urban dwellers and 52% of its rural population. The Mano and St. John rivers are becoming increasingly polluted from the dumping of iron ore tailings, and the coastal waters from oil residue and the dumping of untreated sewage and waste water.

According to a 2006 report issued by the International Union for Conservation of Nature and Natural Resources (IUCN), the number of threatened species included 20 types of mammals, 11 species of birds, 2 types of reptiles, 4 species of amphibians, 29 species of fish, 16 types of mollusks, 11 species of other invertebrates, and 103 species of plants. The Jentink's duiker, the whitebreasted guinea fowl, Pel's flying squirrel, the green turtle, and the Liberian mongoose are threatened species in Liberia.

⁶POPULATION

The population of Liberia in 2005 was estimated by the United Nations (UN) at 3,283,000, which placed it at number 129 in population among the 193 nations of the world. In 2005, approximately 2% of the population was over 65 years of age, with another 46% of the population under 15 years of age. There were 100 males for every 100 females in the country. According to the UN, the annual population rate of change for 2005–2010 was expected to be 2.9%, a rate the government viewed as too high. Political instability in the country has undermined the effectiveness of government re-

productive health programs. The projected population for the year 2025 was 5,800,000. The population density was 29 per sq km (76 per sq mi).

The population consists of indigenous Africans and descendants of American black settlers (also known as Liberico-Americans or Amerafricans), in the ratio of at least 30 to 1.

The UN estimated that 45% of the population lived in urban areas in 2005, and that urban areas were growing at an annual rate of 3.97%. The capital city, Monrovia, had a population of 572,000 in that year. More than one-third of the population lives within an 80-km (50-mi) radius of Monrovia. After Monrovia, Buchanan, Harper, and Greenville are the largest port cities; Gbarnga, Kakata, Sanniquellie, Zorzor, and Ghanpa are major interior towns.

The prevalence of HIV/AIDS has had a significant impact on the population of Liberia. The UN estimated that 6.5% of adults between the ages of 15–49 were living with HIV/AIDS in 2001. The AIDS epidemic causes higher death and infant mortality rates, and lowers life expectancy.

⁷MIGRATION

The Liberian civil war caused a great amount of migration in the early 1990s. In May 1997, there were still 210,000 refugees in Côte d'Ivoire, 420,000 in Guinea, 17,000 in Ghana, 14,000 in Sierra Leone, and 6,000 in Nigeria. Since the beginning of 1997, the situation in Liberia has improved as the warring factions have been disarmed. Repatriation is only possible after the rainy season ends in October and the roads become passable again; however, between 1997 and 1999, as many as 120,000 refugees were repatriated back to Liberia. Insurgencies that struck Lofa County in April and August 1999 caused major setbacks for the programs of the United Nations High Commissioner for Refugees (UNHCR), as Lofa has been the single-largest county of return for Liberian refugees, mainly from Guinea.

As of 1999, Liberia was host to 90,000 refugees from Sierra Leone. In that year all Liberian refugees who had fled were presumed to have returned to their homeland. In March 2003, armed conflict between the government and two rebel groups spread to nine of Liberia's fifteen counties. A ceasefire agreement was broken soon after signing. The end of the 14-year civil war that killed a quarter of a million people, uprooted almost a third of the population, and left the country's infrastructure in ruins did not occur until 2005. A 15,000-strong UN peacekeeping force restored security to the country and disarmed and demobilized over 100,000 former fighters, allowing presidential elections to be held in November 2005.

According to UNHCR, by the end of 2004 there was an internally displaced population of 498,566 in Liberia. In addition, there were 56,872 returned refugees. In 2004 Liberia had 15,172 refugees from other countries (mainly from Côte d'Ivoire) and 5 asylum seekers. In that same year, Liberia ranked eighth-highest for the origin of refugees, with 335,500 by year end in Guinea, Sierra Leone, Côte d'Ivoire, Ghana, and the United States. In that same year over 5,000 Liberians sought asylum in Ghana, Guinea, Italy, Germany and France.

Net migration rates have vacillated widely. In 2005, the net migration rate was an estimated zero migrants per 1,000 population, compared to 36.5 migrants per 1,000 population in 2000. These

were significant changes from 1990, when the net migration rate stood at -27.0 per 1,000 population.

⁸ETHNIC GROUPS

Indigenous African tribes constitute 95% of the population. Besides the descendants of the early settlers, Liberia is peopled by about 28 ethnic groups, each with its own language. They are believed to have migrated from the north and east between the 12th and 16th centuries AD, bringing with them elements of Egyptian and Arabian culture, such as the spinning and weaving of cotton and the smelting of iron. Linguistically, the tribes may be divided into three main groups: the Mande people in the north and far west, the Kru tribes (including the Krahn) in the east and southeast, and the Mel in the northwest. The largest groups are the Kpellé, Bassa, Gio, Kru, Grebo, Mano, Krahn, Gola, Gbandi, Loma, Kissi, Vai, and Bella. About 2.5% of the population is Americo-Liberian, descendants of immigrants from the United States who had been slaves. There are also two tribes not strictly Liberian: the Mandingo, who are itinerant Muslim traders, and the Fanti fishermen, who come from Ghana and stay a few years at a time in Liberia.

Because of intermarriage and an aggressive national unification program, tribal divisions are rapidly becoming less distinct, especially around the capital. Nevertheless, there is a strong tendency among the indigenous people to preserve their tribal identities.

Of the non-African resident population, the biggest component consists of Lebanese and Syrians.

⁹LANGUAGES

English is the official language, but only a minority of the people (about 20%) can speak or write it. The tribal people use their own languages, of which there are about 20. Of these, Vai, Bassa, and Loma can be written and are being used in correspondence by these tribes. The international phonetic alphabet, introduced by missionaries, has facilitated the use of many of the other tribal languages for correspondence and publication of local newsletters.

¹⁰RELIGIONS

The early settlers, freed American slaves, brought with them the culture and religion of the US deep South of the slavery era. Their descendants are generally adherents of Protestant denominations. It is estimated that about 40% of the population practice Christianity exclusively or in combination with traditional indigenous religions. Christian denominations include Lutheran, Baptist, Episcopalian, Presbyterian, Roman Catholic, United Methodist, African Methodist Episcopal (AME), AME Zionist, and several Pentecostal churches. About 20% of the population practice Islam. Mandingo traders, who live mainly in the northern and eastern counties, have made many Muslim converts and Egyptian and Pakistani Muslim missionaries have been active since 1956. About 40% of the population practice traditional indigenous religions exclusively. Veneration of ancestors forms the core of most Liberian traditional religion. There is also a small Baha'i community.

Though the law prohibits religious discrimination, there have been reports of violence and discrimination against Muslims and Islamic leaders complain of both social and political discrimination. Certain Christian holidays are celebrated as national holidays. The Inter-Religious Council of Liberia is a well-known na-



LOCATION: 4°20′ to 8°33′ n; 7°22′ to 11°30′ w. BOUNDARY LENGTHS: Guinea, 563 kilometers (350 miles); Côte d'Ivoire, 716 kilometers (445 miles); Atlantic coastline, 538 kilometers (334 miles); Sierra Leone, 306 kilometers (190 miles).

TERRITORIAL SEA LIMIT: 200 miles.

tional group that seeks mutual understanding between faiths and also promotes peace between the Liberians United for Reconciliation and Democracy (LURD) and the Movement for Democracy in Liberia (MODEL).

¹¹TRANSPORTATION

In 2002 there were an estimated 10,600 km (6,586 mi) of public roads, of which only about 657 km (408 mi) were paved. Private roads built by rubber and lumber companies were mostly laterite-surfaced roads. Important paved roads connect Monrovia to the interior as far as the Guinea, Sierra Leone, and Côte d'Ivoire borders. There is major deterioration reported on all highways due to lack of maintenance since the civil war began. In 2003, there were 12,000 registered passenger autos, and 35,950 commercial vehi-

cles. Except for short-line buses, virtually all of Liberia's common carriers are taxicabs.

Railroad lines in Liberia, as of 2004, consisted of 490 km (304 mi) of standard and narrow gauge railways, of which the bulk (345 km/215 mi) were standard gauge lines. Of Liberia's three railways, all were owned by foreign steel and financial interests in conjunction with the Liberian Government, and used for the transportation of iron ore from mines to the ports of Buchanan and Monrovia. One of these, the Lamco Railroad, closed in 1989 after iron ore production ceased. The other two were shut down by the civil war. Large sections of the rail lines have been dismantled, and an estimated 60 km (37 mi) was exported for scrap.

The Free Port of Monrovia, opened in 1948, underwent substantial improvements during the late 1960s, so that ships with a draft up to 14 m (45 ft) can now be handled. A port used primarily for iron ore export was opened at Buchanan in 1963. These two deepwater ports handle over 98% of all cargo. Smaller ports, located at Greenville and Harper, handle mainly log exports. Many foreign-owned ships are registered in Liberia because of low fees and lenient labor laws. Liberia's registered merchant fleet in 2005 totaled 1,465 vessels (1,000 GRT or over) with 50,555,752 GRT.

Robertsfield, 58 km (36 mi) from Monrovia, is the site of the sole international airport. In 2004, there were an estimated 53 airports, of which only 2 had paved runways as of 2005. Medium-sized jets and small aircraft, including those of Air Liberia, provide service from Spriggs Payne Airport on the outskirts of Monrovia to destinations within Liberia.

¹²HISTORY

It is believed that many of the peoples of Liberia migrated there from the north and east between the 12th and 16th centuries AD. Portuguese explorers first visited the coast in 1461, and Europeans traded with coastal tribes during the next three centuries. Modern Liberia was founded in 1822 by freed slaves from the United States. They were sent to Africa under the auspices of the American Colonization Society, a private organization whose purpose was "to promote and execute a plan for colonizing in Africa, with their own consent, the free people of color residing in the United States." The first settlement was on Providence Island near where the present capital city, Monrovia, is located. Although the Society, with the help of the United States government under President James Monroe (after whom Monrovia is named), had arranged with local chiefs for a settlement, the colonists were attacked by indigenous peoples, disease, and barely maintained their foothold.

The first governors of the settlement were agents appointed by the Colonization Society, but in 1847 Americo-Liberians established the Republic of Liberia under a constitution modeled after that of the United States. The state seal shows a ship at anchor in a tropical harbor, and bears the inscription, "The Love of Liberty Brought Us Here." Thus began over a 130 years of Americo-Liberian domination over the 16 indigenous ethnic groups within Liberia's borders.

Emigration to Liberia continued until the close of the US Civil War, during which about 14,000 settlers went to Liberia under the auspices of the Society, and some 5,700 captives, liberated from slave ships on the high seas by the US Navy, were sent by the US government.

Although the United States refused to extend diplomatic recognition to independent Liberia until the civil war, several European governments did, including Britain and France. However, as the scramble for Africa reached its feverish pitch, Liberia's "century of survival" began. Neighboring British and French colonial powers, on one pretext or another, and by force of arms, encroached upon the infant republic. During the last quarter of the 19th century, Liberia lost considerable resource-rich territory to adjoining British and French colonies. Pressure on Liberia's borders continued well into the 20th century.

Added to these dangers was Liberia's precarious economic position. In the 1870s, Liberia contracted for a \$500,000 loan from European sources. Because of increasing world competition from Brazilian coffee, European sugar beets, and steamers, Liberia was unable to generate sufficient export revenue, and defaulted on this loan. Recession forced Liberia into a series of ever larger loans. Liberians were further compelled to allow collection of customs revenues by Europeans and Americans. Eventually, Liberia was able to secure a \$5-million loan from a US firm, the Firestone Tire and Rubber Co., which set up rubber plantations in the country in 1926. The depression of the 1930s brought Liberia to the verge of bankruptcy, and government revenues fell in 1933 to a low of \$321,000.

In the early 1930s, Liberia's political sovereignty was also severely threatened. Accusations had begun to circulate internationally that Liberian laborers, with the complicity of high government officials, were being recruited for shipment to the Spanish island of Fernando Póo (now Bioko, in Equatorial Guinea) under conditions that resembled slave trading. A commission of inquiry, set up by the League of Nations at the request of Liberia's President Charles D. B. King, found some basis for the charges and implicated the vice president, who was forced to resign. President King also resigned.

Exportation of rubber from the new Firestone plantations began in 1934. The establishment of a US air base in Liberia during World War II and the building of an artificial harbor at Monrovia further stimulated the country's development. William V. S. Tubman, elected president in 1944 and reelected for five additional terms, sought to unify the country by attempting to bridge the wide economic, political, and social gaps between the descendants of the original American ex-slaves and the tribal peoples of the interior. President Tubman, affectionately called "Uncle Shad," died at the age of 74, after 27 years in office. He was known as the "Maker of Modern Liberia" for his open door policy of unrestricted foreign investment and his Unification Policy.

Upon his death in 1971, Vice-President William R. Tolbert, Jr. assumed the reigns of power. Tolbert was nominated by the True Whigs, Liberia's only legal political party, and, having been elected without opposition in October 1975, was inaugurated for an eight-year term in January 1976. Unfortunately, Tolbert's term coincided with a deep economic depression, which sparked Liberia's colonial revolution. The Progressive Alliance of Liberia (PAL) organized a protest against proposed increases in the price of rice. The meeting turned violent resulting in looting. Tolbert was forced to subsidize rice to restore order, a sign that the True Whig government was coming to an end.

Doe Takes Power

On 12 April 1980 army enlisted men staged a coup. Tolbert and at least 26 supporters were killed in the fighting. Thirteen officials were publicly executed 10 days later. The People's Redemption Council (PRC) led by Sgt. Samuel K. Doe, a Krahn tribesman, became head of state. Doe suspended the constitution, but a return to civilian rule was promised for 1985. Despite two coups attempts in 1981, the government declared an amnesty for all political prisoners and exiles. Forty political prisoners were released in September of that year, and another 20 were released in December. A draft constitution providing for a multiparty republic was issued in 1983 and approved by referendum in 1984.

In the elections of 15 October 1985, nine political parties sought to challenge Doe's National Democratic Party of Liberia (NDPL), but only three were allowed to take part. Doe was elected with 51% of the vote, and the NDPL won 21 of the 26 Senate seats and 51 of the 64 seats in the House of Representatives. Foreign observers declared the elections fraudulent, and most of the elected opposition candidates refused to take their seats.

In November 1985, military leader Thomas Quiwonkpa and an estimated 500 to 600 people died in an unsuccessful coup attempt—the seventh since Doe took power. Krahn troops retaliated, killing thousands of Gio, considered supporters of the coup leaders. In late December 1989, a small group of insurgents calling themselves the National Patriotic Front of Liberia (NPFL) led by Charles Taylor invaded Liberia. The rebel invasion soon pitted ethnic Krahn sympathetic to the regime against those victimized by it, Gio and Mano. Thousands of civilians were massacred on both sides. Hundreds of thousands fled their homes.

By June 1990, Taylor's forces laid siege to Monrovia. A third force led by Prince Yormie Johnson, split from the NPFL. Johnson quickly controlled parts of Monrovia prompting evacuation of foreign nationals and diplomats by the US Navy in August. To restore order, the Economic Community of West Africa (ECOWAS) created the Economic Community Monitoring Group (ECOMOG) comprising some 4,000 troops from Nigeria, Ghana, Sierra Leone, The Gambia, and Guinea.

ECOWAS invited the principal Liberian players to meet in Banjul, Gambia to form a government of national unity. Exiled members of Liberia's leading political parties and associations elected Dr. Amos Sawyer, leader of the LPP to head an interim government of national unity (IGNU). Bishop Ronald Diggs of the Liberian Council of Churches became vice president. However, Taylor's NPFL refused to attend the conference, and the AFL, which formerly supported Doe, and the INPFL allied themselves against Taylor. Within days clashes erupted.

On 9 September 1990, Johnson's forces captured Doe at the port. His torture and execution were videotaped by his captors. ECO-MOG was reinforced in order to protect the interim government headed by Dr. Sawyer. Sawyer was able to establish his authority over most of Monrovia, but the rest of Liberia was in the hands of various factions of the NPFL or of local gangs.

Repeated attempts to get Taylor and Johnson to cooperate with Sawyer proved fruitless. The war spilled into Sierra Leone, further complicating peacemaking and peacekeeping efforts. In April 1996, violence escalated in Monrovia. Roving gangs of heavily armed, leaderless teenagers recklessly sprayed the city with ma-

chine-gun fire and grenade launchers. More than 3,000 people were killed in the next two months and nearly every building in the capital suffered damage. Looters targeted international relief organizations for their radios, medicines, and cars.

On 8 May 1996, after more than 150,000 deaths and 13 peace accords, Liberia's four principal militias approved a peace plan that required an immediate halt to fighting, the removal of weapons and ammunition from the capital city of Monrovia, and the return of about \$20 million worth of vehicles and equipment stolen from international relief organizations. Additional troops from Ghana, Mali, Côte d'Ivoire, Niger, Burkina Faso, and Benin were brought in to enforce the peace accords, bringing the total number of foreign peacekeeping troops to 13,000. Meanwhile, it was apparent that disagreements over establishing an electoral commission and other difficulties in preparations would delay the proposed elections.

On 19 July 1997 some 500 international observers, including former US president Jimmy Carter, monitored the elections. They reported peaceful, mostly free and fair elections, although runners-up Johnson-Sirleaf and Kromah complained of irregularities. The official results gave Taylor the victory with 75.3% of the vote, while Johnson-Sirleaf obtained 9.6%. Taylor's National Patriotic Party (NPP) took 49 House seats and 21 seats in the Senate (out of 64 and 26 total seats respectively). On 2 August Taylor was inaugurated. He appointed a cabinet with some members of the transitional administration, and he established a nine-member national security council to maintain civil order.

Although insecurity prevailed in parts of Liberia, especially Lofa County, the last ECOMOG troops began leaving the country in October 1999. In July 1999, Taylor presided over the burning of a huge stockpile of weapons. By May 2000, much of Liberia was still in ruins, but international donors had made some progress in restoring agricultural production, reintegrating ex-combatants, and helping refugees and internally displaced persons resettle in their home areas.

Renewed fighting in 2000 led to a declaration of a state of emergency on 8 February 2002. Taylor lifted the emergency in September 2002, but by February-March 2003, the Liberians United for Reconciliation and Democracy (LURD) had made gains deep into territory previously held by government troops. Under ECOW-AS supervision, the two sides met in Bamako in March 2003, the first such official encounter, and peace talks continued in Accra, Ghana. On 17 June, the two sides signed a cease-fire with commitments to a transition government without Taylor, but three days later Taylor declared that he would serve out his term to January 2004 with the possibility of seeking reelection.

On 11 August 2003, Taylor succumbed to international pressure, handed power over to his vice president, Moses Blah, and sought asylum in Nigeria where he has remained in exile. A week later, under the auspices of ECOWAS and the international donor 'Contact Group' (ICGL), the government, the LURD, and a new rebel group, the Movement for Democracy in Liberia (Model), signed a peace accord in Accra providing for an interim government, the National Transition Government of Liberia (NTGL) led by businessman, Gyudeh Bryant.

A National Transitional Legislative Assembly (NTLA), composed of warring factions, political parties, representatives of the

counties, special interests, and civil society, replaced the House of Representatives and the Senate. A 15,000-strong peacekeeping force—the UN Mission in Liberia—(UNMIL) was established with a one-year mandate to enforce the peace. The mandate was later extended until March 2006. UNMIL began to demobilize and disarm combatants, but because donors underestimated the number of soldiers, funds were insufficient to implement rehabilitation and reintegration. Repatriation through the United Nations High Commissioner for Refugees (UNHCR) of the estimated 350,000 Liberian refugees has been slow, but some 100,000 refugees were thought to have returned on their own.

The political transition formally ended following the 11 October 2005 election between front-runners George Weah, an internationally renowned soccer (football) player, and Ellen Johnson-Sirleaf, a Harvard-educated international civil servant and national politician. Despite protests of fraud by Weah's youthful supporters of the Congress for Democratic Change (CDC), Johnson-Sirleaf was declared the winner on the 8 November second-round ballot with 59.6% of the vote to Weah's 40.4%. The new government was formed on 6 January 2006, making Johnson-Sirleaf Africa's first woman head of state.

Pressure for Taylor's extradition to face trial for alleged war crimes was mounting into 2006. His extradition was demanded by the UN Special Court of Sierra Leone, which charged him with 17 counts of war crimes. In addition, over 300 African and international human rights and activist groups and the UN High Commissioner for Human Rights demanded his extradition. However, unless sufficient evidence supporting the allegations was available, Nigeria stated that it would not hand Taylor over. In February 2006, it was announced that Johnson-Sirleaf had inaugurated a Truth and Reconciliation Commission to investigate human rights abuses committed 1979–2003, marking the end of civil war.

¹³GOVERNMENT

The Liberian republic is modeled after the United States. Its constitution approved on 3 July 1984 and effective 6 January 1986, provides for a president and vice president elected jointly by universal suffrage (at age 18) for a six-year term with a limit of two consecutive terms. Candidacy is again allowed after the lapse of at least one term. The president is both the chief of state and head of government. He or she nominates judges from a list submitted by a commission, serves as commander-in-chief of the armed forces, and has the right to veto legislation. Vetoes can be overridden by a two-thirds vote of both legislative houses. The legislature is divided into a Senate, its 26 members elected by counties for nine years, and a House of Representatives, its 64 members elected by equally apportioned constituencies for six years.

The constitution proscribes the one-party state and guarantees fundamental rights, such as free speech, press, and assembly. The president has the right to suspend certain rights by declaring a state of emergency in cases of war or serious civil unrest. A state of emergency, which must be confirmed by a two-thirds vote of both legislative houses, does not empower the president to suspend or abrogate the constitution, dissolve the legislature, suspend or dismiss the judiciary, or suspend the right of habeas corpus. The constitution guarantees fundamental freedoms to all persons irrespective of ethnic background. But because of the country's unique history, the constitution stipulates that "only persons who

are Negro or of Negro descent shall qualify by birth or by naturalization to be citizens of Liberia," and only citizens may own land.

¹⁴POLITICAL PARTIES

The president and all members of the legislature were formerly members of the True Whig Party, which was organized in 1860 and held power continuously from 1878 to 1980. The Progressive People's Party (PPP), formed in 1979, claimed to represent the interests of Liberia's indigenous peoples, in contrast to the Americo-Liberian stance of the True Whigs.

In March 1980, several PPP members were arrested, a move that may have triggered the April coup. Although all political activity was banned, many True Whig members retained their government posts.

The National Democratic Party of Liberia (NDPL), established by former president Samuel K. Doe, was victorious in the 1985 elections. The newly formed Unity Party, Liberian Action Party, and Liberian Unification Party were allowed to take part in these elections. The United People's Party (UPP), probably the largest opposition grouping, was founded by Gabriel Baccus Matthews, formerly head of the PPP. The UPP was not allowed to field candidates in 1985 but was legalized in 1986. The National Patriotic Party (NPP) was led by Charles Taylor.

In May 2000, the opposition led by Dr. Togba-Nah Tipoteh, formed a loose coalition of eleven entities called the Collaborating Political Parties (CPP), which aimed to present a common candidate in 2003. In mid-2001, several key opposition leaders including Ellen Johnson-Sirleaf met in Abuja, Nigeria to discuss political strategies. The opposition made a number of demands, which it advanced as pre-conditions before going to elections. Among these were the restructuring the armed forces as stipulated by the Abuja Accords, holding elections for chiefs and mayors, conducting a census, dissolving NPP party cells in the civil service, stopping 'illegal' funding of the NPP, guaranteeing opposition parties equal air time and reconstituting the elections commission (ECOM). Opposition political activity upcountry has been virtually nonexistent because of extreme insecurity.

In June 2003, Charles Taylor's NPP, held 49 of 64 House seats, and 21 of 26 Senate seats. The Unity Party held 7 House seats and 3 Senate seats. The All Liberia Coalition Party held 3 House seats and 2 Senate seats. Three other parties held the 5 remaining House seats among themselves.

In the first round of the 2005 elections, George Weah emerged with around 28% of the vote, Ellen Johnson-Sirleaf with 20%, and Charles Brumskine was third with 12%. Neither the Mandingo-backed LURD, nor the Krahn-dominated and Côte d'Ivoire-backed Model were able to transform themselves into political parties. In the Senate, the Coalition for the Transformation of Liberia (COTOL) won 7 seats followed by the NPP 4, the CDC, 3; the Liberian Party (LP) of Charles Brumskine, 3; the Unity Party (UP) of Charles Clarke, 3; and the Alliance for Peace and Democracy (APD) of Togba-na Tipoteh, 3. In the House of Representatives, the CDC secured 15 seats followed by the LP, 9; UP, 8; COTOL, 8; APD, 5; and NPP, 4. The next presidential and Senate elections were scheduled for 2014 and House of Representatives elections for 2011.

¹⁵LOCAL GOVERNMENT

Liberia is divided into 13 counties, 2 territories, and the federal district of Monrovia. The counties are Grand Cape Mount, Sinoe, Grand Bassa, Maryland, River Cess, Bomi, Grand Kru, Margibi, Lofa, Borg, Grand Gedah, Nimba, and Montserrado. The territories are Marshall and Gibi.

The central government is supposed to appoint the county and territory superintendents. Counties are subdivided into districts headed by commissioners. There are also paramount, clan, and town chiefs. Cities elect their own mayors and councils.

¹⁶JUDICIAL SYSTEM

The legal system is closely modeled on that of the United States. The 6 January 1986 constitution provides for the establishment of a Supreme Court consisting of a chief justice and four associate justices, to be appointed by the president from a panel recommended by a Judicial Service Commission. The consent of the Senate is required for these appointments and for the confirmation of lower court judges, to which a similar procedure applies. In theory, cases originate in magistrates' courts and may be taken for appeal to one of 10 circuit courts or to the highest court. Serious cases originate in the circuit courts. Traditional courts are presided over by tribal chiefs. A labor court was created in 1986.

For many years, the judicial system has suffered from corruption and domination by the executive. By mid-1990 the system had collapsed and justice administration was co-opted by the military commanders of various factions. In 1991, the Interim Government of National Unity (IGNV), revived the court system in the Monrovia area, and the National Patriotic Front of Liberia (NPFL) reopened courts in the areas under its control. After 1997, donors trained paralegals and human rights monitors to protect citizens up-country, and the US Department of Justice rebuilt magistrate courts, compiled 30 years of Supreme Court decisions, and published the Liberian Code so that judges and lawyers could have recourse to those decisions. Rebuilding the courts was expected to become a major thrust of the Johnson-Sirleaf government.

¹⁷ARMED FORCES

As of 2005, active armed forces numbered between 11,000 and 14,000 personnel, including militias supportive of the government. Plans for a reorganized military include an army, navy, and an air force. In 2005, the defense budget totaled \$1 million.

¹⁸INTERNATIONAL COOPERATION

Liberia is a charter member of the United Nations, having joined on 2 November 1945; it takes part in ECA and several nonregional specialized agencies, such as UNESCO, FAO, ILO, the World Bank, UNIDO, IMF, and the WHO. Liberia belongs to the ACP Group, the African Development Bank, ECOWAS, G-77, the Community of Sahel and Saharan States (CENSAD), the New Partnership for Africa's Development (NEPAD), and the African Union. The government is participating in efforts to establish a West African Monetary Zone (WAMZ) that would include The Gambia, Ghana, Guinea, Liberia, Nigeria, and Sierra Leone.

Liberia has participated in various African conferences and has advocated a cooperative association of African states to further such matters of mutual concern as public health, education, and trade. A customs bloc, the Mano River Union, was established in 1973 with Sierra Leone and Guinea. Leaders of the three countries signed a nonaggression and antisubversion pact in 1986. Technical assistance activities of the UN in Liberia have emphasized agricultural development, teaching, vocational training, and control of yaws and malaria. The United Nations Mission in Liberia (UNMIL) was established in 2003 to serve as a peacekeeping operation in support of the transitional government. At least 48 nations have offered support for UNMIL. Liberia is part of the Nonaligned Movement.

In environmental cooperation, Liberia is part of the Convention on Biological Diversity, International Tropical Timber Agreements, the Kyoto Protocol, the Montréal Protocol, MARPOL, the Nuclear Test Ban Treaty, and the UN Conventions on Climate Change and Desertification.

¹⁹ECONOMY

The Liberian economy has come to a virtual standstill since civil war broke out in 1989. The country has an agricultural economy with the majority of the population earning its living in this sector. The principal crops are rice, cocoa, coffee, palm oil, sugar cane, and cassava. Financial mismanagement and the effects of civil war have divided the country into two economic zones, one centered in and around the major urban centers, the other comprising the bulk of the country's rural hinterland. Although the country is rich in natural resources—particularly minerals (gold, diamonds, and iron ore) and forests—little investment has entered the country since hostilities began. The 1996 Abuja peace accords initially provided some hope of an economic recovery in the coming decade, but fighting broke out again in 1999 and was ongoing in 2003. In August 2003, a comprehensive peace agreement ended 14 years of civil war and led to the resignation of former president, Charles Taylor, who was exiled to Nigeria. After two years of rule by a transitional government, democratic elections in late 2005 brought President Ellen Johnson-Sirleaf to power. However, the security situation is still volatile and the process of rebuilding the social and economic structure of this war-torn country remains sluggish.

Even prior to the civil war, Liberia faced serious financial problems. Deficits created in the 1970s were deepened by a wave of military spending resulting from the 1980 coup. To try to compensate, cuts in civil service salaries and currency manipulation were used as policy tools. A US-led effort to bring better fiscal management to the Liberian economy failed, and in 1988 the World Bank closed its offices in Monrovia. In March of 1990, the IMF threatened to expel Liberia for nonpayment of its debt.

The civil war has left most of Liberia's infrastructure in shambles. Businessmen and capital have left the country and continuing turmoil has prevented normal economic life. The remaining economic assets were plundered or destroyed by factional forces. In addition, President Charles Taylor's support for rebels fighting in Sierra Leone negatively impacted the climate for foreign investment. Although there are no official statistics, it is estimated that 85% of the population was unemployed in 2003 and that GDP grew at a negative rate of 31.3% during this year. However, with the end of political turmoil, GDP grew at a rate of 8% in 2005.

²⁰INCOME

The US Central Intelligence Agency (CIA) reports that in 2005 Liberia's gross domestic product (GDP) was estimated at \$2.6 billion. The CIA defines GDP as the value of all final goods and services produced within a nation in a given year and computed on the basis of purchasing power parity (PPP) rather than value as measured on the basis of the rate of exchange based on current dollars. The per capita GDP was estimated at \$700. The annual growth rate of GDP was estimated at 8%. The average inflation rate in 2003 was 15%. It was estimated that agriculture accounted for 76.9% of GDP, industry 5.4%, and services 17.7%.

Foreign aid receipts amounted to \$107 million or about \$32 per capita and accounted for approximately 28.3% of the gross national income (GNI).

The World Bank reports that in 2003 household consumption in Liberia totaled \$420 million or about \$124 per capita based on a GDP of \$442.0 million, measured in current dollars rather than PPP. Household consumption includes expenditures of individuals, households, and nongovernmental organizations on goods and services, excluding purchases of dwellings.

It was estimated that in 2002 about 80% of the population had incomes below the poverty line.

²¹LABOR

Since the tribal people of the interior form the bulk of the population and engage primarily in subsistence agriculture, there were few skilled laborers in Liberia until recent years. Although there is still a dearth of highly skilled mechanics and technicians, an increasing number of Liberians are becoming able plant and machine operators. Approximately 70% of workers were engaged in agriculture, with 22% in services, and 8% in industry as of 2000. As of 2003 there has been only a gradual economic recovery since the civil war, with an estimated 85% of the labor force unemployed.

Before the onslaught of civil war, the labor force totaled about 1,349,000 persons. In 1988, total civilian employment stood at 701,000 and unemployment at 43%. The principal private employer then was Firestone, with 9,000 employees in 1987. The policy of foreign-owned companies has been to employ Liberian labor in the first instance and to encourage the training of skilled workers, especially in mechanical pursuits. There are still shortages of middle- and higher-level technicians and managerial personnel. From time to time, labor shortages are reported in large agricultural enterprises. The government has enacted a minimum wage law, but the larger employers have generally paid wages in excess of the legal minimum.

The Labor Congress of Liberia (LCL), formed in 1951, was the first significant trade union. Following the first major strike in 1955, the LCL leadership was arrested and the union dissolved. In 1958, it was revived under the leadership of the Ministry for Social Affairs and functioned mainly as a government organ. As a protest against government interference in the LCL, the Congress of Industrial Organizations of Liberia (CIOL) was organized in 1960. The Liberian Federation of Labor Unions was formed in 1980 by a merger of the LCL and CIOL. In 2002, there were a total of 30 functioning unions with a total of 60,000 members, most of whom were unemployed. Despite their organized strength, unions have little actual power.

There are minimum working ages, statutory minimum wages, and occupational safety and health standards but none of these are effectively enforced. Child labor laws are similarly not enforced, especially in rural areas. Most people engage in any work available despite wages or conditions.

²²AGRICULTURE

Before the civil war, agriculture was the main source of livelihood for the great majority of Liberians. Except on plantations operated by foreign concessionaires and wealthy Liberians, farming techniques are primitive. The "bush rotation" system of shifting cultivation is followed, in which the farmer clears up to two hectares (five acres) of wild forest or low bush each year, lightly cultivates it with crude hand tools, and plants rice or cassava as the rainy season begins. In 2003, agriculture engaged about 70% of the labor force on 6.3% of the total land area. Estimated production of field crops in 2004 included cassava, 490,000 tons; sugarcane, 255,000 tons; and rice, 110,000 tons. The government maintains a retail price ceiling on rice. Rice and wheat productions are insufficient to meet local needs.

The rain forest soils, while well drained, are strongly leached, making Liberia better adapted to tree-crop agriculture than to annual field-crop production. The major rubber, rice, coffee, cocoa, vegetable, and fruit producing areas lie outside of Monrovia. Rubber is the leading cash crop, with production in 2004 estimated at 115,000 tons. Before the war, six foreign-owned concessions produced over two-thirds of the rubber crop, with Firestone's Harbel plantation as the biggest in the world. Firestone ended its long association with Liberian rubber production with the sale of its interests to the Japanese-owned Bridgestone in 1988.

The principal export crops produced by small farmers are coffee, oil palm nuts, sugarcane, and fruits. Estimated production in 2004 was coffee, 3,200 tons; palm oil, 42,000 tons; and palm kernels, 11,000 tons. Banana production came to 110,000 tons; plantains, 42,000 tons. In 2004, Liberia had an agricultural trade deficit of \$21.7 million.

²³ANIMAL HUSBANDRY

The limited number of goats and sheep does not supply an adequate amount of protein for the Liberian diet, but poultry farming and marketing of eggs are on the increase; there were an estimated 5.3 million chickens in 2005. Experiments in crossing West African and Brahman cattle have not yet produced breeds resistant to the tsetse fly, but the potential remains for developing good beef animals. In 2005, Liberia had an estimated 220,000 goats, 210,000 sheep, 130,000 pigs, and 36,000 cattle.

²⁴FISHING

The fishing industry is dominated by the oceangoing trawlers of the Mesurado Fishing Co. The company also maintains a domestic distribution system that supplies a substantial amount of fish to the interior areas of the country. The total Liberian catch in 2003 was estimated at 11,314 tons.

²⁵FORESTRY

An estimated 31% of Liberia is covered by forest, its use largely confined to production of lumber for local needs. National forests constitute about 18% of the land area. In 2000, Liberia had

119,000 hectares (294,000 acres) of forest plantations. There were five major reforestation areas with a total of 4,260 hectares (10,500 acres). About 235 timber species grow in Liberia, of which 90 are potentially marketable, but natural stands of a single species are not common. This fact, plus difficulty of access and lack of practicable means of transportation, has tended to discourage commercial logging operations, despite the known existence of such valuable woods as African mahoganies and red ironwood. A number of foreign companies, mainly from the United States, have been granted concessions. The timber cut in 2004 yielded 5.912 million cu m (208.7 million cu ft) of roundwood, of which 94% was burned as fuel. Forest product exports in 2004 were valued at \$97.7 million.

²⁶MINING

In 2004, mineral production in Liberia was limited to diamonds, hydraulic cement, and gold. Since December 1989, when mining revenues accounted for 22% of gross domestic product (GDP), the mining sector has been severely damaged by 14 years of civil war and political instability. Estimated production of gold in 2004 was 20 kg, unchanged from 2003. Diamond production in 2004 was estimated at 10,000 carats, down from an estimated 40,000 carats in 2003, and from an estimated 80,000 carats in 2002. All of the country's diamond production comes from artisanal alluvial mining. In 2004, the country also produced hydraulic cement, of which production in 2004 was an estimated 40,000 metric tons, up from an estimated 25,000 metric tons in 2003. Liberia's undeveloped resources included barite, chromium, kyanite, manganese, nickel, palladium, platinum, titaniferous sands, and uranium. Liberia's New Mining Law of 2000 gives the Ministry of Lands, Mines, and Energy the responsibility of issuing four types of mining license-exploration, Class A (for up to 25 years; are limited to 1,000 sq km; and are open to foreign investors), Class B (for 5 years; are renewable; allow mechanized production; and are open to foreign ownership), and Class C (covers artisanal mining; are good for one year intervals with expiration on December 31; and is open only to Liberians). Eastern Liberia was made up of rocks of Birimian age with significant potential for gold. Western Liberia was made up of rocks of Archean age that contained diamond, gold, iron ore, nickel, manganese, palladium, platinum, and uranium.

²⁷ENERGY AND POWER

Liberia, as of 1 January 2003, had no known reserves of crude oil or natural gas, and as of June 2003, no known recoverable reserves of coal. As a result, Liberia's demand for petroleum products, natural gas, and coal are met by imports. In 2002, Liberia's imports and demand for petroleum products each averaged 3,200 barrels per day. There were no recorded imports of coal in 2002 or imports of natural gas in 2003. However, Liberia has a small refining capacity, that as of 1 January 2003 was put at 15,000 barrels per day.

As of 2002, all of Liberia's electric generating capacity used fossil fuels. For that year, installed capacity was put at 0.330 million kW, with production at 0.489 billion kWh. Demand for electricity in 2002 came to 0.455 billion kWh.

²⁸INDUSTRY

Before the civil war, Liberia's industrial sector was dominated by processing plants associated with its key agricultural outputs: rubber, palm oil, and lumber. The Liberian-owned Mesurado Group manufactured detergent, soap, industrial gas, and animal foods. Liberia also produced soft drinks, cement, plastics, shoes, recycled steel, and refined petroleum products. In addition, Liberia's industrial base produced rice and sugar, cookies and candy, candles, foam rubber, hand tools and aluminum parts, umbrellas, and batteries.

Between 1990 and 1996, faction leaders and business accomplices exploited the industrial wealth of the country. Using forced labor, stolen goods, and fuel, they engaged in forestry, mining, and rubber production techniques that were environmentally unsound and threatened future industrial capacity. Profits from these enterprises were used to acquire more munitions. Increased fighting in 2003 further aggravated the poor industrial climate. In 2004, industry accounted for only 9.8% of GDP, 5% of which was attributed to manufacturing. The 1975 "Liberianization" law protects the production of rice, gasoline, and cement; and the operation of travel agencies, gas stations, and beer and soft drink distributors from foreign interference, despite free trade agreements.

Liberia was a leading purveyor of transportation for the world's merchant fleet, but its position has declined rapidly. In 1995, the Liberian fleet consisted of 1,601 vessels with a gross tonnage of 59.4 million tons. This represented a decline of over 55% since 1982, due primarily to civil war, a reduction in oil tanker numbers, competition from other registry states, and opposition to the open registry system itself. The port of Monrovia was not even operational in 1999.

The oil refinery at Monrovia was closed in 1984. No viable oil or natural gas deposits have been discovered, although limited oil exploration has occurred.

²⁹SCIENCE AND TECHNOLOGY

Liberia has an agricultural experiment station in Suakoko; a geological, mining, and metallurgical society in Monrovia; and a research laboratory for the Mt. Nimba region, with headquarters in Robertsfield. The University of Liberia, founded in 1862, has colleges of agriculture and forestry, medicine, and science and technology. Cuttington University College, originally founded in 1889, has a science division, and the William V. S. Tubman College of Technology, founded in 1978, offers a three-year associate degree in engineering technology. All three institutions, as well as the Liberian Institute for Biomedical Research founded in 1952, are at Monrovia. Booker Washington Institute offers agricultural and industrial courses.

³⁰DOMESTIC TRADE

Before the civil war of 1989–96, internal trade was carried on mainly by large firms located in Monrovia with branches in other principal towns. However, conflict destroyed nearly all businesses and production facilities and most foreign investors left the country. The infrastructure around major cities also suffered. As of 2002, domestic trade and manufacturing was still limited. A small business sector has resumed operations, but primarily through Lebanese and Indian investors. The economy of the nation is highly de-

pendent on revenues from maritime licensing and timber exports. About 70% of the nation's work force is employed in agriculture (2000 est.). Among rural peoples, trade is often by barter.

³¹FOREIGN TRADE

Liberia had a history of trade surpluses before the war. Exports in 1998 were led by diamonds, followed by iron ore, rubber, and timber. Imports were led by mineral fuels, chemicals, machinery, transportation equipment, manufactured goods, and rice and other foodstuffs. In 2004 rubber accounted for \$93.4 million of exports, followed by cocoa which brought in \$3.5 million, and others that accounted for a total of \$6.9 million.

³²BALANCE OF PAYMENTS

Liberia has a chronic payments deficit, with large capital outflows and debt-service payments. Since civil war broke out in 1989, exports of foreign currency-earning raw materials (iron, rubber, timber, diamonds, and gold) have plummeted, and massive emergency aid operations began.

The Economist Intelligence Unit reported that in 2005 the purchasing power parity of Liberia's exports was \$110 million while imports totaled \$295 million resulting in a trade deficit of \$185 million.

33BANKING AND SECURITIES

In 1974, the government established the National Bank of Liberia. It became the exclusive banker and fiscal agent of the government, introduced reserve requirements for commercial banks, and undertook their supervision. Liberia's commercial banks had their main offices in Monrovia. The Liberian Bank for Development and Investment was established in November 1965 to provide additional medium- and long-term financial aid to worthwhile industrial projects. A National Housing and Savings Bank was established in 1972, with priority given to low-cost public housing. An Agricultural and Cooperative Development Bank provided credit to facilitate capital investment in agriculture.

In the 1980s, Liberia was plagued by the outflow and hoarding of US dollars, the only legal notes. The government minted a L\$5 coin to restore liquidity, but this action only led to more hoarding of US bills, which traded informally at a premium compared to similarly denominated Liberian coins.

In November 1996, the chairwoman of the ruling Council of State, Ruth Perry, imposed a freeze on all government spending. She said the step was necessary to stabilize state finances and provide for civil service salaries, many of which had not been paid for months. The only bill in circulation in 1999 was the L\$5 piece. Banks were only available as a repository for funds and did not pay interest or make loans. Banks operating in 1999 included the International Trust Company of Liberia, the Liberia Bank for Development and Investment (LBDI), the National Bank of Liberia, the National House and Savings Bank (NHSB), and the Tradevco Bank.

The International Monetary Fund reports that in 2001, currency and demand deposits—an aggregate commonly known as M1—were equal to \$35.1 million. In that same year, M2—an aggregate equal to M1 plus savings deposits, small time deposits, and money market mutual funds—was \$58.5 million.

³⁴INSURANCE

There is no information available on insurance.

³⁵PUBLIC FINANCE

Government budgets, roughly in balance up to the mid-1970s, have since run heavily into deficit. Since civil war erupted in 1989, Liberia's fiscal management has collapsed. The country relies heavily on foreign aid, especially from the United States, Japan, the United Kingdom, France, Italy, Germany, China, and Romania. In recent years, Taiwan and Libya have surfaced as the largest direct donors to the Liberian government.

The US Central Intelligence Agency (CIA) estimated that in 2000 Liberia's central government took in revenues of approximately \$85.4 million and had expenditures of \$90.5 million. Revenues minus expenditures totaled approximately -\$5.1 million. Total external debt was \$3.2 billion.

³⁶TAXATION

Before civil conflict began in Liberia, concession agreements negotiated between foreign interests and the Liberian government often provided tax exemption or modification for periods of 10, or more, years after the start of operations.

A moderately progressive tax on net income earned from Liberian sources by individuals, partnerships, and corporations was the largest source of government revenue. Net income was taxed at rates ranging from 11% to a maximum of 65% on income over \$99,000. Corporate tax rates ranged from 20–34% of taxable income with marginal rates of up to 50%.

An additional national reconstruction tax of up to 8% on income over \$1,000, was imposed in 1981, and was still in effect in 1991. Also levied were a sales tax of 0.5–2%, inheritance and gift taxes, and social security payroll taxes. In 2003, the violent chaos into which the society had descended while waiting on the international community to send aid made most questions about the tax regime irrelevant. In recent history, Liberia's wealth has been smuggled out, not taxed. In 1999, for instance, imports were improbably over three times the reported exports, a sign that not all exports were being reported. Of the \$60 million in tax revenue collected in 1999, only 22.4% came from income taxes on corporations and individuals. Sales taxes accounted for another 16%. The main sources of tax revenue have been import duties (almost 30%) and fees paid to Liberia's "flags of convenience" maritime registry (more than 23%).

³⁷CUSTOMS AND DUTIES

Imports are subject to tariff duties, ranging from 2.5–25%, which constitute a major source of government income. Import duties are specific (based on weight) for some commodities, ad valorem (based on cost, insurance, and freight value) for others. Specific duties apply to foodstuffs, beverages, petroleum products, and certain rubber and textile products. All exports and some imports require licenses. Customs duties are 25% on luxury items such as alcoholic beverages, apparel, cosmetics, electronics, jewelry, and tobacco.

Goods may be landed, stored, sorted, manufactured, repacked, reforwarded, or transshipped within the area of the Free Port of

Monrovia without payment of customs duties, but the port was closed as of 1999.

³⁸FOREIGN INVESTMENT

Liberia has historically maintained an "open door" policy toward foreign investment, but since 1989 this policy has given way to the protectionist practices of the government. It has allowed a limited period of exemption from certain types of taxes and permits an unrestricted flow of dividend payments, but only in certain sectors. A 1975 "Liberalization" Law prohibits foreign ownership in many small and medium operations (such as travel agencies, gas stations, beer and soft drink distributors) and mandates the employment of Liberians at all levels. The law is often ignored but can also be invoked at any time.

In 1989, interest on long-term debt stood at 105% of exports. Attempts to bring financial stability to the economy failed dramatically in the early 1990s with the failure of the US-sponsored oversight mission and the breakdown in relations between Liberia and the IMF. Liberia plunged into a civil war from 1990 to 1997, which besides causing upwards of 150,000 deaths and displacing hundreds of thousands, destroyed the country's infrastructure. The end of the fighting, with Charles Taylor's accession to power as the only way to deter his followers from further destruction, brought little relief since his administration did not fulfill promises to fix what they had "broke." Professions of adherence to principles of free trade and an open door to foreign investment also rung hollow as the state established monopolies in rice growing, gasoline distribution, cement import, and cement production. The free port at Monrovia continued to operate, but stevedore services have been monopolized by the National Port Authority, canceling the contracts of seven other companies. Corruption reached to the highest levels during Charles's Taylor's administration.

Most of Liberia's principal enterprises were foreign owned before the civil war, with US investment—about \$300 million in 1987—foremost. Substantial investments were also made by the British, French, Swedish, Israelis, Swiss, Dutch, Italians, and Lebanese. After the civil war, some US companies resumed (Firestone) or began operations (some gold mining companies). However, most investors have been deterred by the regime's failure to meet IMF targets, pervasive corruption, arbitrary administration, and the reemergence of violent rebellion.

In 1997 and 1998, foreign direct investment (FDI) inflow averaged \$15.5 million a year. From 1999 to 2001, average FDI inflow was \$11.3 million. According to the World Bank publication, World Investment Report, 2005, foreign direct investment into Liberia was almost nonexistent in 2002 and 2003 (about \$3 million and \$1 million respectively) but did increase modestly in 2004 to \$20 million, following the end of the civil war.

³⁹ECONOMIC DEVELOPMENT

The civil war and international financial obligations dim the prospects of economic development. While refugee resettlement looms as an early postwar priority, future economic development depends on reestablishing international confidence in Liberia's financial management.

Liberia formed the Mano River Union (MRU) with Guinea and Sierra Leone, to promote development and regional economic integration. Although the civil war caused the MRU to become all

but defunct, in 2002 discussions on reviving the MRU took place. Foreign assistance to Liberia has declined, but Taiwan and Libya remain the largest donors of direct financial aid to the country. Western countries avoid direct aid to the government by sending assistance through international aid agencies and nongovernmental organizations (NGOs). In 2003, the International Monetary Fund (IMF) suspended Liberia's voting rights in the Fund. As of February 2003, Liberia's arrears to the IMF amounted to \$685 million.

The Economist Intelligence Unit reported that for quite sometime wealthy international donors, who are ready to assist reconstruction efforts in postwar Liberia, were withholding funding until Liberia's National Assembly signed onto a Governance and Economic Management Action Plan (GEMAP). The Plan was created by the International Contact Group for Liberia to help ensure transparent revenue collection and allocation—something that was lacking under the transitional government and that has limited Liberia's economic recovery. This plan was agreed to and officially signed into law by the chairman of the transitional government, Gyude Bryant, on September 15th, 2005. The reconstruction of infrastructure and the raising of incomes in this ravaged economy will largely depend on generous financial support and technical assistance from the donor community under GEMAP.

⁴⁰SOCIAL DEVELOPMENT

A social insurance and social assistance program was implemented in 1972. The current program covers public employees and employees of firms with five or more workers. The pension program is funded by equal contributions from employers and employees, while welfare is funded by the government. Work injury laws area also in place. Workers' medical benefits include reasonable expenses for medical and surgical care, hospitalization, drugs, and appliances. However, most programs and institutions were disrupted by warfare.

In 2005, after 14 years of civil war, a Harvard-educated woman was elected president of Liberia. Ellen Johnson-Sirleaf is said to be a beacon of hope for women in Africa. However, rights for most women in the country are limited. Rural women remain largely subordinate in both public and private life. Women married under civil law have inheritance and property rights, but women married under tribal laws are considered property of their husbands. Domestic violence is widespread, and abused women have no recourse. Female genital mutilation is practiced by some ethnic groups.

Ethnic discrimination is explicitly prohibited by law. Despite this provision, citizenship is legally available only to blacks. Only citizens can own land, and noncitizens are restricted from owning certain types of businesses. The government had a poor human rights record, which includes disappearances, and beatings and torture by security forces.

⁴¹HEALTH

Liberia has one of Africa's highest fertility rates; in 2000 it averaged six children for every woman surviving through her child-bearing years. Average life expectancy was 38.89 years in 2005, one of the shortest in the world. As of 2004, there were an estimated 2 physicians, 6 nurses, and 4 midwives per 100,000 people. Only about 39% of the population has access to health care ser-

vices. Few Liberians had access to safe water (40%) and sanitation (24%) in 1994. More recent figures are unavailable.

Programs such as the Combating Childhood Communicable Diseases Program are credited with reducing mortality rates for children five and under. The infant mortality rate was 161.99 per 1,000 live births in 2005, the fourth highest in the world. The maternal mortality rate was 560 deaths per 100,000 live births. Contraceptive use is low. The level of measles immunization has dropped by 11% in the last few years from 55% in 1988 to 44% in 1994 (the most recent year for which figures are available). From 1990 to 1994, children up to one year were vaccinated against tuberculosis, 84%; diphtheria, pertussis and tetanus, 43%; and polio, 45%.

The general mortality rate in 2002 was an estimated 16 per 1,000 people. The Liberian staple diet of rice or cassava (manioc) is deficient in protein and children in particular suffer because of this. The major causes of death are malaria and gastrointestinal disease, attributable in part to poor sanitation. AIDS is a serious problem in Liberia. The HIV/AIDS prevalence was 5.90 per 100 adults in 2003. As of 2004, there were approximately 100,000 people living with HIV/AIDS in the country. There were an estimated 7,200 deaths from AIDS in 2003.

Nearly 900,000 women, or 60% of the female population, suffer female genital mutilation. Although the Liberian government has published policy opposing female genital mutilation, no law currently prohibits its use.

⁴²HOUSING

In the aftermath of the 1989–96 civil war from, over 60,000 families were displaced or living in very poor housing conditions. About 80% of the total housing stock was affected by the war. During the 1980s (the latest period for which housing data is available), the number of dwellings more than doubled, from 216,206 in 1981 to 500,000 as of 1988, with 4.8 people per dwelling.

The 1998–2000 National Reconstruction Program placed housing issues as a priority for government consideration. This was followed by the formulation of a five-year plan (2001–05) which also focused on reconstruction and new construction of adequate housing.

Many of the older corrugated-iron structures in Monrovia have been replaced with more modern dwellings, and houses of advanced design have been privately built to accommodate the growing urban population. The typical dwelling of the tribal people in the Liberian interior is the *rondavel*, a circular, one-room mud-and-wattle thatch-roofed hut, windowless and with a single low door. These *rondavels* are being replaced by large rectangular huts, also of mud and wattle, subdivided into two or more rooms and equipped with windows.

⁴³EDUCATION

Education is compulsory from ages 6 to 16. Elementary school (primary) covers six years of study. This is followed by three years of junior high and three years of senior high school. The largest secondary school is the Booker Washington Institute, a vocational school located at Kakata, with about 1,500 students. The academic year runs from March to December.

In 2001, about 56% of children between the ages of three and five were enrolled in some type of preschool program. Primary

school enrollment in 2001 was estimated at about 70% of ageeligible students. The same year, secondary school enrollment was about 18% of age-eligible students; 22.8% for boys and 13% for girls. It is estimated that about 21% of all students complete their primary education. The student-to-teacher ratio for primary school was at about 38:1 in 2003.

There are three institutions of higher learning: the government-operated University of Liberia in Monrovia (established in 1862); Cuttington University College at Monrovia, an Episcopalian institution; and a three-year engineering school, the William V. S. Tubman College of Technology, founded at Monrovia in 1978. In 2001, there were about 44,000 students enrolled in tertiary education programs. The adult literacy rate for 2004 was estimated at about 55.9%, with 72.3% for men and 39.3% for women.

On average, 11% of the government's total annual budget is allocated to education.

⁴⁴LIBRARIES AND MUSEUMS

The government maintains a central public library in Monrovia, with 15,000 volumes. UNESCO also operates a library in Monrovia, and the Liberian Information Service has a research library in the same city. The University of Liberia and the Cuttington University College libraries have been slowly rebuilding their stock of books following looting during the 1990s.

The National Museum of Liberia is housed in the renovated Supreme Court building in Monrovia and the Tubman Center of African Cultures is located in Robertsport. Other museums include the National Cultural Center in Cape Mount, the Africana Museum at Monrovia, the W. V. S. Tubman Library-Museum at Harper, and the Natural History Museum at the University of Liberia.

⁴⁵MEDIA

In 2003, there were an estimated two mainline telephones for every 1,000 people. The same year, there was approximately one mobile phone in use for every 1,000 people.

The first national television station was opened early in 1964; although government owned, it is partly commercial. The state-owned Liberian Broadcasting System operates one service that does not have national range. As of 2005, there were five FM radio stations and three local television stations. In 2003, there were an estimated 274 radios for every 1,000 people. The number of television sets was unavailable in the same survey. In 2003, there were about 1,000 Internet subscribers nationwide. In 2004, there were 14 Internet hosts.

Many existing newspapers and magazines ceased publication when the Doe regime was overthrown in 1990. Afterward, a number of new ones were begun. As of 2005, there were at least five daily newspapers, including: *The Inquirer, The News*, and *The Analyst. The New Liberian*, published daily except Wednesday, is the official government newspaper. In 2005, there was a total of 18 newspapers published in Monrovia.

Freedom of speech and the press are provided for in the constitution, and the government is said to generally respect these rights in practice. However, years of civil strife have destroyed many facilities and disrupted all media in Liberia; many have failed to resume publication or broadcasting. A restrictive media law, instituted during the Doe regime, remains in force and provides the

government with wide powers for licensing and regulating the media.

⁴⁶ORGANIZATIONS

Civic groups in Monrovia include the YMCA and YWCA, the Antoinette Tubman Children's Welfare Foundation, the Liberia Evangelistic Women Workers, the Red Cross, Boy Scouts, and Girl Guides. The Liberia Chamber of Commerce has its headquarters in Monrovia. Numerous secret societies are found among all the ethnic groups. Cultural groups include the Society of Liberian Authors, Liberian Arts and Crafts Association, and Liberian Research Association. There are sports associations promoting amateur competition in a variety of pastimes. The Boy Scouts of Liberia and Girl Guides have active troops. There are national chapters of the Red Cross Society, Caritas, the Society of St. Vincent de Paul, and Habitat for Humanity.

⁴⁷TOURISM, TRAVEL, AND RECREATION

Continued civil unrest has had an adverse effect on tourism. Hotels in or near Monrovia are suitable for tourists; there are missionary organizations and a youth hostel that also accommodate visitors. Safaris are offered in the Sapo National Park and water sports are popular along the many beaches. Football (soccer) is the national sport. Visitors must obtain a visa and passport as well as provide proof of a yellow fever vaccination.

In 2005, the US Department of State estimated the daily cost of travel in Monrovia at \$241.

⁴⁸FAMOUS LIBERIANS

Joseph Jenkins Roberts (1809–76), who was governor under the Colonization Society at the time the republic was established, became its first and later its sixth president (1848–56, 1872–76) and gained the respect of the European colonial powers by his able exposition of Liberia's rights as a free and independent nation. The national heroine is Matilda Newport, who helped to repel an attack on the first struggling settlement. Among white Americans who went to Liberia to assist the early black settlers were Jehudi Ashmun (1794–1828) and Ralph Randolph Gurley (1797–1872), who together reorganized the colonists in 1824. William Vacanarat Shadrach Tubman (1895–1971) was president of Liberia from 1944 until 1971. Angie E. Brooks-Randolph (b.1928) served

as president of the 1969/70 UN General Assembly. William Richard Tolbert, Jr. (1913–80) succeeded Tubman as president. He was killed in the 1980 coup led by Samuel Kanyon Doe (1950–90), who subsequently assumed the titles of commander in chief of the armed forces and chairman of the PRC. Doe was in turn tortured and killed in 1990 by rebels loyal to Charles G. Taylor (b.1948), the leader of the faction that gained control during the civil war. Taylor, who had become president in 1997, was forced into exile in 2003. Ellen Johnson-Sirleaf (b.1938) became the first elected female president of an African country in 2005.

⁴⁹DEPENDENCIES

Liberia has no territories or colonies.

⁵⁰BIBLIOGRAPHY

Adebajo, Adekeye. Building Peace in West Africa: Liberia, Sierra Leone, and Guinea-Bissau. Boulder, Colo.: Lynne Rienner, 2002.

Beyan, Amos Jones. African American Settlements in West Africa: John Brown Russwurm and the American Civilizing Efforts. New York: Palgrave Macmillan, 2005.

Burin, Eric. Slavery and the Peculiar Solution: A History of the American Colonization Society. Gainesville: University Press of Florida, 2005.

Clapham, Christopher. *African Guerrillas*. Bloomington: Indiana University Press, 1998.

Dolo, Emmanuel. Democracy Versus Dictatorship: the Quest for Freedom and Justice in Africa's Oldest Republic—Liberia. Lanham, Md.: University Press of America, 1996.

Dunn, D. Elwood. *Historical Dictionary of Liberia*. Lanham, Md.: Scarecrow, 2001.

Liberian Women Peacemakers: Fighting for the Right to Be Seen, Heard, and Counted. Trenton, N.J.: Africa World Press, 2004.

Lyons, Terrence. *Voting for Peace: Post-conflict Elections in Liberia*. Washington, D.C.: Brookings Institution Press, 1999.

Zeilig, Leo and David Seddon. *A Political and Economic Dictionary of Africa*. Philadelphia: Routledge/Taylor and Francis, 2005.





Socialist People's Libyan Arab Jamahiriya Al-Jamahiriyah al-'Arabiyah al-Libiyah ash-Sha'biyah al-Ishtirakiyah

CAPITAL: Tripoli (Tarabulus)

FLAG: The national flag is plain green.

ANTHEM: Almighty God.

MONETARY UNIT: The Libyan dinar (LD) of 1,000 dirhams is a paper currency. There are coins of 1, 5, 10, 20, 50, and 100 dirhams, and notes of $\frac{1}{2}$, $\frac{1}{2}$, 1, 5, and 10 dinars. LD1 = $\frac{1}{2}$ 0.76923 (or $\frac{1}{2}$ 1 = LD1.3) as of 2005.

WEIGHTS AND MEASURES: The metric system is the legal standard, but some local weights and measures

are used

HOLIDAYS: UK Evacuation Day, 28 March; US Evacuation Day, 11 June; Anniversary of the Revolution, 1 September; Constitution Day, 7 October. Muslim religious holidays include 'Id al-Fitr, 'Id al-'Adha', the 1st of Muharram, and Milad an-Nabi.

TIME: 2 PM = noon GMT.

¹LOCATION, SIZE, AND EXTENT

Situated on the coast of North Africa, Libya is the fourth-largest country on the continent, with an area of 1,759,540 sq km (679,362 sq mi), extending 1,989 km (1,236 mi) se–nw and 1,502 km (933 mi) ne–sw. Comparatively, the area occupied by Libya is slightly larger than the state of Alaska. It is bounded on the n by the Mediterranean Sea, on the E by Egypt, on the Se by the Sudan, on the s by Chad and Niger, on the w by Algeria, and on the nw by Tunisia, with a total land boundary length of 4,348 km (2,702 mi) and a coastline of 1,770 km (1,100 mi).

The Aozou Strip (114,000 sq km/44,000 sq mi) in northern Chad was claimed and had been occupied by Libya since 1973; in a judgment of 3 February 1994, the UN International Court of Justice returned the Aozou strip to Chad. Monitored by an observer force deployed by the UN Security Council, Libyan forces withdrew on 31 May 1994. However, Chadian rebels from the Aozou still reside in Libya. Libya also claims about 19,400 sq km (7,490 sq mi) of Nigerian territory.

Libya's capital city, Tripoli, is located on the Mediterranean coast.

²TOPOGRAPHY

Libya forms part of the North African plateau extending from the Atlantic Ocean to the Red Sea. The highest point is Bikku Bitti, or Bette Peak, a 2,267-m (7,438-ft) peak in the extreme south. The chief geographical areas are Tripolitania, Cyrenaica, the Sirte Desert, and Fezzan. Tripolitania, in the northwest, consists of a series of terraces rising slowly from sea level along the coastal plain of Al-Jifara to a sharp escarpment. At the top of this escarpment is an upland plateau of sand, scrub, and scattered masses of stone, with elevations of up to 1,000 m (3,300 ft). Farther south are de-

pressions extending from east to west. Here are found many oases and artesian wells.

The Sirte Desert is a barren area along the Gulf of Sidra separating Tripolitania and Cyrenaica. An upland plateau rising to about 600 m (2,000 ft) gives a rugged coastline to Cyrenaica. This plateau, the Jabal Akhdar, contains three of Libya's leading cities—Banghāzī (or Benghazi), Al Baydā, and Darnah. Farther south the desert is studded with oases such as Jālū and Al Jaghbūb. The Fezzan, in the southwest, is largely a series of depressions with occasional oases. There are no perennial rivers in the country.

³CLIMATE

The climate has marked seasonal variations influenced by both the Mediterranean Sea and the desert. Along the Tripolitanian coast, summer temperatures reach between 40 and 46°C (104–115°F); farther south, temperatures are even higher. Summers in the north of Cyrenaica range from 27–32°C (81–90°F). In Tobruk, the average January temperature is 13°C (55°F); July, 26°C (79°F). The ghibli, a hot, dry desert wind, can change temperatures by 17–22°C (30–40°F) in both summer and winter.

Rainfall varies from region to region. Rain falls generally in a short winter period and frequently causes floods. Evaporation is high, and severe droughts are common. The Jabal Akhdar region of Cyrenaica receives a yearly average of 40–60 cm (16–24 in). Other regions have less than 20 cm (8 in), and the Sahara has less than 5 cm (2 in) a year.

⁴FLORA AND FAUNA

The primary plant is the deadly carrot (Thapsia garganica). Other flora are various cultivated fruit trees, olive trees, date palms, junipers, and mastic trees. Goats and cattle are found in the extreme north. In the south, sheep and camels are numerous. As of 2002,

there were at least 76 species of mammals, 76 species of birds, and over 1,800 species of plants throughout the country.

⁵ENVIRONMENT

A major environmental concern is the depletion of underground water as a result of overuse in agricultural developments, causing salinity and seawater penetration into the coastal aquifers. The Great Manmade River Project, developed to transport water from large aquifers under the Sahara Desert to coastal cities, is the world's most extensive water supply project. Another significant environmental problem in Libya is water pollution. The combined impact of sewage, oil by-products, and industrial waste threatens the nation's coast and the Mediterranean Sea generally. Libya has about 1 cu km of renewable water resources. Only about 68% of the people living in rural areas have pure drinking water. The desertification of existing fertile areas is being combated by the planting of trees as windbreaks.

According to a 2006 report issued by the International Union for Conservation of Nature and Natural Resources (IUCN), the number of threatened species included 5 types of mammals, 7 species of birds, 3 types of reptiles, 9 species of fish, and 1 species of plant. Endangered species in Libya included the Mediterranean monk seal, the leopard, and the slender-horned gazelle. The Bubal hartebeest and Sahara oryx are extinct.

⁶POPULATION

The population of Libya in 2005 was estimated by the United Nations (UN) at 5,766,000, which placed it at number 106 in population among the 193 nations of the world. In 2005, approximately 4% of the population was over 65 years of age, with another 35% of the population under 15 years of age. There were 107 males for every 100 females in the country. According to the UN, the annual population rate of change for 2005–2010 was expected to be 2.4%, a rate the government viewed as satisfactory. The projected population for the year 2025 was 8,323,000. The overall population density was 3 per sq km (8 per sq mi), but 90% of Libya's inhabitants live in the narrow coastal regions of Cyrenaica and Tripolitania.

The UN estimated that 86% of the population lived in urban areas in 2005, and that urban areas were growing at an annual rate of 2.15%. The capital city, Tripoli (Tarabulus), had a population of 2,006,000 in that year. Banghāzī, another chief city, had an estimated population of 1,033,000.

⁷MIGRATION

The number of Italians was as high as 70,000 during the period of colonial rule. In 1964 Italians numbered 30,000, but most left after their land and property were nationalized in 1970. There were 30,000 Jews in Libya in 1948, but because of the Arab-Israeli conflict the community had virtually disappeared by 1973.

In 1984 there were officially 263,100 non-Libyans in the country, of whom more than 40% were Egyptians and 15% were Tunisians. The remainder came from a variety of other countries in Africa, the Mideast, and elsewhere. This figure was less than half the 569,000 foreigners in 1983, before new restrictions were placed on remittances abroad. In 1992, the foreign population was estimated at two million, half of them Egyptian, and 600,000 from South Korea, the Philippines, Thailand, and Vietnam. This estimated figure

probably reflects illegal immigration. About 100,000 Libyans were in exile in the mid-1980s.

The nomadic inhabitants of Libya follow regular patterns of migration; nomadic tribes in the south normally ignore international frontiers. Since the discovery of oil there has been significant internal migration from rural to urban regions.

In 2000 there were 570,000 migrants living in Libya, including 11,500 refugees. In 2004 there were 12,166 refugees, mainly from Palestine, and 200 asylum seekers, all located in Tripoli. Also, in that same year over 700 Libyans sought asylum in Sweden, the United Kingdom, and Norway. In 2005, the net migration rate was estimated at zero. The government views the immigration level as too high, but the emigration level as satisfactory.

⁸ETHNIC GROUPS

For thousands of years the inhabitants of Libya were Berbers. Arabs started arriving in the 7th century AD, displacing or assimilating their Berber predecessors. The latest estimates indicate that 97% of the total population is comprised of Berbers and Arabs. The remaining 3% are made up of Greeks, Maltese, Italians, Egyptians, Pakistanis, Turks, Indians, and Tunisians.

⁹LANGUAGES

Arabic is the official language; since 1969, its use in daily life, even by foreigners, has been encouraged by government decree. English, which is also used in some government publications, has replaced Italian as the second language; however, Italian is still widely understood. Berber is spoken by small communities, especially in Tripolitania. Native speakers constitute about 5% of the population.

¹⁰RELIGIONS

Under the constitution, Islam is Libya's official religion and the government publicly supports a preference for a moderate practice of Islam. About 97% of the people are Sunni Muslim. In an effort to eliminate alternative political power bases, the government banned the once powerful Sanusiyya Islamic order. Libyan leader Colonel Mu'ammar Al-Qadhafi then established the Islamic Call Society, which is the Islamic arm of the government's foreign policy. The ICS's main goal was to promote a moderate form of Islam, reflecting the views of the government.

Though other religions are generally tolerated, the government places a number of restrictions, which essentially limit the practice of non-Muslim faiths. There are no known places of worship for the small number of Hindus, Baha'is and Buddhists within the country. Proselytizing is prohibited. Members of non-Muslim faiths are, however, free to worship within their own homes. There are about 100,000 Christians in the country, with about half of them being Roman Catholics. Other denominations include Anglican and Coptic and Greek Orthodox. There is also a very small Jewish community.

¹¹TRANSPORTATION

Transportation varies from dirt tracks suitable for camels and donkeys to a coastal highway extending for 1,822 km (1,132 mi) between the Tunisian and Egyptian borders. At the end of 1968, this highway was connected with a north-south road to Sabhā. Further extensions to Murzūq and Ghat were later completed, as



LOCATION: 19°30′ to 33° N; 9°30′ to 25° E. BOUNDARY LENGTHS: Mediterranean coastline, 1,770 kilometers (1,100 miles); Egypt, 1,115 kilometers (693 miles); Sudan, 383 kilometers (238 miles); Chad, 1,054 kilometers (655 miles); Niger, 354 kilometers (220 miles); Algeria, 982 kilometers (610 miles); Tunisia, 459 kilometers (285 miles).

TERRITORIAL SEA LIMIT: 12 miles, but all of the Gulf of Sidra south of 32°30′ is claimed.

well as a spur to Birāk. In 1973, a 350-km (217-mi) road between Nalut and Ghadamis was completed. Roads also connect the Cyrenaica coastal centers with the interior. In all, there were an estimated 24,484 km (15,214 mi) of roads in 2002, of which 6,798 km

(4,224 mi) were paved. In 2003, there were 368,600 private cars and 354,000 commercial vehicles registered in the country.

As of 2004, Libya had no operating railways, following the closure in the mid-1960s of two railway lines and the dismantling of

the rest. However, work has begun on seven new standard gauge lines, totaling 2,757 km (1,715 mi), which it is hoped, will be completed by 2008.

The main ports are Tripoli, Banghāzī, Qasr Ahmad (the port for Miṣratāh), and Tobruk. Crude oil export terminals include Port Brega (Marsá al-Burayqah) and Ras Lanuf. Since 1973, Tripoli's harbor has been developed considerably. As of 2005, Libya's merchant fleet had 17 vessels of 1,000 GRT or more, totaling 129,627 GRT

In 2004, there were an estimated 139 airports. As of 2005, a total of 59 had paved runways, and there were 2 heliports. Libya's two international airports are Tripoli Airport (34 km/21 mi south of Tripoli) and Benina Airport (19 km/12 mi from Banghāzī). In 1968, a new airport at Sabhā in the Fezzan was opened. Libyan Arab Airlines, established in 1965, operates to neighboring Arab countries, central and southern Africa, and Europe. Many major world airlines serve Libya. There is also regular domestic service, with airports at Tobruk, Port Brega, Ghat, Ghadamis, Miṣratāh, and Al Baydā. In 2003, about 627,000 passengers were carried on scheduled domestic and international flights.

¹²HISTORY

Archaeological evidence indicates that a Neolithic culture, skilled in the domestication of cattle and the cultivation of crops, existed as far back as 6000 BC along the Libyan coast. To the south, in what is now the Sahara, hunters and herdsmen roamed what was then a well-watered savanna. Increasing desiccation and the coming of the Berbers about 2000 BC presumably, from southwestern Asia, ended this period. The pharaohs of the so-called Libyan dynasties who ruled Egypt (c.950–720 BC) are thought to have been Berbers. Phoenician seafarers, who arrived early in the first millennium BC, founded settlements along the coast, including one that became Tripoli.

Around the 7th century BC, Greek colonists settled in Cyrenaica. In succeeding centuries, the western settlements fell under the sway of Carthage; the eastern settlements fell to the Egyptian dynasty of the Ptolemies in the 4th century BC. When the Romans defeated Carthage in the Punic Wars of the 3rd and 2nd centuries BC, they occupied the regions around Tripoli. In 96 BC, they forced Egypt to surrender Cyrenaica, and Roman influence later extended as far south as the Fezzan. Libya became very prosperous under Roman rule; with the decline of Rome, western Libya fell in the 5th century AD to Germanic Vandal invaders, who ruled from Carthage. In the 6th century, the Byzantines conquered the Vandals and ruled the coastal regions of Libya until the Arab conquest of the 7th century. The Arabs intermixed with the Berbers, who were gradually absorbed into the Muslim Arab culture.

Western Libya was administered by the Aghlabids of Tunisia in the 9th century, and by the Fatimids of Tunisia and then Egypt in the 10th. During the 11th century, invasions by two nomadic Arab peoples, the Banu Hilal and Banu Sulaym, destroyed many of the urban and agricultural areas. Normans from Sicily occupied Tripoli and surrounding regions in 1145 but were soon displaced by the Almohads of Morocco; during the 13th century, the Hafsids of Tunisia ruled western Libya. The eastern regions remained subject to Egyptian dynasties. In the 16th century, Spanish invaders seized parts of the coast, turning over control of Tripoli to the crusading Knights of the Order of St. John of Jerusalem. The

Ottoman Turks occupied the coastal regions in 1551, ruling the country until 1711, when Ahmad Qaramanli, of Turkish origin, wrested semiautonomous status from Istanbul. Pirate captains, operating out of Tripoli, raided the Mediterranean and the Italian coasts. The Qaramanlis ruled until 1835, when the Ottomans again assumed control.

In September 1911, the Italians invaded Libya, meeting fierce resistance from both Turks and indigenous Libyans. A peace treaty of 17 October 1912 between Turkey and Italy placed Libya formally under Italian rule, but the Libyans continued their resistance. Led by a Muslim religious brotherhood, the Sanusi, the Libyans (with some Turkish help) fought the Italians to a standstill during World War I. Following the war, and particularly after the accession of Benito Mussolini to power in Italy, the Italians continued their often-brutal efforts to conquer Libya. In 1931, 'Umar al-Mukhtar, a leader of the Sanusi, was captured and executed, and in 1932 the Italian conquest was completed. In World War II, Libya became a main battleground for Allied and Axis forces, until it was occupied by victorious British and Free French troops. The Treaty of 1947 between Italy and the Allies ended Italian rule in Libya and, when the Allies could not decide upon the country's future, Libya's fate was left to the UN. On 21 November 1949, the UN General Assembly voted that Libya should become an independent state. On 24 December 1951, Libya gained independence, with Muhammad Idris al-Mahdi as-Sanusi as king. In 1959 significant oil discoveries were made.

On 1 September 1969, a secret army organization, the Free Unionist Officers, deposed the king and proclaimed a republican regime. On 8 September, the Revolutionary Command Council (RCC) announced the formation of a civilian government. This government resigned on 16 January 1970, and a new cabinet was formed under Col. Mu'ammar al-Qadhafi, chairman of the RCC. Later that year, the United Kingdom and the United States closed their military installations. On 15 April 1973, Qadhafi called for a "cultural revolution" based on Islamic principles. In subsequent months, hundreds of "people's committees" were established to oversee all sectors of the nation's political, cultural, and economic life. In April 1974, Qadhafi withdrew from the supervision of daily administrative functions (these were assumed by Maj. Abdul Salam Jallud), but he remained the effective head of state of Libya.

Qadhafi sought to make Libya the axis of a unified Arab nation. Union was achieved with Egypt, Tunisia, Morocco, Syria, and Sudan at various times, but only on paper. Subsequent relations with the many Arab nations, including Egypt and Tunisia, have often been tense. Libya itself, despite rhetorical support for radical Palestinians, has stayed on the sidelines in Arab-Israeli conflicts.

Qadhafi has been equally active in Africa. In 1973, he annexed from Chad the disputed Aouzou Strip, an area that may contain rich deposits of uranium. In 1979, his armed forces tried unsuccessfully to prop up the failing regime of Idi Amin in Uganda. Libya sent over 10,000 troops into Chad in 1980 in support of the regime of Goukouni Oueddei, and a union of the two nations was proposed. Intense international pressure, however, led to a Libyan withdrawal in November 1981. After the fall of Oueddei's regime in June 1982, Qadhafi provided military support for Oueddei's efforts to topple the new French-backed government in Chad. Libya's and Oueddei's forces were in control of much of northern

Chad until 1987, when Chadian forces ousted them, capturing or destroying \$1 billion in Libyan military equipment, and attacking bases inside Libya itself. In 1989, after acknowledging his error in moving into Chad, Qadhafi agreed to a cease-fire and the submission of the dispute over the Aouzou Strip to the Court of International Justice. The Court settled the dispute in Chad's favor in 1994.

Qadhafi has been accused of supporting subversive plots in such countries as Morocco, Niger, Sudan, Egypt, Tunisia, Ghana, Burkina Faso, Nigeria, Gambia, Somalia, Senegal, and Mali and of providing material support for a variety of insurgents, including the Irish Republican Army, Muslim rebels in the Philippines, and Japanese and German terrorists. Qadhafi did find some support in small, poor black African countries, eager for Libyan aid. In 1982, however, he suffered a setback when the annual OAU summit scheduled for Tripoli failed to convene because of disputes over Libya's policies in Chad and its support of Polisario guerrillas in Western Sahara. As a result, Qadhafi was denied his term as OAU chairman. In contrast, in February 1997 in a deliberate jab at the UN Security Council's sanctions against Libya over the Lockerbie bombing affair, the OAU Ministerial Council met in Tripoli, the first time this meeting had been convened outside of its headquarters in Addis Ababa, Ethiopia.

In 1981, two Libyan jets were shot down by US fighters over the Gulf of Sidra, an arm of the Mediterranean claimed by Qadhafi as Libya's territorial waters. In 1982, the United States, charging Qadhafi with supporting international terrorism, banned oil imports from Libya and the export of US technology to Libya. In January 1986, the United States, citing "irrefutable evidence" of Libyan involvement in Palestinian attacks on airports in Rome and Vienna in the previous month, ordered all Americans to leave Libya and cut off all economic ties as of mid-1986. In March, a US naval task force struck four Libyan vessels after US planes entering airspace over the Libyan-claimed Gulf of Sidra were fired upon. On 15 April, following a West Berlin bomb attack in which US servicemen were victims, US warplanes bombed targets in Tripoli and Banghāzī. Libya said that Qadhafi's daughter was killed and two of his sons were wounded in the attack. Qadhafi survived several reported assassination and coup attempts in the 1980s and 1990s as well as the opposition of Islamist groups, which prompted him to crack down on militants in 1993.

Qadhafi's most serious challenge in the recent past was the tough sanctions imposed since 1992 and 1993 on Libya by the UN Security Council after he refused to surrender two men suspected in the terrorist bombing of a Pan American passenger jet over Lockerbie, Scotland, in 1988. The UN resolutions (nos. 731 and 883) prohibited sales of equipment and air travel to Libya and froze its overseas bank deposits but significantly, did not ban sales of petroleum products. Throughout the period of the sanctions the United States repeatedly attempted to persuade the UN to impose an oil embargo against Libya, but it was not successful. After numerous pleas to the UN by Arab and African countries and organizations to the UN Security Council to lift the sanctions, and numerous rounds of negotiations, in August 1998 Qadhafi agreed to eventually hand over the two Libyan suspects in the Lockerbie bombing for trial in the Netherlands before Scottish judges. The suspects were transferred to the Netherlands in April 1999. This decision led to an easing of tensions, with a suspension of the UN

sanctions (although they were not lifted at the time) and Britain resuming full diplomatic relations in July 1999. The United States, however, remained committed to the branding of Libya as a supporter of international terrorism and therefore a pariah state. In January 2001, the Scottish court in the Netherlands found one of the two Libyan defendants guilty of involvement in the Lockerbie bombing, and sentenced him to life imprisonment. The other Libyan was acquitted. US president, George W. Bush, stated sanctions would remain in place not only until Libya compensated for the bombing of the aircraft, but also until Libya admitted guilt and expressed remorse for the act. In mid-2002, Libya stated that it was ready, in principle, to pay families of the victims of the bombing compensation in the amount of us\$2.7 billion (us\$10 million for each of the 270 victims). In August 2003, Libya accepted the responsibility for the actions of its officials and payment of the compensation to the victims' families. UN sanctions were lifted in September 2003, and US International Emergency Economic Powers Act (IEEPA) sanctions were lifted in September 2004.

In early September 1995, Libya began deporting thousands of Arab workers, primarily Palestinian, Sudanese, and Egyptian. In a speech on 1 September 1995, Qadhafi stated that foreigners (including some 30,000 Palestinians) were being expelled in order to create jobs for Libyans, although the move was widely interpreted as punishment of the PLO for holding peace talks with Israel. Qadhafi stated that many of those being deported were Islamic militant "infiltrators" posing as migrant workers. On 6 and 7 September, at least 30 people were killed in Banghāzī when armed Islamic militants battled Libyan security forces during a roundup of workers for deportation. By 11 September, 7,000 Egyptians had been expelled, and thousands of Palestinians were stranded either at sea or at the border with Egypt. The deportations continued into October, when 650 Palestinians were stranded aboard a ferry off the coast of Cyprus, and 850 were still camped on the Egyptian border.

In March 1996, as many as 400 prisoners—many of them government opponents and Islamic militants—broke out of a prison near Banghāzī. The ensuing clash with Libyan troops was viewed by many observers as an indication of significant antigovernment feeling in eastern Libya. The growth of the Islamist movement in Libya is cause for concern in the region and for Qadhafi's maintenance in power.

In May 2001, Libya sent troops into the Central African Republic to aid President Ange-Félix Patassé and his supporters, to regain power after a failed coup attempt. It withdrew its troops in December 2002; Qadhafi stated the mission of restoring peace and stability to the country had been achieved. That month, Libya denied allegations put forward by the Democratic Republic of the Congo (DROC) that it was sending troops and equipment into Congolese territory along the border with the Central African Republic. On 13 December, the DROC government wrote the UN Security Council to condemn Libya's actions and to demand an immediate withdrawal of Libyan troops from its territory. The DROC accused Libya of aiding the Movement for the Liberation of the Congo (MLC), a rebel group.

Qadhafi has long called for reforms in the Arab League, including the creation of a single Arab currency, the forging of closer ties between the Arab League and the African Union, and the use of

Arab military force against Israel if it does not agree to the "complete return of the Palestinians to their land."

In January 2003, Libya was elected by secret ballot to head the UN Commission on Human Rights. The votes were 33 in favor, 3 opposed, and 17 abstentions. This caused international controversy, and led to calls for reform of the UN. In 2006, plans were being made to create a new Human Rights Council to replace the UN Commission on Human Rights. The Human Rights Council is meant to be a standing body that would meet year-round to promote and protect human rights with a membership that excluded the worst human rights violators.

In December 2003, Libya publicly announced its intention to rid itself of weapons of mass destruction (WMD) and Missile Technology Control Regime (MTCR)-class missile programs. Since that time, it has cooperated with the United States, the United Kingdom, the IAEA, and the Organization for the Prohibition of Chemical Weapons toward these objectives. Libya also signed the IAEA Additional Protocol, and became a state party to the Chemical Weapons Convention.

¹³GOVERNMENT

The Libyan Arab Republic was established on 1 September 1969, and a new constitution was announced by the Revolutionary Command Council (RCC) on 11 December 1969. The constitution, which has been effectively superseded by the principles of Qadhafi's "Green Book," proclaimed Libya to be "an Arab, democratic, and free Republic, which constitutes part of the Arab nation and whose objective is comprehensive Arab unity." Supreme authority rested with the 12-member RCC, which appointed both the prime minister and cabinet. Qadhafi, as chairman of the RCC, was the effective head of state and commander in chief of the armed forces. In March 1977, the nation's name was changed to the Socialist People's Libyan Arab Jamahiriya, and the "authority of the people" was proclaimed by a newly convened General People's Congress (GPC). The people theoretically exercise their authority through a system of some 600 people's congresses and committees. At the top of this system is the GPC, which replaced the RCC as the supreme instrument of government. The 760 GPC members are chosen out of about 2,700 representatives of the basic people's congresses. All executive and legislative authority is vested in the GPC, but it meets for only two weeks a year and delegates most of its authority to its own Secretariat and to the General People's Committee, in effect the cabinet, which is appointed by the Secretariat. GPC members serve three-year terms. Voting for local people's congresses, whose elected members select members of the GPC, is mandatory for those over 18. In 1979, Qadhafi gave up his official post as secretary-general of the GPC to become a "private citizen." As "Leader of the Revolution," however, he remains the de facto head of state. He also remains the commander of the armed forces and virtually all power is concentrated in him and his close advisers. In 1988, public discontent with shortages led Qadhafi to limit the authority of revolutionary committees, release many political prisoners, and remove restrictions on foreign travel and private enterprise.

In the 1990s Qadhafi saw his regime challenged by discontented military personnel and Islamist groups. Several assassination attempts have been reported, both within the military and from armed Islamist groups. His intolerance of opposition has continued. In March 1997 the GPC adopted the Charter of Honor, imposing collective punishment on Libyans convicted of crimes of disorder, such as sabotage, drug and arms trafficking, and "terrorists, criminals, saboteurs and heretics." The charter is clearly aimed at opponents of the regime.

¹⁴POLITICAL PARTIES

Political parties have not played an important role in Libya's history. All political parties were banned in 1947 by British administrators, but many groups soon emerged to debate their country's future. By 1949, the Tripolitanian National Congress Party, led by Bashir Sadawi, was the leading party. However, it was dissolved in 1952, following local disorders, after Libya's first election campaign.

In 1971, the RCC founded the Libyan Arab Socialist Union as an alternative to political parties. It was viewed as an organization to promote national unity but has functioned little since 1977. Seven exiled opposition groups agreed in Cairo in January 1987 to form a joint working group, but their work had no discernible impact on political conditions in Libya. The following groups have been in opposition to the government: Fighting Islamic Group, Islamic Martyrs' Movement, Libyan Baathist Party, Libyan Conservatives' Party, Libyan Democratic Movement, Libyan Democratic Authority, Libyan Democratic Conference, Libyan Movement for Change and Reform, Libyan National Alliance, Movement of Patriotic Libyans, National Front for the Salvation of Libya, Libya Islamic Group, and Supporters of God.

¹⁵LOCAL GOVERNMENT

Jamahiriya means "state of the masses" and politically implementing this system would involve a process of total decentralization of power, whereby all decisions would be left to the citizens via direct democracy. One source claims that in 1998 the GPC divided Libya into 26 governorates (Sha'biyah), each to be headed by the secretary of a people's committee. However, other sources differ on the structure of the local government. According to some sources, Libya is divided into 3 provinces, 10 governorates, and 1,500 administrative communes. One source lists a subdivision of 34 governorates. The CIA reports that there are 25 "municipalities," but notes that they may have been replaced by 13 "regions." There are municipal people's congresses, as well as vocational, production, professional, and craft people's congresses. Although in theory Qadhafi plans to decentralize power to the 600 popular congresses, most decision-making power is tightly controlled by the central government. The municipal people's congresses appoint people's committees to execute policy.

¹⁶JUDICIAL SYSTEM

The Proclamation of People's Authority designates the Holy Quran as the law of society. The Libyan legal system largely follows Egyptian codes and precedents. All cases relating to personal status are dealt with according to Muslim law. Minor civil and commercial cases were heard in summary courts by a sitting judge in each village and town until January 2005. Cases of the first instance are heard by courts of first instance, and appeals may be taken to courts of appeal. A separate body called the Shariah Court of Appeals hears cases appealed from the lower courts involving Islamic law. There is also a Supreme Court, consisting of a president and

judges appointed by the GPC. It may deal with constitutional and legislative questions referred to it and may hear administrative cases. Special revolutionary courts try political offenses.

The 1994 Purge Law provides for the confiscation of private assets above a certain amount. The law requires that the confiscated property should be given to the poor.

¹⁷ARMED FORCES

In 2005, the armed forces of Libya numbered 76,000 active and some 40,000 reserve personnel. The Army had an estimated 45,000 personnel armed with 2,025 main battle tanks, 120 reconnaissance vehicles, over 1,000 armored infantry fighting vehicles, 945 armored personnel carriers, and over 2,421 artillery pieces. The Navy had 8,000 personnel including the Coast Guard. Major naval units included 5 tactical submarines, 2 frigates, 4 corvettes and 23 patrol/coastal vessels. The Air Force numbered an estimated 23,000 active personnel, operating 374 combat capable aircraft, including 7 bombers, 229 fighters and 113 fighter ground attack aircraft. The service also had 60 attack helicopters. The military budget was \$620 million in 2005.

¹⁸INTERNATIONAL COOPERATION

Libya joined the United Nations on 14 December 1955 and is a member of ECA and several nonregional specialized agencies, such as the FAO, UNESCO, IAEA, IFC, ILO, the World Bank, and the WHO. The country joined the Arab League in 1953, the OAU (now the African Union) in 1963, and OPEC in 1962. In January 1968, it was a founding member of OAPEC, along with Saudi Arabia and Kuwait. Libya also belongs to the African Development Bank, the Arab Bank for Economic Development in Africa,

the Arab Fund for Economic and Social Development, the Council of Arab Economic Unity, the Community of Sahel and Saharan States (CENSAD), the Arab Maghreb Union, the New Partnership for Africa's Development (NEPAD), and G-77. The country is an observer in the WTO.

Libya has been listed as a State Sponsor of Terrorism by the United States, even though the government has offered strong commitments to the United Nations to renounce and fight against terrorism. Libya is part of the Nonaligned Movement. In environmental cooperation, Libya is part of the Basel Convention, the Convention on Biological Diversity, the London Convention, the Montréal Protocol, and the UN Conventions on Climate Change and Desertification.

¹⁹ECONOMY

Until the late 1950s, Libya was one of the poorest countries in the world. In 1950, per capita annual income was about \$40, while Libya's most valuable source of foreign earnings was the revenue received for leasing bases to the United Kingdom and United States (the bases were vacated in 1970). But with the discovery of the Zaltan oil field in 1959, the economic horizons of the country were dramatically enlarged. The first oil pipeline, from B'ir Zaltan to the coast, was opened in 1961. More oil fields were subsequently discovered, until in 1970 a peak oil output of 159.9 million tons was achieved. Production has fallen since then, but its value has increased, and Libya remains one of the world's leading oil producers. Petroleum, petroleum products, and natural gas accounted for almost all the value of exports and for one-quarter of

GDP in 2002. As of 2002, Libya had 12 oil fields with reserves of 1 billion barrels or more each, and two others with reserves of 500 million–1 billion barrels.

Until the late 1950s, about 80% of the population was engaged in agriculture and animal husbandry; in 1999, however, only 18% of the labor force was engaged in agricultural pursuits. Agriculture, forestry, and fishing represented only 5% of GDP in 1999. A massive water pipeline project, called the Great Man-made River (GMR) project was initiated in 1984, and was expected to take 25 years to complete. The GMR is built to carry water in a 427 km (267mi) pipeline from 225 underground wells to a 3.3 million liter (880,000 gallon) reservoir. This scheme envisaged providing irrigation large areas devoted to cereal cultivation. The government believed that this project would help Libya achieve self-sufficiency in grain (the country has to import at least 75% of its food needs). Total costs of the GMR were likely to exceed \$25 billion.

The GDP was believed to have fallen 20% during 1984–86 due to low oil prices. After 1985, growth rates fluctuated sharply, reflecting changes in the oil market. Growth in GDP fell by 3% in 1998 due, once again, to falling oil prices, but prices rose in 1999–2000, leading to an increase in export revenues and a rise in GDP growth to 3% in 2001. In 2002, Libya devalued the official exchange rate of the dinar by 51% to increase the competitiveness of its firms and to attract foreign investment. At the same time it cut its customs duty rate by 50% on most imports to offset the effects of the currency devaluation.

Between 1992 and 1999, during the UN-imposed air embargo, many large projects were postponed because of budget restrictions. Libya's isolation slowed the pace of oil exploration through the absence of major foreign oil companies. Lack of outlets limited the development of refineries, petrochemicals, and gas facilities. In 1999, the UN sanctions on Libya—an air and arms embargo—were suspended because of the extradition of two suspects in the bombing of the Pan Am flight over Lockerbie. Oil companies are eager to exploit Libya's resources, and Libya as of 2003 was actively courting foreign companies to help develop its production capacity from 1.5 million barrels per day to 2 million barrels per day over a five-year period. Libya is looking to cast itself as a key economic intermediary between Europe and Africa.

The economy expanded by 9.3% in 2004, up from 9.1% in 2003; in 2005, the GDP growth rate was estimated at 8.5%. The inflation rate was in the negatives for some years, and at -3.4% in 2004 it posed problems to the export sector. The unemployment rate was 30% and represented one of the main problems the government had to deal with. The oil sector continued to be the main foreign exchange provider, but revenues from it are unevenly distributed across the different layers of society. The country's geographic location and its poor soils limit agricultural output, which means that most of the food (75%) has to be imported.

²⁰INCOME

The US Central Intelligence Agency (CIA) reports that in 2005 Libya's gross domestic product (GDP) was estimated at \$48.2 billion. The CIA defines GDP as the value of all final goods and services produced within a nation in a given year and computed on the basis of purchasing power parity (PPP) rather than value as measured on the basis of the rate of exchange based on current dollars. The per capita GDP was estimated at \$8,400. The annual

growth rate of GDP was estimated at 8.5%. It was estimated that agriculture accounted for 7.6% of GDP, industry 49.9%, and services 42.5%.

Foreign aid receipts amounted to \$10 million or about \$2 per capita.

The World Bank reports that in 2003 household consumption in Libya totaled \$10.97 billion or about \$1,973 per capita based on a GDP of \$23.5 billion, measured in current dollars rather than PPP. Household consumption includes expenditures of individuals, households, and nongovernmental organizations on goods and services, excluding purchases of dwellings.

²¹LABOR

As of 2005, Libya's labor force totaled an estimated 1.64 million people. Unemployment as of 2004 was put at 30%. It was estimated that for 1997 (the latest year for which data was available), 17% of the workforce was in agriculture, with 29% in industry and 54% in the services sector. Foreign workers, who do much of the bluecollar and technical work, are not treated with equality under Libyan labor law, and may only stay in the country for the duration of their employment contracts. The largest employer is the government, which operates public utilities, public works, several banks, the port and harbor organizations, and other enterprises.

The National Trade Unions' Federation is the official trade organization, and any independent union or association is prohibited. All Libyan workers are required to join a trade union. Foreign workers may not join unions and have little protection. There is no collective bargaining; the government controls all employment matters. Strikes are not permitted. Foreign workers make up a large part of the labor force, but are subject to arbitrary treatment.

There is no information about the prevalence of child labor although the minimum age for employment is legally set at 18 years old. The maximum legal workweek is 48 hours. The average family wage is estimated at \$170 a month, but it is reported that employees are irregularly paid, especially in the public sector.

²²AGRICULTURE

Only about 1.2% of the country is cultivated. As of 2003, irrigation covered about 470,000 hectares (1,161,000 acres), or 22% of the cultivated area.

Agriculture is the only economic sector in which private ownership is still important. Cereals are grown in Tripolitania and Cyrenaica; agriculture in the Fezzan is concentrated in the oases. Virtually all crops are grown for domestic consumption. Nevertheless, most agricultural products must be imported; the cost, in 2004, was over \$1.1 billion. Estimated agricultural output in 2004, in tons, included potatoes, 195,000; tomatoes, 190,000; wheat, 125,000; and barley, 80,000. The 2004 production of fruits, in tons, included watermelons, 240,000; dates, 150,000; olives, 180,000; oranges, 44,000; and apples, 20,000.

Libya is investing a significant share of national revenues in agriculture in the hope of someday becoming agriculturally self-sufficient; cultivation has been changing from subsistence farming to highly mechanized operations. Development plans aim to increase irrigation and introduce and extend the use of advanced techniques; seeds and fertilizers have been subsidized. Areas singled out for development include the Al-Jifara Plain in Tripolitania; the Jabal Akhdar, east of Banghāzī; part of the Fezzan; and

the oases of Kufrah and Sarir. In the Kufrah oasis, large, untapped water reserves are being utilized to help provide fodder for sheep. In 1984, Libya embarked on a massive project to pipe water to the coast from underwater aquifers. The project was designed to transport 2 million cu m of water per day via 2,000 km (1,240 mi) of pipeline from 270 artesian wells in the east to connect Sirte and Banghāzī. The first phase was inaugurated in 1991 at a cost of \$5 billion; the total project is estimated to cost \$25 billion. In all, the scheme would provide 50 years of irrigation to the coastal areas, where 80% of Libya's agriculture is located.

A government agency markets farm produce and has authority to operate cooperatives and farms. The Agricultural Bank has been provided with sufficient capital to make short- and long-term loans easily available.

²³ANIMAL HUSBANDRY

Before the transformation of the economy by the discovery of oil, livestock was an important sector, providing transport, clothing, food, and skins for tents. South of the Jabal areas, a wide belt of drought-resistant vegetation extending across most of the country is still used by nomadic and seminomadic herdsmen for grazing. In the Fezzan, the nomads move about between oases or other places where vegetation is suitable for their animals. Libya's livestock are vulnerable to disease and drought, and in past years losses have reached as high as 60%.

The livestock population of Libya in 2005 included 4,500,000 sheep, 1,265,000 goats, 130,000 head of cattle, 47,000 camels, 45,000 horses, 30,000 donkeys, and 25 million chickens. Private dairy farms are allowed to operate, but their milk has to be sold to the state. The government maintains large poultry farms.

New strains of livestock and more efficient grazing practices are being encouraged. The government hopes its development plans will make Libya self-sufficient in meat supplies. Livestock products in 2005 included 142,000 tons of meat, 60,000 tons of eggs, and 130,000 tons of cow's milk.

²⁴FISHING

Fishing is of minor importance, but the government is actively supporting extension of fishing and related activities, including the construction of sardine canning factories and modern storage facilities in the principal ports and the creation of local fishing fleets. Libya's excellent fishing grounds contain tuna, sardines, and other fish. The catch was 33,671 tons in 2003. Landings of bluefin and bigeye tuna have sharply increased since 1990. The value of fish exports significantly rose from \$380,000 in 1990 to \$79.5 million in 2003.

²⁵FORESTRY

The only important forest areas in Libya are shrubby juniper growths in the Jabal Akhdar areas of Cyrenaica. A few conifers are found in more isolated districts. Tripolitania has some forest remnants in inaccessible regions. Encroaching sand dunes in the north create a need for afforestation, and many acacia, Aleppo pine, carob, cypress, eucalyptus, olive, and palm trees have been planted. Some 358,000 hectares (884,600 acres) of Libyan territory are classified as "forest," but almost all of this land could more properly be called maquis. Dune fixation, both for reforestation

and to preserve agricultural land, has been an important part of the forestry program.

Up to 1976, the government had planted 213 million seed-lings, mostly in western Libya. By 1981, 165,405 hectares (408,722 acres) of forest and 63,443 hectares (156,770 acres) of windbreak had been planted. During the 1980s, reforestation was proceeding at the rate of 32,000 hectares (79,000 acres) per year, but that rate slowed to 5,000 hectares (12,300 acres) during the 1990s. In 2004, roundwood removals were estimated at 652,000 cu m (23 million cu ft), of which 536,000 cu m (18.9 million cu ft) were used for fuel.

²⁶MINING

The nonfuel sector of the Libyan mining industry was negligible. Petroleum was Libya's leading industry in 2004, although oil production has fallen to under 50% of output in 1970. Libya was the third-largest crude oil producer in Africa, after Nigeria and Algeria. Nonhydrocarbon mineral production in 2004 consisted of lime, gypsum, hydraulic cement, salt, and sulfur (as a by-product of petroleum and natural gas). Estimated production in 2004 included: 1,026,000 metric tons of lime; 175,000 tons of gypsum; 15,000 metric tons of sulfur (by-product of petroleum and natural gas); 3,5 million metric tons of hydraulic cement; and 40,000 metric tons of salt. Libya had large reserves of iron ore in the Fezzan. The Wadi ash-Shatti iron ore deposit was estimated to contain 1,600 million tons of oolitic hematite, limonite, chamosite, and siderite with a grade range of 30%–48% iron. There were also deposits of magnesium salts (7.5 million tons) and potassium salts (1.6 million tons) in Maradah, south of the Port Brega oil terminal; potash in the Sirte Desert; and magnetite, phosphate rock, and sulfur.

²⁷ENERGY AND POWER

Libya is a major exporter of oil, mainly to Europe, mainly to Italy, Germany, France and Spain. The country is also a member of the Organization of Petroleum Exporting Countries (OPEC).

According to the Oil and Gas Journal, Libya's proven oil reserves, as of 1 January 2005, amount to 39 billion barrels. Although Libya has 12 oil fields, each with reserves of 1 billion barrels or more, plus two other fields with reserves in the 500 million to one billion barrel range, the country remains highly unexplored and is viewed as having excellent potential for additional oil discoveries.

Because Libya is a member of OPEC, its crude oil production is subject to a quota, which as of 1 November 2004, was placed at 1.445 million barrels per day. In 2004, Libya's oil output averaged an estimated 1.60 million barrels per day, of which crude oil accounted for 1.51 million barrels per day, and natural gas liquids at 65,000 barrels per day. Domestic oil demand in 2004 was estimated at an average of 237,000 barrels per day. Net exports in that year were estimated at an average of 1.34 million barrels per day

Libya's domestic refining sector that is made up of five refineries, with a combined capacity of around 380,000 barrels per day, which is greater than its domestic consumption and allows to country to export refined petroleum products. The five refineries and their crude refining capacities are: the Ras Lanuf facility on the Gulf of Sirte (220,000 barrels per day); the Az Zawiya refinery (120,000 barrels per day); the Tobruk refinery (20,000 barrels per day); the Brega (Libya's oldest at 10,000 barrels per day); and

the Sarir (10,000 barrels per day). Libya is also a direct distributor and producer of refined products in Germany, Switzerland, Italy and Egypt.

In addition to oil, Libya has large proven reserves of natural gas, which as of 1 January 2005, were estimated, by the Oil and Gas Journal, to contain 52 trillion cu ft. However, these reserves are thought to be larger because they are largely unexplored and unexploited. These potential reserves have been placed by Libyan experts at between 70 to 100 trillion cu ft. In 2002, natural gas output was estimated at 219 billion cu ft, with domestic demand in that year estimated at 197 billion cu ft. Libya is looking to expand its output of natural gas, in part as a replacement for oil in electric power generation, thus freeing up more oil for export, and for natural gas exports to Europe.

Libya's electric power generating sector is marked by rapidly increasing demand that has resulted in widespread power shortages. All of the country's existing power stations use conventional thermal fuels. Most facilities use oil, but others have been converted to use natural gas. Total electric power generating capacity in 2002 was estimated at 4.710 million kW, with output in that year at 14.424 billion kWh. Demand for electric power in Libya is growing rapidly at a rate of about 6–8% per year. In 2002, demand for power came to 13.414 billion kWh. By 2010, demand for power in Libya is anticipated to reach 5.8 GW and 8GW by 2020.

²⁸INDUSTRY

Libyan manufacturing industries developed significantly during the 1960s and 1970s, but fell far behind the petroleum sector of the economy in the 1980s. Non-oil manufacturing and construction sectors accounted for about 20% of GDP in 2002.

Libya is Africa's largest oil producer. Libya's oil and gas potential is vast and the country remains largely underexplored. The country's proven oil reserves are 29.5 billion barrels and production is 1.4 million barrels per day. Among the many industries utilizing petroleum products is a natural gas liquefaction plant which went into operation in 1971 at Marsá al-Burayqah (Port Brega). Libya is a direct producer of refined products in Italy, France, Germany, Spain, and Switzerland. The refining sector was adversely affected by the UN embargo; several projects for expanding domestic refining were delayed. When UN sanctions were suspended in 1999, foreign oil companies showed a keen interest in investing in the exploration and production of oil in Libya.

The petrochemicals industry is centered at the Marsá al-Buray-qah plant, which produces methanol, ammonia, and urea. Despite the fact that the plant operates at only 35% of capacity, its production of urea and ammonia far exceeds domestic demand. A major plant producing ethylene, propylene, and butene was opened at Ras Lanuf in 1987. A second phase of the Ras Lanuf complex was to produce benzene, butadiene, methyl tertiary butyl ether (MTBE), and butane-1, but as of 2000, it was not complete. The Abu Kammash petrochemical complex produces ethylene dichloride (EDC), polyvinyl chloride (PVC), and vinyl chloride monomer (VCM). The iron and steel complex at Miṣratāh began operations in 1990. Large natural gas reserves were underdeveloped in 2002; a pipeline network was expected to be planned by 2006.

Libya's other manufacturing industries are small, lightly capitalized, and devoted primarily to the processing of local agricultural products (tanning, canning fruits and vegetables, milling flour,

and processing olive oil), and to textiles, building materials, and basic consumer items. Handicraft products include carpets and rugs, silver jewelry, textiles, glassware, and leather goods.

Industry accounted for 49.9% of economic output in 2005, followed by services with a 42.5% share. Agriculture continued to be the weakest economic sector, with just a 7.6% share in the GDP. Oil and gas carry the lion share of industrial output, accounting for around 33% of the GDP. The non-oil manufacturing and construction sectors had expanded and by the early 2000s they included the production of petrochemicals, iron, steel, and aluminum.

²⁹SCIENCE AND TECHNOLOGY

There is a predominance of foreign labor in scientific and technical positions. Al-Fatah University at Tripoli (founded in 1973) has faculties of science, engineering, agriculture, medicine, pharmacy, veterinary medicine, nuclear engineering, and petroleum and mining engineering. The University of Garyounis at Banghāzī (founded in 1955) has faculties of science and engineering. Bright Star University of Technology at Marsá al-Burayqah (founded in 1981) has faculties of basic engineering science, electrical and electronic engineering, mechanical and production engineering, chemical engineering, and petroleum engineering. Al-Arab Medical University at Banghāzī was founded in 1984. Sabhā University has faculties of science, agriculture, medicine, and engineering. A posts and telecommunications institute is at Tripoli.

Despite its abundant oil and gas reserves, Libya is highly interested in nuclear power. A 10-MW research reactor is located at Tajura.

³⁰DOMESTIC TRADE

Tripoli, the leading port and transportation center, is the focus of trading activities. In 1978, Qadhafi announced that individuals should cease engaging in trade or marketing, and in 1979 the private import-export trade was banned. In 1981, all shops were closed and replaced by huge supermarkets with stocks purchased by the state. About a dozen basic commodities are price-subsidized, and a rationing system was established in 1984. Because of an acute shortage of consumer goods, including food staples, some private stores were allowed to reopen by 1987. The nation depends heavily on imports for basic food products, since the agricultural sector only provides for about 25% of the nation's food supply as of 2002. The sale of alcohol is prohibited.

An annual international trade fair is held in Tripoli each March. Normal business hours are 7 am to 2 or 2:30 pm, Saturday through Thursday. Banks are open Saturday through Thursday from 8:30 am to 12:30 pm in winter and from 8 am to 12 pm in summer. Summer banking hours also include 4 to 5 pm, Saturday through Wednesday.

³¹FOREIGN TRADE

Libya has long enjoyed a favorable trade balance because of exports of crude oil, mostly to Europe. Crude petroleum and petroleum products make up the majority of Libya's export commodity

Principal Trading Partners - Libya (2000)

(In millions of US dollars)

Country	Exports	Imports	Balance
World	10,194.9	3,731.5	6,463.4
Italy-San Marino-Holy See	4,343.8	713.1	3,630.7
Germay	1,556.2	440.5	1,115.7
Spain	1,555.0	121.6	1,433.4
Turkey	769.3	36.2	733.1
Tunisia	423.2	189.9	233.3
Greece	270.7	27.4	243.3
United Kingdom	233.6	216.0	17.6
Malta	76.5	39.1	37.4
Netherlands	70.0	87.0	-17.0
Egypt	57.1	68.8	-11.7

(...) data not available or not significant.

SOURCE: 2003 International Trade Statistics Yearbook, New York: United Nations, 2004.

market (93%). Other exports include natural and manufactured gas (3.1%), hydrocarbons (1.5%), and fertilizers (1.1%).

In 2005, exports reached \$31 billion (FOB—free on board), while imports grew to \$11 billion (FOB). The bulk of exports went to Italy (37%), Germany (16.6%), Spain (11.9%), Turkey (7.1%), and France (6.2%). Imports mainly came from Italy (25.5%), Germany (11%), South Korea (6.1%), the United Kingdom (5.4%), Tunisia (4.7%), and Turkey (4.6%).

³²BALANCE OF PAYMENTS

Libya customarily registered balance-of-payments surpluses from 1962 until 1981, thanks to large trade surpluses derived from the export of oil. Declining oil production caused payments deficits

(In Millions of US dollars)				
Current Account			2,136.0	
Balance on goods		2,974.0		
Imports	-4,302.0			
Exports	7,276.0			
Balance on services		-930.0		
Balance on income		311.0		
Current transfers		-219.0		
Capital Account				
Financial Account			-1,045.0	
Direct investment abroad		-226.0		
Direct investment in Libya		-128.0		
Portfolio investment assets		-3.0		
Portfolio investment liabilities				
Financial derivatives				
Other investment assets		-315.0		
Other investment liabilities		-373.0		
Net Errors and Omissions			-403.0	
Reserves and Related Items			-688.0	

SOURCE: Balance of Payment Statistics Yearbook 2004, Washington, DC: International Monetary Fund, 2004.

from 1981 to 1984. The services and transfers accounts are in deficit because of travel by Libyans abroad, transportation costs, payments to foreign contractors, and remittances by foreign workers. The capital account is also usually in deficit because of Libyan aid and investment abroad. Foreign debt is difficult to calculate because trade debts are often settled by the barter supply of oil.

The US Central Intelligence Agency (CIA) reported that in 2001 the purchasing power parity of Libya's exports was \$13.1 billion while imports totaled \$8.7 billion resulting in a trade surplus of \$4.4 billion.

The International Monetary Fund (IMF) reported that in 1999 Libya had exports of goods totaling \$6.76 billion and imports totaling \$4 billion. The services credit totaled \$55 million and debit \$918 million.

Exports of goods totaled \$17 billion in 2004, up from \$15 billion in 2003. Imports grew from \$7 billion in 2003, to \$9 billion in 2004. The resource balance was consequently positive, and fairly constant in both years—\$8 billion. A similar trend was registered for the current account balance, which improved slightly from \$3.6 billion in 2003, to \$3.8 billion in 2004. Foreign exchange reserves (excluding gold) grew to almost \$26 billion in 2004, covering more than three years of imports.

³³BANKING AND SECURITIES

The Central Bank of Libya, established in 1956, supervises the national banking system, regulates credit and interest, and issues bank notes. It also regulates the volume of currency in circulation, acts as a banker to the government, provides clearinghouse facilities for the country's commercial banks, and administers exchange control. Since 5 August 1962, the bank has been vested with a monopoly in the import of fine gold.

Libya formerly had branches of many Arab, Italian, and British commercial banks; they were nationalized in 1969. The government ruled that 51% of the capital of each should be taken over by the government, which paid the value of this share. Thus, the Banco di Roma became Umma Bank, Barclays Bank eventually became Jamahiriya Bank, and the Banco di Sicilia became the Sahara Bank. The commercial department of the Central Bank was merged with two small banks to form the National Commercial Bank. In 1972, a reorganization of the commercial banks left the Jamahiriya and Umma banks owned by the Central Bank of Libya; two other institutions, the Sahara Bank and the Wahda Bank, were jointly owned by the Central Bank and private interests.

The National Agricultural Bank, established in 1957, provides advice and guidance on agricultural problems, advances loans to farm cooperatives, and generally assists the agricultural community. The Industrial and Real Estate Bank, founded in 1965, made loans for building, food-processing, chemical, and traditional industries; later it was divided into the Savings and Real Estate Bank and the Development Bank. A decree in 1966 abolished interest on loans made by the government development banks. In 1972/73, the government created the Libyan Arab Foreign Bank, later renamed Jamahiriya Foreign Bank, owned by the Central Bank of Libya, to invest in foreign countries. In 1981, its role in foreign investment was taken over by the Libyan Arab Foreign Investment Co.

In 1997, in addition to the central bank, there were eight other banks in Libya: the Agricultural Bank, Jamahiriya Bank, Libyan Arab Foreign Bank, National Commercial Bank, Sahara Bank, Savings and Real Estate Investment Bank, Umma Bank, and Wahda Bank. In 1994, Libyan financial assets frozen in the United States alone amounted to some \$1 billion. Interest rates are fixed by the central bank, which has applied a discount rate of 5% since 1980. The maximum lending rate for secured loans and overdrafts currently stands at 7%.

The International Monetary Fund reports that in 2001, currency and demand deposits—an aggregate commonly known as M1—were equal to \$11.3 billion. In that same year, M2—an aggregate equal to M1 plus savings deposits, small time deposits, and money market mutual funds—was \$15.2 billion. The money market rate, the rate at which financial institutions lend to one another in the short term, was 4%. The discount rate, the interest rate at which the central bank lends to financial institutions in the short term, was 5%.

There are no securities exchanges in Libya.

³⁴INSURANCE

In 1995, all classes of insurance were available through the Libya Insurance Co. and Al-Mukhtar Insurance Co., both state enterprises. All licensed vehicles require third-party liability insurance, and all imported goods must be insured.

³⁵PUBLIC FINANCE

The fiscal year follows the calendar year. There are two budgets, one for ordinary expenses, the other (and larger one) for development. By law, 15% of total oil revenue is put aside yearly into the country's reserves, while 70% of the remainder goes to development expenditures. All non-oil revenues are assigned to cover ordinary expenditures, and any shortfall is made up by transferring some of the petroleum revenues from the development budget. If funds from petroleum revenues are not sufficient to cover development expenses, some planned projects are postponed. Although Libya has used part of its oil revenue to finance internal development (new schools, hospitals, roads) much has been wasted. Limited privatization continued in 1993, involving the sale of some parastatal assets. In 1999, Libya announced the need for \$150 billion of investment in the economy in order to retain a growth rate of 5%; 60-70% of the funds were to be financed by public monies.

The US Central Intelligence Agency (CIA) estimated that in 2005 Libya's central government took in revenues of approximately \$25.3 billion and had expenditures of \$15.4 billion. Revenues minus expenditures totaled approximately \$9.8 billion. Public debt in 2005 amounted to 8% of GDP. Total external debt was \$4.267 billion.

³⁶TAXATION

Individual income taxes are levied at different rates for income from real estate, agriculture, commerce, industry, crafts, independent professions, and wages and salaries. Corporate taxes range from 20–60%. Also levied are a 16.7% royalty on petroleum pro-

duction, a general income tax of up to 90% and a Jihad tax. Indirect taxes in 2002 were mainly sales taxes at various rates.

³⁷CUSTOMS AND DUTIES

As of 1996, the average weighted tariff was 21.3%. Import controls remain extremely tight, even by regional standards, keeping Libya a difficult place to do trade.

Libya has a single-column tariff schedule. Goods from all countries are subject to the same duties. Also levied are customs surcharges totaling 15% of the application customs duties. Almost all customs duties are ad valorem.

³⁸FOREIGN INVESTMENT

Outside of the oil industry, foreign investment in Libya is limited. No foreign investment is allowed in certain areas, including banking, insurance, domestic commerce, and foreign aid. A minimum of 51% of the capital of joint stock companies must be held by Libyans and the chairman of the board of directors must be a Libyan national.

With the massive increase in oil revenues in the 1970s, Libya became a major exporter of capital. Economic cooperation agreements were signed with many African countries and in 1976 Libya purchased 10% of the shares of the Italian auto company Fiat; it sold its Fiat holdings in 1986 for about \$3 billion.

In 1999, with the lifting of international sanctions on Libya, Qadhafi called for foreign investment in the energy sector (hydrocarbons, power, and water). He also encouraged investment in telecommunications, transport, and electricity generation. Under the current prime minister, Ghanem, a large part of the national companies was privatized, and the economy as a whole is considered to be ripe for modernization and foreign investment. Many international oil companies (e.g. Shell) have recently returned to Libya and the tourism sector will likely benefit from investments in hotels and infrastructure.

³⁹ECONOMIC DEVELOPMENT

Under Libya's first five-year development plan (1963-68), several long-run measures were taken to raise industrial production and to expand and improve the quality of agriculture. Of the government's oil revenue, 70% was earmarked for the development plan. Of this total, 23% was allocated for public works, 17% for agriculture, 16% for communications, 13% for education, 7% for public health, and 4% for industry. The 1972-75 development plan targeted a growth of 11% annually in GDP. Investment was allocated as follows: industry and mineral resources, 15%; agriculture, 14%; communications, 14%; housing, 11%; petrochemicals, 11%; and education, 9%. The 1976-80 development plan invested principally in agriculture, 20%; communications, 14%; industry, 13%; and housing, 12%. The 1981-85 development plan called for investment in industry, 23%; agriculture, 18%; communications, 12%; and electricity, 12%. The drop in oil income caused a contraction in planned projects, however. The plan for 2001-05 foresaw \$35 billion total of investments, mostly in hydrocarbons, power, and water, with a projected GDP growth rate of 5%.

In 1980, Libyan bilateral aid to developing countries totaled 0.90% of GNP. In 1981, however, the total was only 0.39% of GNP. In 1981, Libya also contributed funds to multilateral aid organizations, principally to the Arab agencies and the OPEC Fund. As of

1987, the investments of the Libyan Arab Foreign Investment Co. included 30 companies in Arab countries. There are also significant Libyan holdings in African countries.

According to BIS, Libya increased its deposits in foreign banks in 1986, while at the same time reducing its outstanding debt. By 1989 Libya's net creditor position with BIS reporting banks had declined almost two-thirds in 1987. However, rising deposits in 1990 reflecting soaring oil revenues because of the Persian Gulf crisis, combined with reduced liabilities, led to a positive net balance. Due to the decline in oil export receipts in 1991, this surplus was reduced by one-third. Frozen assets in US banks netted \$1 billion in 1994. The 1999 lifting of sanctions saw increased foreign investment.

In 2003, the government planned to diversify the economy away from its total dependence on oil, which accounts for 95% of Libya's foreign currency. Tourism was one sector of the economy targeted for development, and those working in the industry have encouraged the formation of commercial banks to finance tourism projects. The Tourism Development Bank, 80% of whose shares are held by the private sector, was one example of this initiative. Qadhafi in 2003 urged Libyans to undertake investment projects such as road and port projects, and communication and industrial production projects. The oil sector was not to be privatized, but rather open to investment, while the public sector would not be entirely dismantled, but would work with the private sector. Qadhafi reaffirmed the need to establish people's socialism as the foundational economic structure of society, whereby companies would not be owned by the state, but by the people who run them, assisted by foreign investors where necessary. Libya initiated a \$35 billion investment plan for 2002-05. In July 2004, Libya applied for membership in the WTO; as of late 2006, the Working Party committee to consider the application had not met.

The economy was expected to expand vigorously. Thus, by 2006, the GDP growth rate was projected to be 8.1%—the result of slower output in the oil sector.

⁴⁰SOCIAL DEVELOPMENT

By law, all employees are entitled to sickness, invalid, disability, death, and maternity benefits and unemployment payments. The cost of these programs is shared by employers, employees, and the government. Survivor benefits are paid to widows, siblings, or sons. Rehabilitation programs are provided for sick and disabled employees to provide them with new employment opportunities. Lump sum grants are provided for maternity, births, and funerals. There is no statutory benefits for unemployment, and there are limited family benefits under Social Care Fund legislation.

Despite a constitutional proclamation providing equality for women, customary Muslim restrictions still apply. Women are granted full legal rights, but few women work outside of the home, and those who do remain in low-paid positions. There is evidence to suggest that younger, urban women are gradually becoming more emancipated. Younger women in urban areas have largely discarded the veil, although in rural areas it is still widely used. Women still must obtain their husband's permission in order to leave the country. Violence against women remains a serious problem and is not discussed publicly.

There have been many reports of continuing human rights violations, including torture. Under Libyan law, persons may be de-

Libya 399

tained incommunicado for unlimited periods, and the government has defended its practice of imprisoning political dissenters. Citizens do not have the right to legal counsel or to fair public trials. The government discriminates against ethnic and tribal minorities, and restricts freedom of speech, press, movement, assembly, religion, and association.

⁴¹HEALTH

In 2004, there were an estimated 129 physicians, 360 nurses, 14 dentists, and 25 pharmacists per 100,000 people. Approximately 72% of the population had access to safe drinking water and 97% had adequate sanitation.

Widespread diseases include typhoid, venereal diseases, and infectious hepatitis. In 1992, the UN approved trade and air traffic embargoes affecting the economy and health care system. With the assistance of the World Health Organization, Libya has eradicated malaria, once a major problem. Tuberculosis is still prevalent.

As of 2002, the crude birth rate and overall mortality rate were estimated at, respectively, 27.6 and 3.5 per 1,000 people. The infant mortality rate was 24.6 per 1,000 live births in 2005. The fertility rate in 2000 was 3.5 children per woman during her childbearing years. The maternal mortality rate was estimated at 75 per 100,000 live births. The average life expectancy was 76.50 years in 2005. Immunization rates for children up to one year old were: diphtheria, pertussis, and tetanus, 96%, and measles, 92%. Diarrheal diseases took the lives of 4,683 Libyan children under five years of age in 1995.

The HIV/AIDS prevalence was 0.30 per 100 adults in 2003. As of 2004, there were approximately 10,000 people living with HIV/AIDS in the country.

⁴²HOUSING

Increasing urbanization has created slum conditions in the major cities. There have been slum clearance and building projects since 1954. Around 125,000 new homes were built between 1969 and 1977. Low-income families were allowed to buy ready-made houses from the state at 10% of cost or to build their own homes with interest-free loans. Real estate was the main area of private investment until 1978, when most tenants were made owners of their residences. The state paid full compensation to landlords for confiscated property and resold it to tenants at subsidized prices. As of the late 1980s, the last period for which housing information was available, total housing units numbered 700,000 with 5.6 people per dwelling.

⁴³EDUCATION

When Libya attained independence, about 90% of its population was illiterate, and there were few university graduates. Since then, the government has invested heavily in education, which is free at all levels. In 1985, the number of years of compulsory schooling was increased from six to nine years. Many students are enrolled in kindergarten programs of one or two years. Basic (primary) education covers nine years of study. This is followed by four years of specialized secondary education or four years of vocational school. The academic year runs from September to June.

In 2001, about 8% of children between the ages of four and five were enrolled in some type of preschool/kindergarten program. In 1994, primary schools had 1,357,040 pupils. Secondary schools

had 310,556 pupils in 1992. Of these, 26,393 were in teacher training schools and 94,961 were in vocational schools. There has been a rapid increase in the number of students attending vocational schools, from 16,008 in 1980 to 118,564 in 1993.

The two main universities are Al-Fatah University and University of Garyounis in 1976. The Bright Star University of Technology at Marsá al-Burayqah was founded in 1981. There were also two higher institutes of technology and one of mechanical and electrical engineering. In 2003, about 58% of the tertiary age population were enrolled in some type of higher education program. The adult literacy rate for 2004 was estimated at about 81.7%, with 91.8% for men and 70.7% for women.

As of 2003, public expenditure on education was estimated at 2.7% of GDP.

⁴⁴LIBRARIES AND MUSEUMS

The National Library in Banghāzī holds 150,000 volumes, including the official documents of the Arab League. The public library in Banghāzī had 14,000 volumes in 2002. Libya's largest library, with 295,000 volumes in 2002, is at the University of Garyounis; at that time, the Government Library in Tripoli had 37,000 volumes. The National Archives, which have an extensive collection of documents relating to the history of Tripolitania under Ottoman rule, are in Tripoli. In addition, France and Italy maintain cultural centers with libraries in the national capital. The Libyan Studies Center in Tripoli holds 100,000 volumes.

The museums exhibit mainly antiquities excavated from various Greek, Roman, Byzantine, and Arabic sites. The Department of Antiquities is responsible for all museums and archaeological sites in the country. Tripoli houses the Archaeological Museum, Epigraphy Museum, Ethnographic Museum, Natural History Museum, Prehistory Museum, and Islamic Museum. There are other museums, mainly archaeological, at Cyrene, Homs, Gaigab, Germa, Leptis Magna, Tokrah, Zanzur, Marsa Susah, and Sabrata.

⁴⁵MEDIA

Postal, telephone, and wireless services are owned and operated by the government. Radiotelephone ties exist between Tripoli and European centers. In 2003, there were an estimated 136 mainline telephones for every 1,000 people. The same year, there were approximately 23 mobile phones in use for every 1,000 people.

The Socialist People's Libyan Arab Jamahiriya Broadcasting Corp. broadcasts on radio in Arabic and English, and on television in Arabic, English, Italian, and French. As of 2005, there were no privately owned broadcasting stations. In 2003, there were an estimated 273 radios for every 1,000 people. The number of televisions stations was not reported in the same survey. The same year, there were 23.4 personal computers for every 1,000 people and 29 of every 1,000 people had access to the Internet.

In 2002, there were three major daily newspapers. *Al-Fair Al-Jadeed* (The New Dawn) published in Tripoli, with circulation of about 40,000. The other dailies included *Al-Jihad* and *Libyan Press Review*. All print media is owned by the government.

The state is said to restrict all expression and opinion on matters deemed crucial to Qadhafi or his regime. All political activities, including publication and broadcasting, which are not officially approved are banned. Vague laws exist by which any speech or expression may be interpreted as illegal. It is said that there is a

400 Libya

pervasive system of informants, which creates an atmosphere of mistrust and self-censorship at all levels of society.

⁴⁶ORGANIZATIONS

There are chambers of commerce in Tripoli and Banghāzī. Libya has few nongovernment organizations. Membership in an illegal organization was made a capital offense in 1975. Youth organizations include the General Union of Great Jamahiriya Students, which has a membership consisting of all Libyan students registered at both secondary and tertiary educational institutions throughout the country. There is also a Libyan Public Scout and Girl Guide movement. Several sports associations and clubs are active throughout the country. The Gaddafi Charity Foundation encourages volunteer efforts in social welfare and human rights programs. The Red Crescent Society and Caritas have active national chapters.

⁴⁷TOURISM, TRAVEL, AND RECREATION

Tourists are attracted to Libya's climate, extensive beaches, and magnificent Greek and Roman ruins. However, tourist facilities are not widely available, because tourism has been discouraged during the tenure of Qadhafi. It suffered a further blow with the 1992 imposition of UN sanctions related to the bombing of a Pan Am jet over Lockerbie, Scotland; UN sanctions were lifted in September 2003 when Libya resolved this case.

All visitors, except Arab nationals, need a valid passport and visa. Visitors must register at the nearest police station within three days of arrival to avoid problems either during their stay or when departing. In 2003, Libya had 957,896 foreign visitors. Of these visitors, 44% came from Egypt. There were 12,405 hotel rooms with 20,967 beds and an occupancy rate of 45%.

According to the US Department of State, the 2005 estimated cost of staying in Tripoli was \$344.

⁴⁸FAMOUS LIBYANS

As Roman emperor, Septimius Severus (r.193–211) was responsible for initiating an extensive building program at his native Leptis Magna. Muhammad bin 'Ali as-Sanusi (1780?–1859), the founder

of the Sanusi order, established its headquarters in Cyrenaica in the 1840s. Muhammad Idris al-Mahdi as-Sanusi (1890–1983), his descendant, was Libya's first king, ruling the country from its independence until he was deposed in 1969. Col. Mu'ammar Muhammad al-Qadhafi (b.1942) became the actual ruler of the country at that time. Omar al-Muntasser (1939–2001) became secretary-general of the General People's Committee in 1987.

⁴⁹DEPENDENCIES

Libya has no territories or colonies.

⁵⁰BIBLIOGRAPHY

Burr, Millard. *Africa's Thirty Years War: Libya, Chad, and the Sudan, 1963–1993.* Boulder, Colo.: Westview Press, 1999.

Cirincione, Joseph, Jon B. Wolfsthal, and Miriam Rajkumar. *Deadly Arsenals: Nuclear, Biological, and Chemical Threats.* 2nd ed. Washington, D.C.: Carnegie Endowment for International Peace, 2005.

El-Kikhia, Mansour O. *Libya's Qaddafi: The Politics of Contradiction*. Gainesville: University Press of Florida, 1997.

Matar, Khalil I. and Robert W. Thabit. *Lockerbie and Libya: A Study in International Relations*. Jefferson, N.C.: McFarland, 2004.

The Middle East. Washington, D.C.: CQ Press, 2005.

O'Sullivan, Meghan L. Shrewd Sanctions: Statecraft and State Sponsors of Terrorism. Washington, D.C.: Brookings Institution Press, 2003.

St. John, Ronald Bruce. *Historical Dictionary of Libya*. 3rd ed. Lanham, Md.: Scarecrow Press, 1991.

——. *Historical Dictionary of Libya*. [computer file] Boulder, Colo.: netLibrary, Inc., 2000.

——. *Libya and the United States: Two Centuries of Strife.* Philadelphia: University of Pennsylvania Press, 2002.

Vandewalle, Dirk J. *History of Modern Libya*. New York: Cambridge University Press, 2006.

Zeilig, Leo and David Seddon. *A Political and Economic Dictionary of Africa*. Philadelphia: Routledge/Taylor and Francis, 2005.





MADAGASCAR

Democratic Republic of Madagascar République Démocratique de Madagascar; Repoblika Demokratika n'i Madagaskar

CAPITAL: Antananarivo

FLAG: The flag consists of a white vertical stripe at the hoist flanked at the right by two horizontal stripes, the upper in red, the lower in green.

ANTHEM: Ry Tanindrazanay Malala O (Our Beloved Country).

MONETARY UNIT: The Malagasy franc (FMG) is a paper currency. There are coins of 1, 2, 5, 10, 20, 25, 50, 100, and 250 Malagasy francs and notes of 50, 100, 500, 1,000, 2,500 5,000, 10,000, and 25,000 Malagasy francs. FMG1 = \$0.00051 (or \$1 = FMG1,960) as of 2005.

WEIGHTS AND MEASURES: The metric system is generally used.

HOLIDAYS: New Year's Day, 1 January; Commemoration of 1947 Rebellion, 29 March; Labor Day, 1 May; Independence and National Day, 26 June; All Saints' Day, 1 November; Christmas, 25 December; Anniversary of the Democratic Republic of Madagascar, 30 December. Movable religious holidays include Good Friday, Easter Monday, Ascension, and Pentecost Monday.

TIME: 3 PM = noon GMT.

¹LOCATION, SIZE, AND EXTENT

Situated off the southeast coast of Africa, Madagascar is the fourth-largest island in the world, with an area of 587,040 sq km (226,657 sq mi), extending 1,601 km (995 mi) NNE-SSW and 579 km (360 mi) ESE-WNW. Comparatively, the area occupied by Madagascar is slightly less than twice the size of Arizona. It is separated from the coast of Africa by the Mozambique Channel, the least distance between the island and the coast being about 430 km (267 mi). The coastline of Madagascar is 4,828 km (3,000 mi). Madagascar claims a number of small islands in the Mozambique Channel—the Îles Glorieuses, Bassas da India, Juan de Nova, and Europa—covering about 28 sq km (11 sq mi), which are administered by France.

Madagascar's capital city, Antananarivo, is located near the center of the island.

²TOPOGRAPHY

Madagascar consists mainly of a block of crystalline rocks. It is generally described as a plateau, rising sharply from the narrow plain of the east coast and descending in a series of steps to the strip of sedimentary rocks along the west coast. The high plateau is much indented and, on the eastern edge, cut by deep gorges and waterfalls.

There are numerous volcanic outcrops that produce heights over 1,800 m (6,000 ft); the highest point is Mount Maromokotro (2,876 m/9,436 ft) in the Tsaratanana Massif. The eastern coast is almost straight and has very few anchorages. Behind its coral beaches there is an almost continuous line of lagoons from Foulpointe to Farafangana. These are linked by manmade channels to form an inland waterway called the Pangalanes Canal. The island's major rivers flow westward and are navigable for about 160 km (100 mi) inland.

³CLIMATE

The climate of the eastern and northwestern coasts is dominated by the almost constant blowing of the southeasterly trade winds, which carry heavy rains during the austral winter (May to September). The central plateau and the western coast are sheltered from these winds but receive rain from the monsoon winds, which blow during the austral summer (October to April). Neither the trade winds nor the monsoons reach the southern part of the island, which consequently receives little rain and is, in places, a semidesert. The central plateau enjoys a tropical mountain climate with well-differentiated seasons. Generally speaking, the climate throughout the island is moderated by altitude, with the coast being hotter (average temperatures 21-27°c, or 70-80°F) and wetter than the plateau (average temperatures 13-19°C, or 55-67°F). Toamasina (Tamatave), on the east coast, has 284 cm (112 in) of rainfall annually, while Antananarivo, inland, has about 140 cm (55 in). Occasional cyclones have been devastating.

⁴FLORA AND FAUNA

The flora and fauna of Madagascar have developed in isolation from those of Africa, and the flora is highly specialized. Scientists hold that Madagascar was originally covered with evergreen forests in the wetter areas of the east and north, which gave place to savanna on the plateau and semiarid vegetation in the south. Much of the original vegetation was destroyed by burning, so that the evergreen forest is now found only in a narrow strip along the steep eastern edge of the plateau, from north to south. Where the forest was destroyed, it was replaced by bush known as savoka, especially in the narrow east coast plain. There are a few small patches of deciduous forest in the northwest and west and mangrove swamps are general along the northwest and west coasts. Most of Madagascar is covered with a rather bare savanna-steppe,

402 Madagascar

green in the wet season but brown and red in the summer. The greater part of the plateau has a covering of laterite and fertility is low. The extreme south is free of laterite, but lack of rainfall prevents the greater fertility from being of much practical use.

The fauna is remarkable chiefly because of the presence of 28 species of lemur, a lower primate largely confined to Madagascar. The island has 32 species of chameleon. Among the 172 species of birds, 105 are found nowhere else in the world. The same is true for about 80% of the island's flowering plants and more than 95% of its reptiles. Madagascar is also unusual in its lack of poisonous snakes and, except for recent introductions, useful mammals. As of 2002, there were at least 141 species of mammals over 9,000 species of plants throughout the country.

⁵ENVIRONMENT

Erosion, caused by deforestation and overgrazing, is a serious problem in Madagascar. Many farmers burn off their old crops at the end of winter and damage surrounding forests. By 1994, 75% of Madagascar's forests had been eliminated. In 2000, about 20% of the total land area was forested. Water pollution, caused mainly by sewage, is also a significant environmental problem in Madagascar: only 34% of the people living in rural areas and 75% of all city dwellers have access to pure drinking water. The nation has 337 cu km of renewable water resources. The Ministry of Animal Husbandry, Water, and Forests is the chief government agency with environmental responsibilities. In 2003, only about 4.3% of the total land area was protected.

According to a 2006 report issued by the International Union for Conservation of Nature and Natural Resources (IUCN), the number of threatened species included 49 types of mammals, 34 species of birds, 18 types of reptiles, 55 species of amphibians, 66 species of fish, 24 types of mollusks, 8 species of other invertebrates, and 276 species of plants. Endangered species in Madagascar include the Alaotra grebe, Madagascar pochard, Madagascar fish eagle, and seven species of lemur. There are nine extinct species, including Delalande's coua and the Malagasy hippo. Worldwide trade in endangered and extinct species, estimated at between \$10 and \$20 billion in 1996, has created a market for Madagascar's exotic snakes and tortoises. The looting and smuggling of these species has decimated animal habitats and caused severe ecological harm.

⁶POPULATION

The population of Madagascar in 2005 was estimated by the United Nations (UN) at 17,308,000, which placed it at number 57 in population among the 193 nations of the world. In 2005, approximately 3% of the population was over 65 years of age, with another 45% of the population under 15 years of age. There were 99 males for every 100 females in the country. According to the UN, the annual population rate of change for 2005–2010 was expected to be 2.7%, a rate the government viewed as too high. A Poverty Reduction Strategy Paper issued in 2005 sets access to contraception as a high priority. The projected population for the year 2025 was 28,177,000. The population density was 29 per sq km (76 per sq mi), with the western part of the country the least densely populated.

The UN estimated that 26% of the population lived in urban areas in 2005, and that urban areas were growing at an annual

rate of 3.84%. The capital city, Antananarivo, had a population of 1,678,000 in that year. Other important cities and their populations are Fianarantsoa, 300,000; Toamasina, 230,000; Antsiranana (Diégo-Suarez), 220,000; Antsirabe, 220,000; and Mahajanga (Majunga), 200,000.

⁷MIGRATION

Since independence, government policy has been uniformly opposed to immigration in any form. The advent of independence led to some emigration of foreign nationals, but it was not until the early 1970s, when the government undertook policies of national control and nationalization of foreign businesses, that foreign residents began leaving in any appreciable numbers. Comorians numbered 60,000 in 1976, but after Comorian-Malagasy clashes in December of that year, about 16,000 were repatriated. As of 2000, there were only a small number of refugees in Madagascar, all of urban socioeconomic background.

Rural-to-urban migration is nearly 6% a year. In 2000 there were 61,000 migrants living in Madagascar. In 1999 and 2005, the net migration was zero. The government views the migration levels as satisfactory.

⁸ETHNIC GROUPS

The Malagasy people are the result of the intermingling of immigrants. The original immigrants are believed to have been members of an Afro-Malagasy race that lived on the East African littoral. Later arrivals were Africans, Arabs, and, much more recently, immigrants from Europe, China, and India.

The general population can be divided into 18 tribes, with no single group holding a majority. Major ethnic groupings include the Malayo-Indonesian (including the Merina and related Betsileo) and the Cotiers (mixed African, Malayo-Indonesian, and Arab ancestry—the Betsimisaraka, Tsimihety, Antaisaka, and Sakalava). The Merina and Betsileo live in the central highlands and show evidence of Asian origin, while the coastal peoples, such as the Betsimisaraka, Tsimihety, and Sakalava, are of predominantly African origin. The Merina have been the ascendant group since the late 18th century. The course that colonialism took in Madagascar strengthened their domination of the political and intellectual life of the island. Resentment of the Merina and their dominant position by the other ethnic groups is still a source of social unrest.

The Indo-Pakistani community is commonly referred to as the Karana. There were about 20,000 Karana in the country in 2004. There are also significant numbers of French, Creole, and Comoran peoples.

⁹LANGUAGES

The principal and official languages are French and Malagasy. Malagasy is a Malayo-Polynesian language which has different but mutually intelligible dialects and is spoken throughout Madagascar. The Merina dialect has come to be considered the standard literary form of the language. Instruction in French is preferred by

the coastal peoples, as it avoids connotations of Merina cultural dominance.

¹⁰ RELIGIONS

About 50% of the Malagasy are traditional tribal religionists, some exclusively and others practicing in conjunction with Christian beliefs. Although there are many variations in detail, nearly all of these traditional Malagasy share certain basic religious ideas, the central one being belief in the soul and its immortality. Besides the almighty (Andrianahary or Zanahary), secondary divinities are recognized, especially the earliest inhabitants of the island (Vazimba), legendary kings and queens, and other great ancestors. The burial places and other places of special significance in the lives of these secondary deities are objects of veneration and pilgrimages, during which special rites are performed.

Christianity was introduced to the Malagasy in the early 19th century, and it is influenced to a large extent by traditional beliefs. According to a 2004 report, about 50% of the population were nominally Christian; most are Roman Catholics. The Reformed Protestant Church of Jesus Christ in Madagascar is the largest Protestant denomination. Other denominations include Lutheran and Anglican churches as well as congregations of Seventh-Day Adventists, Jehovah's Witnesses, and the Church of Jesus Christ of Latter-Day Saints. Muslims, concentrated mostly in the north and northwest, constitute just under 10% of the population. There is also a small number of Hindus among the Indian population.

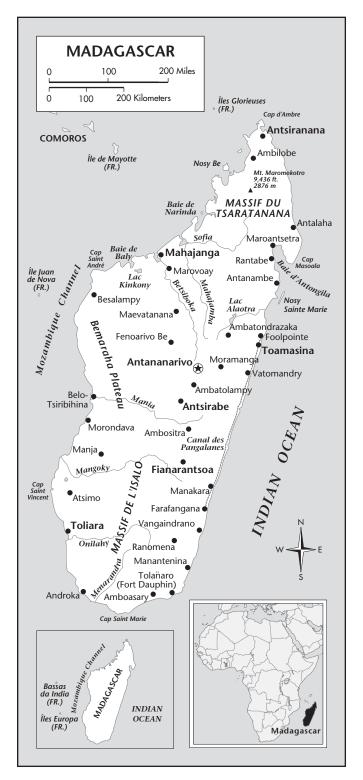
The constitution allows for freedom of religion and this right is generally respected in practice. The Malagasy Council of Christian Churches is an organization of Roman Catholic, Reformed, Lutheran, and Anglican officials that participate in a number of national programs addressing a wide variety of political and social issues.

¹¹TRANSPORTATION

As of 2004, Madagascar's railway system largely consisted of four main railroads, all publicly operated, that operated 732 km (555 mi) of one meter, narrow gauge track. These run from Toamasina to Antananarivo, with a branch from Moramanga to Lake Alaotra; from Antananarivo to Antsirabe; and from Fianarantsoa to Manakara on the east coast.

There are about 49,837 km (30,969 mi) of motor roads on the island, of which 5,781 km (3,592 mi) were paved in 2002. The main roads radiate from Antananarivo to Mahajanga and Antsiranana, to Toamasina, to Fianarantsoa, and to Ihosy, from which one branch goes to Toliara (Tuléar) and another to Tolänaro (Fort Dauphin). The road from Antananarivo to Fianarantsoa is tarred, as are portions of the other main routes. In 2003, there were 70,705 passenger automobiles and 43,000 commercial vehicles in use.

The three major ports are Toamasina, Nosy Be, and Mahajanga; Toliara and Antsiranana are also important. There are at least 13 other ports, engaged mainly in coastal trade. There was considerable freight traffic along the Pangalanes Canal, which runs parallel to the east coast from Toamasina to Farafangana for a distance of 700 km (435 mi). The canal was closed in 1979, however, because of silting. However, dredging had begun by 1985. The merchant fleet consisted of nine vessels of 1,000 GRT or more, totaling 14,865 GRT in 2005.



LOCATION: 43°12′ to 50°17′ E; 11°57′ to 25°38′ S. TERRITORIAL SEA LIMIT: 12 miles.

In 2004, there were an estimated 116 airports, 29 of which had paved runways as of 2005. The principal international airport is at Ivato, near Antananarivo. Air Madagascar (the national airline), Air France, Alitalia, Aeroflot, Air Mauritius, and Air Tanzania also provide international service. Air Madagascar, which is owned partly by Air France, also services internal locations. In

404 Madagascar

2003, about 404,000 passengers were carried on domestic and international flights.

¹²HISTORY

Madagascar had no human inhabitants until about 2,500 years ago, when immigrants came, probably from Indonesia via the East African coast. This wave of immigration continued for at least 1,000 years, and there was also an influx of African peoples. Additional immigrants from Africa, Arabia, and the Persian Gulf and, much later, from Europe, India, and China did little more than supplement a fully settled population.

The earliest written histories of the Malagasy are the *sorabe*, in the Malagasy language using Arabic script. A Portuguese ship sighted the island and sailed along the coast in 1500. In 1502, the island was named Madagascar by the Portuguese, after the island of the same name originally reported by Marco Polo. During the 16th and 17th centuries, attempts were made by the Portuguese, British, Dutch, and French to establish settlements. All these efforts failed, and Madagascar became the lair of pirates who lived on Nosy Sainte Marie and intermarried with the Malagasy.

Among the Malagasy themselves, three main kingdoms appeared: that of the Merina in the central plateau, that of the Sakalava in the west, and that of the Betsimisaraka in the east. Under King Andrianampoinimerina (r.1787–1810), the foundations were laid for the primacy of the Merina kingdom.

Andrianampoinimerina was succeeded in 1810 by Radama I, his son, under whose guidance the Merina kingdom extended its rule over the major portions of the island (especially over the Betsimisaraka kingdom and the south). Radama welcomed Europeans to assist in the modernization of the kingdom and to further his conquests. On Radama's death in 1828, he was succeeded by his wife, Ranavalona I, whose hostility to the innovations in her husband's reign led to a persecution of the Malagasy Christians and eventually to the expulsion of the Europeans after an Anglo-French bombardment of Toamasina in 1845.

Radama II, who succeeded his mother in 1861, was sympathetic to the French but was murdered in 1863. Shortly after this, Rainilaiarivony, who was to become prime minister and consort to three successive queens, took control of the government. The last three decades of Malagasy independence during the 19th century were marked by continued attempts of those opposed to innovation to undermine the prime minister's authority. He therefore slowed modernization and tried to retain independence by seeking British friendship against the French. The latter claimed a protectorate over parts of the Sakalava kingdom by virtue of treaties made in 1840, and disputes over this claim and over French properties on the island resulted in a war in 1883 which was ended in 1885 by a treaty giving the French control over Merina foreign policy.

The British recognized the French position under the terms of the Anglo-French Agreement of 1890, in exchange for French recognition of a British protectorate over Zanzibar. This exchange cleared the way for the French annexation of Madagascar in 1896. Malagasy resistance, especially in the south, was not finally overcome until 1904, however. Gen. Joseph Gallieni, governor-general from 1896 to 1905, opened the first government schools (hitherto all schools had been in the hands of the missions), established a free medical service for Malagasy, encouraged the study of Malagasy language and customs by the creation of the Malagasy Acad-

emy (Académie Malgache), and introduced new tropical crops in order to promote economic development. The impress of his policies remained substantial until the end of World War II. His successors, career colonial officials, struggled to promote economic growth, but World War I, subsequent economic difficulties in France, and the prolonged depression of the 1930s, together with the absence of easily exploitable resources, the distance of Madagascar from its main markets, and the shortage of labor, combined to impede their efforts.

During World War II, the Vichy French retained control of Madagascar until it was occupied in 1942 by British troops to prevent its naval facilities from being used by the Japanese. In 1943, French administration was restored under Gen. de Gaulle's Free French government. Madagascar became a French overseas territory in 1946. All Malagasy thus became French citizens, but only a limited number were accorded the franchise (mainly those with some education or experience of European ways in the French civil services or armed forces). A Territorial Assembly was established, with some control of the budget. It was composed entirely of members indirectly elected by provincial assemblies. The latter were wholly elected bodies, but there were separate electorates (and separate seats) for the French citizens of metropolitan status (including Europeans, Réunionnais, and some Malagasy given such status) and for Malagasy citizens of local status. Although the latter had a majority of the seats in both provincial and territorial assemblies, the number of seats assigned to the metropolitan electorate was most disproportionate to its numerical strength. This system was denounced by the nationalists, who had secured a majority of the Malagasy seats in the Territorial Assembly as well as the three Malagasy seats in the French National Assembly.

In March 1947, a rebellion broke out, and for a time the French lost control of the east coast. Europeans and loyal Malagasy were murdered and roads cut. The suppression of the rebellion required substantial forces and took more than a year. Loss of life was estimated at 11,000. The nationalist movement was disrupted by the rebellion and subsequent repressions, but was not destroyed. A period of reform beginning in 1956 resulted in abolition of the dual electorate system, placed Malagasy in important government positions, and led to the rebirth of serious political activity.

The End of French Rule

In the referendum of 28 September 1958, Madagascar overwhelmingly voted for the new French constitution and became an autonomous republic in the new French Community. As the Malagasy Republic, it became a sovereign independent nation on 26 June 1960 and on 20 September 1960 was elected to UN membership.

The constitution that was adopted in October 1958 and amended in June 1960 provided Madagascar with a strong presidential form of government. The president, Philibert Tsiranana, remained in power until May 1972, when there were riots throughout Madagascar. The protests were led by a nationalist, leftist coalition of students, teachers, laborers, and urban unemployed. The repression that followed these demonstrations led to the fall of the Tsiranana government on 18 May. Gen. Gabriel Ramanantsoa was immediately asked to form a nonpolitical "government of national unity," which was composed of 11 ministers (5 military and 6 civilian). Ramanantsoa effectively destroyed the coalition by raising the minimum wages, providing strike pay, annulling the head and

cattle taxes, prosecuting corrupt officials, and introducing price and currency controls. The new government also broke diplomatic ties with South Africa, established relations with the Communist bloc, withdrew from the franc zone, and arranged for the withdrawal of French military forces under new cooperation agreements with France.

On 5 February 1975, following a period of social and ethnic unrest, Ramanantsoa was replaced as head of state by Col. Richard Ratsimandrava, who was assassinated in an attempted coup six days later. A military Directorate composed of 18 officers was immediately formed and assumed all governmental authority. The Directorate was superseded on 13 June by the all-military Supreme Council of the Revolution, headed by Didier Ratsiraka, who had been minister of foreign affairs in the Ramanantsoa government.

In December 1975, a draft constitution was approved in a referendum by 95% of the voters and the Second Malagasy Republic, to be called the Democratic Republic of Madagascar, was proclaimed. Ratsiraka was installed as president on 4 January 1976, thus remaining head of state.

The new regime accelerated growing state control of the economy, and Madagascar turned to the former USSR and the Democratic People's Republic of Korea for military aid. By 1979, however, growing economic difficulties forced Ratsiraka to develop closer ties with the West. Unemployment, inflation, and scarcities of basic foodstuffs caused serious rioting and social unrest in the early 1980s. Ratsiraka was elected to a new term as president on 7 November 1982. During 1986–87, the government was shaken by student protests against educational reforms, rioting in the port of Toamasina, attacks on Indo-Pakistani enterprises in four major urban centers, and famine in the south because of food-supply problems. By early 1987, the governing coalition appeared to be unraveling. On May Day, four of the parties called for the resignation of the government and early elections.

Democratization Unleashed

In July 1992, after seven weeks of pro-democracy protests, Ratsiraka finally agreed to dissolve the cabinet and begin talks with the opposition. He also offered to hold a referendum on a new constitution by the end of 1992. Although he rejected demonstrators' demands that he resign, Ratsiraka released Albert Zafy, a popular opponent, and offered to form a coalition government with opposition leaders. Protests continued, and government troops fired on demonstrators in Antananarivo, killing as many as 50. In August, Ratsiraka asked his prime minister, Guy Willy Razanamasy, to form a new government and to "install democracy." By November, Ratsiraka agreed to share power with a transitional government headed by Zafy, his main rival. Ratsiraka's Revolutionary Supreme Council stepped down from power.

The democratization process survived an attempted coup on 29 July 1992, led by a faction of the Active Forces known as the Lifeblood Committee. On 19 August 1992, a new constitution was approved by national referendum. Ratsiraka's supporters interfered with the voting, seeking greater provincial autonomy. However the interior peoples, especially the Merina, strongly supported the new constitution. This was followed on 25 November by a presidential election, which a team of foreign observers deemed free and fair. Zafy defeated Ratsiraka, but without an absolute majority. In a runoff election on 10 February 1993, Zafy got 67% of

the vote to Ratsiraka's 33%. The president was installed in March, amid violent confrontations between Ratsiraka's supporters and government forces.

Parliamentary elections were held in June 1993 for the new National Assembly. Twenty-five parties won representation with Zafy's Forces Vives (FV) taking the largest block of seats—48. Eight parties had more than five seats. The National Assembly elected Francisque Ravony prime minister—55 votes to 45 for Roger Ralison (FV), and 35 for former Maoist leader, Manandagy Rakotonirina.

Communal (territorial) elections, the first step in creation of the Senate, were held in November 1995, but President Zafy's day in the sun was short-lived. He was impeached in September 1995, and then defeated by Ratsiraka in competitive elections in December 1996. On February 10, 1997, Ratsiraka became the second African head of state, after Mathieu Kérékou of Benin, to have lost and then reclaimed the presidency via competitive elections.

An extensive revision of the 1992 constitution was approved narrowly in a March 1998 constitutional referendum. International observers found the conduct of the referendum generally free and fair, but problems involving the compilation of voter lists, distribution of electoral cards, and other issues led to charges of fraud and manipulation. The revised constitution reduced checks and balances and strengthened the presidency at the expense of the National Assembly. Parliamentary elections held in May 1998 generally were free and fair, but there were credible complaints of electoral fraud. In November 1999, municipal elections were held for 1,392 mayoral posts and 20,000 council seats.

After 29 years of dormancy, the Senate reconvened in May 2001. However, a national crisis ensued following the 16 December 2001 presidential election when challenger Marc Ravalomanana claimed to have won the election outright over incumbent Didier Ratsiraka, thereby eliminating the need for a run-off. The official results gave Ravalomanana 46.2%, forcing him into a runoff with Ratsiraka (40.9%). Albert Zafy (Rasalama) claimed 5.4%, Herizo Razafimahaleo 4.2%, D. Rajakoba 1.8%, and P. Rajaonary 1.6%. With Ratsiraka refusing to step down, Ravalomanana and his supporters mounted strikes and protests culminating in Ravalomanana's siezure of the presidency in February 2002. Operating from his provincial fiefdom, Toamasina, Ratsiraka commanded his armed forces to lay siege to the capital, blowing up key bridges and cutting off foodstuffs and other critical supplies. The violence resulted in more than 70 deaths. US recognition of Ravalomanana in June 2002 was followed by international approval, forcing Ratsiraka in July 2002 to seek exile in France ending seven months of political and economic chaos in the country.

Ravalomanana's first 18 months in power were marked by his consolidation of power, which was countered by a reorganization of opposition parties. None of the opposition parties, however, presented a serious challenge to Ravalomanana's power. Indeed, the president's first moves were to punish supporters of the old government including the last prime minister, Andrianarivo, who was detained and put on trial. However, under pressure from Zafy's forces, Ravalomanana pardoned those serving sentences of less than three years and invited others to apply for amnesty. The influential Madagascar Council of Churches led the movement for reconciliation resulting in broad support for compromise.

In December 2002, the president's party, Tiako-I-Madagasikara (TIM) dominated national assembly elections, but in the November 2003 municipal polls, TIM's opponents gained 18 of 45 of the most important mayoral posts up for election. The results speak to the importance of local power bases in Madagascar.

Internationally, Ravalomanana was able to restore donor confidence in the economy, largely through the leadership of his prime minister, Jacques Sylla. Gradually, the administration established productive relations with African states that were expected to lead to Madagascar's admission to the Southern Africa Development Community (SADC). Moreover, Madagascar qualified as one of the first African states to be eligible for funding under the US Millennium Challenge Account (MCA). The MCA agreement was signed in early 2005. France and the United Kingdom have also been supportive of the Ravalomanana government.

Although Ravalomanana remained politically strong going into 2006, he was expected to face stiff challenges led by Albert Zafy, Richard Andriamanjato, a former parliamentary speaker, and the former chairman of the national council of churches, Edmond Razafimahefa. Nevertheless, the president rejected demands for a transition government leading into the presidential elections scheduled for late 2006, and also resisted European calls for a new electoral law and more independent elections commission. Analysts predicted that the president's party, TIM also could be vulnerable in the 2007 legislative elections because of its weak grassroots base that other parties have shown themselves capable of organizing.

¹³GOVERNMENT

The constitution of 21 December 1975, like that of the First Republic, provided for a strong presidential system of government. The president was elected for a seven-year term and was both chief executive and head of state. The president was assisted by the Supreme Council of the Revolution (Conseil Supreme de la Révolution—CSR), which was to be "the guardian of the Malagasy Socialist Revolution." The president, as chairman of the CSR, named two-thirds of its members outright and chose the other third from a list submitted by the National People's Assembly. The premier, the designated head of government, was appointed by the president and assisted by a cabinet.

The 19 August 1992 constitution of the Third Republic provides for a head of state, the president, who is elected by universal suffrage to serve a five-year term. The president chooses a prime minister from a list of candidates nominated by the national assembly. The prime minister appoints the Council of Ministers.

The constitution provides for a two-chamber legislature—a 160-member national assembly and a senate. Members of the national assembly are elected by universal suffrage—82 by single-member and 34 by two-member constituencies—to serve four-year terms. The president appoints the remaining one-third. Regional assemblies elected by direct suffrage select two-thirds of the members of the 90-seat senate with the remaining one-third appointed by the president for a four-year term. Suffrage is universal at age 18.

¹⁴POLITICAL PARTIES

Following World War II, the Democratic Movement for Malagasy Renewal (Mouvement Démocratique de la Rénouvation Malgache—MDRM), founded by several prominent national-

ists, demanded that Madagascar be declared a free state within the French Union. The French, however, organized the island as an overseas territory, granting the vote to few Malagasy. In the wake of the 1947 rebellion, the leaders of the MDRM, whom the French accused of planning and leading the revolt, were convicted of treason and sentenced to death (later commuted to life imprisonment). Charges of French brutality in the suppression of the revolt, however, gained considerable sympathy for the nationalist cause.

After independence, the Social Democratic Party of Madagascar and the Comoros (Parti Social Démocrate de Madagascar et des Comores—PSD) became the dominant political organization in the Malagasy Republic. It was organized in 1957 under the leadership of Philibert Tsiranana, the son of a Tsimihety peasant, and advocated a gradual approach to independence. In the Assembly elections of September 1960, the PSD won 75 seats out of 107. In the 1965 and 1970 elections, it increased its representation to 104 seats. The PSD was supported principally by peasants and other conservative elements, and favored strong ties with France. Tsiranana, who became president in 1960, was reelected in 1965 and again in 1972, just prior to his overthrow. The only real alternative during this period was the pro-Soviet Party of the Congress of Independence (Ankoton'ny Kongresi'ny Fahaleorantenan Madagaskara—AKFM), founded in 1958.

Other parties represented regions, provinces, tribes, or religious groups, but displayed little national strength. The most significant of the regional parties was the Movement for the Independence of Madagascar (Mouvement National pour l'Indépendance de Madagascar—MONIMA) which was led by Monja Jaona from Toliara. It represented the more radical intellectuals and landless peasants of the south. As a result of its armed opposition to the central government in April 1971, which was quickly and harshly suppressed, MONIMA became a truly left-wing opposition movement with support among students and urban radicals. Though MONIMA was banned, these elements led the series of demonstrations against the Tsiranana regime that resulted in its fall in May 1972. The ban on MONIMA was lifted in June.

After the assassination of the new head of state, Richard Ratsimandrava, in February 1975, all political parties were banned. The new constitution institutionalized the ban by providing for the creation of a sole party, to be called the National Front for the Defense of the Révolution (Front National pour la Defense de la Révolution—FNDR).

In effect, however, the FNDR became an umbrella group under which parties survived as "revolutionary associations." MONIMA withdrew from the FNDR in 1977 but returned in 1981, bringing to seven the number of parties in the FNDR. The chief party was Ratsiraka's Vanguard of the Malagasy Revolution (Avant-garde de la Révolution Malgache—AREMA). On 29 May 1977, it won control of almost all provincial and local bodies, and on 30 June 1977, in an election in which voters were presented with a single FNDR list, AREMA won 112 Assembly seats to 16 for the PCI and 9 for two other parties.

In the presidential election of 7 November 1982, President Ratsiraka won reelection with 80.17% of the vote. His sole opponent, Monja Jaona, leader of MONIMA, was removed from the CSR and temporarily placed under house arrest after he called for a general strike to protest the election results. In elections in August

1983, AREMA again won a commanding majority in the Assembly. MONIMA left the FNDR in 1987.

Since the democratic changes of 1992 and 1993, numerous political organizations have operated in Madagascar. In 1991, Albert Zafy founded the National Union for Development and Democracy (UNDD). Zafy was supported in the 1993 elections by Forces Vive (FV), an informal alliance that included the UNDD and the AKFM–Fanavaozana, a breakaway group from the MFM (Mouvement pour le pouvoir prolétarien).

Following his defeat in the presidential elections of February 1993, Didier Ratsiraka created a new party, the Vanguard for Economic and Social Recovery (ARES—Avant Gardes pour le Redressement Économique et Social). Ratsiraka turned on his former policies by proposing a federalist arrangement that would give more autonomy to the provinces. In the elections of 17 May 1998, which were credibly free and fair, Ratsiraka was leading AREMA, now named the Association for the Rebirth of Madagascar, which took 62 seats, LEADER/Fanilo 15, AVI 14, RPSD 11, AFFA 6, MFM 3, AKFM/Fanavaozana 3, GRAD/Iloafo 1, Fihaonana 1, independents 34.

In the municipal elections on 14 November 1999, AREMA captured three of the six regional capitals, having previously held just one. The biggest losers were established opposition party candidates such as former president Albert Zafy, who was beaten in his own political stronghold of Antsiranana. Marc Ravalomanana, a 50-year-old businessman and a principal donor of funds to the AVI centrist party, won the mayorship of Antananarivo, the capital city. Although the vote was marred by poor organization, almost all the 1,392 mayorships and 20,000 council seats were contested by at least two candidates. Many these were independents, which seemed to signal that local elections were no longer being run from national party headquarters in the capital.

In the 15 December 2002 parliamentary elections, Ravalomanana's I Love Madagascar (TIM), captured a combined total of 125 out of 160 seats in parliament. The election results (minus presidential appointments) were as follows: TIM 103, FP 22, AREMA 3, LEADER/Fanilo 2, RPSD 5, TTS 2, HBM 1, and independents 22. The opposition criticized the poll as manipulated by the president's party.

In the early run-up to the national assembly elections expected in early 2007, AREMA appeared fractured by Toamasina major, Roland Ratsiraka, nephew of former president Didier Ratsiraka, who has led a youthful wing of the party to reconciliation with the Ravalomanana administration. The most concerted opposition to TIM was expected from the Three National Forces (3FN) alliance, under the leadership of former president, Albert Zafy. The opposition was expected to make gains in the national assembly elections scheduled for 2007, however, Mr. Ravalomanana was expected to retain the presidency given that no opposition figure appeared to have the national appeal sufficient to unseat him.

¹⁵LOCAL GOVERNMENT

Prior to the Ravalomanana regime, Madagascar was divided into six provinces, subdivided into 28 regions comprising 148 departments, and further divided into nearly 1,400 communes. At the local level were some 11,393 *fokontany* (village or urban neighborhood organizations) with an elected president and council. All

levels of the Malagasy state were organized in hierarchical fashion within the jurisdiction of the Ministry of the Interior.

During the 1996 campaign, former president Didier Ratsiraka promised to draft laws that would make provinces autonomous. He subsequently sponsored workshops to gather input and share ideas with regional leaders. This controversial plan transfered power from the central government to the provinces and municipalities, and to administrative subdivisions for tax collection, service provision, and development planning. However, it was widely feared that provincial autonomy would threaten Madagascar's political unity.

Ravalomanana introduced a new structure that makes 22 new regions the main administrative units. Consequently, the power of the six autonomous provinces was greatly reduced, which was reflected in their shrinking budgets. While the regional leaders are centrally appointed, the municipal mayors, who exercise considerable power, are elected by direct popular vote.

¹⁶JUDICIAL SYSTEM

The Malagasy judicial system is based on the French tradition. During the 1960s and 1970s the nation began a move from a bifurcated judicial system (customary courts for most Malagasy and local courts for foreign residents and urbanized Malagasy) to a single judicial system. At the top of the judicial system is the Supreme Court in Antananarivo. Other courts include the Court of Appeal, also in Antananarivo; courts of first instance for civil and criminal cases; ordinary and special criminal courts; and military courts. There are also a High Court of Justice to try high officials and a High Constitutional Court. Military courts presided over by civilian magistrates hear cases involving national security.

The traditional courts (dina) continue to handle some civil disputes and recently have been used in criminal cases because of inconvenience and inadequacy of the formal court system. Decisions by dina are not subject to the formal procedural protections of the formal court system. In some cases, however, they may be challenged at the appeals court level. Dina's authority depends upon the mutual respect and consensus of the parties to abide by the ruling. Dina punishments are sometimes severe and include capital punishment.

The 1992 constitution guarantees an independent judiciary, and in practice the judiciary appears to be independent from the executive. In April 2002, a critical test of the judicial system occurred. With both Ratsiraka and Ravalomanana agreeing to a recount of the December 2001 polls, the High Constitutional Court declared Ravalomanana the winner. Ratsiraka defied the verdict, but Ravalomanana was sworn in for the second time on 6 May 2002 as Madagascar's fourth head of state.

¹⁷ARMED FORCES

As of 2005, the armed forces of Madagascar were composed of 13,500 active personnel, of which the Army accounted for over 12,500, the Navy 500 (including around 100 Marines), and the Air Force 500. The Army's equipment included 12 light tanks and over 37 artillery pieces. The Air Force operated 14 transport and 5 utility fixed wing aircraft, and 6 support helicopters. There were no combat aircraft. The Navy operated one amphibious landing craft and one logistics/support vessel. The paramilitary Gendarmerie National, which had a strength of 8,100, is the main force for the

408 Madagascar

maintenance of public order and internal security. In 2005, the defense budget totaled \$275 million.

¹⁸INTERNATIONAL COOPERATION

Madagascar was admitted to the United Nations on 20 September 1960 and is a member of ECA and several nonregional specialized agencies, such as the FAO, IAEA, the World Bank, UNESCO, UNHCR, UNIDO, and WHO. It is also a member of the WTO, the African Development Bank, the ACP Group, the Arab Bank for Economic Development in Africa, G-77, the African Union, Indian Ocean Commission, and COMESA. Madagascar is a member of the Nonaligned Movement. In environmental cooperation, the country is part of the Basel Convention, the Convention on Biological Diversity, Ramsar, CITES, the Kyoto Protocol, the Montréal Protocol, the Nuclear Test Ban Treaty, and the UN Conventions on the Law of the Sea, Climate Change, and Desertification.

¹⁹ECONOMY

Madagascar is a poor country, with over 70% of the population falling below the poverty level of \$50 a year. Its agriculture-based economy supports a majority of the labor force. There are substantial mineral deposits; and industry, which accounted for 11% of GDP in 1999, is centered on food processing. Madagascar sponsored an Export Processing Zone in 1991 and important investments have been made in tourism. Government efforts to strengthen the market economy have been erratic, while corruption and political instability continue to constrain growth. The country's infrastructure remains poor, with inadequate roads preventing the transportation of agricultural products from farm to market. Railroads and the port system are also undeveloped, although the telecommunications system is being revamped. The IMF and World Bank in 2000 released tranches of the Poverty Reduction and Growth Facility, and Structural Adjustment Credit, respectively, to assist the country in reducing poverty and implementing market reforms conducive to private sector development. Also in 2000, Madagascar was approved to receive debt relief under the IMF/World Bank Heavily Indebted Poor Countries (HIPC) initiative.

The agricultural sector, which accounted for 34% of GDP in 1999, is prone to cyclone damage and drought. Rice is the staple crop although Madagascar has sought to diversify crop production by promoting maize and potatoes. Cassava, bananas, and sweet potatoes are also important. Export crops are coffee, vanilla, and cloves, with coffee the most important. A decline in world coffee prices by 2003 had stifled growth. The sugar sector has been revived with the help of French investments.

Economic growth has been very instable in recent years, dropping from 6.0% in 2001 to -12.6% in 2002, and up to 9.7% in 2003, and 5.3% in 2004. Inflation has followed a similar pattern, growing from 6.9% in 2001 to 16.1% in 2002, dropping to -1.2% in 2003, and surging up again to 13.8% in 2004. There are no available figures for unemployment.

Though Madagascar has a considerable diversity of minerals, their remote locations have discouraged extraction. Chromite, graphite, and mica are exported along with gems such as topaz, garnets, and amethysts. Private mining interests have been invited to develop Madagascar's gold deposits, as well as ilmenite, zircon,

rutile, nickel, platinum, and bauxite. There has also been renewed interest in Madagascar's oil potential. Madagascar is rich in biodiversity, and many plants and animals found there exist nowhere else in the world. Hence, ecotourism is a sector of the economy with great potential for development.

²⁰INCOME

The US Central Intelligence Agency (CIA) reports that in 2005 Madagascar's gross domestic product (GDP) was estimated at \$15.8 billion. The CIA defines GDP as the value of all final goods and services produced within a nation in a given year and computed on the basis of purchasing power parity (PPP) rather than value as measured on the basis of the rate of exchange based on current dollars. The per capita GDP was estimated at \$900. The annual growth rate of GDP was estimated at 6.5%. The average inflation rate in 2005 was 10%. It was estimated that agriculture accounted for 28.7% of GDP, industry 16.5%, and services 54.8%.

According to the World Bank, in 2003 remittances from citizens working abroad totaled \$16 million or about \$1 per capita and accounted for approximately 0.3% of GDP. Foreign aid receipts amounted to \$539 million or about \$32 per capita and accounted for approximately 10.0% of the gross national income (GNI).

The World Bank reports that in 2003 household consumption in Madagascar totaled \$4.54 billion or about \$269 per capita based on a GDP of \$5.5 billion, measured in current dollars rather than PPP. Household consumption includes expenditures of individuals, households, and nongovernmental organizations on goods and services, excluding purchases of dwellings. It was estimated that for the period 1990 to 2003 household consumption grew at an average annual rate of 2.4%. In 2001 it was estimated that approximately 61% of household consumption was spent on food, 4% on fuel, 2% on health care, and 2% on education. It was estimated that in 2004 about 50% of the population had incomes below the poverty line.

²¹LABOR

The labor force in 2000 (the latest year for which data was available) was estimated at 7.3 million persons. As of 2002, agriculture employed 78% of the workforce, with industry employing 6.7% and services 15.3%. Although a 2002 survey put Madagascar's unemployment rate at 4.5%, the country's actual rate may be far higher.

Both public and private sector workers have the right to establish and join labor unions of their choice. However, only 5% of the total force was unionized in 2002. Unions are required to register with the government, but authorization is customarily given. The law provides for collective agreements between employers and trade unions. Strikes are legally permitted.

Working conditions are regulated by the constitution and the labor code. The law sets the minimum working age at 14 (18 where the work is hazardous) but this minimum is enforced only in the small formal sector of the economy. In the large agricultural sector, many children work with their parents on family farms. The minimum wage was \$25 per month in 2002, but this is not regularly enforced due to harsh economic realities. The standard legal workweek is 40 hours in industry, and 42.5 hours in agriculture.

²²AGRICULTURE

Although Madagascar's economy is essentially agricultural, much of the land is unsuitable for cultivation because of its mountainous terrain, extensive laterization, and inadequate or irregular rainfall. Only about 5% of the land area is cultivated at any one time. Despite these figures, agriculture accounts for 25% of GDP and employs about 75% of the work force. Large-scale plantations dominate the production of sisal, sugarcane, tobacco, bananas, and cotton, but, overall, Malagasy agriculture is dependent mainly on small-scale subsistence farmers cultivating less than one hectacre (2.47 acres) of land.

A wide variety of food crops is grown. Rice is the staple of the Malagasy diet; production was an estimated 3,030,000 tons in 2004. Nevertheless, the yield is insufficient to meet the country's needs and in 1982, 1984, and 1990 cyclones severely damaged the rice crop. Cassava, bananas, and sweet potatoes are also important. Madagascar has sought to diversify staple crop production by promoting maize and potatoes. Other important food crops (with 2004 production figures) include cassava, 2,191,000 tons; sugarcane, 2,180,000 tons; sweet potatoes, 542,000 tons; potatoes, 280,500 tons; bananas, 290,000 tons; corn, 350,000 tons; and oranges, 83,000 tons.

In the 1980s, coffee regularly earned about 24% of total export revenues. After the collapse of the International Coffee Organization in 1989, however, coffee exports accounted for only 8.6% of Malagasy foreign trade earnings in 1992 (down from 35% in 1985); in 2004, it accounted for less than 1% of exports. Production was 85,000 tons in 1991 and about 65,000 tons in 2004.

Vanilla is the leading agricultural export, with production of 3,000 tons in 2004 and exports of 658 tons of extract (for a value of \$64.2 million, 16% of total exports). International trade in natural vanilla is determined by agreements between producers (mainly Madagascar and the Comoros) and the principal importers by which export prices and traded volumes are fixed. The government does not encourage overproduction, since the international market demand is very sensitive because of competition from synthetic vanilla (vanillin). Madagascar is the world's major natural vanilla producer, accounting for about 75% of production.

Cloves are another main export crop, grown mostly by small-holders. Production follows a four-year cycle with two-three years of high output followed by one year of low production. Clove production amounted to 1,500 tons and exports totaled 12,585 tons in 2004, valued at \$14.6 million. Other 2004 production figures for cash crops were seed cotton, 12,500 tons; peanuts, 39,000 tons; sisal, 17,000 tons; and cocoa, 4,500 tons. Pepper and cinnamon are other important export crops. Pepper and cinnamon exports in 2004 together amounted to 1,732 tons, valued at \$1.1 million. The sugar sector has been revived with the help of French investments. The needs of the domestic market are served by five sugar refineries.

Production of cash crops has been discouraged by the low prices paid by state agencies, which sometimes have failed to collect crops or pay for them on time. In 2004, Madagascar's agricultural trade surplus was \$28.5 million.

²³ANIMAL HUSBANDRY

More than half the land is used for raising livestock. Cattle occupy an important place in the Malagasy economy. They are, however, more important as evidence of wealth than as sources of meat and dairy products. Only since the end of World War I has the consumption of meat become widespread among Malagasy, and now beef consumption is relatively high compared with other African countries. Cattle are employed to trample the rice fields and to draw plows and small carts. Most cattle are of the humped zebu type. Madagascar has vast natural pastures (60% of total land area) and is free of cattle diseases; there is, therefore, considerable potential for increasing production.

Estimates of the size of livestock herds vary considerably. Estimates for 2005 were cattle, 10.5 million head; hogs, 1.6 million; sheep, 650,000; and goats, 1.2 million. Total meat production was about 297,000 tons. Beef and live animals are exported. The population of cattle has remained steady because of a high young animal mortality rate resulting from traditional livestock-raising techniques.

²⁴FISHING

Despite the island's long coastline, fishing is relatively undeveloped as an industry in Madagascar. On the east coast, with its stormy seas and absence of harbors, fishing is restricted mainly to the coastal lagoons and has been aptly characterized as virtually an extension of inland freshwater fishing. In the northwest, sardine and tuna are caught, and dried fish find a ready market. Dried fish also are prepared in the southwest. Lobsters, prawns, and shrimps are exported. Commercial maritime fishing is carried out by four joint-venture companies that operate along the northwest coast and account for most exports. The catch in 2003 was estimated at 152,238 tons, of which 32,500 tons were caught in inland waters. Vessels from European Union nations are allowed to take up to 11,000 tons of tuna and prawns a year. French investment has helped establish a tuna cannery.

²⁵FORESTRY

The forested area of Madagascar is estimated to cover more than 11.7 million hectares (about 28.9 million acres), or about 20% of the land. The main objectives of forestry policy have been to arrest further destruction of the woodlands, to pursue a systematic reforestation program in the interests of soil conservation and the domestic demand for construction timber, and to continue to meet the domestic need for firewood, of great importance in view of the absence of petroleum or exploited coal deposits. Eucalyptus, introduced at the end of the 19th century, acacias (especially mimosa), and various kinds of pine have been extensively used in reforestation. Raffia is the only forest product exported in any quantity. Roundwood removals were estimated at 10,867,000 cu m (384,000,000 cu ft) in 2003; 99% was used for fuel.

²⁶MINING

Madagascar's mining sector is primarily known for its production of chromite (chemical- and metallurgical-grade), as well as for the

410 Madagascar

production and export of phlogopite mica and high-quality crystalline flake graphite.

In 2003, output of chromite (marketable lumpy ore and gross weight concentrate) was 45,040 metric tons, up from 11,000 metric tons in 2002, but down significantly from the 131,293 metric tons produced in 2000, as a result of competition from South Africa. Graphite shipments (all grades) in 2003 totaled 2,000 metric tons. Output of mica (phlogopiute) in 2003 totaled 90 metric tons.

Deposits of gems (amazonite, amethyst, beryl, citrine, cordierite, garnet, sapphire, and tourmaline) have been exploited, as have those of ornamental stones (agate, apatite, and aragonite—69% of total ornamental stone production—calcite, jasper, and labradorite) and stones for electrical geodes (quartz—industrial, rose, and smoky—and celestine). In 1999, Madagascar exported gemstones worth \$15.18 million, a 212% increase over 1999, and 270% over 1995—74% were exported to Thailand. In 2003, amethyst, emerald, ruby and sapphire production totaled 100 kg, 15 kg, 1,000 kg and 6,000 kg, respectively.

Madagascar in 2003 also produced mine gold (almost all was produced by artisanal miners and smuggled out of the country), natural abrasives, feldspar, kaolin, marble, marine salt, and dimension stone. Industrial calcite, clays, sand and gravel, and stone were presumably produced as well. Bastnaesite and monazite were not produced after 1996, although large deposits occurred of both, as well as of pyrochlore, and contained fergusonite, xenotine, euxenite, and uranium.

Extensive prospecting has led to the discovery of recoverable deposits of iron ore (910 million tons of resources; the 360-million-ton deposit near Soalala was the most valuable), bauxite (330-335 million tons in resources, in the southeastern part of the country), nickel (168 million tons; the largest resources were in the Ambatovy lateritic deposit), coal, copper, lead, manganese, platinum, tin, titanium, zinc, and zirconium. Madagascar's considerable mineral potential has remained unexploited; the main factors were the need for major infrastructure repairs, its poor power distribution systems, underfunded health and education facilities, and the inability to reform the economy and deal with chronic malnutrition, deforestation, land erosion, and population growth. One potentially positive development was the decision of the International Monetary Fund and the World Bank in 2000 to grant Madagascar \$1.5 billion in debt relief. In 2000, the Bureau du Cadastre Minier de Madagascar (BCCM) was established, to serve as a one-stop service for mining operators. An overhaul of mining regulations created a new system of strictly defined licenses and mining concessions. All mineral resources, except graphite and mica, were nationalized, and prospecting and exploitation was under state control.

²⁷ENERGY AND POWER

Madagascar had no known reserves of oil, or natural gas as of 1 January 2005. Nor does the country have any recoverable coal reserves. As a result, Madagascar must rely upon imports to meet its fossil fuel needs, although the country does have a small refining capacity.

Madagascar's demand and imports of petroleum products in 2004 averaged 12,000 barrels per day. Petroleum refining capac-

ity, as of 1 January 2005 averaged 15,000 barrels per day. In 2003, Madagascar had no imports or consumption of natural gas. However, it did import 0.01 million short tons of coal. Madagascar's only oil refinery was established at Toamasina in 1966.

Installed electrical capacity, as of 1 January 2003, amounted to 0.284 million kW, of which 63% in 2002 relied upon conventional fossil fuels. The remaining capacity in 2002 was hydroelectric. In 2003, electric power output came to 0.83 billion kWh, with consumption that year at 0.77 billion kWh. However, in 2002, hydropower accounted for 66% of the power produced.

²⁸INDUSTRY

Industry consists largely of processing agricultural products and textile manufacturing. The industrial centers are in the high plateau and near the Toamasina port. Industrialization has been severely hampered by inadequate internal transportation and a restricted local market. Industry accounted for 11% of GDP in 1999. Most plants operated at less than one-third of full capacity.

The majority of industrial enterprises process agricultural products: rice, sugar, flour, tobacco, tapioca, and sisal. In addition, there are some meat-packing plants. Urea- and ammonia-based fertilizers are produced in a plant that opened in 1985. Madagascar produces pulp for paper and cement. Other industrial enterprises include cotton spinning and weaving mills and three automobile assembly plants.

The government-owned petroleum refinery at Toamasina has a capacity of 15,000 barrels per day, but it has been operating at reduced capacity since it was hit by a hurricane in 1994. The petroleum sector was liberalized in 1996, and the state oil company SOLIMA was privatized in 2000. Oil and gas exploration holds great potential for the country.

The share that industry contributed to the GDP grew to 16.7% by 2004; agriculture contributed only 29.3%, but was the main employer in the country; services held a 54% share in the GDP. Other industries include meat processing, soap, breweries, tanneries, sugar, textiles, glassware, cement, automobile assembly plant, paper, petroleum, and tourism.

²⁹SCIENCE AND TECHNOLOGY

France is the leading supplier of scientific and technical aid to Madagascar, and there are French research institutes in the country to study geology, hydrology, tropical forestry, and veterinary medicine.

The National Center of Applied Research in Rural Development, founded in 1974 at Antananarivo, conducts research into agriculture, forestry, fisheries, zoology, and veterinary studies. Also in the capital is a government department of agronomical research, the National Institute of Geodesy and Cartography, and the Pasteur Institute, which is devoted to biological research. The University of Antananarivo, founded in 1961, has departments of sciences, agriculture, polytechnics, and health sciences, and an Institute and Geophysical Observatory. The University of Fianarantsoa, founded in 1988, has departments of mathematics, physics-chemistry, engineering, and computer science. The University of Mahajanga, founded in 1977, has faculties of natural sciences, medicine, and dentistry and stomatology.

In 1987–97, science and engineering students accounted for 25% of college and university enrollments. In 2000 (the latest year for which there is data available), research and development (R&D) expenditures totaled \$15.332 million, or 0.12% of GDP. In that same year, the country had 47 technicians and 15 scientists and engineers per million people that were engaged in R&D.

³⁰DOMESTIC TRADE

Antananarivo, the capital and largest city, is the principal distribution center for the island. Toamasina, Mahajanga, Antsiranana, Toliara, and Tolianaro are the commercial centers for the provinces in which they are located. Distribution and packaging are being gradually modernized. Most general merchants in the small eastern communities are Chinese; most on the west coast are Indian. Domestic trade is small due to low-incomes of most residents and relatively high prices. Business is conducted in French and Malagasy. Advertising and marketing are not common.

Business hours vary, but generally are from about 8 AM to noon and 2 to 5:30 PM on weekdays and from 8 AM to noon on Saturdays. Banks are open 8 to 11 AM and 2 to 4 PM Monday through Friday.

³¹FOREIGN TRADE

Madagascar consistently runs a trade deficit. Exports consist mainly of unprocessed agricultural products and some extracted minerals. Textiles are Madagascar's major export commodity (29%), followed by spices (14%), coffee (7.1%), and gemstones (6.5%). Other exports include preserved fruit (4.4%) and shell-fish (4.1%).

Refined petroleum products were formerly imported in large quantities, but development of domestic refinery capacity altered this pattern. Madagascar now exports a small amount of petroleum products to East Africa and to other Indian Ocean islands. Crude petroleum still must be imported.

In 2004, exports reached \$868 million (FOB—free on board), while imports grew to \$1.1 billion (FOB). The bulk of exports went to the United States (35.8%), France (30.8%), Germany

Country	Exports	Imports	
(In millions of US dollars)			
		(,	

Principal Trading Partners – Madagascar (2003)

Country	Exports	Imports	Balance
World	766.0	1,091.1	-325.1
France-Monaco	299.7	177.5	122.2
United States	218.5	29.9	188.6
Germany	39.5	37.2	2.3
Areas nes	26.3	57.6	-31.3
Singapore	24.8	12.1	12.7
South Africa	16.2	77.5	-61.3
United Kingdom	15.8	11.9	3.9
Italy-San Marino-Holy See	13.8	36.1	-22.3
Japan	13.1	29.3	-16.2
Mauritius	10.6	37.9	-27.3

(...) data not available or not significant.

SOURCE: 2003 International Trade Statistics Yearbook, New York: United Nations, 2004.

(7.7%), Mauritius (4.6%), and Italy (3.4%). Imports included capital goods, petroleum, consumer goods, and food, and mainly came from France (17.2%), China (9.7%), Hong Kong (6.6%), Iran (6.4%), Mauritius (6.2%), and South Africa (5.6%).

411

³²BALANCE OF PAYMENTS

Madagascar's payments balance is chronically negative. Since private investment has been limited, the deficits have been covered by foreign aid grants, official loans, and the use of central bank reserves from good years. In 1981 Madagascar was refused credit by its suppliers because of worsening deficits. The IMF provided a standby loan in 1982, conditional on devaluation of the currency, increased agricultural sector investments, producer price increases for rice and cotton, and the imposition of a ceiling on the minimum wage. These measures had a positive effect, although export production continued to decline. Consequently, further standby credits were negotiated and, in the late 1980s, Madagascar's debt was periodically rescheduled conditional on further trade liberalization, tighter government spending controls, privatization of the state's banks, improvement of credit access, and the opening up of financial markets to foreigners. France and Germany canceled significant portions of Madagascar's debt at that time.

In 1997, the Paris Club approved a 67% debt reduction, but since the majority of the country's debt did not lie with the Paris Club, it retained an external debt of over \$4.5 billion. In 2000, Madagascar qualified for \$1.5 billion in debt service relief from the IMF/World Bank Heavily Indebted Poor Countries (HIPC) initiative. In 2001, the IMF approved a three-year \$103 million loan to Madagascar.

The US Central Intelligence Agency (CIA) reported that in 2000 the purchasing power parity of Madagascar's exports was \$680 million while imports totaled \$919 million resulting in a trade deficit of \$239 million. The International Monetary Fund (IMF) reported that in 2001 Madagascar had exports of goods totaling

Balance of Payments – Madagascar (2003) (In millions of US dollars) -439.0 **Current Account** -254.0 Balance on goods Imports -1.109.0**Exports** Balance on services -275.0 Balance on income -79.0 169.0 Current transfers **Capital Account** 140.0 **Financial Account** -118.0 Direct investment abroad Direct investment in Madagascar 13.0 Portfolio investment assets Portfolio investment liabilities Financial derivatives Other investment assets -27.0 Other investment liabilities -104.0 **Net Errors and Omissions** 52.0 **Reserves and Related Items** 365.0 (...) data not available or not significant. SOURCE: Balance of Payment Statistics Yearbook 2004, Washington, DC:

International Monetary Fund, 2004.

412 Madagascar

\$111 million and imports totaling \$114 million. The services credit totaled \$42 million and debit \$61 million.

Exports of goods and services reached \$1.3 billion in 2004, slightly increasing from the 2003 value. Imports grew from \$1.8 billion in 2003, to \$1.9 billion in 2004. The resource balance was consequently negative in both years, reaching -\$491 million in 2003 and -\$680 million in 2004. The current account balance was also negative, decreasing from -\$268 million in 2003, to -\$411 million in 2004. Foreign exchange reserves (including gold) grew to \$467 million in 2004, covering around three months of imports.

33BANKING AND SECURITIES

Upon leaving the franc zone in June 1973, the government established the Central Bank of the Malagasy Republic (Banque Centrale de la République Magache). Also organized at that time were the Malagasy National Development Bank, an agricultural credit institution, and the National Investment Co., an industrial investment bank. In June 1975, the Ratsiraka government nationalized all private financial institutions. In December 1976, Bankin'ny Tantsaha Mpamokatra (BTM) was established as the national rural development bank, Bankin'ny Indostria (BNI) as the national industrial development bank, and Banky Fampandrosoana ny Varotra (BFV) as the national bank for commerce. There was also a savings bank and a postal checking account system.

Economic reforms in 1988 allowed private foreign investment in the banking sector for the first time since the banks were nationalized. In 1989, the Banque Nationale de Paris was the first French bank to open a private bank, the BMOI, since 1975. Financial sector liberalization has been a key condition of adjustment support.

In 2001, there were six commercial banks in Madagascar, including Banque Malgache de l'Océan Indien (BMOI) and BNI-Credit Lyonnais (BNI-CL), both controlled by European banking institutions; Union Commercial Bank (UCB) and State Bank of Mauritius (SBM), both controlled by Mauritian companies; BTM, controlled by the Bank of Africa; and the Bank of New York (BFV/SG). Total assets of the biggest bank, BNI-CL, were approximately \$200 million in 1999. The International Monetary Fund reports that in 2001, currency and demand deposits—an aggregate commonly known as M1—were equal to \$794.4 million. In that same year, M2—an aggregate equal to M1 plus savings deposits, small time deposits, and money market mutual funds—was \$1.0 billion. The discount rate, the interest rate at which the central bank lends to financial institutions in the short term, was 11%. There are no securities exchanges in Madagascar.

³⁴INSURANCE

In June 1975, as part of the government's Malagasization program, all insurance companies were nationalized. Most of these had previously been French. Foreign companies now operate only as coinsurers. Some of the insurance companies doing business in Madagascar included, in 1998: Avotra Mutuelle Générale d'Assurances Malagasy, Caledonian Insurance Co., Com-

(In billions of francs, central government figures)			
Revenue and Grants	2,895	100.0%	
Tax revenue	2,304.1	79.6%	
Social contributions	•••		
Grants	492	17.0%	
Other revenue	98.9	3.4%	
Expenditures	4,283.5	100.0%	
General public services	1,778	41.5%	
Defense			
Public order and safety	366.4	8.6%	
Economic affairs	636.4	14.9%	
Environmental protection	168.7	3.9%	
Housing and community amenities			
Health	344.7	8.0%	
Recreational, culture, and religion	22.8	0.5%	
Education	885.4	20.7%	
Social protection	81.1	1.9%	
) data not available or not significant.			

pagnie Malgache d'Assurances et de Reassurances, and Mutuelle d'Assurances Malagasy.

³⁵PUBLIC FINANCE

In 2000, Madagascar started the preparation of a Poverty Reduction Strategy Paper (PRSP) under the Heavily Indebted Poor Countries (HIPC) initiative. By the end of the year, the IMF and the World Bank agreed that Madagascar had filled the requirements of the HIPC and together they reached a decision point for debt relief. As a result, various organizations, including the IMF, the Paris Club, and the African Development Bank awarded Madagascar grants or debt cancellations worth a total of \$355 million dollars in 2001.

The US Central Intelligence Agency (CIA) estimated that in 2005 Madagascar's central government took in revenues of approximately \$703.6 million and had expenditures of \$853 million. Revenues minus expenditures totaled approximately -\$149.4 million. Total external debt was \$4.6 billion.

The International Monetary Fund (IMF) reported that in 2002, the most recent year for which it had data, central government revenues were FMG2,895 billion and expenditures were FMG4,283.5 billion. The value of expenditures in US dollars was less than us\$1 million, based on a official exchange rate for 2002 of us\$1 = FMG 6,832.0 as reported by the IMF. Government outlays by function were as follows: general public services, 41.5%; public order and safety, 8.6%; economic affairs, 14.9%; environmental protection, 3.9%; health, 8.0%; recreation, culture, and religion, 0.5%; education, 20.7%; and social protection, 1.9%.

³⁶TAXATION

Indirect taxes produce much more revenue than direct taxes. The most important indirect taxes are import duties (ranging from 0–25%), a value-added tax (20%), customs fees (0–25%), and consumption taxes (from 0–10%). Import licenses are not necessary, and exports have been liberalized. Direct taxation consists of a

graduated personal income tax with a maximum rate of 35%, a corporate profits tax at a flat rate of 35%, and a tax on income from transferable capital.

³⁷CUSTOMS AND DUTIES

Between 1960 and 1972, most Malagasy production went to France, where it was sold at subsidized prices. In return, preferential treatment was given to French imports. This reciprocal arrangement guaranteed the Malagasy a reliable return for their exports and enabled the French to pay low import duties and virtually monopolize the Malagasy market. Similar trade agreements were arranged with some European Community countries.

Beginning in 1972, however, the government restricted imports as much as possible and began the progressive cancellation of preferential arrangements to ensure greater diversity in supply sources. Import constraints were tightened during the early 1980s because of a severe shortage of foreign exchange but were liberalized in 1986. In 1988, Madagascar began a three-stage comprehensive tariff reform to simplify and reduce rates. Imported goods were divided into five categories and taxed at rates of 10–50%.

Customs duties continue to be an important source of revenue for Madagascar, as they are for many developing countries. The current tariff system, under a 2000 financial law, consists of four kinds of duties: an import tax (5% for crude materials, spare parts and inputs; 5-15% for capital goods; 25-30% for consumer goods; and up to 100% for some luxury items); custom fees of 0-25%; a consumption tax of 1-10%; and a value-added tax (VAT) of 20%.

³⁸FOREIGN INVESTMENT

Prior to independence, nearly all private investment was French. The investment code of 1973 required that the Malagasy government own at least 51% of most new foreign projects, especially those involving strategic sectors of the economy. Import duties on equipment, excise on products, and taxes on profits were reduced or waived. Priority was given to enterprises in the allocation of foreign exchange and in the sale of goods and services to the state and its enterprises. In 1974, the government embarked on a socialist course, nationalizing large foreign enterprises without compensation and imposing strict controls on imports, prices and foreign exchange. There was little private foreign investment under these restrictive policies. The economy contracted and productivity declined. In 1994, under the pressure and guidance of the IMF, the World Bank, and donor states, a new liberalized policy framework was instituted. In 1997, the government announced that 45 state enterprises were set for privatization by the end of 1998, but only two companies had been privatized by mid-1999. Nonetheless, public foreign investment is encouraged.

A new code that became operational in 1986 allowed some exporters tax holidays of up to eight years, and there were special incentives for small enterprises. Foreign investors had the right to transfer dividends freely. The investment code of 1990 provided further incentives to foreign private investors and was opposed by local businesses for that reason. Rules covering foreign exchange and the number of foreign employees were relaxed. Small- and medium-size companies were provided tax exemptions through the first ten years of operation.

A number of export processing zones were set up in Madagascar. These have attracted investors from Europe (50%, mainly French,

and Germany and Italy), Mauritania (30%), and Asia (10%, mostly Hong Kong and Singapore). Between 1990 and 1992, 69 new foreign-financed businesses were established in Madagascar. Investment during 1999 focused on the telecommunications, petroleum, and mining sectors. The value of foreign direct investment in 1998 was around \$16 million.

In 2005, the discovery of two kimberlites by a Canadian diamond exploration company may set the stage for major future investments in mining, and they might lead to the emergence of Madagascar as a major diamond producer.

³⁹ECONOMIC DEVELOPMENT

The 1982–1984 development plan, more modest than the previous one owing to limited resources, called for a shift from social investments (especially education and health) to agriculture, industry, and infrastructure. The following 1984–87 plan called for spending centered mainly on transport improvements and agricultural development. The 1986–90 plan, which superseded the 1984–87 plan, had 30% of the budget coming from private sources and 40% from foreign sources. The plan called for investments of 47% in agriculture in the ongoing effort to achieve food self-sufficiency and crop diversification.

Antigovernment strikes, corruption, and a lack of commitment have limited progress on the reforms since the early 1990s. In March 1997, a World Bank structural adjustment credit of \$70 million was approved; in July 1999, a \$100 million credit, and \$40 million from the International Monetary Fund (IMF). The GDP growth rate increased steadily since these credits were allocated to Madagascar. However, external debt remained at \$4 billion throughout the decade. One good sign during this period was a decrease in inflation, from 45% in 1993 to 6.2% in 1998.

In 2000, Madagascar was approved for \$1.5 billion in debt service relief under the IMF/World Bank Heavily Indebted Poor Countries (HIPC) initiative. In 2001, it negotiated a \$111.3 million three-year Poverty Reduction and Growth Facility (PRGF) Arrangement with the IMF. The PRGF was due to expire in November 2004. Also in 2001, the Paris Club approved a debt cancellation of \$161 million, and the African Development Bank (AfDB) approved a debt cancellation of \$71.46 million and granted an additional credit of \$20 million to fight HIV/AIDS and poverty. Foreign direct investment in Madagascar's export processing zone strengthened the country's balance of payments position from 1997–2001, real GDP growth rate averaged 4.75%, and inflation was limited. The government embarked on an agenda of regulatory reform and public enterprise in 2002. Poverty, however, remained a constraint on growth and development.

Economic growth in 2005 was expected to reach around 5.1%, lower than initial estimates predicted. This trend was the result of high energy costs, frequent power cuts, and reduced consumer spending. By 2006, the economy was predicted to make slow but steady progress. The expansion of the economy will likely be fueled by a good performance in a series of key sectors: agriculture, tourism, and mining.

⁴⁰SOCIAL DEVELOPMENT

Old age, disability and survivor's pensions are funded by 1% contributions by employees and 3.5% by employers. There is a National Social Security Fund that provides family allowances and

workers' compensation for wage earners. Employed women receive 14 weeks of maternity leave at 50% of pay. An employment-related system for family allowances is available to residents of Madagascar or France.

Women enjoy a highly visible and influential position in society, occupying some important posts in business and in the public sector. Domestic abuse is not widespread and women have recourse when reporting abuse to authorities. A 2003 amendment to the penal code specifically prohibits domestic violence. Child labor persists.

Human rights are generally respected. Excessive pretrial detention is a problem in Madagascar, sometimes extending for periods that surpass the maximum sentence for the alleged offense.

⁴¹HEALTH

All medical services in Madagascar are free. Each province has a central hospital and local clinics, dispensaries, and maternity-care centers are supplemented by mobile health units. The main hospitals are the Hospital Befelatnana (1,300 beds) and Fort Dauphin Hospital (80). Total health care expenditure was estimated at 2.1% of GDP. As of 2004, there were an estimated nine physicians, 19 nurses, and nine midwives per 100,000 people.

Malaria remains one of the major health problems. The strategies of the fight against malaria consist of early care of malaria cases, drug interaction for pregnant women, and eradication of adult insects in the central highlands where malaria is common. The major endemic diseases are malaria, leprosy, and schistosomiasis. Tuberculosis is also prevalent. approximately 47% of the population had access to safe drinking water and 42% had adequate sanitation.

As of 2002, the crude birth rate and overall mortality rate were estimated at, respectively, 42.4 and 12.2 per 1,000 people. The fertility rate in 2000 was 5.4. Only 19% of married women (ages 15 to 49) used contraception. The infant mortality rate in 2005 was 76.83 per 1,000 live births. The maternal mortality rate was 490 per 100,000 live births. Immunization rates for children up to one year old were: tuberculosis, 87%; diphtheria, pertussis, and tetanus, 73%; polio, 73%; and measles, 68%. Approximately 48% of children under five years of age were considered malnourished. Nearly 22.8% of schoolchildren suffered from goiter. The average life expectancy was 56.95 years in 2005.

The HIV/AIDS prevalence was 1.70 per 100 adults in 2003. As of 2004, there were approximately 140,000 people living with HIV/AIDS in the country. There were an estimated 7,500 deaths from AIDS in 2003.

⁴²HOUSING

Malagasy houses, although constructed of varying materials in different parts of the island (brick and wood in the plateau, thatch and leaves in the west, and often on stilts in the east), are always rectangular, sited north–south, with the doorway opening to the west. In the central plateau, they are often two stories high and have outside terraces.

The rapid growth of towns after World War II created grave problems of housing and sanitation, especially in Antananarivo, whose situation on a rocky promontory aggravates the difficulties of overcrowding. In the late 1980s, the latest period for which information is available, the housing stock totaled 2,350,000 with

4.5 people per dwelling. According to a 1993 survey, about 59% of all households lived in a one-room dwelling. About 83% of all dwellings were owner occupied. Only about 4% of all households had modern toilet facilities.

⁴³EDUCATION

Education is free and compulsory for five years. This is followed by four years of lower secondary education. Students may then attend a three-year program in either general upper secondary studies or technical school studies. The academic year runs from October to July.

In 2001, about 3.4% of children between the ages of three and five were enrolled in some type of preschool program. Primary school enrollment in 2003 was estimated at about 79% of age-eligible students. In 1999, secondary school enrollment was about 11% of age-eligible students. It is estimated that about 46.8% of all students complete their primary education. The student-to-teacher ratio for primary school was at about 50:1 in 2000; the ratio for secondary school was about 17:1.

The University of Madagascar in Antananarivo, established in 1961, also has campuses at Antsiranana, Fianarantsoa, Mahajanga, Toamasina, and Toliara. Also in Antananarivo are the Rural College of Ambatobe and the National Institute of Telecommunications and Posts. In 2003, about 2% of the tertiary age population were enrolled in some type of higher education program. The adult literacy rate for 2004 was estimated at about 70.6%, with 76.4% for men and 65.2% for women.

As of 2003, public expenditure on education was estimated at 2.9% of GDP, or 10.2% of total government expenditures.

⁴⁴LIBRARIES AND MUSEUMS

The principal libraries are the National Library in Antananarivo, with 236,000 volumes, and the university library, with 195,000 volumes. Other important libraries include the National Archives (30,000 volumes), the Antananarivo municipal library (23,000), and the Albert Camus Cultural Center Library (35,000).

The palace of the queen in Antananarivo contains important art, archaeological, and historical exhibits, especially concerning the Merina kingdom. Other museums in the city are the Gallery of Fine Arts; the University of Madagascar's Museum of Art and Archaeology; the Folklore, Archaeology, Paleontology, and Animal Museum; the Historical Museum, and a natural history museum. There is also an oceanographic research museum in Nosy Be, a regional museum in Toamasina, and university museums in Fianarantsoa and Tuléar.

⁴⁵MEDIA

In 2003, there were an estimated 4 mainline telephones for every 1,000 people; about 1,800 people were on a waiting list for telephone service installation. The same year, there were approximately 17 mobile phones in use for every 1,000 people.

The government-owned Radio-Télévision Malagasy broadcasts in French, Malagasy, and English, and telecasts in French and Malagasy; Radio Madgasi Kara, also state-owned, broadcasts in French and Malagasy. There are a few privately operated stations for both radio and television. As of 2001, there were 2 AM and 9 FM radio stations and 1 television station. In 2003, there were an estimated 216 radios and 25 television sets for every 1,000 people.

The same year, there were 4.9 personal computers for every 1,000 people and 4 of every 1,000 people had access to the Internet. There was one secure Internet server in the country in 2004.

In 2004, there were eight major daily newspapers. The largest (with 2002 circulation figures) were: *Atrika* (circulation 13,000), *Imongo Vaovao* (10,000), *Madagascar Tribune* (12,000), *Maresaka* (5,000), and *Midi-Madagasikara* (25,000). All are published in Antananarivo. Despite prior censorship of all print media, the press is independent and quite outspoken.

⁴⁶ORGANIZATIONS

There are hundreds of cooperatives, and the Ratsiraka government has been encouraging *fokonolona*, or village organizations, to stimulate planned agricultural undertakings. Chambers of commerce, originally established in 1902, are located in a dozen towns. The national branch is the Chamber of Commerce, Industry, Art and Agriculture of Antananarivo, which serves as a multipurpose group for tourism and trade. There are also seven major employers' organizations.

Tanora Tonga Saina is the government-sponsored youth movement. There are also scouting programs and a number of religiously and/or politically affiliated groups for youth. There are branches of Junior Chamber and YMCA/YWCA. A variety of sports associations are also active.

There are national chapters of the Red Cross Society, UNICEF, and Habitat for Humanity.

⁴⁷TOURISM, TRAVEL, AND RECREATION

Tourism has been encouraged by the government as a source of foreign exchange since the mid-1980s, with an exception for the years 1991 and 2002, when the industry suffered due to civil unrest. There has been renewed growth in tourism, however, and in 2003, Madagascar had 139,000 foreign visitors, a 125% increase from 2002. Hotel rooms numbered 9,325 with 16,700 beds and an occupancy rate of 40%. The average length of stay was four nights. Tourist expenditure receipts totaled \$118 million.

Tourists are attracted to the city of Antananarivo, home to the largest open air market in the world. The hot springs town and resort of Antsirabe is also popular to visitors who enjoy boating and swimming.

Valid passports and visas are required. Certificates of vaccination against cholera and yellow fever are necessary of persons arriving from an infected area. Precautions against malaria are strongly advised.

In 2004, the US Department of State estimated the daily cost of staying in Antananarivo at \$217. Daily costs of visits to towns and villages were estimated at \$95.

⁴⁸FAMOUS MALAGASY

The poet Jean-Joseph Rabéarivelo (1901–37) published several volumes of poetry (*Volumes, Presques Songes, Sylves*). Jacques Rabémananjara (b.1913), a founder of the MDRM, is well known for his verse play, *Les Dieux Malgaches*. Philibert Tsiranana (1910–78), a Tsimihety teacher, founded the PSD, and became Madagascar's first president in May 1959. Gen. Gabriel Ramanantsoa (1906–79) was head of state from May 1972 to February 1975. Adm. Didier Ratsiraka (b.1936) became head of state in June 1975 and president of the republic in January 1976. He served in that position until 1993, when he lost an election to Albert Zafy (b.1927), who was president until 1996. Ratskiraka was elected president once again in 1997, and served until 2002. That year, he and Marc Ravalomanana (b.1949) both claimed the presidency during an election controversy; Ratsiraka fled the country and Ravalomanana became president.

⁴⁹DEPENDENCIES

Two offshore islands, Nosy Boraha and Nosy Be, are considered by Madagascar as integral parts of the country.

⁵⁰BIBLIOGRAPHY

Allen, Philip M. and Covell, Maureen. *Historical Dictionary of Madagascar*. Lanham, Md.: Scarecrow Press, 2005.

American University. *Indian Ocean: Five Island Countries*. 3rd ed. Washington, D.C.: Government Printing Office, 1995.

Campbell, Gwyn. *An Economic History of Imperial Madagascar* 1750–1895: The Rise and Fall of an Island Empire. New York: Cambridge University Press, 2005.

Covell, Maureen. *Historical Dictionary of Madagascar*. [computer file] Boulder, Colo.: netLibrary, Inc., 2000.

Feeley-Harnik, Gillian. A Green Estate: Restoring Independence in Madagascar. Washington, D.C.: Smithsonian Institution Press, 1991.

Harmon, Daniel E. *Southeast Africa: 1880 to the Present: Reclaiming a Region of Natural Wealth.* Philadelphia, PA: Chelsea House Publishers, 2002.

Roberts, Jonathan. *Mythic Woods: The World's Most Remarkable Forests*. London: Weidenfeld and Nicolson, 2004.

Stevens, Rita. *Madagascar*. Philadelphia, Pa.: Chelsea House, 1999.

Zeilig, Leo and David Seddon. *A Political and Economic Dictionary of Africa*. Philadelphia: Routledge/Taylor and Francis, 2005.





MALAWI

Republic of Malawi



CAPITAL: Lilongwe

FLAG: The national flag is a horizontal tricolor of black, red, and green, with a red rising sun in the center of the black stripe.

ANTHEM: Begins "O God, Bless Our Land of Malawi."

MONETARY UNIT: The kwacha (K) of 100 tambala (t) is the national currency; it replaced the Malawi pound (M£) on 28 August 1970 and was linked with the pound sterling until November 1973. There are coins of 1, 2, 5, 10, and 20 tambala, and notes of 50 tambala and 1, 5, 10, 20, and 50 kwacha. K1 = \$0.00832 (or \$1 = к120.21) as of 2005.

WEIGHTS AND MEASURES: The metric system is the legal standard.

HOLIDAYS: New Year's Day, 1 January; Martyrs' Day, 3 March; Kamuzu Day, 14 May; Republic or National Day, 6 July; Mothers' Day, 17 October; National Tree Planting Day, 21 December; Christmas, 25 December; Boxing Day, 26 December. Movable holidays include Good Friday and Easter Monday.

TIME: 2 PM = noon GMT.

¹LOCATION, SIZE, AND EXTENT

A landlocked country in southeastern Africa, Malawi (formerly Nyasaland) has an area of 118,480 sq km (45,745 sq mi), of which 24,400 sq km (9,420 sq mi) consists of water, chiefly Lake Malawi (also known as Lake Niassa). Comparatively, the area occupied by Malawi is slightly smaller than the state of Pennsylvania. Malawi extends 853 km (530 mi) N-s and 257 km (160 mi) E-w. It is bounded on the N and E by Tanzania, on the E, S, and SW by Mozambique, and on the w by Zambia, with a total boundary length of 2,881 km (1,790 mi).

Malawi's capital city, Lilongwe, is located in the central part of the country.

²TOPOGRAPHY

Topographically, Malawi lies within the Great Rift Valley system. Lake Malawi, a body of water some 580 km (360 mi) long and about 460 m (1,500 ft) above sea level, is the country's most prominent physical feature. About 75% of the land surface is plateau between 750 m and 1,350 m (2,460 and 4,430 ft) above sea level. Highland elevations rise to over 2,440 m (8,000 ft) in the Nyika Plateau in the north and at Mt. Sapitwa (3,000 m/9,843 ft). The lowest point is on the southern border, where the Shire River approaches its confluence with the Zambezi at 37 m (121 ft) above sea level.

³CLIMATE

Variations in altitude in Malawi lead to wide differences in climate. The vast water surface of Lake Malawi has a cooling effect, but because of the low elevation, the margins of the lake have long hot seasons and high humidity, with a mean annual temperature of 24°C (75°F). Precipitation is heaviest along the northern coast of Lake Malawi, where the average is more than 163 cm (64 in) per year; about 70% of the country averages about 75-100 cm (30-40 in) annually.

In general, the seasons may be divided into the cool (May to mid-August); the hot (mid-August to November); the rainy (November to April), with rains continuing longer in the northern and eastern mountains; and the post-rainy (April to May), with temperatures falling in May. Lilongwe, in central Malawi, at an elevation of 1,041 m (3,415 ft), has a moderately warm climate with adequate rainfall. The average daily minimum and maximum temperatures in November, the hottest month, are 17°C (63°F) and 29°C (84°F), respectively; those in July, the coolest month, are 7°C (45°F) and 23°C (73°F).

⁴FLORA AND FAUNA

About 27% of the land area is forested. Grassland, thicket, and scrub are found throughout the country. There are indigenous softwoods in the better-watered areas, with bamboo and cedars on Mt. Sapitwa; evergreen conifers also grow in the highlands. Mopane, baobab, acacia, and mahogany trees are found at lower elevations. There are over 3,700 species of plants found throughout the country.

There are many varieties of animal life. The elephant, giraffe, and buffalo are found in certain areas; hippopotamuses dwell on the shores of Lake Malawi. The kudu, duiker, bushbuck, tsessebe, wildebeest, and hartebeest are among the antelopes to be found. Other mammals in Malawi are the baboon, monkey, hyena, wolf, zebra, lion, nocturnal cat, badger, warthog, and porcupine. In 2000, there were about 195 species of mammals.

There are at least 219 species of birds. Reptiles are plentiful and include freshwater turtle, crocodile, tortoise, marsh terrapin, chameleon, lizard, and many varieties of snakes; the Egyptian cobra has been found in the Shire Valley. Fish abound in the lakes and

rivers; species include bream, bass, catfish, mudfish, perch, carp, and trout. The mbuna is a tropical fish protected within the waters of the Lake Malawi National Park. Malawi is rich in insect life and has species in common with tropical West Africa and Tanzania.

⁵ENVIRONMENT

Almost all fertile land is already under cultivation, and continued population pressure raises the threat of soil erosion and exhaustion, as well as infringement on forest resources for agricultural purposes. The demand for firewood has significantly depleted the timber stock. Malawi has about 16 cu km of renewable water resources. About of 96% city dwellers and 62% of the rural population have access to pure water.

The preservation of Malawi's wildlife is a significant environmental issue. As of 2003, 11.2% of the country's natural areas were protected, including Lake Malawi National Park, which is a natural UNESCO World Heritage Site, and Lake Chilwa, which is a Ramsar wetland site. Some of the nation's fish population is threatened with extinction due to pollution from sewage, industrial waste, and agricultural chemicals and siltation of spawning grounds. According to a 2006 report issued by the International Union for Conservation of Nature and Natural Resources (IUCN), the number of threatened species included 7 types of mammals, 13 species of birds, 5 species of amphibians, 9 types of mollusks, 2 species of other invertebrates, and 14 species of plants. Threatened species included the African elephant, cheetah, and African wild dog.

⁶POPULATION

The population of Malawi in 2005 was estimated by the United Nations (UN) at 12,341,000, which placed it at number 70 in population among the 193 nations of the world. In 2005, approximately 3% of the population was over 65 years of age, with another 46% of the population under 15 years of age. There were 99 males for every 100 females in the country. According to the UN, the annual population rate of change for 2005–2010 was expected to be 3.2%, a rate the government viewed as too high. The projected population for the year 2025 was 23,750,000.

The overall population density was 104 per sq km (270 per sq mi), which is one of the highest in Africa. The Southern Region has about 50% of the population, the Central Region about 40%, and the Northern Region about 10%.

The UN estimated that 14% of the population lived in urban areas in 2005, and that urban areas were growing at an annual rate of 4.42%. The capital city, Lilongwe, had a population of 587,000 in that year. Other cities (and their estimated populations) include Blantyre (547,500), Mzuzu (99,700), and Zomba (73,400).

The prevalence of HIV/AIDS has had a significant impact on the population of Malawi. The UN estimated that 16.1% of adults between the ages of 15–49 were living with HIV/AIDS in 2001. The AIDS epidemic causes higher death and infant mortality rates, and lowers life expectancy.

⁷MIGRATION

Accelerating migration from rural to urban areas contributed to an annual urban growth rate of about 6% in the early 1990s. Between October 1992 and mid-1996, 1.3 million Mozambican refugees repatriated from Malawi; the return of refugees to Mozambique was

complete. In 2004 persons of concern to the United Nations High Commissioner for Refugees (UNHCR) in Malawi were 3,682 refugees and 3,335 asylum seekers from the Democratic Republic of the Congo and Rwanda. In 2004 over 1,700 Malawians sought asylum in South Africa and the United Kingdom.

Remittances in 2003 were \$856,000. In 2005 the net migration rate was estimated at zero per 1,000 population, a significant change from -17.1 per 1,000 in 1990. The government views the migration levels as satisfactory.

⁸ETHNIC GROUPS

The people of Malawi belong mainly to various Central Bantu groups. The Chewas are primarily located in the central regions of the country. The Nyanja live primarily in the south and the Lomwe (Alomwe) live south of Lake Chilwa. Other indigenous Malawians include the Tumbuko, Tonga, and Ngonde. The Ngoni (an offshoot of the Zulus from South Africa) and Yao arrived in the 19th century. There are a few thousand Europeans, mainly of British origin, including descendants of Scottish missionaries. There are also small numbers of Portuguese, Asians (mainly Indians), and persons of mixed ancestry.

9LANGUAGES

Numerous Bantu languages and dialects are spoken. Chichewa, the language of the Chewa and Nyanja, is spoken by more than half the population, but the Lomwe, Yao, and Tumbuka have their own widely spoken languages, respectively known as Chilomwe, Chiyao, and Chitumbuka. English and Chichewa are the official languages.

¹⁰RELIGIONS

As of a 2004 report, it is believed that more than 70% of the population are Christian, with the largest groups being affiliated with the Roman Catholic and Presbyterian (Church of Central Africa Presbyterian—CCAP) churches. There are smaller numbers of Anglicans, Baptists, Evangelicals, and Seventh-Day Adventists. Muslims account for approximately 20% of the population, with most belonging to the Sunni sect. Tribal religionists account for a small percentage of the population. There are also small numbers of Hindus and Baha'is. Certain Christian and Muslim holidays are celebrated as national holidays.

¹¹TRANSPORTATION

In 2004, Malawi had 797 km (495 mi) of railways, all of it narrow gauge. The main line of the rail system consisted of a single tracked, 1.067-m/3-ft 6 in (narrow) gauge rail line that ran from Salima to Nsanje, a distance of 439 km (273 mi), and operated by Malawi Railways. The line was extended from Salima to Lilongwe in 1977 and was later extended to Mchinji, on the border with Zambia. At Chipoka, 32 km (20 mi) south of Salima, the railway connects with the Lake Malawi steamer service, also operated by Malawi Railways. The railway line extends, in the south, from Nsanje to the port of Beira in Mozambique. The Central African Railway Co., a subsidiary of Malawi Railways, operates the

26 km (16 mi) span from Nsanje to the Mozambique border. Malawi Railways was privatized in 1999.

In 2002, Malawi had an estimated 14,594 km (9,069 mi) of roads, of which 2,773 km (1,723 mi) were paved. In 2003 there were 11,400 passenger cars, and 14,220 commercial vehicles.

Until 1982, about 95% of Malawi's foreign trade passed through Mozambican ports, mainly by rail connections, but by 1987, because of insurgent activity in Mozambique, over 95% of Malawi's exports were moving through South Africa's port of Durban. The use of this longer route, with only road transport through Malawi, was costing \$50 million a year in extra transport expenses. Since 1990, when Mozambican rebels closed down the route, goods have been shipped through Zambia. As of 1999, major Malawi ports and harbors include Chipoka, Monkey Bay, Nkhata Bay, and Nkhotakota. As of 2003, Malawi had 700 km (435 mi) of navigable waterways on Lake Malawi and on the Shire River.

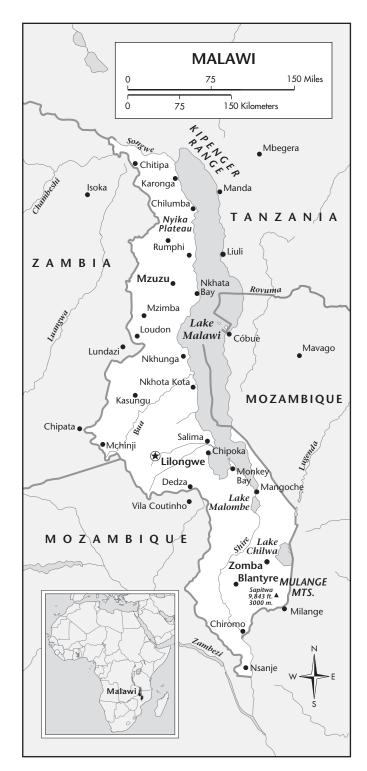
Airports in 2004 numbered 42, only 6 of which had paved runways as of 2005. Malawi's principal airports include Kamuzu International Airport, at Lilongwe, and Chileka, at Blantyre. Air Malawi, the national airline established in 1967, provides international and domestic air service. National carriers to some other countries in the region operate complementary services to Malawi. There are no direct services to Asia and the Pacific or the Americas. In 2003, about 109,000 passengers were carried on scheduled domestic and international airline flights.

¹²HISTORY

Malawi has been inhabited for at least 12,000 years; its earliest peoples were nomadic hunter-gatherers. By the 13th century, Bantu-speaking migrants had entered the region. The Chewa peoples had become dominant by the early 16th century; their clans were consolidated under the leadership of a hereditary ruler called the karonga. Before the coming of the Europeans in the second half of the 19th century, Malawi was an important area of operations for Arab slave traders. The incursions of slaving took a heavy toll on the inhabitants, although the Chewa state never came under direct Arab rule. One of the major stated objectives of British intervention in the territory was to stamp out the slave trade.

The first European to explore the area extensively was David Livingstone, whose reports in the 1850s and 1860s were instrumental in the establishment of a series of mission stations in Nyasaland (as Malawi was then known) during the 1870s. In 1878, the African Lakes Company was formed by Scottish businessmen to supply the missions and provide a "legitimate" alternative to the slave trade. As the company extended its operations, it came into conflict with Yao tribesmen and Arab outposts toward the northern end of Lake Malawi. Fighting ensued in 1887–89, and pacification was completed only some years after the British government had annexed the whole of the territory in 1891. To Sir Harry Johnston, the first commissioner of the protectorate, fell the task of wiping out the remaining autonomous slave-trading groups. These antislavery operations were assisted by gunboats of the Royal Navy.

Nyasaland attracted a small group of European planters in the first decades of the 20th century. This group settled mainly in the Shire Highlands, and its numbers were never large. The territory was viewed by the imperial government as a tropical dependency, rather than as an area fit for widespread white settlement; many of the frictions that marred race relations in the Rhodesias were



LOCATION: 9°27′ to 17°10′ s; 32°20′ to 36° E. BOUNDARY LENGTHS: Tanzania, 451 kilometers (280 miles); Mozambique, 1,497 kilometers (930 miles); Zambia, 820 kilometers (510 miles).

therefore minimized in Nyasaland. Missionaries and colonial civil servants consistently outnumbered planters in the European community, and lands occupied by European estates accounted for only a small part of the total land area.

Between World Wars I and II, the policy of the imperial government was built around the concept of "indirect rule"—that is,

increasing the political responsibility of the African peoples by building on the foundations of their indigenous political institutions. Although this policy was not implemented at a rapid pace, it was generally assumed that Nyasaland would ultimately become an independent African-led state. In 1953, however, Nyasaland was joined with the two Rhodesias—Northern Rhodesia (now Zambia) and Southern Rhodesia (now Zimbabwe)—in the Central African Federation. The Africans' reaction to this political arrangement was hostile. Disturbances sparked by opposition to the federation in 1959 led to the declaration of a state of emergency, and some Africans, including Dr. Hastings Kamuzu Banda, were detained.

The African political leaders imprisoned in Southern Rhodesia were released in April 1960, and they gathered African support for the Malawi Congress Party (MCP). The MCP increased the campaign against federation rule and in the August 1961 elections polled more than 90% of the vote, winning all of the 20 lower-roll seats and two of eight upper-roll places. An era of "responsible" government then began, with the MCP obtaining five, and eventually seven, of the 10 available Executive Council positions. At a constitutional conference held in London in November 1962, it was agreed that Nyasaland should become fully self-governing early in 1963, and that Banda, who headed the MCP, should become prime minister. On 19 December 1962, the British government announced acceptance "in principle" of the right of Nyasaland to secede from the federation.

In February 1963, as scheduled, Nyasaland became a self-governing republic. In July, at a conference held at Victoria Falls, it was decided that the Central African Federation would break up by the end of the year. In October, Banda visited the United Kingdom and successfully negotiated full independence, effective in mid-1964 after a general election based on universal adult suffrage. Accordingly, on 6 July 1964, Nyasaland became a fully independent Commonwealth country and adopted the name Malawi. On 6 July 1966, Malawi became a republic, and Banda assumed the presidency. After the constitution was amended in November 1970, Banda became president for life.

During the first decade of Banda's presidency, Malawi's relations with its black-ruled neighbors were sometimes stormy. At the opening session of the MCP convention in September 1968, President Banda made a claim to extensive territories outside the present boundaries of Malawi. The claim covered the whole of Lake Malawi and parts of Tanzania, Mozambique, and Zambia.

The Tanzanian government asserted that President Banda could make territorial claims only because he had the support of South Africa, Rhodesia (which at that time had a white minority government), and Portugal (which then still ruled Mozambique). In fact, in 1967, Malawi had become the first black African country to establish diplomatic relations with white-ruled South Africa; in August 1971, moreover, Banda became the first black African head of state to be officially received in South Africa, which supplied arms and development funds to Malawi.

The Banda government also faced some internal opposition. In October 1967, the Malawi government announced that a group of rebels, numbering about 25, wearing police uniforms and posing as insurgents from Mozambique, had entered Malawi with the intention of killing President Banda and his ministers. Eventually, eight of the rebels were convicted of treason and sentenced to

death; five others, including Ledson Chidenge, a member of the National Assembly, were sentenced to death for the murder of a former official of the MCP.

The aging Banda continued to rule Malawi with an iron hand through the 1970s and into the late 1980s. Several thousand people were imprisoned for political offenses at one time or another during his rule. One of these was former Justice Minister Orton Chirwa, leader of an opposition group in exile, who in May 1983 was sentenced to death after having reportedly been abducted from a town across the Zambian border in late 1981. Chirwa's sentence was commuted to life imprisonment in 1984. He died in prison in October 1992. The leader of another dissident group, Attati Mpakati, was assassinated in Harare, Zimbabwe, in March 1983. Three government ministers and a member of parliament two of them key leaders of the MCP, with one of them, party secretary-general Dick Matenje, regarded as a possible successor to Banda—died in the middle of May 1983 in a mysterious car accident. Another staunch critic of the Banda regime, the journalist Mkwapatira Mhango, was killed together with nine members of his family in a bomb attack in Lusaka, Zambia, in 1989.

A serious problem in the 1980s concerned the activities of the Mozambique National Resistance (MNR), which, in its efforts (backed by South Africa) to bring down the government in Maputo, seriously disrupted Malawi's railway links with Mozambique ports. As a result, an increasing share of Malawi's trade had to be routed by road through Zambia and South Africa at great expense. In 1987, Malawi allowed Mozambican troops to patrol areas along their common border and sent several hundred troops into northeast Mozambique to help guard the railway leading to the port of Nacala. Other critical problems for Malawi, particularly during the late 1980s and the early 1990s were the nation's growing debt burden, severe drought, and the nearly one million refugees from Mozambique, most of whom have now returned to Mozambique.

In 1992, Banda's grip began to weaken. In March, Malawi's eight Roman Catholic bishops issued a pastoral letter protesting detention without trial and harsh treatment of political prisoners. University students demonstrated. Wildcat strikes and rioting in Blantyre and Lilongwe followed the arrest of opposition trade unionist Chakufwa Chihana in May. Nearly 40 were killed by police gunfire in the first significant antigovernment demonstrations since 1964. Chihana was released on bail in September and he formed a new group, the Alliance for Democracy (AFORD), that campaigned for multiparty elections. In December, Chihana was sentenced to two years for sedition.

Pressure mounted (including threats by aid donors abroad to suspend assistance), and in October Banda agreed to hold a referendum early in 1993 on whether Malawi should remain a one-party state. In the referendum, on 14 June 1993, 63% of those voting favored adopting multiparty democracy. Two opposition groups, AFORD and the United Democratic Front (UDF), both led by former MCP officials, held a massive rally in January 1993. Meanwhile, three opposition groups in exile merged to form the United Front for Multiparty Democracy, which then merged with the UDF inside Malawi. Chihana was released two days before the referendum.

In July and November 1993, parliament passed bills eliminating from the constitution single-party clauses (such as Hastings Kamuzu Banda's life presidency), appending a bill of rights, estab-

lishing a multiparty electoral law, and repealing detention without trial provisions of the Public Security Act. Dialogue among various major parties resulted in the establishment of a National Consultative Council and a National Executive Committee, with representatives from all registered parties, to oversee changes in the constitution, laws, and election rules and procedures. In December 1993, security forces disarmed Banda's paramilitary MCP Young Pioneers.

On 16 May 1994 the National Assembly adopted a provisional constitution, and the country held its first multiparty elections the following day. Bakili Muluzi of the UDF, a former cabinet minister, defeated Banda (MCP), Chihana (AFORD), and Kamlepo Kalua (Malawi Democratic Party). Of the 177 parliamentary seats contested, the UDF took 84, the MCP took 55, and AFORD 36. Muluzi immediately ordered the release of political prisoners and closed the most notorious jails. The new constitution took effect on 18 May 1995.

Malawi's second multiparty elections were held on 15 June 1999. The balloting showed a distinct regional cast to party constituency. Leading the UDF, Muluzi emerged the winner with 51.4% of votes in the presidential elections, followed by the MCP candidate, Gwanda Chakuamba, with 44.3%. Muluzi's UDF won 94 of 193 parliamentary seats, four short of a simple majority. Chakuamba's MCP took 63 seats, and its electoral ally, the AFORD, won 31; four seats went to independents. The results confirmed the regional voting trend set in 1994, with the UDF winning the densely populated south, the MCP strong in the central region and all of AFORD's seats coming from the rugged north.

Although international observers declared the contest free and fair, opponents alleged that the UDF had rigged the elections, and refused to recognize the outcome. Attempts to seek legal redress were rebuffed, leading to riots and the razing of 10 mosques in the north. At least two people were killed. Muluzi was inaugurated in Blantyre on 21 June 1999.

In July 2002, the National Assembly rejected proposals to amend the constitution to allow Muluzi to run for a third term in 2004. The proposals, resubmitted in February 2003, were quickly withdrawn under protests from opposition groups, civil society, and the diplomatic community. In all, three people were killed in the 2002 protests. Muluzi laid to rest speculation over his political intentions when he announced in April 2003 that the UDF National Executive Committee had endorsed a 68-year-old economist, Bingu wa Mutharika, as its presidential candidate for 2004. Mutharika, who hailed from Thyolo District 40 km (25 mi) southeast of Blantyre, was deputy governor of the Reserve Bank of Malawi before being appointed minister in the newly created Department of Economics and Planning.

Severe food shortages in 2002 affected some 3.2 million people. The shortages exacerbated living conditions for more than 65% of the population considered "poor," and for some 15% of the adult population infected with HIV/AIDS. Widows of AIDS victims were increasingly subjected to property grabbing by relatives.

In June 2003, overriding a court order, the government deported five men accused of al-Qaeda connections. Muslim protests in the central district of Kasungu were disbursed by police using rubber bullets and tear gas. In the town of Mangochi in the south, Muslim demonstrators looted seven churches and the offices of Save the Children USA. About 50 Muslims stormed the police sta-

tion where the detainees were being held, but were repelled by the police. Two of the five men headed local charities, while a third was a teacher at a Muslim school. Muluzi, himself a Muslim, declared that religious intolerance would not be allowed.

The third presidential and legislative elections were held on 20 May 2004. These elections had been scheduled to be held on 18 May, but were postponed for two days because the opposition complained of irregularities in the voters' roll. The opposition argued that the number of voters on the roll was several times larger than the eligible population of voting age in Malawi. The results were announced on 25 May by the Malawi Electoral Commission. Bingu wa Mutharika, the UDF candidate who had been handpicked by outgoing President Muluzi, was declared elected. Mutharika received 35% of the votes, John Tembo of the MCP received 27%, Gwanda Chakuamba—the candidate of the Mgwirizano Coalition—received 26%, Brown Mpinganjira of the National Democratic Alliance received 8%, and Justin Malewezi of the Peoples' Progressive Movement received 3%. Of the 193 National Assembly seats available, the MCP won 60 seats, the UDF won 49, the Mgwirizano Coalition won 28, and independents won 38. This is in stark contrast to the 1999 elections in which the UDF almost won a majority of the seats.

Surveys conducted by Malawi media groups before the election had put Gwanda Chakuamba, the candidate of the Mgwirizano Coalition—a seven-party opposition coalition—in the lead. Immediately after the announcement of the results riots broke out in the major cities of Malawi, particularly Blantyre, the stronghold of Chakuamba, and a number of people lost their lives, shot by the police. Both Chakuamba and John Tembo of the MCP immediately challenged the results in court and demanded a recount. Following the elections in 2004 the political climate in Malawi remained unstable. As of early 2006, the National Assembly was in the process of impeaching Bingu wa Mutharika, who, in February 2005, left the UDF to form his own party, the Democratic Progressive Party (DPP).

After Banda was forced to liberalize his regime, Mutharika was one of the founders of the United Democratic Front, the party that won Malawi's first multiparty elections in 1994. Mutharika was at that time a supporter of the UDF leader, President Bakili Muluzi, but he soon became a critic of Muluzi's economic policies and left the UDF. He formed the United Party (UP) in 1997 and unsuccessfully opposed Muluzi in the 1999 presidential elections. Mutharika dissolved the UP and rejoined the UDF after being offered the deputy governorship at the Reserve Bank of Malawi. Immediately after being elected president in 2004, Mutharika fell out of favor with his predecessor and supporter, Muluzi, because of Mutharika's zero tolerance policy toward corruption. Once out of the presidency, Muluzi refused to retire as head of UDF and remained its chair. Muluzi's staunch supporters accused Mutharika of persecuting and harassing them through his campaign to end corruption. There was talk of firing Mutharika from the UDF. On 5 February 2005, Mutharika announced his resignation from the UDF and formed his own political party, the DPP. There was also an alleged assassination plot against him by UDF stalwarts in early January 2005. Those accused were later pardoned by Mutharika, but he maintained the existence of the plot.

Mutharika continued to fight for his political survival as opposition parties forged ahead with plans to impeach him. The fight

pitted Mutharika against former president of the country and now chairman of the United Democratic Front (UDF), Muluzi, with the UDF proposing an impeachment motion after Mutharika left the party which had sponsored him in the 2004 national elections. Mutharika's formation of his own political organization, DPP, effectively relegated the UDF to an opposition rather than a ruling party. Thus, on paper, the opposition parties formed the largest bloc in parliament while Mutharika's party, the DPP, did not have any seats. Muluzi aggressively sought the cooperation of the other opposition parties (which included John Tembo's MCP and Gwanda Chakuamba's Republican Party) to oust Mutharika through impeachment proceedings. He promised that once Mutharika was removed, a national governing council composed of the leaders of the three major political parties would rule the country. Such a promise contradicts the constitution, which notes that in the event of a vacancy in the presidency, the vice president automatically takes over.

As of mid-2006, Malawi's political crisis had not been resolved, with the former president (Muluzi) facing a corruption probe from the government's Anti-Corruption Bureau (ACB), and his successor (Mutharika) facing impeachment in parliament. The ACB is carrying out what UDF sees as politically motivated investigations into allegations that Muluzi deposited Kwacha 1.4 billion (us\$11.4 million) of donor funds into his personal account for his own personal use during his tenure as president. Although Mutharika was seen as having narrowly won the possibly rigged presidential elections in May 2004 under a UDF ticket, once in office he quickly won public support for his anticorruption drive, which also received the backing of donors who had unfrozen aid to the country. In October 2005, there were a number of demonstrations both for and against Mutharika's impeachment. UDF supporters marched in the commercial capital of Blantyre, demanding the immediate impeachment and removal of Mutharika from office. On 24 October 2005, as an impeachment motion was tabled in parliament by UDF, angry DPP supporters and sympathizers marched on parliament to protest against the proposed motion. The demonstrations turned violent with marchers vandalizing cars of opposition MPs.

Observers note that important national issues such as a worsening food crisis and the plight of HIV/AIDS victims were sidelined by the political wrangle. Instead of tackling these issues the government was distracted and the parliament lost focus to assist in tackling these issues. During the last days of the Muluzi presidency, Western donors froze balance of payments support to Malawi over corruption and governance concerns. However, with Mutharika's strong anticorruption stance, aid began to flow back into the country. However, continuing political crisis could again jeopardize foreign development assistance to Malawi.

¹³GOVERNMENT

Malawi officially became a republic on 6 July 1966, and its first constitution was adopted that year. The current constitution took effect on 18 May 1995 reaffirming the president as the head of state and supreme executive authority. In July 2003, he led a 38-member cabinet. Legislative power is vested in a unicameral parliament comprising a National Assembly of 193 seats with mem-

bers elected by popular vote to serve five-year terms. The most recent elections were held in 2004.

¹⁴POLITICAL PARTIES

Malawi was officially a one-party state from October 1973 until July 1993. The Malawi Congress Party (MCP) was the national party and Hastings Kamuzu Banda was its president for life. All candidates for the National Assembly had to be members of the MCP.

For years the opposition groups in exile achieved little success in their efforts to unseat the Banda government. The Socialist League of Malawi (LESOMA), with headquarters in Harare, was directed by Attati Mpakati until his assassination in March 1983. A second group, the Malawi Freedom Movement (MAFREMO), based in Tanzania, was led by Orton Chirwa, who was seized by Malawi authorities in late 1981 and imprisoned for life until his death in 1992. The Congress for the Second Republic, also based in Tanzania, was led by former External Affairs Minister Kanyama Chiume. The Save Malawi Committee (SAMACO) was formed in Lusaka, Zambia, in 1983.

In September 1992, trade unionist Chakufwa Chihana formed the Alliance for Democracy (AFORD) before being convicted of sedition. AFORD and others pushed successfully for a referendum on adopting a multiparty system, and the United Democratic Front (UDF) combined with a coalition in exile (the United Front for Multiparty Democracy) late in 1992.

From the introduction of multiparty competition in May 1994 to the elections in 2004, the UDF and its leader, Bakili Muluzi, dominated the political arena. In the 1994 presidential contest, Muluzi garnered 47.3% of the vote, and his party 84 of the 177 elective seats in the National Assembly. Muluzi obtained 51.4% of the vote in the 1999 presidential poll, and the UDF won 94 of 193 Assembly seats. However, a shake-up in UDF hierarchy in 2003 revealed vulnerabilities in the party's leadership and organization. This led to Muluzi handpicking his successor, Bingu wa Mutharika, who narrowly won 36% of the vote in the controversial May 2004 elections. Furthermore, UDF won only 49 out of the 193 seats in parliament, showing that the dominance the UDF had during Muluzi's tenure had considerably waned. Bingu wa Mutharika then abandoned the UDF and moved on to form his own political party, the Democratic Progressive Party (DPP), a move which infuriated Bakili Muluzi who attempted to lure other opposition parties to join him in impeaching Mutharika.

Since the 2003 shake-up in the UDF hierarchy, dissenters from this shake-up have formed their own political parties. The splinter group parties from the UDF include the National Democratic Alliance (NDA) founded by Brown Mpinganjira, who fell out of favor with Bakili Muluzi. At the general elections of May 2004 this party won 8 out of 193 seats. Brown Mpinganjira later de-registered his party and rejoined the UDF. Other former UDF and non-UDF leaders of smaller parties formed a loose electoral alliance called the Mgwirizano Coalition. This coalition includes seven smaller parties: Malawi Democratic Party, Malawi Forum for Unity and Development, Movement for Genuine Democratic Change, National Unity Party, People's Progressive Movement, People's Transformation Party, and Republican Party. Gwanda Chakuamba, founder and leader of the Republican Party, was the presidential candidate for the Mgwirizano Coalition in the May

2004 elections. He won 26% of the vote and the Mgwirizano Coalition won 27 out of 193 seats.

A recent addition to the Malawi political landscape is the Democratic Progressive Party (DPP) which was the ruling political party in Malawi as of mid-2006. It was formed in February 2005 by Malawian President Bingu wa Mutharika after a dispute with the United Democratic Front. There were allegations that members of the former governing UDF did not adequately tackle corruption. The many defections from UDF greatly weakened the position of UDF in both the government and the national assembly. A plethora of smaller parties could wield power if they formed effective coalitions, as illustrated by the Mgwirizano Coalition.

¹⁵LOCAL GOVERNMENT

In 1996, Malawi was divided into three administrative regions—Northern, Central, and Southern—which were subdivided into 24 districts. In 2005 the number of districts was increased to 28 as some large districts were sub-divided into two. District councils provide markets, postal agencies, roads, and rural water supplies and exercise control over business premises and the brewing and sale of beer. More important, however, are the councils' responsibilities for primary education. Some of the councils run public health clinics. Council expenditures are mainly financed from direct government education grants, calculated to meet the salaries of teachers in most of the district schools. Other sources of revenue include annual taxes on all males over the age of 17 years who are residents in the district and charges for services rendered.

Town councils have powers similar to those of the district councils, but with greater emphasis on the problems that arise in urban areas. Their main functions are sewerage, removal of refuse, the abatement of nuisances, construction and maintenance of roads, and, in some cases, the provision of fire-fighting services. Revenue for town councils comes mainly from direct taxes on property.

¹⁶JUDICIAL SYSTEM

Since 1969, Malawi has operated under two parallel court systems. The first is based on the United Kingdom legal system with local courts and a local appeals court in each district. Formerly, these courts heard all cases of customary law and had wide statutory, criminal, and civil jurisdiction. The upper layers consist of the Supreme Court of Appeal, the High Court, and magistrates' courts. A chief justice and four puisne judges appointed by the president staff the High Court. There is a chain of appeals from the local courts up to the Supreme Court of Appeal.

A second system was established in November 1969, when the National Assembly empowered the president to authorize traditional African courts to try all types of criminal cases and to impose the death penalty; the president was also permitted to deny the right of appeal to the High Court against sentences passed by the traditional courts, a right formerly guaranteed by the constitution. Traditional court justices are all appointed by the president. Appeals from traditional courts go to the district traditional appeals courts and then to the National Traditional Appeal Court. Appeals from regional traditional courts, which are criminal courts of the first instance, go directly to the National Traditional Appeal Court.

In 1993, the attorney general suspended the operation of regional and national level traditional courts in response to a report

by the National Consultative Council on problems in the workings of the traditional court system. Since then the trend is toward moving serious criminal and political cases from traditional to modern courts. Education and training seminars have led to some improvements in the functioning of the local traditional courts.

The constitution provides for an independent judiciary, which is respected in practice. Defendants have the right to public trial, to have an attorney, to challenge evidence and witnesses, and to appeal. The constitution superseded many old repressive laws. The High Court may overturn old laws that conflict with the constitution.

¹⁷ARMED FORCES

In 2005, Malawi had an army of 5,300 personnel, organized into 3 infantry battalions, 1 independent paratroop battalion, 1 Marine company and 1 support battalion. The Army's air wing numbered 200 and the maritime wing had 220 members. There was a paramilitary gendarmerie of 1,500 in the mobile police force. In 2005, the defense budget totaled \$12.8 million.

¹⁸INTERNATIONAL COOPERATION

Malawi became a member of the United Nations on 1 December 1964; the nation participates in ECA and several nonregional specialized agencies, such as the FAO, World Bank, ILO, IFC, UNESCO, UNIDO, and the WHO. Malawi also belongs to the WTO, the African Development Bank, the ACP Group, the Commonwealth of Nations, COMESA, G-77, the African Union, and the Southern Africa Development Community (SADC). The country is a member of the Nonaligned Movement and the Organization for the Prohibition of Chemical Weapons. The government has offered support to UN missions and operations in Kosovo (est. 1999), Liberia (est. 2003), the DROC (est. 1999), and Burundi (est. 2004).

In environmental cooperation, Malawi is part of the Basel Convention, the Convention on Biological Diversity, Ramsar, CITES, the Kyoto Protocol, the Montréal Protocol, MARPOL, the Nuclear Test Ban Treaty, and the UN Conventions on Climate Change and Desertification.

¹⁹ECONOMY

Malawi is an agricultural economy which, in recent years, has been troubled by drought and financial instability. It is dependent for most of its income on the export sales of tobacco (60%), and tea and sugar (20%). Other agricultural products include peanuts, coffee, and wood products. As a result of the 1992 drought, GDP declined by 7.9% after averaging 4.5% annual growth in 1989–91, and an impressive 6.7% annual growth rate during the 1970s. Growth averaged an annual 3.7% from 1988 to 1998. In 2001 GDP grew at -4.9% owing to a devastating drought. It was 1.8% in 2002, 4.4% in 2003, 4.2% in 2004 and 1% in 2005. International aid donors, concerned about human rights abuses in Malawi, have tied future support to human rights reforms. Beginning in 2000, the country was the recipient of \$1 billion in debt service relief under the IMF/World Bank Heavily Indebted Poor Countries Initiative.

Manufacturing is small-scale, directed mainly to the processing of export crops. In 2000, the agricultural sector employed an estimated 86% of Malawi's population and accounted for about 40% of GDP. Over 90% of the population lives in rural areas. The sector experienced severe droughts in 1979–81, 1992, 1994, and

2001–02. Periods of flooding also plague Malawi, as happened in 2003. Production of maize, the main food staple, during the 2001/02 growing season was 1.6 million metric tons, approximately 600,000 short of estimated domestic demand. The World Bank approved a \$50-million assistance package for drought recovery in Malawi in November 2002. Other environmental challenges include deforestation and erosion. Recent economic reforms have led to the market pricing in the agricultural sector. The fledgling mining sector in Malawi is slowly growing with the support of international financing.

The government continues to privatize the ownership of public enterprises although the wealth of the country resides in the hands of a small elite. By 2005, about 50% of the more than 90 state-owned enterprises had been sold to private hands, 22% were actively being offered for privatization and an additional 13% had been earmarked for future transfer to the private sector.

²⁰INCOME

The US Central Intelligence Agency (CIA) reports that in 2005 Malawi's gross domestic product (GDP) was estimated at \$7.6 billion. The CIA defines GDP as the value of all final goods and services produced within a nation in a given year and computed on the basis of purchasing power parity (PPP) rather than value as measured on the basis of the rate of exchange based on current dollars. The per capita GDP was estimated at \$600. The annual growth rate of GDP was estimated at 1%. The average inflation rate in 2005 was 15.4%. It was estimated that in 2005 agriculture accounted for 35.9% of GDP, industry 14.5%, and services 49.6%.

According to the World Bank, in 2003 remittances from citizens working abroad totaled \$1 million and accounted for approximately 0.1% of GDP. Foreign aid receipts amounted to \$498 million or about \$45 per capita and accounted for approximately 29.8% of the gross national income (GNI).

The World Bank reports that in 2003 household consumption in Malawi totaled \$1.46 billion or about \$132 per capita based on a GDP of \$1.7 billion, measured in current dollars rather than PPP. Household consumption includes expenditures of individuals, households, and nongovernmental organizations on goods and services, excluding purchases of dwellings. It was estimated that for the period 1990 to 2003 household consumption grew at an average annual rate of 4.4%. Approximately 50% of household consumption was spent on food, 7% on fuel, 2% on health care, and 6% on education. It was estimated that in 2004 about 55% of the population had incomes below the poverty line.

²¹LABOR

As of 2001, the economically active population was estimated at 4.5 million. According to a 2003 estimate, 90% of the labor force engaged in agriculture. There is very little industry, and no available data on unemployment.

Although sanctioned by law, union membership is quite low due to the small number of workers in the formal sector of the economy. About 15% of the workforce was unionized in 2002. The only labor federation was the Trades Union Congress of Malawi, to which all unions belonged. In theory, unions have the right to organize, bargain collectively, and strike, but in practice labor relations are still in development.

The minimum working age is 14, but many children work due to cultural norms, agricultural predominance, and severe economic hardship. In 2002, the minimum wage was approximately \$0.89 per day in urban areas and \$0.66 in rural areas. This does not provide an adequate living wage. The legal maximum workweek is 48 hours but this regulation is not generally enforced.

²²AGRICULTURE

The agricultural sector is drought-prone and experienced severe droughts in 1979–81, 1992, and 1994. About 77% of the total land area of Malawi is under customary tenure—that is, subject to land allocation by village headmen based on traditional rights of succession by descent. Estate farming occupies about 23% of the cultivated land and provides about 90% of export earnings. In all, about 21% of Malawi's total land area is arable. Malawi is self-sufficient in food production (except during droughts), but the population increased more rapidly than the food supply in the 1980s.

Tobacco was first grown in 1889 near Blantyre in southern Malawi. Today, most production comes from the central region (around Lilongwe). Tobacco production was estimated at a record 160,014 tons in 1996 but fell to 69,500 tons in 2004. Malawi exports more than 95% of the tobacco it produces, which generates some 70% of all foreign earnings. Malawi's tobacco sector is in transition away from a rigid government-controlled system to a more market-oriented system that includes smallholder tobacco growers.

Tea, a major export crop, is produced mostly on estates; about 16,000 hectares (40,000 acres) are in tea plantations, mainly in the Mulanje and Thyolo districts. Production in 2004 was 45,000 tons. Sugarcane production was about 2,100,000 tons in 2004. Other cash crops produced in 2004 include peanuts, 61,000 tons, and seed cotton, 40,000 tons.

Although subsistence farmers participate in the production of export crops more extensively now than in the preindependence period, much customary agriculture is still devoted to cereal production. Pressure of population on the land is mounting and, in a few areas, expansion of acreage under export crops has been discouraged in favor of food production. Corn is the staple food crop; about 1,733,000 tons were produced in 2004. Late rains, floods, and an increasing Mozambican refugee population kept corn production from meeting domestic demand during the mid-1990s. Other food crops, with 2004 estimated production figures, include cassava, 2,559,000 tons; potatoes, 1,784,000 tons; beans, 79,000 tons; sorghum, 45,000 tons; plantains, 200,000 tons; bananas, 93,000 tons; and paddy rice, 50,000 tons.

²³ANIMAL HUSBANDRY

Animal husbandry plays a minor role in the economy. Pressure on the land for cultivation is sufficiently intense in many areas to rule out stock-keeping on any scale. In 2005 there were an estimated 1,900,000 goats, 750,000 head of cattle, 456,000 hogs, and 115,000 sheep. The number of poultry was estimated at 15.2 million in 2005. Meat production totaled 59,000 tons in 2004, includ-

ing 21,000 tons of pork and 16,000 tons of beef. Milk production was estimated at 35,000 tons.

²⁴FISHING

The growing commercial fishing industry is concentrated mainly in Lake Malawi, with small-scale activity in Lake Malombe, Lake Chilwa, and the Shire River. Fish farming is carried on in the south. The total catch in 2003 was estimated at 54,200 tons. Large employers of labor in the Southern Region are the major buyers, and much of the catch is sold directly to them. Fish from Lake Malawi contribute about 70% of animal protein consumption.

²⁵FORESTRY

Forests and woodlands cover an estimated 2.6 million hectares (6.3 million acres), or 27% of the land area. Natural forests are extensive, and in the high-altitude regions, the Forestry Department is engaged in a softwood afforestation program. However, Malawi's annual rate of deforestation was 2.4% during 1990–2000. Sizable plantations of pine, cypress, and cedar have been established. Roundwood removals in 2004 were estimated at 5,621,000 cu m (198,400,000 cu ft), of which 91% went for fuel.

²⁶MINING

Quarrying for limestone and other building materials was the major mining activity in Malawi, but gemstones, including agate, amethyst, aquamarine, garnet, rhodolite, rubies, and sapphires, have also been produced, on a small scale. In 2004, a total of 21,224 metric tons of limestone (for cement) was produced. A total of 1,820 kg of gemstones were extracted in 2004, down from 2,297 kg in 2003. Also produced in 2004 were dolomite, lime, and crushed stone for aggregate, as well as possibly clays, sand and gravel, and other stone. The country had known deposits of apatite, asbestos, bauxite, columbium (niobium), corundum, dimension stone (including blue and black granite), galena, gold, granite, graphite, ilmenite, kaolin, kyanite, mica, monazite, phosphate rock, pyrite, rutile, tourmaline, uranium, and vermiculite, which have occasionally been exploited. Prospecting for other minerals has been undertaken, but no resources of commercial significance have been discovered, except for coal, bauxite (28.8 million tons), kaolin (14.1 million tons), silica sand (25 million tons), and monazite and strontianite (11 million tons in Kangankunde Hill). Mining and quarrying accounted for 1% of GDP in 2004. The mining sector in 2003, grew by 23.5%. No minerals were among the leading export commodities. The outlook for Malawi's mineral industry was tied to the country's ability to spur exports, improve educational and health facilities, solve environmental problems of deforestation and erosion, and deal with the rapidly growing problem of HIV/AIDS.

²⁷ENERGY AND POWER

Malawi, as of 1 January 2005 had no known petroleum, or natural gas reserves. Nor does it have any oil refining capacity. However, the country does have small recoverable reserves of coal.

In 2004, demand for petroleum products averaged 6,000 barrels per day, all of which was imported. There was no recorded demand or imports of natural gas in that year. Low-grade bituminous coal reserves were known about for many years, but mining did not begin until the last decades of the 20th century. Ma-

lawi has recoverable coal reserves of about 2 million short tons, reported as of July 2005. In 2003, coal consumption came to 0.02 million short tons.

Both the consumption and the production of electric power are small, even by African standards. Installed capacity, as of 1 January 2003 totaled 308,000 kW, the bulk of which is hydroelectric. In 2002, hydropower accounted for a little more than 93% of capacity, with conventional thermal plants accounting for the rest. In 2003, electric power output totaled 1.30 billion kWh, with demand that year at 1.21 billion kWh.

²⁸INDUSTRY

After a decade of rapid expansion—11% average growth per year in the 1970s—the pace of manufacturing growth slowed to 3.6% during 1980–90, and during 1990–2000, to 1.7%. In 2004, industry accounted for 19% of GDP.

Although Malawi's manufacturing sector is small, it is diverse. The processing of tea, tobacco, sugar, coffee, cement, and cotton accounts for most of its output. Factories manufacture soap, detergents, cigarettes, furniture, cookies, bread, blankets and rugs, clothing, and mineral waters. Other installations include a gin distillery, a cotton mill, and two textile plants. Brick making is well established. Roofing tiles are also produced, and radios are assembled. Other products made in Malawi include agricultural implements, bicycle frames, polishes, edible oils and fats, cattle foodstuffs, flour, matches, fishing nets, rope, twine and yarns, toiletries, and footwear. Two plants in Malawi retread tires, and its industries make a wide range of metal products.

²⁹SCIENCE AND TECHNOLOGY

Research stations for tea, tobacco, and other aspects of agriculture conduct their activities under the auspices of the Ministry of Agriculture. The Ministry of Forestry and Natural Resources maintains forestry and fisheries research units. The University of Malawi includes Bunda College of Agriculture and Kamuzu College of Nursing, both at Lilongwe; Malawi Polytechnic and the College of Medicine at Blantyre; and Chancellor College at Zomba, which has a faculty of science. The Geological Survey of Malawi, founded in 1921, is headquartered in Zomba. The Medical Association of Malawi, founded in 1967, is headquartered in Blantyre.

In 1987–97, science and engineering students accounted for 27% of college and university enrollments. In 2002, high technology exports were valued at \$1 million, 3% of the country's manufactured exports.

³⁰DOMESTIC TRADE

Domestic trade is concentrated in the larger towns, since transportation of goods to most rural areas is difficult and most rural residents have extremely low incomes. Agriculture is the basis of the economy, with about 90% of the population employed in subsistence farming. Local markets and stands for produce and baked goods prevail.

A small manufacturing sector is located near Blantyre, which is the country's major commercial center. There are a few larger supermarkets and grocery stores in Lilongwe, but with limited inventories. Karonga and Nsanje are the main trading ports. Zomba is a regional commercial center for agriculture. Licenses are required for all persons engaged in trading; fees vary with the nature

Principal Trading Partners - Malawi (2003)

(In millions of US dollars)

Country	Exports	Imports	Balance
World	457.0	723.5	-266.5
South Africa	58.6	291.1	-232.5
United States	58.2	24.1	34.1
Kenya	37.5	9.2	28.3
United Kingdom	36.7	39.0	-2.3
Germany	33.3	10.4	22.9
Netherlands	31.5	4.1	27.4
Japan	26.5	30.2	-3.7
Egypt	17.9		17.9
France-Monaco	15.1	4.2	10.9
Belgium	13.6	8.9	4.7

(...) data not available or not significant.

SOURCE: 2003 International Trade Statistics Yearbook, New York: United Nations, 2004.

of the business. In 2005 inflation was about 15.4% a decline from a high of 22.7%. Per capita GDP was at about \$600 in 2004.

Business hours are 7:30 or 8 Am to noon and 1 or 1:30 PM to 4:30 or 5 PM, Monday through Friday, and 7:30 or 8 Am to noon or 12:30 PM on Saturday. Banks are open weekdays from 8 to 12:30 PM (to 11:30 AM on Wednesday and 10:30 AM on Saturday).

³¹FOREIGN TRADE

Malawi mostly exports tobacco (66%). Other commodity exports include tea (7.6%), sugar (6.0%), coffee (4.0%), and woven cotton fabrics (2.5%). Tea is sold primarily to the United Kingdom while sugar exports go to the EU and the United States.

³²BALANCE OF PAYMENTS

Malawi runs an annual deficit on current accounts, which is generally mitigated but not annulled by capital inflows, mostly in the form of development loans.

The Economist Intelligence Unit reported that in 2005 the purchasing power parity of Malawi's exports was \$364.1 million while imports totaled \$645 million resulting in a trade deficit of \$280.9 million.

³³BANKING AND SECURITIES

The Reserve Bank of Malawi was established in Blantyre in 1964. It took over, by stages, the functions in Malawi of the former Bank of Rhodesia and Nyasaland until that bank wound up its affairs in June 1965. The main duties of the Reserve Bank are to maintain currency stability and to act as banker to the government and to the commercial banks. The Reserve Bank administers exchange control and acts as registrar for local registered stock. The Reserve Bank also handles the issue of treasury bills on behalf of the government.

Malawi's financial services are unsophisticated and basic. Aside from the central bank, there are five licensed commercial banks, which are dominated by the two government-owned banks, the National Bank of Malawi and the Commercial Bank of Malawi. In 1999, the NBM was 48% owned by Press Corporation Limited (PCL), and 39% by ADMARC; CBM was 23% owned by PCL, 22%

by the Malawi government in direct shareholding, and 17% by the Malawi Development Corporation. The Malawi government owns MDC, ADMARC, and is PCL's largest shareholder (49%). As of 31 March 1999, total assets of the five banks reached about \$300 million. The other three commercial banks are the First Merchant Bank Limited, the Finance Bank of Malawi, and Indefinance.

The Investment and Development Bank of Malawi (Indebank), formed in 1972 with foreign and local participation, provides medium- and long-term credit. Although the country's financial market has been liberalized, the sole mortgage finance institution, the New Building Society (NBS), which came into operation at independence in March 1964, faces no competition. The New Building Society's assets stood at \$244.5 million in 1995.

A subsidiary of Indebank, the Investment and Development Fund (Indefund), finances small and medium-sized enterprises. The Malawi Development Corporation (MDC), which services the needs of large-scale industry, is state-owned. The Post Office Savings Bank (POSB) was restructured in 1994 and licensed as a commercial bank, the Malawi Savings Bank (MSB). Other major financial institutions include Loita Investment Bank, the Leasing and Financing Co. of Malawi (LFC), the Malawi Rural Finance Company (MRFC), and the Finance Corporation of Malawi (FINCOM).

The International Monetary Fund reports that in 2001, currency and demand deposits—an aggregate commonly known as M1—were equal to \$136.1 million. In that same year, M2—an aggregate equal to M1 plus savings deposits, small time deposits, and money market mutual funds—was \$268.3 million. The discount rate, the interest rate at which the central bank lends to financial institutions in the short term, was 46.8%.

The Malawi Stock Exchange (MSE) was established in December 1994 along with Stockbrokers Malawi to deal with listed company shares and to act as a broker in government and other secu-

(In millions of US dollars)			
Current Account		-200.7	
Balance on goods	-150.8		
Imports	-573.2		
Exports	422.4		
Balance on services	-172.5		
Balance on income	-38.5		
Current transfers	161.1		
Capital Account			
Financial Account		134.0	
Direct investment abroad			
Direct investment in Malawi	5.9		
Portfolio investment assets			
Portfolio investment liabilities			
Financial derivatives			
Other investment assets			
Other investment liabilities	128.1		
Net Errors and Omissions		156.7	
Reserves and Related Items		-90.0	
() data not available or not significant.			

rities approved by the Reserve Bank of Malawi (RBM). The stock exchange had no listings until November 1996, when shares in NICO were put up for sale. Since November 1994, the RBM has marketed Treasury bills of varying maturities (30, 61, 91, and 182 days) in an attempt to encourage greater participation by the private sector.

³⁴INSURANCE

Most insurance firms operating in Malawi are owned or sponsored by parent companies in the United Kingdom. However, the leading company, the National Insurance Co. (NICO), is owned by Malawi interests. There were seven insurance companies in operation in 1997. Motor vehicle insurance is compulsory.

35 PUBLIC FINANCE

Government revenues derive from import duties, income taxes on companies and individuals, income from government enterprises, excise duties, licenses, and value-added taxes. The fiscal year runs from 1 April to 31 March. Government consumption, which had an average annual growth rate of 7.0% during the 1980s, declined by 4.0% annually during the 1990s, and by 9.5% in 1998. Education, health, and agriculture were the three biggest items on the budget for 2000.

The US Central Intelligence Agency (CIA) estimated that in 2005 Malawi's central government took in revenues of approximately \$844.6 million and had expenditures of \$913.9 million. Revenues minus expenditures totaled approximately -\$69.3 million. Public debt in 2005 amounted to 208.6% of GDP. Total external debt was \$3.284 billion.

³⁶TAXATION

Individuals pay taxes on all income from Malawi, whether they are residents or nonresidents. Most operating businesses are required to prepay estimated tax on a quarterly basis. The corporate income tax in 2005 was 30%. Branches of foreign companies were taxed at 35%, but reduced rates applied to insurance businesses (21%), and to ecclesiastical, charitable or educational institutions or trusts (25%). Companies operating in export processing zones (EPZs) are exempt from corporate tax, and companies operating in priority areas can qualify for a ten-year exemption, followed by a reduced 15% tax rate, when the exemption expires. Other tax allowances are offered—for mining companies, for manufacturers, for exports, for training, among others—as investment incentives. Royalties, rents, fees and commissions are subject to a 20% withholding tax. Interest from banks is also subject to a 20% withholding rate if the interest is over 10,000 kwacha.

The income of individuals and partnerships is taxed according to a graduated scale with rates from 0–30%. For 2004, the government introduced a new top rate of 40%, and raised the threshold for taxable income from 30,000 kwacha to 36,000 kwacha (about \$340 to \$410). Municipal taxes are based on property valuations.

Malawi's main indirect tax is a 17.5% value-added tax (VAT) which applies to goods and selected services, including luxury goods and electronics, as well as imports.

³⁷CUSTOMS AND DUTIES

Trade licenses are required for the import and export of certain goods, including military uniforms, wild animals, some food, and military equipment. Malawi is a member of the Southern African Development Community (SADC) and the Common Market for Eastern and Southern Africa (COMESA), granting trade preferences to member states. The country also has bilateral trade agreements with Zimbabwe and South Africa, granting the duty-free exchange of goods.

In 1998, the government eliminated export taxes on tobacco, sugar, tea, and coffee. Machinery, basic foodstuffs, and raw materials are admitted with a 10–5% tax. In July 1999, the maximum tariff rate was reduced from 30% of value to 25%. Tariffs on intermediate goods and raw materials were reduced from 10% to 5% and from 5% to 0%, respectively.

Luxury goods are assessed at higher rates than ordinary consumer items. Excise duties are levied for revenue purposes on spirits, beer, cigarettes and tobacco, petroleum products, and certain other items.

³⁸FOREIGN INVESTMENT

The government actively encourages foreign investment, particularly in agriculture and in import-substitution and labor-intensive industries. Incentives such as exclusive licensing rights, tariff protection, and liberal depreciation allowances are offered. These incentives also include a tax allowance of 40% for new buildings and machinery, 20% for used buildings and machinery, and a 100% deduction for a manufacturing company's operating expenses for the first two years. Other incentives are: no import duty on heavy goods vehicles, raw materials for manufacturing, a maximum import tariff rate of 25%, no withholding tax on dividends, and tax holidays. Exporters do not have to pay the normal taxes or import duties. Repatriation of dividends and profits are freely permitted.

Encouraged by the formation of the Malawi Development Corp. and the implementation of a development plan, foreign investment increased in the mid-1960s. A sugar scheme on the lower Shire River was financed to a great extent by foreign investment, as were a distillery and a brewery. In 1987, Lever Brothers, Portland Cement, and David Whitehead and Sons had industrial plants in Malawi. The large plantation enterprises were originally established with capital largely from the United Kingdom. Exploration for oil under Lake Malawi began in 1999 but has not yielded any positive results so far.

Foreign direct investment (FDI) in Malawi was \$22 million in 1997, but rose to \$70 million in 1998. Annual FDI inflow averaged between \$45 million and \$60 million for the period 1999 to 2001.

³⁹ECONOMIC DEVELOPMENT

During the first decades of independence, agricultural development was emphasized. The government sought to implement this policy by providing the family farmer with basic agricultural support facilities, such as extension services, training, irrigation, and research, and by increasing the output of fertile areas through farm credit, marketing, and processing facilities. During this period, four major agricultural developments were sponsored: the Shire Valley Agricultural Development Project in the south; the

Lilongwe Land Development Program and the Central Region Lakeshore Development Project, both in the Central Region; and the Karonga Rural Development Project in the north.

More recently, improvements in the transportation infrastructure, especially in roads, have been emphasized. In the manufacturing sector, the government has stressed diversification. With major constraints on its foreign exchange, Malawi aims to reduce the trade gap, encourage exports, and reduce government expenditures.

The United Kingdom has traditionally been Malawi's principal aid donor. South Africa has been a significant source of aid as well, especially in financing construction in the capital at Lilongwe and the railway extension from Lilongwe to Mchinji. Other significant aid donors have included the European Union, France, Canada, Germany, Japan, the United States, Denmark, the African Development Bank, and the World Bank/IDA. In 1998, Malawi started a six-month International Monetary Fund (IMF) macroeconomic program aimed at reigning in the almost 60% inflation rate, with little success as of 1999.

In 2000, Malawi was approved for \$1 billion in debt service relief under the IMF/World Bank's Heavily Indebted Poor Countries (HIPC) initiative, to support poverty reduction efforts through expenditures on health, education, and rural development, among other areas. Also in 2000, Malawi negotiated a three-year \$58 million Poverty Reduction and Growth Facility (PRGF) Arrangement with the IMF, which was to expire in December 2003. In September 2002, the IMF approved \$23 million in emergency relief to support large imports of food due to shortages that year, and to fight malnutrition and starvation, particularly among those affected with HIV/AIDS. Recent government initiatives have targeted improvements in roads, and with participation from the private sector, improvements in railroads and telecommunications.

A new three-year PRGF was signed with the IMF, worth \$56 million, which commenced in July 2005. The main aim of the new PRGF is to restore fiscal discipline, with the priority on reducing domestic debt. The signing of the new PRGF increased the probability that Malawi will reach completion point around mid-2006 under the IMF-World Bank heavily indebted poor countries (HIPC) debt relief initiative. Once this completion point is reached a reduction in debt stock will be awarded by the IMF-World Bank. However, as the Economist Intelligence Unit states, various criteria need to be achieved before this can occur. First, the government needs to have its first two PRGF reviews concluded successfully by the end of January 2006. Second, it needs to have achieved one year of successful implementation of the poverty reduction program, which could be met by the end of 2005. Third, it must complete 11 specific completion point triggers, which would take a minimum of one year. However, the most important thing is that donors have resumed financial assistance to Malawi following the recent IMF deal, with the UK Department of International Development the first to resume funding of £20 million (\$37 million) for budgetary support.

⁴⁰SOCIAL DEVELOPMENT

Pensions systems exists for public employees only. Government hospitals and clinics provides some medical services free to residents. Employers are required to obtain private worker's injury insurance. Worker's compensation is provided for disability and survivor benefits.

The constitution specifies equal rights for women and minorities, but women face widespread discrimination in the home and in employment opportunities. Spousal abuse is common, and the authorities rarely intervene. Inheritance practices often leave widows without their share of the family's assets. Women are much more likely to be illiterate than their male counterparts. In 2004 the government addressed women's concerns, focusing on gender balance in political representation.

Some human rights abuses continued to occur under the democratic government. The use of excessive force and the mistreatment of prisoners is reported. Human rights organizations are free to operate openly and without restrictions.

⁴¹HEALTH

Health services, which rank among the poorest in Africa, are under the jurisdiction and supervision of the Ministry of Health and are provided to Africans free of charge. Approximately 80% of the population had access to health care services. As of 2004, it was estimated that there were fewer than two physicians 100,000 people. In 2000, 57% of the population had access to safe drinking water and 77% had adequate sanitation. Access to safe water and sanitation at times has been severely impeded by war.

The major health threats are malnutrition, malaria, tuberculosis, measles, dysentery, and bilharzia. Hookworm and schistosomiasis are widespread. The HIV/AIDS prevalence was 14.20 per 100 adults in 2003. As of 2004, there were approximately 900,000 people living with HIV/AIDS in the country. There were an estimated 84,000 deaths from AIDS in 2003. Malawi has taken an aggressive approach to AIDS prevention and allocates a substantial portion of its health budget on treatment.

As of 2002, the crude birth rate and overall mortality rate were estimated at, respectively, 37.13 and 23.2 per 1,000 people. About 31% of married women were using contraceptives as of 2000. The infant mortality rate in 2005 was 96.14 per 1,000 live births. The major cause of infant death in Malawi is diarrheal disease. The maternal mortality rate was 580 per 100,000 live births. An estimated 48% of children under five years old were considered malnourished. Immunization rates for children up to one year old were: tuberculosis, 100%; diphtheria, pertussis, and tetanus, 95%; polio, 94%; and measles, 87%. Life expectancy was 41.43 years in 2005.

⁴²HOUSING

About 90% of the population live in rural areas. The traditional dwelling, used by anywhere from 45–65% of the total population, is a single-family home made of mud brick walls and a thatched roof. There are some more permanent structures, which are made with concrete, stone, or burnt brick walls and iron sheet, concrete, or asbestos roofs. Most dwellings have two or three rooms and the average household size is about 4.3 people. In 1998, at least 86% of dwellings were owner occupied. Only about 2.5% of residences had access to indoor piped water. Most drinking water was taken from boreholes, unprotected wells, and/or rivers and streams. About 74% of the population (both urban and rural) used pit latrines. About 22% had no toilets at all. Only 4.9% of the popula-

tion had access to electricity. Wood is typically used for cooking fuel and paraffin is used for lighting.

Government-built houses are either rented or sold. The Malawi Housing Corp. has also developed housing plots in order to relocate urban squatters.

⁴³EDUCATION

Control of education, including mission schools, is in the hands of the Ministry of Education. Attendance is compulsory for eight years at the primary level. Secondary education lasts for four years. The academic year runs from September to July.

As of 1999, 69% of primary-school-age children were enrolled in school. Most children in remote rural areas do not attend school. In 2003, secondary school enrollment was about 29% of age-eligible students. It is estimated that about 71% of all students complete their primary education. The student-to-teacher ratio for primary school was at about 70:1 in 2003; the ratio for secondary school was about 46:1.

The University of Malawi, inaugurated at Zomba on 6 October 1965, has four constituent colleges at Zomba, Lilongwe, and Blantyre. A new medical school was established in Blantyre. In 2003, less than 1% of the tertiary age population were enrolled in some type of higher education program. The adult literacy rate for 2004 was estimated at about 64.1%, with 74.9% for men and 54% for women.

As of 2003, public expenditure on education was estimated at 6% of GDP, or 24.6% of total government expenditures.

⁴⁴LIBRARIES AND MUSEUMS

The Malawi National Library Service, founded in 1968, has more than 804,000 volumes and maintains a nationwide interloan system with headquarters in Lilongwe, regional branches in Blantyre, Mulanje, Luchenza, Mzuzu and Karonga, and a number of smaller rural libraries and library centers. The largest library is that of the University of Malawi (375,000 volumes). The US Information Agency maintains a small library in Lilongwe, and the British Council has libraries in Blantyre and in the capital. The National Archives are in Zomba and contain 40,000 volumes.

The Museum of Malawi (1959), in Blantyre, has a collection displaying the nation's archaeology, history, and ethnography. The Cultural & Museum Center Karonga serves as a museum of natural history, including dinosaur fossils and other prehistoric remains. Other museums include the Lake Malawi Museum in Mangochi and a regional museum in Mzuzu. There is also a postal museum in Namaka housed in a traditional postal carrier's rest hut.

⁴⁵MEDIA

In 2003, there were an estimated eight mainline telephones for every 1,000 people; about 17,400 people were on a waiting list for telephone service installation. The same year, there were approximately 13 mobile phones in use for every 1,000 people.

Radio broadcasting services were provided in English and Chichewa by the state-owned Malawi Broadcasting Corp. over two stations in 2004. The same year, there were 14 private FM stations with limited coverage, including 6 religious stations. State-owned Television Malawi was he only national television broadcaster. In 2003, there were an estimated 499 radios and 4 television sets for every 1,000 people. The same year, there were 1.5 personal

computers for every 1,000 people and 3 of every 1,000 people had access to the Internet. There was one secure Internet server in the country in 2004.

The Daily Times, published in English in Blantyre, appears Monday through Friday and had a circulation of 22,000 in 2002. The other major daily publications were Computer Monitor, Michiru Sun, The Enquirer, and U.D.F. News (United Democratic Front). The Malawi News, a weekly, had a circulation of 30,000. Other weeklies include The Independent, The Nation, and The New Express.

Though previously strictly controlled by the government, the media enjoy new constitutional provisions suspending censorship powers. The government is said to respect these new provisions.

⁴⁶ORGANIZATIONS

The Malawi Chamber of Commerce and Industry has its headquarters at Blantyre. A branch of the British Medical Association has been organized in Zomba. In the larger towns, musical societies and theater clubs have been established.

The League of Malawi Women and the League of Malawi Youth are active. Other national youth organizations include the Catholic Students Community of Malawi, Malawi Young Pioneers, Student Alliance for Rural Development, and the Student Christian Organization of Malawi. A variety of sports associations are also active.

Service clubs include the Rotary, Lions Clubs, and the British Empire Service League. Some social welfare and economic development groups have organized under the umbrella of the Council for Nongovernmental Organizations in Malawi, established in 1985. International organizations with active chapters include the Salvation Army, Habitat for Humanity, UNICEF, and the Red Cross.

⁴⁷TOURISM, TRAVEL, AND RECREATION

Tourist facilities are improving with the development of Malawi. The major cities and resorts are not as limited as the smaller, rural areas. The main tourist attraction in Malawi is Lake Malawi; the visitor is well served there by hotels and recreational facilities. There are also eight-day excursions around the lake available. Game parks, Mt. Mulanje, and Mt. Zomba also attract the tourist trade

In 2003, there were 420,911 tourists who arrived in Malawi, almost 21% of whom came from Mozambique. Tourist receipts totaled \$43 million that year. Hotel rooms numbered 59,396 with 63,585 beds and an occupancy rate of 27% in 2002. The average length of stay was eight nights. A passport, proof of sufficient funds, and onward/return ticket are required for entry into Malawi. Upon entry, a 30-day visa is issued. Proof of vaccination against yellow fever is required for travelers from infected areas.

In 2004, the US Department of State estimated the daily cost of staying in Mangochi at \$224; in Lilongwe, \$180; and in Blantyre, \$167.

⁴⁸FAMOUS MALAWIANS

The dominant historic political figure is Dr. Hastings Kamuzu Banda (1906–1997). After a long period of medical practice in England, and a brief one in Ghana, he returned to Nyasaland in 1958 to lead the Malawi Congress Party. Following the declaration

of a state of emergency, Banda was detained from March 1959 to April 1960. He became Malawi's first prime minister in 1963, and in 1966 he became Malawi's first president; he was named president for life in 1971 and ruled without interruption until ousted in a 1994 election mandated by constitutional reform. Bakili Muluzi (b.1943) was president from 1994–2004. Bingu wa Mutharika (b.1934) won a disputed election to become president in 2004.

⁴⁹DEPENDENCIES

Malawi has no territories or colonies.

⁵⁰BIBLIOGRAPHY

Decalo, Samuel. *The Stable Minority: Civilian Rule in Africa*, 1960–1990. Gainesville, Fla.: FAP Books, 1998.

Democracy and Political Change in Sub-Saharan Africa. New York: Routledge, 1995.

Else, David. *Malawi, Mozambique, and Zambia*. Oakland, Calif.: Lonely Planet, 1997.

Harmon, Daniel E. Southeast Africa: 1880 to the Present: Reclaiming a Region of Natural Wealth. Philadelphia, PA: Chelsea House Publishers, 2002.

Kalinga, Owen J. M. and Cynthia A. Crosby. *Historical Dictionary of Malawi*. 3rd ed. Lanham, Md.: Scarecrow Press, 2001.

McElrath, Karen (ed.). *HIV and AIDS: A Global View*. Westport, Conn.: Greenwood Press, 2002.

Spring, Anita. *Agricultural Development and Gender Issues in Malawi*. Lanham, Md.: University Press of America, Inc., 1995.

Zeilig, Leo and David Seddon. *A Political and Economic Dictionary of Africa*. Philadelphia: Routledge/Taylor and Francis, 2005.





MALI

Republic of Mali République du Mali



CAPITAL: Bamako

FLAG: The flag is a tricolor of green, yellow, and red vertical stripes.

ANTHEM: National Anthem begins "At thy call, O Mali."

MONETARY UNIT: The Malian franc (MF), a paper currency that had been floating with the French franc, was replaced in June 1984 by the French Community Franc (CFA Fr) at a ratio of MF2 = CFA Fr1. There are coins of 1, 2, 5, 10, 25, 50, and 100 CFA francs and notes of 50, 100, 500, 1,000, 5,000, and 10,000 CFA francs. CFA Fr1 = \$0.00189 (or \$1 = CFA Fr528.28) as of 2005.

WEIGHTS AND MEASURES: The metric system is the legal standard.

HOLIDAYS: New Year's Day, 1 January; Armed Forces Day, 20 January; Democracy Day, 26 March; Labor Day, 1 May; Africa Day, 25 May; Independence Day, 22 September; Christmas, 25 December. Movable religious holidays include 'Id al-Fitr, 'Id al-'Adha', Milad an-Nabi, and Easter Monday.

TIME: GMT.

¹LOCATION, SIZE, AND EXTENT

A landlocked country in West Africa, Mali has an area of about 1,240,000 sq km (478,767 sq mi), extending 1,852 km (1,151 mi) ENE-WSW and 1,258 km (782 mi) NNW-SSE. Comparatively, the area occupied by Mali is slightly less than twice the size of the state of Texas. Bounded on the N and NE by Algeria, on the E and s by Niger, on the s by Burkina Faso and Côte d'Ivoire, on the sw by Guinea, on the w by Senegal, and on the w and Nw by Mauritania, Mali has a total boundary length of 7,243 km (4,661 mi). Mali's capital city, Bamako, is located in the southwestern part of the country.

²TOPOGRAPHY

There are few prominent surface features in Mali, which is crossed by two river systems—the Niger and the Senegal. In the southwest are low mountains deeply notched by valleys formed by the coursing of water. A second upland, in the circle formed by the Niger River, is virtually a plateau and contains Hombori Tondo, 1,155 m (3,789 ft), the highest point in Mali. In the northeast is Adrar des Iforas, an extension of Algeria's Ahaggar Mountains. The republic is divided into three natural zones. The Sudanese zone is an area of cultivation covering some 200,000 sq km (77,200 sq mi) in the south and in the inland delta (a pre-Tertiary lake bed into which the upper Niger once flowed). The Sahel stretches east to west through the center of the country and the Sahara stretches across the northern region. A number of seasonal lakes can be found in the central Sahel region.

³CLIMATE

Southern and western Mali have a Sudanese climate with a short rainy season from June to September. Rainfall averages 140 cm (55 in) at Sikasso in the far south. To the north is the Sahelian zone, a semiarid region along the southern border of the Sahara. At Gao, in Mali's northeast Sahel, rainfall is about 23 cm (9 in) a year. Actual year-to-year rainfall, however, is extremely erratic. In the Sahelian zone there are considerable variations of temperature, especially in April, May, and June, the period of maximum heat, and in December, when the hot, dry harmattan blows. Continuing north, one gradually enters into a Saharan climate, marked by the virtual absence of rain and an extremely dry atmosphere. Over 40% of the country is desert, and unsuitable for agriculture.

The year is divided into three main seasons varying in length according to latitude: October-January, a cool and dry season; February-May, a hot and dry season; and June-September, a season of rains characterized by lower temperatures and an increase in humidity. Between 1968 and 1974, Mali, with neighboring Sahel states, experienced the worst drought in 60 years. Drought returned during 1982-85, and there is continuing concern over the southward advance of the desert.

⁴FLORA AND FAUNA

The Saharan zone of Mali, an area of fixed dunes and false steppes, contains vegetation made up of thick-leaved and thorny plants (mimosas and gum trees). The vegetation of the Sahelian zone resembles that of the steppes, with thorny plants and shrubby savannas. The Sudanese zone is an area of herbaceous vegetation; its trees are bastard mahogany, kapok, baobab, and shea.

In the Saharan, or desert zone, animal life includes dorcas, cheetah, and maned wild sheep, the latter in the mountains. In the Sahelian region are found oryx, gazelle, giraffe, wart hog, ostrich, bustard, red monkey, and cheetah, as well as lion, jackal, fox, hyena, and cynhyena. In the Sudanese zone there are large and small antelope, buffalo, elephant, lion, and monkey, plus such small game as hare, bustard, guinea fowl, quail, pigeon, and such

water birds as duck, teal, sandpiper, peetweet, godwit, and wood-cock. Other birds include pelican, marabou, ibis, egret, heron, eagle, and vulture.

As of 2002, there were at least 137 species of mammals, 191 species of birds, and over 1,700 species of plants throughout the country.

⁵ENVIRONMENT

The major environmental problem in Mali is the increasing desertification of the country. Soil erosion, deforestation, and loss of pastureland pose additional problems for the environment. Mali also has an inadequate water supply: only 76% of city dwellers and 35% of people living in rural areas have access to pure water. The country has about 60 cu km of renewable water resources, of which 97% of annual withdrawals is used for farming and 1% is used for industrial purposes.

The nation's wildlife is threatened by drought, poaching, and the destruction of the environment. Mali has a national park and four animal reserves that cover a total of 808,600 ha (1,998,100 acres), as well as six forest reserves covering 229,400 ha (566,900 acres). In addition, the Sahel has an elephant reserve of 1,200,000 ha (2,965,000 acres) and a giraffe reserve of 1,750,000 ha (4,324,000 acres). However, the authorities lack the means to prevent poaching of protected animals or cutting down of trees for firewood. According to a 2006 report issued by the International Union for Conservation of Nature and Natural Resources (IUCN), the number of threatened species included 12 types of mammals, 5 species of birds, 1 type of reptiles, 1 species of fish, and 6 species of plants. Threatened species include the addax, cheetah, and barbary sheep. The Sahara oryx has become extinct in the wild.

⁶POPULATION

The population of Mali in 2005 was estimated by the United Nations (UN) at 13.5 million, which placed it at number 65 in population among the 193 nations of the world. In 2005, approximately 3% of the population was over 65 years of age, with another 47% of the population under 15 years of age. There were 99 males for every 100 females in the country. According to the UN, the annual population rate of change for 2005–2010 was expected to be 3.2%, a rate the government viewed as too high. The projected population for the year 2025 was 24 million. The population density was 11 per sq km (28 per sq mi), but the western quarter of the country has three-quarters of the population, and along the Niger River, population density exceeds 1,300 per sq km (500 per sq mi). By contrast fewer than 4 people per square km (1.5 per sq mi) live in the northern three-fifths of Mali. About 10% of the inhabitants are nomadic, and the remainder rural.

The UN estimated that 30% of the population lived in urban areas in 2005, and that urban areas were growing at an annual rate of 5.20%. The capital city, Bamako, had a population of 1.26 million in that year. Other important towns are Ségou, Mopti, Sikasso, and Kayes.

⁷MIGRATION

The Fulani, Tuareg, and other nomadic groups of northern Mali move freely across desert borders to and from neighboring countries. As many as two million Malians migrate seasonally to Côte d'Ivoire, Senegal, and Libya. In addition, 150,000 Malians fled to

Algeria, Burkina Faso, and Mauritania in the early 1990s to escape government repression. Between June 1995 and 1999, some 131,780 Malian refugees returned home from Algeria, Burkina Faso, Mauritania, Niger, and Senegal. Malian refugees of Tuareg and Moor ethnic origin continue to return. There is also increasing migration from rural to urban areas.

In 1999, about 6,000 Mauritanians were refugees in Mali's Kayes region. There were also 1,924 urban refugees from 17 African and Middle Eastern countries, predominantly Sierra Leone and Liberia. Of the 16,800 initial Mauritanian refugees, the United Nations High Commissioner for Refugees (UNHCR) helped to repatriate some 10,800. In 2004 there were 11,256 refugees in Mali, primarily from Mauritania, and 1,086 asylum seekers. In that same year some 2,000 Malians sought asylum in France, Spain, and Switzerland. In 2005, the net migration rate was an estimated -0.33 migrants per 1,000 population. The government views the migration levels as satisfactory.

⁸ETHNIC GROUPS

The main ethnic groups of Mali are the Mande, including the Bambara, Malinke, and Sarakole, accounting for about 50% of the total population. Other groups include the Peul (or Fulani), accounting for 17%; the Voltaic, making up 12%; the Songhai, constituting 6%; the Tuareg and Moors 10%; and other groups 5%.

The Bambara, mostly farmers, occupy all of central Mali bounded by the Côte d'Ivoire frontier in the south and Nara and Nioro in the north. Malinke live chiefly in the regions of Bafoulabé, Kita, and Bamako. The Peul (or Fulani), semisedentary herdsmen, are to be found throughout the republic, but mainly in the region of Mopti. The Songhai-farmers, fishermen, and merchants-live along the banks and islands of the Niger River, east of the inland delta. The nomadic Tuareg, of Berber origin, are mainly in the north, in the Adrar des Iforas. The Minianka, largely farmers, populate the region of Koutiala, and the Senufo, also farmers, are found principally in the region of Sikasso. The Dogon, often considered to be the first occupants of Mali, are believed to have survived owing to the inaccessibility of their villages in the Hombori cliffs. The Dogon have won international esteem for their unique ceremonial artifacts. The majority of the peoples in Mali are Negroid; the Tuareg are classified as Caucasoid; and the Puel (Fulani) are of mixed origin.

⁹LANGUAGES

French, the official language, is the language of administration and of the schools and is the main unifying tongue for the country's diverse population elements. There are virtually as many languages as there are ethnic groups. However, Bambara—widely spoken in western, central, and southern Mali—is understood by about 80% of the population. The Semitic-speaking Arabs and Hamitic-speaking Tuareg are the only groups with a traditional written language, although in recent years other languages, most of which belong to the Niger-Congo group of African languages, have come to be written. Fulani is spoken in the Niger delta, and Songhai in the east and northeast.

¹⁰RELIGIONS

It is estimated that about 90% of the people are Muslims, the vast majority being Sunnis. The Islamic fundamentalist sect of Dawa



LOCATION: 10°10′ to 25° N; 4°15′ E to 12°15′ W. BOUNDARY LENGTHS: Algeria, 1,376 kilometers (855 miles); Niger, 821 kilometers (510 miles); Burkina Faso, 1,202 kilometers (747 miles); Côte d'Ivoire, 515 kilometers (320 miles); Guinea, 932 kilometers (579 miles); Senegal, 418 kilometers (260 miles); Mauritania, 2,237 kilometers (1,390 miles).

has grown in Kidal, Mopti, and Bamako. The Wahabi movement is important in Tombouctou. About 5% of the population are Christian, with a split of about two-thirds Catholics and one-third Protestant. Most of the remainder practice indigenous religions. The constitution provides for freedom of religion and defines the country as a secular state.

¹¹TRANSPORTATION

Transportation is controlled by the government's Malian Transport Authority. Mali has some 729 km (453 mi) of railroad, all of it narrow gauge, and served by diesel electric locomotives. The main line, from Dakar in Senegal to Bamako, runs a twice-weekly passenger service. There is more frequent service between Bamako and Koulikoro, the last stop on the line, and between Bamako and

Kayes. The IBRD has helped finance the modernization of the Malian rail system.

Mali's road network includes about 15,100 km (9,383 mi) of highways of which some 1,827 km (1,135 mi) were paved as of 2002. A major project, completed in 1986, was the construction of a 558-km (347-mi) road between Gao and Sévare, near Mopti, to be part of a trans-Sahara highway linking Algeria and Nigeria. In 2003, there were 7,920 passenger cars and 9,900 commercial vehicles in Mali.

Mali is landlocked but it is served by the port of Dakar in Senegal. The Niger River, which in Mali is 1,782 km (1,107 mi) long, is navigable except for a 59-km (37-mi) stretch between Bamako and Koulikoro (the main river port), where it is cut by rapids. The Bani River, a tributary of the Niger, is navigable for 224 km (139 mi)

between San and Mopti. Regular service on the Niger is generally maintained from July through January. The Senegal is navigable between Kayes and Saint-Louis, Senegal. Mali, Senegal, and Mauritania make up the Senegal River Development Organization.

There were an estimated 28 airports in 2004, only 9 of which had paved runways as of 2005. An international airport is at Senou, 14 km (9 mi) from Bamako. Air Mali, the state-owned airline, flies to Gao, Mopti, Kayes, Nioro, Tombouctou, Nara, Yelimané, and Goundam. There are also airports at Ségou, Tessalit, Bourem, and Kidal. In 1992, Mali joined the ten other signatories of the Yaoundé Treaty and became a partner in Air Afrique. In 2003, about 46,000 passengers were carried on scheduled domestic and international airline flights.

¹²HISTORY

The recorded history of the area now called Mali begins with the empire of Ghana. This means it dates from about the 4th century AD. At its height in the 10th century, the Ghana Empire occupied eastern Senegal, southwest Mali, and southern Mauritania and carried on a steady trade across the Sahara with Arab states. It disintegrated by the 13th century and was succeeded by the Mali Empire, from which the independent republic takes its name.

The Mali Empire reached its peak in the 14th century under Mansa Musa (r.1312–37), who captured Tombouctou and made Mali a center of Muslim scholarship. Tombouctou and Djenné became key centers for trans-Sahara trade. By the 17th century, however, the empire had ceased to exist, and the Tuareg took much of the northern area.

Meanwhile, to the east, the Songhai Empire was founded around AD 700 on the middle Niger. Later centered at Gao, the empire was at its zenith after the capture of Tombouctou in 1468. The chief rulers in this period were Sonni Ali Ber (r.1464–92) and Askia Muhammad I (r.1492–1528). In 1591, the Songhai fell to an invading Moroccan army, which established secure bases at Gao, Tombouctou, and Djenné. Under Moroccan rule, a military caste known as the Arma developed, which controlled the countryside, but by 1780, the area had become fragmented into petty states.

In the 19th century, al-Hajj Umar, a member of the Tukulor tribe, waged a Muslim holy war against the pagans of the area. In 1862, he conquered Ségou and Macina, and the next year he plundered Tombouctou. He was killed in 1864 while trying to put down a rebellion. Around 1880, the French began their advance into what was to become the Republic of Mali. They were opposed from 1882 to 1898 by Samory Touré, a Malinké (Mandingo) leader who was ultimately captured and exiled. The capture of Sikasso in 1898 completed the French conquest.

Under French administration, the area became known as French Sudan (Soudan Français) and was a part of French West Africa. Achievements of French rule included the building of the Dakar-Bamako railway and a Niger Delta development scheme. In 1946, the Sudanese became French citizens, with representation in the French parliament. Under the constitution of 1946, the franchise was enlarged and a territorial assembly was established. Universal suffrage was established in 1957, when enlarged powers were conferred on the territorial assembly, which was also given the right to elect a council of ministers responsible for the administration of internal affairs. In 1958, under the constitution of the Fifth French

Republic, French Sudan became an autonomous republic, called the Sudanese Republic, within the French Community.

Independence

In January 1959, in Dakar, representatives of the Sudanese Republic, Senegal, Dahomey (now Benin), and Upper Volta (now Burkina Faso) drafted a constitution of the Federation of Mali (named after the medieval African empire), but only the assemblies of the Sudanese Republic and Senegal ratified it and became members of the federation. Later that year the new Mali Federation asked the French Community to grant it complete sovereignty while permitting it to remaining a member of the Community. The Mali Federation became a sovereign state in June 1960.

Discord soon arose over external and internal policy, and on 20 August 1960, the federation was dissolved. On 22 September 1960, the Sudan declared itself independent as the Republic of Mali. Modibo Keita, a cofounder of the African Democratic Assembly and political secretary of the Mali Federation's African Federation Party, took control of the government. The break with Senegal was followed by the decision to leave the French Community. All ties between Senegal and Mali were severed, and Mali embargoed trade with or through Senegal until 1963, when an accord was reached.

The one-party dictatorship led by President Keita evolved into a socialist regime modeled on that of the People's Republic of China. However, by 1968, economic problems and discontent became severe. On 19 November, Keita was overthrown in a bloodless coup led by Lt. (later Gen.) Moussa Traoré. The 1960 constitution was abolished, and a 14-member Military Committee for National Liberation took command. The junta brought Mali back into the franc zone in 1968 and opened its doors to investment from non-socialist as well as socialist countries.

Lt. Traoré became president in 1969, following an interim period of Yoro Diakité's presidency. (Diakité was expelled from the Military Committee in 1972 and died in the prison salt mines of Taoudenni in 1973.)

The military regime's efforts to improve the economic situation in Mali were frustrated by the prolonged period of drought that began in 1968 and peaked in 1972–73. It was estimated that, during that time, one-third of the population was rendered destitute. Severe drought conditions also prevailed in 1982–85.

In 1978, 29 army and police officers were convicted of plotting against the regime, and political unrest continued in later years. Traoré was elected president in 1979 under a new constitution, which also confirmed Mali as a one-party state. He was reelected in 1985. Fighting broke out between Mali and Burkina Faso on 25 December 1985 over possession of the Agacher Strip, an arid tract of land along their common border. About 65–70 men were killed before a cease-fire on 30 December. On 22 December 1986 the International Court of Justice, to which the dispute had been submitted in 1983, divided 2,952 sq km (1,140 sq mi) between the two countries in roughly equal parts.

Democratization

On 26 March 1991, Lt. Col. Amadou Toumani Touré engineered a coup that toppled the Traoré government. Following bloody confrontations between youth groups and the army in 1990 and 1991 in which more than 200 were killed, Touré immediately set up a National Reconciliation Council which appointed a broad-based

Transitional Committee for Popular Salvation to oversee the transition to civilian democracy. In May 1991, a public trial broadcast over Malian radio eventually resulted in the conviction (February 1993) of former President Traoré and three associates, who received a death sentence for the March 1991 massacres.

A crisis was averted by a national conference, which included 48 political parties and some 700 civic associations. The participants met from 29 July to 14 August 1991, drafting new electoral rules, party statutes, and a new constitution, which was adopted by referendum in January 1992, and established an agenda for the transition. There were elections for municipal councilors and National Assembly deputies and, finally, presidential elections on 12 and 26 April 1992. Dr. Alpha Oumar Konaré, the leader of the Alliance for Democracy in Mali (ADEMA) became Mali's first democratically elected president with 69% of the vote. The Third Republic was launched. ADEMA also won 76 of the 116 National Assembly seats.

One of the last acts of the Touré transitional government was to negotiate (with Algerian mediation) a peace treaty in April 1992 with rebel Tuaregs in the north. The government acknowledged the Northerners' special status, and the Tuaregs renounced their claims to independence. Algeria agreed to guarantee the truce, which ended two years of fighting. In 1992 and 1993, between 60,000 and 100,000 Tuareg refugees returned from abroad. In February 1993, the government and the rebel group, the Unified Movements and Fronts of Azawad (MFUA), agreed to integrate MFUA guerrillas into the national army and, in May 1994, arrived at a further agreement to implement the 1992 National Pact. In May 1995, President Konaré personally visited refugee camps in bordering states in an effort to assure Tuareg refugees that it was safe to return home. In March 1996, after 3,000 Tuareg rebels had been integrated into the military, there was a massive ceremonial burning of their surrendered weapons in downtown Tombouctou. In January 2000, some 1,000 Tuareg returned home to northern Mali from Niger.

A culmination of pressures led to a new government in April 1993. Abdoulaye Sekou Sow replaced Younoussi Touré as prime minister, and the National Congress of Democratic Initiative (CNIT) took a portion of the ministerial portfolios. However, this government was short-lived. Student disgruntlement with the economy, high unemployment, the negative effects of structural adjustment, and the devaluation of the CFA franc contributed to much popular dissatisfaction, and to the fall of the Sow government in February 1994. In the subsequent government, ADEMA took 11 of the 16 ministries. Several ADEMA members left the party following Ibrahim Boubakar Keita's election as secretary of ADEMA and his appointment as prime minister. The detractors formed the Movement for Independence, Renaissance, and African Integration (MIRIA). The Patriotic Movement for Renovation (MPR) was also formed at this time, along with a splinter from the CNID, the Party for National Liberation (PARENA). Upset with the pace of reforms, students continued their violent unrest, resulting in the January 1996 arrest of several student leaders. The crackdown was widely criticized, and in late January 1996, the CNID introduced a motion of no confidence in parliament, which the government this time was able to survive.

Malians took a step toward national healing in January 1999 when President Alpha Oumar Konaré commuted death sentenc-

es imposed on Traoré and his wife after they were convicted of embezzlement. The successful rural community elections of May–June 1999 strengthened Mali's quest for decentralized democracy. In spite of the low voter turnout caused by the boycott of the radical left, opposition groups won nearly 40% of the 10,000 council seats, though none of the parties won more than 10% of the seats. Given this new avenue for political participation, observers felt that the radical left, grouped under the Collectif des Partis Politiques de l'Opposition (COPPO), marginalized by its boycott, would want to contest future elections.

In February 2000, President Alpha Konaré announced a new national government spearheaded by Prime Minister Mande Sidibe, whose main task was to relaunch the economy. Konaré's cabinet included seven women and seven colonels. Six former ministers remained in government, including Foreign Minister Modibo Sidibe. Despite criticisms of corruption and failed economic policies, under Konaré, government became more representative and responsive to citizens. Society also became more open to debate. More than 40 newspapers, including 4 of 5 daily papers, were privately owned. Although the state controlled television, some 15 private radio stations operated in Bamako, and more than 40 stations broadcast freely up-country. Having served as chairman of ECOWAS, and being one a few African heads of state to stand down after completing his constitutional term of office, Alpha Konaré enhanced Mali's reputation internationally.

On 28 April 2002, Amadou Toumani Touré, nicknamed "ATT," emerged the leader of the first-round presidential election with 29% of the vote, defeating former prime minister and rival, Ibrahim Boubacar Keita. In the run-off election on 12 May, Touré obtained 64% of the vote, defeating Soumaila Cissé to become the second democratically elected president of the Republic of Mali. Cissé won 35.6% of the vote. Eleven francophone African leaders witnessed the transfer of power from one constitutionally elected president to another—the first in Mali's history. New elections are due in May 2007.

¹³GOVERNMENT

After independence, Mali was governed by the 1960 constitution, which provided for a national assembly. This body was abolished by the Keita regime in January 1968. Following the military coup of November 1968, the constitution itself was abolished and a provisional regime, the Military Committee for National Liberation, was established.

A long-awaited constitution was drawn up by the Military Committee in 1974 and endorsed in a public referendum on 2 June 1974. In this first national ballot since 1964, 99% of the electorate voted for acceptance. The constitution, which took full effect in 1979 and was amended in 1981, provided for a president with a six-year term, an 82-member national assembly, and a one-party system. The assembly was elected for a three-year term. There was universal suffrage at age 21. The 1979 constitution was replaced by a new constitution adopted by referendum in January 1992.

In 1997, the national assembly had 116 deputies with 10 parties represented. Presently, the total number of seats is 147 with members popularly elected serving five-year terms. Led by ATT, the Hope 2002 coalition holds 66 seats to 51 for ADEMA, and 30 held by other parties with the next rounds of elections scheduled for 2007.

The president, elected by popular vote, chooses the prime minister who selects a cabinet. Attempting to remain above party politics, ATT insisted that all of the main parties having won parliamentary seats in the July 2002 elections be represented by cabinet members in the government.

¹⁴POLITICAL PARTIES

The first political party in Mali, the Sudan Progressive Party (Parti Soudanais Progressiste—PSP) was an affiliate of the French Socialist Party. It dominated political activity in French Sudan for 10 years. It was followed by the Sudanese Union, a revolutionary, anticolonial party, which had its main strength in the towns. In the two elections of autumn 1946, the Sudanese Union won 32% and 38% of the total votes.

The PSP continued to maintain its majority in the Territorial Assembly until the end of 1955, when a split in its ranks enabled the Union to capture a majority. By March 1957, the Sudanese Union won 60 of the 70 seats in the new Territorial Assembly, and in the Legislative Assembly election of March 1959 it obtained 76.3% of the votes and all the seats. After the break with Senegal, it emerged as the only party in the Republic of Mali, one with control that extended even to the smallest Muslim villages through its national political bureau. In the parliamentary elections of April 1964, the single list of 80 deputies presented by the Sudanese Union was elected by 99.5% of the voters. The party was disbanded at the time of the 1968 coup d'état.

The Democratic Union of Malian People (Union Démocratique de Peuple Malien—UDPM) was created as the sole legal political party in 1979. It chose the presidential candidate and the single list of candidates for the National Assembly. In National Assembly elections in 1979, UDPM candidates received 99.89% of the votes cast; in 1982, 99.82%; and in 1985, 99.47%. The party's general secretary since 1979 has been Gen. Moussa Traoré.

Shortly after the military coup in March 1991, some 48 parties were functioning, of which 23 contested the 1992 elections and 10 elected deputies to the National Assembly. The Alliance for Democracy in Mali (ADEMA) was the majority party, but with the change in prime minister and government on 12 April 1993, opposition parties were brought into cabinet; the National Committee for a Democratic Initiative (CNID) gained three cabinet posts.

In 1997, ADEMA held 76 seats in parliament, CNID held 9. Other parties represented in the National Assembly included the Sudanese Union/African Democratic Rally (US/RAD) with eight seats; the Popular Movement for the Development of the Republic of West Africa with six seats; Rally for Democracy and Progress (RDP) and the Union for Democracy and Development (UDD) with four seats each; and four other parties with the remaining seats. The UDPM, the former ruling party, attempted to relaunch itself in mid-1993, but the Supreme Court rejected its application for official recognition. It applied again in 1995 and was again rejected. Splits in ADEMA and CNID in 1995 resulted in the formation of the Movement for Independence, Renaissance, and African Integration (MIRIA)—headed by former vice president Traoré, the Patriotic Movement for Renovation (MPR), and the party for National Renovation (PARENA). In anticipation of the 1997 elections, PARENA announced it would form an alliance with ADE-MA. However, flaws in the electoral process led to cancellation

of the results by the Constitutional Court. The repeat elections, though ruled free and fair by international observers, were boycotted by 18 opposition parties.

In 2000, ADEMA had not lost its grip on the National Assembly, holding 130 of 147 seats, with 12 more held by allied parties, and only 5 by the opposition. Despite the tradition of male domination in Mali, 18 seats were held by women, and women held 6 cabinet posts in the government.

Elections to the Assembly were held 14 July and 28 July 2002, giving Amadou Toumani Touré's government a substantial show of popular support with the following breakdown of seats: L'Espoir (hope) 2002 coalition 66, ADEMA 51, other parties 30. Despite Touré's attempt to ensure balance in the cabinet, the two main coalitions, Espoir 2002 and Alliance pour la République et la démocratie (ARD), criticized the new cabinet as being unrepresentative. L'Espoir 2002 objected to having received only two positions more than the ARD, even though they had backed the president in the second round of the elections. Nevertheless, Espoir did take most of the nonministerial parliamentary positions.

On 1 June 2003, in the presence of over 5,000 people gathered from around the country and abroad, Soumaila Cissé, vice president of ADEMA, who lost against Touré in the presidential election, announced the creation of a new party, Rally for Republic and Democracy (URD). The URD was expected to welcome an outflow of ADEMA supporters, perhaps as many as 25 deputies. ADEMA was working hard to stem the flow and estimated that no more than 10 of its deputies would defect to the URD. Legislative elections are to be held in July 2007.

¹⁵LOCAL GOVERNMENT

In recent years, Mali has undertaken an ambitious decentralization program, which involves the capital district of Bamako and eight regions: Gao, Kayes, Kidal, Koulikoro, Mopti, Segou, Sikasso, and Tombouctou. The state retains an advisory role in administrative and fiscal matters, and it provides technical support, coordination, and legal recourse to these levels. Opportunities for direct political participation and increased local responsibility for development have been improved.

In August–September 1998, elections were held for urban council members, who subsequently elected their mayors. In May–June 1999, citizens elected their communal council members for the first time. Female voter turnout was about 70% of the total, and observers considered the process open and transparent. With mayors, councils, and boards in place at the local level, newly elected officials, civil society organizations, decentralized technical services, private sector interests, and donor groups began partnering to further development.

¹⁶JUDICIAL SYSTEM

Mali's legal system derives from French civil law and customary law, and provides for judicial review of legislative acts in a Constitutional Court (which was formally established on 9 March 1994). Mali has not accepted compulsory ICJ jurisdiction.

A Supreme Court was established in Bamako in 1969. It is made up of 19 members, nominated for five years. The judicial section has three civil chambers and one criminal chamber. The Supreme Court has both judicial and administrative powers. The administrative section deals with appeals and fundamental rulings.

The Court of Appeal is also in Bamako. There are two magistrate courts of first instance, courts for labor disputes, and a special court of state security. Customary courts have been abolished. The 1992 constitution established a separate constitutional court and a High Court of Justice charged with responsibility for trying senior government officials accused of treason.

The 1992 constitution guarantees independence of the judiciary. Constitutional provisions for freedom of speech, press, assembly, association, and religion are generally respected. Nonetheless, the executive has considerable influence over the judiciary. The president heads the Superior Judicial, the body that supervises judicial activity, and the Ministry of Justice appoints judges and oversees law enforcement. Trials are public, defendants have the right to an attorney of their choice, and court-appointed attorneys are available to indigent defendants in criminal cases. However, the judicial system has a large case backlog resulting in long periods of pretrial detention.

¹⁷ARMED FORCES

As of 2005, Mali's armed forces had 7,350 active personnel, all of of whom were in the Army, which also included a 50 member naval force, and a 400 member air arm. The Army was equipped with 33 main battle tanks, 18 light tanks, and over 46 artillery pieces. The air arm had 16 combat capable aircraft made up of fighter aircraft. The service also operated two support and two utility helicopters. The naval arm consisted of three river patrol boats. Paramilitary forces number 4,800, including a gendarmerie of 1,800, a republican guard of 2,000, and a national police force of 1,000. In 2005, the defense budget totaled \$101 million.

¹⁸INTERNATIONAL COOPERATION

Mali was admitted to the United Nations on 28 September 1960, and is a member of ECA and several nonregional specialized agencies, such as the FAO, UNSECO, UNIDO, the World Bank, IFC, IAEA, ILO, and the WHO. It also belongs to the African Development Bank, the ACP Group, G-77, ECOWAS, the Organization of the Islamic Conference (OIC), the New Partnership for Africa's Development (NEPAD), the Community of Sahel and Saharan States (CENSAD), the African Union, the West African Development Bank, the West African Economic and Monetary Union, and the WTO.

With Senegal and Mauritania, Mali comprises the Senegal River Development Organization. It is also a partner in the Lipta-ko-Gourma regional development scheme with Burkina Faso and Niger. Mali is a member of the International Committee for the Control of the Drought in the Sahel (CILSS)

As a member of ECOWAS, Mali is participating in the six-nation group mediating the conflict in neighboring Côte d'Ivoire. In 2003, Mali contributed 200–300 troops for peacekeeping operations in that war-torn country. Mali has also offered support to UN missions and operations in Liberia (est. 2003), Sierra Leone (est. 1999), Burundi (est. 2004), and the DROC (est. 1999). Mali is a member of the Nonaligned Movement.

In environmental cooperation, Mali is part of the Basel Convention, the Convention on Biological Diversity, Ramsar, CITES, the Kyoto Protocol, the Montréal Protocol, and the UN Conventions on the Law of the Sea, Climate Change and Desertification.

¹⁹ECONOMY

Economic activity in Mali centers on domestic agricultural and livestock production. Vast stretches of Sahara desert limit Mali's agricultural potential and subject the country to severe, prolonged, recurrent drought. In periods of adequate rainfall, Mali approaches food self-sufficiency. The GDP growth rates are affected by the rainfall as well. GDP has gone to a high of 12.5% in 1989 when rainfall was good to negative growth in dry years. The growth rate of GDP in 2005 was estimated to be 6%.

About 80% of the population was engaged in agriculture as of 2005. Irrigated lands along the Niger River have been the focus of infrastructure development loans designed to increase the production of rice. Historically, livestock production was a mainstay of the Malian economy. About 10% of the population is nomadic. The dry savannah plains are free of the tsetse fly and production has been oriented to serve the growing market in Côte d'Ivoire to the south. Unfortunately, the severe droughts in the 1980s reportedly wiped out upwards of 80% of Malian herds, which were still recovering as of the early 2000s.

State-centered policies pursued in the years following independence were largely unsuccessful and led to a reintegration of the Malian economy into the CFA franc zone. Subsequent economic plans imposed on Mali, first by the French and then by the IMF, sought to dismantle the parastatals, privatize industry, and disengage the government from manipulative agriculture policies and price controls. These measures were hindered by the influential Malian civil service, the drought in the early 1980s and, in 1986, the fall in cotton prices, which led the government to suspend its debt-servicing obligations and to a suspension of IMF and World Bank credits. However, deficits fell sharply in 1990 and 1991 as a result of higher taxes and reduced civil service and parastatal demands. Unfortunately, the political repercussions of the government's austerity measures led to its downfall in 1991. The new government, however, continued the structural adjustment process, and the effort to reduce the budget deficits was intensified.

In January 1994 France devalued the CFA franc, cutting its value in half. The devaluation was designed to encourage new investment, particularly in the export sectors of the economy, and discourage the use of hard currency reserves to buy products that could be grown domestically. Unlike exporting countries, however, Mali imported most of its food, had little to export, and therefore, benefited little from the devaluation. A period of inflation, where the rate approached 35%, followed devaluation in 1994, but by 2001 it had moderated to a level of approximately 5% and in 2005 it was estimated to be 6%.

The country remains heavily dependent upon foreign aid, which amounted to 20% of GNP in 2002, mostly from France. Key sectors of economic growth in recent years have been in cotton production and gold: Mali as of 2005 was the leading producer and exporter of cotton in sub-Saharan Africa, and the second-largest producer of gold in West Africa.

²⁰INCOME

The US Central Intelligence Agency (CIA) reports that in 2005 Mali's gross domestic product (GDP) was estimated at \$11.8 billion. The CIA defines GDP as the value of all final goods and services produced within a nation in a given year and computed on

the basis of purchasing power parity (PPP) rather than value as measured on the basis of the rate of exchange based on current dollars. The per capita GDP was estimated at \$1,000. The annual growth rate of GDP was estimated at 5.5%. The average inflation rate in 2002 was 4.5%. It was estimated that agriculture accounted for 45% of GDP, industry 17%, and services 38%.

According to the World Bank, in 2003 remittances from citizens working abroad totaled \$138 million or about \$12 per capita and accounted for approximately 3.2% of GDP. Foreign aid receipts amounted to \$528 million or about \$45 per capita and accounted for approximately 12.7% of the gross national income (GNI).

The World Bank reports that in 2003 household consumption in Mali totaled \$2.80 billion or about \$239 per capita based on a GDP of \$4.3 billion, measured in current dollars rather than PPP. Household consumption includes expenditures of individuals, households, and nongovernmental organizations on goods and services, excluding purchases of dwellings. It was estimated that for the period 1990 to 2003 household consumption grew at an average annual rate of 3.1%. In 2001 it was estimated that approximately 53% of household consumption was spent on food, 7% on fuel, 4% on health care, and 5% on education. It was estimated that in 2001 about 64% of the population had incomes below the poverty line.

²¹LABOR

Of the total estimated workforce in Mali of 3.93 million in 2001 (the latest year for which data was available), agriculture and fishing accounted for an estimated 80%. In that same year, the estimated unemployment rate was 14.6%.

With the breakup of the Mali Federation in 1960, all the unions in the country joined together to form the National Union of Malian Workers (Union National des Travailleurs du Mali—UNTM). The UNTM was disbanded at the time of the 1968 coup, but was reestablished in 1970. Most workers organized in Mali belong to a union that is a member of UNTM federation. A second federation, the Syndicated Confederation of Malian Workers, was formed following a split in the UNTM in 1997. The two groups divide the nation's 12 unions between them. In 2002, essentially all wage earners were union members. The constitution provides for the right to strike within certain limitations in some sectors. For instance, civil servants and state-employed workers must engage in mediation and give two weeks notice of an intent to strike.

Workers in the formal industrial sector may start to work as young as 12, with parental permission. However, this provision does not apply to the millions of children working in rural areas or in the urban informal economy. Wage workers are given extensive protection under the labor laws, including a maximum workweek, a minimum wage, and a specified number of days of paid annual leave. In 2002, the minimum wage was about \$40 per month. The legal maximum workweek was set at 40 hours in industry, and 45 hours for agricultural laborers. Foreign, even illegal, workers are provided with the same protections.

²²AGRICULTURE

Only the southern part of Mali is suited to farming and less than 2% of Mali's area is cultivated. Agriculture accounted for about 38% of GDP, 36% of exports, and over 80% of the active labor force in 2003. Millet, rice, and corn are the basic food crops. Mil-

let and sorghum are cultivated mainly in the areas around Ségou, Bandiagara, and Nioro. Paddy rice is cultivated on irrigated farms in the area around Mopti, Ségou, and Niafounké. Cereals are produced for subsistence by 90% of farmers. Peanuts are grown in the Sudanese zone, as are cotton, fruits, vegetables, and henna. The shea tree nut, which grows wild, is exploited by Malians for its oil.

Output fluctuates widely as a result of the amount and distribution of rainfall. In 2004, coarse grain production was estimated at 2,118,000 tons. Production estimates in 2004 for principal agricultural crops grown for domestic use included millet, 815,000 tons; sorghum, 650,000 tons; sugarcane, 350,000 tons; corn, 365,000 tons; cassava, 24,000 tons; and sweet potatoes, 75,000 tons. The rice production figure was 877,000 tons.

Cotton is Mali's major foreign exchange earner. In 2004, Mali had a production of 239,500 tons. Buoyant world prices have increased foreign exchange earnings from cotton. In 2004, Mali's trade surplus in agricultural products was \$188.5 million.

The Niger Office, now a state-controlled agency, was set up in 1932 to aid in improving cotton and rice production. It developed the irrigation and modern cultivation of some 81,000 hectares (200,000 acres) in the dry inland delta of the Niger; in 2003, about 236,000 hectares (583,000 acres) in Mali were irrigated. The infrastructure includes a dam (2.6 km wide/1.6 mi), irrigation canals, ditches and dikes, and such installations as housing stores, warehouses, rice and oil mills, cotton-ginning factories, sugar refineries, soap factories, research stations, schools, and dispensaries. Growing cotton in irrigated fields did not succeed and was abandoned in 1970. All cotton is now grown in nonirrigated fields in the regions of Bamako, Ségou, and Sikasso.

²³ANIMAL HUSBANDRY

In 2005, there were an estimated 12,050,000 goats, 8,370,000 sheep, 7,700,000 head of cattle, 720,000 donkeys, 472,000 camels, 172,000 horses, 68,000 hogs, and 31 million chickens in Mali.

Virtually all cattle are owned by nomads. Cattle herding is centered in the Sahel (Nioro-Nara), the central Niger Delta (Ségou-Mopti-Bandiagara-Niafounké-Goundam), and the curve of the Niger (Tombouctou-Gao). A significant portion of trade in live animals is clandestine, because of higher prices in neighboring countries. Principal clients for cattle are Côte d'Ivoire and Ghana, and for sheep and goats, Côte d'Ivoire and Algeria. Meat and cattle are also exported to other African neighbors, such as Guinea, Senegal, Niger, and Benin.

There are two modern slaughterhouses, in Bamako and Gao. Total meat production was estimated at 248,700 tons in 2005. Livestock exports are the second-largest source of foreign exchange after cotton. Milk production was estimated at 608,440 tons (39% goat, 31% cow, 21% sheep), and the production of hides and skins at 15,040 tons.

²⁴FISHING

The Niger and its tributaries are extensively fished, and the Mopti region, where the Niger and Bani rivers flood the delta during the rainy season, accounts for 90% of the catch. The Senegal River accounts for most of the rest. Fishermen use nets, harpoons, and snares. About 90% of the fishing catch is dried or smoked for domestic consumption and export; Nile tilapia and North African

catfish are the main species. River fishing was severely affected by the 1968–74 and 1982–85 droughts. The total catch was 101,098 tons in 2003.

²⁵FORESTRY

Forest and woodland are estimated to cover some 13.1 million hectares (35.6 million acres), or about 10.8% of the total land area. A total of six forest reserves cover 229,400 hectares (566,900 acres). Mali's Water and Forests Service works to preserve and increase the amount and quality of general and classified forest domain and to assure reasonable exploitation. However, wood is Mali's primary energy source, and overcutting for fuel is a serious problem. Roundwood production in 2004 amounted to 5.38 million cu m (190 million cu ft), with 92% used for fuel.

²⁶MINING

Mali's mineral sector is dominated by gold mining. The country is Africa's third-largest gold producer, behind South Africa and Ghana, with gold accounting for 57% of Mali's total exports in 2003, or \$542 million. Total gold mine output (metal content) was 45,535 kg in 2003, down from 56,043 kg in 2002. The Sadiola Hill open-pit mine produced about 14,000 kg in 2003, from a resource of 120,000 kg. The Syama mine, which produced 8,000 kg, was mothballed in 2001, pending higher gold prices; it had the country's largest resources, 196,000 kg. The Morilla gold mine, opened in 2001, produced 24,700 kg in 2003, from a resource of 140,000 kg. The Loulo (105,000-kg resource), Yatela, Segala, and Alamoutala deposits were in development. Since 1997, Mali has attracted \$850 million in new gold development investments and expected to produce 50,000 kg per year by 2006. Large-scale gold mining began in 1984, at Kalana, southwest of Bougouni, with aid from the former USSR.

Mali, in 2003, also produced gypsum and salt. Salt output in that year totaled 6,000 metric tons. Gypsum production in 2003 totaled an estimated 500 metric tons. Salt mining provided an evocative link between Mali's present and past. Artisanal gold miners have also found diamonds in the Kenieba area.

Mali's mining sector remains undeveloped due to a lack of infrastructure needed to support mining. Bauxite, iron, calcium, kaolin, copper, manganese, phosphate, tin, zinc, lead, marble, and lithium deposits have been located. Manganese reserves were 7.5 billion tons, of 30–40% grade ore. Western Mali had numerous bauxite deposits, ranging from 10 to 580 million tons, at 2–48% aluminum content. Phosphate reserves were estimated at 10 million tons, with anhydrous phosphate content of 31%. There was a marble quarry at Sélinkégni, a limestone quarry at Diamou, and a phosphate complex at Bourem. Mineral exploration interest was focused on diamond, gold, and oil.

All mines were owned by the state; some quarries were privately owned. At the request of mining companies, the government set up a regional mining office in Kayes, to eliminate the 500 km journey between Bamako and the primary mining region in western Mali, for routine administrative operations. The government eliminated the tax on insurance for vehicles used on mining sites, and reduced taxes on sales by mining companies (from 6–3%), and on proceeds from the transfer of shares in mining companies (from 20–10%). The government also lengthened the tenure for medium-scale mining permits, and introduced a four-year permit

for small-scale mining. To address Mali's underdeveloped transportation network, the Africa Development Fund approved a loan to finance the multinational Kankan-Kouremale-Bamako road project in Guinea and Mali.

²⁷ENERGY AND POWER

Mali, as of 1 January 2003 had no known reserves of crude oil, natural gas, or refining capacity.

In 2002, the consumption and imports of petroleum products each averaged 4,070 barrels per day. There was no demand or imports of natural gas in that same year

In 2002, Mali's electrical generating capacity stood at 0.250 million kW, of which 54% was dedicated to conventional thermal fuels, and the remainder to hydroelectric power. In that same year, electric power output totaled 0.668 billion kWh, of which almost 75% came from hydroelectric sources, and the rest from conventional thermal fuel sources. Consumption of electricity in 2002 was 0.621 billion kWh. However, given Mali's drought-prone circumstances, hydroelectric production is unreliable, and production at the Selingué plant is suspended when reservoir levels are low.

²⁸INDUSTRY

Mali has a small industrial sector, mostly enterprises producing textiles and consumer goods. There is growing local demand for consumer goods. Textiles account for about 50% of export value. In 2004, industry accounted for 25% of GDP. In 2002, the government was undertaking a program of privatization and restructuring of state-owned enterprises.

Groundnut-oil, rice-polishing, fruit-preserving, sugar-distilling, tea, and cottonseed-oil and cottonseed-cake plants are in operation, as are slaughterhouses. Industrial facilities include a vinegar factory, a cigarette factory, a soft-drink plant, a flour mill, a shoe factory, a tannery, and two textile plants. Other plants make tiles, furniture, farm implements, batteries, paint, and cosmetics and assemble radios, bicycles, and motorcycles. There are a few construction related facilities, including a brick factory, a ceramics factory, and a cement plant. Mali has no known oil or natural gas reserves.

²⁹SCIENCE AND TECHNOLOGY

Mali has a shortage of trained scientists and technicians and relies heavily on foreign, chiefly French, assistance. A French tropical agronomy research center is located in Bamako. The National Directorship for Meteorology, also in Bamako, publishes bulletins on agrometeorology and climatology. National centers for fruit and zootechnical research are located in Bamako. A national association for mineral research and mining is located in Kati. The National Center of Scientific and Technological Research in Bamako coordinates all research activity in Mali. National schools of engineering and of medicine and pharmacology are also in Bamako. The Rural Polytechnic Institute of Katibougou provides instruction and conducts research in agronomy, agricultural economics, stockbreeding, forestry, veterinary science, and rural technology.

In 1987–97, science and engineering students accounted for 12% of college and university enrollments.

³⁰DOMESTIC TRADE

Following independence, the government initiated an extensive program for the organization of rural cooperatives in the villages, with central purchasing organizations in the chief towns of the administrative districts. However, Mali's postindependence socialism has recently given way to emphasis on free trade and private enterprise. Agriculture is the basis of the economy with about 70% of the population employed in farming.

Since 1988, the government has been working on economic reforms that include a large scale privatization process and legal changes to encourage domestic commerce. For instance, business applications can generally be processed through a single ministry, in a program called *guichet unique* or "one window." This reform allows businesses to open sooner and with far less red tape than before. The government has also eliminated price controls on consumer goods and developed both a commerce code and commercial courts to encourage fair business development.

Normal business hours are from 8 AM to noon and from 3 to 5 PM, Monday–Saturday. On Fridays, most businesses close at noon. Banks are open from 8 AM to 2:30 PM, Monday–Thursday, and from 8 AM to 12:30 PM, Friday and Saturday.

³¹FOREIGN TRADE

Cotton, gold, and livestock are Mali's leading exports. Increased cotton production and rising world prices have increased foreign exchange receipts, as has increased gold production. The 50% devaluation of the CFA franc in 1994 helped boost cotton, livestock, and other exports but doubled the cost of imports. Comparing 1994 to the index year of 1987, export activity decreased by 5% while import activity rose by 10%. Machinery and equipment, construction materials, petroleum, foodstuffs, and textiles are imported.

³²BALANCE OF PAYMENTS

Mali's chronic deficit in trade and other goods and services is largely offset by aid from other governments and international or-

519.3	Imports	Balance
519.3		
0.0.0	1,013.4	-494.1
197.5		197.5
168.5	44.1	124.4
54.0	188.3	-134.3
42.8	245.6	-202.8
26.7	53.7	-27.0
8.5	38.8	-30.3
6.1	14.0	-7.9
3.5		3.5
2.4	36.3	-33.9
2.2		2.2
	168.5 54.0 42.8 26.7 8.5 6.1 3.5 2.4	168.5 44.1 54.0 188.3 42.8 245.6 26.7 53.7 8.5 38.8 6.1 14.0 3.5 2.4 36.3 2.2

(In millions of US dollars) -148.8 **Current Account** Balance on goods 162.7 -712.5 **Imports Exports** 875.1 Balance on services -217.6 -240.2 Balance on income **Current transfers** 146.4 **Capital Account** 104 2 **Financial Account** 188 6 Direct investment abroad -1.6 243 8 Direct investment in Mali Portfolio investment assets 54.1 Portfolio investment liabilities Financial derivatives Other investment assets -248.4 Other investment liabilities 141.1 **Net Errors and Omissions Reserves and Related Items** -137.8 (...) data not available or not significant. SOURCE: Balance of Payment Statistics Yearbook 2004, Washington, DC: International Monetary Fund, 2004.

Balance of Payments - Mali (2002)

ganizations. The balance of payments is sharply influenced by the volume in cotton exports and the world price of cotton, the price of gold, the volume of official livestock exports, and the value of government-purchased imports. The value of exports covers only about 75% of imports. Mali's minimal industrial base and its dependence on imported machinery and petroleum negatively impact its balance of payments.

The Economist Intelligence Unit reported that in 2005 the purchasing power parity of Mali's exports was \$988 million while imports totaled \$1,185 million resulting in a trade deficit of \$197 million.

³³BANKING AND SECURITIES

In 1959, the Central Bank of the West African States (Banque Centrale des États de l'Afrique de l'Ouest—BCEAO) succeeded the Currency Board of French West Africa and Togo as the bank of issue for the former French West African territories, known now as the franc zone: Benin, Burkina Faso, Côte d'Ivoire, Mali, Niger, Senegal, and Togo. Foreign exchange receipts of the member states went into the franc zone's exchange pool, which in turn covered their foreign exchange requirements. In July 1962, however, Mali withdrew from the BCEAO and West African Monetary Union and established a bank of its own, the Bank of the Republic of Mali, which issued a new currency, the Malian franc.

In 1967, Mali returned to the franc zone, with its franc set at half the value of the CFA franc. In March 1968, the banking system was reorganized, and the Central Bank of Mali was established as the central issuing bank. In December 1982, Mali's application to rejoin the West African Monetary Union was rejected, as Upper Volta (now Burkina Faso), which had a border dispute with Mali, continued to oppose Mali's readmission until 1983. In 1984 it rejoined the BCEAO and the monetary union.

In addition to the Central Bank, commercial banks in 1997 included: the Bank of Africa, Banque Commerciale de Sahel, Banque

Malienne de Crédit et du Depots, and the Financial Bank Mali. Development banks in Mali include the Banque de Développment du Mali and the Banque Nationale de Développment Agricole. Domestic savings have increased since 1994. Along with other members of the Union économique at minétaire ouest-africaine (UEMOA), Mali now faces the problem of diversifying credit instruments in favor of small and medium-sized enterprises, which have historically relied upon informal sources of investment.

The International Monetary Fund reports that in 2001, currency and demand deposits—an aggregate commonly known as M1—were equal to \$514.6 million. In that same year, M2—an aggregate equal to M1 plus savings deposits, small time deposits, and money market mutual funds—was \$664.6 million. The money market rate, the rate at which financial institutions lend to one another in the short term, was 4.95%. The discount rate, the interest rate at which the central bank lends to financial institutions in the short term, was 6.5%.

³⁴INSURANCE

There were at least six insurance companies in Mali in 1995, the largest being the National Fund of Insurance and Reinsurance, a state company. Third-party motor insurance is compulsory.

³⁵PUBLIC FINANCE

Foreign aid accounted for 20% of Mali's budget in 1999. In order to fulfill its IMF responsibilities, the country has been privatizing companies for the past several years. Only about 14 companies remain in the hands of the government. Mali was judged eligible for the Heavily Indebted Poor Countries (HIPC) initiative and has been benefiting from it since 2000 as a budgetary support.

The US Central Intelligence Agency (CIA) estimated that in 2002 Mali's central government took in revenues of approximately \$764 million and had expenditures of \$828 million. Revenues minus expenditures totaled approximately -\$64 million. Total external debt was \$2.8 billion.

³⁶TAXATION

Elements of a progressive taxation system were introduced in 1992. There is a tax on business profits and a general income tax with a graduated rate. There is also a value-added tax (VAT) with a standard rate in 2003 of 15% for most goods and services, as well as an excise tax on alcoholic beverages, fuels and lubricants, cartridges and bullets, tobacco, and other goods. In addition, there are taxes on property, livestock, motor vehicles, and firearms and a head tax, among others. There are also registration and stamp fees.

³⁷CUSTOMS AND DUTIES

Customs duties constitute the leading source of government income and are imposed on both imports and exports. Import policies have been liberalized and import licensing eliminated since 1988. However, imports from Israel and South Africa are banned.

Duties on most goods range from 5–30% for imports from countries that do not belong to the West African Economic Community (CEAO), except for taxes on luxury goods, including cars and videocassette recorders, which vary from 80–100%. Duties for imports from CEAO members are approximately half the rate charged nonmembers.

³⁸FOREIGN INVESTMENT

Foreign investment in Mali is relatively small and is mainly in retail trade or light industry. With independence and Mali's announcement of an economic policy aimed at "planned socialism," private foreign investment came to a standstill in 1961. By 1968, after seven years of almost no private foreign investment, the trend was reversed and Mali specifically requested private foreign investment to aid its development. The parastatal sector was to be dismantled, although it has remained a significant part of the economy.

The 1991 investment code offers certain incentives, mostly in the form of tax holidays of five to ten years to companies prepared to invest in certain areas. In the three free zones, companies are granted permanent exemption from all fees and taxes, but must sell 20% of their production on the national market. Foreign and national investors are treated equally by law.

In 1998, annual foreign direct investment (FDI) inflows to Mali fell to \$35.8 million, down from \$74.3 million in 1997. FDI inflow increased to \$51.3 million in 1999, and for 2000 and 2001, averaged \$104.6 million. In 2002 FDI peaked at \$244 million but fell to \$132 million in 2003 and \$180 million in 2004. Mali's share of world FDI inflows during the period 1998 to 2000 was only 70% of its share of world GDP, although this was an improvement on its performance a decade earlier when its share of world inward FDI was only 30% of its share of world GDP. The recent increases in FDI are a reflection of international investment in mining and oil exploration.

³⁹ECONOMIC DEVELOPMENT

Fiscal management reform and continued dependence on foreign aid into the foreseeable future are the hallmarks of the economic development effort in the coming years. The 1994 devaluation of the CFA (Communauté Financière Africaine) franc resulted in increased exports of cotton, livestock, gold, and other products, but raised the price of imports. Strong prices for cotton worldwide, combined with record production in Mali in 1995, were both positive factors for the Mali economy. However, the agricultural sector is still highly vulnerable to drought and, in spite of its natural potential, unlikely to produce at self-sufficiency levels. In 1999, the EU provided \$82 million for the development of roads and bridges in Mali, and the West African Development Bank offered a loan to upgrade urban roads.

The government has taken steps to liberalize the regulatory climate in order to encourage foreign investment. Price controls on consumer goods (including on petroleum products), import quotas, and export taxes have all been eliminated. Privatization of state-owned enterprises continued throughout the 1990s and into the 21st century. In 1999, Mali negotiated a \$64 million four-year Poverty Reduction and Growth Facility (PRGF) Arrangement with the International Monetary Fund (IMF). In 2003, Mali was granted \$675 million in debt service relief under the IMF/World Bank Heavily Indebted Poor Countries (HIPC) initiative, to improve governance, strengthen social services, and develop infrastructure and key productive sectors. Economic development has been hindered by drought and falling world cotton prices.

⁴⁰SOCIAL DEVELOPMENT

Social welfare services are available mainly in urban areas, basically as an extension of labor benefits and medical aid under the labor code, which includes provisions for medical care, workers' compensation, and retirement benefits. Pensions were paid for by employee contributions of 3.6% and employer contributions in the amount of 5.4%. A system of family allowances, implemented in 2004 for wage earners, provides maternity and children's allowances, along with classes in prenatal and infant care. Employers are required to provide free sick leave to their employers, as well as maternity benefits equal to 100% of earnings for 14 weeks. Under tribal organization, the individual's basic welfare needs are traditionally cared for by the group. This system, however, is breaking down as the country develops.

The government has made a special effort to improve the status of women, and a few women have entered government employment. Yet, social and cultural factors still sharply limit educational and economic opportunities for most women. Despite legal protections, most women face active discrimination in the areas of divorce, inheritance, and child custody. Domestic abuse and violence against women is a common and tolerated problem. Women have little access to legal services. Female genital mutilation, a painful and often life-threatening procedure, is also commonly performed on young girls. It was estimated in 2004 that 95% of women underwent this procedure. The government is actively seeking to eliminate this practice by 2008. Child labor persists.

Human rights are generally respected although prison conditions remain poor.

⁴¹HEALTH

Most health care is provided by the public medical services. At Bamako are the Institute of Tropical Ophthalmology and the Marchoux Institute for Leprosy, which, in addition to treating patients, carry out research. The number of private doctors and well-equipped medical institutions is small. There were fewer than five physicians per 100,000 population in 2004. Total health care expenditure was estimated at 4.3% of GDP. The pharmaceutical policies adopted in recent years have resulted in the destruction of the public network of drug distribution. Despite the high level of health care investment, lack of organization and misappropriation of money has impaired the effectiveness of the health care system.

The principal diseases are malaria, leprosy, tuberculosis, enteritis and other intestinal diseases, cholera, pneumonia, and infectious and parasite-related diseases such as schistosomiasis, onchocerciasis, and trypanosomiasis. Anemia, malnutrition, and tetanus are also widespread. The HIV/AIDS prevalence was 1.90 per 100 adults in 2003. As of 2004, there were approximately 140,000 people living with HIV/AIDS in the country. There were an estimated 12,000 deaths from AIDS in 2003.

Malaria is widespread, as is guinea worm. In 2000, 65% of the population had access to safe drinking water and 69% had adequate sanitation. Immunization rates for children up to one year old were: tuberculosis, 76%; diphtheria, pertussis, and tetanus,

52%; polio, 52%; and measles, 56%. Diarrheal diseases still claim the lives of children under the age of five.

As of 2002, the crude birth rate and overall mortality rate were estimated at, respectively, 48.37 and 18.32 per 1,000 people. About 7% of married women (ages 15 to 49) used contraception as of 2000. The infant mortality rate was 109 per 1,000 live births in 2005, one of the highest in the world. The maternal mortality rate in 1998 was high at 580 per 100,000 live births. The average life expectancy was 48.64 years in 2005, up from 42 years in 2000. An estimated 80% of women underwent female genital mutilation.

⁴²HOUSING

Providing housing in the wake of rapid urbanization has been an ongoing challenge for the government of Mali. In 2002, it was estimated that about 45% of all residents in Bamako were living in substandard settlement housing, often in neighborhoods defined as slum or squatter settlements. Less than 2% of the district population had connections to sewage facilities. Only about 17% had in-home water connections. The government has tried to set new programs in place to stop the spread of the informal slum and squatter settlements and to upgrade such housing to higher standards.

Though formal housing structures in Bamako are like those of a European city. Elsewhere, housing ranges from similar urban structures to the tents of Tuareg nomads, the circular mud huts with thatched roofs characteristic of the indigenous African villages, and traditional Sudanese architecture. The latter employs a common building material called *banco*, a mixture of wet mud and straw that dries into a hard, almost cement-like consistency. This is applied over wooden frames and can be used for buildings of several stories. The buildings resemble those in North Africa and the Middle East.

Government activity is largely concentrated on improvement of urban housing and sanitation. The Real Estate Trust, a public corporation established in 1949, provides housing loans to persons wishing to build on their own land.

⁴³EDUCATION

The Malian school system begins with an initial primary cycle of six years, followed by a six-year cycle of secondary schooling (divided into two three-year stages). At the upper secondary level, students may opt to attend technical schools (two to three years) or vocational schools (four years). The academic year runs from October to June.

In 2001, less than 2% of children between the ages of four and six were enrolled in some type of preschool program. Primary school enrollment in 2003 was estimated at about 44% of eligible students; 50% for boys and 39% for girls. In 1998, there were 188,109 pupils enrolled in secondary schools. It is estimated that about 40% of all students complete their primary education. The student-to-teacher ratio for primary school was at about 63:1 in 2000; the ratio for secondary school was about 29:1.

The University of Mali has four faculties: medicine, pharmacy and dentistry; technical sciences; juridical and economic sciences; and languages, arts, and humanities. The university also has schools for business administration, engineering, and teacher

training. In Koulikoro is the Rural Polytechnic Institute of Katibougou. In 2003, about 2% of the tertiary age population were enrolled in some type of higher education program. The adult literacy rate for 2004 was estimated at about 19%, with 26.7% for men and 11.9% for women.

As of 2003, public expenditure on education was estimated at 3% of GDP.

⁴⁴LIBRARIES AND MUSEUMS

In Bamako are located the National Library and Archives (20,000 volumes), a municipal library, and the library of the Islamic Center, opened in 1987. In addition, the French Cultural Center, with 27,000 volumes, serves as a public library, and there is a US Information Service library as well as several other privately run libraries. The Public Reading Franco-Malian Operation, founded in 1977, sponsors about 52 public-reading libraries in the district of Bamako. Tombouctou has a center of historic research with libraries and museums containing valuable Arabic manuscripts. The National Museum, which also has a library, is in Bamako, as is the Sudanese Museum, detailing the country's history as the former French Sudan. Regional museums are located in Gao and Sikasso, and there is a historical museum in Tombouctou.

⁴⁵MEDIA

In 2003, there were an estimated five mainline telephones for every 1,000 people. The same year, there were approximately 23 mobile phones in use for every 1,000 people.

In 2004, the state-owned broadcaster, Office de Radiodiffusion Television du Mali (ORTM) operated the nation's only television station and one radio station. There were over 125 other privately operated radio stations that year. A few stations broadcast in French and English. In 2003, there were an estimated 180 radios and 33 television sets for every 1,000 people. The same year, there were 1.4 personal computers for every 1,000 people and two of every 1,000 people had access to the Internet.

In recent years, several newspapers were forced to shut down for lack of adequate funding. Those papers still in business are often published sporadically. On average, there may be 10 or 12 papers available for purchase on any given day. L'Essor, which is controlled by the government, had a circulation of 3,500 in 2002. Les Echos, affiliated with the ruling party, has a circulation of about 25,000. The Bulletin Quotidien is a daily paper published by the Chamber of Commerce and the Journal Officiel de la Republique du Mali serves as the official publication of the president and the secretary general. Several government and privately published periodicals are also available

The constitution also provides for free speech and a free press, and the government is said to respect theses rights in practice.

⁴⁶ORGANIZATIONS

There is a Chamber of Commerce and Industry in Bamako and a Chamber of Commerce in Kayes. There are youth and women's affiliates of the UDPM. The government is hoping to increase food production through the formation of village cooperatives. The

Committee for the Coordination of NGOs. In Mali works with organizations involved with emergency relief, environmental improvement and preservation, and community development.

A Junior Chamber program is available for youth. There are a number of sports associations throughout the country and volunteer service organizations, such as the Lions Clubs International, are also present. A few health organizations are active. There are national chapters of the Red Cross Society, Caritas, and Amnesty International.

⁴⁷TOURISM, TRAVEL, AND RECREATION

A government tourist organization was created in April 1974 to develop hunting, fishing, and sightseeing in Mali, particularly in the areas around Mopti, Tombouctou, and Gao. There are modern motels in Bamako and in Tombouctou, the ancient capital of Muslim learning and culture, previously forbidden to foreigners. Other attractions are Mali's national park and game reserves. Football (soccer) is a popular sport.

A visa must be obtained for entry into Mali. A vaccination certificate for yellow fever is also needed if traveling from an infected area. Typhoid, tetanus, meningitis, and hepatitis immunizations are recommended. There were 69,691 tourists who arrived in Mali in 2003. Hotel rooms numbered 3,907 with 5,066 beds. Tourist expenditure receipts totaled \$105 million in 2002.

In 2005, the US Department of State estimated the daily cost of staying in Bamako at \$182, and other areas of Mali at \$122.

⁴⁸FAMOUS MALIANS

Early figures associated with the area of present-day Mali include Mansa Musa (r.1312–37), ruler of the Mali Empire, and Sonni 'Ali Ber (r.1464–92) and Askia Muhammad I (r.1492–1528), rulers of the Songhai Empire. Later figures include al-Hajj 'Umar (1797–1864), who plunged the entire area into a bloody holy war before he was killed while trying to put down a rebellion, and Samory Touré, (1835–1900), who fought the French at the head of a Malinké (Mandingo) army for 16 years (1882–98). Modibo Keita (1915–77) was, until November 1968, a leading figure in the political life of the country. He became the first president of the Republic of Mali in 1960. Moussa Traoré (b.1936) was president of Mali from 1969 to 1991. Alpha Oumar Konaré (b.1946) was elected president in 1992; he served until 2002. Brigadier Gen. Amadou Toumani Touré (b.1948) is considered the founder of Mali's democratic movement; he won the presidential elections in 2002.

⁴⁹DEPENDENCIES

Mali has no territories or colonies.

⁵⁰BIBLIOGRAPHY

Conrad, David C. Empires of Medieval West Africa: Ghana, Mali, and Songhay. New York: Facts On File, 2005.

Davies, Susanna. Adaptable Livelihoods: Coping With Food Insecurity in the Malian Sahel. New York: St. Martin's, 1996.

Djata, Sundiata A. *The Bamana Empire by the Niger: Kingdom, Jihad, and Colonization, 1712–1920.* Princeton, N.J.: Markus Wiener, 1997.

- Hanson, John H. *Migration, Jihad, and Muslim Authority in West Africa: The Futanke Colonies in Karta.* Bloomington: Indiana University Press, 1996.
- Imperato, Pascal J. (ed.). *Historical Dictionary of Mali*. Lanham, Md.: Scarecrow, 1996.
- ——. *Historical Dictionary of Mali*. [computer file] Boulder, Colo.: netLibrary, Inc., 2000.
- Insoll, Timothy. *Islam, Archaeology, and History: Gao Region* (*Mali*) ca. AD 900–1250. Oxford: Tempus Reparatum, 1996.

- Le Quellec, Jean-Loíc. *Rock Art in Africa: Mythology and Legend*. New York: Rizzoli International, 2004.
- Mann, Kenny. *Ghana, Mali, Songhay: The Western Sudan*. Parsippany, N.J.: Dillon Press, 1996.
- Perinbam, B. Marie. Family Identity and the State in the Bamako Kafu, c.1800-c.1900. Boulder, Colo.: Westview, 1997.
- Soares, Benjamin F. *Islam and the Prayer Economy: History and Authority in a Malian Town*. Ann Arbor: University of Michigan Press, 2005.
- Zeilig, Leo and David Seddon. *A Political and Economic Dictionary of Africa*. Philadelphia: Routledge/Taylor and Francis, 2005.





MAURITANIA

Mauritanian Islamic Republic [French] *République Islamique de Mauritanie*; [Arabic] *Al-Jumhuriyah*; *al-Islamiyah al-Muritaniyah*

CAPITAL: Nouakchott

FLAG: The flag consists of a gold star and crescent on a light green field.

ANTHEM: Mauritania (no words).

MONETARY UNIT: The ouguiya (UM), a paper currency of 5 khoums, issued by the Central Bank of Mauritania, replaced the Communauté Financière Africaine franc on 29 June 1973. There are coins of 1 khoum and 1, 5, 10, and 20 ouguiyas, and notes of 100, 200, 500, and 1,000 ouguiyas. UM1 = \$0.00380 (or \$1 = UM263.03) as of 2003.

WEIGHTS AND MEASURES: The metric system is the legal standard.

HOLIDAYS: New Year's Day, 1 January; Labor Day, 1 May; African Liberation Day, 25 May; Anniversary of the Proclamation of the Republic, 28 November. Movable religious holidays include Laylat al-Miraj, 'Id al-Fitr, 'Id al-'Adha', 1st of Muharram (Muslim New Year), and Milad an-Nabi.

TIME: GMT.

¹LOCATION, SIZE, AND EXTENT

Situated in West Africa, Mauritania has an area of 1,030,700 sq km (397,955 sq mi). Mauritania extends 1,515 km (941 mi) NE–sw and 1,314 km (816 mi) SE–NW. Comparatively, the area occupied by Mauritania is slightly larger than three times the size of the state of New Mexico. It is bordered on the NE by Algeria, on the E and S by Mali, on the sw by Senegal, on the w by the Atlantic Ocean, and on the NW and N by the Western Sahara, with a total estimated boundary length of 5,828 km (3,621 mi), of which 754 km (469 mi) is coastline.

Mauritania's capital city, Nouakchott, is located on the Atlantic Coast.

²TOPOGRAPHY

There are three distinct geographic regions in Mauritania: a narrow belt along the Senegal River valley in the south, where soil and climatic conditions permit settled agriculture; north of this valley, a broad east—west band characterized by vast sand plains and fixed dunes held in place by sparse grass and scrub trees; and a large northern arid region shading into the Sahara, advancing south several kilometers each year, and characterized by shifting sand dunes, rock outcroppings, and rugged mountainous plateaus that in a few places reach elevations of more than 500 m (1,640 ft). The high point, Mount Ijill at about 915 m (3,002 ft), is near Fdérik. The country is generally flat.

³CLIMATE

Although conditions are generally desertlike, three climatic regions can be distinguished. Southern Mauritania has a Sahelian climate; there is one rainy season from July to October. Annual

rainfall averages 66 cm (26 in) in the far south; at Nouakchott the annual average is 14 cm (5.5 in).

Trade winds moderate the temperature in the coastal region, which is arid. The average maximum temperature at Nouadhibou for January is 26°C (79°F), and for October 32°C (90°F); average minimums are 13°C (55°F) for January and 19°C (66°F) for July.

Most of Mauritania north of Atar—about two-thirds of the country—has a Saharan climate. Daytime temperatures exceed 38°C (100°F) in most areas for over 6 months of the year, but the nights are cool. Average annual rainfall at Atar is 10 cm (4 in).

⁴FLORA AND FAUNA

In the desert there are some cacti and related species; oases support relatively luxuriant growth, notably date palms. In the south are grasses and trees common to the savanna regions, particularly the baobab tree, but also palms and acacias. The far south, in the Senegal River valley, has willows, jujube, and acacias. Lions, panthers, jackals, crocodiles, hippopotami, hyenas, cheetahs, otters, and monkeys survive in the south; in the north there are antelopes, wild sheep, ostriches and other large birds, and ducks. As of 2002, there were at least 61 species of mammals, 172 species of birds, and over 1,100 species of plants throughout the country.

⁵ENVIRONMENT

Deforestation is a severe problem because of the population's growing need for firewood and construction materials. Slash-and-burn agriculture has contributed to soil erosion, which is aggravated by drought. The expansion of the desert into agricultural lands is accelerated by limited rainfall, deforestation, the consumption of vegetation by livestock, and wind erosion. The expansion of domestic herds onto grazing land formerly restricted to wildlife has

also taken a serious toll on the environment, both in erosion and in encroachment on wildlife species. In 2003, only 1.7% of Mauritania's total land area was protected. The nation also has a problem with water pollution, resulting from the leakage of petroleum and industrial waste along with sewage into the nation's ports and rivers. A government-built dam on the Senegal River is expected to alleviate the country's water problems and stimulate agriculture.

According to a 2006 report issued by the International Union for Conservation of Nature and Natural Resources (IUCN), the number of threatened species included 7 types of mammals, 5 species of birds, 2 types of reptiles, 11 species of fish, and 1 species of invertebrates. Threatened species include the African gerbil, African slender-snouted crocodiles, and barbary sheep. The Sahara oryx has become extinct in the wild.

⁶POPULATION

The population of Mauritania in 2005 was estimated by the United Nations (UN) at 3,069,000, which placed it at number 132 in population among the 193 nations of the world. In 2005, approximately 3% of the population was over 65 years of age, with another 43% of the population under 15 years of age. There were 98 males for every 100 females in the country. According to the UN, the annual population rate of change for 2005–10 was expected to be 2.7%, a rate the government viewed as satisfactory. The projected population for the year 2025 was 4,973,000. The overall population density was 3 per sq km (8 per sq mi), but varies significantly. More than 90% of the population lives in the southern quarter of the country, including the Senegal River Valley.

The UN estimated that 40% of the population lived in urban areas in 2005, and that urban areas were growing at an annual rate of 4.34%. The capital city, Nouakchott, had a population of 600,000 in that year.

⁷MIGRATION

In seasonal grazing migrations, cattle are moved every year and are led to neighboring Senegal for sale. The droughts of the 1970s and early 1980s led to mass migrations to the towns. The population was 12% nomadic in 1988, compared to 83% in 1963. Some tribesmen of the Senegal River valley go to Dakar in Senegal for seasonal work or to engage in petty trade. A few thousand Mauritanians live in France. In 2000 the number of migrants in the country was 63,000. In 2000 remittances were \$2 million, down from \$14 million in 1990.

There were 6,148 Mauritanian refugees in Mali as of 2004 and 2,364 Mauritanians applied for asylum in France. In that same year there were also 19,777 Mauritanian refugees in Senegal, all assisted by the United Nations High Commissioner for Refugees (UNHCR).

Between June 1995 and 1997, 36,000 Malian refugees in Mauritania returned home, with 6,782 Malian refugees still remaining. By the end of 2004, some 3,500 Malians remained in Mauritania, as did 26,000 Western Saharans. In 2004, there were 473 refugees and 117 asylum seekers in Mauritania. In 2005, the net migration rate was an estimated –0.04 migrants per 1,000 population. The government views the migration levels as satisfactory.

⁸ETHNIC GROUPS

Moors (Maures), the main ethnic group, are a Caucasoid people of Berber and Arab stock, with some Negroid admixture. The Moors are further divided into ethno-linguistic tribal and clan groups. Other groups, all black, are the Tukulor, Sarakolé, Fulani (Fulbe), Wolof, and Bambara. The black population is found largely in southern Mauritania and in the cities. About 40% of the total population are a Moor/black admixture, 30% are Moors, and 30% are black. There is also small numbers of Europeans, mainly French and Spanish (the latter from the Canary Islands), and a small colony of Lebanese traders. Freed slaves or the descendants of freed slaves are known as *haratin*.

⁹LANGUAGES

Arabic is the official language. The Arabic spoken in Mauritania is called Hasaniya. Wolof, Peular, and Soninke are spoken in southern Mauritania and recognized as national languages. French is widely used, particularly in business, but its status as an official language was eliminated in the 1991 constitution.

¹⁰RELIGIONS

The constitution declares Islam to be the religion of both the state and its people. As such, over 99% of the population is Muslim, most of whom are Sunnis. The Qadiriya and the Tijaniya are influential Islamic brotherhoods. The few thousand Christians and a very small number of Jews are mostly foreigners. Though proselytizing is not legally prohibited, it is discouraged, particularly through restrictions on the publishing and distribution of materials that contradict or threaten the tenets of Islam.

¹¹TRANSPORTATION

Modern forms of transport are still undeveloped. There are few paved roads, only one freight railroad, two deep-water ports, and two airports that can handle international traffic.

In 2002, of some 7,720 km (4,797 mi) of roads, only 830 km (516 mi) were paved. There were only three paved highways, from Nouakchott north to Akjoujt and south to Rosso, continuing to Saint-Louis, Senegal. A 1,000-km (620-mi) east-west road between Nouakchott and Néma, started in 1975, was completed in 1985. A track continues north from Akjoujt to Bir Mogreïn, then branches northwest into Western Sahara and northeast into Algeria. Mauritania had about 11,450 passenger cars and 6,850 commercial vehicles in 2003.

As of 2004, Mauritania had 717 km (446-mi) of railway, all of it standard gauge, which linked the iron mines at Zouérate, near Fdérik, with the port at Point-Central, 10 km (6 mi) south of Nouadhibou. A 40-km (24-mi) spur was built in 1981 to accommodate the planned new mine at El-Rhein. There is a wharf at Nouakchott; work on the construction of a deepwater port, financed by China, was completed in 1986. This "Port of Friendship" is the main commercial port and receives about 90% of imported goods. Nouadhibou, also a port, underwent extensive reconstruction, restoration, and equipment renewal in 1991. Other important ports and harbors include Bogue, Kaedi, and Rosso. The Senegal River offers over 220 km (137 mi) of year-round transport.

In 2004, there were an estimated 24 airports, 8 of which had paved runways as of 2005. The only airports that can handle long-



LOCATION: 14°42′ to 27° N; 4°30′ to 17°7′ w. BOUNDARY LENGTHS: Algeria, 463 kilometers (288 miles); Mali, 2,237 kilometers (1,390 miles); Senegal, 813 kilometers (505 miles); Atlantic coastline, 754 kilometers (468 miles); Western Sahara, 1,561 kilometers (970 miles). TERRITORIAL SEA LIMIT: 12 miles.

distance jets are at Nouakchott and Nouadhibou. There are smaller airports at Ayoûn-el-'Atroûs, Akjoujt, Atar, Fdérik, Kaédi, Kifa, and Néma. Air Mauritanie (60% state owned) provides domestic flights as well as service to the Canary Islands and Senegal. The multinational Air Afrique also operates within Mauritania. In 2003, about 116,000 passengers were carried on scheduled domestic and international airline flights.

¹²HISTORY

Tens of thousands of years ago, the Sahara was both lush and filled with game. Desiccation eventually forced the inhabitants southward, a process that in the 3rd and 4th centuries AD was speeded by the Berbers, who had domesticated the camel. As the Berbers pressed down from the north toward the Senegal River valley, black Africans who lived in the path of the invaders moved further to the south. From the 9th century, a Berber tribe, the Lamtuna, and two other Berber groups cooperated in the control of a thriving caravan trade in gold, slaves, and ivory from the south. They took desert salt and north African goods in exchange.

The Almoravids, a group of fervent Muslim Mauritanian Berbers conquered northwest Africa and much of Spain in the 11th century. They had, in turns, hostile and peaceful trade relations with the black African empire of Ghana. Their authority in the Mauritanian region had declined by the late 11th century. After the Almoravid empire was destroyed in the 12th century, the Mali kingdom, successor to Ghana, extended over southeastern Mauritania and dominated trade in the area. Later Mali was succeeded by the Songhai of Gao, whose empire fell to Moroccan invaders in 1591. Meanwhile, during the 14th and 15th centuries, nomadic Arab tribes of Yemeni extraction, the Banu Maqil, moved into Mauritania. By the 17th century, they had been able to establish complete dominance over the Berbers. They called themselves the Awlad-Banu Hassan. The Arabs and Berbers in Mauritania have since thoroughly intermingled with an Arabized Mauritania.

The Portuguese were the first Europeans to arrive, attracted in the 15th century by the trade in gold and slaves; later, the gum arabic trade became important. Competition for control was keen among Portuguese, French, Dutch, and English traders. The issue was resolved in 1815 when Senegal was awarded to France in the post-Napoleonic war settlement. During the 19th century, the French explored the inland regions and signed treaties with Moorish chieftains. Penetration of the desert zone was accelerated around the turn of the century in attempts to thwart Moorish raids on the Senegal River tribes. A Frenchman, Xavier Coppolani, was responsible for the signing of many treaties, and played a key role in the extension of French influence in the area. By 1903, he was in control of Trarza, the Moors' main base for raids on the river tribes. Coppolani was killed in 1905, but his work was completed by Gen. Henri Gouraud, who gained effective control of the Adrar region by 1909. Mauritania was established as a colony in 1920, but its capital was located at Saint-Louis in Senegal. Mauritania thus became one of the eight territories that constituted the French West Africa federation.

In 1946 a Mauritanian Territorial Assembly was established, with some control over internal affairs. During the next 12 years, political power increasingly passed to local political leaders. Mauritania voted for the constitution of the Fifth French Republic at the referendum of 28 September 1958; it thus became a self-gov-

erning member of the French Community. The Islamic Republic of Mauritania was proclaimed in November 1958, while complete independence was attained on 28 November 1960.

Since independence, Mauritania has experienced three successful coups in up to 10 attempts. The grounds for these lay in part in the human and civil rights abuses committed by the government. The black minority, located largely in the south, has staged anti-discrimination protests and campaigned against slavery in Mauritania. Officially, slavery has been banned since 1981; but a law that makes slavery a punishable offence has yet to be implemented. As of 2006, the government had not gone forward with a ceremony at which hundreds of slaves were to be set free under an arrangement supported by international antislavery organizations.

In foreign affairs, the government has turned increasingly toward the Arab world. Mauritania joined the Arab League in 1973 and withdrew from the franc zone during the same year; but ties with Europe, especially France, and the United States remain strong. The disastrous drought that struck Mauritania and the rest of the Sahel region during 1968–74 elicited substantial aid from the EC, the United States, Spain, France, and the Arab countries.

On 14 November 1975, the governments of Spain, Morocco, and Mauritania reached an agreement whereby Spain agreed to abandon control of the Spanish Sahara by 28 February 1976 and to share administration of the territory until then with Morocco and Mauritania. On 14 April 1976, Morocco and Mauritania announced a border delimitation agreement under which Morocco received more than two-thirds of the region (including the areas with the richest phosphate deposits). Morocco in effect annexed Western Sahara.

Morocco's action drew condemnation from across the world. The Popular Front for the Liberation of Saguia al-Hamra and Río de Oro (generally known as Polisario) even proclaimed Western Sahara as the Saharan Arab Democratic Republic. When Polisario forces, supported by Algeria, launched a war in the region, guerrilla raids on the Mauritanian railway, iron mines, and coastal settlements, including Nouakchott, forced Mauritania to call French and Moroccan troops to its defense. The effects of the war weakened the government both economically and politically, and in July 1978, Moktar Ould Daddah, Mauritania's president since 1961, was overthrown by a military coup. On 5 August 1979, Mauritania formally relinquished its portion of the disputed territory, except for the military base of LaGuera, near Nouadhibou. Morocco also occupied and then annexed that (Mauritania's) portion of the territory. Mauritania thereafter pursued a policy of strict neutrality in the Morocco-Polisario conflict, a policy that strained relations with Morocco.

In the wake of the 1978 coup, the constitution was suspended and the National Assembly and the ruling Mauritanian People's Party (PPM) were dissolved. After a period of political uncertainty, Lt. Col. Khouna Ould Haydalla became chief of state and chairman of the ruling Military Committee for National Salvation as of 4 January 1980. There were unsuccessful attempts to overthrow his government in 1981 and 1982. Amnesty International claimed in 1983 that more than 100 political prisoners, including a former president and former prime minister, were being held in total darkness in underground cells in the desert. These prisoners were freed shortly after a military coup on 12 December 1984

brought Col. Moaouia Ould Sidi Mohamed Taya to power as chief of state

However, as the economy faltered, racial, ethnic, and class tensions increased and the society became polarized. The lines were drawn between the Maurs or Moors—aristocrats who have dominated government—and black African slaves or descendents of slaves, who have adopted Moorish culture, but remain second-class citizens on the other. Although the government refuses to release census data, it is estimated that Moors account for 30–60% of the population. The black population, which is concentrated along the Senegal River border, has organized an underground Front for the Liberation of Africans in Mauritania (FLAM); grievances were linked with an unsuccessful coup attempt in 1987.

Interethnic hostilities in 1989 exploded when a border dispute with Senegal led to race riots that left several hundred Senegalese dead in Nouackchott. The Moorish trading community in Senegal was targeted for retaliation. Thousands of refugees streamed across the border in both directions. Mass deportation of "Mauritanians of Senegalese origin" fueled charges that Mauritania was trying to eliminate its non-Moorish population. Africa Watch estimated that at least 100,000 black slaves were being held in Mauritania.

Against this backdrop, the military conducted a bloody purge from September 1990 through March 1991 during which some 500 mostly black soldiers were murdered. Taya legalized opposition parties in July 1991, but he also stepped up Arabization policies. Parliament granted the perpetrators of the purge legal immunity in May 1993.

On 26 January 1992, Taya was elected in Mauritania's first multiparty presidential election with 63% of the vote. Ahmed Ould Daddah, the strongest of the four rivals and half-brother of Mauritania's first president, gained 33% of the vote. However, the election was marked by fraud. The legislative elections that followed in March were boycotted by 6 of the 14 opposition parties. Taya's Democratic and Social Republican Party (PRDS) easily won 67 of 79 Assembly seats.

Multiparty municipal elections were held in 1994, and the PRDS won control of 172 of the nation's 208 administrative districts. Presidential elections were held on 12 December 1997. Main opposition parties claimed that campaign conditions favored the reelection of Taya to a second six-year term and called for a boycott of the elections. Kane Amadou Moctar, the first black African ever to run for the presidency, presented himself as a nonaligned candidate with a platform promising to fight slavery, assist the return of Mauritanian refugees from Senegal, and reform the fisheries policy. The elections took place without incident and Taya was declared the winner, taking 90% of the votes. Turnout was estimated at 70%, despite the opposition boycott. Moctar received less than 1% of the vote. Opposition leaders described the poll as a "masquerade," citing reports of widespread irregularities that included children casting ballots and polls remaining open as late as 11 pm.

Elections were held in April 1998 for 18 of the Senate's 56 seats. The PRDS won 17 of the 18 contested seats, with an independent gaining the remaining seat. In January 1999 the PRDS again won most of the 208 districts contested in municipal elections, though it is estimated that only 16% of the registered votes went to the polls.

Despite multiparty elections, Mauritania is far from a free society. Opposition politicians are harassed and arrested. In 1994 and again in 1998, Cheikh Sadibou Camara of the UDP was arrested for suggesting that the slave trade was continuing—publicly stating the suggestion is considered a crime in the country. Anti-Slavery International, based in London, presented an annual antislavery award to Camara in November 1998. The government also harasses journalists and has suspended publication of newspapers and magazines on numerous occasions in recent years. Since 1993, Mauritania has been denied US trade privileges because of its poor human rights record. Ahmed Ould Daddah had continued to confront the Taya regime; he was arrested in April 2000 but was released a few days later without charges. In May 2000 demonstrations by opposition parties in Nouakchott demanded an independent electoral commission.

Despite opposition protests, the PRDS has maintained its monopoly on power in the Senate and in the National Assembly. In Senate elections held 12 April 2002, the PRDS maintained its commanding majority of 54 seats to 1 for the RFD, and 1 for the UNDD. In National Assembly elections held 19 and 26 October 2001 (next to be held 2006), the PRDS garnered 79% of the vote, compared to 3.5% for the RDU, 3.5% for the UDP, 5% for the AC, 4% for the RDF, 3.5% for the UFP, and 1.5% for the FP. The breakdown by number of seats was as follows: PRDS 64, UDP 3, RDU 3, AC 4, RFD 3, UFP 3, and FP 1. The 2001 Assembly elections were generally considered free and fair by outside observers, but were subject to the usual incumbent advantages in sub-Saharan Africa.

In June 2003, the government was dealing with a coup attempt that nearly overthrew Taya. As many as 40 people were injured and six killed in two days of heavy fighting in the capital on 8–9 June. Sala Ould Henena, who was fired from the army because of his opposition to the government's ties with Israel, was accused of leading former and mid-ranking army officers in the putsch. In response to the coup, the United States sent a 34-member military assessment team to Nouakchott to analyze US Embassy security needs. Analysts suspected that the cabal may have been provoked by a government crackdown earlier in the month against 32 Islamic leaders for their alleged ties to a foreign network of Islamic extremists and to former Iraqi leader Saddam Hussein.

In presidential elections held in 2003, Taya won reelection for a third term with 60.8% of the vote. But the opposition claimed that massive fraud marred the vote. There was little doubt though that Taya had been attracting opposition from among key segments of the population. In 1999, Mauritania became only the third Arab League state to establish full diplomatic relations with Israel. Taya's links to Israel and his pro-Western, pro-US foreign policy had come under increasing criticism in the largely Muslim country. In September 2004, the government alleged yet another coup plot—the third in 15 months. In June 2005, an attack on an army base in the Sahara left 15 soldiers dead; it was blamed on insurgents from Algeria. All this seems to lend credence to allegations that Taya had been insensitive to the desires of Mauritanians, or that he had become too arrogant and too powerful to be bothered by what people thought about his government.

Thus, when Taya was deposed by a military coup on 3 August 2005, there was no public protest in his support. Dancing was reported on the streets of Nouakchott. On the other hand, oppo-

sition politicians welcomed the change; but they also vowed to intensify their watchdog function. Col. Ely Ould Mohamed Vall became chief of state and head of the new Military Council for Justice and Democracy. Col. Vall also promised to return to a constitutional order within two years, and vowed that no member of his caretaker administration would seek elective posts. Elections to the National Assembly were scheduled for November 2006, and to the Senate in January 2007. Presidential elections were scheduled for March 2007.

¹³GOVERNMENT

The constitution of 20 May 1961 declared Mauritania to be an Islamic republic. This constitution, which placed effective power in the hands of a president who was also head of the only legal political organization, the Mauritanian People's Party, was suspended in 1978 by the new military regime. Subsequently, executive and legislative powers were vested in the Military Committee for National Salvation. A draft constitution was published in 1980 but later abandoned; like the 1961 document, it called for a popularly elected president and National Assembly.

The July 1991 constitution delegates most powers to the executive. The president is to be elected by universal suffrage for a six-year term. The prime minister is appointed by the president and designated head of government. Parliament is composed of a bi-cameral legislature. The Senate, or Majlis al-Shuyukh, has 56 seats with 17 up for election every two years. Its members are elected by municipal leaders to serve six-year terms. The National Assembly, or Majlis al-Watani, has 79 seats with members elected by popular vote to serve five-year terms. These institutions pose no serious challenge and, moreover, are controlled by the president's party, although competing political parties were legalized in July 1991.

Since 2005, the military has controlled the levers of power, although in apparent consultation with politicians. On current reckoning, elections due from late 2006 through early 2007 might return politics and government in Mauritania to the democratic path. But a change in the transition time-table cannot be ruled out.

¹⁴POLITICAL PARTIES

As elsewhere in French West Africa, formal political movements developed in Mauritania only after World War II. Horma Ould Babana, the leader of the first party to be established, the Mauritanian Entente, was elected to the French National Assembly in 1946. His party was considered too radical by the traditional chiefs, who organized a more conservative party, the Mauritanian Progressive Union (UPM). The UPM won 22 of 24 seats in the 1952 elections for the Territorial Assembly. In the 1957 elections, the first under universal adult suffrage, 33 of 34 persons elected to the Territorial Assembly were UPM members. In 1958, the UPM absorbed the weakened Entente into its organization, forming a single party, the Mauritanian Regroupment Party (PRM).

After independence, Prime Minister Moktar Ould Daddah in May 1961 set up a presidential system of government, and in the subsequent presidential election he was the only candidate. In December 1961, a new single party was formed, the Hizb Shab, or Mauritanian People's Party (Parti du Peuple Mauritanien—PPM). The PPM included minority parties as well as the PRM. By 1965, the single-party system had been established by law. President

Ould Daddah was reelected in 1966, 1971, and 1976, but the PPM was dissolved after his ouster in 1978. No political parties functioned openly from 1978 until the 1991 military coup.

The Front for the Liberation of Africans in Mauritania (FLAM) was instrumental in stirring the 1989 unrest that ultimately led to multiparty elections. During this period of partisan organization, Taya formed the Democratic and Social Republican Party (Parti Republicain et Democratique Social—PRDS).

Chief among some 14 opposition parties has been the Union of Democratic Forces (UFD), which supported the runner-up in the January 1992 presidential election and boycotted the March parliamentary election. In May 1992, the UFD changed its name to UFD-New Era. In March 1993, it was weakened by the departure of eight centrist leaders to form a new political grouping. Also active are the Rally for Democratic and National Unity (RDU), the Union for Progress and Democracy (UPD), the Mauritanian Renewal Party (PMR), the People's Progressive Party (PPP), the Socialist and Democratic People's Union (SDPU), the Democratic Center Party (DCP), the Popular Front (FP), and El Har, a 1994 splintering of the UFD-New Era. The technically illegal Islamist party, Ummah, is very popular. The Action for Change (AC) party, which held four seats in the National Assembly following the October 2001 elections, was banned in January 2002.

After Taya won reelection in 2003, the Assembly was overwhelmingly dominated by his party, the PRDS. Since Col. Vall took power, opposition politicians appear to have become more involved, at least indirectly, in public decision making. For many years following 1998, Cheikh El Avia Ould Mohamed Khouna served as prime minister. On 8 August 2005 Sidi Mohamed Ould Boukakar became prime minister.

The Party of Democratic Convergence was banned in October 2005 because it was regarded as having breached Mauritanian law

¹⁵LOCAL GOVERNMENT

Mauritania is divided into the city of Nouakchott and 12 regions, each with a governor and a commission. The regions are subdivided into 49 departments. Elections to municipal councils were held in December 1986 and again in 1992. The January–February 1994 municipal elections led to PRDS control of around 170 of the 208 municipalities, a majority retained by the PRDS in 1999.

Local elections were held in 2001. But the polls were marred as much by opposition boycott as by charges of massive fraud. All results for Nouakchott were annulled and a rerun ordered—although the reasons for such action remained unclear, given the boycott by opposition.

¹⁶JUDICIAL SYSTEM

The 1991 constitution completely revised the judicial system, which had previously consisted of a lower court in Nouakchott, labor and military courts, a security court, and a Supreme Court in addition to qadi courts, which handled family law cases.

The revised judicial system includes lower, middle, and upper level courts, each with specialized jurisdiction. The security court was abolished, and 43 department-level tribunals now bridge the traditional (*qadi*) and modern court systems. These courts are staffed by qadis or traditional magistrates trained in Koranic law. General civil cases are handled by 10 regional courts of first in-

stance. Three regional courts of appeal hear challenges to decisions at the department level. A Supreme Court, headed by a magistrate named by the president to a five-year term, reviews appeals taken from decisions of the regional courts of appeal.

The 1991 constitution also established a six-member constitutional court, three members of which are named by the president, two by the national assembly president, and one by the senate president.

While the judiciary is nominally independent, it is subject to pressure and influence by the executive, which controls the appointment and dismissal of judges. The system is strongly influenced by rulings and settlements of tribal elders based on Shariah and tribal regulations.

The Codes of Civil and Criminal Procedure were revised in 1993 to bring them into line with the guarantees of the 1991 constitution, which provides for due process of law.

¹⁷ARMED FORCES

In 2005 the active armed forces of Mauritania numbered 15,870. The Army had 15,000 personnel armed with 35 main battle tanks, 70 reconnaissance vehicles, 25 armored personnel carriers, and 194 artillery pieces. The Navy had an estimated 650 active personnel. Major naval units consisted of 10 patrol/coastal vessels. The nation's Air Force had 250 active memembers. The aircraft inventory was limited to 2 reconnaissance, 12 transport, and 4 training aircraft. Paramilitary personnel numbered an estimated 5,000 personnel, with 3,000 in the gendarmerie and 2000 in the National Guard. The defense budget in 2005 totaled \$20.1 million.

¹⁸INTERNATIONAL COOPERATION

Admitted to the United Nations on 27 October 1961, Mauritania is a member of ECA and several nonregional specialized agencies, such as the FAO, IFC, IMF, the World Bank, UNESCO, UNIDO, and the WHO. It is also a member of the ACP Group, the Arab Bank for Economic Development in Africa, African Development Bank, the Council of Arab Economic Unity, the Arab Fund for Economic and Social Development, the Organization of the Islamic Conference (OIC), G-77, the Arab League, the African Union, the New Partnership for Africa's Development (NEPAD), the Arab Maghreb Union, and the WTO. Mauritania has joined with Senegal and Mali to form the Organization for the Development of the Senegal River (Organisation pour la Mise en Valeur du Fleuve Sénégal—OMVS). Mauritania is a member of the Nonaligned Movement.

In environmental cooperation, Mauritania is part of the Basel Convention, the Convention on Biological Diversity, Ramsar, CITES, the Montréal Protocol, MARPOL, the Nuclear Test Ban Treaty, and the UN Conventions on the Law of the Sea, Climate Change and Desertification.

The country is also a member with neighboring states of the Interstate Committee to Combat Drought in the Sahel (CILSS).

¹⁹ECONOMY

While Mauritania is an agricultural country, historically largely dependent on livestock production, its significant iron ore deposits have been the backbone of the export economy in recent years. The droughts of the 1970s and 1980s transformed much of Mauritania, as the herds died off and the population shifted to urban

areas. In 1960, 85% of the population lived as nomadic herders. By 1999, that percentage had fallen to 5%, and nearly one-third of the population lives in the district of Nouakchott. Offshore oil reserves have been identified and are estimated at one billion barrels. Substantial oil production and exports were expected to begin in 2006 and were projected to average 75,000 barrels per day for that year. Gold and diamond prospecting hold potential as growth areas.

Most of Mauritania is desert or semiarid. Less than 1% of Mauritania receives sufficient rain for crop production, and that 1% is drought-prone. Leading staple crops are millet, sorghum, rice, corn, sweet potatoes and yams, pulses, and dates. The country is not agriculturally self-sufficient and this situation has been aggravated by increasing urbanization.

In 2006, iron ore sales accounted for approximately 40% of exports. Fish exports account for 60% of foreign earnings. The contribution of livestock herding and agriculture was 25% of GDP and employed about half of the workforce in 2001, but covered only a small percentage of the country's needs. The droughts of the 1970s and 1980s devastated the herds, but the FAO estimates that they had returned to pre-drought numbers by 1991. The recomposition of the Mauritanian herd and the development of water supplies have been a prime objective of the government.

The droughts have led to a buildup of foreign debt leaving the country dependent on financial aid flows from international donors. Mauritania became eligible for debt relief under the IMF/World Bank's Heavily Indebted Poor Countries (HIPC) initiative in 2000, and debt service relief reached \$1.1 billion by 2002, which almost halved Mauritania's debt burden. Foreign assistance accounted for 90% of investment from 1998–2001. In 2005 the GDP growth rate was estimated at 5.5%.

²⁰INCOME

The US Central Intelligence Agency (CIA) reports that in 2005 Mauritania's gross domestic product (GDP) was estimated at \$6.2 billion. The CIA defines GDP as the value of all final goods and services produced within a nation in a given year and computed on the basis of purchasing power parity (PPP) rather than value as measured on the basis of the rate of exchange based on current dollars. The per capita GDP was estimated at \$2,000. The annual growth rate of GDP was estimated at 5.5%. The average inflation rate in 2003 was 7%. It was estimated that agriculture accounted for 25% of GDP, industry 29%, and services 46%.

According to the World Bank, in 2003 remittances from citizens working abroad totaled \$2 million or about \$1 per capita and accounted for approximately 0.2% of GDP. Foreign aid receipts amounted to \$243 million or about \$85 per capita and accounted for approximately 20.9% of the gross national income (GNI).

The World Bank reports that in 2003 household consumption in Mauritania totaled \$852 million or about \$299 per capita based on a GDP of \$1.2 billion, measured in current dollars rather than PPP. Household consumption includes expenditures of individuals, households, and nongovernmental organizations on goods and services, excluding purchases of dwellings. It was estimated that for the period 1990 to 2003 household consumption grew at an average annual rate of 4.1%. It was estimated that in 2004 about 40% of the population had incomes below the poverty line.

²¹LABOR

The estimated labor force in Mauritania numbered 786,000 in 2001. In that year it was estimated that agriculture provided work for 50% of the labor force, with services accounting for 40% and 10% by industry. In 2004, the estimated unemployment rate was 20%

Trade unions are grouped into three federations, of which the oldest is the Union of Mauritanian Workers (Union des Travailleurs de Mauritanie), which is affiliated with the ICFTU. The newer ones are the General Confederation of Mauritanian Workers, formed in 1994, and the Free Confederation of Mauritanian Workers. Approximately 90% of the formal segment of the economy is unionized. The right to strike is guaranteed by law. Collective bargaining is also permitted.

Children under the age of 14 are prohibited by law from engaging in nonagricultural work. In practice this regulation is not enforced. The guaranteed minimum workweek for most nonagricultural laborers is 40 hours with guaranteed overtime pay. However, domestic employees may work for up to 56 hours per week. The minimum wage was \$38.71 per month in 2002 for adult workers. There are minimum occupational health and safety standards, but they are inadequately enforced due to a lack of government funding.

²²AGRICULTURE

Settled agriculture is restricted to the strip of land along the Senegal River and to oases in the north; only 0.2% of Mauritania's total land area is classified as arable. In general, landholdings are small. Overall agricultural development has been hampered not only by unfavorable physical conditions but also by a complicated land-tenure system (modified in 1984) that traditionally rested on slavery, inadequate transportation, and the low priority placed on agriculture by most government developmental plans. The country's traditional dependence on food imports has been heightened by drought. Agriculture's share of GDP has been steadily falling; in 2003 it stood at 19%, down from 29% in 1987.

Corn and sorghum production reached 6,000 and 68,000 tons, respectively, in 2004. Other crop production in 2004 included paddy rice, 77,000 tons; and millet, 400 tons. Date production was 24,000 tons in 2004.

The Mauritanian government is encouraging agricultural development of the Senegal River valley. The OMVS began in 1981 to build a dam at Manantali, in Mali, for purposes of river transport, irrigation, and hydroelectric power. In conjunction with this OMVS project, Mauritania initiated an irrigation and development scheme in 1975 for the Gorgol River valley, involving construction of a dam; the scheme would increase arable land by over 3,600 hectares (9,000 acres). This project was to be followed by other dams that together would add 30,000 hectares (74,100 acres) for food production. Another OMVS project, begun in 1981, was designed to block salt water from entering the fertile Senegal River delta. From 1989 to 1991, a series of measures aimed at stimulation and rationalization of agricultural production were initiated, including producer price increases, marketing and distribution liberalization, and streamlining of government-owned agricultural organizations.

²³ANIMAL HUSBANDRY

Animal husbandry, a major activity in the traditional economy, grew rapidly during the 1960s because of a successful animal health campaign and, prior to 1968, favorable weather conditions. Indeed, cattle herds grew well beyond the number that could be supported by the natural vegetation. Thus, the land was already vulnerable when the drought years of 1968–74 reduced the cattle population from 2.6 million head in 1970 to 1.6 million in 1973. There were only 1.6 million head in 2005, while sheep and goats numbered 14.5 million and camels 1.3 million.

The Moors tend to regard their cattle as symbols of wealth and prestige; this attitude discourages the herders from selling or slaughtering the animals. Total meat production in 2005 was estimated at 89,349 tons, with mutton accounting for 28% and beef for 26%. Reported figures are incomplete, however, since animal smuggling is common and much trade is unrecorded.

²⁴FISHING

With a potential catch of 600,000 tons, fishing employs 1.2% of the labor force and contributes about 5% to GDP. It is estimated that more than \$1 billion worth of fish is netted each year within the 320-km (200-mi) exclusive economic zone, but little of this sum benefits the treasury because the government lacks means of control and enforcement.

Since 1980, any foreigners wishing to fish in Mauritanian waters have been required by law to form a joint venture in which Mauritanian citizens or the government holds at least 51% of the capital. All of the catch must be landed in Mauritania for process and export, and each joint venture must establish an onshore processing facility. By 1987, over a dozen fishing companies had been established in Nouadhibou, including public and private interests from Algeria, France, Iraq, the Republic of Korea, Kuwait, Libya, Nigeria, Romania, Spain, and the former USSR. In May 1987, Mauritania signed a three-year fishing agreement with the EC, allowing all EC members to fish in Mauritanian waters; in return, Mauritania received approximately \$23 million. Since the mid-1980s, however, depletion of the stocks has made Mauritanian fishing increasingly uneconomical. Mauritania's boats have been in poor condition. In spite of the ship repair service in Nouadhibou, which opened in 1989, only about 50% of the fleet was up and running in 1992.

Traditional fishing is carried out along the Senegal River and traditional sea fishing at Nouakchott and Nouadhibou. The national catch was estimated at 80,000 tons in 2003. Principal species caught included octopus, sardine, squid, and hake. Exports of fish products were valued at \$103.4 million in 2003.

²⁵FORESTRY

Sizable tree stands found in the southern regions are not fully exploited. The principal forest product is gum arabic, which is extracted from wild acacia trees that grow in the south. Until 1972, private traders collected and exported the gum; since 1972, it has officially been a monopoly of the state trading company, Société Nationale d'Importation et d'Exportation (SONIMEX). Nevertheless, much gum continues to be smuggled across the borders, par-

ticularly to Senegal. Roundwood removals were estimated at 1.6 million cu m (56 million cu ft) in 2004, 99% for fuel.

²⁶MINING

Iron ore mining and processing accounted for more than 44% of Mauritania's export earnings in 2003, which totaled \$388 million. Iron ore output (metal content) was estimated at 6.9 million metric tons in 2003. Iron ore production by gross weight that same year totaled 10.6 million metric tons.

Gypsum output, from some of the greatest reserves in the world, was estimated at 100,000 metric tons in 2003. In 2003, Mauritania also produced cement, salt, crude steel, sand and gravel, and stone. Mauritania was rich in copper; in the 1980s, the mine at Akjoujt was estimated to contain 100 million tons of ore averaging 2.25% copper, with trace amounts of gold. In 1996, gold recovery from tailings at the mine was discontinued because the stockpile was depleted. The nearby Guelb Moghrein Project, which contained resources of 23.7 million tons (144 grams per ton of cobalt, 1.88% copper, and 1.41 grams per ton of gold), continued to be delayed, because of low gold and copper prices, and problems at the pilot plant. Phosphate deposits, and reserves of platinum, palladium, and nickel, have been identified, and prospecting continued for petroleum, tungsten, and uranium. Mineral exploration efforts were focused on diamond (on the Archean Reguibat craton), gold (in the Inchiri region), oil (offshore), and continued evaluation of copper-gold, kaolin, and peat deposits.

²⁷ENERGY AND POWER

Mauritania, as of 1 January 2005, had no proven reserves of crude oil, natural gas, coal, or petroleum refining capacity. But this may change in 2006. Mauritania's Chinguetti oilfield, discovered in 2001, is estimated to have reserves of 100 million barrels. In addition, the country has a number of other offshore gas and oil fields that are seen as promising.

In 2002, Mauritania imported and consumed an average of 22,750 barrels per day of refined oil products. There was no recorded demand for coal or natural gas in that same year.

Electric power is the country's primary energy source. In 2002, installed generating capacity was 115,000 kW, of which 56.5% of capacity was dedicated to hydropower, and the rest to conventional thermal sources. In 2002, electric output totaled 174 million kWh, of which almost 85% was generated by conventional thermal plants, with hydroelectric facilities accounting for the remainder. Consumption of electricity in 2002 came to 162 million kWh.

²⁸INDUSTRY

Fish processing, the principal industrial activity, is carried out in Nouadhibou. By far the largest fish processor is Mauritanian Fish Industries (IMAPEC), a Spanish company in which the Mauritanian government acquired a 51% share in 1980. IMAPEC has facilities for salting, drying, canning, and freezing fish, and for producing fish flour; virtually all of its output is exported. Overfishing is a problem, however, as is mismanagement of the fishing sector and the lack of an effective governmental fisheries policy. The government is modernizing the fisheries sector, through port extension and the development of warehouses. Other small industries

include chemical and plastic plants, food and beverages, metal products, building materials, and cookie factories.

The first desalination plant in Africa was completed at Nouak-chott in January 1969, with a capacity of 3,000 cu m (106,000 cu ft) a day. A rolling mill at Nouadhibou, built in 1977, produced small quantities of iron rods and steel. A petroleum refinery in Nouadhibou, with an annual capacity of 1 million tons, opened in 1982, shut down in 1983, and resumed operation in 1987 with help from Algeria. Algeria also helped revitalize a sugar refining plant. Similarly, Kuwaiti and Jordanian interests reopened the steel mill after a shutdown. Each of these operations represents a drain on state revenues, and the government has shifted policy toward the promotion of less ambitious industrial development.

The government has signed exploration contracts with the Canadian Rex Diamond Mining Corporation, the American BHP Minerals and Bab-Co, the French La Source, and the Australian Ashton West Africa Property Limited in order to find gold, oil, phosphate, aluminum, and copper in Mauritania. Mauritania as of 2006 had an estimated one billion barrels of proven oil reserves. A national oil company, GPC, was created in 2004. Mauritania is one of four countries in West Africa with an operating oil refinery.

²⁹SCIENCE AND TECHNOLOGY

A research institute for mining and geology, founded in 1968, is at Nouakchott. The Economic Community of West Africa has an institute in Nouadhibou-Cansado conducting research in the fisheries industry. The Higher Scientific Institute, founded in 1986 at Nouakchott, has departments of mathematics, physics, chemistry, biology, geology, computer studies, natural resources, and ecology. In 1987–97, science and engineering students accounted for 41% of college and university enrollments.

³⁰DOMESTIC TRADE

Most trade is done at or near the "Friendship Port" of Nouakchott. The seaport of Nouadhibou is a main center for fishing operations. Most consumer goods are sold through small shops or boutiques, although some medium-sized supermarkets are becoming more common. There are a number of small and medium-sized family-owned retail and wholesale firms. Private exchange offices were created in 1994 and 1995. A new investment code put into place in 2001 is expected to attract foreign investment. Arabic is the official language, but French is the business language. Normal business and banking hours are from 7:30 AM to 3 PM, Sunday through Thursday, though it is somewhat common for businesses to open a little later in the morning than scheduled.

³¹FOREIGN TRADE

Iron ore and fish products are the primary exports (98% of export revenue in 2005). The leading imports are foodstuffs, consumer goods, petroleum products, and capital goods. In 2004, Mauritania's principal export partners were: Japan (13.1%), France (11%), Spain (9.7%), Germany (9.7%), Italy (9.6%), Belgium (7.5%), China (6.1%), Russia (4.6%), and Côte d'Ivoire (4.1%). Principal import partners that year were: France (14.1%), the United States

Principal Trading Partners - Mauritania (2001)

(In millions of US dollars)

(...) data not available or not significant.

Country	Exports	Imports	Balance
World	347.9	373.5	-25.6
France-Monaco	67.0	106.2	-39.2
Italy-San Marino-Holy See	61.0	29.1	31.9
Spain	53.8	16.4	37.4
Belgium	42.4	29.3	13.1
Japan	31.1	8.7	22.4
Areas nes	27.8	125.3	-97.5
Germany	25.5	23.0	2.5
Nigeria	15.8		15.8
Russia	12.2		12.2
United Kingdom	7.2		7.2

SOURCE: 2003 International Trade Statistics Yearbook, New York: United Nations, 2004.

(In millions of US dollars)		
Current Account		77.2
Balance on goods	40.0	
Imports	-318.7	
Exports	358.6	
Balance on services	-118.5	
Balance on income	-31.5	
Current transfers	187.5	
Capital Account		
Financial Account		-25.
Direct investment abroad		
Direct investment in Mauritania	0.1	
Portfolio investment assets		
Portfolio investment liabilities	-0.4	
Financial derivatives		
Other investment assets	190.1	
Other investment liabilities	-215.7	
Net Errors and Omissions		-8.
Reserves and Related Items		-43.
() data not available or not significa	int.	

(7.6%), China (6.4%), Spain (5.8%), the United Kingdom (4.6%), Germany (4.3%), and Belgium (4.2%).

³²BALANCE OF PAYMENTS

An external debt of \$2.6 billion in 1998 resulted in debt servicing that rose 38.5% from 1997 to 1998, causing a leap in the balance of payments deficit. External trade increased in the late 1990s, due to the creation of private exchange offices and the liberalization of exchange systems. Foreign investment began to resume as well. The country's outstanding foreign debt in 2000 was estimated at 220% of GDP, but due to debt cancellation and rescheduling, debt service payment problems were somewhat alleviated. Mauritania's external debt had declined to \$1.6 billion by 2000. In the same year, Mauritania qualified for \$1.1 billion in debt service relief from the IMF/World Bank Heavily Indebted Poor Countries

(HIPC) initiative, and in 2001 it received strong support from donor and lending countries. In 2002, Mauritania received \$305.7 million in economic aid from donor countries. In 2003, the IMF approved a three-year \$8.8 million loan to the country. In 2005, exports were valued at an estimated \$784 million, and imports at \$1.124 billion.

³³BANKING AND SECURITIES

At independence, Mauritania became a member of the West African Monetary Union (Union Monétaire Ouest Africaine—UMOA), but withdrew in 1973 to demonstrate its independent economic identity. When it withdrew, the government also relinquished membership in the African Financial Community (Communauté Financière Africaine—CFA), whose currency—the CFA franc—was freely convertible to French francs. Mauritania then created its own currency, the ouguiya, and a national bank, the Central Bank of Mauritania (Banque Centrale de Mauritanie), which was established in 1973.

After privatization in 1989, banks in Mauritania included Banque Arbe Libyene-Mauritanienne pour le Commerce Extérieur et le Développement (BALM). BALM, founded in 1990, was 51% owned by Libyans and 49% owned by the state. Other banks included Banque Al-Baraka Mauritanie Islamique (BAMIS), Banque Mauritanie pour le Commerce Internationale (BMCI), and Banque Nationale de Mauritania (BNM). BAMIS, established in 1990, was 50% Saudi owned and 10% BCM owned. BMCI, founded in 1990, was 10% BCM owned, and 90% of the bank was held by private interests. BNM, established in 1988, was 50% state owned.

In 2001, there were seven commercial banks, among them BAMIS, BMCI, BNM, Generale de Banque de Mauritanie (GBM), and the World Bank Representative in Mauritania. There are also three credit agencies and four insurance companies. The Saudi Al-Baraka firm owned 85% of BAMIS and the Belgium Belgolaise bank was the second-largest shareholder in commercial banks. There was also one bank specializing in housing construction and three credit agencies (Credit Maritime, Credit Agricole, and Mauritanie Leasing).

A significant drawback for the Mauritanian economy, partly due to the small number and low income of the population, was a dearth of domestic capital. The poor reputation of the domestic banking system, notwithstanding its recent overhaul, discouraged local savings. In 1997, the government encouraged the creation of popular saving agencies to revitalize the financial sector; and in 1998, the government introduced incentives to encourage fish exporters to keep their assets in the country. The International Monetary Fund reports that in 2001, currency and demand deposits—an aggregate commonly known as M1—were equal to \$108.6 million. In that same year, M2—an aggregate equal to M1 plus savings deposits, small time deposits, and money market mutual funds—was \$151.4 million.

³⁴INSURANCE

Insurance was handled by 13 foreign companies until July 1974 when the Mauritanian government assumed full control of insurance and reinsurance. All insurance business was controlled by

the Mauritanian Insurance and Reinsurance Co. There were two insurance companies in 1999.

35 PUBLIC FINANCE

Mauritania's budget is habitually in deficit. Mismanagement of public enterprises and an abundance of public sector employees led to large deficits in the early 1980s. In 1985, the government began an IMF-sponsored adjustment program to stabilize the economy and diminish the role of the public sector. The overall fiscal cash deficit (excluding debt forgiveness) fell from 12% GDP in 1985 to 5.4% in 1989. From 1989 to 1992, however, due to the Persian Gulf Crisis and turmoil with Senegal, the adjustment effort was set back. In 1994, the government instituted fiscal reform designed to broaden the tax base and reduce exemptions. Goals in 1999 included increasing public revenues, decreasing spending, and increasing the performance of public companies. Privatization continued through the 1990s, and state-owned companies accounted for approximately 20% of GDP at the end of 1997.

The US Central Intelligence Agency (CIA) estimated that in 2002 Mauritania's central government took in revenues of approximately \$421 million and had expenditures of \$378 million. Revenues minus expenditures totaled approximately \$43 million. Total external debt was \$2.5 billion.

³⁶TAXATION

Mauritania has a corporate income tax rate of 20%, with a 4% minimum rate on turnover. Capital gains are taxed at the corporate rate. However the tax may be deferred if the gains are used to acquire new fixed assets in the country in the following three fiscal years. Dividends are subject to a 10% withholding tax, which can be deducted if the recipient of the dividends is subject to corporate income tax. The major indirect taxes are import duties, a turnover tax on exports and mining companies, a value-added tax (VAT), excise levies on petroleum, tobacco, a service tax, and a tax on vehicles. As of 2005, the standard VAT rate was set at 14%. Wages and salaries are also subject to an income tax.

³⁷CUSTOMS AND DUTIES

Along with other members of the West African Economic Community (CEAO), Mauritania imposes a revenue duty (*droit fiscal*) and a customs duty (*droit de douane d'entrée*) on most imported goods. The average tax rate for imports was 43% in 1999. Customs duties ranged from a minimum of 9% to a maximum of 27% for essential goods or nonluxury goods. Imports are also subject to the 14% VAT. Exports were not restricted, although both imports and exports require a license. The government planned to reduce taxes on imports to an average of 25%, and was considering the creation of free trade zones.

Since 1970, Mauritania has had a trade agreement with Senegal, allowing primary products to be traded between the two countries duty-free. Mauritania is also a member of ECOWAS.

³⁸FOREIGN INVESTMENT

With the nationalization of the mining sector in 1974, private foreign investment dropped drastically. Extension of government control over imports and domestic trade further curtailed the activity of foreign capital, as did ethnic clashes in 1989–91. In 1993, the government started to privatize parastatals, and by 1999, only

17% of GDP was accounted for by state-owned companies; 20% of Mauritanian companies were state-owned, including the telephone and postal services, utilities, transportation, radio and television, and mining production.

An investment code, approved in 1979, provided for tax holidays of up to 12 years on exports, imports of raw materials, and reinvested profits. The 1989 Investment Code guaranteed equal and free movement of capital in and out of Mauritania, in all sectors. It also provided incentives to new enterprises like a temporary tax reduction. Amendments have been made to the code to require hiring of Mauritanians. Tax preferences are offered for using local materials and investing in priority sectors, like agriculture, minerals, and fish processing.

Foreign investment has been small since the ethnic violence of 1989 to 1991. However, in 1999 the government introduced new initiatives to attract foreign investment. From 1997 to 1999, the average annual inflow of foreign direct investment (FDI) was negligible, ranging from \$100,000 to \$900,000. In 2000, inflows increased to \$9.2 million and then, in 2001, to \$30 million. Foreign private investors include Mobil Oil of the United States, NAFTAL of Algeria, and Elf Aquitaine of France, in the petroleum sector; MINPROC, IFC of Australia in the gold sector; and CNF of China, the Al-Baraka Group of Saudi Arabia, and IFAFOOD of France, in the fishing sector.

Foreign investment climbed from 2001–04, particularly in the petroleum, mining, and telecommunications sectors, as well as tourism (especially hotels). In 2003 the government introduced a new investment code, designed to encourage foreign investment as well as local entrepreneurs.

³⁹ECONOMIC DEVELOPMENT

Until the export earning capacity of Mauritania improves, its economy will remain fragile. External deficit management dominates the public investment horizon. In 1999, Mauritania obtained financing from the IDA, AFESD, and World Bank, for its economic and social development projects. The IDA funded a mining sector capacity building project, with \$500,000 cofinancing from the government. The AFESD gave an \$11.6 million loan to upgrade and develop small dams. The World Bank approved a \$15 million loan to support access to the country's mining sector.

In 2000, Mauritania was approved for \$1.1 billion in debt service relief under the International Monetary Fund (IMF)/World Bank Heavily Indebted Poor Countries (HIPC) initiative. That year, the country withdrew its membership in the Economic Community of West African States (ECOWAS), and increased commercial ties with Morocco and Tunisia (members of the Arab Maghreb Union), particularly in telecommunications. In 2003, the IMF approved an \$8.8 million three-year Poverty Reduction and Growth Facility (PRGF) Arrangement, to support the government's economic reform policies geared to reduce poverty. The IMF stressed the need for banking and exchange rate reform, and improved governance.

As of 2006, the development of Mauritania's one billion barrels of proved petroleum reserves held promise for the economy. The government emphasized the reduction of poverty, improvement of health and education, and privatization of the economy as policy priorities.

⁴⁰SOCIAL DEVELOPMENT

The National Social Security Fund administers family allowances, industrial accident benefits, insurance against occupational diseases, and old age pensions. Pensions are paid for by 1% contributions from employees and 2% contributions from employers. Employed women are entitled to a cash maternity benefit and payable up to 14 weeks. Workers and their families who are covered under the labor code are entitled to medical benefits. There is also a family allowance and a birth grant.

Opportunities for Mauritanian women are severely limited by social and cultural factors. Although they have the right to vote, women face considerable legal discrimination. According to Shariah law, the testimony in court of two women equals that of one man. The law mandates equal pay for equal work, and in the public sector, this law is respected and applied. Most young girls undergo female genital mutilation by the age of six months, although the incidence is decreasing among the urban population. Education is not compulsory and dire financial circumstances force many children to work. Laws prohibiting child labor are rarely enforced.

Slavery was abolished many times in Mauritania, the most recent law having been passed in 1980. Despite this, as of 2004 there are still slaves in the rural areas where a barter economy thrives. Some human rights abuses are reported including the use of excessive force to disperse demonstrators and inadequate prison conditions.

⁴¹HEALTH

Mauritania's public health system consists of administrative units and health facilities organized in pyramid style. Total health care expenditure was estimated at 4.8% of GDP. In 2004, there were an estimated 14 physicians, 62 nurses, 2 dentists, 4 pharmacists, and 10 midwives per 100,000 people. In the mid-1990s, there were approximately 300 basic health units at the village level, about 130 health posts, and some 50 health centers. The health system is mostly public, but liberalization of private practice in the past several years has led to marked increase in the number of practitioners in the private sector. Mauritania's only major hospital is in Nouakchott. Only about 63% of the population had access to health care services. Private participation in the pharmaceutical sector has increased since 1987. Public facilities receive stocks from the Ministry of Health and Social Affairs. Drugs are distributed to patients at public facilities at no cost, but only 40% of demand can be met. Importation of narcotics is prohibited. Approximately 37% of the population had access to safe drinking water and 33% had adequate sanitation.

The main health problems include malaria, tuberculosis, measles, dysentery, and influenza. Guinea worm remains a major problem. Pregnancy complications are common due to unhygienic conditions and lack of medical care. In nondrought years, the staple diet of milk and millet is nutritionally adequate, if somewhat deficient in vitamin C. Immunization rates for children up to one year old were: tuberculosis, 93%; diphtheria, pertussis, and tetanus, 50%; polio, 50%; and measles, 53%. The rates for DPT and measles were, respectively, 40% and 62%. Forty-four percent of children under five were malnourished. The goiter rate was 31 per 100 school-age children.

The average life expectancy is among the lowest in the world—an estimated 52.73 years in 2005. The fertility rate was 5.7 in 2000. Only 3% of married women aged 15–49 were using some form of contraceptive. As of 2002, the crude birth rate and overall mortality rate were estimated at, respectively, 42.54 and 13.34 per 1,000 people. The infant mortality rate was 70.89 per 1,000 live births in 2005. The maternal mortality rate was 550 per 100,000 live births. Twenty-five percent of women underwent female genital mutilation and no specific law has been issued against it.

As of 2004, there were approximately 9,500 people living with HIV/AIDS in the country. The HIV/AIDS prevalence was 0.60 per 100 adults in 2003.

⁴²HOUSING

Construction accounts for a small fraction of GDP. The chief construction company, the Building Society of Mauritania, is hampered by inadequate manpower and capitalization. To encourage housing development, the government introduced new regulations in 1975 to encourage builders and to compel civil servants to purchase their own property and thus relieve the demand for public housing. The phenomenal growth of Nouakchott and the effects of rural migration, impelled by drought, have strained housing resources. In 1998, over 25% of residents in Nouakchott lived in substandard housing, such as tents, huts, or shacks, as did about 35% of Kiffa residents and 44% of Aioun residents.

⁴³EDUCATION

Six years of basic education are compulsory. A three-year lower secondary (college) program offers general education. Following this stage, students may choose to attend a three-year senior secondary school (*lycee*) or a technical school program of three or five years. The *lycee* programs offer specializations in arts and literature; natural sciences; mathematics, physics, and chemistry; or Koran (Quran) and Arabic studies. The academic year runs from October to June.

Primary school enrollment in 2003 was estimated at about 68% of age-eligible students. In 2001, secondary school enrollment was about 14.5% of age-eligible students. It is estimated that about 42.9% of all students complete their primary education. The student-teacher ratio for primary school was at about 42:1 in 2000; the ratio for secondary school was about 26:1.

The National Institute of Higher Islamic Studies was established in Boutilimit in 1961 and the National School of Administration was founded in 1966 at Nouakchott. The University of Nouakchott, founded in 1981, has a faculty of letters and human sciences and a faculty of law and economics. In 2003, about 4% of the tertiary age population were enrolled in some type of higher education program. The adult literacy rate for 2004 was estimated at about 51.2%, with 59.5% for men and 43.4% for women.

As of 2003, public expenditure on education was estimated at 4.1% of GDP, or 16.6% of total government expenditures.

⁴⁴LIBRARIES AND MUSEUMS

The National Library at Nouakchott (10,000 volumes) and the National Archives (3,000) were both founded in 1955. The National Library is the depository for all the country's publications. There is a small library at the University of Nouakchott in the capital, as well as a French cultural center. The National Museum is also lo-

cated in Nouakchott and has archaeology and ethnography collections. There are several Arab libraries in the major towns.

⁴⁵MEDIA

Many of Mauritania's post offices have telephone or telegraph services. There are direct telephone communications from Nouak-chott to Paris. Administrative contact within the country is maintained by radiotelephone. Two earth-satellite stations came into service in 1985–86. In 2003, there were an estimated 14 mainline telephones for every 1,000 people. The same year, there were approximately 128 mobile phones in use for every 1,000 people.

The government operates all national radio and television networks, broadcasting in French, Arabic, and several African languages. In 2001 there were 1 AM and 14 FM radio stations, with 1 television station reported in 2002. Residents with satellite receivers and dish antennas receive television broadcasts from France and other Arab countries. Telecasts are in French and Arabic. In 2003, there were an estimated 148 radios and 44 television sets for every 1,000 people. The same year, there were 10.8 personal computers for every 1,000 people and 4 of every 1,000 people had access to the Internet.

In 2004 there were about 25 privately owned newspapers with a regular publication schedule, usually weekly. A government-operated daily, *Ach Chabb*, is published in French and Arabic. *Horizon*, another government daily, is published in French.

The constitution provides for freedom of speech and the press; however, by law copies of every newspaper must be submitted to the Ministries of Interior and Justice for approval before distribution.

⁴⁶ORGANIZATIONS

The Chamber of Commerce, Industry, Agriculture, and Ranching is in Nouakchott. Youth organizations include the National Union of Students and Pupils of Mauritania and the Association of Scouts and Guides of Mauritania. Several sports associations are active within the country. The Lion's Club has active programs. The International Association of French-Speaking Women has a base in the country. The World Conservation Union has an office within the country. The Red Crescent Society and Caritas are active as well.

⁴⁷TOURISM, TRAVEL, AND RECREATION

Tourists are attracted to Atar, the ancient capital of the Almoravid kingdom, and Chinguetti, with houses and mosques dating back

to the 13th century. Popular sports are rugby, surf fishing, tennis, football (soccer), basketball, and swimming.

There are few facilities for tourists, except in the capital, and travel is difficult outside of Nouakchott. Most visitors need a valid passport and visa; the visa requirement is waived for French and Italian nationals. A certificate of vaccination against yellow fever may be required if traveling from an infected area. Precautions against typhoid are recommended.

In 2005, the US Department of State estimated the daily cost of staying in Nouakchott at \$202.

⁴⁸FAMOUS MAURITANIANS

Abu Bakr ibn Omar (Boubakar), paramount chief of the Lemtouna, defeated Ghana in 1076. His lieutenant and cousin, Yusuf ibn Tashfin, conquered Morocco in 1082 and most of Spain in 1091. The best-known contemporary Mauritanian is Moktar Ould Daddah (1924–2003), president from 1961 until 1978; after being ousted, he was eventually allowed to go to France. Lt. Col. Khouna Ould Haydalla (b.Spanish Sahara, 1940) became prime minister and chief of staff of the armed forces in 1978 and assumed the presidency in 1980. Col. Maaouya Ould Sid Ahmed Taya (b.1941), who had been prime minister (1981–84), was president from 1984 to 2005. Col. Ely Ould Mohamed Vall (c.1950) became the new military leader of Mauritania in 2005.

⁴⁹DEPENDENCIES

Since relinquishing its claim to Western Sahara, Mauritania has no territories or colonies.

⁵⁰BIBLIOGRAPHY

Bales, Kevin. *Disposable People: New Slavery in the Global Economy*. Rev. ed. Berkeley: University of California Press, 2004.

Calderini, Simonetta. *Mauritania*. Santa Barbara, Calif.: Clio Press, 1992.

Cotton, Samuel. Silent Terror: A Journey into Contemporary African Slavery. New York: Harlem Rivers Press, 1998.

Handloff, Robert E. (ed.). *Mauritania, a Country Study*. 2nd ed. Washington, D.C.: Library of Congress, 1990.

Pazzanita, Anthony G. *Historical Dictionary of Mauritania*. 2nd. ed. Lanham, Md.: Scarecrow Press, 1996.


Robinson, David. Paths of Accommodation: Muslim Societies and French Colonial Authorities in Senegal and Mauritania, 1880–1920. Athens, Ohio: Ohio University Press, 2000.

Zeilig, Leo and David Seddon. *A Political and Economic Dictionary of Africa*. Philadelphia: Routledge/Taylor and Francis, 2005.



MAURITIUS

Republic of Mauritius



CAPITAL: Port Louis

FLAG: The national flag consists of four horizontal stripes of red, blue, yellow, and green.

ANTHEM: Glory to Thee, Motherland, O Motherland of Mine.

MONETARY UNIT: The Mauritius rupee (R) is a currency of 100 cents. There are coins of 1, 2, 5, 10, 25, and 50 cents and 1 rupee, and notes of 5, 10, 20, 50, 100, 200, 500, and 1,000 rupees. R1 = \$0.03432 (or \$1 = R29.14) as of 2005

as of 2005.

WEIGHTS AND MEASURES: The metric system is in general use; traditional weights and measures also are

employed.

HOLIDAYS: New Year, 1–2 January; National Day, 12 March; Labor Day, 1 May. Christian, Hindu, and Mus-

lim holidays also are observed.

TIME: 4 PM = noon GMT.

¹LOCATION, SIZE, AND EXTENT

Mauritius is situated in the Indian Ocean, about 900 km (559 mi) E of Madagascar and 2,000 km (1,250 mi) off the nearest point of the African coast. The island of Rodrigues, an integral part of Mauritius, is located about 560 km (350 mi) off its northeastern coast. The two islands of Agalega lie 1,122 km (697 mi) to the n of Mauritius; also to the n is the St. Brandon Group (Cargados Carajos Shoals). Mauritius has a total area of about 2,040 sq km (7788 sq mi), of which the island of Mauritius occupies 1,860 sq km (720 sq mi); the island of Rodrigues, 110 sq km (42.5 sq mi); and the other offshore islands, 71 sq km (27 sq mi). Comparatively, the area occupied by Mauritius is slightly less than 10.5 times the size of Washington, DC. Mauritius extends 61 km (38 mi) N–s and 47 km (29 mi) E–w, and has a coastline of 177 km (110 mi).

The nation also claims Diego Garcia, a British dependency about 1,900 km (1,200 mi) ne, and a French possession, Tromelin Island, about 555 km (345 mi) nw. The OAU has supported Mauritius's claim to Diego Garcia.

The capital city of Mauritius, Port Louis, is located on the island's northwest coast.

²TOPOGRAPHY

Mauritius is mostly of volcanic formation and is almost entirely surrounded by coral reefs. A coastal plain rises sharply to a plateau 275 to 580 m (900–1,900 ft) high. Piton de la Rivière Noire, the highest peak, reaches 828 m (2,717 ft). The longest river is the Grand River South East, which stretches from the center of the country to the central eastern border with a distance of 40 km (29 mi).

³CLIMATE

The subtropical maritime climate is humid, with prevailing southeast winds. The temperature ranges from 18° to 30°C (64–86°F) at sea level, and from 13° to 26°C (55–79°F) at an elevation of 460 m (1,500 ft); the warmest season lasts from October to April, the coolest from June to September. From October to March, southeast trade winds bring heavy rains to the central plateau and windward slopes, which have a yearly average rainfall of over 500 cm (200 in). On the coast, rainfall averages about 100 cm (40 in) annually. Daily showers occur from April to September and occasional tropical cyclones between December and April.

⁴FLORA AND FAUNA

Mauritius originally was covered by dense rain forest, which included heath and mossy forest at higher elevations and coastal palm savanna. Present vegetation consists chiefly of species brought by the settlers. Mauritius is the home of two indigenous snakes, the Boleyria multicarinata and Casarea dussumieri; also indigenous to Mauritius was the now extinct dodo bird, one of many exotic animal species that thrived in isolation from predators, including man. European settlers introduced dogs, cats, rats, monkeys, wild pigs, sambur deer, and mongoose.

⁵ENVIRONMENT

The main environmental problems facing Mauritius are water pollution, soil erosion, and preservation of its wildlife. The sources of water pollution are sewage and agricultural chemicals. The erosion of the soil occurs through deforestation.

The Ministry of Housing, Lands, and the Environment has principal responsibility in environmental matters. As of 2003, about 7.8% of the nation's total land area is protected. According to a

2006 report issued by the International Union for Conservation of Nature and Natural Resources (IUCN), the number of threatened species included 3 types of mammals, 13 species of birds, 5 types of reptiles, 7 species of fish, 27 types of mollusks, 5 species of other invertebrates, and 87 species of plants. Endangered species on the island of Mauritius include the pink pigeon, Round Island boa and keel-scaled boa, green sea turtle, and Mauritius varieties of kestrel, parakeet, and fody. Endangered species on Rodrigues include distinctive varieties of brush warbler, fody, flying fox, and day gecko. Extinct species include the Mauritian duck, the Mauritius blue pigeon, the red rail, Rodrigues little owl, and the giant day gecko.

⁶POPULATION

The population of Mauritius in 2005 was estimated by the United Nations (UN) at 1,243,000, which placed it at number 149 in population among the 193 nations of the world. In 2005, approximately 7% of the population was over 65 years of age, with another 25% of the population under 15 years of age. There were 99 males for every 100 females in the country. According to the UN, the annual population rate of change for 2005–2010 was expected to be 0.9%, a rate the government viewed as satisfactory. The projected population for the year 2025 was 1,426,000. The population density was 609 per sq km (1,578 per sq mi).

The UN estimated that 42% of the population lived in urban areas in 2005, and that urban areas were growing at an annual rate of 1.48%. The capital city, Port Louis, had a population of 143,000 in that year. Other cities and their estimated populations were Beau Bassin/Rose Hill, 106,987; Vacoas/Phoenix, 103,564; Curepipe, 81,600; and Quatre-Bornes.

⁷MIGRATION

A small number of Mauritians emigrate each year, principally to Australia, Europe, and Canada. In 2000 the number of migrants living in Mauritius was 8,000. The net migration rate was an estimated -0.41 per 1,000 population in 2005. The government views the migration levels as satisfactory.

⁸ETHNIC GROUPS

The largest group on Mauritius—about 68% of the population—is Indo-Mauritian, consisting of immigrants from India and their descendants. About 27% of the islanders are Creole (mixed European and African), 3% Sino-Mauritian, and 2% Franco-Mauritian.

⁹LANGUAGES

English and French are the official languages; however, Creole, derived from French, is the most widely spoken (by 80.5% of the population). Bojpoori is the second most common language, spoken by about 12% of the population. Only 3.4% of the population speak French. Only a small minority speak English as a first language. On Rodrigues, virtually the entire population speaks Creole. Hindi, Urdu, and Hakka are also used in some groups.

¹⁰RELIGIONS

According to a 2000 census, Hindus constituted about 50% of the total population. Christians made up about 32%, with a vast majority (about 85% of all Christians) affiliated with the Roman Catholic church. Other Christian denominations include Adventist, Assemblies of God, Christian Tamil, Church of England, Pen-

tecostal, Presbyterian, Evangelical, Jehovah's Witnesses, and the Church of Jesus Christ of Latter-Day Saints. Most Christians live in the southern portion of the country while the north tends to be predominantly Hindu. About 16% of the population were Muslims, with a majority being Sunni. There are a small number of Buddhists.

Throughout the country, there is a strong correlation between religious affiliation and ethnicity. Those of Indian descent are primarily Hindu or Muslim. Those of Chinese descent are often nominally Buddhists, but practicing Catholics, since they often admit their children to Catholic schools. Creoles and Europeans are primarily Catholic.

Though there is no state religion, a parliamentary decree allows that certain religions represented before independence (Roman Catholicism, the Church of England, Presbyterianism, Seventh-Day Adventist, Hinduism and Islam) are entitled to annual payments from the government. Other religions are registered by the Registrar of Associations in order to attain legal, tax-exempt status. Though there has been some social and political tension between the Hindu majority and the Christian, Muslim, and Creole minorities, there are few reports of violence or blatant discrimination. Certain Hindu, Tamil, Christian, and Muslim holidays are recognized as national holidays. The Ministry of Arts and Culture has a responsibility to promote interreligious and intercultural relations within the country.

¹¹TRANSPORTATION

Mauritius had an estimated 2,254 km (1,402 mi) of roads in 2003, of which all were paved, and included 75 km (47 mi) of expressways. As of 2003, there were 39,412 commercial vehicles and 101,436 private passenger cars. In 2005, the country had eight merchant ships in service of 1,000 GRT or more for a combined capacity of 22,946 GRT. In 1999 the Port Louis harbor completed a major expansion and modernization. Also in 2004 there were six airports, only two of which had paved runways as of 2005. Air Mauritius provides about four flights weekly to Rodrigues from the main airport at Plaisance, as well as, over 40 weekly international flights. In early 2001 Air Mauritius concluded an alliance with Delta Airlines. Other major airlines serving Mauritius are Air France, British Airways, Air India, Air Zimbabwe, Lufthansa (Condor), Singapore Airlines and South African Airways. In 2003, about 1.035 million passengers were carried on scheduled domestic and international flights.

¹²HISTORY

Long uninhabited, Mauritius was probably visited by Arab and Malay seamen and later by Portuguese and other European voyagers. However, significant contact did not take place until the Dutch, under Admiral Wybrandt van Warwijck, arrived in 1598. They named the island after their stadtholder, Prince Maurice of Nassau. Settlers arrived in 1638; their settlements were abandoned in 1710, however, and the French took possession in 1715, sending settlers from Réunion in 1721. The island was governed by the French East India Company until 1767, and by the French government for the next 43 years, except for a brief period of independence during the French Revolution. During the Napoleonic wars,

French-held Mauritius became a major threat to British shipping in the Indian Ocean, and Britain occupied it in 1810.

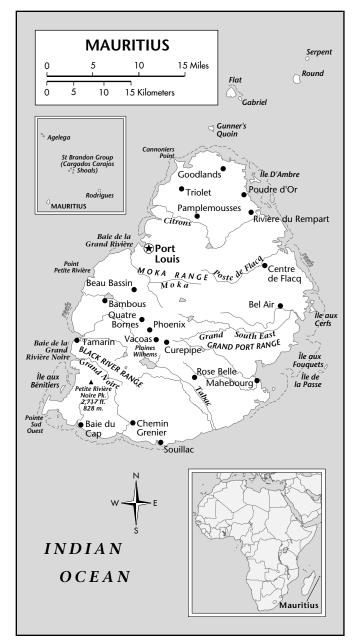
Under British rule, Mauritius became a sugar-producing island. The French community secured major control of the cane fields and sugar refineries; lacking any appreciable British settlement, the island remained French in culture. Abolition of slavery in the British Empire caused an acute labor problem as the former slaves, African in origin, left the sugar fields to go into other occupations. To offset this loss, the United Kingdom, from 1835, allowed the planters to import indentured laborers from India. The system continued until 1907, with 450,000 Indians migrating to Mauritius.

The constitution of 1831 provided for a Council of Government, in which representation was largely by Europeans, although a few Creoles won nomination. The constitution of 1886 provided for a council of 27 members, including 10 elected members. The electorate was limited by property qualifications, which denied the population of Indian descent elective representation until 1926. The constitution of 1947 abolished property qualifications and extended the franchise to both sexes. Since 1948, the Indian population has dominated the elective seats. As a result of a constitutional conference held in London in September 1965, Mauritius was granted full internal self-government.

Mauritius became independent on 12 March 1968 and one month later became a member of the UN. Disturbances at the time of independence between Muslims and Creoles forced declaration of a state of emergency, at which time UK troops from Singapore aided in restoring order. Sir Seewoosagur Ramgoolam, chief minister in the colonial government, became the first prime minister after independence. Ramgoolam's Mauritius Labor Party (MLP) held power alone, or in coalition with others, until June 1982 when an alliance of the Mauritian Militant Movement (MMM) and the Mauritian Socialist Party (PSM) captured all 60 directly elected seats on the island of Mauritius. This coalition, known as the Militant Socialist Movement (MSM) formed a government. MMM leader Aneerood Jugnauth became prime minister. In March 1983, however, 11 of the 19 ministers resigned, all MMM members, and new elections were called. The voting, in August of that year, produced a clear mandate for a new coalition forged by Jugnauth. The MMM-dominated coalition won another clear-cut victory in August 1987 Legislative Assembly elections.

Jugnauth's coalition received a mandate again in the September 1991 general elections, winning 59 of 62 directly elected seats. As promised, the MSM/MMM alliance amended the constitution, making Mauritius a republic within the Commonwealth. Since 12 March 1992, Queen Elizabeth II has been replaced by a Mauritian chief of state.

In 1993, there was trouble in the coalition when a prominent minister in the MMM met officials of the Social Democrats (PMSD). The minister was fired by Jugnauth, but the other MMM members stayed in the coalition. At times, it appeared that the ruling coalition would fray, but they managed to negotiate terms of conciliation and stood united for the 20 December 1995 elections when they took 65% of the vote, or 60 of 62 elected seats. Dr. Navinchandra Ramgoolam became prime minister. Cassam Uteem and Angidi Veeriah Chettiar were later elected president and vice president.



LOCATION: 19°50′ to 20°5′ s; 57°18′ to 57°48′ E. TERRITORIAL SEA LIMIT: 12 miles.

Trouble in the coalition resurfaced in June 1997 when Ramgoolam fired MMM's leader, Paul Bérenger, who was vice-premier and minister of Foreign Affairs. Seven cabinet ministers belonging to MMM resigned in protest and, together with other elected MMM candidates, joined the parliamentary opposition group. This precipitated a second cabinet reshuffle since Ramgoolam took power in 1995. This left the labor party in power with only small parties aligned with it. Bérenger's place was now occupied by the vice president of the Labor Party, Kailash Purryag.

This unbalanced configuration provoked fears of a repeat of the ethnic clashes that had rocked Mauritius in 1968; however, ethnic violence did not materialize. After three days of rioting in the capital (Port Louis) and other parts of the country in February 1999, the country gradually returned to normal. Clashes between

Rastafarians and police were triggered by the death in police custody of a popular reggae singer, Kaya. Three protesters were killed, a policeman died of heart failure, and over 100 were wounded in the clashes.

Although the country had suffered corruption scandals under the previous administration of Prime Minister Navin Ramgoolam, Mauritius has largely avoided the corruption scourge characterizing much of Africa. After winning the September 2000 elections, the coalition government under Jugnauth and Bérenger stated that its priorities were to boost local and foreign investor confidence, and to re-launch the economy.

Mauritius is one of a few sub-Saharan African countries to attain the rank of middle-income status and rule by constitutional process—the country has had only three prime ministers since independence. In February 2002, two presidents—in their mostly ceremonial role—resigned in the space of a week objecting to antiterror legislation prompted by the 11 September attacks on the World Trade Center. An interim president, Supreme Court Chief Justice Arianga Pillay, signed the bill into law, which was twice passed by the parliament owing to strong support from Prime Minister Anerood Jugnauth. The constitution requires the president either to sign the bill into law or leave office.

A ruling by the WTO following complaints of unfair trade practices lodged by Australia, Thailand, and Brazil caused Mauritius to lose its preferential access to US and European markets during 2005–07. Mauritius has enjoyed duty-free entry and trade quotas for its top two exports of sugar and textiles into the European and American markets since the 1970s. Under the Sugar Protocol, Mauritius enjoyed an annual fixed quota of over 500,000 metric tons at prices just under two-thirds of the world market price. Textiles were guaranteed duty-free entry into European Markets under the Lomé Convention with the EU, and a series of Multi-Fibre Agreements (MTA) renewed in 1977 and three other times since (the first MTA came to an end in 2005) restricted imports of low-cost textiles into Mauritius. This preferential access had attracted many investors into Mauritius.

Proposals by the EU reduced sugar prices in the EU by 37.5% during 2005–07. Removal of special trade status also exposes Mauritius to stiff competition from low-cost textile producers, notably China. The impending change in trade status resulted in tens of thousands of jobs lost in 2003/04 and more expected to follow in the export-processing zone (EPZ). With the comparative advantage about to evaporate, many investors were relocating to other low-cost countries. As one of the measures to revive the economy, Pravind Jugnauth, deputy prime minister and minister of finance and economic development, announced in April 2005 that Mauritius would become a duty-free island within four years, in order to attract tourists and trade and give Mauritians easier access to quality products at affordable prices. Still, economic woes precipitated by loss of preferential trade status, in particular growing unemployment, had political implications.

Analysts believe growing unemployment and a worsening economy helped to narrowly squeeze the opposition MLP-led Alliance Sociale into power in parliamentary elections that were held 3 July 2005. This alliance included five other parties: the Mauritian Party of Xavier-Luc Duval (Parti Mauricien Xavier-Luc Duval, PMXD), PMSD, The Greens (Les Verts), the Republican Movement (Mouvement Républicai, MR) and the Mauritian Militant Socialist

Movement (Mouvement Militant Socialist Mauricien, MMSM). It beat the outgoing coalition composed of MSM and MMM. The Alliance Sociale coalition won 48.8% of the vote and 38 of the 62 elected seats compared to 42.6% of the vote and 22 seats won by the MSM/MMM/PMSD coalition. The turnout was 81.5%. Navinchandra Ramgoolam, the MLP leader, replaced Bérenger as the prime minister and formed a new government.

¹³GOVERNMENT

The Mauritian government is parliamentary, with executive power vested under the constitution in a ceremonial president and an executive prime minister, who is leader of the majority party in parliament. The president and vice president are elected by the National Assembly, to serve five-year terms. The prime minister heads a Council of Ministers, which is responsible to a unicameral Legislative Assembly. Of its maximum 70 members, 62 are elected by universal suffrage (age 18), and as many as 8 "best losers" are chosen from runners-up by the Electoral Supervisory Commission by a formula designed to give at least minimal representation to all ethnic groups and underrepresented parties.

In elections held 25 February 2002, Karl Offmann was elected president and Raouf Bundhun vice president. Parliamentary elections were held 11 September 2000. In September 2003 the two-time premier, Sir Anerood Jugnauth, kept his coalition and campaign promise to hand over the premiership in mid-term to the MMM leader, and stepped down, and his deputy, Paul Raymond Bérenger, became prime minister. On 7 October 2003 Sir Anerood Jugnauth was sworn in as president of the republic, after Karl Offmann stepped down a year-and-a-half after assuming power. Raouf Bundhun remained vice president. Presidential elections are scheduled for 2007. Bérenger, the first Catholic, Franco-Mauritian head of government, did not stay in power for long either. Parliamentary elections held on 3 July 2005 returned Navin Chandra Ramgoolam to office as prime minister.

¹⁴POLITICAL PARTIES

The Mauritius Labor Party (MLP), headed by Prime Minister Sir Seewoosagur Ramgoolam, received support during 35 continuous years in office (1947–82) from the Hindu and Creole communities and some Muslims; often sharing power in those years was the Muslim Committee of Action (MCA). The Mauritian Social Democratic Party (Parti Mauricien Social-Démocratique, PMSD) has long represented the Franco-Mauritian and Creole landowning class.

A new political party, the Mauritian Militant Movement (MMM), was formed in 1970. Its leaders were imprisoned in 1971 after the MMM called for a general strike to protest legislation banning strikes in industries controlled by MMM affiliates. The party leadership was later freed, and in the 1976 elections the MMM won more seats than the MLP, although not enough to achieve power. In the 1982 elections, the MMM captured 42 seats in parliament and joined the Mauritian Socialist Party (Parti Socialiste Mauricien, PSM) in a ruling coalition under Aneerood Jugnauth; unlike the MMM, which had strong Creole representation, the PSM was primarily Hindu.

Jugnauth's government fell apart in the early months of 1983, in the course of a power struggle within the MMM that led to the prime minister's expulsion from his own party. Jugnauth then

formed the Mauritian Socialist Movement (Mouvement Socialiste Mauricien, MSM), which, in alliance with the MLP, captured 37 of 62 directly elected seats in the August balloting. The MMM won 19 seats, the PMSD 4, and a Rodrigues-based party, the Organisation du Peuple Rodriguais (OPR), 2. In August 1987 elections, the MSM, in alliance with the MLP and PMSD, won 39 of 62 directly elected seats; a three-party coalition including the MMM won 21 seats; and the OPR won 2 seats.

The legislative elections of 15 September 1991 resulted in the MSM/MMM alliance getting 59 seats (53% of the vote) and the MLP/PMSD alliance three seats (38%). By October 1993, however, the MMM had divided into two factions: one remained in the government and the other, headed by former Foreign Minister Paul Bérenger, took opposition seats in parliament.

Legislative elections held in December 1995 saw a newly solidified MMM/MLP coalition win 60 seats (35 for MLP and 25 for MMM) of the 62 elected seats. The Rodrigues Movement had two seats; two seats were given to the OPR; one to the Gaetan Duval Party; and one to Hizbullah. The MMM/MLP coalition fell apart in June 1997 with the firing of Bérenger from the vice-premiership, leaving the MLP in power with small parties aligned with it.

Following the reconfiguration of an opposition alliance comprising Anerood Jugnauth's Militant Socialist Movement and Paul Bérenger's Mauritian Militant Movement, the coalition successfully swept the 11 September 2000 elections, winning 52.3% of the vote, and holding the MLP/PMSD to 36.9%, and the OPR to 10.8%. The breakdown of seats was 54 for the MSM/MMM, 6 for the MLP/PMSD, and 2 for the OPR. Sir Anerood Jugnauth stepped down as he had promised and handed the premiership over to Paul Bérenger on 30 September 2003. Bérenger was to lose it in the 2005 elections.

In parliamentary elections held on 3 July 2005, the opposition Alliance Sociale led by the MLP, and also incorporating the PMXD, PMSD, The Greens, MR and MMSM, narrowly won the elections, garnering 48.8% of the vote and winning 38 of the 62 contested seats. The Alliance Social ousted Alliance MSM/MMM which won 42.6% of the vote and 22 parliamentary seats. The two remaining seats for Rodrigues were won by OPR, which took only 0.8% of the vote. According to the constitution, President Anerood Jugnauth allocated an additional eight seats to ethnic groups, bringing total representation to 42 Alliance Sociale, 24 MSM/MMM, and 4 OPR.

¹⁵LOCAL GOVERNMENT

There are nine administrative districts and three dependencies, of which the Island of Rodrigues is one. The other dependencies are Agalega Islands and Carajos Shoals. The lowest level of local government is the village council, composed of elected as well as nominated members; above the village councils are three district councils. Commissions govern the major towns. There are also three dependencies.

Municipal council elections were held on 2 October 2005 followed by village council elections on 11 December 2005. The Alliance Sociale won all the wards in all the five municipalities, except in one of the four wards of the Town of Beau Bassin-Rose Hill, where Alliance MSM/MMM won three of the seven council positions.

¹⁶JUDICIAL SYSTEM

The statutes are based mainly on old French codes and on more recent laws with English precedents. The Supreme Court has a chief justice and six other judges who also serve on the Court of Criminal Appeal, the Court of Civil Appeal, the Intermediate Court, the Industrial Court, and 10 district courts. Final appeal can be made to the UK Privy Council.

The president, in consultation with the prime minister, nominates the chief justice, and then with the advice of the chief justice also appoints the associate judges. The president nominates other judges on the advice of the Judicial and Legal Service Commissions.

The legal system provides fair public trials for criminal defendants. Defendants have the right to counsel, including court-appointed counsel in case of indigency.

Mauritius has had a good record of freedom of the press and rule of law, except for isolated incidents. These include a rough economic period and unrest in the 1970s when the government attempted to impose some restrictions, particularly on newspapers opposed to its policies, and arbitrary arrests became more frequent, but fierce opposition led to the abolition of the laws. There were also local and international concerns over government plans to put in place "sanctions" against private radio stations which had angered the government over coverage of an explosion in the northern city of Grand-Baie in August 2004.

¹⁷ARMED FORCES

All defense and security duties are carried out by a 2,000 personnel paramilitary police force. The forces within this structure were an estimated 500-member Coast Guard and an estimated 1,500-member Special Mobile Force. There was also an air wing with two utility helicopters. The defense budget for 2005 was \$21.4 million.

¹⁸INTERNATIONAL COOPERATION

Mauritius joined the United Nations on 24 April 1968 and belongs to ECA and several nonregional specialized agencies, such as the FAO, IAEA, the World Bank, UNESCO, UNIDO, and the WHO. The nation participates in the WTO, the African Development Bank, COMESA, Commonwealth of Nations, G-77, the ACP Group, Alliance of Small Island States (AOSIS), and African Union. In 1984, Mauritius joined Madagascar and Seychelles in establishing the Indian Ocean Commission; the Comoros and France (as the representative of Réunion) joined in 1985. Mauritius also is a member of the Southern Africa Development Community (SADC). The country is part of the Nonaligned Movement.

In environmental cooperation, Mauritius is part of the Basel Convention, the Convention on Biological Diversity, Ramsar, CITES, the Kyoto Protocol, the Montréal Protocol, MARPOL, the Nuclear Test Ban Treaty, and the UN Conventions on the Law of the Sea, Climate Change, and Desertification.

¹⁹ECONOMY

The Mauritius economy, diverse and conservatively managed, is based on export-oriented manufacturing (mainly clothing), sugar, and tourism. Most of production is done by private enterprise, with the government largely limiting its role to providing insti-

tutional facilities and incentives for production. More than 250 garment factories were operating in the Export Processing Zone (EPZ) of Mauritius in 2002, and more than 500 companies operate in the EPZ overall. As of 2005, services accounted for 64% of GDP, industry for 29.9%, and agriculture for 6.1%.

The economy grew at an impressive average rate of 6% in the early 1980s. However, economic growth started to decline in 1988 as the economy experienced some of the problems associated with success, including labor shortages, rising inflation, and capacity constraints. In the early 1990s, the economy showed signs of a modest recovery, with solid real growth and low unemployment. Between 1988 and 1998, the economy was estimated to have grown at an annual rate of approximately 5.3%, which is approximately where it stood in 2001. The GDP growth rate was estimated at 3.8% in 2005.

Important to Mauritius's industrial development is the Export Processing Zone (EPZ) in which imported goods and raw materials are processed for export. EPZ products include textiles and clothing (80%), electrical components, and diamonds. Manufacturing in the EPZ provided nearly 45% of export earnings in 2002. Legislation gives investors in EPZ enterprises tax relief, duty exemption on most imports, unlimited repatriation of capital and profits, and cut-rate electricity. However, some of the country's larger manufacturing industries were moving their labor-intensive production to Madagascar. Preferential access to markets in Europe and the United States has been threatened by WTO regulations that do away with textile, clothes, and sugar quotas.

Sugarcane covers approximately 45% of the island's land area, and 90% of cultivated land. Sugarcane accounts for 25% of export earnings. Adverse weather conditions reduced the importance of sugarcane to the Mauritian economy in the late 1990s, but exports of cane brought in almost 8% of the GDP. To further enhance its competitive advantage, in 1992 the government passed legislation for the creation of a commercial free port in Port Louis. The free port provides warehousing as well as facilities for processing foods and materials for reexport to destinations around the world. The financial services sector of the economy is expanding, as is the tourism sector. Mauritius is increasing its trade with India and South Africa, largely through more than 9,000 offshore entities.

²⁰INCOME

The US Central Intelligence Agency (CIA) reports that in 2005 Mauritius's gross domestic product (GDP) was estimated at \$16.4 billion. The CIA defines GDP as the value of all final goods and services produced within a nation in a given year and computed on the basis of purchasing power parity (PPP) rather than value as measured on the basis of the rate of exchange based on current dollars. The per capita GDP was estimated at \$13,300. The annual growth rate of GDP was estimated at 3.8%. The average inflation rate in 2005 was 5.6%. It was estimated that agriculture accounted for 6.1% of GDP, industry 29.9%, and services 64%.

According to the World Bank, in 2003 remittances from citizens working abroad totaled \$215 million or about \$176 per capita and accounted for approximately 4.1% of GDP.

The World Bank reports that in 2003 household consumption in Mauritius totaled \$3.23 billion or about \$2,644 per capita based on a GDP of \$5.2 billion, measured in current dollars rather than PPP. Household consumption includes expenditures of individ-

uals, households, and nongovernmental organizations on goods and services, excluding purchases of dwellings. It was estimated that for the period 1990 to 2003 household consumption grew at an average annual rate of 4.7%. In 2001 it was estimated that approximately 21% of household consumption was spent on food, 13% on fuel, 3% on health care, and 13% on education. It was estimated that in 2001 about 10% of the population had incomes below the poverty line.

²¹LABOR

Mauritius's labor force in 2005 was estimated at 570,000 workers. As of 2003, about 53.6% were employed in the services sector, 37.1% by industry and 9.4% by agriculture. The estimated unemployment rate in 2005 was 10.5%.

Unions have the legal right to organize, strike, and bargain collectively, and the trade union movement is active. There were over 335 labor unions in 2001, with 111,231 members, representing about 22% of the workforce. Workers are granted the right to strike, but this is severely curtailed by a mandatory cooling-off period and compulsory binding arbitration. Antiunion discrimination is prohibited and an arbitration tribunal handles complaints of such discrimination. Although the law protects collective bargaining, there are not enough safeguards in place to protect employees from discriminatory actions by employers.

The minimum working age is 15, with restrictions for those under age 18. However, child labor and exploitation is still practiced and penalties for infractions are minimal. Minimum wages are set by the government, and cost-of-living allowances are mandatory. The minimum wage ranged from \$3.53 to \$12.30 per week in 2002, but due to a labor shortage and contract negotiations, actual wages are about double this figure. The standard legal workweek is 45 hours.

²²AGRICULTURE

Sugarcane is the major crop. In 2004, 5.28 million tons of cane were produced. Sugarcane occupies 34% of Mauritius's total land area and 68% of its cultivated land. It is an estate economy, with 21 large estates accounting for about 30% of the land cultivated, and 14,822 employees in 2004. Small operations account for 40% of the land cultivated and are grouped into cooperatives. In 2004, processing of sugar accounted for 16% of agricultural exports. Agriculture accounted for 6% of GDP and 19% of exports in 2004. Sugar's importance has diminished in recent years as manufacturing and tourism have grown.

Tea production in Mauritius has been on the decline, disadvantaged by production cost increases, labor shortages, and low world prices. The area under tea cultivation declined from 2,905 hectares (7,178 acres) in 1990 to 674 in 2004. Tobacco production was 357 tons in 2004, and now provides the raw material for most locally produced cigarettes. In recent years, horticultural products have been successfully grown for export, including flowers (mainly anthuriums), tropical fruits, and vegetables.

Other crops and 2004 yields were (in thousands of tons): tea, 8.7; potatoes, 11.2; tomatoes, 14.4; bananas, 12; cucumbers, 6.9; and cabbage, 6.5. Almost any crop can be grown on Mauritius, but the shortage of land means almost all cereals must be imported, including rice, the staple food. Potatoes and other vegetables are grown in the sugar fields between rows of cane.

²³ANIMAL HUSBANDRY

In 2005, Mauritius had 93,000 goats, 28,000 head of cattle, 11,500 pigs, and 9.8 million chickens. That year, 4,000 tons of cow milk, 30,500 tons of meat, and 5,200 tons of hen eggs were produced.

²⁴FISHING

The total catch in 2003 was 11,169 tons, a decline from 21,157 tons in 1993. In 2003, about 16% of the catch consisted of snapper. Exports of fish products were valued at nearly \$75.1 million in 2003.

²⁵FORESTRY

About 8% of the total land area of Mauritius is classified as forest. Roundwood removals were an estimated 13,550 cu m (478,300 cu ft) in 2004, half of it burned as fuel. Sawn wood production was about 3,000 cu m (106,000 cu ft) in 2004.

²⁶MINING

There were few mineral resources in Mauritius. In 2004, Mauritius produced 89,400 metric tons of fertilizers, an estimated 7,700 metric tons of marine salt, and 65,000 metric tons of semi-manufactured steel. Historically, mineral output consisted of the local production and use of basalt construction stone, coral sand, lime from coral, and solar-evaporated sea salt. Concerns have been raised about the impact of coral sand mining on coastal lagoons. Polymetallic nodules occurred on the ocean floor, northeast of Tromelin Island, containing iron, manganese, and cobalt. However, these minerals were abundant on land. The near-term outlook for the exploitation of minerals other than construction materials was negligible.

²⁷ENERGY AND POWER

Mauritius, as of 1 January 2005 had no proven reserves of crude oil, natural gas, coal or petroleum refining capacity. As a result it is totally dependent upon imports to meet its fossil fuel needs.

In 2004, imports and consumption of refined petroleum products averaged 27,000 barrels per day. In 2003 demand for coal came to 320,000 short tons.

As of 1 January 2003, installed electric power generating capacity totaled 0.655 million kW, of which 91.6% of capacity was dedicated to conventional thermal fuel sources in 2002, and the remainder to hydropower. Electric power production totaled 1.94 billion kWh and consumption 1.81 billion kWh. A significant portion of all primary energy consumed comes from bagasse, or sugarcane waste.

²⁸INDUSTRY

Since 1986, Export Processing Zone (EPZ) export earnings have led those of the sugar sector. Investors are primarily from Mauritius itself and Hong Kong. The textile industry was the leading sector in the EPZ, with more than 90% of the EPZ's goods being produced for the United States and Europe; with the change in Mauritius's trade status taking effect in 2005, export earnings were under severe pressure. Other important products include chemicals, electronics, nonelectrical machinery, transportation equipment, precision engineering, skilled crafts, toys, nails, razor blades,

and tires. Industry accounted for 29.9% of GDP in 2005. Mauritius is also emerging as a major business and financial center.

Manufacturing centers on the processing of agricultural products, sugarcane in particular. Of the 20 large sugar-producing estates 17 have their own factory. Normal production varies between 600,000 to 700,000 metric tons, but adverse weather during the late 1990s reduced these figures. Molasses and rum are among the sugar by-products produced in Mauritius. Local tobacco is made into cigarettes, and factories are maintained to process tea. Other small industries produce goods for local consumption, such as beer and soft drinks, shoes, metal products, and paints.

²⁹SCIENCE AND TECHNOLOGY

In 1997, (the latest year for which data is available) there were 201 scientists and engineers and 126 technicians per million people that were engaged in research and development (R&D), R&D expenditures that year totaled \$27.659 million or 0.29% of GDP. Of that amount, government sources accounted for 94.7%, with foreign sources accounting for the remaining 5.3%. High technology exports in 2002 totaled \$29 million, or 2% of the country's manufactured exports.

The Mauritius Institute in Port Louis, founded in 1880, is a research center for the study of local fauna and flora. The Mauritius Sugar Industry Research Institute, founded in 1953, is located at Réduit. The University of Mauritius, founded in 1965 at Réduit, has schools of agriculture, engineering, and science. In 1987–97, science and engineering students accounted for 14% of college and university enrollments. The Regional Sugarcane Training Center for Africa, located in Réduit, is sponsored by the United Nations Development Program. The Port Louis Museum maintains collections of fauna, flora and geology of Mauritius and other islands of the Mascarene region.

³⁰DOMESTIC TRADE

Port Louis is the commercial center and the chief port. A wide variety of goods are distributed through the standard channels of importers, wholesalers, retailers, and supermarkets. Franchising, mainly in restaurants, has become more popular in the past few years. The nation's first McDonald's opened in 2001.

The government maintains price and markup controls on a number of consumer goods, including rice, onions, iron and steel bars, edible oils, certain appliances, pharmaceuticals, sporting goods, timber, and many others. A 1998 Consumer Protection Act extends government pricing controls to several other basic commodities, such as cheese, butter, canned and frozen meats, and sugar. There is a 15% VAT tax.

The Mauritius Freeport, a customs duty-free zone in the port and airport, turned the country into a major regional distribution, transshipment, and marketing center. This zone provides facilities for warehousing, transshipment operations and minor processing, simple assembly, and repackaging.

Business hours are from 9 AM to 4 PM, Monday–Friday, and 9 AM to 12 PM on Saturday. Banks are open from 9:30 AM to 2:30 PM, Monday–Friday, and 9:30 to 11:30 AM on Saturday. Shops operate from 9:30 AM to 5 PM, Monday through Friday, and from 9 AM to 12 PM on Saturday. Most business is conducted in English and French.

Principal Trading Partners - Mauritius (2003)

(In millions of US dollars)

Country	Exports	Imports	Balance
World	1,862.1	2,389.5	-527.4
United Kingdom	574.3	78.0	496.3
France-Monaco	396.3	286.0	110.3
United States	325.3	62.5	262.8
Madagascar	116.9	50.4	66.5
Italy-San Marino-Holy See	68.5	75.6	-7.1
Germany	55.7	77.6	-21.9
Belgium	34.1	33.9	0.2
Netherlands	30.7	24.0	6.7
South Africa	28.2	288.7	-260.5
Spain	23.6	39.8	-16.2

(...) data not available or not significant.

SOURCE: 2003 International Trade Statistics Yearbook, New York: United Nations, 2004.

³¹FOREIGN TRADE

Export revenues from the Export Processing Zone (EPZ) in the early 2000s amounted to 75% of total exports; and over \$1.2 billion in receipts. Over half of Mauritius's exports are comprised of clothes and textiles, while the majority of the remainder belongs to the sugar trade. With the change in trade status and new pricing structures for the EU going into effect, Mauritius's exports were likely to suffer. In 2004, Mauritius's principal export partners were: the United Kingdom (33.1%), France (20.4%), the United States (14.8%), Madagascar (5.1%), and Italy (4.1%). The principal import partners in 2004 were: South Africa (11.3%), China (9.4%), India (9.3%), France (9.2%), Bahrain (5.3%), and Japan (4.1%).

³²BALANCE OF PAYMENTS

Mauritius imports more than it exports, but the difference is taken care of by revenues from tourism and other services. In 2005, the value of Mauritius's exports was estimated at \$1.949 billion, and imports were estimated at \$2.507 billion. The current-account balance was estimated at \$151 million in 2005. Mauritius had \$1.605 billion in foreign exchange reserves and gold in 2005. The country held an external debt burden of \$2.958 billion.

³³BANKING AND SECURITIES

The Bank of Mauritius is the central bank. The Development Bank of Mauritius was established in March 1964 to provide loans for agricultural and industrial enterprises. There were 10 commercial banks operating in the country in 2002. Three were locally owned, including The Mauritius Commercial Bank Limited and the Sate Bank of Mauritius Limited, both of which dominated the market. The government-controlled Development Bank of Mauritius Limited provides loans to industry. The other seven banks are offshore, offering attractive tax rates, especially to US investment in India. Foreign exchange reserves at the Bank of Mauritius stood at \$840 million in 1997, and were expected to reach \$875 million

by mid-1998. Total commercial bank assets were estimated at \$3.4 billion

The government made it clear early in the first quarter of 1997 that the Bank of Mauritius would intervene in the foreign exchange market in order to stabilize the value of the rupee. Interventions by the central bank helped the rupee to rebound after its decline against most foreign currencies, during the first nine months of 1996. In 1997, the Mauritian rupee was freely convertible.

The International Monetary Fund reports that in 2001, currency and demand deposits—an aggregate commonly known as M1—were equal to \$530.5 million. In that same year, M2—an aggregate equal to M1 plus savings deposits, small time deposits, and money market mutual funds—was \$3.6 billion. The money market rate, the rate at which financial institutions lend to one another in the short term, was 7.25%.

A market for securities or shares was not new to Mauritius when the Stock Exchange of Mauritius (SEMDEX) opened in 1989. Shares of companies had been traded in Mauritius in a market environment since the nineteenth century. The main difference between the market organized by Chambre de Courtiers de l'île Maurice and the market in its present form is the legal framework within which dealings in shares must now take place, and the regular meetings for share dealing. The stock market was opened to foreigners in 1994. In 2001, the market had 40 listed companies, and a capitalization that grew from \$55 million in 1989 to \$1.8 billion in 1997, but then had declined to \$1.1 billion by 2001. As of 2004, a total of 41 companies were listed on the SEMDEX, with a total capitalization of \$2.379 billion. In 2004, the SEMDEX rose 29.3% from the previous year to 710.8.

³⁴INSURANCE

There are at least 20 insurance companies operating in Mauritius. In 2003, the value of all direct insurance premiums written to-

Current Account		121.7
Balance on goods	-277.7	
Imports	2,216.7	
Exports	1,939.0	
Balance on services	373.7	
Balance on income	-30.1	
Current transfers	55.8	
Capital Account		-0.9
inancial Account		89.1
Direct investment abroad	6.0	
Direct investment in Mauritius	62.6	
Portfolio investment assets	-27.1	
Portfolio investment liabilities	8.9	
Financial derivatives		
Other investment assets	-22.8	
Other investment liabilities	62.0	
Net Errors and Omissions		11.8
Reserves and Related Items		-222.

taled \$241 million, of which life insurance premiums accounted for \$146 million. As of that same year, Mauritius's top nonlife insurer was Swan, with gross written nonlife premiums of \$20.7 million. The country's leading life insurer in 2003 was BAI, which had gross written life insurance premiums of \$47.7 million.

³⁵PUBLIC FINANCE

From the mid-1970s to 1981, the ratio of fiscal deficit to GDP increased from under 10% to 14%, due to deficit public spending. During the 1980s, an export-oriented economy caused the fiscal deficit to decline to 3% of GDP by 1989, and to 2% by 1991. In 1997, the deficit reached 4.6%, but the government announced measures that aimed at reducing the figure to 3.6% of GDP. The government's plan did not work; by fiscal year 2001/2002, the deficit had climbed to 6.3%. The new goal is to bring the deficit down to 3% of GDP by fiscal year 2005/2006.

The US Central Intelligence Agency (CIA) estimated that in 2005 Mauritius's central government took in revenues of approximately \$1.3 billion and had expenditures of \$1.7 billion. Revenues minus expenditures totaled approximately -\$393 million. Public debt in 2005 amounted to 26.2% of GDP. Total external debt was \$2.958 billion.

The International Monetary Fund (IMF) reported that in 2003, the most recent year for which it had data, central government revenues were R32,919 million and expenditures were R37,972 million. The value of revenues in US dollars was us\$1,180 and expenditures us\$1,304, based on a market exchange rate for 2003 of us\$1 = R27.901 as reported by the IMF. Government outlays by function were as follows: general public services, 24.5%; defense, 0.8%; public order and safety, 7.6%; economic affairs, 11.9%; environmental protection, 4.2%; housing and community amenities, 4.5%; health, 8.4%; recreation, culture, and religion, 2.2%; education, 15.8%; and social protection, 20.1%.

Public Finance – Mauritius (2003)

(In millions of rupees, central government figures)

Revenue and Grants	32,919	100.0%
Tax revenue	26,121	79.3%
Social contributions	1,256	3.8%
Grants	363	1.1%
Other revenue	5,180	15.7%
Expenditures	37,972	100.0%
General public services	9,303	24.5%
Defense	299	0.8%
Public order and safety	2,897	7.6%
Economic affairs	4,518	11.9%
Environmental protection	1,602	4.2%
Housing and community amenities	1,723	4.5%
Health	3,177	8.4%
Recreational, culture, and religion	835	2.29
Education	5,997	15.8%
Social protection	7,621	20.1%

(...) data not available or not significant.

SOURCE: Government Finance Statistics Yearbook 2004, Washington, DC: International Monetary Fund, 2004.

³⁶TAXATION

As of 30 June 2005, Mauritius had a corporate income tax rate of 25%. However, companies that are awarded Tax Incentive Certificates by the government are eligible for a reduced tax rate of 15%. Effective 1 July 1998, offshore companies incorporated on or after this date were required to pay tax at a rate of 15%. In addition, mutual funds, unit trusts, and certain other types of companies pay a reduced rate of 15%. Companies granted a Global Business License are taxed at 15% and are eligible for other tax reductions and exemptions. Mauritius has double-taxation prevention treaties with about 30 countries. Generally, capital gains are not subject to an income tax. However, capital gains resulting from the disposal of land can be subjected to a separate tax. Land development taxes can also be assessed. Dividends are tax exempt.

The progressive scale for individual income tax, ranging from 5–30%, has been replaced by a simpler split schedule of two rates on taxable income: 15% on taxable income to 25,000 Rupees (about \$860), and 25% on the rest. Social Security taxes are also assessed.

A general sales tax (GST) averaging 5% was imposed in 1983. As of 7 September 1998, the GST was replaced by a value-added tax (VAT) with a standard rate of 10%. On 1 July 2001, the standard rate was raised to 12%, and then, as of 7 January 2002, to 15%, where it remained as of 2005. The VAT applies to all goods and services except those specifically exempted. The exempt list includes basic foodstuffs, basic services (medical, hospital and dental), basic utilities (water and electricity), and all exported goods and service.

³⁷CUSTOMS AND DUTIES

Mauritius maintains a list of preferred trading partners to which it gives preferential tariff rates. Taxes on imports from the preferred list are levied at 0–80%. Imports of goods from other countries, at the 55% rate or higher, are subject to an additional 10% duty. A value-added tax (VAT) of 15% is levied on all imports. Vehicles, petroleum, alcohol, cigarettes, and furniture are subject to special excise duties of up to 360%.

Most imports require a license and state enterprises control the import of rice, wheat, flour, petroleum, cement, tea, tobacco, and sugar. There are few export controls, except the need for licenses to export sugar, tea, vegetables, fruits, meat, fish, textiles, pharmaceuticals, gold, live animals, coral, and shells.

Mauritius is a member of the South African Development Community (SADC), whose objective is creation of a free trade area by 2005. The country is also a member of the Common Market for Eastern and Southern Africa (COMESA), which gives preferential rates of duty between member states.

³⁸FOREIGN INVESTMENT

The government offers a variety of investment incentives, including, for industries in the Export Processing Zone, a corporate tax exemption of at least 10 years; an exemption from import duties on capital goods and most raw materials; free repatriation of profits, dividends, and invested capital; and a waiver of income taxes on dividends for 10 years. All foreign investment must obtain approval from the prime minister's office, except in the offshore busi-

ness center and the stock exchange. Businesses in Freeport receive exemption from company tax and tax on dividends, preferential rates for storage, halved port handling charges, and exemption from import duty and sales tax on finished goods and machinery. Foremost among foreign investors are those from Hong Kong, followed by French, South African, German, and Indian interests.

Foreign ownership of services such as accounting, law, medicine, computer services, international marketing, and management consulting was limited to 30% in 1997. Ownership of investments serving the domestic market was limited to 49%. In December 2000, the Investment Promotion Act was passed, designed to streamline the investment process.

Total foreign direct investment (FDI) was \$33 million in 1996. (However, because foreign investors have not been registering with the Central Bank since the abolition of exchange controls in 1994, it is generally cautioned that official statistics underestimate the amount of foreign investment in the country. Not included is the increasingly important offshore financial sector.) In 1997, FDI inflow rose to \$56 million, mainly due to investments from South Africa in the banking sector. FDI inflow fell to \$12.7 million in 1998, but increased to \$55 million in 1999, most investments coming from South Africa. In 2000, FDI inflow reached almost \$260 million, mostly due to France Telecom's purchase of a 40% share of Mauritius Telecom as part of their strategic alliance. Most investments in Mauritius's Export Processing Zone (EPZ) have been in low-skilled manufacturing enterprises in textiles, garments, toys, and leather goods.

In the mid-2000s, some leading sectors for investment included: information and communications technology; telecommunications and broadcasting equipment and services; environment and water; pharmaceuticals and medical equipment and supplies; tourism; and financial services.

³⁹ECONOMIC DEVELOPMENT

France has backed training for labor, a stock exchange (which opened under the Stock Exchange Act of 1988), and irrigation projects. The EU is supporting efforts at diversifying agriculture. The Mauritius plan to become an international financial center advanced as liberalized currency rules were put into effect in 1986. In 1995, Mauritius became the 12th member of the Southern African Development Community (SADC). Mauritius intended to invest up to \$1.5 billion in infrastructure development projects from 1997 to 2007.

The government is putting effort into information and communications technologies, in an effort to diversify the economy away from its reliance upon sugar, textiles and apparel, and tourism. The government developed a five-year Sugar Sector Strategic Plan for 2001–05, to restructure the sugar industry, including reducing the labor force and the number of sugar mills in operation. The country's export processing zone firms have sizeable investments in Madagascar's export processing zone, and have been affected by political upheavals there. Nonetheless, growth in Mauritius was strong in the mid-2000s, and social conditions were improving. A rising unemployment rate is a concern, however (the unemployment rate was estimated at 10.5% in 2005). The government has

passed anti-money laundering and antiterrorism legislation. With GDP growth rates averaging 5–6% in the mid-2000s, Mauritius's economic success was reflected in more equitable income distribution, reduced infant mortality rates, increased life expectancy, and greatly-improved infrastructure.

⁴⁰SOCIAL DEVELOPMENT

Mauritius has a universal system of pensions that supplements an earnings-related pension system. The universal pension covers all residents, and is financed entirely from government sources. The universal pension pays a fixed sum according to the age of the pensioner. Employee pension benefits are determined by the number of years worked. A program of family allowances assists needy families with more than three children. Employment-related sickness and maternity benefits are provided, as well as worker's compensation and unemployment benefits, rent assistance, and a funeral grant.

The constitution prohibits discrimination based on gender. Although women do not face significant legal discrimination, most remain limited to traditional subordinate roles in the household and in the workplace. Domestic violence is pervasive and is often related to drug and alcohol abuse. The government is strengthening laws to protect women, although most stay with abusive spouses for financial and cultural reasons. The government is committed to promoting the rights of children.

Ethnic tensions exist between majority Hindus and minority Muslims. Human rights are generally respected, but there are reports of the mistreatment of prisoners and suspects.

⁴¹HEALTH

As of 2004, there were an estimated 85 physicians, 232 nurses, and 13 dentists per 100,000 people. In the same year total health care expenditure was estimated at 3.4% of GDP. In 2000, 100% of the population of Mauritius had access to safe water and 100% had adequate sanitation.

The average life expectancy in Mauritius in 2005 was 72.38 years and the infant mortality rate was 15.03 per 1,000 live births. As of 2002, the crude birth rate and overall mortality rate were estimated at 16.34 and 6.8 per 1,000 people respectively. The maternal mortality rate was 50 per 100,000 live births. As of 2000, 75% of married women (ages 15 to 49) were using contraception.

According to World Health Organization reports, 5.3% of children 3–6 years of age were anemic. Immunization rates for children up to one year old were: diphtheria, pertussis, and tetanus, 89%, and measles, 85%. The island of Mauritius has a high prevalence of non-insulin dependent diabetes. Physical inactivity and glucose intolerance through obesity are suggested culprits.

The high rates of coronary heart disease seen in Asian Indians, African-origin Creoles, and Chinese in this rapidly developing country may point to future problems in this region. Most deaths are cardiovascular-disease related.

The HIV/AIDS prevalence was 0.10 per 100 adults in 2003. As of 2004, there were approximately 700 people living with HIV/AIDS in the country. There were an estimated 100 deaths from AIDS in 2003.

⁴²HOUSING

There are three basic types of houses: wattle and daub construction with thatched roofs; galvanized sheet-iron structures; and houses constructed of wood. In 2000, There were 297,671 housing units nationwide. Of these, about 65% were detached houses, 24.5% were semidetached homes or blocks of flats. About 99% of all dwellings were privately owned. Most households have three to five people. About 83.7% of all dwellings have indoor piped water, 99% have electricity, 87.8% have an indoor kitchen, and 74.8% have an indoor bathroom.

⁴³EDUCATION

Education is free up to college level and is compulsory for six years. The educational system is based largely in the British school system. Primary school covers six years of study. This is followed by seven years of secondary studies (five years lower and two years upper). The academic year runs from August to May.

In 2001, about 87% of children between the ages of four and five were enrolled in some type of preschool program. Primary school enrollment in 2003 was estimated at about 97% of age-eligible students. The same year, secondary school enrollment was about 74% of age-eligible students. It is estimated that nearly all students complete their primary education. The student-to-teacher ratio for primary school was at about 25:1 in 2003; the ratio for secondary school was about 20:1. In 2000, private schools accounted for about 23.9% of primary school enrollment and 72.7% of secondary enrollment.

Postsecondary institutions include the University of Mauritius; the University of Technology, Mauritius; the Mauritius College of the Air; the Mauritius Institute of Education; and the Mahatma Gandhi Institute. There are several polytechnical schools and about 30 private organizations that offer tertiary-level programs of study. Many university students study in Europe, India, Australia, and the United States. In 2003, about 15% of the tertiary age population were enrolled in some type of higher education program. The adult literacy rate for 2004 was estimated at about 84.3%, with 88.2% for men and 80.5% for women.

As of 2003, public expenditure on education was estimated at 4.7% of GDP, or 12.1% of total government expenditures.

⁴⁴LIBRARIES AND MUSEUMS

Libraries include the Mauritius Institute Public Library (75,000 volumes), the Mauritius Archives (36,000), the University of Mauritius Library (100,000), and the Port Louis City Library (110,000). The National Library, located at Port Louis and opened in 2000, has a collection of 230,000 items. The Sugar Industry Research Institute Library maintains a unique collection of 29,870 volumes on all aspects of sugarcane cultivation and manufacture. The Mahatma Gandhi Institute in Moka operates a library as well.

The Mauritius Museums Council operates the Natural History Museums (1880) in Port Louis and in Mahébourg (1950). The Folk Museum of Indian Migration is in Moka at the Mahatma Gandhi Institute. Port Louis is also home to a historical museum and a natural history museum.

⁴⁵MEDIA

All parts of the island are linked by telegraph, telephone, and postal services. In 2003, there were an estimated 285 mainline telephones for every 1,000 people; about 13,500 people were on a waiting list for telephone service installation. Also in 2003, there were approximately 267 mobile phones in use for every 1,000 people.

The state-owned Mauritius Broadcasting Corp. provides radio and television service in French, English, Hindi, and Chinese. In 2001, the government established the Independent Broadcast Authority, which is intended to formulate regulations for private broadcast licenses. The members of the group are primarily representatives of government ministries and the chair is appointed by the prime minister. In 2004, there were three independent, privately owned radio stations in operation. There were no private television stations. In 2003, there were an estimated 379 radios and 299 television sets for every 1,000 people. The same year, there were 116.5 personal computers for every 1,000 people and 123 of every 1,000 people had access to the Internet. There were 19 secure Internet servers in the country in 2004.

There are over a dozen privately owned newspapers across the country. Leading daily newspapers (with 2002 circulations) include *L'Express* (35,000), *Le Mauricien* (35,000), *The New Nation* (15,000), and *The Sun* (unavailable), each published in Port Louis in both French and English. There are three major Chinese language newspapers.

Free speech and press are constitutionally provided and said to be respected by the government.

⁴⁶ORGANIZATIONS

There are various commercial and scholarly organizations of the Western type, including the Mauritius Chamber of Commerce and Industry; the Indian Traders' Association; the Mauritius Employers' Federation; The Mauritius Cooperative Agricultural Federation (which had 209 member societies in 1993); and the Mauritius Cooperative Union.

National youth organizations include the Young Socialists, the Mauritius Scout Association, the Mauritius Student Association for the United Nations, the Mauritius Union of Students' Councils, the Mauritius World Federalist Youth, the Mauritius Young Communist League, Junior Chamber, the National Federation of Young Farmers Clubs, and YMCA/YWCA. Several sports associations are active, including those representing such sports as tae kwon do, squash, tennis, yachting, and badminton. The International Council of Hindu Youth also has a base in Mauritius.

The Institute for Consumer Protection, founded in 1983, serves as both a consumer protection agency and as an agency for the promotion of maternal and infant health. International organizations with active chapters in the country include Amnesty International, Caritas, and the Red Cross. The multinational Indian Ocean Commission, founded in 1982, is based in Mauritius.

⁴⁷TOURISM, TRAVEL, AND RECREATION

The government has made efforts to promote upscale tourism and attract visitors from more countries. In addition to the nation's beaches, lagoons, and other scenic sites, tourist attractions in-

clude the colonial architecture of Port Louis, an extinct volcano in Curepipe, the fishing port and naval museum at Mahebourg, and the Botanical Gardens at Pamplemousses. Football (soccer) is the national sport. Badminton, volleyball, basketball, tennis, and water sports are also popular. Many of the hotels also have golf facilities.

In 2003, about 702,000 tourists visited Mauritius, of whom 28% came from France. That year there were 9,647 hotel rooms with 19,727 beds and a 63% occupancy rate. Tourist expenditure receipts totaled \$946 million.

Visitors must have a valid passport, onward/return ticket, hotel confirmation, and sufficient funds for the stay. All travelers are required to carry a visa except nationals from the United States and most European countries.

In 2005, the US Department of State estimated the cost of staying in Mauritius at \$216.

⁴⁸FAMOUS MAURITIANS

Sir Seewoosagur Ramgoolam (1900–85), the first leader of independent Mauritius, was prime minister from 1968 to 1982, when Anerood Jugnauth (b.1930) succeeded him. Jugnauth served as prime minister from 1982–95, and then again from 2000–03, when he was named president. Navinchandra Ramgoolam (b.1947), was prime minister from 1995–2000, and then again beginning in 2005.

⁴⁹DEPENDENCIES

Dependencies are the Agalega Islands and the St. Brandon Group.

⁵⁰BIBLIOGRAPHY

Allen, Richard B. Slaves, Freedmen, and Indentured Laborers in Colonial Mauritius. Cambridge: Cambridge University Press, 1999.

Bennett, Pramila Ramgulam. *Mauritius Collaboration of George John Bennett*. Santa Barbara, Calif.: Clio Press, 1992.

Kamoche, Ken M. (ed.). *Managing Human Resources in Africa*. New York: Routledge, 2004.

Mauritius: Expanding Horizons. Washington, D.C.: World Bank, 1992.

NgCheong-Lum, Roseline. Culture Shock! Mauritius. A Guide to Customs and Etiquette. Singapore: Time Books International, 1997

Population-Development-Environment: Understanding Their Interactions in Mauritius. Berlin: Springer-Verlag, 1994.

Selvon, Sydney. *Historical Dictionary of Mauritius*. 2nd ed. Metuchen, N.J.: Scarecrow Press, 1991.

Vaughan, Megan. Creating the Creole Island: Slavery in Eighteenth-Century Mauritius. Durham, N.C.: Duke University Press, 2005.

Zeilig, Leo and David Seddon. *A Political and Economic Dictionary of Africa*. Philadelphia: Routledge/Taylor and Francis, 2005.





MOROCCO

Kingdom of Morocco *Al-Mamlakah al-Maghribiyah*

CAPITAL: Rabat

FLAG: The national flag consists of a green five-pointed star at the center of a red field.

ANTHEM: The *Hymne Chérifien* is a twentieth-century composition without words.

MONETARY UNIT: The dirham (DH) is a paper currency of 100 Moroccan centimes. There are coins of 1, 5, 10, and 20 Moroccan centimes and ½, 1, and 5 dirhams, and notes of 5, 10, 50, 100, and 200 dirhams. DH1 = \$0.11390 (or \$1 = DH8.78) as of 2005.

WEIGHTS AND MEASURES: The metric system is the legal standard.

HOLIDAYS: New Year's Day, 1 January; Anniversary of the King's Accession, 3 March; Labor Day, 1 May; National Day, 14 August; Anniversary of the Green March, 6 November; Independence Day, 18 November. Movable religious holidays include 'Id al-Fitr, 'Id al-Adha', 1st of Muharram (Muslim New Year), and Milad an-Nabi.

TIME: GMT.

¹LOCATION, SIZE, AND EXTENT

Situated at the northwestern corner of Africa, with its northernmost point only 29 km (18 mi) south of Gibraltar, Morocco claims a total area of 446,550 sq km (172,414 sq mi), of which the Western Sahara comprises 252,120 sq km (97,344 sq mi). The Western Sahara is claimed and administered by Morocco, but as of 2006, sovereignty remained unresolved. Comparatively, the area occupied by Morocco is slightly larger than the state of California. Morocco extends 1,809 km (1,124 mi) NE–sw and 525 km (326 mi) se–Nw. Morocco proper is bordered on the N by the Mediterranean Sea and the two Spanish enclaves of Ceuta and Melilla, on the E and SE by Algeria, on the S by Western Sahara, and on the w by the Atlantic Ocean, with a total land boundary length of 2,018 km (1,254 mi) and a coastline of 1,835 km (1,140 mi).

Morocco's capital city, Rabat, is located on the Atlantic coast.

²TOPOGRAPHY

Morocco proper is divided into three natural regions: (1) the fertile northern coastal plain along the Mediterranean, which also contains Er Rif, mountains varying in elevation up to about 2,400 m (8,000 ft); (2) the rich plateaus and lowlands lying between the three parallel ranges of the rugged Atlas Mountains, which extend from the Atlantic coast in the southwest to Algeria and the Mediterranean in the northeast; and (3) the semiarid area in southern and eastern Morocco, which merges into the Sahara Desert. The Atlas Mountains, with an average elevation of 3,350 m (11,000 ft), contain some of the highest peaks of North Africa, including Mt. Toubkal (4,165 m/13,665 ft), the highest of all. South of the Atlas are the Anti-Atlas Mountains, with volcanic Mt. Siroua (3,300 m/10,800 ft). The Western Sahara is rocky, sandy, and

sparsely populated, unsuited for agriculture but rich in phosphate deposits.

Morocco has the most extensive river system in North Africa. Moroccan rivers generally flow south or westward to the Atlantic or southeastward toward the Sahara; the Moulouya (Muluya), an exception, flows 560 km (348 mi) northeast from the Atlas to the Mediterranean. Principal rivers with outlets in the Atlantic are the Oumer, Rebia, Sebou (Sebu), Bou Regreg, Tensift, Draa, and Sous (Sus). The Ziz (Zis) and Rheris are the main rivers flowing southward into the Sahara.

³CLIMATE

The rugged mountain ranges and the Atlantic Ocean moderate the tropical heat of Morocco. Temperatures in Casablanca range from an average minimum of 7°C (45°F) to a maximum of 17°C (63°F) in January and from a minimum of 18°C (64°F) to a maximum of 26°C (79°F) in July. Temperature variations are relatively small along the Atlantic coast, while the interior is characterized by extreme variations. The eastern slopes of the Atlas Mountains, which divert the moisture-laden Atlantic winds, have a rigorous pre-Saharan climate, while the western slopes are relatively cool and well watered. The rainy seasons are from October to November and from April to May. Maximum annual rainfall (75–100 cm/30–40 in) occurs in the northwest. Other parts of the country receive much less; half of all arable land receives no more than 35 cm (14 in) a year.

⁴FLORA AND FAUNA

Extensive stands of cork oak exist in the Atlantic coastal region, while rich evergreen oak, cedar, and pine forests are found on the slopes of the Atlas. In the steppe region, shrubs, jujube trees, and the mastic abound, and along the wadis there are poplars, wil-

472 Morocco

lows, and tamarisks. The olive tree is widely distributed, but the oil-yielding argan tree, unique to Morocco, grows only in the Sous Valley. The desert is void of vegetation except for occasional oases. Although the lion has disappeared, panthers, jackals, foxes, and gazelles are numerous. The surrounding waters abound in sardines, anchovies, and tuna. As of 2002, there were at least 105 species of mammals, 206 species of birds, and over 3,600 species of plants throughout the country.

⁵ENVIRONMENT

Livestock overgrazing, clearing of forests for fuel, and poor soil conservation practices have led to soil erosion and desertification. Pollution of Morocco's water and land resources is due to the dumping of industrial wastes into the ocean, the country's inland water sources, and the soil. Water supplies have also been contaminated by the dumping of raw sewage and coastal waters have been polluted by oil. The nation has about 29 cu km of renewable water resources. Ninety-two percent of the annual water withdrawal is used in farming and 3% for industrial activity. About 99% of the nation's cities have improved water sources, but only 56% of rural dwellers have the same access. Morocco's cities have produced about 2.4 million tons of solid waste per year. The nation's environment is further challenged by pesticides, insect infestation, and accidental oil spills. The Ministry of Housing Development and Environment considers environmental impact as an integral part of its development strategy.

Destruction of wildlife has occurred on a large scale, despite strict laws regulating hunting and fishing. Moreover, the drainage of coastal marshlands to irrigate cultivated land has significantly reduced the numbers of crested coots, purple herons, and marbled and white-headed ducks. According to a 2006 report issued by the International Union for Conservation of Nature and Natural Resources (IUCN), the number of threatened species included 12 types of mammals, 13 species of birds, 2 types of reptiles, 2 species of amphibians, 11 species of fish, 8 species of invertebrates, and 2 species of plants. Endangered species in Morocco include the Barbary hyena, Barbary leopard, waldrapp, Spanish imperial eagle, Mediterranean monk seal, and Cuvier's gazelle. The Bubal hartebeest is extinct. The Sahara oryx is extinct in the wild.

⁶POPULATION

The population of Morocco in 2005 was estimated by the United Nations (UN) at 30,704,000, which placed it at number 37 in population among the 193 nations of the world. In 2005, approximately 5% of the population was over 65 years of age, with another 30% of the population under 15 years of age. There were 99 males for every 100 females in the country. According to the UN, the annual population rate of change for 2005–2010 was expected to be 1.6%, reflecting the decline in fertility rate to 3.3 births per woman. The projected population for the year 2025 was 38,762,000. The population density was 69 per sq km (178 per sq mi); however, the population density is highest in the plains and coastal areas of northwestern Morocco. Most of the population lives in the fertile plains or near the Mediterranean coast.

The UN estimated that 57% of the population lived in urban areas in 2005, and that urban areas were growing at an annual rate of 2.56%. The capital city, Rabat, had a population of 1,759,000

in that year. Other major cities and their estimated populations are Fès (Fez), 1,032,000; Oujda, 962,000; Marrakech, 951,000; Kénitra, 905,000; Tétouan, 856,000; Safi, 845,000; Meknès, 750,000; and Tangier, 669,685.

⁷MIGRATION

The Moroccan government encourages emigration because of the benefit to the balance of payments of remittances from Moroccans living and working abroad. Remittances in 2003 amounted to \$3.2 billion. In the first half of the 1990s, about 585,000 Moroccans lived in France, nearly 142,000 in Belgium, some 67,500 in Germany, almost 157,000 in the Netherlands, and 50,000 in Spain. There is some seasonal migration within Morocco as workers move into cities and towns after planting and harvesting are finished. Over 200,000 people migrate permanently to the cities each year; the urban share of the total population increased from 29% to 48% between 1960 and 1994.

Spain has two enclaves on the Moroccan coast, Melilla and Ceuta, that are ringed by fences to keep Moroccans and other Africans out. In August 2004, several hundred Africans attempting to migrate to Europe broke through the fence at Melilla. According to Migration News, there are an estimated 10,000 sub-Saharan migrants in Morocco waiting to cross into the enclaves.

The war in Western Sahara has been a cause of significant migration, both of settlers from Morocco proper and of refugees to Algeria, (165,000 of the latter at the end of 1992). In late 1997 and early 1998, the United Nations High Commissioner for Refugees (UNHCR) established a presence in the Western Sahara Territory. In 1999 talks were underway with local authorities to plan for the repatriation of Saharawi refugees, mostly settled in four refugee camps in Tindouf. Repatriation was tentatively scheduled to begin in 2000. The number of migrants in Morocco in 2000 was 26,000. By the end of 2004 there were 2,302 persons of concern to UNHCR in Morocco: 2,121 refugees, 4 stateless persons, and 177 asylum seekers. In 2004, 267 Moroccans applied for asylum in Germany. In 2005, the net migration rate was an estimated 0.92 migrants per 1,000 population. The government views the migration levels as satisfactory.

⁸ETHNIC GROUPS

Arab-Berbers constitute 99.1% of the total population. Berbers, who comprise an estimated 60% of the population, are concentrated largely in the northern regions of the Rif, the middle plains of the Atlas, and the Sous Valley. Arabs are distributed principally along the Atlantic coastal plain and in the cities. The Berbers and Arabs are closely intermingled and bilingualism is common. Formerly the Jewish community played a significant role in the economic life of the country, but its numbers decreased from about 227,000 in 1948 to an estimated 10,000 in 1989. Jews make up only about 0.2% of the population. Other groups made up the remaining 0.7%, including French, Spanish, Italian, and Algerian nationals living in Morocco.

⁹LANGUAGES

Although classical Arabic is the written and official language, Maghribi Arabic, a dialect peculiar to Morocco, is widely spoken; it can hardly be understood by Arabs of the Middle East. Berber



LOCATION: 27°40′ to 35°56′ N (23° to 35°56′ N including Western Sahara); 0°58′ to 13° w (0°58′ to 16°21′ w including Western Sahara). BOUNDARY LENGTHS: (excluding Western Sahara): total coastline, 1,835 kilometers (1,140 miles); Algeria, 1,559 kilometers (974 miles); Western Sahara, 443 kilometers (275 miles).

TERRITORIAL SEA LIMIT: 12 miles.

dialects, principally Rifi, Tamazight, and Tashilhit, are spoken in more remote mountainous areas by about one-third of the populace. However, in an effort to preserve their cultural and linguistic heritage, the Berbers have successfully campaigned for government support of Berber language education. Berber has been taught at some primary schools and the government has prom-

ised to include Berber classes in all public schools by the 2008–09 school year. French is often used as the language of business, government, and diplomacy. Spanish is also spoken.

¹⁰RELIGIONS

More than 99% of Moroccans are Sunni Muslims. The activity of other sects (chiefly Sufi) has diminished since independence. Most of the country's practicing Christians are part of the foreign community, with a majority of them affiliated with the Roman Catholic church. Rabat and Casablanca have small Protestant communities. There are only about 5,000 Jews in the country, also mostly in the Casablanca and Rabat urban areas. There are small numbers of Baha'is and Hindus.

Islam was officially declared the state religion in 1961, but full religious freedom is theoretically accorded to Christians and Jews. Under the leadership of King Mohammed VI (since 1999), the government has generally encouraged and promoted tolerance and respect among religions. For instance, in 1998 the government created a department for the study of comparative religions at the University of Rabat. However, the government does place several restrictions on religious activities and participation. It is illegal to attempt to convert any Muslim to another faith or to distribute non-Muslim Arabic-language literature, such as Bibles, and traditional Islamic law requires punishment for Muslims who convert.

¹¹TRANSPORTATION

The road network in 2002 extended 57,694 km (35,886 mi), of which 32,551 km (20,247 mi) were paved, including 481 km (299) of expressways. There were 1,360,000 passenger cars and 400,000 commercial vehicles in use in 2003.

The railroad system is administered by the National Railroad Office and consists of 1,907 km (1,185 mi) of standard-gauge railways, about 1,003 km (623 mi) of which are electrified. Diesel-operated trains are used on the remainder. The main lines run from Marrakech to Casablanca, Rabat, and Sidi Kacem and then branch north to Tangier and east to Meknès, Fès, and Oujda (on the Algerian border).

Casablanca is by far the most important port; second-largest in Africa, it accounted for 40% of goods loaded and unloaded. Tangier is the principal passenger and tourist port; Mohammedia handles most oil imports and can accommodate 100,000-ton tankers. There are also regional ports at Safi, Agadir, and Nador, as well as 10 minor ports. The Moroccan Navigation Co. (Compagnie Marocaine de Navigation-COMANAV), the largest shipping company, is 96% government owned. The country's merchant marine consisted of 41vessels of 1,000 GRT or more totaling 236 131 GRT as of 2005.

Morocco has eight international airports, at Casablanca, Rabat, Tangier, Marrakech, Agadir, Fès, Oujda, and Al-Hoceima. In all there were an estimated 63 airports in 2004. As of 2005, a total of 25 had paved runways, and there was one heliport. The government-controlled Royal Air Maroc was founded in 1953 and operates flights to the United States, Latin America, Europe, Africa, and the Middle East; the airline also provides domestic service through a subsidiary, Royal Air Inter. In 2003, about 2.565 million passengers were carried on scheduled domestic and international airline flights.

¹²HISTORY

The Berbers, the earliest known inhabitants of Morocco, suffered successive waves of invaders in ancient times: the Phoenicians, Carthaginians, Romans (1st century BC), Vandals (5th century AD), and finally the Byzantines (6th century). In 682, when the Arabs swept through North Africa, Okba (Uqba ibn-Nefi) conquered Morocco. Under successive Moorish dynasties, beginning with Idris I (Idris bin Abdallah) in 788, the Berber tribes were united and the Islamic faith and Arabic language adopted. The Idrisid dynasty, an offshoot of the Umayyad dynasty, with its capital at Fès (founded in 800), lasted until 974, when it was overthrown by the Berbers. Rising in the Sahara in the early 11th century, the powerful Muslim sect of the Almoravids extended its conquests over North Africa and ultimately into Spain. Abdallah bin Yasin, its chief, was proclaimed ruler over Morocco in 1055. In 1147, the Almohad sect (Al-Muwahhidun), led by Abd al-Mumin bin Ali, conquered the Almoravids and ruled Morocco until 1269, when the Marinid (Beni Marin) dynasty came to power.

In the 16th century, the Saudi dynasty, the new monarchical line, began. Ahmad al-Mansur (called Ad-Dahabi, "the Golden"), the greatest of the Saudi kings, ruled from 1578 to 1603 and inaugurated the golden age of Moroccan history. He protected Morocco from Turkish invasion, strengthened the country's defenses, reorganized the army, and adorned his magnificent capital at Marrakech with the vast booty captured in Timbuktu (1591). The decadence of the last Saudi kings brought Morocco under the control of the Filali dynasty, of mixed Arab and Berber descent, which continued to modern times.

Trade with France and other European countries became increasingly important in the 18th and 19th centuries, and when the French in 1844 defeated the combined Moroccan and Algerian forces at Isly, France became the ascendant power. Spain, under an agreement with France, invaded and occupied northern Morocco in 1860. There followed some 45 years of trade rivalry among the European nations in Morocco. The Act of Algeciras, signed on 7 April 1906 by representatives of the United States, Germany, the United Kingdom, France, and Spain (among others), established the principle of commercial equality in Morocco and provided for a joint Spanish-French police force in Moroccan ports.

On 30 March 1912, after France had ceded some 260,000 sq km (100,000 sq mi) of the French Congo to Germany, the French imposed a protectorate in Morocco under Marshal Louis Lyautey. The Moroccans, led by Abd al-Karim, a guerrilla leader, fought for independence in the Rif War (1921–26) but were defeated by the combined French and Spanish forces, although sporadic fighting continued in Morocco until 1934.

A nationalist movement first took shape around the Plan of Reforms (1934) submitted to the French government by a group of young Moroccans. In 1934, the National Action Bloc was formed, and Alal al-Fasi became the uncontested nationalist leader. In December 1943, the Bloc was revived as the Istiqlal (Independence) Party, which during and after World War II pressed for independence and reforms. It received support from the Sultan, Sidi Mohammed bin Yusuf, later King Mohammed V, who became the symbol of the independence struggle. He was exiled in late 1953, and two years of terrorism ensued. After lengthy negotiations, the Franco-Moroccan agreement of 2 March 1956 granted independence, and Mohammed V became king of Morocco. Incorporated

into the new nation was Tangier, once British territory, which had come under the rule of a consortium of powers in 1906 and since 1923 had been the center of an international zone.

After the death of Mohammed V on 26 February 1961, his son was crowned King Hassan II and became head of government. Hassan II increased his political power throughout the 1960s. In 1962, a constitutional monarchy was established, with the king retaining extensive powers. In June 1965, after student riots and other disorders, Hassan II declared a state of emergency and assumed all legislative and executive powers. A revised constitution promulgated in 1970 and approved by popular referendum gave the king broad personal power but reestablished parliament and ended the state of emergency. An attempted coup detat by right-wing army officers in July 1971 forced the king to accept, at least in principle, the need for a more broadly based government. A third constitution, approved by referendum on 1 March 1972, transferred many of the king's executive and legislative powers to a parliament which was to have two-thirds of its members directly elected. However, a second coup attempt in August 1972 caused the king to renew the emergency decrees.

In 1975, after Spain announced its intention of withdrawing from sparsely populated but phosphate-rich Spanish Sahara (now the Western Sahara), the king pressed Morocco's claim to most of the territory. Following the government's well-organized "Green March" of about 350,000 Moroccans into the territory in November, Spain ceded the northern two-thirds of the region to Morocco and the southern third to Mauritania. However, Algeria refused to recognize the annexation and supported the claim to the territory by guerrillas of the Popular Front for the Liberation of Saguia al-Hamra and Río de Oro, better known as Polisario. The movement, based in the Algerian border town of Tindouf, proclaimed Western Sahara as the Saharan Arab Democratic Republic (SADR). In 1979, Mauritania renounced its claim to the southern part of the territory, which Morocco then occupied and annexed. By the early 1980s, Morocco had moved up to 100,000 soldiers into Western Sahara in a costly effort to put down the Polisario revolt. The army built a wall of earth and sand around the productive northwestern coastal region, containing about 20% of the total area, the towns of El Aaiún and Samara, and phosphate mines; later, three-quarters of the Western Sahara was enclosed. In the meantime, Polisario received not only military support, mainly from Algeria and Libya, but also diplomatic support from some 50 countries and from the OAU, which in 1982 seated a delegation from the SADR, provoking a walkout by Morocco and more than a dozen other members. In 1984, Morocco resigned from the OAU when it seated the SADR at its annual summit meeting. Earlier, in 1981, the king's agreement under African pressure for a referendum in the territory provoked strong criticism from Morocco's Socialist Party.

In 1988, UN Secretary General Perez de Cuellar persuaded Moroccan and Polisario representatives to accept a peace plan that included a cease-fire (effective in September 1991) and a referendum for the territory on independence or integration with Morocco. The vote was scheduled for 1992 but has been blocked by disagreement by the two sides on details, especially over voter eligibility. The UN force sent to mediate the struggle, MINUSRO (UN Mission for the referendum in Western Sahara) has been struggling to hold the referendum. In 1997, UN Secretary General Kofi Annan sent former US Secretary of State James Baker to

the region in hopes of ending the intransigence. Throughout the stalemate, the Moroccan government has repeatedly been accused of human rights violations in the Western Sahara.

Serious street riots, protesting against an imminent price hike for basic foodstuffs (subsequently canceled), ensued in June 1984 as the IMF demanded austerity measures in return for new credits. Between 1984 and 1994 King Hassan's government maintained close relations regionally and with Saudi Arabia and the other Gulf states and was the first Arab nation to condemn the Iraqi invasion of Kuwait. A 1984 treaty with Libya calling for a federation of the two countries was abrogated following the Libyan denunciation of the king for officially receiving Israeli Prime Minister Shimon Peres in July 1986. Israeli Prime Minister Rabin made a public visit in 1993 as the king continued to play a moderate role in the search for an Arab-Israel settlement, mediating the 1994 Israeli treaty with Jordan. In 1989, after a border agreement restored relations with Algeria, Morocco promoted the formation of the Arab Maghreb Union of the states of North Africa.

In 1993, after pro-government parties won most local elections the previous year, parliamentary elections were held. The two largest opposition parties, the Istiqlal and USFP, won over 40% of the vote, but center-right parties of the ruling coalition gained a slim majority in the vote's second stage amid charges of election fraud. When the opposition refused to join in a new coalition, a cabinet of technocrats and independents was approved by the king under Prime Minister Mohamed Karim Lamrani, who promised to accelerate the privatization of state-owned enterprises.

Meanwhile, the country's political opposition grew quite vocal in their discontent, prompting government reprisals. The country's most famous Islamist politician, Abdelsalam Yassine, was imprisoned, and Istiqlal joined forces with an Islamist organization to form a substantial opposition party. In response, King Hassan proposed in 1996 to make all of parliament directly elected—previously, one-third of the deputies were appointed, giving the king power to undermine any opposition majority. The king also proposed the creation of a second chamber of advisers—a move seen by opposition parties as simply replacing one rubber stamp chamber with another. Still, the proposals were put to a vote on 13 September and approved by, officially, 99% of the population.

Elections for the new chambers were scheduled for 1997. In the months leading up to the elections, opposition skepticism waned as the government made repeated assurances that voting would be fair and the results would be respected. In June 1997 elections for 24,523 municipal council and commune seats were held and judged to be fair. The Bloc democratique won 31.7% of the seats, but control remained for the Entente nationale with 30.3% and the RNI, 26.4%.

Following the local elections, legislation in 1997 set up the new bicameral parliament approved in the 1996 constitutional referendum. The Chamber of Representatives would consist of 325 members directly elected for five-year terms. The Chamber of Advisors would be made up of 270 members selected by indirect election: 162 would represent local authorities, 81 trade chambers, and 27 employees' associations. In the same 1996 referendum 16 new regional councils, with members chosen for six-year terms by indirect election through an electoral college representing professions and local governments, had been established, and elections for these took place in October 1997.

The Chamber of Representatives elections took place on 14 November 1997. Fifty-eight percent of the voters participated. The Bloc democratique won 34.3% of the vote, the Entente nationale 24.8%, and the center-right parties 27.3%. In a direct appeal to young voters on the part of most of the parties, 43% of the new chamber was made up of members under 45 years of age. Indirect elections for the Chamber of Advisors were held on 5 December 1997. The right and center-right parties predominated, as was expected, winning 166 of the 270 seats. The new two-house parliament met for the first time in January 1998.

On 4 February 1998 King Hassan appointed Abd ar-Rahman el-Youssoufi, leader of the USFP, as prime minister. This was a groundbreaking event, as it was the first time an opposition member had been appointed prime minister. The Youssoufi government attempted to tackle corruption and promote transparency of government. Though results were, on the whole, disappointing, King Hassan praised the government in March 1999.

On 23 July 1999 King Hassan died of a heart attack. He was succeeded by his eldest son, as Mohammed VI. One of his first important moves was to dismiss King Hassan's longtime interior minister and advisor, Driss Basri. Basri had been considered the real power behind King Hassan, so this move gave a clear indication that Mohammed VI planned to reign in control of his government. Upon assuming the throne, he pledged his commitment to constitutional monarchy, political pluralism and economic liberalism. Mohammed VI claimed he would address problems of poverty, corruption, and Morocco's human rights record, and would engage in job creation. His supporters are reformers and the young, but he is opposed by many Islamic conservatives.

Like most Islamic countries of the world, Morocco's government feels under threat from an internal Islamist movement, which itself is divided. The various groups have moved to fill the perceived void in social services: blood banks and medical clinics, food pantries, homeless shelters, and schools. Parliamentary elections were held on 27 September 2002, and the Islamist Justice and Development Party (PJD) trebled its seats, coming in third with 42 of 325 parliamentary seats; however, it was denied any ministerial posts in the governing coalition formed by the Socialist Union of Forces for Progress (which took 50 seats) and the nationalist Istiqlal Party (which won 48 seats). The PJD would like to see Islamic law applied nationwide, including a ban on alcohol and a provision to have women wear veils. Morocco's largest and most vocal Islamist organization, Justice and Charity, works outside of the electoral process. Justice and Charity formally rejects the king and the Moroccan constitution, and thus is prevented from participating in organized politics as a party. Justice and Charity's leader instructed his followers to boycott the elections entirely. The group is gaining in popularity; estimates place its membership from between 50,000 and 500,000, and it is especially popular among those under age 30.

Moroccan authorities began a crackdown against Islamist groups, including the Salafist Combatants, who committed crimes in the country. Mosques and bookshops were closed, and detentions and arrests of Islamists increased. Critics of the government's actions stated that the crackdown failed to address problems such as poverty and ignorance, which cause radicalism. In June 2002, three Saudis and seven Moroccan nationals, including three women, were arrested and accused of being part of an al-Qaeda plot to

plan terrorist acts in Morocco and against Western ships crossing the Strait of Gibraltar.

On 11 July 2002, Moroccan frontier guards planted the national flag on the uninhabited island of Perejil (Leila in Arabic), claimed by Spain. Spain landed troops to "recapture" the island, which Morocco claimed was equivalent to an act of war. The eviction of the Moroccan soldiers took place without any casualties. The United States helped to negotiate a deal to remove all forces from the island. The incident was one of a series of disputes between Spain and Morocco over a number of issues, including fishing rights, illegal immigration by Moroccans to Spain, the Spanish occupation of Ceuta and Melilla on the northern coast of Morocco, and the status of Western Sahara. Full diplomatic ties were reestablished between Spain and Morocco in January 2003. In 2005, King Juan Carlos of Spain made a state visit to Morocco.

In May 2003, Morocco's largest city, Casablanca, experienced a suicide terrorist attack which left 45 people dead and more than 100 people injured. The bombings were a simultaneous attack on a hotel, two Jewish owned restaurants, and a Jewish cemetery. By August of that same year four men were sentenced to death, two were suicide bombers who survived, and 83 others were imprisoned as fear increased that Islamic extremism was spreading. An organization alleged to have ties to al-Qaeda, the Moroccan Islamic Combat Group, was suspected of the Casablanca terrorist attack.

This group was also suspected in the 11 March 2004 Madrid train bombing, leading to the pursuit and arrest of Moroccan suspects in Spain and throughout Europe.

Natural disaster struck in February 2004 as a 5.1 earthquake struck northern Morocco, killing over 600 people.

In 2003, King Mohammed VI announced an initiative aimed at modernizing Moroccan society by granting new rights to women. He also celebrated the birth of his first son and heir, named Hassan after his grandfather, by ordering the release of over 9,000 convicts and reducing the jail sentences of more than 38,000 inmates. By 2004 parliament passed legislation on women's rights. The king also continued to maintain close ties with other Arab nations, as did his father. In 2003, Saudi Crown Prince Abdullah visited Morocco for talks about Iraq and the Palestinian territories. Mohammed VI further pursued his human rights agenda in 2004 by pardoning 33 prisoners, establishing a "truth commission," the Equity and Reconciliation Commission, headed by a former political prisoner. In hearings, about 200 people gave public testimony about past human rights abuses in Morocco.

After US designation of Morocco as a major non-NATO ally in 2004, Morocco's parliament approved a free trade agreement with the United States in 2005 that was scheduled to go into effect later that year. However, in mid-2005 a protectionist movement sprang up in Morocco as 22 civil-society groups formed a national coalition fighting against the free trade agreement with the United States. In August 2005, an 18-year-old Moroccan was arrested for the creation of the Zotob computer worm. Across the United States, the Zotob worm hindered computer operations of more than 100 companies as it acted on a flaw in the Windows 2000 operating system.

Regarding Western Sahara, efforts were undertaken in the late 1990s to register voters eligible for a referendum to be held in the

region. Morocco stated that approximately 200,000 people were eligible as voters, while Polisario stated only 70,000 people were natives of the territory. In November 2001, King Mohammed VI declared the UN's plan to hold the referendum on Western Sahara "null." Negotiations between the two parties had taken place in 2000 and 2001 under the guidance of former US Secretary of State and current UN envoy to Western Sahara, James Baker, and a "Framework Agreement" was drawn up which would make Western Sahara an autonomous part of Morocco for a five-year period, after which a referendum would be held to determine if the region would become independent. Another option would allow for the division of the territory, with one part going to Morocco and the rest becoming an independent Western Saharan state. In January 2003, Polisario rejected a new proposal for the territory put forward by Baker, which did not guarantee enough autonomy for the group to relinquish its demand for a referendum on independence. However, by July they accepted a peace plan that Morocco still opposed. In September of that year the rebels released 243 Moroccan prisoners. In 2004, when South Africa formally recognized the Polisario, Morocco responded by recalling its ambassador from Pretoria. In a continuing effort to clear the way for a peace settlement in the Western Sahara, the Polisario released their last (404) Moroccan prisoners in August 2005.

¹³GOVERNMENT

The Moroccan crown is hereditary and is passed on to the oldest male descendant in direct line or to the closest collateral male relative. The king, claiming descent from the Prophet Mohammad, is commander of the faithful and the symbol of national unity. He makes all civil and military appointments and signs and ratifies treaties. He can dismiss the parliament (if in session) and bypass elected institutions by submitting a referendum to the people on any major issue or whenever parliament rejects a bill he favors. He presides over the cabinet, and if the integrity of the national territory is threatened or events liable to jeopardize the functioning of Morocco's national institutions occur, he may declare a state of emergency.

The constitution of 1992 was amended by referendum in 1996. The national legislature became bicameral with the lower house elected directly and the upper house consisting of two-thirds of its members elected and one-third appointed by the king. The Chamber of Representatives consists of 325 members directly elected for five-year terms. The Chamber of Advisors consists of 270 members selected by indirect election: 162 represent local authorities, 81 trade chambers, and 27 employees' associations. In an effort to include the opinions of young people, the voting age was lowered from 20 to 18 in 2002. Suffrage is universal.

¹⁴POLITICAL PARTIES

Morocco has a well-developed multiparty system with varying numbers of officially recognized parties and remarkably stable and long-lived leadership.

The largest traditional party is the Istiqlal (Independence) Party, whose leader after its formation in 1943 was Alal al-Fasi. The Istiqlal, once a firm supporter of the throne, now follows a reformist program and backs the king on specific measures only; it had no representation in the government from 1963 to 1977.

The National Union of Popular Forces (Union Nationale des Forces Populaires—UNFP) was formed in September 1959, following a split in the ranks of the Istiqlal in January of that year. At that time, the UNFP was a coalition of left-wing ex-Istiqlalis, trade unionists, resistance fighters, and dissident members of minor political parties and drew support from the modern cities (Casablanca) and the Sous River Valley. Among its leaders were Mehdi bin Barka; Muhammad al-Basri, a leader of the Liberation Army in 1953–55; Abderrahim Bouabid; and Mahjub bin Sadiq, head of the Moroccan Labor Union (Union Marocaine du Travail—UMT). The party was handicapped by factionalism and further weakened by the political neutrality of the UMT after 1963, by the kidnapping and disappearance of Bin Barka in France in 1965, and by other apparent instances of government repression, including the imprisonment of Bin Sadiq in 1967.

In 1970, the UNFP and Istiqlal, having lost some popular support, formed the National Front to boycott the elections. The Front was dissolved in 1972, by which time the split between the political and trade union wings of the UNFP had become open, and in 1973 many UNFP leaders were arrested and tried for sedition in connection with civil disorders and guerrilla activities. The UNFP formally split into two parties in 1974, the more radical trade union wing calling itself the UNFP and the political wing forming the Socialist Union of Popular Forces (Union Socialiste des Forces Populaires—USFP).

The program of the Moroccan Communist Party has often been close to that of the UNFP. From 1969 to 1974, the Communist Party was banned, but since then it has appeared under various names. Two communist parties contested the 1997 elections, the Party of Renewal and Progress (PRP) and the Organization of Action for Democracy and the People (OADP), with the PRP obtaining nine seats in the lower house and seven in the upper house, while the OADP obtained four in the lower house and none in the upper house. The USFP, Istiqlal, PRP, and OADP formed the Democratic Block.

The National Entente block was made up of three parties: the conservative Popular Movement (MP), the conservative National Democratic Party (PND), and the centrist Constitutional Union.

The Center block was made up of the National Rally of Independents (RNI), the Democratic and Social Movement (MDS), and the National Popular Movement (MNP).

In addition, there are various other parties of liberal, socialist, or Islamist orientation, the latter represented by the moderate Constitutional and Democratic Popular Movement (MPCD), which changed its name at the end of 1998 to the Party of Justice and Development (PJD).

King Hassan II sometimes worked through the party system and sometimes ignored it. In 1963, royalist forces united into the Front for the Defense of Constitutional Institutions. A leading party in the Front was the Popular Movement (Mouvement Populaire—MP), the party of Berber mountaineers. Governments formed by Hassan II have consisted of MP members, followers of royalist front parties, and independents and technocrats loyal to the king. Following 1993 elections, which saw Istiqlal and the USFP winning a majority of the elected seats, the king used his power to appoint friendly deputies to the seats he controls. Opposition parties protested by refusing to participate in the government. In 1996, the king submitted for referendum revisions

to the constitution allowing for direct election for all members of parliament, a move greeted with initial suspicion but ultimately heralded as democratic as the 1997 elections for the newly comprised body approached. The various parties formed into Blocks, as listed above, though maintaining separate candidate lists. The results showed 15 parties gaining seats in the lower house and 13 obtaining seats in the upper house.

Twenty-six political parties participated in the 27 September 2002 elections for the Chamber of Representatives. The USFP took 50 seats; Istiqlal won 48; the Justice and Development Party (PJD) won 42; the National Rally of Independents won 41 seats; the Popular Movement took 27; the National Popular Movement took 18; the Constitutional Union won 16; and 15 other parties were represented. Women were guaranteed 10% of the seats. Two new political parties were recognized by the government for the 2002 elections—the Moroccan Liberal Party (PLM) and the Alliance of Liberties (ADL), which aimed to involve the youth and women in political action. The ADL won four seats in the Chamber of Representatives. The Islamist Justice and Development Party trebled the number of its seats in parliament, coming in third behind the USFP and Istiqlal. Justice and Charity, said to be the largest Islamist group, remains banned.

In the 2002 elections, parties were organized in the following blocks: the left-wing block, comprised of the USFP; the Party for Progress and Socialism (PPS), formerly the Communist Party; the Leftist Unified Socialist Party (PGSU), formerly the OADP; and the Socialist Democratic Party. The center-right block is comprised of the Istiqlal Party and the PJD. The Berberist block includes the Popular Movement (MP); the National Popular Movement (MNP); and the Social Democratic Movement (MDS). The conservative block consisted of the National Rally of Independents (RNI) and the Constitutional Union (UC). Driss Jettou was named prime minister. In the 2003 local and district elections, more than 30% of the 23,000 seats were won by the conservative Istiqlal Party and the left-wing USFP. The mainstream Islamist PJD party won less than 3% of the vote.

¹⁵LOCAL GOVERNMENT

Local administration still follows many French and Spanish procedural patterns, but final authority rests with the king through the Ministry of the Interior. Morocco proper has 39 provinces and 8 urban prefectures (including 2 at Rabat-Salé and 5 at Casablanca). Each province and prefecture has a governor appointed by the king. The provinces and prefectures select councils or assemblies, which hold public sessions in the spring and fall. The assemblies are largely restricted to social and economic questions.

The provinces are divided into administrative areas, called cercles, each headed by a superqaid (caidat). Each cercle is subdivided into rural and urban communes, each headed by a qaid or a pasha, respectively, and assisted by a council. Councilors are elected for six-year terms, and each council is composed of 9 to 51 members, depending on the size of the commune. The council president, chosen by secret ballot, presents the budget and applies the decisions of the council. Real power, however, is exercised by the qaid or pasha. The communes are supervised by the Ministry of the Interior, which retains final decision-making authority. As of 2002, there were 1,544 communes in Morocco; 247 are urban and 1,297 are rural. In the 2003 local elections two polling systems

dependent on the number of inhabitants were instituted. In communes with less than 25,000 inhabitants, councilors were elected based on a one-round relative majority; in communes exceeding 25,000 inhabitants, proportional representation was used.

¹⁶JUDICIAL SYSTEM

Morocco has a dual legal system consisting of secular courts based on French legal tradition, and courts based on Jewish and Islamic traditions.

The secular system includes communal and district courts, courts of first instance, appellate courts, and a Supreme Court. The Supreme Court is divided into five chambers: criminal, correctional (civil) appeals, social, administrative, and constitutional. The Special Court of Justice may try officials on charges raised by a two-thirds majority of the full Majlis. There is also a military court for cases involving military personnel and occasionally matters pertaining to state security. The Supreme Council of the Judiciary regulates the judiciary and is presided over by the king. Judges are appointed on the advice of the council. Judges in the secular system are university-trained lawyers. Since 1965 only Moroccans may be appointed as judges, and Arabic is the official language of the courts.

There are 27 Sadad courts, which are courts of first instance for Muslim and Jewish personal law. Criminal and civil cases are heard, and cases with penalties exceeding a certain monetary amount may be appealed to regional courts. The Sadad courts are divided into four sections: Shariah; rabbinical; civil, commercial, and administrative sections; and criminal.

¹⁷ARMED FORCES

Total Moroccan active military strength in 2005 was 200,800 personnel with reserves numbering 150,000. The Army had 180,000 personnel, the Navy 7,800 (including 1,500 Marines), and the Air Force 13,500 active personnel. The Army was equipped with 540 main battle tanks, of which 200 were in storage, 116 light tanks, 384 reconnaissance vehicles, 70 armored infantry fighting vehicles, 765 armored personnel carriers and 2,892 artillery pieces. The Navy's major vessels included three frigates and 27 patrol/coastal ships and boats. The Air Force had 89 combat capable aircraft, including 66 fighters. The service also operated 19 assault helicopters. Paramilitary forces totaled 50,000 personnel, which included a 20,000 member gendarmerie force. The Polisario Front opposition forces were estimated between 3,000–6,000. Moroccan troops were stationed in five countries on peacekeeping missions. The 2005 defense budget totaled \$2.07 billion.

¹⁸INTERNATIONAL COOPERATION

Morocco became a member of the United Nations on 12 November 1956 and participates in ECA and several nonregional specialized agencies, such as the FAO, ILO, IAEA, the World Bank, IMO, UNSECO, UNHCR, UNIDO, and the WHO. The nation is a member of the African Development Bank, the Arab Bank for Economic Development in Africa, the Arab Fund for Economic and Social Development, the Arab Maghreb Union, the European Bank for Reconstruction and Development, the Organization of the Islamic Conference (OIC), G-77, the Community of Sahel and

Saharan States (CENSAD), and the Arab League. Morocco is an observer in the OAS and a partner in the OSCE.

In recent decades, Morocco has pursued a policy of nonalignment and has sought and received aid from the United States, Western Europe, and the former USSR. Relations with Algeria and Libya have been tense, especially since Morocco's takeover of the Western Sahara. In 1988, UN Secretary General Perez de Cuellar negotiated with Morocco and Polisario (a group seeking sovereignty for the Western Sahara as the Saharan Arab Democratic Republic) to accept a cease-fire and to hold a referendum for the territory to determine whether it will be independent of integrate with Morocco. Although the vote was scheduled for 1992, it has been blocked by disagreements over voter eligibility, and sovereignty was unresolved as of 2005. The United Nations Mission for the Referendum in Western Sahara (MINURSO, est. 1991) is supported by 24 countries. In 1989, Morocco restored relations with Algeria; it maintains relations with Saudi Arabia and the other Gulf states and condemned the Iraqi invasion of Kuwait.

In environmental cooperation, Morocco is part of the Basel Convention, Conventions on Biological Diversity and Whaling, Ramsar, CITES, the London Convention, the Kyoto Protocol, the Montréal Protocol, MARPOL, the Nuclear Test Ban Treaty, and the UN Conventions on Climate Change and Desertification.

¹⁹ECONOMY

The major resources of the Moroccan economy are agriculture, phosphates, and tourism. Sales of fish and seafood are important as well. Industry and mining contribute over one-third of the annual GDP. Morocco is the world's third-largest producer of phosphates (after the United States and China), and the price fluctuations of phosphates on the international market greatly influence Morocco's economy. Tourism and workers' remittances have played a critical role since independence. The production of textiles and clothing is part of a growing manufacturing sector that accounted for approximately 34% of total exports in 2002, employing 40% of the industrial workforce. The government wishes to increase textile and clothing exports from \$1.27 billion in 2001 to \$3.29 billion in 2010. Following the expiration of the world multifiber agreement in 2005, however, the textile and apparel sector was expected to contract.

The high cost of imports, especially of petroleum imports, is a major problem. Another chronic problem is unreliable rainfall, which produces drought or sudden floods; in 1995, the country's worst drought in 30 years forced Morocco to import grain and adversely affected the economy. Another drought occurred in 1997, and one in 1999–2000. Reduced incomes due to drought caused GDP to fall by 7.6% in 1995, by 2.3% in 1997, and by 1.5% in 1999. During the years between drought, good rains brought bumper crops to market. Good rainfall in 2001 led to a 5% GDP growth rate. Morocco suffers both from high unemployment and a large external debt estimated at around \$15.6 billion in 2005.

Morocco suffers from poverty, urban overcrowding, inadequate housing infrastructure, and illiteracy, which reaches 83% for women in rural areas. The unemployment rate was estimated at 10.4% at the end of 2004, but that figure masks higher rates in urban areas (18%) and among college graduates (24%). The inflation rate stood at 1.4% in 2004 and was forecast to reach 1.9% in 2005, due to higher food and fuel prices. The real GDP growth rate in

2005 was estimated at 1.8%, down from 3.7% in 2004 and 5.2% in 2003. This fall in the growth rate was largely due to a slowdown in the agricultural sector, which employs 43% of the population.

Morocco and the United States in 2004 negotiated a free trade agreement that immediately eliminated tariffs on 95% of bilateral trade, with the remaining tariffs to be eliminated over the next nine years. Morocco also has a free trade agreement with the EU. The country is pursuing privatization of state-owned enterprises, including in the energy, water, and telecommunications sectors. Between 1993 and 2005, 66 Moroccan state-owned enterprises were fully or partially privatized, including the tobacco distribution company Régie des Tabacs, Banque Centrale Populaire, and 35% of Maroc Telecom to Vivendi.

²⁰INCOME

The US Central Intelligence Agency (CIA) reports that in 2005 Morocco's gross domestic product (GDP) was estimated at \$139.5 billion. The CIA defines GDP as the value of all final goods and services produced within a nation in a given year and computed on the basis of purchasing power parity (PPP) rather than value as measured on the basis of the rate of exchange based on current dollars. The per capita GDP was estimated at \$4,300. The annual growth rate of GDP was estimated at 1.8%. The average inflation rate in 2005 was 2.1%. It was estimated that agriculture accounted for 21.7% of GDP, industry 35.7%, and services 42.6%.

According to the World Bank, in 2003 remittances from citizens working abroad totaled \$3.614 billion or about \$120 per capita and accounted for approximately 8.3% of GDP. Foreign aid receipts amounted to \$523 million or about \$17 per capita and accounted for approximately 1.2% of the gross national income (GNI).

The World Bank reports that in 2003 household consumption in Morocco totaled \$28.60 billion or about \$950 per capita based on a GDP of \$43.7 billion, measured in current dollars rather than PPP. Household consumption includes expenditures of individuals, households, and nongovernmental organizations on goods and services, excluding purchases of dwellings. It was estimated that for the period 1990 to 2003 household consumption grew at an average annual rate of 2.9%. In 2001 it was estimated that approximately 33% of household consumption was spent on food, 16% on fuel, 5% on health care, and 15% on education. It was estimated that in 1999 about 19.0% of the population had incomes below the poverty line.

²¹LABOR

Morocco's workforce was estimated in 2005 at 11.19 million. In 2003, an estimated 40% were in the agricultural sector, 45% in services, and the remaining 15% in industry. The unemployment rate was estimated at 10.5% in 2005.

Although the law provides for the right to form unions, the government interferes with the labor movement. Morocco's 17 trade unions are organized within three federations, and represent about half a million of the country's estimated nine million workers. Employees have the right to strike after engaging in arbitration. Work stoppages do occur, but security forces sometimes break up striking workers. Collective bargaining is utilized on a limited basis.

The 48-hour workweek is established by law, and overtime pay rates apply to all work in excess of 48 hours. At least one day of rest

must be granted per week. In 2002, the minimum wage was \$162 per month for industry and commerce and about \$8 per day in agriculture. The minimum wage is not effectively enforced in the informal sector, and even the government pays less in the lowest civil service grades. There is also legislation covering health, sanitation, and safety standards for a small number of workers.

²²AGRICULTURE

Some 9,376,000 hectares (23,168,000 acres), or 21% of the total land area, is arable (excluding Western Sahara). About 43% of arable land is devoted to cereals, 7% to plantation crops (olives, almonds, citrus, grapes, dates), 3% to pulses, 2% to forage, 2% to vegetables, 2% to industrial crops (sugar beets, sugarcane, cotton) and oilseeds, and 42% was fallow. The bulk of the indigenous population carries out traditional subsistence farming on plots of less than five hectares (12 acres). A temperate climate and sufficient precipitation are especially conducive to agricultural development in the northwest. In 2003, agriculture (together with forestry and fishing) accounted for 17% of GDP.

Morocco is essentially self-sufficient in food production. Grain plantings are typically triggered by autumn rainfall and last through mid-January. Irregularity in rainfall necessitates the importation of grains during drought years. As a result of the worst drought in decades, Morocco's cereal crop in 1995 was only one quarter of the average annual amount during the previous 10 years. Pulse, vegetable, and citrus production were also devastated. However, in 1996 Morocco received the highest levels of rainfall in 30 years, leading to record grain production. The principal export crops are citrus fruits and vegetables. The estimated output of principal crops (in thousands of tons) in 2004 was as follows: sugar beets, 4,560; wheat, 5,540; barley, 2,760; sugarcane, 992; tomatoes, 1,201; potatoes, 1,440; oranges, 719; olives, 470; corn, 224; sunflowers, 54; and peanuts, 49.

The government distributed some 500,000 hectares (1,235,500 acres) of farmland formerly owned by European settlers to Moroccan farmers in the late 1960s and the 1970s. To encourage Moroccans to modernize the traditional sector, the Agricultural Investment Code of 1969 required farmers in irrigated areas to meet the minimum standards of efficiency outlined by the government or lose their land. These standards applied to all farms of five hectares (12 acres) or more.

Dams and irrigation projects were begun under French rule and have continued since independence. In traditional areas, irrigation is by springs and wells, diversion of streams, and tunnels from the hills, as well as by modern dams and reservoirs. There are dams and irrigation projects on most of the country's major rivers, including the Sebou River in the northwest, which, along with its tributaries, accounts for some 45% of Morocco's water resources. Continued widespread variation in rainfall continues to produce serious droughts and occasional flash floods. In January 1994, the Kuwaiti Economic Development Fund agreed to lend \$60 million to the Moroccan government to help finance an irrigation project in the Haouz and Tassaout region of southern Morocco, which will provide irrigation services for 200,000 small farmers. Morocco had 1.45 million irrigated hectares (3.6 million acres) of agricultural land in 2003.

²³ANIMAL HUSBANDRY

Livestock raising contributes about one-third of agricultural income. Livestock fares poorly on the overgrazed pasture, and periods of drought reduce growth on an estimated 20.9 million hectares (51.6 million acres) of permanent pastureland as well as the output of fodder crops. In 2005, estimated livestock population was 17 million sheep, 5.3 million goats, and 2.7 million head of cattle. There were an estimated 985,000 donkeys, 525,000 mules, 36,000 camels, 8,000 pigs, and 137 million chickens in 2005. In 2005, production of beef and mutton was estimated at 148,000 tons; and poultry, 280,000 tons. Output of cow's milk was about 1.3 million tons in 2005, along with 230,000 tons of eggs. Even though most of the import licensing system has been abolished, licenses are still required for imported livestock and animal genetic materials, in an effort to protect local production.

²⁴FISHING

Fishing, which has been a major industry since the 1930s, is centered in Agadir, Safi, and Tan-Tan. In some years, Morocco is the world's largest producer of the European sardine (Sardina pilchardus). Coastal fishing accounts for about 86% of production; deepsea fishing, 13%; and algae cultivation and aquaculture, 1%.

Landings from coastal waters totaled 885,131 tons in 2003, twenty-fourth in the world and the highest in Africa. Sardines accounted for 659,208 tons (74%) that year. The waters off Western Sahara are particularly rich in seafood. Coastal fishing supplies the Moroccan fish processing industry, which is concentrated in the southern cities of Layoun, Tan Tan, Tarfaya, and Agadir. The canning industry processes mostly sardines and to a lesser extent mackerels and anchovies. Many of the plants use obsolete equipment, and there is currently no government support to develop and introduce new technology to the industry.

The deep-sea catch consists mostly of cephalopods (such as octopus, squid, and cuttlefish), hake, sea bream, sole, and shrimp. Cephalopod deep-sea landings in 2004 included 23,000 tons of octopus, 1,200 tons of squid, and 6,000 tons of cuttlefish. The deep-sea cephalopod fishing fleet comprises some 290 active trawlers and accounts for two-thirds of the cephalopod catch. These trawlers can stay out to sea for up to three months. Nearly all deep-sea production is sorted, frozen in vessels, and exported upon arrival; Japan is the major buyer of Moroccan octopus.

Aquacultural production consists mainly of seabass, sea bream, oysters, tuna, and eel, which are produced for export to Europe. The principal aquaculture farms are located in Nador and Hoceima on the Mediterranean Sea, Oulidida on the Atlantic Ocean, and Azrou on an inland lake.

Much of the fish catch is processed into fish meal, fertilizer, and animal fodder. In 2003, \$988.6 million of fish products were exported primarily to the EU nations, Japan, and the United States. Deep-sea fishing is expected to become more important, because the EU is committed to reducing its fishing fleet size. Moroccan fish companies are expected to play a larger role in the world cephalopod market in the future. There is concern, however, that overfishing during one year may result in smaller catches in the future.

²⁵FORESTRY

Forests cover about 6.8% of the land area and provide subsistence for families engaged in cork gathering, wood cutting, and other forestry occupations. Cork, the principal forest product, is grown on 198,000 hectares (489,000 acres) of state-owned cork oak forests, which amounts to around 9% of the world's cork forest acreage. Annual production is usually around 15,000 tons, 4% of world production. Other commercial trees are evergreen oak, thuja, argan, and cedar. Esparto grass and vegetable fiber are other important forest products. Artificial plantings of more than 45,000 hectares (111,000 acres) of eucalyptus trees furnish the raw materials for a rapidly expanding cellulose textile industry. Production of roundwood in 2004 was 885,000 cu m (31 million cu ft), with 42% used as fuel wood. Trade in forest products that year amounted to \$455 million in imports and \$126.4 million in exports.

Reforestation has become a major goal of the government; the 1981–85 development plan proposed to reforest about 25,000 hectares (62,000 acres) annually; actual reforestation was about 13,000 hectares (32,000 acres) per year. Between 1990 and 2000, the area of forests and woodlands remained essentially unchanged.

²⁶MINING

Morocco was the third-largest producer of phosphate rock (behind the United States and China), had 88.5 billion tons in proved reserves, and was the largest phosphate exporter. The 2003 output of phosphate rock, including by Western Sahara, was 222.877 million tons (gross weight). All phosphate was produced by the state-owned Office Chérifien des Phosphates, founded in 1920, which was responsible for managing and controlling all aspects of phosphate mining. The combined capacity of the main facilities—at Youssoufia, Benguerir, BouCraa, Sidi Chenan, and Khouribga—was 27 million tons per year.

Morocco also had significant deposits of copper ore and produced 17,539 metric tons in 2003 (gross weight concentrates), down from 17,799 metric tons in 2002. Iron ore production (gross weight) in 2003 was 4,019 metric tons, down from 8,736 metric tons in 2002. Other minerals produced in 2003 included: lead (gross weight concentrate, 54,779 metric tons); barite (356,394 metric tons); rock salt (estimated at 200,000 metric tons); and acid-grade fluorspar (81,255 metric tons, down from 94,911 metric tons in 2002) In addition, Morocco produced antimony, cobalt, gold, mercury, silver, arsenic trioxide, bentonite, hydraulic cement, feldspar, fuller's earth (smectite), gypsum, mica, montmorillonite (ghassoul), phosphoric acid, marine salt, talc and pyrophyllite, and a variety of crude construction materials. Morocco also had the capacity to produce zircon, and had the only anthracite mine in the Mediterranean area—Jerada, in the Oujda region.

Plans called for increased domestic processing of phosphate into phosphoric acid for export. The government owned the subsoil mineral rights for all minerals. Exploration and new discoveries of oil and gas would yield sulfur and ammonia, which were needed for phosphate fertilizers. A four-year plan to upgrade the country's railway network was launched in 2000 to handle increased ridership by tourists and the needs of the phosphate industry. The plan, financed by the European Investment Bank and the Japanese Bank for International Cooperation, would lay an extra track between Meknès and Fès.

²⁷ENERGY AND POWER

Morocco has only small deposits of oil and natural gas. However, since many of its sedimentary basins have yet to be explored, those figures could rise.

Morocco, as of 1 January 2005, had proven crude oil and natural gas reserves of 1.6 million barrels, and 43 billion cu ft, respectively. In 2004, oil output totaled an estimated 500 barrels per day. Morocco has two oil refineries, the Samir and Sidi Kacem. The two facilities have a combined refining capacity, as of 1 January 2005, of 155,000 barrels per day. The Samir refinery produces 80% t60 90% of the country's refined petroleum products. In 2002 there was an extensive fire and flood damage at the Samir refinery. Capacity was quickly restored to 60%, and in 2004 returned to near full-capacity production levels.

Coal imports in 2002 amounted to 5,648,000 million short tons, all of it hard coal.

Electricity production has grown rapidly, from 1.935 billion kWh in 1970 to 16.235 billion kWh in 2002, of which 93.6% was from fossil fuels and 5% came from hydropower, with the remainder from alternative sources. Electric power generating capacity in 2002 came to 4.878 million kW, of which 72% was dedicated to conventional thermal fuels and 26.6% to hydroelectric sources. Alternative sources accounted for the remaining capacity.

²⁸INDUSTRY

In 2004, industry accounted for 35.7% of GDP. Leading industrial sectors in 2006 were phosphate rock mining and processing, food processing, leather goods, textiles, and construction. Morocco holds the world's largest phosphate reserves, and is the world's third-largest phosphate producer, after the United States and China.

The manufacturing sector produces light consumer goods, especially foodstuffs, beverages, textiles, matches, and metal and leather products. Heavy industry is largely limited to petroleum refining, chemical fertilizers, automobile and tractor assembly, foundry work, asphalt, and cement. Many of the processed agricultural products and consumer goods are primarily for local consumption, but Morocco exports canned fish and fruit, wine, leather goods, and textiles, as well as such traditional Moroccan handicrafts as carpets and brass, copper, silver, and wood implements.

There are two oil refineries, one at Mohammedia and one at Sidi Kacem, with a total refining capacity of 155,000 barrels per day. There are also several petrochemical plants, a polyvinyl chloride factory, and many phosphate-processing plants. The Mahgreb-EU pipeline has been operating since 1996. There are four plants assembling cars and small utility vehicles: Renault Moroc, Sopriam, Somaca, and Smeia. A number of cement factories are also in operation. The Safi industrial complex, opened in 1965, processes phosphates from Youssoufia, pyrrhotites from Kettara, and ammonia.

Ownership in the manufacturing sector is largely private, but the government owns the phosphate-chemical fertilizer industry and much of the sugar-milling capacity, through either partnership or joint financing. It is also a major participant in the car and truck assembly industry and in tire manufacturing.

²⁹SCIENCE AND TECHNOLOGY

Research institutions include the Scientific Institute (founded in 1920), in Rabat, which does fundamental research in the natural sciences, and the Scientific Institute of Maritime Fishing (founded in 1947), in Casablanca, which studies oceanography, marine biology, and topics related to development of the fishing industry. Nine universities and colleges offer degrees in basic and applied sciences. In 1987–97, science and engineering students accounted for 41% of college and university enrollments. In 2002, Morocco's high technology exports totaled \$439 million, or 11% of its' manufactured exports.

³⁰DOMESTIC TRADE

Consumer-ready products are freely traded by the private sector through companies that distribute them to wholesalers, distributors, or directly to retailers. The government intervenes directly in domestic trade through price subsidies at the retail level for staples such as flour, vegetable oil, and sugar. The government has planned to phase out these subsidies over an extended period in order to avoid social unrest. Support prices, once a major incentive to promoting government-supported crops, have been eliminated.

Casablanca, the chief port, is the commercial center of Morocco. Other principal distribution centers include Safi, Agadir, and Tangier. Wet markets are open-air produce markets common in rural and urban areas. Central markets are found in major cities and contain many small shops selling mainly domestic products. Numerous family-operated grocery outlets are scattered throughout the country and are where food products are typically sold in Morocco. There are also a growing number of supermarkets in major metropolitan areas; over half of them are in Casablanca and Rabat. Retail establishments include department stores in the main cities and shops and specialty stores. Bazaars cater especially to the tourist trade. The first franchise, Pizza Hut, was established in 1992. There are now about 85 franchise firms in the country offering a wide variety of goods and services. Principal advertising media are newspapers, motion picture theaters, radio, television, and posters.

Business hours are generally from 8 or 8:30 AM to 6:30 PM, with a two-hour lunch break, but some shops stay open later. Large stores are open from 9 AM to 1 PM and from 3 to 7 PM. Souks are open Monday to Sunday from 8:30 AM to 1 PM and from 2:30 to 6 PM.

³¹FOREIGN TRADE

As part of the government's trade liberalization process, a widespread antismuggling campaign has sharply reduced the amount of goods illegally entering Morocco. A large amount of hashish illegally exits the country.

The largest export receipts come from the garment sector. Morocco exports a large amount of foodstuffs, including shellfish, fruit and nuts, fish, and vegetables. Other exports include inorganic fertilizers and chemicals. Morocco produces about one-third of the world's crude fertilizers exports.

In 2004, exports were divided up into the following categories: food, beverages, and tobacco, 15.3%; semi-processed goods, 27.3%; and consumer goods, 37.2%. Imports were divided up as

Principal Trading Partners – Morocco (2003)

(In millions of US dollars)

Country	Exports	Imports	Balance
World	8,777.2	14,230.6	-5,453.4
France-Monaco	3,004.7	2,927.2	77.5
Spain	1,566.0	1,764.2	-198.2
United Kingdom	639.3	560.2	79.1
Italy-San Marino-Holy See	452.2	1,013.1	-560.9
Germany	345.3	740.1	-394.8
India	273.3	164.1	109.2
United States	246.0	578.1	-332.1
Netherlands	221.7	338.8	-117.1
Belgium	193.3	278.2	-84.9
Brazil	181.9	268.2	-86.3

(...) data not available or not significant.

SOURCE: 2003 International Trade Statistics Yearbook, New York: United Nations, 2004.

follows: food, beverages, and tobacco, 8.7%; energy and lubricants, 16.4%; capital goods, 22.6%; semi-processed goods, 23.3%; consumer goods 22.6%.

Morocco's major markets in 2004 were: the EU (75.4% of all exports), India (3.4%), the United States (2.9%), and Brazil (2.1%). Morocco's major suppliers in 2004 were: the EU (59.1% of all imports), Saudi Arabia (5%), and the United States (4.1%). Of Morocco's EU trading partners, France is the largest, absorbing 33.6% of Morocco's exports and providing 18.2% of its imports. Spain and Italy are Morocco's second- and third-largest EU trading partners.

³²BALANCE OF PAYMENTS

Remittances from Moroccans working abroad, foreign aid, and a growing tourist industry have helped to offset chronic trade defi-

(In millions of US dollars)			
Current Account		1,552.0	
Balance on goods	-4,345.0		
Imports	-13,117.0		
Exports	8,771.0		
Balance on services	2,617.0		
Balance on income	-792.0		
Current transfers	4,073.0		
Capital Account		-10.0	
Financial Account		-3,316.	
Direct investment abroad	-13.0		
Direct investment in Morocco	88.0		
Portfolio investment assets			
Portfolio investment liabilities	8.0		
Financial derivatives			
Other investment assets	-869.0		
Other investment liabilities	-2,529.0		
Net Errors and Omissions		-288.0	
Reserves and Related Items		2,062.0	
() data not available or not significa	ant		

cits. In recent years, Morocco has turned increasingly to foreign borrowing to meet its financial needs.

In 2005, Morocco's exports were valued at \$9.472 billion; imports were valued at \$18.15 billion. The current-account balance was estimated at -\$607.5 million.

³³BANKING AND SECURITIES

The Bank of Morocco (Bank al-Maghrib), the central bank, has the sole privilege of note issue. It is required to maintain a gold or convertible-currency reserve equal to one-ninth of its note issue. The Ministry of Finance is responsible for the organization of banking and the money market. In February 1996 the central bank gave clearance for banks and finance houses to issue corporate bonds. Consumer credit companies are expected to be the first to take advantage of the new ruling. Other reforms scheduled for 1996 included a secondary market in public debt, an interbank foreign exchange market, and the launch of privatization bonds and global depository receipts (GDRs). As of 1997, only the interbank foreign exchange market had been implemented. Commercial banks were permitted to buy and sell foreign currency at market-determined rates, where previously foreign exchange rates were fixed on a daily basis by the central bank. The dirham was fully convertible in 1999.

Commercial banks must have 51% domestic majority ownership; some foreign banks were Moroccanized in 1975. There were 16 commercial banks in 2002, most of which were partly owned by European banks. The largest private commercial bank is the Banque Commerciale du Maroc (BCM), which is 32% owned by foreign banks, including Banco Central Hispano, Credito Italiano, and Crédit Commercial de France. Another important commercial bank was Wafa Bank, with a 10% share of deposits in 1999. Wafa Bank owned half of a year 2000 banking venture with Senegal to offer services to ECOWAS countries. The three largest banks account for over 60% of banking assets and deposits.

Public sector financial organizations specializing in development finance include the National Bank for Economic Development, Moroccan Bank for Foreign Trade, National Agricultural Credit Bank, and Deposit and Investment Fund. Also instrumental in development finance is the Bureau of Mineral Exploration and Participation, which has participatory interests in the production of all coal, petroleum, lead, and manganese. The National Bank for Economic Development, established in 1959, has been particularly active in financing manufacturing. The Agricultural Credit Bank makes loans to credit organizations, public institutions, and cooperatives. Private individuals borrow from local agricultural credit banks or from the agricultural credit and provident societies.

The International Monetary Fund reports that in 2001, currency and demand deposits—an aggregate commonly known as M1—were equal to \$22.1 billion. In that same year, M2—an aggregate equal to M1 plus savings deposits, small time deposits, and money market mutual funds—was \$29.6 billion. The money market rate, the rate at which financial institutions lend to one another in the short term, was 4.44%. The discount rate, the interest rate at which the central bank lends to financial institutions in the short term, was 4.71%.

The stock exchange (Bourse des Valeurs) at Casablanca, established in 1929, handles mostly European and a few North African

issues. The Casablanca stock market underwent a program of reform designed to attract increased interest from overseas and local investors. In 1993 the government approved legislation to turn the bourse into a private company with stock held by brokers, to create new stock-trading bodies and to channel the funds of small savers into share issues and unit trusts. In 1995, France agreed to finance further improvements, modeling the exchange on the Paris bourse and introducing computerization. In 2001, the stock exchange had 55 companies listed and a \$9.1 billion capitalization. As of 2004, a total of 52 companies were listed on the Bourse des Valeurs de Casablanca, which had a market capitalization of \$25.064 billion.

³⁴INSURANCE

In 1995, the government stepped in to rescue the ailing insurance industry after studies uncovered financial difficulties in a number of firms. The authorities stepped in to prevent collapses which could affect related financial services such as savings and investment, as well as the interlinked banking sector. However, in September 1995, the government abandoned its attempts to restructure five state insurance companies and put them into liquidation. The companies, then already in temporary receivership, were Compagnie Atlantique d'assurances et de réassurances, Arabia Insurance Co., Assurances la victoire, Assurances la renaissance, and Réunion marocaine d'assurances et de réassurances (Rémar). Their combined losses are estimated at up to \$550 million, mostly accumulated through pay-outs on car insurance, where the high accident rate had not been adequately reflected in premiums. Outstanding policies were transferred to the state finance company, Caisse de dépôt et de gestion (CDG). A new code has since been drawn up for insurance companies establishing reserve requirements similar to those applying to the banking sector. In 2000, the insurance companies AXA-Al Amane and CAA announced a merger that created insurance giant AXA Assurance Maroc. In 2003, the value of all direct insurance premiums written totaled \$1.288 billion, of which nonlife premiums accounted for \$927 mil-

Public Finance – Morocco (1999)	
(In millions of dirhams, central government figures)

Revenue and Grants	102,436	100.0%
Tax revenue	81,118	79.2%
Social contributions	8,962	8.7%
Grants		
Other revenue	12,356	12.1%
Expenditures	112,488	100.0%
General public services	45,563	40.5%
Defense	14,530	12.9%
Public order and safety	7,817	6.9%
Economic affairs	9,070	8.1%
Environmental protection		
Housing and community amenities	505	0.4%
Health	3,627	3.2%
Recreational, culture, and religion	913	0.8%
Education	20,003	17.8%
Social protection	10,460	9.3%

(...) data not available or not significant.

SOURCE: Government Finance Statistics Yearbook 2004, Washington, DC: International Monetary Fund, 2004.

lion. AXA Assurance Maroc was Morocco's top nonlife and life insurer in 2003 with gross written nonlife premiums of \$154.6 million, and gross written life insurance premiums of \$88.1 million.

³⁵PUBLIC FINANCE

The Moroccan government announced plans in 1999/2000 to cut the budget deficit by one-third, in order to encourage investment and job creation. By 1998, only 56 of 114 companies slated for privatization had been sold, and the rest had been withdrawn from sale. The government did not depend on privatization revenues for funds, rather on the ownership of the phosphates industry. Nearly 50% of the state budget was spent on public sector salaries, and 25% on debt servicing in 1999. Some privatization has taken place in recent years, however, including the government's sale of 35% of the state operator Maroc Telecom and the liberalization of rules governing oil and gas exploration.

The US Central Intelligence Agency (CIA) estimated that in 2005 Morocco's central government took in revenues of approximately \$12.9 billion and had expenditures of \$16.7 billion. Revenues minus expenditures totaled approximately -\$3.8 billion. Public debt in 2005 amounted to 72.3% of GDP. Total external debt was \$15.6 billion.

The International Monetary Fund (IMF) reported that in 1999, the most recent year for which it had data, central government revenues were DH102,436 million and expenditures were DH112,488 million. The value of revenues in US dollars was us\$10,448 million and expenditures us\$11,474 million, based on a official exchange rate for 1999 of us\$1 = DH9.804 as reported by the IMF. Government outlays by function were as follows: general public services, 40.5%; defense, 12.9%; public order and safety, 6.9%; economic affairs, 8.1%; housing and community amenities, 0.4%; health, 3.2%; recreation, culture, and religion, 0.8%; education, 17.8%; and social protection, 9.3%.

³⁶TAXATION

As of 2005, the professional profits and gains tax, at 35% since 1 January 1996 (except for insurance and banking institutions taxed at the previous rate of 39.6%), is the most important tax in Morocco, and can be assessed on either annual turnover or on net annual profits. The minimum tax in 2005 was 0.5% of turnover or 1,500 dirhams (about \$162), whichever was greater. Nonresident companies under contractual arrangements can opt for an alternative tax amounting to 8% of their contracts. The capital gains are taxed at 35%. Dividends are subject to 10% withholding which can be used as a tax credit. Branches of foreign companies are subject to the same taxes as Moroccan companies.

All wage earners are liable to a progressive tax on salaries, remunerations, and allowances under the General Income Tax (IGR). There are several types of deductions that can be applied in calculating an individual's taxable base income. There are also social security taxes and supplementary taxes on professional and rental income.

The main indirect tax is Morocco's value-added tax (VAT) with a standard rate of 20%, but with various reduced rates from 7% to 14% for more basic goods and services. As of 1 July 2001 imported barley was exempted from VAT.

³⁷CUSTOMS AND DUTIES

The policy of import liberalization that began in 1967, has continued and new commodities have been added to the list of items not subject to quotas. In the 1970 general import program, items not subject to quotas accounted for 75% of the imports. Most goods do not require import licenses. As of 2005, duties were as low as 2.5% and as high as 329% for frozen lamb meat. Import duties on food average 80%, which makes the price of imported consumer foodstuffs unaffordable for the average Moroccan. Value-added taxes are levied at 0–20%. Certain transactions have lower rates of 7% and 14%. Import taxes on machinery and equipment are 2.5% or 10%. Export taxes were discontinued in 1971.

Agreements between Morocco and the European Community (now the European Union) have provided for mutual tariff concessions. Citrus tariffs were cut 80% by the European Community by the mid-1970s; tariffs on canned fruit and vegetables were reduced more than 50%; and fish products, wine, olive oil, and cereals were given special concessions. In return, Morocco reduced its minimum tariffs by 30% and adjusted quotas on imports to Morocco.

The import tariff does not apply within the free zone of the Port of Tangier.

38 FOREIGN INVESTMENT

Foreign investment declined somewhat during the 1960s and 1970s because of political uncertainty and the government's Moroccanization policy requiring majority Moroccan ownership of foreign banks, trading companies, insurance firms, and small manufacturing plants. Many foreign firms either sold out or closed down before 30 September 1974, the first deadline for compliance with Moroccanization policies. In an effort to attract foreign capital, the government passed a new investment code in August 1973 that offered substantial tax concessions to private investors. To encourage badly needed foreign investment, a revised code introduced in 1982 permitted foreign investors 100% ownership of local companies in certain sectors and unrestricted transfer of capital. The effective repent in 1990 of the Moroccanization law and regulatory changes, including tax breaks and streamlined approval procedures, led to a more than threefold increase in foreign investment inflows in the four years following its enactment.

A new investment code was passed in 1995 that provided income tax breaks for investments in certain regions, crafts and export industries; and import duty reductions; especially during the first five years of operation. It also contained foreign exchange provisions that favored foreign investors.

In 1997, annual foreign direct investment (FDI) inflows reached over \$1 billion, but then fell to \$333 million in 1998. FDI inflow in 1999 rose to a near-record of almost \$850 million mainly accounted for by two large investments: Telefonica of Spain and Telecom Portugal for mobile phones and Coca-Cola for bottling plants at Fès and Marrakech. In 2000, there was a 76% decrease in FDI inflow to Morocco to \$201 million, but in 2001 inward FDI was a record \$2.66 billion, due primarily to Vivendi Universal's \$2.1 billion purchase of a 35% share of Maroc Telecom.

The US-Morocco Free Trade Agreement (FTA), negotiated in 2004, is geared toward encouraging more US investors to take advantage of duty-free access to both the US and European markets.

In addition to tariff elimination, the FTA with Morocco includes investment provisions and commitments to increase access to the Moroccan services sector for American firms.

FDI totaled \$8.4 billion from 1967–2001. In 2003, FDI inflows amounted to \$2.43 billion. Spain was by far the largest foreign private investor in Morocco in 2003 (\$1.896 billion), followed by France (\$316.9 million), the United States (\$53.1 million), and Switzerland (\$37.5 million).

³⁹ECONOMIC DEVELOPMENT

Government policy stresses expansion and development of the economy, essentially through foreign investment. Morocco decided to abide by the International Monetary Fund's (IMF's) Article VIII, thus beginning the privatization of 112 public entities—mainly manufacturing enterprises, hotels, and financial institutions—slated for divestiture under the 1989 privatization law. Keeping major industries under government control, Morocco proceeded to open up investment only partially, keeping the majority of revenues from the phosphates and mining, banking and securities industries. Between 1993 and 2005, 66 Moroccan stateowned industries were fully or partially privatized, including the tobacco distribution company, Régie des Tabacs, Banque Centrale Populaire, and 35% of Maroc Telecom to Vivendi (an additional 16% was due to be sold in 2005).

Morocco instituted a series of development plans to modernize the economy and increase production during the 1960s. Net investment under the five-year plan for 1960–64 was about \$1.3 billion. The plan called for a growth rate of 6.2%, but by 1964 the growth rate had only reached only 3%. A new three-year plan (1965–67) targeted an annual growth rate of 3.7%. The main emphasis of the plan was on the development and modernization of the agricultural sector. The five-year development plan for 1968–72 called for increased agriculture and irrigation. The development of the tourist industry also figured prominently in the plan. The objective was to attain an annual 5% growth rate in gross domestic product (GDP); the real growth rate actually exceeded 6%.

Investment during the 1970s included industry and tourism development. The five-year plan for 1973–77 envisaged a real economic growth of 7.5% annually. Industries singled out for development included chemicals (especially phosphoric acid), phosphate production, paper products, and metal fabrication. Tourist development was also stressed. In 1975, King Hassan II announced a 50% increase in investment targets to allow for the effects of inflation. The 1978–80 plan was one of stabilization and retrenchment, designed to improve Morocco's balance-of-payments position, but the 4% annual growth rate achieved was disappointing.

The ambitious five-year plan for 1981–85, estimated to cost more than \$18 billion, aimed at achieving a growth rate of 6.5% annually. The plan's principal priority was to create some 900,000 new jobs and to train managers and workers in modern agricultural and industrial techniques. Other major goals were to increase production in agriculture and fisheries to make the country self-sufficient in food, and to develop energy (by building more hydroelectric installations and by finding more petroleum and other fossil fuels), industry, and tourism to enable Morocco to lessen its dependence on foreign loans. The plan called for significant expansion of irrigated land, for increased public works projects such as hospitals and schools, and for economic decen-

tralization and regional development through the construction of 25 new industrial parks outside the crowded Casablanca-Kénitra coastal area. Proposed infrastructural improvements included the \$2-billion rail line from Marrakech to El Aaiún; a new fishing port at Ad-Dakhla, near Argoub in the Western Sahara; and a bridgetunnel complex across the Strait of Gibraltar to link Morocco directly with Spain. Large industrial projects included phosphoric acid plants, sugar refineries, mines to exploit cobalt, coal, silver, lead, and copper deposits, and oil-shale development.

Outstanding foreign debt commitments and their serving remain a significant obstacle to economic development. The 1992 financing requirements were mostly covered, largely because of grants and bilateral credit. Despite the cancellation by Saudi Arabia of \$2.8 billion of debt, the total still exceeded \$23 billion. Despite reschedulings through both the Paris Club of official creditors and the London Club of commercial creditors, servicing the debt accounted for 30% of exports of goods and services. The economic plan of 1999–2004 included the creation of jobs, promotion of exports and tourism, resumption of privatization, and infrastructure construction.

External debt stood at around \$15.6 billion in 2005, but the country had strong foreign exchange reserves (\$16.2 billion) and active external debt management, which was allowing it to service its debts. The government has begun to liberalize the telecommunications sector, as well as the rules for oil and gas exploration. Although Morocco has managed to maintain macroeconomic stability in recent years, the Moroccan monetary authorities must use monetary policy to keep the inflation rate differential between Morocco and the euro zone in check to maintain the competitiveness of Moroccan exports. The 2005 budget deficit was projected to be 4%. The public wage bill accounts for more than half of government expenditures; in part, this reflects the decision to expand the civil service to provide jobs for the well-educated.

⁴⁰SOCIAL DEVELOPMENT

The social security system covers employees and apprentices in industrial and commercial fields and the professions, as well as agriculture and forestry. There is also voluntary coverage for persons leaving covered employment, and voluntary complementary insurance is available. Benefits include maternity allowances, disability pensions, old age pensions, death allowances, and allowances for illness. Employees contributed 3.96% of earnings, and employers contributed 7.93% of payroll. Workers are also entitled to a family allowance for those with children under 12 years of age.

Women comprise about 35% of the work force and are employed mostly in the industrial, service, and teaching sectors. They have the right to vote and run for office, although they are much more likely to be illiterate than men. Women do not have equal status under Islamic family and estate laws. Under these codes, a woman can only marry with the permission of her legal guardian, which is usually her father. Husbands may initiate and obtain a divorce more easily than women, and women inherit less than male heirs. Child labor is common, particularly in the rug making and textile industries. Young girls often work as domestic servants. Employment of children under the age of 12 is prohibited by law. Domestic violence remains a widespread problem. In 2004 progress was

made in public awareness of the issue, and national hotlines were set up to assist victims.

Progress was made in reducing human rights abuses by the authorities. The government organized the first human rights conference ever held in the Arab world. Prison conditions remain poor.

⁴¹HEALTH

Health conditions are relatively poor, but programs of mass education in child and parent hygiene, as well as government-supervised health services in schools and colleges, have helped to raise standards. Campaigns have been conducted against malaria, tuberculosis, venereal diseases, and cancer. However, gastrointestinal infections, malaria, typhoid, trachoma, and tuberculosis remain widespread. The World Health Organizations and UNICEF have cooperated in the government's campaigns against eye disorders and venereal diseases. The health system is comprised of three sectors: a public sector consisting of both the Ministry of Public Health and the Health Services of the Royal Armed Forces, a semi public sector, and a private sector. These together have been responsible for the dramatic reduction in mortality rates. Reform is under way with financing coming from health insurance revenues and the budget of the Public Health Ministry. Total health care expenditure was estimated at 4.4% of GDP.

In 2004, there were an estimated 48 physicians, 100 nurses, eight dentists, and 17 pharmacists per 100,000 people. There were 12 university hospitals, 20 regional hospitals, 45 provincial hospitals, 11 local hospitals, 14 diagnostic centers, and 377 health centers. It was estimated that 82% of the population had access to safe drinking water and 75% had adequate sanitation. Approximately 70% of the population had access to health care services.

Children up to one year of age were vaccinated against tuberculosis, 93%; diphtheria, pertussis, and tetanus, 87%; and polio, 87%. The crude birth rate and overall mortality rate were estimated at, respectively, 23.7 and 5.9 per 1,000 people. About 59% of married women (ages 15 to 49) used contraception. Infant mortality was estimated at 41.62 per 1,000 live births in 2005. The total fertility rate in 2000 was 2.6 children per woman. The under-five mortality rate fell from 215 in 1960 to 54 children per 1,000 live births in 2000. The maternal mortality rate was estimated at 230 per 100,000 live births in 1998. The average estimated life expectancy was 70.66 years in 2005.

The HIV/AIDS prevalence was 0.10 per 100 adults in 2003. As of 2004, there were approximately 15,000 people living with HIV/AIDS in the country.

⁴²HOUSING

Since the 1950s, significant numbers of Moroccans (estimated at over four million) have moved from the countryside to the urban centers to escape rural unemployment. Housing and sanitation, consequently, have become urban problems. The government is engaged in a low-cost housing program to reduce the slum areas, called *bidonvilles* that have formed around the large urban centers, especially Casablanca and Rabat. Since 1995, the government has been working on a program to build 200,000 low-cost housing

units. In 2001, a government official reported that about 320,000 families were living in slum areas.

⁴³EDUCATION

The general school system includes modern secular public institutions, traditional religious schools, and private schools. Nine years of education are compulsory, but many girls leave school at a younger age than boys and girls are a minority in secondary as well as primary schools. Primary school covers six years of study, followed by three years of continued basic studies (college). Students may then attend a general secondary school (lycée) for three years or a technical school for two or three years. At about seventh or eight grade, some studies may opt for vocational school programs. The language of instruction in primary schools is Arabic during the first two years, and both Arabic and French are used for the next three years. French is partly the language of instruction in secondary schools. The traditional religious schools are attended by only a small fraction of students. The government is committed to a unified public school system but has permitted private schools to continue because of the lack of alternative resources.

In 2001, about 60% of children between the ages of four and five were enrolled in some type of preschool program. Primary school enrollment in 2003 was estimated at about 90% of age-eligible students; 92% for boys and 87% for girls. The same year, secondary school enrollment was about 36% of age-eligible students; 38% for boys and 33% for girls. It is estimated that about 89.6% of all students complete their primary education. The student-to-teacher ratio for primary school was at about 28:1 in 2003; the ratio for secondary school was about 18:1.

Morocco has six universities. Al-Qarawiyin University at Fès, founded in 859, is reputed to be the oldest university in the world; it was reorganized in 1962–63 as an Islamic university, supervised by the Ministry of Education. The first modern Moroccan university, the University of Rabat (now the Muhammad V University), was opened in 1957. Other universities are Muhammad bin Abdallah (founded 1974), in Fès; Hassan II (1975), Casablanca; Cadi Ayyad (1978), Marrakech; and Muhammad I (1978), Oujda. There are about two dozen colleges and conservatories. In 2003, about 11% of the tertiary age population were enrolled in some type of higher education program.

In efforts to combat illiteracy, the king has established learning centers in over 100 mosques where citizens between the ages of 15 and 45 can receive literacy courses on Islam, civic education, and hygiene. The adult literacy rate for 2004 was estimated at about 50.7%, with 63.3% for men and 38.3% for women.

As of 2003, public expenditure on education was estimated at 6.5% of GDP, or 26.4% of total government expenditures.

⁴⁴LIBRARIES AND MUSEUMS

The General Library and Archives (1920) in Rabat is the national library, with holdings of 600,000 volumes. Its notable collection of medieval books and manuscripts, of particular interest to Muslim scholars, contains 1,600 ancient manuscripts of famous Islamic writers, including an important treatise by Averroës and classical treatises on medicine and pharmacy. The Muhammad VI Library of the Al Akhawayn University has a collection of over 65,000 books as well over 450 national and international academic journals, magazines and newspapers. The University Sidi-Mohomed

Ben Abdelleh, in Fès, holds 225,000 volumes. There are various European and Colonial institutes through the country holding small collections. Of the 18 public libraries in Morocco, the largest is in Casablanca, with almost 360,000 volumes.

The Division of Museums, Sites, Archaeology, and Historic Monuments of the Ministry of Cultural Affairs administers 11 museums in major cities and at the ancient Roman site of Volubilis, northwest of Meknès. In some cities, such as Fès and Marrakech, small houses of historic and artistic interest have been preserved as museums. The Museum of Moroccan Arts and the Museum of Antiquities are in Tangiers. Also in Tangiers is the Forbes Museum, which holds a collection of lead soldiers that belonged to the American Malcolm Forbes. There are archeological museums in Tétouan, Rabat, and Larache. The National Science Museum and the Postal Museum are in Rabat. There are Ethnographic Museums in Chefchaouen and Tétouan.

⁴⁵MEDIA

The postal, telephone, telegraph, radio, and television services are government operated. Telephone and telegraph services connect most towns, and cable service is available to France, Spain, and Gibraltar. In 2003, there were an estimated 40 mainline telephones for every 1,000 people. The same year, there were approximately 243 mobile phones in use for every 1,000 people.

Radiodiffusion Television Marocaine presents programs in Arabic, in Berber dialects, and in English, French, and Spanish. The television service, with studios in Casablanca and Rabat, presents daily programs in Arabic and French. A private television station, 2M International, began broadcasting in French and Arabic in 1989. As of 1999 there were 22 AM and 7 FM radio stations and 26 television stations. In 2003, there were an estimated 243 radios and 167 television sets for every 1,000 people. The same year, there were 19.9 personal computers for every 1,000 people and 33 of every 1,000 people had access to the Internet. There were 17 secure Internet servers in the country in 2004.

The country's main press agency, Maghreb Arab Press, is owned by the government. It published the daily Arabic newspaper, Al-Anba'a (Information), which had a 2002 circulation of about 15,000. Other leading daily newspapers published in Rabat (as of 2002) include the Arabic-language Al Alam (The Flag, circulation 100,000) and the French-language L'Opinion (60,000). The French-language Le Matin du Sahara (100,000) and Maroc Soir (50,000) are published in Casablanca. Al Ittahid Al Ichtiraki (Socialist Unity, 110,000) is a daily Arabic newspaper also published in Casablanca.

Press freedom is guaranteed by the constitution, and censorship of domestic publications was lifted in 1977, but criticism of Islam, the king, the monarchical system, or Morocco's claim to the Western Sahara is not permitted.

⁴⁶ORGANIZATIONS

The Moroccan Trade, Industry, and Handicrafts Association encourages economic development. Chambers of commerce, industry, and agriculture function in most Moroccan cities. British, French, Spanish, and international chambers of commerce are active in Tangier.

Morocco has several drama societies, music organizations (notably the Association for Andalusian Music), and artists' associa-

tions. The multinational Islamic Educational, Scientific, and Cultural Organization is based in Rabat. Professional organizations include societies of doctors, pharmacists, lawyers, and engineers. There are several other associations dedicated to research and education for specific fields of medicine and particular diseases and conditions. Societies have been formed to encourage the study of economics, geography, prehistory, sociology, and statistics. There are associations of primary- and secondary-school teachers, parents, older students, and alumni. The National Center for Planning and Coordination of Scientific and Technical Research was established in 1981.

There are at least two major student political groups: the National Union of Moroccan Students and the General Union of Moroccan Students. There are youth movements affiliated with political parties and religious institutions. Scouting programs are also active in the country. There are sports associations representing a wide variety of pastimes, such as tennis, tae kwon do, squash, yachting, and badminton.

The National Mutual Aid Society, a welfare organization with many subdivisions, is headed by Princess Lalla Aïcha, the king's sister. Volunteer service organizations, such as the Lions Clubs International, are also present. The Red Crescent Society and Caritas are also active.

⁴⁷TOURISM, TRAVEL, AND RECREATION

Morocco's scenic variety and beauty, fascinating medieval cities, and favorable climate contribute to a steadily increasing flow of tourists. Tourism is one of the fastest-growing areas of the Moroccan economy and a valuable foreign exchange earner. Casablanca and Marrakech are favorite tourist destinations. Coastal beach resorts offer excellent swimming and boating facilities. Sports associations are widespread, particularly for football (soccer), swimming, boxing, basketball, and tennis.

Most visitors require passports but not visas for stays of up to three months. There were 4,511,684 tourists in 2003, with expenditure receipts totaling almost \$3.4 billion. Hotel rooms numbered 75,284 with 147,632 beds and an occupancy rate of 40%. The average length of stay was six nights.

In 2005, the US Department of State estimated the daily cost of staying in Casablanca at \$270; in Marrakech, \$252; and in Tangier, \$266.

⁴⁸FAMOUS MOROCCANS

Important leaders and rulers include Idris I (Idris bin 'Abdallah, r.788–91), of the Umayyad dynasty, who came to Morocco and was able to consolidate much of the area. His son Idris II (r.791–804) founded Fès, the early capital. Yusuf bin Tashfin (r.1061–1106), a religious reformer, conquered much of Spain and northern Africa. Muhammad bin Tumart (1078?–1130) founded the Almohad sect and developed a democratic form of government. The founder of the Almohad dynasty, 'Abd al-Mumin bin 'Ali (1094?–1163), conquered Morocco and parts of Spain. Yakub al-Mansur (r.1184–99), who controlled all of North Africa west of Egypt, encouraged architecture and scholarship. Ahmad al-Mansur (r.1578–1603) drove all foreign forces out of Morocco, conquered the western Sudan, and established commercial and other contacts with England and Europe. Mawlay Isma'il (r.1672–1727) reunited Morocco and organized a harsh but effective centralized government. A ca-

pable and strong ruler famous for his justice was Muhammad bin 'Abdallah (r.1757–90).

Morocco has attracted many great minds, and it has been said that none of the great names in western Arabic philosophy is unconnected with Morocco. Avicenna (Ibn Sina, or Abu 'Ali al-Husayn, 980?–1037), a great Persian physician and philosopher and an author of long-used textbooks on medicine, who was born near Bukhoro (Bukhara), lived for a number of years in Morocco. So did Avenzoar (Ibn Zuhr, or Abu Marwan 'Abd al-Malik bin Abu-'l-'Ala' Zuhr, c.1090?–1162), physician and scholar, born in Sevilla, in Spain, and author of important medical treatises. Averroës (Ibn Rushd, or Abu al-Walid Muhammad ibn Ahmad ibn Rushd, 1126–98), greatest Arab philosopher of Spain, was born in Córdoba and lived in Morocco for many years. The doctor and philosopher Abubacer (Abu Bakr Muhammad bin 'Abd al-Malik bin Tufayl, d.1118) was likewise brought to the Moroccan court from Spain.

Among distinguished native-born Moroccans was Ahmad bin 'Ali al-Badawi (c.1200?–76), a Muslim saint who was active principally in Egypt. The great traveler Ibn Battutah (Abu 'Abdallah Muhammad bin Battutah, 1304–68?) visited and wrote about many countries of Africa, Asia, and Europe. The poetry of Muhammad bin Ibrahim (d.1955) is read throughout the Islamic world.

A famous fighter for Moroccan independence was 'Abd al-Karim (Muhammad 'Abd al-Karim al-Khattabi, 1882?–1963), who led a long campaign in the 1920s against French and Spanish forces. King Mohammed V (1909–61) gave up his throne as a gesture for independence, was arrested and exiled by the French, and returned in 1955 to become the first ruler of newly independent Morocco. He was succeeded by his son Hassan II (1929–1999), who continued his father's modernization program and expanded Morocco's territory and mineral resources by annexing West-

ern Sahara. Mohammed VI (b.1963) became king following his father's death in 1999.

⁴⁹DEPENDENCIES

Morocco has no territories or colonies.

⁵⁰BIBLIOGRAPHY

Bowles, Paul. Morocco. New York: H. N. Abrams, 1993.

Cook, Weston F. The Hundred Years War for Morocco: Gunpowder and the Military Revolution in the Early Modern Muslim World. Boulder, Colo.: Westview Press, 1994.

Findlay, A. M. Morocco. Oxford, England: Clio Press, 1995.

Hourani, Albert Habib. *A History of the Arab Peoples*. Cambridge, Mass.: Belknap Press of Harvard University Press, 2002.

McDougall, James (ed.). *Nation, Society and Culture in North Africa*. London: Frank Cass Publishers, 2003.

Munson, Henry. *Religion and Power in Morocco*. New Haven, Conn.: Yale University Press, 1993.

Park, Thomas K and Aomar Boum. *Historical Dictionary of Morocco*. Lanham, Md.: Scarecrow Press, 2006.

Pazzanita, Anthony G. *Historical Dictionary of Western Sahara*. Lanham, Md.: Scarecrow Press, 2006.

Pennell, C. R. *Morocco Since 1830: A History*. New York: New York University Press, 1999.

Wagner, Daniel A. *Literacy, Culture, and Development: Becoming Literate in Morocco*. Cambridge: Cambridge University Press, 1993.

Zeilig, Leo and David Seddon. *A Political and Economic Dictionary of Africa*. Philadelphia: Routledge/Taylor and Francis, 2005.





MOZAMBIQUE

Republic of Mozambique República Popular de Moçambique

CAPITAL: Maputo (formerly Lourenço Marques)

FLAG: The flag consists of broad stripes of green, black, and yellow, separated by narrow bands of white. Extending from the hoist is a red triangle; centered on the triangle is a yellow five-pointed star upon which is a white book over which are crossed the black silhouettes of a hoe and an AK47 rifle.

ANTHEM: Begins "Viva viva FRELIMO."

MONETARY UNIT: The Mozambique escudo (ME), linked until 1977 with the Portuguese escudo, was in June 1980 renamed the metical (MT); it is a paper currency of 100 centavos. There are coins of ½, 1, 2½, 5, 10, and 20 meticais, and notes of 50, 100, 500, and 1,000 meticais. MT1=\$0.00005 (or \$1 = MT19,445) as of 2005.

WEIGHTS AND MEASURES: The metric system is in use.

HOLIDAYS: New Year's Day, 1 January; Heroes' Day, 3 February; Women's Day, 7 April; Workers' Day, 1 May; Independence Day, 25 June; Victory Day, 7 September; Day of Revolution, 25 September; Christmas, 25 December.

TIME: 2 PM = noon GMT.

¹LOCATION, SIZE, AND EXTENT

Located on the southeastern coast of Africa, opposite the island of Madagascar, Mozambique (Moçambique), formerly known as Portuguese East Africa, has an area of 801,590 sq km (309,496 sq mi), of which land constitutes 784,090 sq km (302,738 sq mi) and inland water 17,500 sq km (6,757 sq mi). Comparatively, the area occupied by Mozambique is slightly less than twice the size of the state of California. The country extends 2,016 km (1,253 mi) NNE-ssw and 772 km (480 mi) ESE-WNW. It is bordered by Tanzania on the N, the Indian Ocean (Mozambique Channel) on the E, the Republic of South Africa on the s, Swaziland, South Africa, and Zimbabwe on the w, and Zambia and Malawi on the NW, with a total boundary length of 7,041 km (4,375 mi), of which 2,470 km (1,535 mi) is coastline.

²TOPOGRAPHY

Mozambique is 44% coastal lowlands, rising toward the west to a plateau 150 to 610 m (500–2,000 ft) above sea level and on the western border to a higher plateau, 550 to 910 m (1,800–3,000 ft), with mountains reaching a height of nearly 2,440 m (8,000 ft). The highest mountains are Namuli (2,419 m/7,936 ft) in Zambézia Province and Binga (2,436 m/7,992 ft) in Manica Province on the Zimbabwean border. The most important rivers are the Zambezi (flowing southeast across the center of Mozambique into the Indian Ocean), the Limpopo in the south, the Save (Sabi) in the center, and the Lugenda in the north. The most important lake is the navigable Lake Malawi (Lake Niassa); Lake Cahora Bassa was formed by the impoundment of the Cahora Bassa Dam. In the river valleys and deltas, the soil is rich and fertile, but southern

and central Mozambique have poor and sandy soil, and parts of the interior are dry.

³CLIMATE

Two main seasons, one wet and one dry, divide the climatic year. The wet season, from November through March, has monthly averages 27–29°C (81–84°F), with cooler temperatures in the interior uplands. The dry season lasts from April to October and has June and July temperatures averaging 18–20°C (64–68°F). The average annual rainfall is greatest (about 142 cm/56 in) over the western hills and the central areas, and lowest (30 cm/12 in) in the southwest.

A severe drought began to affect the central region of the country in 2001. As of 2005, the UN World Food Programme was still offering assistance to those who were most in need in the provinces of Maputo, Gaza, Inhambane, Manica, Sodala, and Tete, but the program was underfunded and there were an estimated 500,000 people still in need of assistance. Much of the same region suffered a flood in 2000 which affected 300,000 people.

⁴FLORA AND FAUNA

Thick forest covers the wet regions, where there are fertile soils, but the drier interior, which has sandy or rocky soils, supports only a thin savanna vegetation. Extensive stands of hardwood, such as ebony, flourish throughout the country. Mozambique has elephants, buffalo, wildebeests, zebras, palapalas, hippopotamuses, lions, crocodiles, nyalas, and other southern African game species. As of 2002, there were at least 179 species of mammals, 144

species of birds, and over 5,600 species of plants throughout the country.

⁵ENVIRONMENT

The civil war combined with natural disasters from flooding and drought have created a life-threatening situation for the nation's people. According to a 1992 UN report, humans were the most endangered species in Mozambique. Other significant environmental problems include the loss of 70% of the nation's forests. The nation lost 7.7% of its forest and woodland between 1983 and 1993 alone. Mozambique has since launched reforestation projects, mostly involving the planting of conifers and eucalyptus.

The purity of the nation's water supply is also a significant issue. Surface and coastal waters have been affected by pollution. Mozambique has 99 cu km of renewable water resources. About 89% of the annual withdrawal is used in farming and 2% for industrial purposes. Only 76% of the nation's city dwellers and 24% of the rural population have access to improved water sources.

In 2003, about 8.4% of the total land area was protected, including the Marromeu Complex, a Ramsar wetland site. According to a 2006 report issued by the International Union for Conservation of Nature and Natural Resources (IUCN), the number of threatened species included 12 types of mammals, 23 species of birds, 5 types of reptiles, 3 species of amphibians, 21 species of fish, 4 types of mollusks, 1 species of other invertebrates, and 46 species of plants. Endangered species in Mozambique include the green sea, hawksbill, olive ridley, and leatherback turtles.

⁶POPULATION

The population of Mozambique in 2005 was estimated by the United Nations (UN) at 19,420,000, which placed it at number 54 in population among the 193 nations of the world. In 2005, approximately 3% of the population was over 65 years of age, with another 44% of the population under 15 years of age. There were 94 males for every 100 females in the country. According to the UN, the annual population rate of change for 2005–2010 was expected to be 2.2%, a rate the government viewed as too high as it struggled to reduce poverty. The projected population for the year 2025 was 27,556,000. The population density was 24 per sq km (63 per sq mi), with about 60% of the population living in the central and southern coastal provinces.

The UN estimated that 32% of the population lived in urban areas in 2005, and that urban areas were growing at an annual rate of 4.22%. The capital city, Maputo (formerly Lourenço Marques), had a population of 1,221,000 in that year, while Beira had an estimated population of 500,000; Nampula, 314,965; and Nacala, 182,500.

The prevalence of HIV/AIDS has had a significant impact on the population of Mozambique. The UN estimated that 13% of adults between the ages of 15–49 were living with HIV/AIDS in 2001. The AIDS epidemic causes higher death and infant mortality rates, and lowers life expectancy.

⁷MIGRATION

Between April 1974 and the end of 1976, an estimated 235,000 of the 250,000 Portuguese in Mozambique fled the country. Famine and war produced another exodus in the 1980s, but this time of blacks. An October 1992 peace agreement left 4.5 million inter-

nally displaced and 1.5 million refugees abroad. Of the latter, at the end of 1992, some 1,058,500 were in Malawi; about 200,000 in South Africa, 136,600 in Zimbabwe, 75,200 in Tanzania, 48,100 in Swaziland, and 26,300 in Zambia. By May 1993 about 750,000 people in both categories had returned home. Mozambique traditionally supplies seasonal farm workers to South Africa farmers.

In October 1992, the 16-year civil war ended with a peace treaty. Between 1992 and 1996, the United Nations High Commissioner for Refugees (UNHCR) completed the largest repatriation project it has ever conducted in Africa. Over 1.3 million refugees returned to Mozambique from Malawi; 241,000 returned from Zimbabwe; 23,000 returned from South Africa, and 32,000 returned from Tanzania.

In 2000 there were 366,000 migrants living in Mozambique, including a small number of refugees. In 2004, there were 623 refugees and 4,892 asylum seekers. In that same year 151 Mozambicans applied for asylum in South Africa. In 2005, the net migration rate was an estimated zero, a significant change from 10.7 per 1,000 in 1990. The government views the migration levels as satisfactory.

⁸ETHNIC GROUPS

Nearly the total population (99.66%) is made up of indigenous tribal groups, including the Shangaan, Chokwe, Manyika, Sena, and Makua. Overall, there are 10 major ethnic clusters. The largest, residing north of the Zambezi, is the Makua-Lomwé group, representing about 37% of the total population. The Yao (Ajawa) live in Niassa Province. The Makonde live mainly along the Rovuma River. Other northern groups are the Nguni (who also live in the far south) and the Maravi. South of the Zambezi, the main group is the Tsonga (about 23%), who have figured prominently as Mozambican mine laborers in South Africa. The Chopi are coastal people of Inhambane Province. The Shona or Karanga (about 9%) dwell in the central region. Also living in Mozambique are Euro-Africans, accounting for about 0.2% of the population; Europeans, make up 0.06%; and Indians, constitute 0.08%.

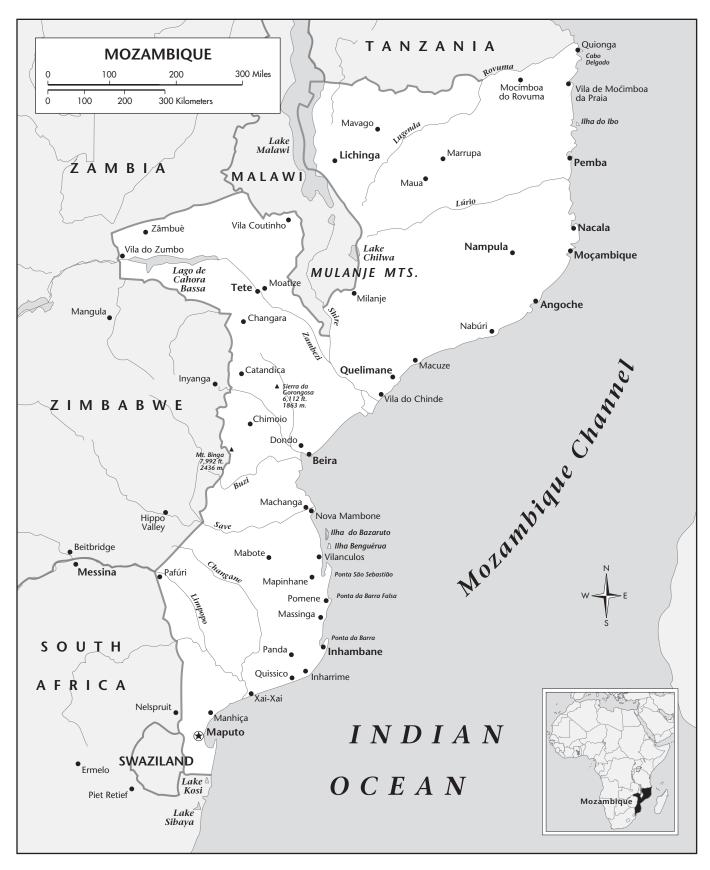
9LANGUAGES

Portuguese remains the official language. It is spoken as a first language by only about 8.8% of the population and as a second language by about 27%. Different African ethnic groups speak their respective languages and dialects. The most prominent of these are Emakhuwa, spoken by about 26.1% of the population; Xichangana, by 11.3% of the population; Elomwe, by 7.6%; Cisena, 6.8%; and Echuwabo, 5.8%.

¹⁰RELIGIONS

Reports from the National Institute of Statistics state that half of the population does not claim adherence to any religion or creed. However, local scholars claim that most of the population follows traditional indigenous customs and beliefs either exclusively or in conjunction with other religious traditions. Veneration of ancestors plays an important role in traditional customs as do *curandeiros*, the traditional healers or spiritualists who are consulted for healing, luck, and solutions to problems.

Of the eight million or so who claim religious affiliation, about 24% are Roman Catholic, 22% are Protestant, and 20% are Muslim (though some Muslim leaders claim a much larger percentage of adherents). The strongest Muslim communities are located in



LOCATION: 30°12′ to 40°51′ E; 10°27′ to 26°52′ s. BOUNDARY LENGTHS: Tanzania, 756 kilometers (470 miles); Indian Ocean coastline, 2,504 kilometers (1,556 miles); South Africa, 491 kilometers (305 miles); Swaziland, 108 kilometers (67 miles); Zimbabwe, 1,223 kilometers (760 miles); Zambia, 424 kilometers (263 miles); Malawi, 1,497 kilometers (930 miles). TERRITORIAL SEA LIMIT: 12 miles.

the northern provinces and along the coastal strip. Central provinces are predominantly Catholic and the southern regions have the most Protestants. There are also small groups of Jews, Hindus, and Baha'is across the country.

There are over 500 distinct denominations registered with the Department of Religious Affairs of the Ministry of Justice. Registration is required by law and an organization must have at least 500 members in good standing to be registered. However, unregistered groups have been allowed to worship without restrictions. The largest of the African Independent Churches in the country is the Zion Christian Church. Other Christian denominations include Anglican, Greek Orthodox, Presbyterian, Methodist, Baptist, Seventh-Day Adventist, Congregational, Church of Jesus Christ of Latter-Day Saints, Nazarene, Jehovah's Witnesses and other Pentecostal, evangelical, and apostolic organizations. The evangelical Christians are reported as the fastest growing religious groups in the country. Among Muslims, only Sunni and Ismaili communities are registered.

The People's Republic of Mozambique is a secular state. The government guarantees every citizen full freedom of conscience and the right to practice a religion or not. Though church schools and hospitals were nationalized after independence, reports indicate that many of these institutions have been returned to their respective religious organizations. There is a council of bishops, including Catholic and Anglican members, that meets with the president on a fairly regular basis to talk about current issues. The Inter-Religious Forum is an interfaith organization that offers social and disaster relief; members include those from the Christian Council of Mozambique, the Greek Orthodox Church, Muslims, Jews, and Bahai's. No religious holidays are officially observed, though individuals are generally allowed days off for their own religious observances.

¹¹TRANSPORTATION

Transport networks are of major importance to the economy. Mozambique's landlocked neighbors—Malawi, Zambia, Zimbabwe, and Swaziland—along with South Africa are the main users of the Mozambican transport system.

The railways are the best-developed sector, with three good rail links between major Mozambican ports and neighboring countries. By independence in 1975, almost the entire railway system was owned by the state and passed into the hands of the newly independent government. The route system is 3,123 km (1,943 mi) long, all of it narrow gauge, with the single largest user being South Africa. There are six routes that make up the majority of the country's railroads: the Nacala Corridor, connecting Nacala to Malawi (300 km/186 mi); the Sena Corridor, linking Beira, via Dondo, to the coalfields at Moatize (513 km/319 mi) and to Malawi (370 km/230 mi); the Beira Corridor, connecting Beira to Zimbabwe (315 km/196 mi); the Limpopo Corridor, linking Maputo with Zimbabwe (534 km/332 mi); the Resano Garcia line, connecting Maputo to South Africa (88 km/55 mi); and the Goba line, linking Maputo to Swaziland (68 km/42 mi).

The road network in 2002 totals an estimated 30,400 km (18,890 mi), of which 5,685 km (3,533 mi) are paved, but few roads are suitable for trucks and passenger cars. In 2003, there were 58,110 vehicles, including 29,530 passenger cars and 28,580 commercial vehicles.

Maputo, by far the leading port, has an excellent multipurpose harbor, with exceptional loading, unloading, and storage facilities. It is a major outlet for South Africa, Swaziland, Zimbabwe, Zambia, Malawi, and the eastern DROC. Other ports include Beira, Nacala, and Inhambane, which was reopened in 1980 after a 20-year closure. The Mozambican merchant fleet consisted of two cargo ships of 1,000 GRT or more, totaling 4,125 in 2005. As of 2004, Mozambique had 580 km (360 mi) of navigable waterways consisting of the Zambezi River to Tete and along Cahora Lake.

In 2004, there were an estimated 158 airports, 22 of which had paved runways as of 2005. Mozambique Air Lines (Linhas Aéreas de Moçambique—LAM), the state airline, operates both international and domestic services. In 2003, about 281,000 passengers were carried on domestic and international flights. The National Enterprise of Transport and Aerial Labor (Empresa Nacional de Transporte e Trabalho Aéreo—TTA) also provides domestic service. Maputo and Beira have international airports.

¹²HISTORY

Mozambique's earliest inhabitants were hunter-gatherers, often referred to as Bushmen. The land was occupied by Bantu peoples by about AD 1000. In the following centuries, trade developed with Arabs who came across the Indian Ocean to Sofala. The first Europeans in the area were the Portuguese, who began to settle and trade on the coast early in the 16th century. During the 17th century, the Portuguese competed with Arabs for the trade in slaves, gold, and ivory, and set up agricultural plantations and estates. The owners of these estates, the prazeiros, were Portuguese or of mixed African and Portuguese blood (mestiços); many had their own private armies. Mozambique was ruled as part of Goa until 1752, when it was given its own administration.

Until the late 1800s, Portuguese penetration was restricted to the coast and the Zambezi Valley. The African peoples strongly resisted further expansion, but they were ultimately subdued. By the end of the 19th century, the Portuguese had made boundary agreements with their colonial rivals, the United Kingdom and Germany, and had suppressed much of the African resistance. Authority was given to trading companies such as Mozambique Co., which forced local people to pay taxes and work on the plantations. After the Portuguese revolution of 1926, the government of Portugal took a more direct interest in Mozambique. The trading companies' influence declined, and Mozambique in 1951 became an overseas province of Portugal.

As in other Portuguese territories, African resistance to Portuguese rule grew stronger as the British and French colonies in Africa began to win their independence. Gradually, various liberation movements were formed. On 25 June 1962, these groups united to form the Mozambique Liberation Front (FRELIMO) and elected Eduardo C. Mondlane as its first president. The armed struggle began on 25 September 1964, when FRELIMO guerrillas trained in Algeria went into action for the first time in Cabo Delgado. By 1965, fighting had spread to Niassa, and by 1968, FRE-LIMO was able to open fronts in the Tete region. By that time, it claimed to control one-fifth of the country. In response, the Portuguese committed more and more troops, military supplies, and military aid funds to the territory. On 3 February 1969, Mondlane was assassinated in Dar es Salaam, Tanzania; the acting leader of

FRELIMO, Samora Machel, became president of the organization in December 1970.

The turning point in the struggle for independence came with the Portuguese revolution of 25 April 1974. Negotiations between Portuguese and FRELIMO representatives led to the conclusion of an independence agreement in Zambia in September. Mozambique became officially independent at midnight on 24-25 June 1975, and the People's Republic of Mozambique was proclaimed in ceremonies on 25 June. Machel, who had returned to Mozambique on 24 May after 13 years in exile, became the nation's first president. He quickly affirmed Mozambique's support of the liberation movement in Rhodesia, and guerrilla activity along the Rhodesian border increased. On 3 March 1976, Mozambique closed its border with Rhodesia, severed rail and communications links, and nationalized Rhodesian-owned property. Because the transit fees paid by Rhodesia had been a major source of foreign exchange revenue, the action aggravated Mozambique's economic ills. During this period, Rhodesian forces conducted land and air raids into Mozambique to punish black nationalist guerrillas based there. These raids ended, and the border was reopened in 1980, following the agreement that transformed Rhodesia into Zimbabwe. However, South African airmen bombed Maputo in 1981 and 1983 in retaliation for Mozambique's granting refuge to members of the African National Congress (ANC), a South African black nationalist group.

The Mozambique National Resistance (RENAMO), created in 1976, allegedly by Portuguese settler and business interests with white Rhodesian (Central Intelligence Organization) backing, conducted extensive guerrilla operations in Mozambique during the 1980s. With an armed strength estimated as high as 12,000, RENAMO blew up bridges and cut rail and road links and pipelines. After the loss of its Rhodesian support, RENAMO received substantial aid from South Africa and also had bases in Malawi. Voluntary support for RENAMO within Mozambique was difficult to ascertain, but there was known to be considerable disaffection with the government because of food shortages and resistance by peasants to being resettled onto communal farms. In addition to these political problems, Mozambique experienced widespread floods in 1977–78 and recurrent drought periodically from 1979, especially in 1992.

On 16 March 1984, Mozambique and South Africa signed a nonaggression pact at Nkomati whereby Mozambique agreed to keep the ANC from using Mozambican territory for guerrilla attacks on South Africa, while South Africa agreed to stop supporting RENAMO. Nevertheless, South Africa continued to aid RE-NAMO, and as a result, in 1985 Mozambique pulled out of the commission that monitored the nonaggression pact. On 19 October 1986, President Machel and 33 others were killed when their Soviet-built jetliner crashed inside South Africa while returning to Maputo. Mozambican officials accused South Africa of employing a radio beacon to lure the craft off course to its destruction, but an international commission found that the crash was caused by negligence on the part of the Soviet crew. On 3 November 1986, FRELIMO's Central Committee elected Foreign Minister Joaquim A. Chissano president. In 1987, despite the jetliner crash and despite Mozambican claims that RENAMO and South Africa were responsible for the massacre of 386 people in a village near Inhambane, Mozambique and South Africa revived their nonaggression pact. Fighting intensified and hundreds of thousands of Mozambicans fled to Malawi and Zimbabwe.

In 1990, there was movement toward resolving the civil war. There were serious signs in the late 1980s that FRELIMO was moderating its views. At its 1989 Congress, FRELIMO formally abandoned its commitment to the primacy of Marxism-Leninism. The first peace talks in 13 years were scheduled for Blantyre, Malawi, but they broke down just before they were to open. In August, government and rebel leaders concluded three days of talks in Rome. That same month, Chissano announced that FRELIMO had agreed to allow opposition parties to compete openly and legally. Finally in November, government and RENAMO agreed to appoint the Italian government and the Catholic Church as mediators in peace talks.

It took until 4 October 1992 to sign a peace treaty ending the war, but sporadic fighting and new RENAMO demands slowed down the implementation process. Chissano and Afonso Dhlakama, RENAMO's leader, signed an agreement that called for the withdrawal of Zimbabwean and Malawian troops that had assisted government forces guarding transport routes and the regrouping of both government and RENAMO soldiers at assembly points. It called for the formation of a new national army composed of half government and half RENAMO troops. A joint commission of government and RENAMO, along with a small UN monitoring force, and other joint commissioners, the police, and intelligence services were to oversee the agreement's implementation. In addition, multiparty elections were to be held within a year.

Delays troubled the process practically from the start. RENA-MO was slow to appoint its representatives to the joint commissions. The UN operation (UNOMOZ) was formally approved in December 1992, but no troops arrived until March 1993, and it was midyear before 6,000 troops were deployed. RENAMO failed to implement the provision for demobilization and all of the provisions regarding freedom of movement and political organization in areas it controlled. New RENAMO demands were put forward almost monthly, and despite direct meetings between Dhlakama and Chissano and an October 1993 visit by UN Sec. Gen. Boutros Boutros-Ghali, the delays continued.

Political party activity picked up as efforts to resolve the civil war continued. By the end of 1996, 22 parties were active. In March 1993, government presented a draft electoral law to opposition parties, but not until late July was a meeting convened to discuss it. The opposition parties demanded a two-thirds majority on the National Electoral Commission. After Boutros-Ghali's visit, a compromise (10 out of 21 for the opposition parties) was agreed to. Delays also marked the effort to confine armed forces in designated areas.

Elections first scheduled for 1993 were conducted on 27–29 October 1994. On the presidential ballot, Chissano won 53.3% of the vote to Dhlakama's 33.7%. The remainder was split among 10 other contenders. On the legislative ballot, FRELIMO took 44% of the popular vote to RENAMO's 37.7%. FRELIMO had 129 seats and RENAMO, 112. The Democratic Union took nine seats. Dhlakama disputed the fairness of the vote, and the UN observers agreed that it had been less than ideal, but insisted that the announced results were sufficiently accurate. More than 2,000 international observers agreed. Chissano formed the new government on 23 December, with the entire cabinet made up of FRELIMO MPs. Early

in 1996, the Chissano government announced that it would postpone municipal elections slated for later that year until 1997. In presidential and parliamentary elections held in December 1999, Chissano defeated Dhlakama by 52.29% to 47.71% while his party took 133 seats against 117 for RENAMO in the parliamentary contest.

The next elections were held on 1 December 2004. In these elections Armando Guebuza, the new FRELIMO candidate, won 63.7% of the votes and the RENAMO candidate, Afonso Dhlakama, got 31.7%. In the parliamentary elections FRELIMO won 62% (1.8 million) of the votes, RENAMO 29.7% (905,000 votes) and 18 minor parties shared the remaining 8%. Under the proportional system, FRELIMO won 160 of the parliamentary seats and RE-NAMO won 90. The election results were contested by RENAMO and were widely criticized by international observes such as the European Union Election Observation Mission to Mozambique. Nevertheless, although the elections had shortcomings, it was agreed that the shortcomings did not affect the final result in the presidential election which was decisively in favor of FRELIMO. The new FRELIMO president, Armando Guebuza was sworn in as president of the republic on 2 February 2005 without the blessing of Dhlakama and RENAMO. Dhlakama was absent at the inauguration. In spite of the protests over the elections, RENAMO agreed to participate in the parliament and the Council of State. The next presidential and assembly of the republic elections were scheduled for December 2009.

With the return of normalcy to the war-torn country, Mozambique attempted to address the huge problem of the repatriation of the millions of refugees. By 1996, 1.6 million had returned. In 1997, Mozambique had become relatively stable, but remained mired in poverty. International investment, following structural adjustment programs initiated by the World Bank, poured in as the country engaged in a wholesale privatization of formerly stateowned enterprises on a scale unmatched anywhere in the world. In mid-2003, Mozambique was set to benefit from an \$11.8 million disbursement from the International Monetary Fund (IMF), following a positive review of its economic performance under the IMF's Poverty Reduction and Growth Facility (PRGF). Over 70% of the population reportedly lives in poverty, and an estimated 13% of adults between 15-49 years old are infected with HIV. Food insecurity also remained an issue for some 600,000 people affected by cyclical droughts and flooding.

¹³GOVERNMENT

The constitution of the People's Republic of Mozambique became effective at midnight on 24–25 June 1975. Under the constitution and its revision enacted during 1977–78, Mozambique was a republic in which FRELIMO was the sole legal party. The president was the chief of state; the president of FRELIMO had to be the president of the republic. He acted on the advice of the Council of State Ministers, which he appointed and over which he presided. He also appointed provincial governors. The position of prime minister was created in a 1986 constitutional revision. The National People's Assembly, with 226 members, was the supreme organ of the state. Elections to the Assembly were held in 1977 and 1986, with the candidates chosen from a single FRELIMO slate.

A revised constitution with a multiparty system of government came into force on 30 November 1990. The name of the coun-

try was changed from the People's Republic to the Republic of Mozambique. Governmental institutions remain otherwise unchanged. According to the 1990 constitution, the president is to be elected by universal adult suffrage for a five-year term and might be reelected on only two consecutive occasions. The Assembly of the Republic replaced the People's Assembly. Its 250 deputies are to be elected for five-year terms.

¹⁴POLITICAL PARTIES

The Mozambique Liberation Front (Frente de Libertação de Moçambique—FRELIMO), the sole legal political party until 1991, was founded in 1962 by the merger of three existing nationalist parties. Formation of FRELIMO did not mean complete political unity. Splinter groups or organizations began to appear in Cairo, Nairobi, and elsewhere, but none of these splinter organizations ever received the support of the OAU, which gave official recognition only to FRELIMO.

In August 1973, five anti-FRELIMO groups formed the National Coalition Party (Partido de Coligação Nacional—PCN). The PCN program called for a referendum on the country's future and the restoration of peace and multiracialism. The organized opposition from the Portuguese community took the form of the Independent Front for the Continuation of Western Rule (Frente Independente de Continuidade Ocidental—FICO, or "I stay"). FICO called for Portugal to continue the war against FRELIMO. In fact, however, the Portuguese government chose to recognize FRELIMO. After the formation of a provisional FRELIMO government in September 1974, the PCN was dissolved and its leaders detained.

Two years after independence, in 1977, FRELIMO was transformed from a liberation movement into a Marxist-Leninist vanguard party dedicated to the creation of a Socialist state. FRELIMO formally downgraded its ideological commitment at its July 1989 congress. Proposals to broaden party membership and decision making were also adopted. The new constitution in force in November 1990 legalized a multiparty system. Since then, activity has been vigorous. FRELIMO and RENAMO (created in 1976 as a dissident armed force) have been most popular, the latter especially in the central regions. The Mozambican National Union (UNAMO) registered early, and there are several smaller parties, including the Democratic Party of Mozambique (PADEMO) and the Mozambique National Movement (MONAMO). They were gearing up for multiparty presidential and legislative elections in October 1994.

The elections were held on 27 October 1994, and FRELIMO took 129 seats, RENAMO, 112, and the Democratic Union, 9. FRELIMO head Chissano won the presidential election with 53% of the vote to RENAMO's Dhlakama's 33%, with the rest split among 10 candidates.

By 1996, Mozambique had nearly two dozen political parties officially registered with the state. In addition to FRELIMO and RENAMO, the Democratic Union, a coalition of three smaller parties, was founded in 1994. UNAMO, a splinter from RENAMO, ran a strong presidential race, and the Liberal Democrats won almost 2% of the votes in the legislative elections.

In the presidential elections held in December 1999, Dhlakama lost again to Chissano, but gained 14 points over 1994. In the legislative polls RENAMO's 38.81% was only a slight improvement

over 37.7% in 1994. This translated to 133 parliamentary seats against 117 for RENAMO in the 250-seat assembly. In September 2000, Renamo-UE member Raul Domingos was expelled from the party, but he continues to hold his parliamentary seat as an independent. In mid-2002 FRELIMO announced that Armando Guebuza would be its candidate in the 2004 elections following Chissano's announcement earlier that he would not stand for a third term.

Chissano and Dhlakama met a number of times over 2001–2002 to discuss RENAMO's claim that the 1999 elections were rigged. RENAMO threatened to form a separate government in its stronghold—the six central and northern provinces. Barring this radical move, RENAMO leaders have demanded that Chissano name the governors of these provinces from among RENAMO's ranks. But Chissano refused to take such action on constitutional grounds. RENAMO's electoral alliance with 10 small parties—the RENAMO-Electoral Union—said that its own parallel count gave Dhlakama 52% in the presidential race and the coalition 50% in the 1999 legislative polls.

Mozambique is dominated by two political parties (FRELIMO and RENAMO) so much so that it is extremely difficult for anybody to achieve electoral success under the banner of any other party. However, there is a plethora of smaller parties. In the elections held in December 2004, 18 smaller parties, along side FRELIMO and RENAMO, contested in the elections. But expectedly FRELIMO and RENAMO shared 92% of the vote while the other 18 parties got only 8% of the vote. In these elections FRELIMO got 160 parliamentary seats while RENAMO received 90 seats. The new presidential candidate for RENAMO, Armando Guebuza, won 63.7% of the votes while RENAMO's candidate, Afonso Dhlakama, received 31.7% of the votes in 2004.

¹⁵LOCAL GOVERNMENT

All of Mozambique outside the capital is organized into 10 provinces, subdivided into 112 districts, 12 municipalities, and 894 localities; the capital city of Maputo is considered an 11th province. Each provincial government is presided over by a governor, who is the representative of the president of the republic and is responsible to FRELIMO and the national government for his activities. Each province also has a provincial assembly, which legislates on matters exclusively bearing on that province. District, municipal, and local assemblies were established in 1977; local elections were held in that year and in 1986. Some 20,230 deputies for 894 local assemblies were elected by adult suffrage at age 18 from candidates chosen by local units of FRELIMO or, in their absence, by other local groups. Deputies of the provincial, district, and municipal assemblies were elected by the local bodies.

Elections were held in 1998 and were scheduled again for October 2003. RENAMO boycotted the first local polling in 1998, accusing the government of fraud. That resulted in a turnout of just 14.4% and a landslide victory for FRELIMO. In the November 2003 local assembly elections turnout was generally low, about 30% of the voters but far better than the turnout in the 1998 elections. The ruling FRELIMO party won in the greater majority of the 33 municipalities. Among the reasons cited for the low turnout in the 2003 local elections and the apathy of voters were an overall lack of trust in political parties, and the perception among voters that their votes would not bring about any changes in the

government. Nevertheless, European Union observers declared the local polling free and fair, but warned that a low voter turnout was a matter of concern ahead of the 2004 presidential and assembly vote.

¹⁶JUDICIAL SYSTEM

The legal system is based on Portuguese civil law and customary law. The formal justice system is bifurcated into a civil/criminal system under auspices of the Ministry of Justice and a military justice system under joint supervision of the Ministries of Defense and Justice. At the apex is the Supreme Court, which hears appeals from both systems. The provincial and district courts are below the Supreme Court. There are also special courts such as administrative courts, customs courts, fiscal courts, maritime, and labor courts. Local customary courts, part of the civil/criminal system, handle estate, divorce, and other social and family issues.

Since abolition of the Revolutionary Military Tribunal and establishment of the Supreme Court in 1988, those accused of crimes against the state are tried in civilian courts under standard criminal procedural rules.

The 1990 constitution declares the establishment of an independent judiciary, with judges nominated by other jurists instead of designated by administrative appointment. It is the president, however, who continues to appoint the justices of the Supreme Court.

In nonmilitary courts, all criminal defendants enjoy presumptions of innocence, have the right to legal counsel, and the right of appeal; however, the judicial system suffers from lack of qualified judicial personnel and financial resources.

¹⁷ARMED FORCES

The armed forces in 2005 numbered an estimated 11,200 active personnel. The Army had an estimated 9,000 to 10,000 personnel and was equipped with over 60 main battle tanks, in addition to 166 artillery pieces and other equipment. The Navy had 200 personnel for duty on Lake Malawi. Air Force personnel numbered 1,000; Air Force equipment included a small number of MiG-21 fighters and four attack helicopters. Mozambique had observers in three UN missions in the region. In 2005, the defense budget totaled \$116 million.

¹⁸INTERNATIONAL COOPERATION

Mozambique was admitted to the United Nations (UN) on 16 September 1975 and takes part in ECA and several nonregional specialized agencies, such as the FAO, ILO, IMF, the World Bank, UNESCO, UNHCR, UNIDO, and the WHO. The country also belongs to the WTO, the ACP Group, the Commonwealth of Nations, the Organization of the Islamic Conference (OIC), the African Development Bank, G-77, and the African Union. Mozambique plays a leading role in the Southern African Development Community (SADC).

Mozambique is a member of the Nonaligned Movement. The country has supported UN operations and missions in East Timor (est. 2002), Burundi (est. 2004), and the DROC (est. 1999). In environmental cooperation, Mozambique is part of the Basel Convention, the Convention on Biological Diversity, CITES, the Kyoto Protocol, the Montréal Protocol, and the UN Conventions on the Law of the Sea, Climate Change and Desertification.

¹⁹ECONOMY

Mozambique, with its agricultural economy and considerable mineral reserves, is a highly indebted, poverty-stricken country. Civil war, ineffective socialist economic policies, and severe droughts plagued Mozambique's economy throughout the 1980s, leaving it heavily dependent on foreign aid. As of 2003, the government had received \$8 billion in foreign aid since 1986, representing 17% of GDP. Lack of security outside of major cities and the inability of relief organizations to find safe corridors for the transport of relief supplies only further depressed economic activity. Recent shifts in economic policy toward a market economy and a resolution of the civil war have laid the foundation for an economic recovery helping the economy to grow on average by 4.7% yearly between 1988 and 1998. In 2001, it stood at 13.0% but declined to 7.7% in 2003 and 7.0% in 2005. Main exports are prawns, cashew nuts, and cotton.

The poorly trained workforce and other factors constrain growth. The use of outdated data collection systems, geared more to a state-managed economy, means that the increasing vitality of the private sector tends to go unmeasured. The return of rain after the worst drought on record in 1992 and continuing peace meant that many Mozambicans were able to farm their lands again, making them less dependent on food aid. The 1992 peace accords, which halted the 16-year civil war, brought much needed relief from military activities.

In 2000, some of the worst flooding in the history of the country had killed and displaced many citizens, deterring economic wellbeing. Approximately 80% of the population is employed in agriculture, mostly on a small-scale, subsistence level. Longer term prospects for growth are encouraging, but highly dependent on good weather and a stable political situation. The country experienced double-digit GDP growth in the late 1990s. A value added tax was introduced in 1999, improving the government's capacity to collect revenue, the country witnessed inflows of capital in the early 2000s, and the exchange rate was stable. Although inflation was low, interest rates were high in 2002. The financial sector has been liberalized, and trade is following along that path. The government's privatization program has been one of the most successful in Africa. In 2000, Mozambique received debt relief under the Heavily Indebted Poor Countries (HIPC) initiative run by the World Bank and the IMF.

²⁰INCOME

The US Central Intelligence Agency (CIA) reports that in 2005 Mozambique's gross domestic product (GDP) was estimated at \$25.6 billion. The CIA defines GDP as the value of all final goods and services produced within a nation in a given year and computed on the basis of purchasing power parity (PPP) rather than value as measured on the basis of the rate of exchange based on current dollars. The per capita GDP was estimated at \$1,300. The annual growth rate of GDP was estimated at 7%. The average inflation rate in 2005 was 7.8%. It was estimated that agriculture accounted for 24.2% of GDP, industry 41.2%, and services 34.6%.

According to the World Bank, in 2003 remittances from citizens working abroad totaled \$69 million or about \$4 per capita and accounted for approximately 1.6% of GDP. Foreign aid receipts

amounted to \$1,033 million or about \$55 per capita and accounted for approximately 25.1% of the gross national income (GNI).

The World Bank reports that in 2003 household consumption in Mozambique totaled \$3.340 billion or about \$178 per capita based on a GDP of \$4.3 billion, measured in current dollars rather than PPP. Household consumption includes expenditures of individuals, households, and nongovernmental organizations on goods and services, excluding purchases of dwellings. It was estimated that for the period 1990 to 2003 household consumption grew at an average annual rate of 2.6%. It was estimated that in 2001 about 70% of the population had incomes below the poverty line.

²¹LABOR

In 2000 (the latest year for which data was available), Mozambique's workforce was estimated at 9.2 million. As of 1997 (the latest year for which data was available), agriculture accounted for an estimated 81% of the labor force, with industry and commerce accounting for 6%, and services 13%. Unemployment that same year was estimated at 21%.

The law provides for workers to organize and join unions, although less than 1% of the workforce are union members. The vast majority of those unionized are in larger urban areas where industries are located. There is a constitutional right to strike, with the exception of government employees, police, military personnel, and employees of other essential services. There are two labor federations. The law protects the right of workers to engage in collective bargaining, and prohibits antiunion discrimination.

The minimum working age is 15 but many children work on family farms or in the informal urban economy. The minimum wage for industrial employment was set at \$30 per month in 2002. The agricultural minimum is \$20 per month. Neither of these minimums provide a living wage, and most workers earn more or engage in additional labor or family farming to supplement their earnings. The legal workweek is 44 hours. The government has enacted health and environmental laws to protect workers, but these provisions are ineffectually enforced.

²²AGRICULTURE

During the 1980s and early 1990s, Mozambique's agricultural sector was barely functional due to a combination of manmade and natural causes. The prolonged drought of 1981 to 1984 was followed by the floods and cyclone of 1984. By 1986, a famine emerged from renewed drought and civil war. Drought continued into 1987, followed by floods and locusts in 1988. Normal rainfall came in 1990, only to be followed by renewed drought in 1991 and 1992. In some regions food production declined by 80%, and in 1992 the food deficit reached a record 1.3 million tons. Normal rains returned in 1993, but the ongoing food relief requirement, exclusive of war refugees, was put at 1 million tons in 1994. Good rains and harvests helped the Mozambican economy grow by 5% in 1995 and 1996. By 1999, agricultural production was 5.5% higher than during 1989–91. By 2002–04, crop production was up 4.6% from 1999–2001.

Only about 5.8% of Mozambique is under cultivation at any one time, and more than two-thirds of the land is not exploited in any way. Nevertheless, agricultural pursuits support over 80% of the population and provided about 26% of the GDP in 2003. Since independence, there has been a serious decline in agricultural pro-

duction, attributed to the collapse of rural transport and marketing systems when Portuguese farmers and traders left the country. In the 1980s, state farms received the bulk of agricultural investment, but the yields were poor.

Mozambique's major cash crops are cashew nuts, cotton, copra, sugar, tea, and cassava, and its major food crops are corn and sorghum. Crop production in 2004 included cassava, 6,150,000 tons; sugarcane, 400,000 tons; coconuts, 265,000 tons; sorghum, 314,000 tons; peanuts, 127,000 tons; corn, 1,248,000 tons; bananas, 90,000 tons; oranges, 14,000 tons; grapefruits, 13,000 tons; cashew nuts, 58,000 tons; rice, 201,000 tons; cotton fiber, 25,000 tons; sunflowers, 11,000 tons; cottonseed, 24,000 tons; and tobacco, 12,000 tons. Mozambique is a net importer of food; in 2004, the trade deficit in agricultural products was \$218.6 million.

²³ANIMAL HUSBANDRY

Animal husbandry is an underdeveloped sector in the Mozambican economy. A lack of credit, deadly epizootic diseases, and other diseases carried by the tsetse fly make a commercially viable animal husbandry industry almost impracticable for the African traditional farmers, who predominate in this sector. In 2005 there were an estimated 1,320,000 head of cattle, 392,000 goats, 180,000 hogs, and 125,000 sheep. The number of chickens was estimated at 28 million; ducks, 670,000. Beef and veal production was estimated at 38,100 tons; poultry meat, 36,300 tons; cows' milk, 60,400 tons; and hen eggs, 14,000 tons. Mozambique must import substantial quantities of meat and livestock products.

²⁴FISHING

In 2003, commercial fishery production was 89,696 tons, of which lobsters and prawns were primarily for export. The potential catch is estimated at 500,000 tons of fish and 14,000 tons of prawns. South African trawlers are allowed to fish in Mozambican waters in return for providing a portion of their catch to Mozambique. In 2003, exports of shrimp and other seafood were valued at \$86.9 million. The European Union and Japan have each entered into agreements designed to help develop the fishing industry.

²⁵FORESTRY

Wood production is from natural forests and is almost entirely consumed by the local rural populations for fuel and construction. Forests constitute an estimated 30.6 million hectares (75.6 million acres). The timber industry is centered along the Beira Railroad and in Zambézia Province, where sawn and construction timber are produced for the nearby South African market. The timber cut was approximately 18 million cu m (635 million cu ft) of roundwood in 2004, with about 93% burned as fuel. Sawn wood production was 28,000 tons in 2004.

²⁶MINING

Mozambique's rich mineral deposits remained largely undeveloped. With the end of the civil war, efforts have been under way to revive the economy, with the minerals sector playing an important role. In 1999, mining accounted for less than 1% of GDP. In 2003, Mozambique produced bauxite, beryl, marine salt, cement, gravel and crushed rock, marble (block and slab) limestone, sands and tantalite. Zambézia, Nampula, and Tete provinces had large deposits of columbite, tantalite, beryl, semiprecious stones, feldspar,

kaolin, and coal. Manica Province produced copper and bauxite. Also known to occur were deposits of diatomite, fluorspar, guano, gypsum, iron ore, limestone, manganese, mica, nepheline syenite, perlite, phosphate rock (resources of 274 million tons), rare earths, silica sand, precious and ornamental stones (agate, amethyst, aquamarine, emerald, garnet, jasper, morganite, rose quartz, tigereye, and tourmaline), and titanium. Resources of heavy-mineral sands totaled 14 billion tons containing 300 million tons of ilmenite, as well as zircon and rutile.

Production of bauxite was in 2003 totaled 11,793 metric tons, up from 9,119 metric tons in 2002. Marble, production in 2003 totaled 452 cu m of block, down from 453 cu m in 2002, while slab output in 2003 totaled 10,227 sq m, up from 9,980 sq m in 2002. Gold was also produced in 2003, all by artisanal miners. Official production of gold in 2003 totaled 63 kg, up from 17 kg in 2002. Limestone, gravel and crushed rock, marine salt, sands and granite were also produced in 2003. Mozambique's only graphite mine closed in 1999, because of a tax dispute. Mozambique's gross domestic product (GDP) is estimated to have grown by 7.1% in 2003, according to the International Monetary Fund.

²⁷ENERGY AND POWER

Mozambique, as of 1 January 2005, had neither proven reserves of crude oil nor refining capacity, but it did have reserves of natural gas and coal.

As of 1 January 2005, Mozambique had natural gas reserves of 4.5 trillion cu ft. In 2003, natural gas output and consumption each came to 2.12 billion cu ft. Recoverable coal reserves have been placed at 234 million short tons, but additional reserves in the country's Moatize mines in the northwestern part of the country have been estimated at 2.4 billion short tons.

Mozambique is totally reliant upon imports of refined petroleum products. In 2004, imports and demand for refined oil each averaged 11,000 barrels per day.

Mozambique's electric power sector is heavily based upon hydroelectric generation. As of 1 January 2003, installed capacity was put at 2.392 million kW, with hydropower accounting for 91% of capacity, with the remaining capacity based on conventional thermal fuels. Electric power output in 2003 totaled 15.14 billion kWh, with consumption that year at 10.46 billion kWh.

²⁸INDUSTRY

Manufacturing is centered mostly in food processing and beverages. Food, beverages, and tobacco processing account for 62% of all manufacturing. Industry is concentrated around the larger cities of Maputo, Matola, Beira, and Nampula. Mozambique's industrial sector is primarily centered on the processing of locally produced raw materials, such as sugar, cashews, tea, and wheat. Brewing and textile production emerged in the 1980s, along with cement, fertilizer, and agricultural implement manufacturing. Other industries make glass, soaps, oils, ceramics, paper, tires, railway equipment, radios, bicycles, and matches. Major investments in aluminum processing, steel production, mineral extraction, fertilizer, and sugar production have been planned.

Economic reforms of the early 1990s promoted private ownership of industry and brought about a significant decline in the number of parastatals; from 1990 to 2000, over 1,200 smaller businesses had been divested, and 37 large enterprises had been priva-

tized. Only 11 large state-owned companies remained, including the national airline, telephone, electricity, insurance, oil and gas exploration, port and rail, airports, water supply, and fuel distribution companies. Government policy now supports the development of private enterprise fully.

The construction sector showed strong growth in the early 2000s, as projects to rebuild roads, bridges, schools, clinics, and other basic infrastructure were underway. There are considerable natural gas reserves, both onshore and offshore, but they have yet to be fully developed. Malawi, Zimbabwe, and Mozambique are planning to establish a 10,000 barrels per day joint fuel refinery in Mozambique, funded by Iran. In addition, the economy is set to benefit from a second-generation of comparatively smaller megaprojects, such as the Moma titanium mine in Nampula province scheduled to start production in late 2006.

²⁹SCIENCE AND TECHNOLOGY

Eduardo Mondlane University in Maputo, founded in 1962, has faculties of agricultural sciences, biology, engineering, mathematics, medicine, veterinary science, and sciences. Maputo also has the National Directorate of Geology, the Cotton Research Institute, the National Institute of Health, and the Meteorological Service. In 1987–97, science and engineering students accounted for 42% of college and university enrollments. In 2002, Mozambique's high technology exports totaled \$2 million, or 3% of its' manufactured exports.

³⁰DOMESTIC TRADE

The cities of Maputo, Beira, and Nampula are the main centers of commercial life, where it is estimated that 50% of all imported products are consumed. Maputo and Beira are trading centers and ports of entry. There is not a well-established distribution system for local or imported goods. Many local manufactures will sell or distribute their products on their own. Larger retailers will import high columns of goods and sell the excess to other smaller retailers. National distribution of regional products has been hindered by a poor transportation system. However, as of 2005, trading and distribution were still the primary business activities. A 17% val-

(In millions of US dollars) Country **Exports Imports Balance** World 703.1 1,063.4 -360.3 Areas nes 420.4 232.9 187.5 South Africa 107.6 428.5 -320.99.0 28.1 Zimbabwe 37.1 29.2 6.9 22.3 Japan Portugal 28.2 90.1 -61.9 Spain 26.9 20.4 6.5 Malawi 10.3 10.3

Principal Trading Partners – Mozambique (2001)

(...) data not available or not significant.

Netherlands

United States

China, Hong Kong SAR

SOURCE: 2003 International Trade Statistics Yearbook, New York: United Nations, 2004.

7.1

6.8

5.2

9.4

19.2

-2.3

-12.4

5.2

ue-added tax applies to most goods. Credit cards are not widely accepted.

Business hours are 8:30 AM to noon and 2 to 5 PM, Mondays through Fridays, 8 AM to 12 noon on Saturdays.

³¹FOREIGN TRADE

There is a considerable amount of unofficial trade along the borders as well as unreported fish exports to Asia. In April 1997, Mozambique began a three-year contract with Crown Agents, a private British company, to take responsibility for the regulation of foreign trade in order to reduce smuggling and corruption.

Traditionally, shrimp accounted for the largest portion of Mozambique's export revenues (26%). Other exports included electric current (23%), fruits and nuts (15%), cotton (7.3%), and sugar (2.1%). However, in 2004 the major exports ranked by importance were aluminum, which earned \$915 million, electricity (\$102 million), shrimps (\$91 million), tobacco (\$40.9 million), and sugar (\$38.2 million).

³²BALANCE OF PAYMENTS

Mozambique has traditionally had a balance-of-payments deficit and relies heavily on imported consumer and capital goods. Imports have risen steadily since 1987, substantially increasing the current account deficit. In recent years, the merchandise import-export ratio has been as low as 1:4. Mozambique is taking steps to improve its trade balance, however, by increasing the production of locally manufactured and agricultural goods. By the early 2000s, exports had risen over 40% since 1996. A faster rise in export earnings has been hampered in part by bankruptcies in the cashew processing industry, and poor prices for the sale of electricity generated by the Cahora Bassa hydroelectric dam (resulting from contracts negotiated by the colonial government over 20 years). But as of the early 2000s, prospects for an increase in exports appeared positive.

In 1999, Mozambique qualified for \$3.7 billion in debt service relief under the IMF/World Bank Heavily Indebted Poor Countries (HIPC) initiative. (The amount was subsequently augmented to \$4.3 billion.) This debt relief improved the country's balance of payments. Prior to the HIPC approval, Mozambique owed \$8.3 billion in foreign debt. HIPC reduced the eligible debts held by participating creditors by 90%, or close to \$3 billion.

The Economist Intelligence Unit reported that in 2005 the purchasing power parity of Mozambique's exports was \$1.782 billion while imports totaled \$2.24 billion resulting in a trade deficit of \$458 million.

³³BANKING AND SECURITIES

The Mozambican branch of the defunct Portuguese National Overseas Bank was nationalized without compensation. By a decree of 23 May 1975, it was reconstituted as the Bank of Mozambique (Banco de Moçambique—BM). Functioning as a central bank, it served as the government's banker and financial adviser, and as controller of monetary and credit policies. It was also an issuing bank, a commercial bank, and the state treasury; the bank

managed Mozambique's external assets and acted as an intermediary in all international monetary transactions.

In 1978, the government nationalized four of the five remaining commercial banks (the Banco Standard Totta de Moçambique remained private). In that year, a second state bank, the People's Investment Bank, was created and given responsibility for supervising a building society, the Mozambique Credit Institute (the industrial bank), and the National Development Bank.

After 1992, the government's economic reform program began to tackle the financial sector. Foreign banks were allowed to invest in Mozambican financial institutions, in 1994 interest rates were deregulated, and in 1995 the commercial activities of the central bank were assumed by a newly created institution, the Banco Comercial de Moçambique (BCM). By 1997, the government had privatized the BCM and the BPD (Banco Popular de Desenvolvimento). These banks were joined by Banco Português do Atlántico (BPA), Banco de Fomento e Exterior (BFE), and Banco Internacional de Moçambique (BIM), whose main shareholder is the Banco Comercial Português (BCP).

In 2001, along with the central Bank of Mozambique, there were eight banks operating in Mozambique, including the dominant BCM (owned by Banco Portugues Mello), BIM (owned by Banco Commercial Portugues), BPD (renamed Banco Austral after its sale to Southern Berhad Bank of Malaysia), Banco Standard Totta (55% owned by Banco Totta and Acores of Portugal, and 40% owned by Standard Bank of South Africa), Equator Bank (owned by Hong Kong and Shanghai Bank), Banco de Fomento do Exterior (branch of a Portuguese bank), Uniao Comercial de Bancos (a Mauritian bank), and Nedbank (South African).

The International Monetary Fund reports that in 2001, currency and demand deposits—an aggregate commonly known as M1—were equal to \$486.2 million. In that same year, M2—an aggregate equal to M1 plus savings deposits, small time deposits,

(In millions of US dollars)			
Current Account		-515.6	
Balance on goods	-347.9		
Imports	-1,228.2		
Exports	880.2		
Balance on services	-244.3		
Balance on income	-165.7		
Current transfers	242.4		
Capital Account		270.7	
Financial Account		372.8	
Direct investment abroad			
Direct investment in Mozambique	336.7		
Portfolio investment assets	5.0		
Portfolio investment liabilities			
Financial derivatives			
Other investment assets	-77.1		
Other investment liabilities	108.2		
Net Errors and Omissions		-92.6	
Reserves and Related Items		-35.3	
() data not available or not significan	t.		

and money market mutual funds—was \$1.1 billion. The money market rate, the rate at which financial institutions lend to one another in the short term, was 33.64%. The discount rate, the interest rate at which the central bank lends to financial institutions in the short term, was 9.95%.

³⁴INSURANCE

In 1977, all insurance companies were nationalized and Empresa Moçambicana de Seguros was established as the sole state insurance enterprise. This company continued functioning through 1999

³⁵PUBLIC FINANCE

The government's role in the economy has diminished during the past decade as the country has recovered from civil war. Preparations for privatization of many state-run industries and utilities had begun as of 2002, and the tax code has been revised.

The US Central Intelligence Agency (CIA) estimated that Mozambique's central government took in revenues of approximately \$1 billion and had expenditures of \$1.9 billion. Revenues minus expenditures totaled approximately -\$899 million. Total external debt was \$966 million.

³⁶TAXATION

Under Portuguese rule, taxation and tax collection were full of inequities and corruption at all levels of government. In 1978, after independence, much higher and more progressive taxes were introduced. These included an income tax on wages, salaries, and other benefits. As of 2005, Mozambique had a standard corporate tax rate of 32%. However, income derived from the breeding and agricultural sectors was subject to a 10% rate for the period 2003 through 2010. Capital gains and branch offices are taxed at the corporate rate. Dividends, interest and royalties are subject to a 20% withholding tax. A value-added tax (VAT) with a standard rate of 17% (as of 2005) is charged on most goods and services. Exemptions from VAT include basic foodstuffs, medicines and pharmaceuticals, books and journals, bicycles, agricultural inputs and fishing implements, waste disposal, burial and cremation services.

³⁷CUSTOMS AND DUTIES

Both import and export licenses are required for all goods. The average nominal customs tariff rate was reduced from 18% to around 10% in 1996, and remained in effect as of 2005, although duties on imported goods ranged from 0–30%, depending upon whether it is a primary, intermediate, or consumer good. Mozambique does not use import quotas. The country chaired the Southern African Development Community (SADC) from 1990 to 2000, and houses its Communications Commission (SATCC) in Maputo.

38 FOREIGN INVESTMENT

The liberalizing of Mozambique's economy began with the initiation of its economic recovery plan (ERP) in January 1987. Included in the program were measures to stimulate the private sector, an effort reinforced in 1990 by further legislation. In June 1993, the investment code was reformed to put foreign and local investors on an equal footing with respect to fiscal and customs regula-

tions. The parastatal sector has been progressively privatized, with only 11 large state-owned industries left in 1999. As the bulk of state-owned enterprises has already been privatized, there are currently no plans for additional major sales.

Certain tax incentives are available to encourage direct foreign investment, including a 50–80% reduction in taxes. The flow of capital is liberal. Regulations issued in 1999 established an Industrial Free Zone Council, which approved the first free zone enterprise in Maputo, MOZAL, an aluminum smelter. Companies in the free zone must engage in nontraditional industry and export at least 85% of production.

In 1998, foreign direct investment (FDI) inflow to Mozambique totaled about \$235 million, up 365% from 1997. FDI inflows peaked at \$382 million in 1999 then fell to \$139 billion in 2000. In the period 1998 to 2000, Mozambique's share of world FDI inflows was almost twice its share of world GDP, a considerable improvement on its performance 1988 to 1990, when its share of FDI flows was only 30% of its share of world GDP. In 2001, FDI inflow was a near-record \$225 million. However, the country's FDI inflows declined from \$225 million in 2001 to \$155.3 million in 2002.

The leading sectors for foreign investment in Mozambique have been industry, agribusiness and fishing, finance, and tourism. The driving force behind the country's FDI inflows had been the mining and some processing industries. Put together, they had drawn global TNCs giants into the economy. In recent years, these TNCs have not invested in any major projects. Many projects in the pipeline have not been operationalized.

FDI outflows are yet to reach a significant volume. Inward FDI stock had been dramatic in its growth, rising from just \$42 million in 1990 to over \$1.5 billion in 2002. Outward FDI stock showed a similar pattern, but the volume was less than \$1 million at the end of 2002. Portugal, Mauritius and Italy provided about 78% of the total FDI inflows to the country in 1999. Portugal is a key investor in Mozambique, contributing an average of 41% of the inward FDI flows in 1998 and 1999. Other, major foreign investors include South Africa, Great Britain, Hong Kong, and the Netherlands.

³⁹ECONOMIC DEVELOPMENT

The government of Mozambique has abandoned its postindependence preference for a socialist organization of society, which it had tried to effect through the creation of cooperatives, state farms, and industries. In cooperation with the International Monetary Fund (IMF), Mozambique was reforming its economy and preparing for a post-civil war period of economic growth. Progress has been slow, however, as parastatals continue to control the telecommunications, electric power, transportation, and fuel sectors of the economy. Growth sectors include agriculture and related processing industries, transportation, and mining.

In 1999, Mozambique's eligible debts were reduced by 90% by the IMF, World Bank, the Paris Club, and other multilateral lending agencies under the Heavily Indebted Poor Countries (HIPC) initiative. The country also hoped for 100% debt relief from the United States and gained complete debt cancellation from the United Kingdom. Debt stood at \$8.3 billion before 1999 and \$5.7 billion after reforms. A variety of infrastructure development projects have been carried out, including a road and railway from Maputo to Johannesburg.

The Economist Intelligence Unit forecasts that the economic expansion Mozambique experienced between 2000-2005 will continue for the next few years boosted by overall macroeconomic stability, policy reforms and continuing strong donor support against a background of broad-based expansion across most sectors of the economy, including agriculture, transportation, and tourism sectors. Over 1,200 state-owned enterprises were privatized, most of them small. In 2003, Mozambique was operating under a three-year \$76 million Poverty Reduction and Growth Facility (PRGF) Arrangement with the IMF. Floods in 2000 and food shortages in 2002 curtailed economic development. However, the outlook for the agricultural season in Mozambique for 2005/06 was more positive, with normal to above-normal rains forecast for the country. As a result, the government expects cereal production to grow by 6% in 2005/06, rebounding strongly from a 5% drop in production during the 2004/05 growing season.

⁴⁰SOCIAL DEVELOPMENT

Foreign aid is used in assisting Mozambican Labor and Social Welfare Ministries with building infrastructure to benefit the most disadvantaged groups in the country including disabled and abandoned children. The country is upgrading employment and professional training centers.

Despite government rhetoric and constitutional provisions mandating equal rights for both sexes, legal and social discrimination against women is pervasive. Women may not work outside of the home without the husband's permission. Inheritance rights, furthermore, strongly favor men over women. Tradition and custom lead many families to withdraw their daughters from school at an early age. Sexual harassment in the workplace is prevalent. Domestic violence against women, including beating and spousal rape, is widespread. Women believe that their husbands have the right to beat them. Child prostitution persists, and there is continuing abuse and exploitation of street children in urban areas.

Human rights abuses have been in decline, but there is evidence of systemic police brutality. Prison conditions are poor and, in some cases, life threatening.

⁴¹HEALTH

Almost all health care services are provided by the government's National Health Service. The army maintains its own health posts and two hospitals. Traditional healers continue to play a significant role. All medical products must be registered with the Ministry of Health and, due to currency constraints, Mozambique is entirely dependent on bilateral and multilateral donors for its drug needs. Only 39% of the population had access to health care services. Total health care expenditure was estimated at 3.5% of GDP.

In 2004, there were an estimated 2 physicians, 21 nurses, 1 dentist, and 2 pharmacists per 100,000 people. The shortage of medical supplies and trained personnel has remained severe throughout Mozambique. Immunization rates were as follows: tuberculosis, 84%; diphtheria, pertussis, and tetanus, 61%; polio, 61%; and measles, 70%. The government pays no vaccination costs.

As of 2002, the crude birth rate and overall mortality rate were estimated at, respectively, 36.4 and 25.1 per 1,000 people. Only 6% of married women ages 15–49 years used contraception as of 1999. Of all births in 1993–96, 20% were underweight. In 2005 the infant mortality rate was estimated at 130.79 per 1,000, one of

the highest in the world. The maternal mortality rate in 1989–95 skyrocketed to 1,500 per 100,000 live births; as of 1998, the rate was 1,100.

Since 1982, South African destabilization of Mozambique has caused children's health to suffer. War has lead to the closure of 48% of the primary care network. The war has displaced over three million people and accounted for an estimated 500,000 childhood deaths between 1981–88. In addition, there were approximately 1.1 million civil war-related deaths between 1981 and 1992. Estimated average life expectancy was only 40.32 years in 2005.

Mozambique has a very serious AIDS problem. The HIV/AIDS prevalence was 12.20 per 100 adults in 2003. As of 2004, there were approximately 1,300,000 people living with HIV/AIDS in the country. There were an estimated 110,000 deaths from AIDS in 2003.

⁴²HOUSING

In 1997, there were about 3,540,700 housing units nationwide to serve about 3,634,581 households. The average household had 4.3 people. At last estimate, more than 60% of housing units were constructed of woven straw, about 15% of cane and wood sticks, and nearly 10% of bricks and concrete. Approximately 65% of all households used well water, nearly 20% river and spring water, almost 10% piped outdoor water, and less than 5% piped indoor water. Nearly 96% were without electricity, and over half had no toilet facilities.

⁴³EDUCATION

The education system in Mozambique has slowly been rebuilt after the civil war, which destroyed at least 50% of primary schools. In 1990, private schooling was reintroduced. Education is compulsory for seven years, but in practice, most students do not study for the full compulsory period. Primary school covers these first seven years. This is followed by five years of general secondary education or five years of technical school. The academic year runs from August to June.

Primary school enrollment in 2003 was estimated at about 55% of age-eligible students. The same year, secondary school enrollment was about 12% of age-eligible students. It is estimated that about 52.4% of all students complete their primary education. The student-to-teacher ratio for primary school was at about 67:1 in 2003; the ratio for secondary school was about 27:1.

Eduardo Mondlane University is established at Maputo. The objective of the government is to promote the spread of education at all levels through democratization guided by the state. In 2003, about 1% of the tertiary age population were enrolled in some type of higher education program. The adult literacy rate for 2004 was estimated at about 46.5%, with 62.3% for men and 31.4% for women.

As of 2003, public expenditure on education was estimated at 2.4% of GDP, or 12.3% of total government expenditures.

⁴⁴LIBRARIES AND MUSEUMS

The National Library of Mozambique, founded in 1961, contains 110,000 volumes. There is a small public library system. The principal museums in Maputo are the Museum of Natural History, founded in 1911, specializing in natural history and ethnography; the Freire de Andrade Museum (minerals); and the Military His-

tory Museum. Beira and Nampula have general museums; Manica has a natural history museum; and Isla da Inhaca, near Maputo, has a museum of marine biology. The National Museum of Ethnology is in Nampula.

⁴⁵MEDIA

Postal and telecommunications services are government-operated. In the larger cities, telephones are automatic. In 2003, there were an estimated five mainline telephones for every 1,000 people; about 12,700 people were on a waiting list for telephone service installation. The same year, there were approximately 23 mobile phones in use for every 1,000 people.

Radio Moçambique, the official radio service, broadcasts in Portuguese, English, Afrikaans, and local languages. TV Mozambique is the government-owned television service. Several private stations are operational, including about 40 community radio and television stations that are partially subsidized by the government and UNESCO. As of 2001, there were 12 AM and 17 FM radio stations (about 14 were privately owned) and 1 national television station. In 2003, there were an estimated 44 radios and 14 television sets for every 1,000 people. The same year, there were 4.5 personal computers for every 1,000 people and 3 of every 1,000 people had access to the Internet. There was one secure Internet servers in the country in 2004.

In 2002, major daily newspapers included *Notícias* (circulation 33,000), and *Diario do Moçambique* (16,000). Both papers are representative of the ruling party, as is the weekly publication *Domingo* (25,000). There are a number of smaller independent publications.

The constitution, the 1991 Press Law, and the 1992 Rome Peace Accords provide for free expression, including free speech and a free press; however, though some improvements were reported, the government has restricted some press freedoms.

⁴⁶ORGANIZATIONS

The Mozambique Chamber of Commerce, founded in 1980, is located in Maputo. Only a small percentage of the nation's workers belong to unions. There is a national teacher's union.

FRELIMO has emphasized mass organizations, such as the Organization of Mozambican Women and the Organization of Mozambican Youth. Scouting programs and active chapters of the YMCA/YWCA are available for youth. There are also several sports associations promoting competitions for amateur athletes.

There are national chapters of the Red Cross Society, Habitat for Humanity, the Society of St. Vincent de Paul, UNICEF, and Caritas.

⁴⁷TOURISM, TRAVEL, AND RECREATION

Prior to independence, tourism, mostly from South Africa and the former Rhodesia, was a very important activity. However, concern for security in the late 1970s and throughout the 1980s due to the political situation left the tourist industry at a mere fraction of its previous levels. Civil stability and economic prospects have improved and tourism has been steadily growing in Maputo, although it is still limited in other areas.

The coastal town of Pemba offers the third-largest natural bay in the world with white sand beaches and coral reefs that can be easily reached by most swimmers. Diving and water sports are popular in this town. The northern half of Mozambique Island, which has a number of old churches and mosques, has been declared a UNESCO World Heritage Site.

All foreign nationals need visas, which must be obtained prior to traveling. Yellow fever immunizations are required if traveling from an infected country.

Approximately 726,100 tourists visited Mozambique in 2003. Hotel rooms numbered 6,899 with 13,601 beds and an occupancy rate of 14%. Visitors stayed in Mozambique an average of two nights.

In 2004, the US Department of State estimated the cost of staying in Mozambique at \$242.

⁴⁸FAMOUS MOZAMBICANS

Eduardo C. Mondlane (1920–69) was the first president of FRE-LIMO. His successor, and later the first president of independent Mozambique, was Samora Moïsés Machel (1933–86). Joaquim Alberto Chissano (b.1939), foreign minister since independence, succeeded Machel as president in 1986; he served until 2005 and was succeeded by Armando Guebuza (b.1943).

⁴⁹DEPENDENCIES


Mozambique has no territories or colonies.

⁵⁰BIBLIOGRAPHY

Azevedo, Mario. *Historical Dictionary of Mozambique*. [computer file] Boulder, Colo.: netLibrary, Inc., 2000.

Azevedo, Mario, Emmanuel Nnadozie, and Tome Mbuia Joao. Historical Dictionary of Mozambique. Lanham, Md.: Scarecrow Press, 2003.

- Chingono, Mark F. *The State, Violence and Development: The Political Economy of War in Mozambique, 1975–1992.* Aldershot, England: Avebury, 1996.
- Ciment, James. Angola and Mozambique: Postcolonial Wars in Southern Africa. New York: Facts on File, 1997.
- Else, David. *Malawi, Mozambique, and Zambia*. Oakland, Calif. Lonely Planet, 1997.
- Hall, Margaret. Confronting Leviathan: Mozambique Since Independence. Athens: Ohio University Press, 1997.
- Harmon, Daniel E. Southeast Africa: 1880 to the Present: Reclaiming a Region of Natural Wealth. Philadelphia, Penn.: Chelsea House Publishers, 2002.
- Landau, Luis. Rebuilding the Mozambique Economy: Assessment of a Development Partnership. Washington, D.C.: World Bank, 1998.
- McElrath, Karen (ed.). *HIV and AIDS: A Global View*. Westport, Conn.: Greenwood Press, 2002.
- Newitt, M. D. D. A *History of Mozambique*. Bloomington: Indiana University Press, 1995.
- Rotberg, Robert I. Ending Autocracy, Enabling Democracy: The Tribulations of Southern Africa, 1960–2000. Cambridge, Mass.: World Peace Foundation, 2002.
- Waterhouse, Rachel. *Mozambique: Rising from the Ashes*. Oxford: Oxfam, 1996.
- Zeilig, Leo and David Seddon. *A Political and Economic Dictionary of Africa*. Philadelphia: Routledge/Taylor and Francis, 2005.



NAMIBIA

Republic of Namibia



CAPITAL: Windhoek

FLAG: Top left triangle is blue, center diagonal band is red, and the bottom right triangle is green. Colors are separated by narrow white bands. On the blue triangle is a golden sun with twelve triangular rays.

ANTHEM: Namibia Land of the Brave, music and words by Axali Doeseb.

MONETARY UNIT: The Namibian dollar (N\$) of 100 cents is in use; N\$1 = \$0.15748 (or \$1 = N\$6.35) as of

WEIGHTS AND MEASURES: The metric system is in use.

HOLIDAYS: New Year's Day, 1 January; Independence Day, 21 March; Workers' Day, 1 May; Casinga Day, 4 May; Ascension Day, 12 May; Africa Day, 25 May; Heroes' Day, 26 August; Day of Goodwill, 7 October; Human Rights Day, 10 December; Christmas, 25-26 December. Movable religious holidays include Easter and Easter Monday.

TIME: 2 PM = noon GMT.

¹LOCATION, SIZE, AND EXTENT

A vast land of desert and semidesert along the southwestern coast of Africa, Namibia covers 825,418 sq km (318,696 sq mi). Comparatively, the area occupied by Namibia is slightly more than half the size of the state of Alaska. It extends 1,498 km (931 mi) sse-NNW and 880 km (547 mi) ENE-WSW (excluding the Caprivi Strip). Namibia is bordered by Angola and Zambia in the N, by Botswana in the E, by South Africa in the SE and S, and by the Atlantic Ocean to the w, with a total land boundary length of 3,936 km (2,446 mi) and a coastline of 1,572 km (977 mi).

The enclave of Walvis Bay (1,124 sq km/434 sq mi) was administered from 1977 to 1994 as part of South Africa's Cape Province, as were 13 offshore islands. Walvis Bay was reincorporated into Namibia on 1 March 1994. Namibia's capital city, Windhoek, is in the center of the country.

²TOPOGRAPHY

Namibia is largely an elevated, waterless plateau partly suitable for arid grazing. The average altitude is 1,080 m (3,543 ft) above sea level; the high point, near the coast, is Konigstein, at 2,606 m (8,550 ft). Along almost the entire range of the coast there are sandy wastes and high, reddish sand dunes. The coastal strip comprises the Namib Desert, and the eastern region is part of the Kalahari Desert. All four permanent rivers form borders: the Kunene and Okavango in the north, the Zambezi in the northeast, and the Orange (Oranje) in the south.

³CLIMATE

Namibia's climate is the driest in Africa, with sunny, warm days and cooler nights, especially during the winter months. The average temperature along the coast is the summer is 23°C (73°F); in winter, the average temperature is 13°C (55°F). The fertile northern strip is always warmer, having a climate similar to that of southern Angola.

Much of Namibia is a land of perennial drought. The annual rainfall, which is concentrated in the November-March period, generally averages more than 70 cm (28 in) in the far north, 2.5-15 cm (1-6 in) in the south, and 35 cm (14 in) in the central plateau. But the rains often fail: some regions have gone nearly a century without a drop of rain.

⁴FLORA AND FAUNA

Namibia is the home of a great variety of large fauna and avifauna. In the game parks and the neighboring grazing areas, there are the tallest elephants in the world, along with rhinoceroses; an abundance of lions, cheetahs, and leopards; ostriches; and a profusion of ungulates, including the giraffe, zebra, kudu, eland, blackfaced impala, hartebeest, springbok, gemsbok, and wildebeest. Namibia is one of two countries in the world (with Mali) where there are elephants living in desert conditions. Desert elephants tend to have smaller bodies and larger feet than other elephants. Birds of prey are numerous, as are the Kori bustard and the Karroo korhaan. Among the unique flora are the desert welwitschia and many varieties of aloe. As of 2002, there were at least 250 species of mammals, 201 species of birds, and over 3,100 species of plants throughout the country.

⁵ENVIRONMENT

Namibia's environmental concerns include water pollution and insufficient water for its population. The nation has 6 cu km of renewable water resources. About 68% of the annual withdrawal is used in farming and 3% for industrial purposes. Only about 72%

of the people living in rural areas have access to improved water sources. Nearly all of the urban population has safe water. Deforestation and soil erosion also threaten the nation's land. Agricultural chemicals, such as DDT, pose a threat to the environment due to excessive usage.

The Namibian Wildlife Trust, organized in 1982, works closely with the Department of Nature Conservation to maintain the habitat and to prevent poaching of threatened fauna and avifauna. In 2003, 13.6% of Namibia's total land area was protected. Twelve nature conservation areas cover 99,616 sq km (38,462 sq mi). Among these are the 22,270-sq-km (8,603-sq-mi) Etosha National Park, one of Africa's best-run and least-visited animal preserves; a smaller game park near Windhoek; and the Namib Desert Park (23,401 sq km/9,035 sq mi), east of Swakopmund. There is a seal reserve at Cape Cross, north of Swakopmund. According to a 2006 report issued by the International Union for Conservation of Nature and Natural Resources (IUCN), the number of threatened species included 10 types of mammals, 18 species of birds, 4 types of reptiles, 1 species of amphibian, 11 species of fish, 1 type of mollusk, and 24 species of plants. Threatened species include the black rhino, cave catfish, and the wild dog. Burchell's zebra has become extinct.

⁶POPULATION

The population of Namibia in 2005 was estimated by the United Nations (UN) at 2,031,000, which placed it at number 140 in population among the 193 nations of the world. In 2005, approximately 4% of the population was over 65 years of age, with another 40% of the population under 15 years of age. There were 98 males for every 100 females in the country. According to the UN, the annual population rate of change for 2005–2010 was expected to be 1.1%, a rate the government viewed as too high. The projected population for the year 2025 was 2,061,000. The overall population density was 2 per sq km (6 per sq mi), with the far north the most densely populated region of the country.

The UN estimated that 33% of the population lived in urban areas in 2005, and that urban areas were growing at an annual rate of 2.54%. The capital city, Windhoek, had a population of 237,000 in that year. Other important areas (and their estimated populations) include Ondangwa (50,000) and Oshakati (40,000).

The prevalence of HIV/AIDS has had a significant impact on the population of Namibia. The UN estimated that 22.2% of adults between the ages of 15–49 were living with HIV/AIDS in 2001. The AIDS epidemic causes higher death and infant mortality rates, and lowers life expectancy.

⁷MIGRATION

Namibia's migrant labor force exceeds 100,000. Ovambo from northern Namibia have moved south since the 1920s to work in the diamond mines near the mouth of the Orange River, in the port of Walvis Bay, and in the cities and towns of the interior. Ovambo formerly migrated by the thousands to work in the gold mines of South Africa, but that traffic has diminished. Only 14,817 blacks of Namibian birth were resident in South Africa in 1991. Some Ovambo have gravitated from neighboring Angola

into northern Namibia. The resurgence of war in Angola in mid-1998 drove thousands of refugees into Namibia.

In 2000 there were 143,000 migrants residing in Namibia. Remittances in 2002 were Us\$783 million. In 2004, there were 14,773 refugees, primarily from Angola, and 2,155 asylum seekers. Of the refugees, 8,490 were detained in a camp at Osire. The net migration rate in 2005 was an estimated 0.52 per 1,000 population. The government views the immigration level as too high, but the emigration level as satisfactory.

⁸ETHNIC GROUPS

About 87.5% of the population is black; 6% is white; and 6.5% is mixed. Approximately 50% of total population belong to the Ovambo tribe, the largest group, who live mainly in the well-watered north. The second-largest group, constituting 9% of the population, is the Kavango, who reside along the Okavango River. The Damara, accounting for 7% of the populace, live east of the arid coast and to the south of the Ovambo, and the Herero, a herding people who range north of Windhoek, account for another 7%. The Nama, herders in the deep south, make up 5% of the population; the Caprivian, living in the easternmost portion of the strip, total 4%; the San (Bushmen) 3%; the Basters of Rehoboth, a farming community of mixed origin, 2%; and the Tswana 0.5%. The white population lives predominantly in central and southern Namibia. The Coloureds (peoples of mixed descent) live largely in Windhoek and other cities.

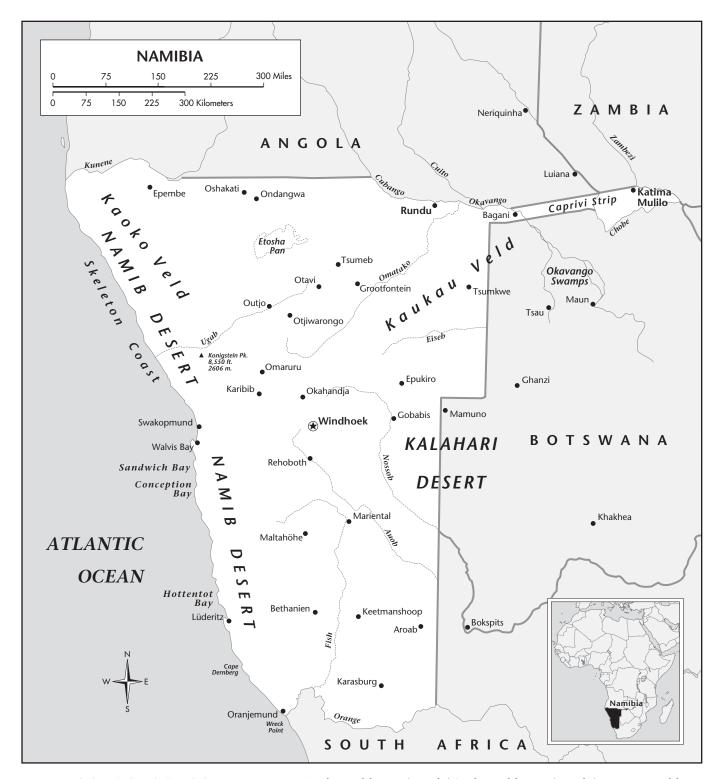
9LANGUAGES

The official language of Namibia is English; however, it is only used by about 7% of the population. Afrikaans is the common language used by most people, including about 60% of the white population. Approximately 32% speak German. Ovambo, in any of several dialects, is widely used throughout the country, and Herero is widely spoken in Windhoek. Other indigenous languages are also used by the various tribes.

¹⁰ RELIGIONS

The first missionaries to proselytize in Namibia were British Congregationalists and Methodists; German and Finnish Lutherans; and German-speaking Roman Catholics. As a result, between 80–90% of Namibians are Christians, with the largest denominations being Lutheran and Roman Catholic. Other principal denominations, include Baptists, Methodists, and the Church of Jesus Christ of Latter-Day Saints. There are also a number of Zionist churches that blend traditional African beliefs with Pentecostal Christianity. Nearly 10% of the population practices indigenous religions, primarily among the ethnic tribes. One notable custom is the ritual fire, which some tribes keep burning continuously to ensure life, fertility, prosperity, and the happiness of ancestors. There are small numbers of Jews, Muslims, Buddhists, and Baha'is in the

The constitution provides for religious freedom and this right is generally respected in practice. Though there is no state religion, the government seems to favor the Anglican, Lutheran, and Roman Catholic churches. Certain Christian holidays are celebrated as national holidays.



LOCATION: 11°44′ to 25°16′ E; 16°58′ to 28°58′ s. BOUNDARY LENGTHS: Angola, 1,376 kilometers (855 miles); Zambia, 233 kilometers (144 miles); Botswana, 1,360 kilometers (850 miles); South Africa, 966 kilometers (600 miles); Atlantic Ocean, including Walvis Bay, 1,489 kilometers (921 miles). TERRITORIAL SEA LIMIT: 12 miles.

¹¹TRANSPORTATION

As of 2004, Namibia was traversed by 2,382 km (1,481 mi) of narrow gauge railway. The system consisted of a main line from South Africa connecting east of Karasburg and continuing to Keetmanshoop (with a side branch to Lüderitz), Mariental, and Windhoek before heading eastward to the ranching area of Gob-

abis and north to the copper-mining area of Tsumeb. Westward from Windhoek and also southwestward from Tsumeb, the main rail lines link the interior with Swakopmund and Walvis Bay. Of Namibia's 42,237 km (26,271 mi) of roadway, a total of 5,406 km (3,363 mi) were paved in 2002. The Trans-Kalahari Highway links Namibia and Gauteng Province in South Africa. The Trans-Capri-

vi Highway links Namibia to Zambia, Zimbabwe, and northern Botswana. As of 2003, there were a total of 154,850 vehicles in Namibia, of which 73,550 were passenger vehicles and 81,300 were commercial vehicles.

Walvis Bay, a South African enclave from 1977 to 1994, has been the main handler of Namibia's imports and exports and the home of the territory's once-vital fishing fleet since the 1920s. About 95% of all Namibian seaborne trade is transshipped there. Lüderitz, the site of the first German entry in 1883, has lost its status as a port because of harbor silting and poor transport links. However, it remains a center of the territory's crayfish industry. In 2005, Namibia had one merchant vessel, a cargo ship, of 1,000 GRT or more, totaling 2,265 GRT.

In 2004, there were an estimated 136 airports, 21 of which had paved runways as of 2005. Namibia's international airport (Windhoek International) is near Windhoek, with other modern facilities at Rundu, Grootfontein, Walvis Bay, Lüderitz, Keetmanshoop, and Oranjemund. Other towns have dirt airstrips, and many white Namibians fly their own aircraft from their farms to the urban centers. Air Namibia flew 214,000 international and domestic passengers in 1997. South African Airways links Windhoek to Europe and to the principal cities in South Africa. In 2003, about 266,000 passengers were carried by domestic and international airlines.

¹²HISTORY

Paintings of animal figures on rock slabs in Namibia testify to at least 25,000 years of human habitation there. The San (Bushmen) may have been Namibia's earliest inhabitants. The Damara also claim to be the true indigenous Namibians, who were compelled to welcome waves of Herero and Ovambo from the north. By the 19th century, the Damara, Ovambo, and Herero were the largest indigenous ethnic groups. The Kavango and the Caprivians were settled in the areas where they now reside. There was competition for land, mostly between the Ovambo and the Herero. But then the invaders arrived. First came the Hottentots (now called Nama), brown-skinned peoples of mixed parentage from South Africa. They had guns and conquered a large swath of southern and central Namibia from the Herero and the Damara. The Germans came in 1883, initially as commercial colonizers and missionaries and then as soldiers. With military might, the Germans in the 1890s moved inland across the desert from Walvis Bay (which had been annexed by the British in 1878 and incorporated into Cape Colony in 1884) to Windhoek, establishing forts and subjugating the Herero and Damara. The Germans forcibly took land and cattle from the Herero, whose revolt was suppressed by the Germans at a cost of about 65,000 Herero lives. A Nama revolt met a similar fate in 1904.

When World War I broke out, the South Africans invaded Süd-West Afrika, as the German colony was then known. The South Africans wished to annex the territory, but the new League of Nations granted South Africa a mandate instead. From 1920 to 1946, South Africa administered the mandatory territory as if it were an integral part of the Union, but neglected social services and the Ovambo-Kavango sphere in the north.

After World War II, South Africa refused to acknowledge the jurisdiction of the UN over Namibia as a successor organization to the League of Nations. Instead, it progressively integrated Namibia into the Union. In the 1950s, senators from South West Africa

sat in the South African parliament. The UN took South Africa before the International Court of Justice, which gave ambiguous verdicts in 1962 and 1966, but in 1971 it decisively declared South Africa's occupation of Namibia illegal. In 1978, the UN Security Council rejected South Africa's annexation of Walvis Bay.

Meanwhile, in 1960, representatives of the indigenous majority had formed the South-West Africa People's Organization (SWA-PO) to seek independence and black majority rule. Beginning in 1966, but especially after 1977, SWAPO used guerrilla tactics with varying success. South Africa countered by building up its armed forces along Namibia's borders with Zambia and Angola, where SWAPO had established bases and from where it launched raids.

In 1978, South Africa ostensibly accepted a Western-sponsored plan for an independent Namibia, but at the same time sponsored elections for a constituent assembly (opposed by the UN) that resulted in the victory of a white-dominated multi-ethnic party, the Democratic Turnhalle Alliance. Representatives of the United States, the United Kingdom, the Federal Republic of Germany, France, and Canada then attempted to devise a formula acceptable to South Africa that would permit Namibia to proceed to independence in accordance with UN Security Council Resolution 435 of 1978. Black African countries rejected South Africa's demand that Cuban forces leave neighboring Angola as part of a settlement.

A "transitional government of national unity," composed of South African-appointed members of six parties, was installed in 1985. The South African administrator-general retained the right to veto legislation, and South Africa continued to exercise authority over foreign affairs and defense. On 13 December 1988, seven months of US-mediated (with observers from the Soviet Union) negotiations, resulted in the signing by Angola, Cuba, and South Africa of the Protocol of Brazzaville, by which South Africa agreed to implement the UN Plan for Namibia. Cuba and Angola agreed to a phased, total withdrawal of Cuban troops from Angola. Further agreements on details were signed in New York on 22 December 1988.

The process to implement UN Resolution 435 on 1 April 1989 started off shakily. In contravention of SWAPO president Sam Nujoma's assurances to the UN to abide by a cease-fire and repatriate only unarmed insurgents, around 2,000 armed members of the People's Liberation Army (PLAN), SWAPO's military wing, crossed into northern Namibia from Angola. South African forces were authorized to oppose them and 375 PLAN fighters were killed. This misunderstanding was overcome by negotiations and peace was restored.

Elections, held 7–11 November 1989, were certified as free and fair. This transitional period involved the return of some 42,000 refugees and the return of SWAPO politicians and PLAN fighters in exile. SWAPO took 57% of the vote, just short of the two-thirds necessary to allow it a free hand in drafting a constitution. The main opposition Democratic Turnhalle Alliance (DTA) received 29%. By 9 February 1990 the constituent assembly had drafted and adopted a constitution based on the 1982 constitutional principles. Namibia became independent on 21 March 1990. Nujoma was sworn in as president by UN Sec. Gen. Javier Pérez de Cuéllar. Namibia's independence shines as a UN success story.

Since independence, the SWAPO government has pursued a policy of "reconciliation" with the white inhabitants. It is a vibrant multiparty, nonracial democracy. On 1 March 1994, the reincor-

porating of Walvis Bay into Namibia was completed through an agreement with South Africa.

Nujoma won the two-day 7–8 December 1994 legislative and presidential elections with 76% of the vote to the DTA's Mishake Muyongo's 23%. SWAPO won, 53 of the 72 contested seats of the National Assembly; DTA, 15; United Democratic Front (UDF), 2; Democratic Coalition of Namibia, 1; Monitor Action Group (MAG), 1.

By the late 1990s, secessionist sentiments were growing among the 92,000 Lozi of the Caprivi Strip in northeastern Namibia. They formed the Caprivi Liberation Front, led by Mishake Muyongo, former SWAPO executive secretary and DTA leader. On 2 August 1998, Caprivi Liberation Army (CLA) rebels attacked military, police, and other government installations around Katima Mulilo in Caprivi. Namibia declared a state of emergency that lasted three weeks. Six soldiers and police officers, and several civilians died in the attack. Many rebels were captured or killed by security forces. By December 1998, 2,250 Namibians from the Caprivi region had crossed into Botswana, allegedly fleeing persecution by the Namibian Defense Force, and 2,232 of them were given asylum in Botswana. In 2005, over 130 Caprivians are being held for trial on charges of treason, of which 13 are lodging a complaint under one of the several international and regional human rights treaties applicable in the country.

In November 1998, SWAPO used its two-thirds majority in parliament to change the constitution to allow Nujoma a third term of office. This move attracted wide national and international criticism in what some observers called a "torpedoing of democracy" to suit certain individuals. Namibia's ambassador to Britain and high-ranking SWAPO member, Ben Ulenga, resigned in protest over this. In March 1999, he formed his own party, the Congress of Democrats (CoD). Nujoma went on to win the (substantially free and fair) elections held on 30 November and 1 December 1999, taking 77% of the vote and three-quarters (55) of the 72 parliamentary seats. The CoD (tied with DTA at 7 seats) won the highest number of opposition votes (10.5%). At its congress in 2002, Nujoma was reelected head of SWAPO, which he has led for nearly 40 years. Although Nujoma will remain president of SWA-PO until 2007, Hifikepunye L. Pohamba was selected as SWAPO's candidate at the extraordinary congress held in May 2004. Pohamba, former Minister of Lands, Resettlement and Rehabilitation, won the National Assembly and presidential elections with 76.4% of the votes. The elections of 15-16 November 2004, described as "generally free and well administered", gave SWAPO 55 of the 72 elected seats in the National Assembly. Six opposition parties won a total of 17 seats, including the CoD party, which won the largest number of opposition votes; the DTA; the National Unity Democratic Organization; the UDF; the Republican Party (RP); and the MAG.

Namibia maintained neutrality in its foreign policy, until the late 1990s, when 2,000 Namibian solders were sent to help President Laurent Kabila of the Democratic Republic of the Congo fight rebels. By August 2001, all but 150 of these troops had returned home. In December 1999 Namibia allowed Angolan troops to use its territory to pursue UNITA rebels. Between December 1999 and January 2000, scores of civilians were wounded or killed. The death of UNITA leader Jonas Savimbi in February 2002 and the subsequent peace accord between UNITA and the

Angolan government ended bouts of "hot pursuit" across the Namibian-Angolan border in connection with the quarter-century-long civil war in Angola. In 2003, the Namibian and Botswanan governments accepted the demarcation of their joint border along the Kwando, Linyanti, and Chobe rivers. In 2004, the Shesheke bridge across the Zambezi River was officially inaugurated, extending the Trans-Caprivi highway from Zambia and the DROC to Walvis Bay.

In June 2003, Namibia was included in free trade talks with the United States as part of the Africa Growth and Opportunity Act (AGOA). It also received more than Us\$37 million over five years in assistance from the Global Fund to fight HIV/AIDS and is one of 14 countries that will benefit from a Us\$15 billion five-year emergency plan for HIV/AIDS which was coordinated by the US government. Although the local production of anti-AIDS drugs was still being delayed, Namibia already provides anti-retrovirals to six public hospitals in an effort to assist the, then, 22.5% of the adult population that were HIV positive.

¹³GOVERNMENT

The Namibia constitution adopted on 21 March 1990 is considered a model of democratic government. Universal suffrage and a strong emphasis on human rights and political freedom are prominent. An independent judiciary and legal obligations to improve the disadvantaged sectors of the population are written into the government. Namibia has a bicameral legislature. It consists of a National Assembly of 72 deputies elected for a five-year term, and up to six members appointed by the president, and a National Council comprised of two members from each of 13 regions elected for a six-year term. The National Council functions purely in an advisory capacity. The president is elected by direct, popular vote and serves as head of state and government and commanderin-chief of the defense force for no more than two five-year terms. The constitution was amended in November 1999 specifically to allow Nujoma (alone) a third term, a move that has attracted criticism both from within the country and the international community. There is also an independent ombudsman to investigate complaints and take action in defense of the interests of individuals and organization in their dealings with the state.

¹⁴POLITICAL PARTIES

The South-West Africa People's Organization (SWAPO) is the largest political party, and during the struggle for independence, it was recognized by the OAU and the UN General Assembly as the sole legitimate representative of the Namibian people. SWAPO had a political wing, PLAN, that was engaged in war with South Africa. SWAPO's support comes chiefly from the Ovambo people of the north and from urban areas. The Democratic Turnhalle Alliance (DTA), a white-led amalgam of constituent ethnic parties, was the main opposition party in Namibia's first two elections. It narrowly lost the main opposition role (partly due to early alleged financial links with white South Africa) to the new (formed in March 1999) Congress of Democrats (CoD) in the 1999 elections. Three other parties—the United Democratic Front (UDF), the Monitor Action Group (MAG), and the Democratic Coalition of Namibia—won at least a seat in the 1994 and 1999 elections.

There are also several small ethnic parties, most of which were represented in the bodies appointed in 1985.

In the 1989 elections to the constituent assembly, SWAPO gained 41 seats (57.3%); the DTA 21 seats (28.6%); the United Democratic Front, four seats (5.6%); and the Action Christian National, three seats (3.5%). The other parties collectively gained three seats on 5% of the vote. In the 1994 elections, SWAPO maintained its commanding majority in the assembly, taking 73.9% of the vote, which translated to 53 seats. DTA held 15 seats; United Democratic Front, 2 seats; and one each by the Democratic Coalition of Namibia and the Monitor Action group. In the November/ December 1998 elections for National Council, SWAPO took 21 seats, DTA 4, UDF 1 seat. In the November/December 1999 presidential elections, Nujoma performed even better that in previous elections, winning 76.8% of the vote. Ben Ulenga of the CoD had 10.5%; Katuurike Kaura of DTA, 9.6%; and Chief Justice Garoëb of the UDF, 3%. SWAPO swept 55 of the 72 National Assembly seats; CoD and DTA, got 7 each; UDF, 2; MAG, 1.

Nujoma and SWAPO hold a monopoly on power in what a specialist on Africa, Mahmood Mamdani, calls the "old nationalist model"—in which the liberation party is "the custodian of the nation, and anyone who disagrees is unpatriotic".

In the 2004 local elections, SWAPO won 64% of the votes, CoD, 30%; DTA, 7.8%; UDF, 6%; and NUDO Progressive Party, Local Associations, RP, and NDMC, less than 5% of the votes each. The results of the 15–16 November 2004 presidential and National Assembly elections gave again a vast majority to SWAPO, with 76.3% of the votes backing up the newly elected president Hifikepunye Pohamba, followed by CoD (7.3%), DTA (5.2%), NUDO (4.2%), UDF (3.8%), RP (1.9%), and MAG (1.1%).

¹⁵LOCAL GOVERNMENT

There are 13 regions in Namibia. The most populous is Omusati, followed by Ohangwena, Khomas, Kavango, Oshana, Oshikoto, Otjozondjupa, Erongo, Caprivi, Kunene, Karas, Hardap, and Omaheke. They are governed by elected councils. Local governments (municipalities, towns and villages) have elected councils.

¹⁶JUDICIAL SYSTEM

The court system retains Roman-Dutch elements inherited from South Africa along with elements of the traditional court system. The formal court system is arranged in three tiers: 30 magistrates' courts, the High Court, and the Supreme Court. The Supreme Court serves as the highest court of appeals and also exercises constitutional review of legislation.

The traditional courts handle minor criminal offenses such as petty theft and violations of local customs. In 1991 a presidential commission recommended that the traditional courts be maintained provided they act consistently with the constitution and laws. Legislation enacted in 1993 was intended to bridge the gap between traditional and magistrates' courts by creation of a system of "community courts."

The constitution calls for an independent judiciary as well as an extensive bill of rights protecting freedom of speech, press, assembly, association, and religion and a guarantee of redress for those whose fundamental rights have been violated. It provides for an ombudsman to deliver free legal advice upon request.

Because of a shortage of trained magistrates and lack of legal counsel, courts typically face a significant backlog of cases awaiting trial. The government appointed the first public defender in 1993 and renewed funding for representation for indigent defendants.

Although the constitution specifically prohibits discrimination on the grounds of sex, race, color, ethnic origin, religion, creed, or social or economic status, some customary and apartheidbased laws dating from before independence have not yet been repealed.

¹⁷ARMED FORCES

The armed forces in Namibia numbered 9,000 active personnel in 2005 and included the Presidential Guard and an air wing. The Army was equipped with a small number of aging main battle tanks, 12 reconnaissance vehicles, 60 armored personnel carriers and 81 artillery pieces. The Navy numbered around 200, and operated two patrol craft and one utility helicopter for fishery protection. The air wing's equipment included two MiG-23 fighters, 11 fixed wing transports and two attack helicopters. The paramilitary arm consisted of a special field force of 6,000, which included border guards. Namibia participated in five UN peacekeeping efforts in Africa. In 2005, the defense budget totaled us\$160 million.

¹⁸INTERNATIONAL COOPERATION

Namibia became a member of the United Nations on 23 April 1990; it belongs to ECA and several nonregional specialized agencies, such as the FAO, IAEA, ILO, ITU, UNESCO, UNHCR, the World Bank, and the WHO. It also serves as a member of the African Development Bank, the ACP Group, the Commonwealth of Nations, G-77, the African Union, and the WTO. In the subregion, Namibia belongs to the South Africa Customs Union (SACU) and to the Southern Africa Development Community (SADC). Namibia is also part of the Common Monetary Area (CMA) that includes Lesotho, Swaziland, and South Africa. Namibia is a member of the Nonaligned Movement.

In environmental cooperation, Namibia is part of the Basel Convention, the Convention on Biological Diversity, Ramsar, CITES, the Kyoto Protocol, the Montréal Protocol, and the UN Conventions on the Law of the Sea, Climate Change, and Desertification.

¹⁹ECONOMY

Namibia's economy is dependent on a few primary commodity exports, including minerals (mainly diamonds, uranium, zinc, lead, copper, tin, lithium, and cadmium), livestock (both meat and hides), and fishing. Mining accounts for 14% of GDP and the majority of exports. Diamonds alone contribute approximately 10% of the national GDP. Tourism is also a growing Namibian industry. Led by the diamond industry, the GDP grew 6.6% in 1994, but by only 3.1% in 2003. The economy is highly linked to that of South Africa, in spite gaining independence from that country in 1990. Eighty percent of Namibia's imports originate there, and transport and communications infrastructure are strongly linked with South Africa. The Namibian dollar continues to be linked at parity to the South African rand. Following significant depreciation in 1998, the currency regained strength since 2002, with the exchange rate at us\$1 = N\$6.35 at the end of December 2005.

Although one of the most prosperous African countries, the country's high per capita income level (approximately us\$1,800)

is unevenly distributed. With 22.5% of the adult population infected at the end of 2003, the HIV/AIDS pandemic is also having a devastating effect on the economy. Nonetheless, a democratically elected government is following economic and social policies aimed at the development of previously neglected regions of the country and that respond to the major challenges faced by the population.

The economy has a superior transport and communications infrastructure, an extensive natural resource base, a small population, and a stable government committed to competitiveness in attracting investment. Large oil and gas reserves were discovered in 2000. For these reasons analysts believe that Namibia's economy holds enormous potential for long-term economic growth.

According to the last national census, unemployment was high at around 31% in 2001, and the government was geared toward the creation of jobs. The services sector is the largest employer (56%), followed by agriculture (31.1%) and industry (12.2%). The private sector employs about 43% of all employed persons. The government indicated it wished to privatize state-owned enterprises, including in the electricity, telecommunications, water, and transportation sectors, but established no time frame for such privatization. Although tourism accounted for less than 3% of GDP in 2002, it grew faster than any other sector of the economy. Ecotourism is an important segment of the tourism industry, as Namibia has a wide variety of wildlife and striking scenery.

²⁰INCOME

The US Central Intelligence Agency (CIA) reports that in 2005 Namibia's gross domestic product (GDP) was estimated at us\$15.8 billion. The CIA defines GDP as the value of all final goods and services produced within a nation in a given year and computed on the basis of purchasing power parity (PPP) rather than value as measured on the basis of the rate of exchange based on current dollars. The per capita GDP was estimated at us\$7,800. The annual growth rate of GDP was estimated at 4.2%. The average inflation rate in 2002 was 2.7%. It was estimated that agriculture accounted for 9.3% of GDP, industry 27.8%, and services 62.9%.

According to the World Bank, in 2003 remittances from citizens working abroad totaled us\$13 million or about us\$6 per capita and accounted for approximately 0.3% of GDP. Foreign aid receipts amounted to us\$146 million or about us\$73 per capita and accounted for approximately 3.2% of the gross national income (GNI).

The World Bank reports that in 2003 household consumption in Namibia totaled us\$2.38 billion or about us\$1,182 per capita based on a GDP of us\$4.3 billion, measured in current dollars rather than PPP. Household consumption includes expenditures of individuals, households, and nongovernmental organizations on goods and services, excluding purchases of dwellings. It was estimated that for the period 1990 to 2003 household consumption grew at an average annual rate of 4.1%. It was estimated that in 2002 about 50% of the population had incomes below the poverty line.

²¹LABOR

As of 2005, the labor force was estimated at 820,000 workers. In 2000 (the latest year for which data was available), agriculture accounted for 31.1% of the workforce, with another 56% in the ser-

vice sector, 12.2% in industry, and 0.7% in undefined occupations. In 2002, the unemployment rate was nearly 40%.

The constitution provides freedom of association, including the right to form and join trade unions, which was extended to public servants, farm workers, and domestic employees under the Labor Act of March 1992. The principal trade union organizations are the National Union of Namibian Workers (NUNW), a SWAPO-aligned federation, and the Namibia Federation of Trade Unions (NFTU). The main public service and construction unions are affiliates of the Namibia People's Social Movement (NPSM), formerly known as the Namibian Christian Social Trade Unions. Workers generally have the right to strike. Collective bargaining is permitted but is virtually only practiced in the mining and construction industries.

The minimum legal working age is 14, however child labor remains prevalent especially in rural areas. There is no legal minimum wage, and many workers have difficulty maintaining a decent standard of living. The legal workweek is set at 45 hours with a mandatory 24-hour rest period per week. The government implements health and safety standards.

²²AGRICULTURE

Less than 1% of Namibia is arable. About 31.1% of the active population depends on agriculture for their living. Agriculture consists of two sectors: a commercial sector with some 50,000 workers (producing 80% of annual yields), and a subsistence sector situated largely in communal areas. Colonialism left Namibia with a three-tier agricultural production system: 4,000 commercial ranches; 20,000 stock-raising households; and 120,000 mixed-farming operations. The ranches displaced local farmers on 66% of the viable farmland and left only 5% of the land to the 120,000 mixed-farming operations.

Corn is grown primarily in the area known as the Grootfontein–Otavi–Tsumeb triangle, where farms are much smaller than in other parts of the country. Corn production in 2004 amounted only to 33,000 tons (down from 50,000 tons in 1991). Recent droughts have created a dependency on grain imports. Namibia is dependent on South Africa for corn, sugar, fruit, and vegetables. In 2004, Namibia's agricultural trade deficit was us\$43.3 million.

Caprivi and Kavango in the northeast have potential for extensive crop development. Communal farms there are estimated to produce 60% of their staple food, such as mahango (which is also used to brew beer). Cotton, groundnut, rice, sorghum, and vegetable production have begun on an experimental basis in Kavango. An irrigation project at Hardap Dam near Mariental produces corn, alfalfa, feed corn, and grapes.

²³ANIMAL HUSBANDRY

Namibia is an arid country with very little arable land. Livestock production is the major agricultural activity, making up more than 90% of that sector's output. In 2005, there were an estimated 2,500,000 head of cattle, 2,900,000 sheep, and 2,100,000 goats. In 2005, meat production totaled 107,600 tons, including 77,300 tons of beef, 14,000 tons of mutton, and 5,000 tons of goat meat. Karakul pelts have been a leading export, but the world market is currently depressed. Namibia has ideal conditions for commercial

breeding of ostriches, and of other African game animals for meat, hide, trophy, and tourism purposes.

²⁴FISHING

The fish stocks of the rich Benguela current system were seriously depleted in the late 1970s and throughout the 1980s. Most species, however, were expected to recover by the late 1990s as a result of conservation programs. Fishing and fish processing are among the nation's best prospects for employment and economic growth. In early 1992, a new fisheries code was presented to parliament, which stressed employment and training opportunities for Namibian citizens, profit reinvestment, and revenue gain for the nation. The total catch in 2003 was 636,464 tons, with Cape hakes accounting for 192,275 tons and Cape horse mackerels for 366,912 tons. After independence in 1990, the volume of the nominal catch skyrocketed nearly tenfold. Exports of fish and fish products totaled us\$333 million in 2003.

²⁵FORESTRY

About 10% of Namibia consists of forests and woodland, including woodland savanna, all in the north and northeast. Most of the timber is used locally.

²⁶MINING

Namibia is among the world's premier producers of gem diamonds. In 2003 the mineral industry accounted for 20% of GDP and about two-thirds of the country's exports by value. More than 6,000 workers were employed by the minerals industry. The most valuable minerals were diamonds, uranium, copper, silver, lead, zinc, gold, pyrite, and salt. Diamonds were mainly recovered from a 96 km stretch along the coastline north of the Orange River; which produced 1,481,489 carats in 2003. Also produced in 2003 were tantalum, tin, cement, fluorspar, gypsum, semiprecious stones (agate, amethyst, garnet, pietersite, rose quartz, sodalite, and tourmaline), dolomite, granite, marble, sulfur (pyrite concentrate), and wollastonite.

In 2003, mine copper output was estimated at 19,500 metric tons (copper content), up from 18,012 metric tons in 2002; mine lead, 18,782 metric tons (metal content); zinc concentrate, 60,500 metric tons (metal content); and salt, 697,914 metric tons. Rössing Uranium, owned by Río Tinto-Zinc, of the United Kingdom, produced uranium oxide at the world's sixth-largest producing uranium mine, at Swakopmund. Coal has been discovered in southeastern Namibia. Mineral exports accounted for one-half of total export value. In the period 1999–2003, the following minerals experienced one or more years of no output: antimony, arsenic, tantalite, tin, industrial diamond, gypsum, lithium minerals (amblygonite, lepidolite, and petalite), several semiprecious gemstones (amethyst, chrysocolla, garnet, crystal quartz, pietersite, rose quartz, and tourmaline), and sulfur.

²⁷ENERGY AND POWER

Namibia, as of 1 January 2005, had no proven reserves of crude oil, or refining capacity, but does have proven reserves of natural gas. In 2004, Namibia's demand for refined oil products and imports each averaged 23,000 barrels per day.

Proven reserves of natural gas have been placed, as of 1 January 2005 at 2.2 trillion cu ft. However in 2003, there was no recorded demand or output of natural gas.

Namibia generates around 50% of the electric power it consumes domestically. The main source is the 240 MW Ruacana hydroelectric plant. However, output is cyclical, necessitating the importation of power from South Africa. In addition, the Ruacana plant has been experiencing significant problems, thus boosting the need by Namibia to import power. In 2003, demand for electric power totaled 2.37 billion kWh, with production that year totaling 1.46 billion kWh.

²⁸INDUSTRY

Namibia's small industrial sector has centered on meat packing and fish processing, with some production of basic consumer goods. There are furniture and clothing factories, metal and engineering works, assembly plants for imported components, and a cement plant (which, however, closed in 1999 due to pollution risks to the lives of workers and residents in the area). A Malaysian textile company, Ramatex, established a garment factory in Windhoek in 2002, yet was closed in 2005 following accusations of workers' rights violations and inappropriate environment and labor conditions.

In 2002, the manufacturing sector represented 10.7% of the national GDP. Historically dependent on South Africa's manufacturing sector, Namibia processes fish, minerals and meat for export, and produces food and beverages. The government has committed to a mixed-market economy and aims to diversify the economy away from its traditional reliance upon the mining sector, encouraging private-sector investment and export-oriented manufacturing industries. Although the construction only contributed 2.2% of GDP in 2002, new projects included extending the Northern Railway line from Tsumeb to Oshikango, the construction of a new State House, the resurfacing of the Kongola-Katima road, and the extension of the Trans-Caprivi highway westward.

Namibia remains underexplored with regard to oil and natural gas, but its greatest potential in the hydrocarbon sector remains with natural gas. The main significant discovery as of 2002 was the Kudu gas field off Luderitz. Originally involving big multinationals such as Shell and ChevronTexaco, these companies withdrew leaving the state-owned National Petroleum Corporation of Namibia (Namcor) in charge. Plans were to construct a moderate-size electric power generation plant in Orangemund, a pipeline to the Western Cape in South Africa, and potentially two electric power plants there. The primary partners in the Kudu gas field project are Namcor, NamPower, Energy Africa and South Africa's Electricity Supply Commission (ESKOM).

²⁹SCIENCE AND TECHNOLOGY

The Namibia Department of Agriculture and Rural Development, founded in 1979 at Windhoek, supports extensive research on natural resources and ecology. The Desert Ecological Research Unit of Namibia, founded in 1963 at Swakopmund, carries out exploration and research in the Namib Desert and semiarid Namibia. The University of Namibia has a faculty of science. The Namibia Scientific Society, at Windhoek, is concerned with ornithology, spelae-

ology, botany, archaeology, herpetology, astronomy, and ethnology. Natural science exhibits are displayed at the Lüderitz Museum, the Museum Swakopmund, and the National Museum at Windhoek. In 1987–97, science and engineering students accounted for 4% of college and university enrollments. In 2002, Namibia's high technology exports totaled Us\$6 million, or 1% of its' manufactured exports.

³⁰DOMESTIC TRADE

Windhoek is the country's major commercial center. A good road network, increasingly paved, facilitates trade and communications around the country. The marketing and distribution systems are mainly controlled by foreign investors and managers from South Africa and Germany. Domestic trade is heavily dependent on South African imports for most consumer goods; there is also significant South African presence in domestic investment mainly in the form of pension funds, life insurance and transactions between commercial banks. Business hours are from 7:30 AM to 4:30 or 5 PM, Monday through Friday. Many businesses are closed from mid-December to mid-January for a summer holiday.

³¹FOREIGN TRADE

Key export markets for Namibia are the United Kingdom (48%), South Africa (23%), Spain (15%), and France (4%). Main exports in 2001 were diamonds (approximately 46% of total export earnings in 2003), processed fish, other minerals, animals and derived products, and beverages and other foods. Along with uranium, copper, silver, lead, zinc, and gold, mineral exports accounted for 68.9% of total export earnings in 2002. The Walvis Bay enclave is an export-processing zone, with the potential of becoming a center for re-exports toward Angola, South Africa, Zimbabwe, and Botswana.

Leading imports are vehicles and transport equipment, petroleum products and fuel, chemicals, foodstuffs, and machinery and electrical equipment. South Africa (80%), the United States (4%), Germany (2%), and Japan are the leading suppliers for Namibia's imports.

Princina	l Tradina	Partners _	Namibia (2003)
Principa	ı ıraqınq	Partners –	· Namibia (2003)

(In millions of US dollars)

Country	Exports	Imports	Balance
World	1,303.7	1,427.9	-124.2
South Africa	410.7	1,149.0	-738.3
Angola	324.9	4.5	320.4
Spain	167.0	19.4	147.6
United Kingdom	135.7	17.5	118.2
United States	35.2	14.2	21.0
Congo	33.8		33.8
France-Monaco	23.4	9.0	14.4
Italy-San Marino-Holy See	23.0	2.8	20.2
Germany	14.5	33.5	-19.0
Netherlands	13.9	3.0	10.9

(...) data not available or not significant.

SOURCE: 2003 International Trade Statistics Yearbook, New York: United Nations, 2004.

(In millions of US dollars)		
Current Account		270.6
Balance on goods	-465.9	
Imports	-1,726.0	
Exports	1,260.2	
Balance on services	111.1	
Balance on income	226.3	
Current transfers	399.0	
Capital Account		57.0
Financial Account		-653.3
Direct investment abroad	10.8	
Direct investment in Namibia	33.3	
Portfolio investment assets	-217.4	
Portfolio investment liabilities	3.9	
Financial derivatives		
Other investment assets	-451.1	
Other investment liabilities	-32.7	
Net Errors and Omissions		0.2
Reserves and Related Items		325.5
() data not available or not significa	ant.	
SOURCE: Balance of Payment Statistic International Monetary Fund, 2004.	es Yearbook 2004, Washington,	DC:

³²BALANCE OF PAYMENTS

Traditionally, Namibia has maintained a trade surplus resulting from its valuable mineral exports. However, over 95% of Namibia's consumption and investment goods are imported, resulting in wide fluctuations in the merchandise trade surplus due to the constant changes in world mineral prices. Displaying a trade deficit, the overall balance of payments went from a deficit of Us\$50 million in 2002 to a deficit of Us\$103 million in 2003.

Namibia joined the IMF in September 1990, when it began opening more to foreign trade. In recent years, the current account has maintained a surplus, due to surpluses in net current transfers, particularly in Southern African Customs Union (SACU) receipts and foreign development assistance not linked to capital assets. Germany, the United States, and Scandinavian countries are the principal bilateral donors. Although revenues from the SACU are expected to decline for Namibia as a result of the 2002 new arrangements, they still represent an important financial source for the government.

³³BANKING AND SECURITIES

Banking activities have recorded strong growth since independence in 1990, while the range of financial institutions operating in Namibia has begun to expand. Total assets of the four main commercial banks more than doubled in 1991–95, and during 1995 bank lending to the private sector rose by 34%, that represented 92% of total domestic credit, of which 41% comprised loans to individuals. There have been no banking failures since independence, but the regulatory regime inherited from South Africa is being brought more into line with international norms under a new banking institutions act that was due to come into effect in 1997.

First National Bank Namibia and Standard Bank Namibia have the largest branch networks and remain wholly owned subsidiaries of their South African parent banks. Other commercial banks included the Commercial Bank of Namibia (CBN, a subsidiary of the Geneva-based Société financière pour les pays d'outre mer, or SFOM), South Africa's Nedcor Bank, FirstRand Limited, and Bank Windhoek (in which South Africa's ABSA Bank is the main shareholder). In mid-1996, Bank Windhoek completed a merger with the Namibia Building Society. The City Savings and Investment Bank (CSIB) was launched in 1994 as Namibia's first indigenously owned financial institution. At that time it had a single branch in Windhoek, but has since grown. The International Monetary Fund reports that in 2001, currency and demand deposits—an aggregate commonly known as M1—were equal to us\$733.3 million. In that same year, M2-an aggregate equal to M1 plus savings deposits, small time deposits, and money market mutual funds—was us\$1.2 billion. The discount rate, the interest rate at which the central bank lends to financial institutions in the short term, was 9.25%.

Within four years, the Namibian Stock Exchange (NSE), which started operations in October 1992, grew to become sub-Saharan Africa's second-largest in terms of market capitalization, next to the Johannesburg Stock Exchange (JSE). The NSE is increasingly being used by local firms to raise capital for business expansions, while foreign investors are buying into Namibian equities through new listings and rights offers, which have been mainly oversubscribed. Some 95% of the NSE's overall market capitalization comprises dual-listings of South African parent groups of Namibian subsidiaries. Thirteen different companies were listed in 2001, when local market capitalization was us\$151 million. As of 2004, a total of 13 companies were listed on the NSE, which had a market capitalization that year of us\$442 million.

³⁴INSURANCE

The government embarked on a considerable shake-up of the insurance and pensions sector during the 1990s, over which the South African mutual societies had the biggest influence. Premium income continued to be invested mainly in South African assets following independence, overriding Namibian insurance funds like the Government Institutions Pension Fund (GIPF).

Legislative amendments of 1995 required that 35% of Namibian-generated funds under management be reinvested in specified local assets. A long-term insurance bill tabled at the end of 1996 made it compulsory for South African mutuals to establish Namibian-registered public companies and match net liabilities with local assets. As part of their asset localization measures, Sanlam and Old Mutual launched the first Namibian unit trusts in 1995. Other major insurance companies include Metropolitan Life and Mututal and Federal Insurance Company.

³⁵PUBLIC FINANCE

Although per capita GDP is one of the highest in Africa, the majority of Namibia's people live in poverty. The economy is one of the most advanced in the region, but income distribution is very skewed. In order to combat this problem, the government continues to concentrate its spending on social services. A large portion of the budget is also allocated to development projects, in-

Public Finance - Namibia (2002)

(In millions of Namibian dollars, budgetary central government figures)

Revenue and Grants	10,349	100.0%
Tax revenue	9,326	90.1%
Social contributions	53	0.5%
Grants	34	0.3%
Other revenue	936	9.0%
Expenditures	10,657	100.0%
General public services	2,818	26.4%
Defense	956	9.0%
Public order and safety	1,044	9.8%
Economic affairs	1,106	10.4%
Environmental protection	·	
Housing and community amenities	955	9.0%
Health	1,128	10.6%
Recreational, culture, and religion	234	2.2%
Education	2,384	22.4%
Social protection	774	7.3%

(...) data not available or not significant.

SOURCE: Government Finance Statistics Yearbook 2004, Washington, DC: International Monetary Fund, 2004.

cluding boosting the construction industry and expanding the infrastructure.

The US Central Intelligence Agency (CIA) estimated that in 2005 Namibia's central government took in revenues of approximately us\$1.9 billion and had expenditures of us\$2 billion. Revenues minus expenditures totaled approximately -us\$94 million. Public debt in 2005 amounted to 39.6% of GDP. Total external debt was us\$1.164 billion.

The International Monetary Fund (IMF) reported that in 2002, the most recent year for which it had data, budgetary central government revenues were N\$10,349 million and expenditures were N\$10,657 million. The value of revenues in US dollars was U\$10,657 million and expenditures U\$1,081 million, based on a market exchange rate for U\$10,081 million, based on a market exchange rate for U\$10,081 million were as follows: general public services, U\$10,081 million were as follows: general public services, U\$10,081 million, U\$10,0

³⁶TAXATION

There is a progressive personal income tax with a top rate of 35%. The basic tax on corporate profits is 35%. Nonresident shareholders are taxed 10% on dividends, and there is a tax on undistributed profits. Mining companies, and oil and gas extraction companies are taxed at special rates. As of 27 November 2001, a value-added tax (VAT) replaced the 8% general sales tax (GST), with a standard rate of 15%. Exempted from VAT are education, medical services, hotel accommodations, and public transportation. There are also excise taxes on luxury goods.

³⁷CUSTOMS AND DUTIES

Namibia is part of the Southern African Customs Union (SACU), Preferential Trade Area for Eastern and Southern Africa (PTA), the Common Market for Eastern and Southern Africa (COME-

SA), and the SADC Free Trade Protocol. No tariffs exist on most goods moving between members, but there is a 15% duty on non-imports from nonmember nations, plus a 15% sales duty. It also has signed bilateral trade agreements with over 20 major trading nations around the world. Imports from outside the union are subject to a common tariff rate based on the Harmonized System of Import Classification; most imports need licenses. South Africa levies and collects most of the customs and excise duties for the other members and then pays each a share, based on an established formula. Namibia has double taxation agreements with South Africa, the United Kingdom, Sweden, and Germany (but not the United States) and is a member of the United Nations, the World Bank, the International Monetary Fund, and the World Trade Organization.

³⁸FOREIGN INVESTMENT

International investment, mostly South African, has historically played an important role in Namibia. In addition, there is significant UK and US investment in mining. Several international oil and gas distribution as well as fishing companies operate in Namibia. In December 1990, foreign investment legislation was liberalized. In April 1993, Namibia announced a program of private-sector investment incentives that included lower taxes, grants, and development loans. In 1994, the government created an export processing zone at Walvis Bay. Namibia's goal is to create an infrastructure that will serve as a reexport center for southern Africa, including Angola, South Africa, Zimbabwe, and Botswana.

The total foreign direct investment (FDI) in Namibia as a percent of GDP increased from 17.8% in 1998 to over 25% in 2004.

³⁹ECONOMIC DEVELOPMENT

Namibia's government will continue to build and diversify its economy around its mineral reserves. Priorities include expanding the manufacturing sector, land reform, agricultural development in the populous north, and improved education and health opportunities. Transfer of Walvis Bay and 12 offshore islands to Namibia in 1994 returned to Namibia its deep-water port and 20% of its offshore rights. With 9,000 workers, the fishing industry is an increasingly important source of private-sector employment.

The five-year development program started in 1994 set an annual growth rate target of 5%, highlighting government budget cuts and foreign investment and trade. As of 2002, gross domestic product (GDP) growth since the mid-1990s had averaged 3.5% a year. Unemployment remained high, at around 30% of the labor force, and economic growth was not substantial enough to significantly reduce poverty. The 2004–05 budget aimed to limit the fiscal deficit to 1.6% of GDP. The recent Namibian Stock Exchange (NSX) continues to expand, gaining weight particularly in sub-Saharan Africa.

⁴⁰SOCIAL DEVELOPMENT

By many economic and social indicators, including population per physician, per hospital bed, and per telephone, Namibia is statistically better off than many other sub-Saharan African countries. However, such comparisons also mask the huge disparities between rural and urban Namibia, and between its black and white populations.

The government is obliged by the constitution to promote actively the welfare of the people, including gender, racial and regional equality. Considerable discrimination against women exists in both formal and customary law. Community property laws, for example, define women as legal minors, unable to enter into any kind of contract without the husband's signature. In the absence of this permission, women may not open a bank account or purchase property. Some measures were taken to address these inequities through the Married Person's Equality Bill, which outlaws discrimination against women in civil marriages. However, the law does not affect practices in customary, or traditional, marriages. Domestic abuse and violence are widespread, and cultural views of women exacerbate the problem.

Human rights are generally respected. However, there are excesses by security forces, and prison conditions remain harsh. Indigenous San peoples have historically faced discrimination from Namibia's other ethnic groups. The government has attempted to redress the marginalization of the San by increasing their participation in decision-making on issues that affect them. These efforts have been applied unevenly, and the San remain relatively isolated and largely excluded from national decision making.

⁴¹HEALTH

In 2004, there were an estimated 30 physicians, 168 nurses, and four dentists per 100,000 people. Safe water and adequate sanitation were available to 77% and 41% of the population, respectively. Since health services are provided by the ethnically-based secondtier authorities, the system is effectively segregated. Approximately 57% of the population had access to health care services.

In 2005, average life expectancy was 43.93 years and infant mortality was 48.98 per 1,000 live births. As of 2002, the crude birth rate and overall mortality rate were estimated at, respectively, 34.2 and 22.3 per 1,000 people and the maternal mortality rate was estimated at 230 per 100,000 live births. About 29% of married women ages 15 to 49 years used some form of contraception.

Immunization rates for children up to one year old were: tuberculosis, 100%; diphtheria, pertussis, and tetanus, 79%; polio, 79%; and measles, 68%. The rates for DPT and measles were, respectively, 72% and 66%. About 26% of children under age five were malnourished. The Namibian government is considering fortifying foods with vitamin A and/or iron. Vitamin A deficiencies were seen in 20.4% of children under age five and goiter is a common problem.

The HIV/AIDS prevalence was 21.30 per 100 adults in 2003, the 6th highest rate in the world. As of 2004, there were approximately 210,000 people living with HIV/AIDS in the country. There were an estimated 16,000 deaths from AIDS in 2003. The epidemic was worst in the northeastern part of the country, where rates of infection were as high as 29% of the population. HIV/AIDS was the leading cause of mortality, followed by pneumonia, tuberculosis, and malaria. Measles and polio prevalence was low.

⁴²HOUSING

There is a sharp contrast in housing standards between white and black Namibians primarily because the economic imbalance between these groups has not evened out since the end of apartheid.

A majority of the population is rural, where most dwellings are self-constructed from local materials. In a 1991 housing survey, 50% of all housing units were kraals (huts) made from pole frames and thatch or mud walls. Some kraal are plastered with cow dung. It was estimated that 58% of all households lived in these type of huts. About 40% of kraal households had seven or more members. About 33% of all housing units were detached homes, but these were only serving 30% of all households.

The urban areas of Windhoek, Walvis Bay, and Swakopmund have faced housing challenges with rapid urbanization in those areas. In 2001, about 30% of all residents in Windhoek lived in informal settlement communities. From 1991–99, the city had developed three reception areas that were intended to be temporary settlements for new residents, who would have been resettled under the squatter's policy. Unfortunately, the settlements grew more quickly than the land and utility systems could be developed. In other cities, it has been estimated that about up to 70% of urban residents live in informal settlements. Regional and town governments build and rent housing to migrants, but the demand has overwhelmed the supply. In the 1990s, the backlog in housing units was estimated at 45,000 units.

In 2001, there were about 346,455 private households. The average number of people per household was about 5.1. About 87% of all households had access to safe drinking water. Less than 50% had access to modern toilet facilities, only 32% have electric lighting, and 62% used wood or charcoal for cooking fuel.

⁴³EDUCATION

Education is compulsory for 10 years between the ages of 6 and 16. Primary education is for seven years, and secondary lasts for five years. The academic year runs from February to November. In 2001, about 23% of children between the ages of three and five were enrolled in some type of preschool program. Primary school enrollment in 2003 was estimated at about 78% of age-eligible students; 76% for boys and 81% for girls. The same year, secondary school enrollment was about 44% of age-eligible students; 39% for boys and 50% for girls. It is estimated that about 92.4% of all students complete their primary education. The student-to-teacher ratio for primary school was at about 28:1 in 2003; the ratio for secondary school was about 24:1.

Higher education is provided primarily by the University of Namibia, the Polytechnic of Namibia, and the Colleges of Education (at Windhoek, Ongwediva, Rundu, and Caprivi). There is an Academy for Tertiary Education for adult students. In 2003, about 7% of the tertiary age population were enrolled in some type of higher education program. The adult literacy rate for 2004 was estimated at about 85%.

As of 2003, public expenditure on education was estimated at 7.2% of GDP, or 21% of total government expenditures.

⁴⁴LIBRARIES AND MUSEUMS

Public libraries serve most cities and towns in an extensive network. The National Archives and a public library (78,000 volumes) are both located in Windhoek, as is the National Library, which contains about 90,000 volumes. The library of the University of Namibia at Windhoek holds 86,800 volumes.

There is a National Museum of Namibia in Windhoek, with an emphasis on the natural and human sciences, and local museums

in Lüderitz, Swakopmund, Gobabis, Omaruri, Outjo, Tsumeb, and other towns. The State Museum in Windhoek features objects from the cultures of the Nama, Bushman, Herero, Ovambo, and other Southern African peoples. The Lüderitz Museum features displays of diamond mining.

⁴⁵MFDIA

Namibia has good quality telephone service, with at least 18 automatic telephone exchanges that can put callers in touch with 63 countries. Communication with rural areas is provided by about 65 fixed radio stations and 500 mobile stations. Fax machines and telex services are readily available. In 2003, there were an estimated 66 mainline telephones for every 1,000 people; about 2,600 people were on a waiting list for telephone service installation. Also in 2003, there were approximately 116 mobile phones in use for every 1,000 people.

The government-owned Namibian Broadcasting Corp. transmits radio programs in English, German, Afrikaans, and African languages. Television relays from South Africa began in the Windhoek and Oshakati areas in 1981. In 2004, there were nine private radio stations, one private television station, and a private cable and satellite television service. In 2003, there were an estimated 134 radios and 269 television sets for every 1,000 people. About 16 of every 1,000 people were cable subscribers. Also in 2003, there were 99.3 personal computers for every 1,000 people and 34 of every 1,000 people had access to the Internet. There were nine secure Internet servers in the country in 2004.

Four major daily newspapers are published in Windhoek, including (with 2002 circulation): *The Namibian* (11,000), *Die Republikein* (12,000), and *The Windhoek Advertiser* (5,000). *Tempo* is a Sunday paper with a circulation of 11,000. The government owns and operates the Namibia Press Agency. The government also owns one biweekly newspaper, *New Era*, and two magazines, *Namibia Today* and *Namibia Review*.

The constitution provides for free speech and a free press, and the government is said to generally respect those rights. However, the government-owned Namibian Broadcasting Corporation operated most radio and television services, and though it provides significant coverage of opposition opinions, there have been many complaints of bias in the reporting of sensitive issues.

⁴⁶ORGANIZATIONS

There are two chambers of commerce in Windhoek. Professional and trade associations exist for teachers, miners, journalists, architects, jewelers, and members of the tourist industry. The National Scientific Society promotes research and education in the fields of national history, ethnology, archaeology, zoology, botany, and geology.

National youth organizations include the Namibian National Students Organization, the National Youth Council of Namibia, the SWAPO Youth League of Namibia, Junior Chamber, and Boy Scouts of Namibia. A number of sports associations are active within the country, representing such pastimes as sailing, badminton, baseball, and tennis. Women's organizations include the Sister Namibia Collective and the Namibia National Women's Organization. The YWCA has chapters in Namibia.

Volunteer service organizations, such as the Lions Clubs International, are also present. The Red Cross and the Society of St. Vincent de Paul are also active in the country.

⁴⁷TOURISM, TRAVEL, AND RECREATION

Namibia's prime tourist attractions are game viewing, trophy hunting, and the scenic beauty of its deserts. In the west, Swakopmund is a Hanseatic-style resort town populated by Namibians of German descent. It is the center for tours of the nearby Namib dunes, and for visits to the wild Skeleton Coast to the north. In the south, the Fish River Canyon, 85 km (53 mi) long and 700 m (2,300 ft) deep, ranks second in size to the Grand Canyon.

In 2003, Namibia had 695,221 foreign visitors, of whom 32% came from South Africa. There were 2,749 hotel rooms with 6,091 beds and an occupancy rate of 43%. Visitors stayed an average of two nights. Vaccinations are required if traveling from an infected area. All nationals except those of Japan, Germany, the United States, and 42 other countries are required to carry a visa for stays of up to 90 days.

In 2005, the US Department of State estimated the daily cost of staying in Windhoek at us\$157; in Etosha, us\$198; and in Swakopmund, us\$172.

⁴⁸FAMOUS NAMIBIANS

Herman Toivo ja Toivo (b.1915?), the founder of SWAPO and the leader of Namibian nationalism, languished in a South African prison from 1966, when he was convicted of treason, until his release in March 1984. Sam Nujoma (b.1929) has been leader of SWAPO since 1966, and served as first president of Namibia, from 1990–2005. Hifikepunye Pohamba (b.1935) took office as Namibia's second president in 2005.

⁴⁹DEPENDENCIES

Namibia has no territories or colonies.

⁵⁰BIBLIOGRAPHY

Cliffe, Lionel et al. *The Transition to Independence in Namibia*. Boulder: Lynne Rienner, 1994.


Forrest, Joshua. Namibia's Post-Apartheid Regional Institutions: the Founding Year. Rochester, N.Y.: University of Rochester Press, 1998

- Gewald, Jan-Bart. Herero Heroes: A Socio-political History of the Herero of Namibia, 1890–1923. Athens: Ohio University Press, 1999.
- Gordon, Robert J. *The Bushman Myth: The Making of a Namibian Underclass*. 2nd ed. Boulder: Westview Press, 2000.
- Grotpeter, John J. *Historical Dictionary of Namibia*. Metuchen, N.I.: Scarecrow Press, 1994.
- ——. *Historical Dictionary of Namibia*. [computer file] Boulder, Colo.: netLibrary, Inc., 2000.
- Hartmann, Wolfram, et al., eds. *The Colonizing Camera: Photographs in the Making of Namibian History*. Athens: Ohio University Press, 1998.
- Kaela, Laurent C. W. *The Question of Namibia*. Houndmills, U.K.: Macmillan Press, 1996.
- Kreike, Emmanuel. Re-creating Eden: Land Use, Environment, and Society in Southern Angola and Northern Namibia. Portsmouth, N.H.: Heinemann, 2004.
- Leys, Colin. *Namibia's Liberation Struggle: The Two-Edged Sword.* London: J. Curry, 1995.
- McElrath, Karen (ed.). *HIV and AIDS: A Global View.* Westport, Conn.: Greenwood Press, 2002.
- Minahan, James. *Miniature Empires: A Historical Dictionary of the Newly Independent States*. Westport, Conn.: Greenwood Press, 1998.
- Orizio, Riccardo. Lost White Tribes: The End of Privilege and the Last Colonials in Sri Lanka, Jamaica, Brazil, Haiti, Namibia, and Guadeloupe. New York: Free Press, 2001.
- Rotberg, Robert I. Ending Autocracy, Enabling Democracy: The Tribulations of Southern Africa, 1960–2000. Cambridge, Mass.: World Peace Foundation, 2002.
- Sparks, Donald L. Namibia: The Nation After Independence. Boulder, Colo.: Westview Press, 1992.
- Zeilig, Leo and David Seddon. *A Political and Economic Dictionary of Africa*. Philadelphia: Routledge/Taylor and Francis, 2005.



NIGER

Republic of Niger République du Niger



CAPITAL: Niamey

FLAG: The flag is a tricolor of orange, white, and green horizontal stripes, with an orange circle at the center of the white stripe.

ANTHEM: La Nigérienne.

MONETARY UNIT: The Communauté Financière Africaine franc (CFA Fr), which was originally pegged to the French franc, has been pegged to the euro since January 1999 with a rate of 655.957 CFA francs to 1 euro. The CFA france comes in coins of 1, 2, 5, 10, 25, 50, 100, and 500 CFA francs, and notes of 50, 100, 500, 1,000, 5,000, and 10,000 CFA francs. CFA Fr1 = \$0.00189 (or \$1 = CFA Fr528.28) as of 2005.

WEIGHTS AND MEASURES: The metric system is the legal standard.

HOLIDAYS: New Year's Day, 1 January; Anniversary of 1974 military takeover, 15 April; Labor Day, 1 May; Independence Day, 3 August; Proclamation of the Republic, 18 December; Christmas, 25 December. Movable religious holidays include 'Id al-Fitr, 'Id al-'Adha', and Milad an-Nabi.

TIME: 1 PM = noon GMT.

¹LOCATION, SIZE, AND EXTENT

A landlocked country, the Republic of the Niger is the largest state in West Africa, with an area of 1,267,000 sq km (489,191 sq mi), extending 1,845 km (1,146 mi) ENE-wsw and 1,025 km (637 mi) NNW-SSE. Comparatively, the area occupied by Niger is slightly less than twice the size of the state of Texas. Bordered on the N by Libya, on the E by Chad, on the s by Nigeria, on the sw by Benin and Burkina Faso, on the w by Mali, and on the Nw by Algeria, Niger has a total boundary length of 5,697 km (3,540 mi). Niger's capital city, Niamey, is located in the southwestern part of the country.

²TOPOGRAPHY

Niger is four-fifths desert, and most of the northeast is uninhabitable. The southern fifth of the country is savanna, suitable mainly for livestock raising and limited agriculture. In the north-central region is the volcanic Aïr Massif, reaching a height of 1,944 m (6,376 ft) on Mt. Gréboun, the nation's highest point. Massifs along the Libyan border average about 800 m (2,600 ft). The southern plateau is at an elevation of 300–500 m (1,000–1,650 ft). The Niger River flows for about 563 km (350 mi) through southwestern Niger. To the north of the Niger are many ancient stream channels that flow periodically during wet weather. A portion of Lake Chad is situated in the southeastern corner of the country.

³CLIMATE

Niger, one of the hottest countries in the world, has three basic climatic zones: the Saharan desert in the north, the Sahel to the south of the desert, and the Sudan in the southwest corner. The intense heat of the Saharan zone often causes the scant rainfall to evaporate before it hits the ground; at Bilma, in the east, annual rainfall is only 2 cm (0.79 in). On the average, rainfall in the Aïr

Massif is limited to a maximum of 25 cm (10 in) annually, and most of it comes during a single two-month period. At Agadez, in the northern Sahel, annual rainfall averages 16.5 cm (6.5 in), but yearly totals often vary greatly. In the south, rainfall is higher. It averages 56 cm (22 in) at Niamey, in the southern Sahel, and 87 cm (34 in) at Gaya, in the Sudanese zone. The rainy season is from May through October, with most rain in July and August. At Niamey, the average maximum daily temperature fluctuates from 31°C (88°F) in August to 41°C (106°F) in April. Nights are cool (below 20° C /68°F) from November to February.

⁴FLORA AND FAUNA

The northern desert has vegetation only after rare rainfalls. The savanna includes a vast variety of herbaceous vegetation, with such trees as bastard mahogany, kapok, baobab, and the shea tree (karité). There are antelope, lion, waterbuck, leopard, hyena, monkey, wart hog, and countless varieties of bird and insect life. In the Niger River are crocodiles, hippopotamuses, and sometimes manatee. Turtles, lizards, pythons, horned vipers, and other varieties of snakes abound. As of 2002, there were at least 131 species of mammals, 125 species of birds, and over 1,450 species of plants throughout the country.

⁵ENVIRONMENT

In Niger, serious depletion of vegetation has been caused by the burning of brush and grass to prepare for the planting of crops, often on marginal land; by overgrazing of range lands; and by tree cutting for fuel and construction. Soil erosion and increasing desertification have also occurred. The nation has 4 cu km of renewable water resources. About 82% of the annual withdrawal is used in farming activity and 2% for industrial activity. Improved water

sources are available to 80% of urban dwellers and 36% of the rural population.

With Benin and Burkina Faso, Niger administers "W" National Park, of which 334,375 hectares (826,254 acres) are in Niger. There are also several game reserves, but resources for safeguarding protected fauna are insufficient. The nation's wildlife is endangered by unlawful hunting and poaching. In 2003, about 7.7% of the total land area was protected, including 2 natural UNESCO World Heritage sites, and 12 Ramsar wetland sites. According to a 2006 report issued by the International Union for Conservation of Nature and Natural Resources (IUCN), the number of threatened species included 10 types of mammals, 2 species of birds, 1 species of invertebrate, and 2 species of plants. Threatened species include the addax, cheetah, and dama gazelle. The Sahara oryx has become extinct in the wild.

⁶POPULATION

The population of Niger in 2005 was estimated by the United Nations (UN) at 13,957,000, which placed it at number 63 in population among the 193 nations of the world. In 2005, approximately 2% of the population was over 65 years of age, with another 48% of the population under 15 years of age. There were 105 males for every 100 females in the country. According to the UN, the annual population rate of change for 2005–2010 was expected to be 3.4%, a rate the government viewed as too high. Adolescent fertility rates are especially high. The projected population for the year 2025 was 26,376,000. The overall population density was 11 per sq km (29 per sq mi); however, most of the population is concentrated in the fertile southern regions. Much of the land is uninhabited except for some nomadic herders.

The UN estimated that 21% of the population lived in urban areas in 2005, and that urban areas were growing at an annual rate of 6.01%. The capital city, Niamey, had a population of 890,000 in that year. Other major cities and their estimated populations are Zinder, 170,574; Maradi, 148,017; Tahoua, 99,900; and Agadez, 78,289.

⁷MIGRATION

Most of the northern area of Niger is inhabited by migratory peoples who follow their flocks and herds through the mountainous countryside. During the 1968–75 Sahelian drought, however, these people were forced to leave the north. Many nomads migrated to urban areas in order to keep from starving, but some have since returned. As many as 500,000 people may have moved to Nigeria since the drought. About 100,000 returned in early 1983, when many foreigners were expelled from Nigeria. Thousands more Nigeriens were expelled from Nigeria in 1985, and in 1986; Algeria expelled about 2,000 of the 50,000 Nigerien nomads in southern Algeria. The migration from rural to urban areas has continued.

A five-year civil war (1990–95) between rival factions of Tuareg rebels drove many Tuaregs into big towns or neighboring countries such as Burkina Faso and Algeria. With the signing of a peace agreement in April 1995 came the implementation of a repatriation program. Repatriation of Nigerien refugees from Algeria and Mali was completed by 1998.

In 1999, some 3,589 Malian refugees were repatriated; however, some Malians remained on refugee sites, refusing to return to their homeland. By 2004 there were 344 refugees and 41 asylum

seekers. In 2005 the net migration rate was an estimated 0.65 migrants per 1,000 population. The government views the migration levels as satisfactory.

⁸ETHNIC GROUPS

The Hausa are the largest ethnic group, forming 56% of the total population. The Djerma-Songhai, the second-largest group, constitute 22% of the population. They, like the Hausa, are sedentary farmers living on the arable southern tier. The Djerma-Songhai are concentrated in the southwest; the Hausa, in south-central and southeast Niger. Many of Niger's inhabitants are nomadic or seminomadic livestock-raising peoples, including the Fulani, or Peul (8.5%), the Tuareg (8%), and the Beri Beri or Kanouri (4.3%). Arab, Toubou, and Gourmantche peoples make up the remaining 1.2% of the populace, along with some 1,200 French expatriates.

9LANGUAGES

French is the national and official language, but it is spoken by only a small minority of the people. The various ethnic groups use their own local languages. Hausa is spoken all over the country as the language of trade. Djerma is also used extensively.

¹⁰RELIGIONS

More than 90% of the population is Muslim, with the Tijaniyya, Senussi, and Hamalist sects being the most influential. The cities of Say, Kiota, Agadez, and Madarounfa are considered holy by local Islamic communities, and so the practice of other religions in those cities is not as well tolerated as in other areas. Christians, including both Catholics and Protestants, constitute less than 5% of the population; they tend to be concentrated in Maradi, Niamey, and other urban centers with expatriate populations. The Baha'is are very active and do account for a small percentage of the overall populace; they too are located primarily in Niamey and in communities on the west side of the Niger River, bordering Burkina Faso. Traditional indigenous religions are also practiced by a small percentage of the population.

Though relations between religious communities is generally amicable, there have been reports of tension between certain fundamental Muslims and various Christian organizations. The constitution provides for freedom of religion and no particular religion is designated as a state religion. However, the Islamic Association serves in an official advisory capacity on religious matters for the government. The constitution prohibits the formation of political parties based on religious doctrines. Religious organizations are registered with the Interior Ministry. Certain Christian and Muslim holidays are officially observed.

¹¹TRANSPORTATION

Landlocked Niger relies heavily on road and air transportation. As of 2002 there were 10,100 km (6,276 mi) of roads, of which 798 km (496 mi) were paved. The principal road runs from west to east, beginning at Ayorou, going through Niamey, Dosso, Maradi, and Zinder, and ending at Nguigmi. A 902-km (560-mi) all-weather stretch between Niamey and Zinder was opened in 1980. Extending from the main route are roads from Niamey to Burkina Faso (not paved), from Zinder to Algeria through Agadez (with tough desert driving on dirt tracks), from Dosso to Benin, and from Birni Nkonni and Maradi to Nigeria. A 602-km (385-mi) highway



LOCATION: 12° to 23°30′ N; 0°30′ to 15°30′ E. BOUNDARY LENGTHS: Libya, 354 kilometers (220 miles); Chad, 1,175 kilometers (730 miles); Nigeria, 1,497 kilometers (930 miles); Benin, 190 kilometers (118 miles); Burkina Faso, 628 kilometers (390 miles); Mali, 821 kilometers (510 miles); Algeria, 956 kilometers (594 miles).

Broken lines indicate rivers and lakes that are dry for most of the year, only filling with water during infrequent rainy periods.

between Tahoua and the uranium mines at Arlit was completed in 1981. SNTN, a government joint venture with a private French company, is the most important road hauler and has a monopoly over certain routes. In 2003, there were 21,000 passenger cars and 18,650 commercial vehicles.

Niger's most important international transport route is by road to the rail terminus at Parakou, Benin. From there, OCBN, a joint Benin-Niger railway, operates service to the Benin port of Cotonou. As of 2004, the Niger River is navigable for 300 km (186 mi) from Niamey to Gaya on the Benin frontier from September through March.

There were an estimated 27 airports and airfields in 2004, 9 of which (as of 2005) had permanent-surface runways. The international airport is at Niamey. There are domestic airports at Agadez, Maradi, Zinder, Arlit, and Tahoua. Niger is a participant in the transnational Air Afrique, which provides international service,

along with several other airlines. In 2003, about 46,000 passengers were carried on scheduled domestic and international airline flights.

¹²HISTORY

Through extensive archaeological research, much evidence has been uncovered indicating that man has been present in northern Niger for over 600,000 years. By at least 4000 BC, a mixed population of Libyan, Berber, and Negroid peoples had evolved an agricultural and cattle-herding economy in the Sahara. Written history begins only with Arab chronicles of the 10th century AD. By the 14th century, the Hausa had founded several city-states along the southern border of what is today the Republic of the Niger. About 1515, an army of the Songhai Empire of Gao (now in Mali), led by Askia Muhammad I, subjugated the Hausa states and captured the Berber city of Agadez, whose sultanate had existed for

many generations. The city had been important largely because of its position on the caravan trade routes from Tripoli and Egypt into the Lake Chad area. The fall of the Songhai Empire to Moroccan invaders in 1591 led to expansion of the Bornu Empire, which was centered in northeast Nigeria, into the eastern and central sections of the region. The Hausa states and the Tuareg also remained important. It was probably during the 17th century that the Djerma settled in the southwest. Between 1804 and 1810, a devout Fulani Muslim named 'Uthman dan Fodio waged a holy war against the Hausa states, which he subjugated along with a part of the Bornu Empire, west of Lake Chad. About that time, European explorers began to enter the area, starting with a Scot, Mungo Park, in 1805–06.

Bornu, Hausa, and Fulani entities vied for power during the 19th century, a period during which political control was fragmented. The first French military expeditions into the Niger area, at the close of the 19th century, were stiffly resisted. Despite this opposition, French forces pushed steadily eastward and by 1900 had succeeded in encircling Lake Chad with military outposts. In 1901, the military district of Niger was created as part of a larger unit known as Haut-Sénégal et Niger. Rebellions plagued the French forces on a minor scale until World War I, when a major uprising took place. Some 1,000 Tuareg warriors attacked Zinder in a move promoted by pro-German elements intent on creating unrest in French and British African holdings. British troops were dispatched from Nigeria to assist the French in putting down the disturbance. Although this combined operation broke the Tuareg resistance, not until 1922 was peace fully restored. In that year, the French made Niger a colony.

Niger's colonial history is similar to that of other former French West African territories. It had a governor but was administered from Paris through the governor-general in Dakar, Senegal. From 1932 to 1947, Niger was administered jointly with Upper Volta (now Burkina Faso) for budgetary reasons. World War II barely touched Niger, since the country was too isolated and undeveloped to offer anything of use to the Free French forces.

In 1946, the French constitution conferred French citizenship on the inhabitants of all the French territories and provided for a gradual decentralization of power and limited participation in indigenous political life. On 28 September 1958, voters in Niger approved the constitution of the Fifth French Republic, and on 19 December 1958, Niger's Territorial Assembly voted to become an autonomous state, the Republic of the Niger, within the French Community. A ministerial government was formed by Hamani Diori, a deputy to the French National Assembly and secretary-general to the Niger branch of the African Democratic Rally (Rassemblement Démocratique Africain-RDA). On 11 July 1960, agreements on national sovereignty were signed by Niger and France, and on 3 August 1960, the Republic of the Niger proclaimed its independence. Diori, who had been able to consolidate his political dominance with the help of the French colonial administration, became Niger's first president. His principal opponent was Djibo Bakary, whose party, known as the Sawaba, had been banned in 1959 for advocating a "no" vote in the 1958 French constitutional referendum. The Sawaba was allegedly responsible for a number of unsuccessful attempts to assassinate Diori after 1959.

Diori was able to stay in power throughout the 1960s and early 1970s. His amicable relations with the French enabled him to obtain considerable technical, military, and financial aid from the French government. In 1968, following a dispute between the ruling Niger Progressive Party (Parti Progressiste Nigérien—PPN) and the civil service over alleged corruption of civil service personnel, the PPN was given a larger role in the national administration. Over the years, Diori developed a reputation as an African statesman and was able to settle several disputes between other African nations. However, unrest developed at home as Niger, together with its Sahel neighbors, suffered widespread devastation from the drought of the early 1970s.

On 15 April 1974, the Diori government was overthrown by a military coup led by Lt. Col. Seyni Kountché, the former chief of staff who subsequently assumed the presidency. Madame Diori was killed in the rebellion, as were approximately 100 others, and the former president was detained (1974–80) under house arrest. Soon after the coup, French troops stationed in Niger left at Kountché's request.

The economy grew markedly in the late 1970s, chiefly because of a uranium boom that ended in 1980. The Kountché regime, which was generally pro-Western, broke diplomatic relations with Libya in January 1981 in alarm and anger over Libya's military intervention in Chad. Relations with Libya slowly improved, and diplomatic ties resumed in 1982. Nevertheless, Niger continued to fear Libyan efforts at subversion, particularly among the Tuareg of northern Niger. In October 1983, an attempted coup in Niamey was suppressed by forces loyal to President Kountché. Kountché died of a brain tumor in November 1987, and (then) Col. 'Ali Seybou, the army chief of staff, was appointed president.

In 1989, Seybou created what he intended to be a national single party, Le Mouvement National pour la Société de Développement/ The National Movement for a Developmental Society (MNSD). However, the winds of democratic change ushered in multiparty competition. At the forefront for political reform was the labor confederation, which organized a widely observed two-day-long general strike. Following the example of Benin, a National Conference was held from July to October 1991 to prepare a new constitution. The conferees appointed an interim government, led by Amadou Cheiffou to work alongside the Seybou government to organize multiparty elections. Widespread fighting in the north and military mutinies in February 1992 and July 1993 postponed the elections, but a new constitution was adopted in a December 1992 referendum.

Niger's first multiparty elections took place on 27 February 1993. Mamadou Tandja, who succeeded Seybou as MNSD leader came in first with 34%. However, with Mohamadou Issoufou's support, Mahamane Ousmane defeated him in the March runoff with 54% of the vote. In the legislative elections, the MNSD won the largest number of the seats (29), but a coalition of nine opposition parties, the Alliance of Forces of Change (AFC) dominated the National Assembly with 50 of the 83 seats. Prime Minister Issoufou led the AFC

The new government found itself threatened by an insurgency in the north. In March, it reached a three-month truce with the major Tuareg group, the Liberation Front of Air and Azaouak (FLAA), and was able to extend it for three more months. By September, however, the Tuaregs had split into three factions and only

one, the Front for the Liberation of Tamoust (FLT), agreed to renew the truce for three more months. Some Tuaregs, chiefly under the Armée Revolutionnaire de la Libération du Nord Niger (ARLNN) continued the rebellion, prompting more government reprisals.

The Tuareg raids created tension with Libya, suspected of inciting the insurgencies, and divided Nigerians over issues of favoritism. The government appeared biased in favor of members of the Djerma-Songhai (or Zarma-Songhai), one of Niger's five major ethnolinguistic groups. In April 1995, a tentative peace was reached via the joint mediation of Algeria, Burkina Faso, and France. However, ethnic disturbances continued in the south of the country.

In late 1994, disagreements between the president and the leadership of the National Assembly resulted in a political stalemate lasting throughout 1995. In the legislative elections of 12 January 1995, the AFC succumbed to factionalism allowing the MNSD to win a slight majority (29 seats). The MNSD formed a ruling coalition with its allies in the Democratic and Social Convention (24 seats). However, the two sides fought over the appointment of a prime minister, and then-prime minister, Hama Amadou, and President Ousmane fought over IMF austerity measures. In January 1996, Colonel Ibrahim Baré Maïnassara (known as Baré) toppled Ousmane and dissolved the Assembly. The military regime suspended political parties and civil liberties, and placed the president, prime minister, and president of the Assembly under house arrest. Despite Baré's pledge to restore democracy, donors cut assistance to Niger.

In May 1996, voters approved a new constitution that strengthened the powers of the executive. However, only 40% of the electorate voted. Baré lifted the ban on political parties, and in the July elections, despite evidence of massive fraud, declared himself the winner with 52% of the vote. Ousmane received 19% Tandja Mamadou 16%, Mahamadou Issoufou 8%, and Moumouni Amadou Djermakoye 5%. Baré's UNIRD took 52 of 83 Assembly seats in the November 1996 legislative elections.

On 9 April 1999, while boarding his helicopter, President Baré died in a hail of assassin's bullets. Political gridlock gripped the country, eroded public confidence in government, and allowed the military to intervene. The day prior to the assassination, opposition leaders had called on Baré to step down. Major Daouda Mallam Wanké said the presidential guard had opened fire in self-defense, and his junta later described the murder as an unfortunate accident. Few people believed it was, and the coup was roundly condemned by the international community. Baré's widow, Clemen Aicha Baré, filed claims against Wanké, as the prime perpetrator, and against the former prime minister Ibrahim Assane Mayaki for his alleged role in the assassination.

In October 1999, Wanké made good on his promise to return the country to civilian rule. Despite allegations of vote rigging, seven candidates contested the presidential elections. In the first round, Mamadou Tandja (MNSD) took 32.3% of the vote to Mahamadou Issoufou's (PNDS) 22.8%. In the 24 November runoff, Tandja was elected with 59.9% to Issoufou's 40.1%. Observers declared the second round free and fair. In the 24 November Assembly elections, five of seven parties won seats. The MNSD took 38 of 83 seats, the CDS 17, the PNDS 16, the RDP 8, and the ANDP 4.

The new National Assembly passed an amnesty for perpetrators of the January 1996 and April 1999 coups to avoid "the spirit of revenge or any form of resentment." Eight members of Maïnassara Baré's party dissented. Tandja said his top priority would be to work for political, social, and institutional stability, essential for national recovery.

In May 2002, Niger and Benin submitted a boundary dispute between them to the International Court of Justice in the Hague. At issue were sectors of the Niger and Mékrou Rivers and islands in them, in particular Lété Island. This dispute was resolved in Niger's favor by the Court in 2005.

On 30 July 2002, soldiers from three garrisons in the southeastern Diffa region mutinied, protesting low and overdue salaries and improper working conditions. The mutiny threatened Niamey, but troops loyal to the government put down the 10-day rebellion on 9 August. In December, at least 80 of the mutineers who were arrested in August escaped from prison.

Since then, with some exceptions, political stability prevailed. In early 2004 the government established an all-party dialogue and conflict resolution forum, the Conseil national de dialogue politique (CNDP). In May 2004 rumors of a new Tuareg rebellion surfaced following the desertion of former Tuareg rebels from the army, which coincided with armed attacks and banditry in the north. However, in July and December 2004 the country held successful local, presidential and parliamentary elections. Tandja was reelected in the presidential poll, a first for a Nigerien president.

Islamic guerrilla groups continued to operate in Niger. In early 2004, the police arrested members of the Muhajirun group, which apparently inspired by the Taliban, conducted a number of attacks in Borno state. In February and March, the Algerian Groupe salafist pour la predication et le combat (GSPC) allegedly clashed with authorities. This group had been responsible for the kidnapping of 32 tourists in early 2003 in Algeria and Mali. Livestock raiding across borders continued to be a problem as well.

Despite its convincing victory in the December 2004 polls, the ruling MNSD party faced serious social and economic challenges heading into 2006. A major food crisis in the second half of 2005 was portrayed as a famine in the international media and by UN agencies, and was strongly criticized by donor governments as the result of poor governance. Following the introduction of taxes on basic foodstuffs, the government became the target of major social protests, and ultimately had to withdraw the measures. Ultimately, an estimated 3 million of Niger's 12 million people were facing hunger, and some 32,000 children were thought to be severely malnourished. While President Tandja blamed food shortages on climatic factors and locust invasions, the main opposition party, the PNDS accused the government of diverting aid, and criticized it for its slow reaction and mismanagement of the crisis.

¹³GOVERNMENT

The constitution of 8 November 1960 established the president of the republic, elected for a five-year term by direct universal suffrage, as chief of state and head of the executive branch. Legislative power was invested in a 50-member unicameral National Assembly. This constitution was suspended following the military coup of 15 April 1974, when the National Assembly was also dissolved. All executive and legislative power was taken over by the Supreme Military Council, composed of army officers. The president of the

Supreme Military Council was president of the council of ministers (cabinet) and head of state. Seyni Kountché held this office from 1974 to 1987. Most cabinet officers were civilians in 1987.

In 1987, a national development council was established to serve as a constituent assembly on a nonparty basis. It drafted the constitution of the Second Republic that came into force on 24 September 1989.

A national conference from July to October 1991 drafted a multiparty democratic constitution that was approved by national referendum on 26 December 1992. It established the Third Republic with a National Assembly of 83 deputies chosen by popular and competitive elections, a president likewise elected, and a prime minister elected by the Assembly. The new government with Mahamane Ousmane as its head was sworn in on 23 April 1993.

Political gridlock led to a (relatively) bloodless coup led by (then) Colonel Ibrahim Baré Maïnassara in January 1996. Within six months, the regime had drafted and submitted for national referendum a new constitution with a significantly strengthened executive. The document was approved on 12 May 1996 ushering in the short-lived Fourth Republic. In flawed elections, Baré Maïnassara declared himself winner over four other candidates on the first round, and his UNIRD party won a majority of seats in the Assembly.

Baré Maïnassara was assassinated on 9 April 1999 by his presidential guard. Major Daouda Wanké reappointed Ibrahim Assane Maiyaki as prime minister for the transition government. He then appointed a transitional cabinet consisting of 20 members, most of whom were civilian. Wanké also replaced 7 of Niger's regional military leaders. He announced that he would not run for the presidency and disqualified all military and security personnel, as well as all members of the transitional government from standing for election. Wanké named a 60-member independent national election commission to oversee the establishment of the election roles and the polling. The CRN renounced any form of remuneration during the transition period and moved to reduce by half the salaries of future members of government.

The constitution of the Fifth Republic, adopted 18 July 1999, provides for a semi-presidential government. The president, who may stand for two five-year terms, is head of state, and appoints the prime minister (head of government) from a list of three candidates proposed by the parliamentary majority. The president names all 23 cabinet ministers and other high-ranking civilian and military officials. Presidential actions must be countersigned by the prime minister. The National Assembly can unseat the prime minister through a no-confidence vote. The president can dissolve the 113-member (expanded from 83) National Assembly, assume emergency powers, and convene the Council of the Republic in the event of a constitutional crisis. The National Assembly has the power to to pass a motion of no confidence in the government.

This Fifth Republic constitution created four new bodies: the Constitutional Court, the Superior National Defense Council, the Council of the Republic (a conflict resolution body), and the Economic, Social, and Cultural Council. The Council of the Republic was created to end the political impasse that brought down the Third Republic through the military coup in 1996. Amnesties for those involved in both the 1996 and 1999 coups were part of the constitutional draft.

¹⁴POLITICAL PARTIES

Parties emerged only after World War II. In 1946, the African Democratic Rally (Rassemblement Démocratique Africain—RDA) became dominant with the help of several labor unions. By 1948, its popularity waned, and the Niger Progressive Party (Parti Progressiste Nigérien or PPN), the local branch of the RDA, was unable to reelect its candidate to the French National Assembly. Meanwhile, other parties, based on regional interests, gained strength.

In 1957, Djibo Bakary, the leader of a dissident RDA group, helped form a socialist party that became known as the Party of the African Regrouping (Parti du regroupement africain or PRA). Branches were quickly established in most of the other French-African territories.

Shortly before the voting on the French constitution in September 1958, the PPN joined with chiefs and dissident PRA members to form a coalition, the Union for the Franco-African Community (Union pour la Communauté Franco-Africaine), led by Hamani Diori, leader of the PPN. On 14 December 1958, the PRA group (known as the Sawaba), led by Djibo Bakary, was defeated by the new coalition, which won 54 of the 60 seats in the Assembly. Following full independence, Diori became president of the republic. Diori consolidated the position of the PPN by allying himself with Niger's powerful Muslim traditional chiefs, exiling Bakary, and banning the Sawaba in 1959. In 1964 and 1965, Bakary organized attacks from abroad on Diori's life.

The PPN became the only legal party under the Diori regime. In the October 1970 elections, Diori won 99.98% of the votes cast, and the PPN won 97.09% of the votes cast for the National Assembly. After the coup of 15 April 1974, the military government suppressed all political organizations in the country. Both Diori and Bakary (who returned from exile) were imprisoned until 1980.

In 1989, Seybou created the National Movement for a Developmental Society (MNSD). The MNSD was intended to be the sole legal party, but the constitutional referendum of December 1992 authorized a multiple party system. In the legislative elections on 12 January 1995 some 774 candidates ran for 83 Assembly seats. The MNSD won a slight majority (29 seats) and formed a coalition with the Democratic and Social Convention or CDS (24 seats). The coalition was factious, and in January 1996, leaders of a military coup dissolved the Assembly, overthrew the president, and banned political parties. Following the approval of a new constitution in May, political parties once again were allowed to exist.

In flawed presidential elections in July 1996, Baré Maïnassara took 52.22%, Mahamane Ousmane 19.75%, Mamadou Tandja 15.65%, and two other candidates took the remaining 12% of the vote. Legislative elections were held again in November 1996 for the reinstated 83-seat National Assembly. The pro-Maïnassara National Independents Union for Democratic Renewal (Union Nationale des Independents pour la renoveau democratique or UNIRD) won 52 seats, the Nigerian Alliance for Democracy and Progress-Zaman (ANDPS-Zaman Lahiya) 8, Union of Patriots, Democrats, and Progressives (Union des Patriotes Démocratiques et progressistes or UPDP-Shamuwa) 4, Union for Democracy and Social Progress (Union pour la démocratie et le progrès social or UDPS-Amana) 3, coalition of independents 3, with the remaining 6 seats divided among three other parties.

In the October–November 1999 presidential elections, Mamadou Tandja won convincingly with 32.3% on the first round and 59.9% on the second. Mahamadou Issoufou (Nigerien Party for Democracy and Socialism—PNDS) came in second with 22.8% and 40.1%. The others were Mahamane Ousmane (CDS) with 22.5%, Hamid Algabid (Rally for Democracy and Progress or Rassemblement pour la Démocratie et le Progrès—RDP) with 10.9%, Mumouni Djermakoye Amadou (ANDP) with 7.7%, Andre Salifou (UDPD) with 2.1% and Amadou Ali Djibo (Union des Nigériens Indépendants or Union of Independent Nigerians—UNI) with 1.7% of the vote.

A new political landscape emerged after the elections. The CDS of former president, Ousmane, rallied behind the MNSD to catapult Tandja and the MNSD to victory in the 24 November second round. Formerly, the CDS was pitted against the MNSD as part of the Alliance du Changement (AC) in the multiparty elections of 1991. Ousmane and Tandja were sworn enemies until General Baré's coup ousted Ousmane in 1996. The coup threw the CDS and the MNSD into the opposition, and made them both members of the umbrella alliance, the Front pour la Restauration et Défense de la Démocratie (FRDD) to compete in the elections in November 1996. The FRDD had comprised eight parties including the MNSD the CDS, and Issoufou's party, the PNDS.

In the National Assembly elected on 24 November 1999, 5 of 19 contending parties won seats. The MNSD took 38 of 83 seats, the CDS 17, the PNDS 16, the RDP 8, and the ANDP 4. Thus, the MNSD-CDS coalition had 55 of 83 seats. With its 16 seats, Issoufou's PNDS took leadership of the opposition coalition. The main allies of the opposition were the RDP and the ANDP bringing the coalition to 30 seats.

The November–December 2004 general elections saw the reelection of Mamadou Tandja and reinforced the dominance of the ruling coalition, the Alliance des forces démocratiques (AFD), comprising five parties led by the MNSD. Tandja won with 65.5% of the vote to 34.5% for Mahamadou Issoufou. In the legislative contest, the MNSD took 47 seats followed by the CDS, 22; the PNDS (the main opposition party) 17; the Social and Democratic Rally, 7; the RDP, 6; the ANDP, 5; and the Party for Socialism and Democracy in Niger, 1; other, 8. In all, the ruling coalition secured 88 of 113 seats. The next elections were scheduled for December 2009.

¹⁵LOCAL GOVERNMENT

Niger consists of 8 regions (departments), subdivided into 36 districts (*arrondissements*) and a capital district. Democratization and demands for better governance has led to decentralization and popular participation in local government. However, devolving authority from the national level required adequate electoral safeguards. In 1999, the Supreme Court ordered a rerun elections in five regions. Opponents objected on the grounds that their candidates had held a clear lead over those of the president's party. The ensuing deadlock contributed to the crisis of government and to the 9 April coup.

¹⁶JUDICIAL SYSTEM

The legal system, which is seriously under-resourced and subject to executive pressures and corruption, mirrors French civil law with important customary-law modifications. The High Court of Justice, which is appointed by the National Assembly from among its own membership, is empowered to try the president and members of the government for crimes or offenses committed in performance of their official duties. Defendants and prosecutors may appeal verdicts from lower courts, first to the Court of Appeals and then to the Supreme Court, which sits as the highest court of appeal. The seven-member Constitutional Court has jurisdiction over electoral and constitutional matters, including ruling on the constitutionality of laws and ordinances, as well as compliance with international treaties and agreements. A Court of State Security tries crimes against the state.

Notably, the Constitutional Court has overruled several presidential decrees, rejected more than one-third of the candidates in the local elections in April 2004, and forced the government to change the electoral code and reschedule the local elections.

Traditional and customary courts hear cases involving divorce or inheritance. There are no religious courts. Customary courts, located in larger towns and cities, are presided over by a legal practitioner with basic legal training who is advised about local tradition by a local assessor. The actions of chiefs in traditional courts and of the presiding practitioner in customary courts are not regulated by the code provisions. Appeals can be taken from both customary and traditional courts to the formal court system.

¹⁷ARMED FORCES

Niger's armed forced totaled 5,300 active personnel in 2005, with 5,200 serving in the Army and the remaining 100 personnel in the Air Force. Paramilitary forces numbered 5,400 including the gendarmerie (1,400), the Republican Guard (2,500), and the National Police (1,500). Niger participated in four UN peacekeeping missions in Africa. In 2005, the defense budget totaled \$30.6 million.

¹⁸INTERNATIONAL COOPERATION

Niger was admitted to the United Nations on 20 September 1960, and is a member of ECA and several other nonregional specialized agencies, such as the FAO, ILO, the World Bank, IAEA, UNES-CO, UNIDO, and the WHO. Niger is also a member of the WTO, the African Development Bank, the West African Development Bank, the ACP Group, ECOWAS, G-77, the Community of Sahel and Saharan States (CENSAD), the Organization of the Islamic Conference (OIC), the New Partnership for Africa's Development (NEPAD), the West African Economic and Monetary Union, the Niger River and Lake Chad Basin Commissions, and the African Union. It has joined with Benin, Côte d'Ivoire, Burkina Faso and Togo in the Council of the Entente, a customs union with a common solidarity fund. The nation is part of the Franc Zone.

Niger is a member of the Nonaligned Movement. The government has offered support to UN missions and operations in Liberia (est. 2003), Burundi (est. 2004), Côte d'Ivoire (est. 2004), and the DROC (est.1999). In environmental cooperation, Niger is part of the Basel Convention, the Convention on Biological Diversity, Ramsar, CITES, the Kyoto Protocol, the Montréal Protocol, the Nuclear Test Ban Treaty, and the UN Conventions on Climate Change and Desertification.

¹⁹ECONOMY

Niger is an arid, landlocked country with much of its territory forming a portion of the Sahara. Most of its people live in a mar-

ginally productive and highly drought-prone band of arable land along Niger's southern border with Nigeria. Although at one time uranium mining was a mainstay of the Niger economy, revenues from uranium dropped by almost 50% in the late 1980s due to a decline in world demand for uranium. Export earnings declined from 22% of GDP in 1987 to 16% of GDP in 1998. In 2001 GDP grew by 7% but declined to 3.8% growth in 2005. Subsistence agriculture prevails in the less than 3% of the country that is under cultivation. Agriculture and livestock production employed an estimated 95% of the labor force in 2005.

In January 1994 France devalued the CFA franc, causing its value to drop in half overnight. The devaluation of the CFA franc improved Niger's trade relationship with Nigeria, and boosted revenue from the export of such products as livestock, peas, onions, and the cotton industry. As of 2003, Niger had yet to recover from the devaluation, in 1993 the current account to GDP ratio was close to zero, afterwards reaching an average negative 10%. Exports could not keep pace with the rising price of imports.

The Niger economy relies on bilateral and multilateral aid, and the government has been encouraged to restructure the economy by the International Monetary Fund and the World Bank. With a history of military rule, and a bad debt repayment record, foreign aid has been slow coming. However, Niger became eligible for debt relief under the IMF/World Bank Heavily Indebted Poor Countries (HIPC) initiative in 2000, in the amount of \$115 million. The fact that population growth has outpaced GDP has been a cause of Niger's increasing poverty.

The restoration of democratic rule in 2000 saw an increase in foreign aid. The government's privatization of state-owned enterprises, particularly in the telecommunications and electricity sectors, was to promote investment in 2003, as was exploration for gold deposits and oil. An increase in tourism to Niger's scenic northern desert has been diversifying the economy.

²⁰INCOME

The US Central Intelligence Agency (CIA) reports that in 2005 Niger's gross domestic product (GDP) was estimated at \$10.2 billion. The CIA defines GDP as the value of all final goods and services produced within a nation in a given year and computed on the basis of purchasing power parity (PPP) rather than value as measured on the basis of the rate of exchange based on current dollars. The per capita GDP was estimated at \$900. The annual growth rate of GDP was estimated at 3.8%. The average inflation rate in 2004 was 0.2%. It was estimated that agriculture accounted for 39% of GDP, industry 17%, and services 44%.

According to the World Bank, in 2003 remittances from citizens working abroad totaled \$8 million or about \$1 per capita and accounted for approximately 0.3% of GDP. Foreign aid receipts amounted to \$453 million or about \$39 per capita and accounted for approximately 16.7% of the gross national income (GNI).

The World Bank reports that in 2003 household consumption in Niger totaled \$2.29 billion or about \$194 per capita based on a GDP of \$2.7 billion, measured in current dollars rather than PPP. Household consumption includes expenditures of individuals, households, and nongovernmental organizations on goods and services, excluding purchases of dwellings. It was estimated that for the period 1990 to 2003 household consumption grew at an

average annual rate of 1.8%. It was estimated that in 1993 about 63% of the population had incomes below the poverty line.

²¹LABOR

In 2002 (the latest year for which data was available), an estimated 70,000 individuals out of a workforce estimated in 1998 (the latest year for which data was available) at 5 million, received a regular wage or salary. About 90% of the country's workforce was engaged in agriculture, with industry and commerce accounting for 6% and government 4%. There is no data avialable as to the country's unemployment rate.

The Union of Workers' Syndicates of Niger (Union des Syndicates des Travailleurs du Niger—USTN) is the only trade union federation. It was founded in Niamey in 1960 and is affiliated with the African Trade Union Confederation. USTN has 38 member unions. Its head is appointed by the government. Unions represent a very small segment of the population, most members are government workers. Except for police and security forces, employees are permitted to engage in strikes.

The minimum wage varies for each class and category of salaried employees. The lowest minimum wage was approximately \$33 per month in 2001, which does not provide a family with a decent standard of living. The legal workweek is 40 hours for most occupations, with some legal workweeks extending to 72 hours. The minimum age for employment is 14 years old. This is observed in the formal sector of the economy, but child labor persists in the informal economy and in agriculture.

²²AGRICULTURE

Although only 2.8% of Niger's area is cultivated, farmers increased their production following the 1968-75 drought, and in 1980, the country became self-sufficient in food crops. The most plentiful rains in 30 years fell during the 1992-1993 season, pushing agricultural production up by 64%. Irrigation and off-season farming projects are of keen interest to the government and foreign donors. During 1990-2000, agricultural production grew by an annual average of 3.2%. Almost 90% of the active population is engaged in crop cultivation or animal husbandry. Agricultural techniques are still rudimentary; there are a few tractors in use (only 128 in 2003), and most farmers do not keep draft animals. Very little fertilizer is used. Irrigated land in 2003 totaled about 73,000 hectares (180,000 acres). Only 12% of Niger's total land area, located along the southern border, is potentially useful for rainfed cultivation. Over 95% of agriculture is on farms of less than five hectares (12 acres), with the average about three hectares (7.5 acres). Production of millet, the staple food of most of the people, depends heavily on rainfall. In 2004, millet production was 2,500,000 tons, sorghum was 580,000 tons, and rice was 76,500 tons. Other crops (with their estimated output) include cassava (100,000 tons), sugarcane (220,000 tons), lettuce (140,000 tons), and sweet potatoes (30,000 tons). Cowpeas are an important crop, but are only competitive as an export in neighboring Nigeria's market due to transportation costs. The government of Niger is encouraging crop diversification and the raising of export crops like onions, garlic, peppers, and potatoes, in addition to cowpeas.

Peanuts, formerly the main source of agricultural export revenue, are planted mainly in the Zinder area. Production increased from 8,980 tons in 1945 to a high of 298,000 tons in 1967. Be-

cause of a lack of producer incentives, production declined to only 87,000 tons in 1982, and only a fraction of that total was delivered to the government marketing agency, SOMARA, which had a monopoly on pricing and marketing peanut products until 1986. Production was reported at 110,000 tons for 2004.

Cotton, introduced in 1956 to reduce Niger's dependence on peanuts, has also suffered from lack of grower incentives. Production of seed cotton rose from 218 tons in 1956 to 6,682 tons in 1967 but was only around 10,000 tons in 2004.

²³ANIMAL HUSBANDRY

Almost half the land area of Niger is classified as pasture, but, like agriculture, animal husbandry has suffered greatly from insufficient rainfall. In 2005 there were an estimated 2.2 million head of cattle, 6.9 million goats, 4.5 million sheep, and 420,000 camels. About 12% of Niger's GDP comes from livestock production, which engages 29% of the population. Official statistics of Niger seriously underrepresent total exports—most animals are herded across borders without documentation.

Meat production, which had dropped to 38,000 tons in 1973, was an estimated 133,000 tons in 2005. Production of milk from goats and cows came to 105,000 and 184,000 tons, respectively. Cattle hides came to about 5,600 tons; sheepskins, 1,900 tons; and goatskins, 4,200 tons. There is a tannery at Maradi. Sandals, briefcases, and fine ladies handbags of high quality are produced in small numbers but seldom exported.

Meat exports are inspected and controlled by the customs service before leaving the country. Only inspected, tuberculin-tested cattle are used in export meat production. The Niger River valley south of Say is infested by the tsetse fly, and trypanosomiasis is, therefore, a major cattle disease.

²⁴FISHING

There is no commercial fishing on a wide scale, but fishing is an appreciable source of revenue for the Sorko on the Niger River and the Boudouma on Lake Chad. The fishermen on Lake Chad consume most of their catch. Most of the total annual catch of 55,900 tons in 2003 was from the Niger River and its tributaries; a small amount is from the Lake Chad region.

²⁵FORESTRY

The forest domain is only about 1% of Niger's surface. Roundwood production was estimated at 9,006,000 cu m (318 million cu ft) in 2004, 95% for fuel. Small amounts of gum arabic are extracted from acacia trees. Some tree planting has been undertaken, mainly with acacia species, but deforestation remains a serious problem. About 1,328 hectares (3,281 acres) were reforested annually during 1990–2000 and hundreds of thousands of trees have been planted, but these are highly vulnerable to drought.

²⁶MINING

Uranium dominated Niger's mining sector, ranking it fifth in the world in terms of production. Uranium mining was the country's leading industry in 2003, as well as its leading export commodity, accounting for around 32% of exports in 2003. In 2003, Niger produced 3,143 metric tons of uranium. A uranium boom occurred in the late 1970s, but with the reduction in world demand in the 1980s, prices fell, although the government was partly protected

by contracts negotiated earlier. Cement, brick, and chemical production were other leading industries, and Niger also produced clays, bituminous coal, gold, gypsum, limestone, molybdenum (in connection with uranium ore), phosphate rock, salt, sand and gravel, stone, cassiterite tin, and tungsten (and, at times, columbite, in connection with cassiterite).

Although uranium was the only mineral to be significantly developed, Niger was rich in a number of other minerals. The country's first gold mine, the Samira Hill open pit, was opened in 2000 by Niger's prime minister, and intended to produce 10,000 tons per day of ore. The combined reserves of Samira Hill and the nearby Libiri deposit were 10.1 million tons (2.2 grams per ton of gold). Gold output in 2003 was officially estimated at 28 kilograms. However, it is estimated that actual gold production is around 1,000 kg annually, if unreported output is included. In addition, there were some natron and sodium sulfate deposits, an estimated 650 million tons of iron ore deposits at Say, near Niamey, and 400 million tons of phosphate deposits in "W" National Park, in the Niger River Valley. There were also unexploited deposits of manganese, lithium, copper, zinc, lead, silver, cobalt, kaolin, feld-spar, gypsum, limestone, marble, and clay.

²⁷ENERGY AND POWER

Even though it has proven crude oil reserves, the country has no refining capacity and imports all the refined oil it consumes.

As of 1 January 2003, Niger had proven crude oil reserves of 300 million barrels. However, the lack of any refining capacity and the untapped reserves means that the country is totally reliant upon imports of refined petroleum. In 2002, imports and demand for refined petroleum products each averaged 5,300 barrels per day.

Niger produced only a small amount of coal in 2002. Output and demand for coal in that year each came to 194,000 short tons. There were no recorded imports, production, or consumption of natural gas in 2002 by Niger.

Niger's electric power generating sector is completely reliant upon fossil fuels. Of the nation's 0.105 million kW of generating capacity all was fossil fuel dedicated. In 2002, electric power output totaled 0.228 billion kWh, of which consumption that year totaled 0.292 billion kWh. Imports of electric power in that year totaled 0.080 billion kWh.

²⁸INDUSTRY

Niger's manufacturing sector is small and consists mainly of the processing of domestic agricultural commodities. Agricultural products are processed at a groundnut oil plant, rice mills, flour mills, cotton gins, and tanneries. A textile mill and a cement plant operate, and light industries produce beer and soft drinks, processed meats, noodle products, baked goods, soaps and detergents, perfume, plastic and metal goods, farm equipment, canned vegetables, pasta, and construction materials. The 1994 devaluation of the CFA franc made light manufacturing more competitive by decreasing the cost of local inputs by 50%, but also raised the price of imports dramatically. There is potential for development of fertilizer, seed, and equipment production in the agribusiness

sector. There is a small cotton industry. Oil exploration has taken place, but as of 2005, no proven reserves had been discovered.

²⁹SCIENCE AND TECHNOLOGY

Niger relies heavily on foreign sources for technical expertise, and French agencies are especially active; the Bureau of Geological and Mineral Research, the French Company for the Development of Textile Fibers, the Institute of Fruit and Citrus Fruit Research, and the French Institute of Scientific Research for Development and Cooperation all have offices in Niamey.

The National Institute of Agronomical Research of Niger, in Niamey, maintains two soil-science stations, at Tarka and Kolo. There is also a national office of solar energy and a veterinary laboratory in Niamey. The Livestock Service of Niger has a Sahelian experimental station at Filingué for breeding zebu cattle and a center for goat breeding and poultry raising at Maradi. The University of Niamey, founded in 1971, includes faculties of science, agronomy, and health services, and institutes of radioisotopes and of research on the teaching of mathematics. In 1987–97, science and engineering students accounted for 32% of college and university enrollments. The National Museum of Niger, founded in 1959 in Niamey, has a zoo, a geological and mineral exhibition, and paleontology and prehistory museums.

³⁰DOMESTIC TRADE

The main domestic commercial center in Niger is in the capital city of Niamay. Merchants and peddlers in the small villages sell such items as beverages, cigarettes, soap, cloth, perfume, and batteries. About 90% of the work force is employed in subsistence farming and only 6% are involved in industry and commerce. Large foreign concerns (usually French-owned) import products to be sold in stores in Niamey and in the secondary cities. In 1997 and 2000, the government made revisions to its investment code in an effort to encourage much needed foreign investment.

The work day is typically from 7:30 AM to 12:30 PM, and 3:30 PM to 6:30 PM in government offices, Monday through Friday. Private businesses generally are open during those hours as well.

³¹FOREIGN TRADE

Trade figures show that uranium accounts for about 54% of exports by value. The demand for uranium has steadily decreased since the 1980s. Exports of live animals and hides (primarily to Nigeria) represent 23% of exports. Vegetables (cowpeas, onions) are also exported, accounting for 23% of exports in 2005. In 2003, Niger's exports went primarily to France (42.3%), Nigeria (28.7%), Japan (17.2%), and Spain (4.6%). Imports are led by consumer goods, primary materials, machinery, vehicles and parts, petroleum, and cereals. Imports in 2003 came mostly from France (16.4%), Côte d'Ivoire (13.9%), China (10.6%), and Nigeria (7.7%).

³²BALANCE OF PAYMENTS

Niger's balance of payments deficit is usually offset by large amounts of bilateral and multilateral aid. A reduction of imports, combined with small increases in the value of uranium and other

Principal Trading Partners - Niger (2003)

(In millions of US dollars)

Country	Exports	Imports	Balance
World	206.2	551.0	-344.8
France-Monaco	75.3	80.5	-5.2
Nigeria	56.7	39.8	16.9
Japan	30.7	24.8	5.9
United States	9.4	45.3	-35.9
Spain	8.3	8.0	0.3
Côte d'Ivoire	5.4	73.6	-68.2
Netherlands	3.9	12.0	-8.1
Ghana	3.8	8.0	-4.2
United Kingdom	2.6	17.3	-14.7
Benin	2.2	14.5	-12.3

(...) data not available or not significant.

SOURCE: 2003 International Trade Statistics Yearbook, New York: United Nations, 2004.

Principal Trading Partners - Niger (2003)

(In millions of US dollars)

Country	Exports	Imports	Balance
World	206.2	551.0	-344.8
France-Monaco	75.3	80.5	-5.2
Nigeria	56.7	39.8	16.9
Japan	30.7	24.8	5.9
United States	9.4	45.3	-35.9
Spain	8.3	8.0	0.3
Côte d'Ivoire	5.4	73.6	-68.2
Netherlands	3.9	12.0	-8.1
Ghana	3.8	8.0	-4.2
United Kingdom	2.6	17.3	-14.7
Benin	2.2	14.5	-12.3

(...) data not available or not significant.

SOURCE: 2003 International Trade Statistics Yearbook, New York: United Nations, 2004.

exports, is expected to improve the trade imbalance in the early 2000s.

The Economist Intelligence Unit reported that in 2005 the purchasing power parity of Niger's exports was \$438 million while imports totaled \$625 million resulting in a trade deficit of \$187 million.

³³BANKING AND SECURITIES

The Central Bank of the West African States (Banque Centrale des États de l'Afrique de l'Ouest-BCEAO) is the bank of issue for Niger and other West African states. Niger has a monetary committee that reports to the BCEAO and works under BCEAO general rules but possesses autonomy in internal credit matters.

Two development banks remained following the collapse of the Banque de développement de la républica du Niger (BDRN) in 1990: Crédit du Niger (CN), and the Caisse nationale du crédit agricole (CNCA). Three commercial banks collapsed in Niger between 1988 and early 1992: the Banque internationale pour le commerce et l'industrie-Niger (BICI-N); the Banque de crédit et

de commerce (BCC), which the African Development Bank's Nigeria Trust Fund agreed to take over following the collapse of the parent bank; and the Bank of Credit and Commerce International (BCCI). Banque Meridien-BIAO du Niger was taken over in September 1995 in a combined purchased by Banque Belgolaise of Belgium, which took 35%, and Cofipa, a European investment group (15%), the remaining 50% of the equity being sold to private Nigerian interests. The bank changed its name to BIA-Niger. The Banque arabe libyenne et nigérienne pour le commerce extérieur (Balinex) was rescued in March 1992 by Libya.

Smaller commercial banks operating in 2001 included the Bank of Africa; Ecobank; Banque Islamique du Niger; Sonibank (Societe Nigerienne de Banque); BCN (Banque Commerciale du Niger); and Credit du Niger.

The International Monetary Fund reports that in 2001, currency and demand deposits—an aggregate commonly known as M1—were equal to \$141.9 million. In that same year, M2—an aggregate equal to M1 plus savings deposits, small time deposits, and money market mutual funds—was \$186.5 million. The money market rate, the rate at which financial institutions lend to one another in the short term, was 4.95%. The discount rate, the interest rate at which the central bank lends to financial institutions in the short term, was 6.5%.

³⁴INSURANCE

As of 1986, third-party automobile liability was compulsory, and no life insurance was being written. In 1987, automobile insurance accounted for 45% of all premium revenues. In 1997, there were at least five major insurance companies operating in Niger, among them LEYMA-La Société Nigérienne d'Assurances et de Réassurances. Transport, accident, fire, retirement, and all-risk insurance products were being offered.

³⁵PUBLIC FINANCE

Budgets are nominally balanced but only through the infusion of foreign loan funds and grants. Expenditures have been severely constrained because of the fall in receipts from the sale of uranium ore due to decline in world demand. The end of the uranium boom in the late 1980s left the public sector poorly equipped to adapt, as public expenditures had focused on infrastructure and construction projects at the expense of agricultural development. Uranium exports earnings more than halved from 1987 to 1998. Niger never completely recovered from the CFA franc devaluation. Consequently, heavy foreign debts were incurred. However, the country is eligible under the IMF's Heavily Indebted Poor Countries (HIPC) initiative for enhanced debt relief, and reached decision point in January 2001 and is expected to reach completion point by September 2003. Privatization is underway in Niger, but more for budgetary and financial rather than structural purposes. As of April 2003, the Nigerien government had sold five formerly stateowned companies, including water and telephone utilities, and expected to privatize another seven companies in that year.

The US Central Intelligence Agency (CIA) estimated that in 2002 Niger's central government took in revenues of approximately \$320 million and had expenditures of \$320 million. Total external debt was \$2.1 billion.

³⁶TAXATION

Although both a proportional and a general income tax of 60% are levied, few citizens of Niger are more than marginally taxed, since their incomes are too low. The most important sources of revenue are the taxes on industrial and commercial profits and the turnover tax on domestic goods and imports. Niger has value-added tax (VAT) with a standard rate set at 17% in 2003. Other significant sources of revenue from taxes are social security contributions, the registration tax, and excises on petroleum products, alcohol, and cigarettes. The corporate tax rate is 45%.

³⁷CUSTOMS AND DUTIES

In general, two main taxes make up the tariff system. A fiscal import duty of 5–66% is applied to almost all incoming goods, regardless of origin, and serves as a source of revenue. A common external tariff (CET) of maximum 22% is levied on all goods from non-WAEMU (West African Economic and Monetary Union) countries. There are also a value-added tax (VAT) of 15–20%, a statistical tax of 1%, and a community solidarity tax of 1%. Goods imported from countries that have trade agreements with Niger pay a minimum customs duty, while those from other countries are subject to a higher general tariff. Goods from EU countries other than France are dutiable at less than the minimum.

38 FOREIGN INVESTMENT

Except for uranium mining, foreign private capital has not been easy to attract to Niger. Prospective investors are discouraged by Niger's periods of military rule, small markets, inadequate infrastructure, bureaucratic delays, shortage of local capital, lack of skilled labor, and exorbitant transportation costs.

Niger's investment codes are liberal, with tax relief and tariff protection depending on the level of investment. Further advantages accrue to those investing in small-scale enterprise. The government seeks foreign investment in most sectors, and private-sector investment in parastatal enterprise is welcome.

In the period 1998 to 2000, Niger's share of world foreign direct investment (FDI) inflows was only one-tenth of its share of world production of goods and services. In 1997, FDI inflow peaked at \$25.5 million, and then fell to \$9 million in 1998. In 1999, the year President Baré was assassinated, FDI inflow dwindled to \$300,000. In 2000, FDI inflow recovered to \$19.3 million, but fell to \$2 million in 2002 and then recovered to 11 million in 2003. It was estimated at \$20 million in 2004.

³⁹ECONOMIC DEVELOPMENT

Government development programs have had three basic aims: first, to diversify production of foodstuffs; second, to develop underground water resources; and third, to develop and improve the country's infrastructure. France is the leading bilateral aid donor.

In 2000, the International Monetary Fund (IMF) approved a three-year \$76 million Poverty Reduction and Growth Facility (PRGF) Arrangement for Niger, to support the government's economic reform and poverty reduction program. The World Bank, Paris Club creditors, and the African Development Bank have provided assistance to the country under the Heavily Indebted Poor Countries (HIPC) initiative. Niger has enacted revisions

to the investment, petroleum, and mining codes, with attractive terms for investors. The country depends upon foreign direct investment for economic development. As of 2002, five of twelve state-owned enterprises scheduled for privatization had been sold to private hands.

In August of 2005 an IMF mission visited Niamey the capital of Niger to evaluate Niger's performance under its poverty reduction and growth facility (PRGF). It was determined that as a result of the food crisis, budget implementation was weaker than targeted, but more importantly the first review of the PRGF has not yet been concluded. Niger is ranked bottom of the UN's Human Development Index for 2005. According to the World Investment Report published by the UN Conference on Trade and Development, Niger was among the weakest countries in sub-Saharan Africa at attracting foreign direct investment in 2004.

⁴⁰SOCIAL DEVELOPMENT

The National Social Security Fund provides pensions, family allowances, maternity benefits, and workers' compensation for employed persons, technical students and apprentices. These programs are financed by a 1.6% contribution from employees, and 2.4% contribution of payroll from employers. There is a special system for civil servants. Retirement is set at ages 58–60. These programs apply only to the minority of citizens who are formally employed, and subsistence farmers are excluded.

In 2004, a separate Ministry of Women's Promotion and Child Protection was established to promote and protect women and children. Women face both legal and social discrimination, particularly in rural areas. Men are recognized as the legal head of household, and in cases of divorce, the husband receives custody of all children under eight years of age. According to Islamic family code, men have preferential inheritance and property rights. Domestic abuse is common and women do not seek redress due to ignorance of the legal system and social stigmatization. Marriages at an early age are common, and young girls may be sent to live with her husband's family from the age of ten. Female genital mutilation, a practice that is both painful and potentially life threatening, is practiced by some ethnic groups.

Prison conditions are poor and facilities are overcrowded. International human rights organizations are permitted to visit facilities. Human rights in Niger are improving.

⁴¹HEALTH

In 2004, there were approximately three physicians per 100,000 people. In addition, there were only 23 nurses, four midwives and fewer than one dentist or pharmacist per 100,000 population. Total health care expenditure was estimated at 2.6% of GDP. Approximately 59% of the population had access to safe drinking water and only 20% had adequate sanitation.

Immunization rates for children up to one year old included: diphtheria, pertussis, and tetanus, 28%, and measles, 42%. About 40% of children under five years old are considered malnourished. The goiter rate was 35.8 per 100 school-age children.

As of 2002, the crude birth rate and overall mortality rate were estimated at, respectively, 50 and 4.8 per 1,000 people. Only 8% of married women (ages 15 to 49) used contraception and the fertility rate was 7.2 children per woman during her childbearing years. In 2005 the average life expectancy was 43.50 years and the infant

mortality rate was 119.69 per 1,000 live births. Maternal mortality was 590 per 100,000 live births. Common diseases reported in Niger were measles, guinea worm, leprosy, and deaths from diarrheal diseases. As of 2004, there were approximately 70,000 people living with HIV/AIDS in the country. The HIV/AIDS prevalence was 1.20 per 100 adults in 2003. There were an estimated 4,800 deaths from AIDS in 2003. In Niger, 20% of women suffer from female genital mutilation. No government laws prohibit this procedure.

⁴²HOUSING

According to the latest available information, for 1980–88 Niger's housing stock totaled 1,400,000 with 4.6 people per dwelling. The government has been working on projects to increase housing, particularly for low-income families, through the Federal Housing Authority, created in 1976. The Crédit du Niger offers housing loans.

Most government buildings and many houses in the metropolitan centers are essentially French in style. The Tuareg nomads live in covered tents, while the Fulani live in small collapsible huts made of straw mats. The villagers in the east live in round straw huts. In the center of the country, villagers construct houses of "banco," a mixture of mud and straw that has, when dried, a hard, cement-like consistency.

⁴³EDUCATION

The educational system is patterned on that of France, but changes are gradually being introduced to adapt the curriculum to local needs and traditions. Schooling is compulsory for six years for children ages 6 to 12. While primary schooling lasts for six years, secondary lasts for seven years (in two cycles of four and three years). The academic year runs from October to June. In 2001, less than 2% of children between the ages of four and six were enrolled in some type of preschool program. Primary school enrollment in 2003 was estimated at about 38% of age-eligible students; 45% for boys and 31% for girls. The same year, secondary school enrollment was about 6% of age-eligible students; 7% for boys and 5% for girls. It is estimated that about 25.6% of all students complete their primary education. The student-to-teacher ratio for primary school was at about 42:1 in 2003; the ratio for secondary school was about 30:1.

In 1963, the National School of Administration was founded in Niamey. The Université Abdou Moumouni, Niamey is the primary institution of higher learning. The Islamic University of West Africa at Say, mostly financed by the Organization of the Islamic Conference, was inaugurated in 1987. In 2001, about 1% of the tertiary age population were enrolled in some type of higher education program. The adult literacy rate for 2004 was estimated at about 14.4%, with 19.6% for men and 9.4% for women.

As of 2003, public expenditure on education was estimated at 2.3% of GDP.

⁴⁴LIBRARIES AND MUSEUMS

There are state-run libraries in the large municipalities, as well as libraries maintained by religious orders, the military, and professional and other groups. The Regional Center of Research and Documentation for the Oral Tradition, in Niamey, was founded in cooperation with UNESCO in 1968; it preserves the oral history

of West Africa and has a library of 5,000 volumes. Abdou Moumouni University in Niamey holds 25,000 volumes. The French Cultural Center in Niamey also holds 25,000 volumes.

The National Museum of Niger, which has ethnographic and paleontological exhibits, is also in Niamey, as are a zoo, botanical gardens, craft workshops, and youth training centers. There are regional museums throughout the country, including the National Museum of Colonial History in Aba, the Archeology Museum in Nsukka, and the National War Museum of Umauhia, and a regional museum in Zinder.

⁴⁵MEDIA

In 2003, there were an estimated two mainline telephones for every 1,000 people. The same year, there were approximately two mobile phones in use for every 1,000 people.

The Voice of the Sahel and Télé-Sahel, the government's radio and television broadcasting units, respectively, broadcast in French, Djerma, Hausa, Tamachek, Kanuri, Fulfuldé, Toubou, Gourmantché, and Arabic. There are several private stations. As of 2001, there were 5 AM and 6 FM radio stations. In 2002 there were three television stations. In 2003, there were an estimated 122 radios and 10 television sets for every 1,000 people. The same year, there was less than one personal computer for every 1,000 people and one of every 1,000 people had access to the Internet.

Major publications include the daily, *Le Sahel*, with a 2002 circulation of about 5,000, and the weekly *Le Sahel Dimanche* (3,000); a monthly, the *Journal Officiel de la République du Niger*, is also published. All are government publications. There are about 12 private publications, usually published weekly or monthly. These include *Le Republicain* (3,000) and *La Tribune du Peuple* (3,000).

The 1996 constitution provides for freedom of speech and the press, though the current government is said to limit press freedom and stifle political discussion through intimidation, harassment, and detention.

⁴⁶ORGANIZATIONS

The Chamber of Commerce, Agriculture, Industry, and Handicrafts of Niger has headquarters at Niamey. There are also chambers of commerce in Agadez, Maradi, Tahoua, and Zinder. National youth organizations include the National Samariya Youth Movement, the Nigerien Student Union of the University on Niamey, Junior Chamber, and the Scout Association of Niger. There are several active sports associations within the country. There are several women's organizations promoting equal rights and government participation for women. The World Conservation Union has an office in Niamey. There are national chapters of the Red Cross Society and Caritas.

⁴⁷TOURISM, TRAVEL, AND RECREATION

The government has promoted both domestic and international tourism since 1984. The "W" National Park along the Niger River

offers views of a variety of fauna, including lions, baboons, elephants, 300 species of birds, and 450 plant species. Other tourist attractions include Agadez's 16th-century mosque, one of the oldest in West Africa; villages built on piles in Lake Chad; the annual six-week gathering of nomads near Ingal; the Great Market and Great Mosque in Niamey, and the Sahara desert. Nigeriens engage in game hunting, fishing, swimming, and a variety of team sports. Visas are required for most travelers, as is a vaccination certificate for yellow fever and possibly cholera.

There were 39,000 foreign visitors who arrived in Niger in 2002. Hotel rooms numbered 1,472 with 2,843 beds and a 44% occupancy rate in 2003. That same year the average stay was seven nights. Tourist expenditure receipts totaled \$34 million.

In 2004, the US Department of State estimated the cost of staying in Niamey at \$177 per day.

⁴⁸FAMOUS NIGERIENS

Hamani Diori (1916–89), a former schoolteacher, became leader of the local section of the PPN in 1946, became president of the General Council of the Republic of Niger in 1958, and was president of the Republic of the Niger until April 1974, when he was deposed by a military coup. Seyni Kountché (1931–87) became head of state after the coup of 1974 and ruled the country until his death. Col. Ibrahim Bare Maïnassara (1950–99), who led a coup in January 1996 that ousted the democratically elected government, was assassinated in May 1999. He was succeeded by Daouda Malam Wanké, head of the presidential guard, who held the post until December 1999.

⁴⁹DEPENDENCIES

Niger has no territories or colonies.

⁵⁰BIBLIOGRAPHY

Alidou, Ousseina. Engaging Modernity: Muslim Women and the Politics of Agency in Postcolonial Niger. Madison: University of Wisconsin Press, 2005.

Connah, Graham. Forgotten Africa: An Introduction to Its Archaeology. New York: Routledge, 2004.

Decalo, Samuel. *Historical Dictionary of Niger*. 3rd ed. Lanham, Md.: Scarecrow Press, 1996.

——. *Historical Dictionary of Niger* [computer file]. Boulder, Colo.: netLibrary, Inc., 2000.

Miles, William F. S. Hausaland Divided: Colonialism and Independence in Nigeria and Niger. Ithaca: Cornell University Press, 1994.

Niger, Background Paper. Washington, D.C.: International Monetary Fund, 1996.

Zeilig, Leo and David Seddon. *A Political and Economic Dictionary of Africa*. Philadelphia: Routledge/Taylor and Francis, 2005.



NIGERIA

Federal Republic of Nigeria



CAPITAL: Abuja

FLAG: The national flag consists of three vertical stripes. The green outer stripes represent Nigerian agriculture. The white center stripe represents unity and peace.

ANTHEM: Arise, All Compatriots.

MONETARY UNIT: On 1 January 1973, the Nigerian pound (NE) was replaced by the naira (N) of 100 kobo at a rate of N2 = NE1. There are coins of 1/2, 1, 5, 10, 25, and 50 kobo and 1 naira, and notes of 5, 10, 20, and 50 naira. N1 = 0.00754 (or 1 = N132.59) as of 2005.

WEIGHTS AND MEASURES: As of May 1975, the metric system is the official standard, replacing the imperial measures.

HOLIDAYS: New Year's Day, 1 January; National Day, 1 October; Christmas, 25 December; Boxing Day, 26 December. Movable Christian religious holidays include Good Friday and Easter Monday; movable Muslim religious holidays include 'Id al-Fitr, 'Id al-'Adha', and Milad an-Nabi.

TIME: 1 PM = noon GMT.

¹LOCATION, SIZE, AND EXTENT

Located at the extreme inner corner of the Gulf of Guinea on the west coast of Africa, Nigeria occupies an area of 923,768 sq. km (356,669 sq mi), extending 1,127 km (700 mi) E–w and 1,046 km (650 mi) N–s. Comparatively, the area occupied by Nigeria is slightly more than twice the size of the state of California. It is bordered by Chad on the NE, by Cameroon on the E, by the Atlantic Ocean (Gulf of Guinea) on the s, by Benin (formerly Dahomey) on the w, and by Niger on the NW and N, with a total boundary length of 4,900 km (3,045 mi), of which 853 km (530 mi) is coastline. The borders between Nigeria and Chad and Nigeria and Cameroon are disputed, and there have been occasional border clashes.

Nigeria's capital city, Abuja, is located in the center of the country.

²TOPOGRAPHY

Along the entire coastline of Nigeria lies a belt of mangrove swamp forest from 16 to 96 km (10–60 mi) in width, which is intersected by branches of the Niger and innumerable other smaller rivers and creeks. Beyond the swamp forest is a zone, from 80 to 160 km (50–100 mi) wide, of undulating tropical rain forest. The country then rises to a plateau at a general elevation of about 600 m (2,000 ft) but reaches a maximum of 2,042 m (6,700 ft) on the eastern border in the Shebshi Mountains, and the vegetation changes from woodland to savanna, with thick forest in the mountains. In the extreme north, the country approaches the southern part of the Sahara.

The Niger, the third-largest river of Africa, enters Nigeria from the northwest and runs in a southeasterly direction, meeting its principal tributary, the Benue, at Lokoja, about 550 km (340 mi) from the sea. It then flows south to the delta, through which it empties into the Gulf of Guinea via numerous channels. Other

main tributaries of the Niger are the Sokoto and Kaduna rivers. The second great drainage system of Nigeria flows north and east from the central plateau and empties into Lake Chad. Kainji Lake, in the northwest, was created by construction of a dam on the Niger above Jebba.

³CLIMATE

Although Nigeria lies wholly within the tropical zone, there are wide climatic variations in different regions of the country. Near the coast, the seasons are not sharply defined. Temperatures rarely exceed 32°C (90°F), but humidity is very high and nights are hot. Inland, there are two distinct seasons: a wet season from April to October, with generally lower temperatures, and a dry season from November to March, with midday temperatures that surpass 38°C (100°F) but relatively cool nights, dropping as low as 12°C (54°F). On the Jos Plateau, temperatures are more moderate.

Average rainfall along the coast varies from about 180 cm (70 in) in the west to about 430 cm (170 in) in certain parts of the east. Inland, it decreases to around 130 cm (50 in) over most of central Nigeria and only 50 cm (20 in) in the extreme north.

Two principal wind currents affect Nigeria. The harmattan, from the northeast, is hot and dry and carries a reddish dust from the desert; it causes high temperatures during the day and cool nights. The southwest wind brings cloudy and rainy weather.

⁴FLORA AND FAUNA

The natural vegetation is divisible into two main sections directly related to the chief climatic regions of the country: (1) high forest, including both swamp and rain forests, and (2) savanna. Along the coastal area, the mangrove tree predominates, while immediately inland is freshwater swamp forest, which is somewhat more diversified and includes varieties of palms, the abura, and ma-

hogany. North of the swamp forest lies near the rain forest, which forms a belt with an average width of some 130 km (80 mi). Here, trees reach as much as 60 m (200 ft) in height. Principal trees include the African mahogany, iroko, African walnut, and the most popular export wood, the obeche. Farther inland, the rain forest becomes displaced by tall grass and deciduous trees of small stature, characteristic of the savanna.

Few large animals are found in the rain forest; gorillas and chimpanzees in decreasing numbers are present, as well as baboons and monkeys. Reptiles abound, including crocodiles, lizards, and snakes of many species. Although many kinds of mammals can be found inland from the rain forest, these are not nearly so plentiful as in East or South Africa. Nigeria possesses two dozen species of antelope, but large concentrations of animals, even the common antelope, are rarely observed. The hippopotamus, elephant, giraffe, leopard, and lion now remain only in scattered localities and in diminishing number. Wildcats, however, are more common and widely distributed. Wildlife in the savanna includes antelope, lions, leopards, gazelles, and desert hyenas. Nigeria also abounds in bird life with a great number of species being represented.

As of 2002, there were at least 274 species of mammals, 286 species of birds, and over 4,700 species of plants throughout the country.

⁵ENVIRONMENT

Many of Nigeria's environmental problems are those typical of developing states. Excessive cultivation has resulted in loss of soil fertility. Increased cutting of timber has made inroads into forest resources, exceeding replantings. Between 1983 and 1993 alone, Nigeria lost 20% of its forest and woodland areas. In 2000, about 14.8% of the total land area was forested.

Oil spills, the burning of toxic wastes, and urban air pollution are problems in more developed areas. In the early 1990s, Nigeria was among the 50 nations with the world's highest levels of carbon dioxide emissions, which totaled 96.5 million metric tons, a per capita level of 0.84 metric tons. However, emissions levels have since dropped significantly.

Water pollution is also a problem due to improper handling of sewage. Nigeria has 221 cu km of renewable water resources. Fifty-four percent of the annual withdrawal is used for farming activity and 15% for industrial purposes.

The principal environmental agencies are the Environmental Planning and Protection Division of the Federal Ministry of Works and Housing, and the analogous division within the federal Ministry of Industry.

In 2003, about 3.3% of the total land area was protected. According to a 2006 report issued by the International Union for Conservation of Nature and Natural Resources (IUCN), the number of threatened species included 25 types of mammals, 9 species of birds, 2 types of reptiles, 13 species of amphibians, 12 species of fish, 1 species of other invertebrate, and 170 species of plants. Threatened species include the drill, Presuu's red colobus, and the Ibadan malimbe. The Sahara oryx has become extinct in the wild.

⁶POPULATION

The population of Nigeria in 2005 was estimated by the United Nations (UN) at 131,530,000, which placed it at number 9 in pop-

ulation among the 193 nations of the world. In 2005, approximately 3% of the population was over 65 years of age, with another 43% of the population under 15 years of age. There were 102 males for every 100 females in the country. According to the UN, the annual population rate of change for 2005–2010 was expected to be 2.4%, a rate the government viewed as too high. The projected population for the year 2025 was 190,287,000. The overall population density was 142 per sq km (369 per sq mi), but regional differences are significant; population is densest in the south and sparsest in the north.

The UN estimated that 44% of the population lived in urban areas in 2005, and that urban areas were growing at an annual rate of 3.72%. The capital city, Abuja, had a population of 452,000 in that year. The principal cities include Lagos, the former capital and still the largest city, with an estimated metropolitan population of 14,037,000 and the highest population density of any major African urban conglomeration. Kano had a metropolitan population of 2,884,000, and Ibadan had 2,649,000.

The prevalence of HIV/AIDS has had a significant impact on the population of Nigeria. The UN estimated that 5.8% of adults between the ages of 15–49 were living with HIV/AIDS in 2001. The AIDS epidemic causes higher death and infant mortality rates, and lowers life expectancy.

⁷MIGRATION

Immigrants are drawn from neighboring nations by economic opportunity. On 17 January 1983, Nigeria, suffering from an economic crisis brought about by decreased earnings from oil, ordered all resident aliens to leave the country. Some 700,000 Ghanaians departed during the following weeks, as did smaller numbers from Benin, Cameroon, Chad, Mali, Niger, Togo, and Burkina Faso. In 1985, about 200,000 to 250,000 aliens were expelled, including about 100,000 from Ghana and 50,000 from Niger.

As of 2004, there were 8,395 refugees in Nigeria. Of these, some 5,341 were settled in a camp at Oru. The remainder were in Lagos or at various locations in north Nigeria. In that same year there were 1,086 asylum seekers and 364 returned refugees. In 2004, some 16,686 Nigerians were refugees in Cameroon. In that same year 17,000 Nigerians applied for asylum in 19 countries, mainly Austria, France, and Ireland, followed by other Western countries and South Africa.

The net migration rate in 2005 was an estimated 0.27 migrants per 1,000 population. Worker remittances in 2003 amounted to an estimated \$1.3 billion. The government views the migration levels as satisfactory.

⁸ETHNIC GROUPS

There are more than 250 different ethnic groups within the country, none of which holds a majority. The four largest ethnic groups are the Hausa and Fulani, which together account for about 28% of the population; the Yoruba, accounting for 21% of the population; and the Ibos with 18% of the population. The Ijaw of the South Delta make up 10% of the people, followed by Kanuri (4%), the Ibibio (3.5%), and the Tiv (2.5%).

Yoruba predominate in Ogun, Ondo, Oyo, and Osun states. The Ibo (Igbo) predominate in Anambra, Imo, Abia, and Enugu states. The Hausa and Fulani constitute the largest single groups in



LOCATION: 2°30′ to 14°30′ E; 4°30′ to 14°17′ N. BOUNDARY LENGTHS: Chad, 87 kilometers (55 miles); Cameroon, 1,690 kilometers (1,050 miles); Atlantic coastline, 853 kilometers (530 miles); Benin, 773 kilometers (480 miles); Niger, 1,497 kilometers (930 miles). Broken lines indicate rivers and lakes that are dry for most of the year, only filling with water during infrequent rainy periods. TERRITORIAL SEA LIMIT: 30 miles.

Sokoto, Kaduna, Jigawa, Katsina, and Kano states. Other important groups include the Kanuri in Borno and Yobe states; the Edo (Bini) in Edo State; the Ibibio in Akwa Ibam State; the Ijaw (Ijo) in Rivers State; the Tiv in Benue and Plateau states; and the Nupe in Niger State.

9LANGUAGES

The official language is English, although there are over 300 distinct indigenous tongues. Hausa is the mother tongue of more than 40% of the inhabitants of the northern states. Yoruba is commonly used in southwestern urban centers, including Lagos. Ibo

and Fulani are also widely spoken. Ethnic divisions roughly reflect the distribution of other vernaculars.

¹⁰RELIGIONS

Religious affiliation in Nigeria is strongly related to ethnicity, with rather distinct regional divisions between ethnic groups. The northern states, dominated by the Hausa and Fulani groups, are predominantly Muslim while the southern ethnic groups have a large number of Christians. In the southwest, there is no predominant religion. The Yoruba tribe, which is the majority ethnic group in the southwest, practice Christianity, Muslim, and/or the traditional Yoruba religion, which centers on the belief in one supreme

god and several lesser deities. The Ibo of the east are primarily Catholic or Methodist, with some traditional practices included.

Overall statistics indicate that about 50% of the population are Muslim, with a majority practicing the Sunni branch of the faith. About 40% are Christian and about 10% practice traditional African religions or no religion at all. Many people include elements of traditional beliefs in their own practice of Christianity or Islam. The Christian community is composed of Roman Catholics (the largest denomination), Methodists, Anglicans, Baptists, Presbyterians, and members of Evangelical and Pentecostal groups.

Though the constitution prohibits state and local governments from declaring an official religion, a number of states have recently adopted various forms of the Islamic criminal and civil law known as Shariah, a move which many Christians believe to be an adoption of Islam as the de facto religion. The constitution also provides for freedom of religion, however, some states have restricted religious demonstrations, processions, or gatherings as a matter of public security. Business owners and public officials have been known to discriminate against individuals of a faith different than their own in matters of providing services and hiring practices. The same type of discrimination exists between members of different ethnic groups. Certain Christian and Muslim holidays are officially observed.

There is a high degree of tension between Christians and Muslims with a record of violence against both groups. However, conflicts may stem primarily from ethnic and regional differences, since there are a number of reports of violence between different ethnic groups of the same religion.

¹¹TRANSPORTATION

The main waterways are the Niger and Benue rivers and a system of navigable creeks and lagoons in the southern part of the country. The Niger is navigable to Onitsha by large riverboat and to Lokoja by barge throughout the year. Ports farther upstream on the Niger and Benue can be reached in the high-water season. Inland waterways total about 8,575 km (5,328 mi). Lagos remains Nigeria's principal port, handling more than 75% of the country's general cargo. Other ports are Port Harcourt, Calabar, and the delta port complex of Warri, Sapele, Koko, Burutu, Bonny, and Alesa Eleme. The Merchant Marine operated a fleet of 46 ships of 1,000 GRT or more, totaling 327,808 GRT in 2005. A 1987 decree requires 40% of total cargo generated by trade with Nigeria to be carried on Nigerian shipping.

As of 2004, the Nigerian railway system, the fifth-largest in Africa, was operated by the statutory Nigerian Railway Corp., which consisted of 3,557 km (2,210 mi) of narrow and standard gauge railways. Of that total, narrow gauge lines accounted for 3,505 km (2,180 mi). The greater part of the system is single tracked and consisted of two generally north-south lines, originating in Lagos and Port Harcourt. The westerly situated route ran northeast from Lagos through Ibadan, Ilorin, and Kaduna to Kano. An easterly situated line ran from Port Harcourt through Enugu and Makurdi, and joined the western line at Kaduna. Extensions carry the former north to Nguru and the latter north to Kaura-Namoda. Three branch lines connect other industrial and commercial centers to the main system. A 645-km (400-mi) extension of the Port Harcourt line from Kafanchan to Maiduguri, linking the main system with the northeastern corner of the country, was completed in

1964. However, years of neglect have seriously reduced the capacity and utility of the railway system.

Nigeria in 2002 had an estimated 193,200 km (120,054 mi) of roads, of which 59,892 km (37,216 mi) were paved, including 1,194 km (742 mi) of expressways. In 2003, some 1,108,200 vehicles were registered, including 681,200 passenger cars and 427,000 commercial vehicles.

Air traffic has been growing steadily. In 2004 there were an estimated 70 airports. As of 2005, a total of 36 had paved runways, and there was a single heliport. International service is provided from Lagos (Murtala Muhammed), Port Harcourt, and Kano airports by more than two dozen international airlines; a cargo-oriented international airport in Abuja was operational in 1987. Nigeria Airways, which operates internal Nigerian services and participates in international services, became a wholly Nigerian-owned company in 1961. Its regularly scheduled flights link Lagos and 15 of the 19 state capitals. Nigeria Airways also flies to many West African destinations, to Nairobi, Kenya, and Jiddah, Saudi Arabia, and to New York, London, Amsterdam, and Rome. In 2003, about 520,000 domestic and international passengers were carried on scheduled flights.

¹²HISTORY

The history of Nigeria prior to the beginnings of British administration is not well documented. There is archaeological evidence, however, that an Iron Age culture had been present sometime between 500 BC and AD 200, and agriculture and livestock raising long before then. About the 11th century AD, Yoruba city-states developed in western Nigeria, and some, such as Benin, became powerful kingdoms in later centuries. During medieval times, northern Nigeria had contact with the large kingdoms of the western Sudan (Ghana, Mali, and Songhai) and with countries of the Mediterranean across the Sahara. Islamic influence was firmly established by the end of the 15th century, and Kano was famous not only as a center of Islamic studies but also as a great commercial entrepôt of the western Sudan. Until the arrival of the British, northern Nigeria was economically oriented toward the north and east, and woven cloth and leatherwork were exported as far as the North African ports of the Mediterranean. At the beginning of the 19th century, a jihad, or holy war, led by a Fulani sheikh, Uthman dan Fodio, established Fulani rule over the surviving Hausa kingdoms, until the British conquest at the end of the century.

In the south, the Portuguese were the first Europeans to establish close relations with the coastal people. In the late 15th century, they established a depot to handle trade goods and slaves from Benin. The Portuguese monopoly was broken after a century, and other European nations participated in the burgeoning slave trade. The British abolished slave trading in 1807, and thereafter-British policy was directed at enforcing that ban on other nations. Interest in legitimate commerce developed slowly, but the discovery of the mouth of the Niger in 1830 provided an important impetus. The extension of British influence over Nigeria was gradual and, initially at least, unplanned. In 1861, the British annexed the island of Lagos, an important center of palm oil trade; thereafter, they gradually extended their influence over the adjacent mainland of Yorubaland.

In 1887, British influence over the eastern coast, which had been promoted since 1849 by consular agents, was regularized by the

establishment of the Oil Rivers Protectorate. This too was gradually extended inland and became the Niger Coast Protectorate in 1894. The acquisition of the interior of Nigeria, however, was accomplished largely by Sir George Goldie, founder of the Royal Niger Company, who by 1885 had eliminated commercial competition on the Niger and, by claiming treaties with responsible African authorities, had secured recognition of British influence over the Niger Basin by the European powers at the Berlin Conference. This influence was far more fancied than real; but it provided the basis for British rule over northern Nigeria, which was consolidated by a series of punitive expeditions culminating in the establishment of the Protectorate of Northern Nigeria in 1900.

The three separate administrative units were finally amalgamated in 1914 into the Colony and Protectorate of Nigeria, with Sir Frederick Lugard as governor-general. Despite the ostensible unification, the administrative individuality of the three separate regions—North, East, and West—was maintained. The chief characteristic of British rule in Nigeria was its system of local administration, known as indirect rule. In real terms though, indirect rule depended on a system of centralized political units with local (or native) chiefs at the lowest rungs of the hierarchy. It functioned well in the North, with variable success in the West, and poorly in the East.

After World War II, increasing pressures for self-government resulted in a succession of short-lived constitutions. The constitution of 1954 established a federal form of government, greatly extending the functions of the regional governments. A constitutional conference of May and June 1957 decided upon immediate self-government for the Eastern and Western regions, the Northern to follow in 1959. The step from self-government to independence was quickly taken. On 1 October 1960, Nigeria became a fully independent member of the British Commonwealth, and on 1 October 1963 it became a republic. Nnamdi Azikiwe was elected the first president of the Federal Republic of Nigeria.

Internal unrest began almost as soon as Nigeria raised its own flag; but its roots lay in the complex ethnic composition of the regions. It boiled over to resentment over the domination of the federal government by Northern elements, and culminated in a military coup on 15 January 1966. Organized by a group of Eastern junior army officers, the coup led to the deaths of the federal prime minister, Sir Abubakar Tafawa Balewa; the premier of the Northern Region, Sir Ahmadu Bello; and the premier of the Western Region, Chief S. L. Akintola. By 17 January, Maj. Gen. Johnson Aguiyi-Ironsi, commander-in-chief of the army, had suppressed the revolt and assumed supreme power. He suspended the constitution and dissolved the legislature, established a military government, and appointed military governors to replace the popularly elected civilian governors in the regions. On 29 July 1966, mutinous elements in the army, largely Northern army officers, staged a countercoup, killed Gen. Ironsi, and replaced him with Lt. Col. Yakubu Gowon as head of the military government. The July coup led to the massacre of thousands of Easterners residing in the Northern Region and to the exodus of more than one million persons (mostly Ibos) to the Eastern Region.

On 28 May 1967, Col. Gowon assumed emergency powers as head of the Federal Military Government and announced the division of the country into 12 states. The Northern Region was split into 6 states; the Mid-West, Western, and Lagos areas each became

separate states; and 3 states were formed from the Eastern Region. Rejecting the realignment, Eastern Region leaders announced on 30 May the independent Republic of Biafra, with Lt. Col. Odumegwu Ojukwu as head of state. On 6 July, the federal government declared war on the fledgling republic. By the time the war ended on 12 January 1970, Biafra had been reduced to about one-tenth of its original 78,000-sq-km (30,000-sq-mi) area; a million or more persons had perished, many from disease and starvation; many more had become refugees at home or abroad. Following the surrender, many Ibos returned to their former positions in Lagos, and Gen. Gowon's military regime sought to rehabilitate the three Eastern states as quickly as possible.

In October 1970, with the civil war behind him, Gen. Gowon set 1976 as the target date for Nigeria's return to civilian rule. Political change came slowly, however, and in October 1974, Gowon announced an indefinite postponement of plans for the transfer of power. The regime's recalcitrance in this and other areas, including its failure to check the power of the state governors and to reduce the general level of corruption, led to Gowon's overthrow on 29 July 1975. His successor, Brig. Murtala Ramat Muhammad, moved quickly in dismissing large numbers of officials, many of them corrupt and inefficient; and in establishing an ombudsman commission. One of his plans was to establish a new capital territory in the center of the country, at Abuja. On 13 February 1976, Muhammad was assassinated in the course of an abortive coup. He was replaced as head of the government by the former chief of staff of the armed forces, Lt. Gen. Olusegun Obasanjo, who pledged to carry on his predecessor's program. In March 1976, a decree established a 19-state federation. Political party activity was again permitted in late 1978, and a new constitution took effect on 1 October 1979, the day Alhaji Shehu Shagari took office as president. Leader of the conservative National Party of Nigeria, he also had the support of the Nigerian People's Party (NPP), led by former president Azikiwe. The NPP withdrew its support in 1981, leaving Shagari at the head of a minority government. In August 1983, Shagari won reelection to a second term as president; in late December, however, he was ousted in a military coup.

The new military regime, led by Maj.-Gen. Muhammadu Buhari, provoked growing public dissatisfaction because of its increasingly authoritarian character, and a military coup on 27 August 1985 brought Maj.-Gen. Ibrahim Badamasi Babangida to power. Assuming the title of president, Babangida promised greater respect for human and civil liberties; yet he banned Second Republic (1979-83) officials from participation in politics for 10 years. A return to full civilian rule was pledged by 1992, with local elections on a nonparty basis, the creation of a constituent assembly, the establishment of no more than two political parties, state elections, a national census, and finally presidential elections. The first step in the process—local elections on 12 December 1987—were marred by irregularities. To deal with Nigeria's economic troubles, stemming from the fall of world oil prices in the 1980s, Babangida inaugurated a "homegrown" Structural Adjustment Program (SAP) prompted by the IMF but not directed by them. It involved cuts in public spending, decreased state control over the economy, stimulation of exports, devaluation of the currency, and rescheduling of debt.

A mostly elected Constituent Assembly met in 1988 and approved modifications in the 1979 constitution. The process of

party formation proved awkward in a society as heterogeneous as Nigeria's. None of the 13 potential parties gained Babangida's approval. Instead, he decided to create two new parties, one "a little to the right" of center, another "a little to the left." Neither challenged government effectively.

Babangida's guided program of transition from military rule to a democratic civilian Third Republic was due for completion in 1992. But it was marked by crisis after crisis. Clashes between Muslims and Christians in 1991 and 1992 spread through northern cities. Hundreds were killed in the rioting itself and then by the army seeking to contain the riots. Pro-democracy groups also emerged across society, in part from frustration with the excesses of military rule; and because of suspicion that the military might renege on plans to turn over power to elected civilians.

In elections for state governors and assemblies, the National Republican Convention (NRC) won 13 of 30 assemblies and 16 governorships. The Social Democratic Party (SDP) carried 17 and 14, respectively. But voter indifference and fear of intimidation was high. When state governments took office, intraparty wrangling and political violence marred their performance.

Nonetheless, by January 1992, Nigerians geared up for the national presidential and legislative elections scheduled for later in the year. Nigeria's first successful census since independence (results announced in March 1992) indicated a population of 88.5 million, some 20 million fewer than estimated. The election register had to be revised downward, from 70 million to 39 million voters. On 20 May 1992, the government banned all political, religious, and ethnic organizations other than the two approved political parties.

In legislative elections held on 4 July, the left-of-center SDP won 47 of the 91 Senate seats and 310 of the 593 seats in the House of Representatives. The right-of-center NRC won 37 and 267 seats, respectively. The ruling military council pushed back the transition date until January 1993; it also postponed the inauguration of the National Assembly to coincide with the formal take-off of the Third Republic.

In August and September, the country began the process of narrowing the field of presidential candidates from 20 to 2 in preparation for the December elections. But on 17 November 1992, Babangida announced a third delay in the transfer of power from 2 January until 27 August 1993. Political violence and charges of electoral fraud disrupted the first round of presidential primaries. The second round in September was flawed, too. Faced with a virtual breakdown of the electoral machinery, the military council suspended the primary results in October. All 23 of the presidential aspirants were banned from future political competition. These disruptions were compounded by high levels of student and labor unrest, detentions of dissidents, and ethnic and religious violence. Nonetheless, the military council promised to give way to an elected civilian administration in 1993.

A new round of presidential nominations took place in March 1993. Chief M.K.O. Abiola (SDP) and Alhaji Bashir Tofa (NRC), both Muslim businessmen with ties to Babangida, won nomination. The presidential election of 12 June took place amid a flurry of legal efforts to halt it and great voter confusion. Abiola apparently defeated Tofa handily, 58.4% to 41.6% according to unofficial results.

But the National Electoral Commission set aside the results on 16 June. A week later, Babangida annulled the election citing irregularities, poor turnout, and legal complications. Abiola, backed largely by the Yoruba people, demanded to be certified as president-elect. Civil unrest followed, especially in Lagos.

After weeks of uncertainty and tension, Babangida resigned the presidency and his military commission on 26 August 1993. He handpicked a transitional council headed by Chief Ernest Shonekan. By mid-November, Gen. Sani Abacha forced Shonekan to resign and he installed himself as head of state. On 18 November 1993, he abolished all state and local governments and the national legislature. He replaced many civilian officials with military commanders. He banned political parties and all political activity and ordered strikers to return to work. The following week, he named an 11-member Provisional Ruling Council composed mainly of generals and police officials. He also created a 32-member Federal Executive Council to head government ministries. It included prominent civilians and some prodemocracy and human rights activists.

On 11 June 1994, Abiola proclaimed himself president and then went into hiding. He was arrested later that month, an action that portended much that was to come for Nigeria. Massive protests followed Abiola's arrest, but Abacha's military repressed the demonstrators violently. On 6 July Abiola pleaded not guilty to three counts of treason; the following day laborers went on strike to protest the Abacha regime. In the following months millions of Nigerian workers walked out in support of Abiola and refused to attend scheduled government talks. Abiola remained in prison through June 1996, when his outspoken wife Kudirat Abiola was assassinated. Strikes and protests continued in support of the sanctity of the vote, and of Abiola's mandate.

In August, General Abacha fired his army and navy commanders. Two weeks later he banned several newspapers, declaring that his government had absolute power and would not give in to prodemocracy demonstrators. Late in September, claiming that it was part of his plan to "rejuvenate the machinery of government," Abacha removed all civilians from his ruling council. Three months later he suspended habeas corpus and continued to round up and jail opponents. At the same time he rejected a court order demanding the release of Abiola from prison for medical treatment. In March 1995 Abacha ordered the arrest of former Nigerian leader Olusegun Obasanjo on suspicion of treason. Later in the month he dissolved labor unions and jailed their leaders. On 25 April Abacha canceled a 1 January 1996 deadline for the return of civilian rule and refused to discuss the matter. Though he lifted a ban on political parties in June 1995, Abacha placed tight restrictions on their operations. The July convictions in secret trials of 40 suspected traitors brought international condemnation and demands of leniency from critics of the Nigerian government. Ultimately Abacha relented on 1 October, commuting the death sentences of his convicted opponents and declaring that he would relinquish power to an elected government in 1998.

Despite these promises, many outside observers remained skeptical, largely due to fallout from the case of Ken Saro-Wiwa, leader of the Movement for the Survival of Ogoni People. Sentenced to death in October 1995 for a quadruple murder, many believed that Saro-Wiwa had been convicted on trumped-up charges stemming from his opposition to a proposed drilling agreement in Nigeria's

main oil-producing region. The executions in early November of Saro-Wiwa and eight others brought a torrent of criticism from the international community and resulted in Nigeria's suspension from the British Commonwealth and an embargo from the European Union on arms and aid to Nigeria. Bowing to this pressure, the Abacha government amended in May 1996 the law under which Saro-Wiwa and the others had been convicted and offered to hold talks on the matter with the United Kingdom.

Abacha announced efforts in November 1996 to spur economic change and raise living standards in the country, a pronouncement met with skepticism by an increasingly angry opposition. By December, opponents of the government detonated two bombs aimed at Col. Mohammed Marwa, head of the Nigerian military. Col. Marwa escaped both attacks.

In April 1998, four of Nigeria's five major political parties nominated Abacha as their presidential candidate. Amid opposition accusations that the transition plan was designed to prolong Abacha's rule, legislative elections held on 25 April were heavily boycotted. Nigeria's political fortunes changed suddenly on 8 June when Abacha died of an apparent heart attack. General Abdoulsalami Abubakar took charge and promised to continue Abacha's transition. On 7 July, Abiola died of a suspected heart failure while still in custody.

On 20 July General Abubakar announced a new plan for return to civilian rule culminating in a transfer of power in May 1999. On 5 December local council elections took place with three parties qualifying to move on to state and national elections by winning at least 5% of the vote in 24 of 36 states. On 11 January 1999 elections for state governorships and legislatures were held.

Elections for president and the national legislature were held on 27 February 1999. Obasanjo (PDP) won the presidential elections with 62% of the vote, while Olu Falae, the candidate for the Alliance for Democracy (AD) and the All Peoples Party (APP), received 38%. Despite Falae's charges of election rigging, international observers from the Carter Center and the National Democratic Institute reported that available evidence of electoral abuse and other irregularities were unlikely to have affected the overall results. In April Olu Falae closed his case against Obasanjo after a federal appeals court in Abuja rejected two pleas. Power was handed over officially to the new government in May. Twenty heads of state attended Obasanjo's inauguration on 4 June, some two decades after he left office as a military ruler.

Obasanjo promised to restore law and order, fight corruption, and unify Nigeria's ethnically and religiously diverse peoples. The federal government increased the oil-producing states' share of revenue from 3% to 13%. However, these states were demanding a 50% share, so the increase did not resolve disputes over local ownership, control of resources, and embezzlement. In 1999, Nigeria was second on Transparency International's list of most corrupt countries (Cameroon was first).

In 1999, fighting in the Delta region killed several hundred people while outbreaks of fighting between Yorubas and Hausa in the area of Lagos resulted in hundreds more deaths. The Igbo demanded reparations of \$87 billion for the 1967–70 civil war. In February 2000, days of violent clashes between Muslims and Christians killed as many as 750 persons (mostly Igbo Christians, other southeasterners, and some Yorubas) in Kaduna, and destroyed several churches and mosques following announcements

that a fuller application of Islamic law, Shariah, would be introduced in Zamfara and at least five other northern states. The code includes punishments such as flogging and amputation, and in principle only affects Muslims, but has caused great consternation among non-Muslims.

In June and July 2001, between 100 and 200 people were killed in Nasarawa state in fighting between the Tiv and other ethnic groups. In October, more than 200 villagers were killed by the army in the east-central state of Benue in retaliation for the murder of 19 soldiers amid fighting between the Tiv and Junkun. From 7–13 September 2001 in the central city of Jos, about 915 lives were lost in inter-communal violence between Muslims and Christians, although the nongovernmental organization Human Rights Watch described the conflict as more political and economic than religious.

On 27 January 2002, more than 1,000 people died as a result of a series of explosions at an army munitions dump in Lagos. Many of the victims had fallen into a canal and drowned as they tried to leave the northern neighborhood of Ikeja. In February, some 100 people were killed in Lagos in ethnic clashes between Yorubas and Hausa. Thousands fled their homes. In November, more than 200 people were killed in riots between Muslims and Christians in Kaduna, following the publication of a newspaper article suggesting that the prophet Muhammad would have wished to marry one of the Miss World contestants competing in that beauty pageant to be held in Abuja on 7 December. The pageant was subsequently moved to London. Also in November, the Nigerian government stated that it would intervene to save the life of Amina Lawal, a 30year old woman sentenced to death by stoning after she was found guilty in a Shariah court of having had extra-marital sex. Her case provoked large-scale protests from the international community.

In October 2002, the International Court of Justice ruled in favor of Cameroon in its territorial dispute with Nigeria over the oil-rich Bakassi peninsula. Fighting between the two countries over the region broke out in 1994, at which point Cameroon requested a world court ruling on the border dispute. The decision is not subject to appeal.

Nigerians, once dominated by the military, have become disappointed in the civilian rule initiated in 1999. But Nigerians have had to contend with increasing poverty, ethnic strife, religious intolerance, declining standards in health and education, and a stagnant economy. In 2000, an estimated 60% of the population lived below the poverty line. From 1999 until the end of 2002, approximately 10,000 people had been killed in political and sectarian fighting. In December 2001, Chief Ajibola Ige, the sitting attorney general and minister of justice of the federal government, was murdered in the bedroom of his home at Ibadan. Chief Ige's murder has remained unsolved, as have those of several other highranking politicians from the ruling PDP. These murders, a rising wave of crime in the country, as well as the militarization of the Niger Delta, cast doubts on the efficacy of the security agencies. It also served as a spur to calls for a decentralized police force, or one structured by region and/or state.

For many, the general elections of 2003 were critical to finding solutions to these and other questions, and could move the country forward. In 2002, 24 new political parties had joined the fray after the Supreme Court declared as invalid some of the conditions that the Independent National Electoral Commission (INEC) had

imposed on associations seeking a license to operate as political parties. The presidential race attracted more candidates, but public debates on issues were no clearer or deeper. The larger political parties did not face much challenge either.

The 2003 elections left the PDP in greater control of government. In the presidential poll, Obasanjo won 61.9% of the votes; former military head of state and candidate of the All Nigeria People's Party (ANPP), Muhammadu Buhari, took 31.2%. The AD, with a large Yoruba following, did not field a candidate in apparent support of Obasanjo's candidacy. The PDP also won 73 seats in the Senate and 213 in the House of Representatives; ANPP won 28 and 95 seats, while the AD took 6 and 31 seats respectively. The PDP won control of government in 28 states, ANPP got 7, and ADP won only in Lagos State. The results were contested at all levels. Buhari filed a suit against Obasanjo's victory that went all the way to the Supreme Court; it also drew a dissenting opinion in favor of the appellant.

In July 2003, an attempt was made with support from a detachment of the police to forcibly remove from power Chris Ngige, governor of Anambra State in the east. Subsequent efforts involved the burning down of major government symbols and the withdrawal of security details from Ngige. A senior police officer, a judge, and several minor actors in the saga were dismissed. In early 2004, Obasanjo declared a state of emergency in central Plateau State, also controlled by the PDP. This followed allegations of corruption against the governor, Joshua Dariye, who countered that he had donated some of the missing money to the PDP. In September 2005, yet another PDP governor, this time of oil-rich Bayelsa State, was arrested in London on suspicion of moneylaundering. He returned to Nigeria but was removed from office and prosecuted for various economic offences. At the federal level, Obasanjo had been locked in battle with several segments of the PDP. He also openly accused his deputy, Vice President Atiku Abubakar of disloyalty after an apparent disagreement over succession in 2007.

Obasanjo's economic policy was controversial. Incessant increases in the price of petroleum products put his administration at disagreement with organized labor, and civil society. The PDP enacted a law that made it more difficult to form and sustain a single labor federation in Nigeria. Obasanjo received a debt-forgiveness deal with Nigeria's creditors and consistently averred a commitment to antipoverty programs. Not many jobs were being created and federal government units were downsized. In 2006 Obasanjo served notice that thousands of jobs were to be erased in the public sector. The next elections were scheduled for 2007.

¹³GOVERNMENT

The 1979 constitution, promulgated by the outgoing military government, established a federal system resembling that of the United States, with a directly elected president and vice president (whose names appear on the same ballot) and separate executive, legislative, and judicial branches.

The military government that took command after the December 1983 coup suspended the 1979 constitution. The president held executive and legislative authority, in consultation with the 28-member Armed Forces Ruling Council, and appointed the cabinet.

After the Abacha seizure of power on 17 November 1993, the 1979 constitution remained suspended. A military-dominated Provisional Ruling Council (PRC) ruled by decree. A 32-member Federal Executive Council managed government departments, and the PRC dissolved the elected national and state legislatures and the local councils, replacing elected civilian governors with military administrators. The PRC also announced that it would hold a constitutional conference to plan for the future and to establish a timetable for a return to democracy. On 21 November 1993, Abacha signed a decree restoring the 1979 constitution (Second Republic). Nonetheless, legal experts disagreed which documents should form the basis for Nigerian government and law.

The new constitution, which became law in May 1999, restored constitutional rule under the Fourth Republic. Nigeria became a federal republic comprising 36 states and a Federal Capital Territory at Abuja. The national legislature is bicameral with 109 Senate seats and 360 House seats. Members of both houses are elected by universal suffrage (age 18) to a four-year term. The president is elected to no more than two four-year terms. The president chairs a Federal Executive Council, which he appoints. Legislative and presidential elections were held in April 2003. The results gave Obasanjo and many governors their second and final term under the 1999 Constitution.

¹⁴POLITICAL PARTIES

Ethnic, religious, and regional differences have hindered the formation of a truly national Nigerian political party in Nigeria. Before 1966, the major parties were the Northern People's Congress (NPC), overwhelmingly dominant in the Northern Region and possessing a plurality in the federal House of Representatives; the National Council of Nigerian Citizens (NCNC), dominant in the Eastern Region and junior partner in coalition with the NPC in the federal House of Representatives; and the Action Group, majority party in the Western Region and the leading opposition group in the federal legislature. Policies and platforms of the major parties were similar, generally supporting welfare and development programs. Following the 1959 elections, the NCNC joined in a coalition with the NPC in the federal government.

The first national elections in independent Nigeria, held on 30 December 1964, were contested by two political alliances: the Nigerian National Alliance (NNA), led by Sir Ahmadu Bello, premier of the Northern Region, and the United Progressive Grand Alliance (UPGA), led by Michael Okpara, premier of the Eastern Region. The NNA comprised the NPC, the Western-based Nigerian National Democratic Party, and opposition parties representing ethnic minorities in the Eastern and Mid-Western regions. The UPGA included the NCNC, the Action Group, the Northern Elements Progressive Union (the main opposition party in the Northern Region), and the United Middle Belt Congress (a non-Muslim party strongly opposed to the NPC). Northerners feared Ibo domination of the federal government and sought support from the Yoruba, while the UPGA accused the Muslim Northerners of anti-Southern, antidemocratic, and anti-Christian attitudes. The election results, announced on 6 January 1965, gave a large majority to the NNA (198 of 267 constituencies). Before the balloting began, the UPGA charged that unconstitutional practices were taking place and announced that it would boycott the elections, in which only 4 million of the 15 million eligible voters ac-

tually cast ballots. On 4 January 1965, President Azikiwe called on Prime Minister Balewa to form a new government. In the supplementary elections held on 18 March 1965, the UPGA won all 51 seats in the Eastern Region and 3 seats in Lagos. This was followed by announcement of an enlarged and reorganized cabinet on 31 March. Ten months later the Balewa government was overthrown, the military assumed power, and on 24 May 1966 all political parties were banned.

When legal political activity resumed in 1978, five parties emerged: the National Party of Nigeria (NPN), representing chiefly the North and an educated, wealthy elite; the Nigerian People's Party (NPP), strong among the Ibos and slightly to the left of the NPN; the Unity Party of Nigeria (UPN), Yoruba-led and welfaristoriented; the People's Redemption Party, advocating radical social change; and the Great Nigeria People's Party, espousing welfare capitalism. Shagari, the NPN presidential candidate, received the most votes (33.9%) in the 11 August 1979 presidential election, with Obafemi Awolowo of the UPN a close second (29.2%). In National Assembly elections held on 7 and 14 July 1979, the NPN won 36 of the 95 Senate seats and 168 of 440 House of Representatives seats. The UPN was second with 28 and 111, respectively; the NPP third with 16 and 78. Each of the five parties won control of at least two state governments in elections held 21 and 28 July 1979. In the presidential election of August 1983, incumbent President Shagari of the NPN won reelection to a second fouryear term, polling 12,047,638 votes (47%). Obafemi Awolowo of the UPN placed second with 7,885,434 votes (31%). That same month, Shagari's NPN posted victories in Senate and House elections. However, there were widespread charges of irregularities in the balloting. All existing political parties were dissolved after the December 1983 coup.

During the 1990s two parties, the right-of-center National Republican Convention (NRC) and a left-of-center Social Democratic Party (SDP) were permitted limited activity during the transition from military rule. The two-chamber National Assembly to which they were elected never was granted genuine power. On 12 June 1993, Nigerians apparently elected Moshood Abiola, a wealthy businessman, president, but General Ibrahim Babangida annulled the vote over alleged corruption. Ernest Shonekan replaced him for the interim, and on 17 November General Sani Abacha took power, suspending all partisan and political activity. The May 1994 legislative elections were widely boycotted by foes of Abacha's military regime. On 1 October 1995, Abacha announced a three-year program for return to civilian rule.

Political parties, suppressed by the military government, were allowed to form in July 1998. Three parties were registered by the Provisional Ruling Council for participation in local, state and national elections: the All People's Party (APP) led by Mahmud Waziri; the People's Democratic Party (PDP) led by Soloman Lar; and the Alliance for Democracy (AD), led by Ayo Adebanjo.

In the February 1999 election Obasanjo (PDP) won 62.8% of the vote; Olu Falae (AD/APP), received 37.2%. In the Senate, the PDP claimed 66 seats, the APP 23, the AD 19, with 1 other seat. In the House of Representatives, the PDP took 215 seats, the APP 70, the AD 66, and others 9. International observers reported some flaws, but generally approved the results.

The three registered parties suffered from leadership squabbles. Two factions claimed leadership of the AD, which is dominant only in the Yoruba southwest. The APP elected a new chairman in December 1999, after its former chairman, Mahmud Waziri, defected to the PDP. In December 2002, 24 new political parties registered for the 2003 elections.

The 2003 elections were held as scheduled. They confirmed the PDP as Nigeria's largest political party. The ANPP was the second-largest party. Muhammadu Buhari, ANPP candidate for president in 2003, and its chair, Don Etiebet, each had their positions challenged. There were 33 registered political parties as of early 2006.

¹⁵LOCAL GOVERNMENT

In March 1976, a reorganization of Nigeria's major administrative divisions was undertaken. The 12 preexisting states were reconstituted into 19 states as follows: Ogun, Ondo, and Oyo states were created out of the former Western State; Imo and Anambra states from East-Central State; Niger and Sokoto states from North-Western State; Benue and Plateau states from Benue-Plateau State; and Bauchi, Borno, and Gongola from North-Eastern State. Seven other states remained basically unchanged except for minor boundary adjustments and some name changes; these are (with original names where applicable, in parentheses) Lagos, Kaduna (North-Central), Kano, Bendel (Mid-West), Cross River (South-Eastern), Rivers, and Kwara. The Federal Capital Territory of Abuja comprises 7,315 sq km (2,824 sq mi) and was carved from the central part of the country between Kaduna, Plateau, and Niger states. By law, a fixed proportion of federally collected revenue is allotted monthly to the states and localities.

Under the military regime established in 1983, all state governors were appointed by the ruling council; in 1987, all but one governor was a military officer. The governor of each state served as chairman of an appointed state executive council. By the end of the Babangida regime in August 1993, there were 30 states (as of 2006, there were 36) governed by elected state legislatures and governors. On 18 November 1993, these governments were abolished and the civilian governors were replaced by military commanders.

The transition to civilian rule announced 20 July 1998 led to local council elections on 5 December 1998. The PDP, APP, and AD qualified to present candidates to state and national elections by winning 5% of the vote in 24 of the 36 states. The state governorships and legislatures were contested on 11 January 1999. As of mid-2002, the PDP controlled 21 of 36 state governments.

After the 2003 election, PDP controlled 28 state governments. Nearly all local government councils in these states, and many in states controlled by other parties were also run by the PDP. However, the commitment of its leadership to a system of autonomous local government was questionable. Many PDP governors (and non-PDP governors) reportedly diverted funds meant for local government; a law, the Monitoring and Allocation and Local Government Act, has made such action illegal. Shortly after May 2003, the federal government postponed local government elections to enable a panel appointed by it to examine the workings of the system. The reasoning for postponement was questionable, as the panel's report was not published.

¹⁶JUDICIAL SYSTEM

Both the suspended 1979 constitution and the never-implemented 1989 constitutions, as well as the new constitution promulgated

on 29 May 1999, provide for an independent judiciary. In practice, the judiciary is subject to executive and legislative branch pressure, influence by political leaders at both the state and federal levels, and suffers from corruption and inefficiency.

Under the 1999 constitution, the regular court system comprises federal and state trial courts, state appeals courts, the Federal Court of Appeal, the Federal Supreme Court, and Shariah (Islamic) and customary (traditional) courts of appeal for each state and for the federal capital territory of Abuja. Courts of the first instance include magistrate or district courts, customary or traditional courts, Shariah courts, and for some specified cases, the state high courts. In principle, customary and Shariah courts have jurisdiction only if both plaintiff and defendant agree, but fear of legal costs, delays, and distance to alternative venues encourage many litigants to choose these courts.

Trials in the regular court system are public and generally respect constitutionally protected individual rights, including a presumption of innocence, the right to be present, to confront witnesses, to present evidence, and to be represented by legal counsel. However, low compensation for judges, understaffing, poor equipment, bribery, special settlements, and a host of developmental factors decrease the reliability and impartiality of the courts.

Under the Abubakar government, military tribunals continued to operate outside the constitutional court system, but they were used less and less frequently as military rule waned; the tribunals officially were disbanded by the implementation of the new constitution and the return to civilian rule. The tribunals had in the past been used to try both military personnel and civilians accused of various crimes, but groups asserted that these tribunals failed to meet internationally accepted standards for fair trial.

In October 1999, the governor of Zamfara signed into law two bills passed by the state legislature aimed at instituting Shariah law in the state. As a result, school children were being segregated by sex in Zamfara schools, some public transportation, and some health facilities. There were fears among non-Muslims that despite legal provisions, women and other groups would be subjected to discrimination in Shariah courts. As of early 2003, 11 other northern states had adopted various forms or adaptations of Shariah law, including: Sokoto, Kebbi, Niger, Kano, Katsina, Kaduna, Jigawa, Yobe, Bauchi, Borno, and Gombe. Some of these states have already issued sentences of public caning for consumption of alcohol, amputations for stealing, and death by stoning for committing adultery. Some sentences have been carried out, but no life has been taken in the pursuit of a decision by a Shariah court. Those found guilty for adultery have had the verdicts reversed on appeal.

The federal government announced in early 2006 that the religious police in Kano State (also called *Hisba*) had been assuming police functions with no officiali authorization to do so, thus acting beyond their powers. The same argument was advanced against ethnic militias, such as the Odu'a People's Congress.

The judiciary has faced testing moments since the 2003 polls. Obasanjo himself accused the judiciary of corruption; some legal practitioners also traded accusations against judges in open court. Election petitions at all levels brought with them allegations of bribery and witness tampering. Acting through the National Judicial Council, a body chaired by Nigeria's Chief Justice, the judiciary moved to cleanse its own house. Several judicial officers

were dismissed, disciplined in other ways, or exonerated after due hearing. The stated offenses ranged from receiving undue gratification to passing judgments that were patently illegal or procedurally wrong, or that brought the judiciary to ridicule.

¹⁷ARMED FORCES

Nigeria's armed forces numbered 78,500 active personnel in 2005. The Army had 62,000 personnel armed with 200 main battle tanks, 100 *Scorpion* light tanks, 342 reconnaissance vehicles, over 397 armored personnel carriers, and more than 813 artillery pieces. The Navy had a total strength of 7,000 personnel, including Coast Guard personnel. Major naval units included one frigate, two corvettes, and eight patrol/coastal vessels. The Air Force had 9,500 personnel. Equipment included 84 combat capable aircraft, including 17 fighters and 36 fighter ground attack aircraft, in addition to 5 attack helicopters, of which 3 were nonoperational.

Paramilitary forces were estimated at 82,000 personnel and included 2,000 port security police, a coast guard, and a security and civil defense corps. Nigeria has observers and peacekeeping forces stationed in Burundi, Côte d'Ivoire, the DROC, Eritrea/Ethiopia, Liberia, Sierra Leone, Sudan, and Western Sahara. In 2005, the defense budget totaled \$841 million.

¹⁸INTERNATIONAL COOPERATION

Nigeria was admitted to the United Nations on 7 October 1960, and since that time has become affiliated with ECA and several nonregional specialized agencies, such as the FAO, ILO, IAEA, the World Bank, UNESCO, UNHCR, UNIDO, and the WHO. The nation is also a member of the Commonwealth of Nations, the WTO, the ACP Group, the African Development Bank, G-15, G-24, G-77, the Organization of the Islamic Conference (OIC), the New Partnership for Africa's Development (NEPAD), the Community of Sahel and Saharan States (CENSAD), and the African Union. Nigeria joined OPEC in June 1971. In May 1975, Nigeria became a founding member of ECOWAS. Among other regional organizations of which Nigeria is a member are the Niger Basin Authority and the Lake Chad Basin Commission. The government is participating in efforts to establish a West African Monetary Zone (WAMZ) that would include The Gambia, Ghana, Guinea, Liberia, Nigeria, and Sierra Leone.

Nigeria is a member of the Nonaligned Movement. The government has supported UN missions and operations in Kosovo (est. 1999), Western Sahara (est. 1991), Ethiopia and Eritrea (est. 2000), Liberia (est. 2003), Sierra Leone (est. 1999), Burundi (est. 2004), Côte d'Ivoire (est. 2004), and the DROC (est. 2000).

In environmental cooperation, Nigeria is part of the Basel Convention, the Convention on Biological Diversity, CITES, the London Convention, the Kyoto Protocol, the Montréal Protocol, the Nuclear Test Ban Treaty, and the UN Conventions on the Law of the Sea, Climate Change and Desertification.

¹⁹ECONOMY

The Nigerian economy, with an enterprising population and a wealth of natural resources, offers tremendous potential for economic growth. However, poor economic policy, political instability, and an overreliance on oil exports has created severe structural problems in the economy. Crude oil accounted for over 95% of exports and over 65% of government revenue in 2004; Nigeria

is the world's eighth-largest exporter of oil. However, agriculture remains the basic economic activity for the majority of Nigerians, employing roughly 70% of the labor force and accounting for 36.3% of GDP in 2004. Crop yields have not kept pace with the average population growth of 2.5% (2001–05 average), and Nigeria must import most of its food.

When the oil boom of the 1970s came to an end in the early 1980s, Nigeria's failure to bring domestic and foreign expenditures in line with its lower income led to a rapid buildup of internal and external deficits. Nigeria deferred payments on its large foreign debt, adopted austerity measures, scaled back ambitious development plans, and introduced a foreign exchange auction system that devalued the naira. These policies had a positive effect and from 1986 to 1990 real GDP grew at a 5.4% average annual rate.

However, in 1992 real GDP grew at only 4.1%, while the large government deficits, 10% of GDP in 1992, continued to expand. A crippling blow to the economy came in mid-1994 when oil workers in the southeast, unhappy with the way the central government collected oil revenue without giving any back, went on strike. With daily output down 25% because of the strike, the government's lack of revenue forced it to stop servicing most of its \$28 billion external debt. In the meantime the budget deficit reached \$1 billion, over 12% of GDP.

In 1996, the World Bank reported that an estimated \$2 billion in oil revenues from the early 1990s was diverted in a secret government bank account. There were also reports that significant amounts of oil revenue were being lost due to fraudulent practices at the country's oil terminals. In response, the Nigerian government appointed two inspection firms to oversee the loading of crude oil tankers.

By 2004 external debt stood at \$30.55 billion. In 2005, Nigeria carved out a deal to have some 60% of the \$31 billion debt the country owed to the Paris Club forgiven; Nigeria pledged to repay about \$12 billion. High unemployment and declining productivity hamper growth. As of 2006, the pace of privatizing state-owned enterprises and balancing the budget was slow, but liberalization of the telecommunications sector was underway. The government has also committed itself to privatizing the country's four state-owned oil refineries, and to developing several small, independently owned refineries. The rate of HIV infection is on the rise, especially among children, as is income inequality.

Although national elections were due to be held in April 2007, when President Olusegun Obasanjo would be replaced by a new leader, economic reforms begun under him were projected to continue. Coupled with rising oil prices and production, real GDP growth was forecast to be strong, at 4.8% in 2005 and 4.5% in 2006, although growth was expected to fall back to 3.3% in 2007 as political uncertainty mounted over the election period. Inflation was expected to average 15.9% in 2005, 12% in 2006, and 13.5% in 2007.

²⁰INCOME

The US Central Intelligence Agency (CIA) reports that in 2005 Nigeria's gross domestic product (GDP) was estimated at \$132.1 billion. The CIA defines GDP as the value of all final goods and services produced within a nation in a given year and computed on the basis of purchasing power parity (PPP) rather than value as measured on the basis of the rate of exchange based on current

dollars. The per capita GDP was estimated at \$1,000. The annual growth rate of GDP was estimated at 5.2%. The average inflation rate in 2005 was 13.5%. It was estimated that agriculture accounted for 26.8% of GDP, industry 48.8%, and services 24.4%.

According to the World Bank, in 2003 remittances from citizens working abroad totaled \$1.677 billion or about \$12 per capita and accounted for approximately 2.9% of GDP. Foreign aid receipts amounted to \$318 million or about \$2 per capita and accounted for approximately 0.6% of the gross national income (GNI).

The World Bank reports that in 2003 household consumption in Nigeria totaled \$26.24 billion or about \$193 per capita based on a GDP of \$57.6 billion, measured in current dollars rather than PPP. Household consumption includes expenditures of individuals, households, and nongovernmental organizations on goods and services, excluding purchases of dwellings. It was estimated that for the period 1990 to 2003 household consumption grew at an average annual rate of 3.7%. In 2001 it was estimated that approximately 51% of household consumption was spent on food, 31% on fuel, 2% on health care, and 8% on education. It was estimated that in 2000 about 60% of the population had incomes below the poverty line.

²¹LABOR

The total labor force in Nigeria was estimated at about 57.21 million in 2005. Of those gainfully employed in 1999 (the latest year for which data was available), an estimated 70% were in agriculture, with about 10% in industry, and 20% in services. The estimated unemployment rate in 2005 was estimated at 2.9%.

The four labor federations were merged in 1978 into the Nigerian Labour Congress (NLC), which was strengthened by legislation establishing a compulsory dues checkoff system. Unions were strengthened by government decrees and a new constitution in 1999. Freedom of association and the right to strike were restored. The NLC is the only legal trade union organization (outside the petroleum industry) and claimed a membership of about four million in 2001. About 10% of the workforce was unionized in 2002.

In 2002, the minimum wage stood at approximately \$75 per month for federal workers and between \$55 and \$65 per month for state employees. Formal sector private employers follow the public sector standard. These wages are sufficient to provide a family with a decent standard of living. The workweek is set at 40 hours, but there is no law prohibiting excessive compulsory overtime. Children as young as 13 may work with special restrictions. In reality, as a result of crumbling public schools and dire economic conditions, many children of all ages work. The law stipulates minimum occupational health and safety standards, but such standards are not effectively enforced.

²²AGRICULTURE

In terms of employment, agriculture is an important sector of Nigeria's economy, engaging about one-third of the labor force. Agricultural holdings are generally small and scattered; farming is often of the subsistence variety, characterized by simple tools and shifting cultivation. These small farms produce about 80% of the total food. About 33.4 million hectares (82.5 million acres), or 36% of Nigeria's land area, are under cultivation. Nigeria's diverse climate, from the tropical areas of the coast to the arid zone

of the north, make it possible to produce virtually all agricultural products that can be grown in the tropical and semitropical areas of the world. The economic benefits of large-scale agriculture are recognized, and the government favors the formation of cooperative societies and settlements to encourage industrial agriculture. Large-scale agriculture, however, is not common. Despite an abundant water supply, a favorable climate, and wide areas of arable land, productivity is restricted, owing to low soil fertility in many areas and inefficient methods of cultivation. Agriculture contributed 26% to GDP in 2003.

The agricultural products of Nigeria can be divided into two main groups: food crops, produced for home consumption, and export products. Prior to the civil war, the country was self-sufficient in food, but imports of food increased substantially after 1973. Bread, made primarily from US wheat, replaced domestic crops as the cheapest staple food for much of the urban population. The most important food crops are yams and manioc (cassava) in the south and sorghum (Guinea corn) and millet in the north. In 2004, production of yams was 26.6 million tons (67% of world production); manioc, 38.1 million tons (highest in the world and 19% of global production); cocoyams (taro), 4 million tons; and sweet potatoes, 2,516,000 tons. The 2004 production estimates for major crops were as follows (in thousands of tons): sorghum, 8,028; millet, 6,282; corn, 4,779; rice, 3,542; peanuts, 2,937; palm oil, 920; sugarcane, 776; palm kernel, 618; soybeans, 465; and cotton lint, 140. Many fruits and vegetables are also grown by Nigerian farmers.

Although cocoa is the leading non-oil foreign exchange earner, growth in the sector has been slow since the abolition of the Nigerian Cocoa Board. The dominance of smallholders in the cocoa sector and the lack of farm labor due to urbanization holds back production. Nigeria produced 366,000 tons of cocoa in 2004, fifth in the world. Rubber is the second-largest non-oil foreign exchange earner. Despite favorable prices, production has fallen from 155,000 tons in 1991 to 142,000 tons in 2004. Low yield, aging trees, and lack of proper equipment have inhibited production.

Agricultural exports (including manufactured food and agricultural products) decreased in quantity after 1970, partly because of the discouraging effect of low world prices. In 1979, the importing of many foods was banned, including fresh milk, vegetables, roots and tubers, fruits, and poultry. The exporting of milk, sugar, flour, and hides and skins was also banned. During 1985–87, imports of wheat, corn, rice, and vegetable oil were banned as declining income from oil encouraged greater attention to the agricultural sector. In 1986, government marketing boards were closed down, and a free market in all agricultural products was established. In 2004, agricultural exports totaled \$486.7 million, while agricultural imports exceeded \$2.2 billion.

²³ANIMAL HUSBANDRY

Livestock production accounts for about 6% of GDP. There were an estimated 15.2 million head of cattle in Nigeria in 2005, over 90% of them in the north, owned mostly by nomadic Fulani. The prevalence of the tsetse fly in other areas restricts the majority of cattle to the fly-free dry savanna areas. The cattle owned by the Fulani and Hausa consist mainly of zebu breeds; cattle in the south are mainly Shorthorns. There were also an estimated 28 million

goats, 23 million sheep, 6.7 million pigs, 1 million asses, 206,000 horses, and 140 million chickens.

Improvements in stock, slaughterhouse, cold storage, and transport facilities have made parts of Nigeria almost self-sufficient in meat production, but many Nigerians outside the north suffer protein deficiency in their diet. In 2005, 1.07 million tons of meat and 432,000 tons of cow's milk were produced. The Livestock and Meat Authority controls operations in transport and slaughtering in the north.

²⁴FISHING

Fish is an important dietary element and one of the few sources of animal protein available to many Nigerians. Fishing is carried on in Nigeria's many rivers, creeks, and lagoons, and in Lake Chad; trawlers operate along the coast. The total fishing catch was 505,839 tons in 2003 (40% from inland waters), not enough to meet national requirements.

Both federal and state governments are encouraging the development of local fisheries, inland and at sea, by sponsoring research, stocking reservoirs, and offering training in improved fish culture and fishing gear. Fish ponds have been established in the southern part of the country. The fishing industry output has yet to regain its 538,000-ton high of 1983.

²⁵FORESTRY

About 14.8% of Nigeria, or roughly 13,517,000 hectares (33,400,000 acres) is classified as forest or woodland. High forest reserves occur mostly in Ogun, Ondo, and Oyo states; savanna forest reserves, chiefly in the northern states, are limited in value, yielding only firewood and local building materials. In 2004, 70.3 million cu m (2.5 billion cu ft) of roundwood were produced, 85% for fuel. That year, Nigeria's consumption of fuel wood and charcoal was third highest in Africa. Exports of timber and finished wood products were banned in 1976 in order to preserve domestic supplies. The ban was subsequently lifted and the forestry sector recorded gains. However, the country suffers from desertification, anemic reforestation efforts, and high levels of domestic wood consumption. The average annual deforestation rate was 2.6% during 1990–2000. In 2004, forestry imports totaled \$123 million, while forest product exports only amounted to \$18.5 million.

²⁶MINING

The oil sector was the cornerstone of the Nigerian economy. Nigeria in 2003 was Africa's largest oil producer, with petroleum and petroleum products accounting for 89.2% of exports in 2003. Other leading industries included cement and other construction materials, chemicals, fertilizer, ceramics, and steel.

Nigeria produced 4,800 metric tons (gross weight) of cassiterite tin concentrate in 2003, up from 3,600 metric tons in 2002. A smelter at Jos produced refined tin for export. In 2003, production of columbium and tantalum concentrates (gross weight) totaled 700 metric tons, up from 500 metric tons in 2002. Nigeria had plentiful supplies of limestone, and production totaled 2.2 million tons in 2003. In addition, Nigeria produced barite, clays, feldspar, gold, granite, kaolin, lead, marble, shale, and topaz. Gypsum output declined from 300,0008 metric tons in 2002 to 100,000 metric tons in 2003. Nitrogen production was halted in 1999, while no iron ore was produced in 1999 or 2003, even though extensive

iron deposits included reserves of 2,500 million tons with an average content of 37%.

To attract local and foreign investment in the development of the nonfuel minerals sector and to broaden the country's industrial base, the Mining and Minerals Decree No. 34, enacted in 1999, provided for three-year tax holidays, exemption from customs duties for mining equipment, convertibility of foreign currency, and free transferability of funds. It also reaffirmed that all mineral rights were to be held by the federal government, although the national legislature was debating reallocation of mineral rights to the states. However, the country's reputation for civil strife, corruption, environmental degradation, fraud, poor infrastructure, and political uncertainty continued to temper international investors' interest in most projects. The adoption of Islamic Shariah law in many of the northern states added uncertainty to internal mineral projects in northern Nigeria. Mineral resource companies also had to cope with expectations that the companies should provide extensive physical and social infrastructure.

²⁷ENERGY AND POWER

Nigeria, as of April 2005, is reported to be the eleventh-largest producer of oil in the world and the largest oil producer in Africa. It is a major oil supplier to the United States and Western Europe. Nigeria is also a member of the Organization of Petroleum Exporting Countries (OPEC).

Nigeria, as of 1 January 2005, has estimated proven oil reserves of 35.5 billion barrels, according to the Oil and Gas Journal. In 2004, the country produced an estimated 2.5 million barrels of oil per day, of which crude oil accounted for 2.3 million barrels per day. In that same year, net exports and domestic consumption of oil were estimated at 2.2 million barrels per day and 321,000 barrels per day, respectively. According to the Oil and Gas Journal, crude oil refining capacity was estimated at 438,750 barrels per day, as of 1 January 2005. As a member of OPEC, Nigeria is subject to a crude oil production quota. As of August 2004, that quota was set at 2.6 million barrels per day.

Nigeria's proven reserves of natural gas makes the country one of the world's top 10 countries so endowed, and the largest in Africa. According to the Oil and Gas Journal, Nigeria's natural gas reserves were estimated at 176 trillion cu ft as of 1 January 2005. Although the Nigerian government plans to raise its earnings from natural gas exports to 50% of the country's revenues from oil by 2010, about 75% of the natural gas currently produced is flared-off due to a lack of infrastructure, according to a November 2004 estimate by the World Bank. In 2002, Nigeria produced an estimated 501 billion cu ft of natural gas, with domestic demand for that year at 225 billion cu ft and exports estimated at 225 billion cu ft.

Nigeria also has coal deposits. In 2002, recoverable coal reserves were estimated at 209 million short tons, with domestic consumption and production each estimated at 0.07 million short tons.

Nigeria's electric generating capacity is heavily dedicated to conventional thermal sources. In 2002, electric power generating capacity stood at 5.888 million kW, of which conventional thermal sources accounted for 67% of capacity, while hydroelectric dedicated capacity accounted for the rest. Electric power output in 2002 came to 14.743 billion kWh, with conventional thermal fueled output accounting for 52.4% of the power produced, and hydropower accounting for the remainder. However, power out-

ages in Nigeria are frequent and operations are well under the nation's estimated capacity. Also, consumers are billed for services rendered, which in part explains the country's widespread power theft, vandalism, and problems involving payments. In addition, only about 40% of the population has access to electricity, most of whom reside in urban areas. In January 2004, Nigeria began a rural electrification program that would connect 1,500 communities to the nation's power grid by 2007.

²⁸INDUSTRY

Industry accounted for 30.5% of GDP in 2004, mostly in the oil sector, and experienced 1.8% growth that year. Due to the high costs of production that result from inadequate infrastructure, Nigeria's manufacturing capacity utilization remains low. An estimated 10% of the labor force is employed in the industrial sector.

Nigeria is the eleventh-largest producer of oil in the world, and first in Africa. The oil sector supplies 95% of foreign exchange earnings and some 90% of total exports. Nigeria had proven oil reserves of 35.5 billion barrels in 2005, and planned to expand its proven reserves to 40 billion barrels by 2010. Nigeria's crude oil refining capacity was 438,750 barrels per day in 2005. There are four state-owned refineries in Nigeria, and hydrocarbon production is centered around Eleme, Warri, and Kaduna. Sabotage, fires, extended maintenance, and management problems plague the oil industry, however. There has been political unrest over the issue of the equitable sharing of Nigeria's oil profits with the population. Nigeria had an estimated 176 trillion cu ft of natural gas reserves in 2005, and the natural gas industry is seen to have great potential.

In October 2002, the International Court of Justice ruled in favor of Cameroon in its border dispute with Nigeria over the oilrich Bakassi peninsula.

The textile industry is still in early stages of development. Between 60% and 70% of all raw materials used in textile production come from local sources. Foreign investment in the textile industry is led by Chinese and Indian investors. Other areas of expansion include cement production, tire production, and furniture assembly. The Delta Steel Plant at Aladja, built by a German-Austrian consortium, began production in 1982 and supplied three steel rolling mills at Oshogbo, Katsina, and Jos. The steel complex at Abeokuta began producing in 1983 and was renovated in 1995. As of 1999, most of these steel mills were inoperative, and the ones that did work had very small production rates.

Other important industries include sawmills, cigarette factories, breweries, sugar refining, rubber, paper, soap and detergent factories, footwear factories, pharmaceutical plants, tire factories, paint factories, and assembly plants for radios, record players, and television sets. Nigeria has five state-owned motor-vehicle assembly plants for Volkswagen, Peugeot, and Mercedes products, which by 2006 were put on the path toward privatization.

²⁹SCIENCE AND TECHNOLOGY

Learned societies include ones for ecology, engineering, entomology, fisheries, forestry, genetics, geography, medicine, microbiology, nutrition, and veterinary medicine. The Federal Ministry of Science and Technology has 25 attached research institutes that focus on cereals, cocoa, lake ecology, horticulture, forestry, livestock, root crops, veterinary medicine, oceanography and ma-

rine sciences, oil palms, rubber, and tropical agriculture, among other areas. The Geological Survey of Nigeria, founded in 1919, is concerned with geological mapping, mineral exploration, geophysical and geochemical surveys, and consultation on geological problems.

The National Museum branch in Jos, founded in 1989, has zoological and botanical gardens and a transport museum. Obafemi Awolowo University in Ile-Ife has a natural history museum founded in 1948. Nigeria has 60 universities and colleges offering courses in basic and applied science. Science and engineering students account for about 40% of college and university enrollments.

The Nigerian Academy of Science, founded in 1977, promotes and coordinates scientific and technological activities, trains scientists, advises the government on scientific matters, and organizes symposia and lectures.

³⁰DOMESTIC TRADE

The distribution of consumer goods is effected largely through a complex network of intermediary traders, who extend the area of distribution and often break down products into very small units for delivery to the ultimate consumer. A few trading companies, especially those with European equity and management, carry full product lines. Village markets are universal but tend to be more highly organized in the densely populated areas of the south. The great market centers such as Ibadan and Kano are attended by many thousands daily. Domestic commerce is limited by poor infrastructure, widespread fraud and corruption, and shortages of fuel that are exacerbated by illegal smuggling of gasoline across Nigeria's borders. The economy is still primarily cash based. Advertising has increased markedly since independence. Newspapers, magazines, radio, television, billboards, and movies are all utilized.

Businesses and government offices are generally open from 8:00 AM to 4:00 PM, Monday through Friday. In the Muslim north, establishments close at 1:00 PM on Friday so that Muslim workers can attend Jumat services. Supermarkets and stores are open from 8:30 AM to 5 PM, Monday through Friday, and from 7:30 AM to 1 PM on Saturdays. A large number of smaller shops and restaurants are often open from sunrise to near midnight.

³¹FOREIGN TRADE

Nigeria's exports have been on a dramatic upswing. Between 1998 and 1999, they grew more than three-fold, and by 2000 nearly doubled again. Exports in 2006 were 90% dominated by crude oil. Liquefied natural gas accounted for 8.1% of exports in 2004. Cocoa is the largest agricultural export. Leading imports are machinery, chemicals, transportation equipment, manufactured goods, and food.

In 2004, Nigeria's leading markets were: the United States (49.9% of all exports); India (10.2%); Spain (7.5%); and Brazil (6.9%). Leading suppliers were the United States (8.9% of all imports); China (8.5%); the United Kingdom (8.2%); and the Netherlands (6.2%).

³²BALANCE OF PAYMENTS

Exports are dominated by oil, and with oil prices forecast to remain relatively high against a background of rising production from 2005–10, substantial trade surpluses were predicted. The trade surplus was estimated at \$18.2 billion in 2004. Over the 2001–05 period, the current-account balance averaged 0.6% of GDP. In 2004, the current-account surplus was estimated at \$5.228 billion.

³³BANKING AND SECURITIES

In 1892, Nigeria's first bank, the African Banking Corp., was established, patterned along British lines. Before World War II, two large British banks, the Bank of British West Africa and Barclays

Principal Trading Partners - Nigeria (2001) (In millions of US dollars) Country **Exports Imports Balance** 17,796.5 7,958.2 9,838.3 World **United States** 7,320.9 822.8 6,498.1 2.083.3 315.7 1.767.6 India Spain 1,175.6 108.3 1,067.3 France-Monaco 1,142.3 371.7 770.6 Brazil 1,051.3 174.6 876.7 Italy-San Marino-Holy See 854.0 200.8 653.2 Indonesia 537.2 107.8 429.4 Portugal 461.4 461.4 Netherlands 364.8 391.7 -26.9 Canada 357.3 38.6 318.7 (...) data not available or not significant.

 ${\tt SOURCE} : 2003 \ International \ Trade \ Statistics \ Yearbook, \ New York: United Nations, 2004.$

(In millions of US dollars)		
Current Account		506.0
Balance on goods	4,288.0	
Imports	-8,588.0	
Exports	12,876.0	
Balance on services	-2,496.0	
Balance on income	-2,578.0	
Current transfers	1,292.0	
Capital Account		-48.0
Financial Account		-4,002.0
Direct investment abroad		
Direct investment in Nigeria	1,005.0	
Portfolio investment assets	50.0	
Portfolio investment liabilities	-39.0	
Financial derivatives		
Other investment assets	-3,319.0	
Other investment liabilities	-1,699.0	
Net Errors and Omissions		7.0
Reserves and Related Items		3,538.0
() data not available or not significa	nt.	

Bank, virtually monopolized Nigerian banking. After 1945, a number of African-owned banks entered the field; between 1946 and 1952, however, more than 20 such banks failed. The bank of issue became the Central Bank of Nigeria (CBN) in 1958. It regulated most commercial banking operations in Nigeria, but the federal Ministry of Finance retained control of most international activities of the financial sector. The Nigerian Industrial Development Bank (NIDB) was established in 1964 to provides long- and medium-term financing to concerns in the industrial nonpetroleum, mining, and tourist sectors.

The 1969 Banking Decree required that all banking institutions be incorporated in Nigeria, and a 1976 law gave the government 60% ownership of all foreign banks. The Banking Decree also established minimum capital requirements for licensed banks, based on the total deposits. Important additional sources of credit were provided by thrift and loan societies and by the branches of the National Development Corporation. The National Bank for Commerce and Industry helped finance smaller enterprises. Merchant banking expanded rapidly from 1973 onward, when the Union Dominican Trust Company began operations.

With the adoption of the Structural Adjustment Program (SAP) in 1986, the licensing of new banks was liberalized. In July 1990 the state banks were privatized. Beginning in 1990 the country allowed the establishment of foreign banks, but 60% of the foreign banks that were established in Nigeria had to be held by Nigerian interests. In the same year the government began a program to establish 500 community banks. From 1985 to 1993, the number of banks rose from 40 to 120, but declined to 89 in 1998.

While there are over 100 banks in Nigeria, the main banks in 2002 included the Afribank, Universal Trust Bank, FSB International Bank, Diamond Bank Limited, United Bank for Africa (with Banque Nationale de Paris and Bankers Trust shareholdings), Union Bank of Nigeria, and First Bank of Nigeria (partly owned by Standard Chartered), Nigeria International Bank Limited. All but the last bank on the list were charged in 1996 with import duty and excise collection. Twenty-seven ailing banks were liquidated by the government in 1997, while others merged. The International Monetary Fund reports that in 2001, currency and demand deposits—an aggregate commonly known as M1—were equal to \$7.3 billion. In that same year, M2-an aggregate equal to M1 plus savings deposits, small time deposits, and money market mutual funds—was \$11.8 billion. The money market rate, the rate at which financial institutions lend to one another in the short term, was 20.5%.

The Nigerian (formerly Lagos) Stock Exchange (NSE) began operations on 1 July 1961, following passage of the Lagos Stock Exchange Act; the government promulgated regulations for the exchange and provided that all dealings in stock be carried out only by members of the exchange. The Securities and Exchange Commission (SEC) fixed prices of all new securities, and regulated the prices of those already being traded. Transactions of 50,000 shares or more were subject to SEC approval. The government encouraged public issues of shares by Nigerian companies in an effort to mobilize local capital for the country's development. The exchange, in Lagos, with branches in Kaduna and Port Harcourt, dealt in government stocks and in shares of public companies registered in Nigeria. After the provision of new investment incen-

tives under the Nigerian Enterprises Promotion Decree of April 1974, activity on the stock exchange increased.

In a bid to encourage foreign interest in the NSE, a computerized central securities clearing system (CSCS) was installed on 14 April 1997, although it got off to a quiet start. The custodian bank for the system was Nigeria International Bank/Citibank. The benefit of the system was that trades would be settled within one week and eventually within two days, compared with the long delays hitherto experienced in effecting share transfers after purchases and sales. On 21 April 1997, a CBN directive lifted the restrictions on equity ownership of individual and corporate investors in Nigerian banks. Under this legislation, it was possible for an individual or another corporation to own up to a 100% share in a bank. Prior to the directive, the maximum shareholding for an individual was just 10%, while for companies it was 30%.

Market capitalization of the Nigerian Stock Exchange (NSE) was \$14.464 billion in 2004, with 207 companies listed. The NSE All Share Index was up 18.5% in 2004 to 23,844.5.

³⁴INSURANCE

The Nigerian Reinsurance Corp. requires foreign insurance companies to reinsure 20% through the corporation. In 1976, the government took a 60% interest in foreign-owned insurance companies. The only compulsory insurance is that for motor vehicles. Laws of 1976 and 1977 regulate insurance firms, particularly those in the life insurance field, and provide for their registration, investigation, and minimum capitalization. The regulatory body is the Director of Insurance, under the Federal Ministry of Trade (Insurance Division). In 2003, the value of all direct insurance premiums written totaled \$422 million, of which nonlife premiums accounted for \$345 million. In 2002, Nigeria's top nonlife insurer was Nicon, with gross written nonlife premiums of \$91.6 million, while the nation's leading life insurer that same year was Aiico, with gross written life insurance premiums of \$15.6 million.

³⁵PUBLIC FINANCE

The federal government is responsible for collecting taxes on income, profits, and property, as well as import and export taxes and excise duties. It also runs the national transportation system. The petroleum sector provides over 83% of budgetary revenues. A large share of these revenues is redistributed to state governments. The budget is consistently in deficit. In 1998, debt financing amounted to \$4.4 billion, but the 1999 budget provided for only \$1.7 billion. Public investment flourished during the oil boom years of the 1970s. When the oil market prices collapsed in the 1980s however, the Nigerian government maintained its high level of spending, thus acquiring substantial foreign debt. Although privatization efforts began in 1986, increased government spending outside the official budget since 1990 has damaged public finance reform. As a result, the federal deficit increased from 2.8% of GDP in 1990 to 9% in 1998. Through privatization, the government sold all stateowned banks, fuel distribution companies, and cement plants in 2000. Nigeria sought to sell the troubled Nigerian Airways before it ceased operations as of 2006. The state telephone company NI-TEL, launched a mobile phone network in 2001; the government also hoped to privatize it. Nigeria's official foreign debt is about

\$32 billion, about three-fourths of which is owed to Paris Club countries

The US Central Intelligence Agency (CIA) estimated that in 2005 Nigeria's central government took in revenues of approximately \$12.8 billion and had expenditures of \$13.5 billion. Revenues minus expenditures totaled approximately -\$680 million. Public debt in 2005 amounted to 11.2% of GDP. Total external debt was \$37.49 billion.

³⁶TAXATION

By far the most important direct tax is the petroleum profits tax. The rate on taxable profits of petroleum companies since 1975 has been 85%, but a guaranteed profit of \$2.30 per barrel was established in 1986.

With the restoration of democracy, most state and local governments have found it necessary to introduce their own local levies in the face of dwindling revenues from the Federation Account to the State and Local Governments.

Nigeria had a standard corporate tax rate of 30%, as of 2005, plus a 2% education tax. A reduced rate of 20% is available for companies engaged in manufacturing, agricultural production or mining solid minerals, and for wholly export-oriented enterprises. There was also a capital gains tax of 10% on the disposal of assets inside or outside of Nigeria, although as of 1 January 1998 capital gains from the sale of stocks and share is exempt. There is a withholding tax of 10% on dividends, interest income, rental income and royalties. There is also a tax on companies engaged in upstream (exploration and production) activities in the petroleum sector.

Under the Personal Income Tax Act, both Nigerian and foreign residents in Nigeria are subject to a progressive tax on their worldwide income, with a top rate of 30%. Property taxes are assessed by state governments.

In 1993, the Value-added Tax Decree (VAT Act) abolished the 1986 Sales Tax Decree of 1986, establishing a VAT with a standard rate of 5% (as of 2005) chargeable on most goods and services. Exempted goods include medical and pharmaceutical products, basic foodstuffs, books and educational materials, baby products, locally manufactured fertilizers, all exports, plants and machinery used in export processing zones (EPZs). Of the proceeds collected, 50% goes to state government, 35% to local governments, and 15% to the administrative costs of the tax. States are also authorized to impose a tax on goods and services rendered in the state. Excise duties on beer, tobacco, textiles, and other goods are also levied.

³⁷CUSTOMS AND DUTIES

The federal government levies customs duties on most imports, but these duties were substantially reduced in 1986 and in 1995. The import duty varies from 5–60%, averaging 12%. All imports are also subject to a 7% port surcharge and a 5% value-added tax (VAT). The paperwork necessary for exporting and importing is lengthy. The taxation system has been widely avoided and valuations are arbitrary.

Prohibited exports include raw hides and skins, timber and building materials, raw palm kernels, and unprocessed rubber (to protect building and processing industries). Most goods produced in Nigeria may be freely exported. Prohibited imports include live chicks, flour, vegetable oils, gypsum, mosquito repellent coils, plastic domestic articles, used tires, and weapons.

³⁸FOREIGN INVESTMENT

Nigeria is West Africa's most populous country, and one of the most developed. Investment in the petroleum industry was carried out on a very large scale in the 1970s, including funds devoted to production, refining, and petrochemicals. The petroleum industry was largely nationalized during that period. Upstream operations are dominated by the Shell Petroleum Development Company of Nigeria. The company has been involved in conflict with local groups, particularly the Movement for the Survival of the Ogoni People (MOPOS), which accused Shell of causing lifethreatening environmental damage, while the company contends that the damage was caused by interference with its operations. Downstream, two consortiums with foreign participation have controlled about 30% of the market: TotalFinaElf Nigeria Plc and Unipetrol/Agip. However, in 2005, Majestic Oil (Sierra Leone) acquired Unipetrol's 24.22% share in the West Africa Oil Refinery when the company failed to invest in the rehabilitation of the facility.

In December 1989, a new Nigerian Enterprises Decree permitted 100% foreign ownership in any new venture except those in banking, oil, insurance, and mining. The government uses an open tender system for awarding government contracts. However, a patronage system exerts powerful influence over the awarding of such contracts. Government scandals, political instability, and endemic corruption (Nigeria is regularly ranked among the most corrupt countries in the world, often at the top of the list) have inhibited foreign investment. Corporate profits, except for those of oil companies, are taxed at 30%.

In 1992, the Nigerian Free Zone Act was passed establishing the Nigerian Export Processing Zone Authority (NEPZA). Free trade zones (FTZ), so renamed in 2001, are expanses of land with improved ports and/or transportation, warehousing facilities, uninterrupted electricity and water supplies, advanced telecommunications services and other amenities to accommodate business operations. Under the free trade zone system, as long as end products are exported (although 25% can be sold in the domestic market), enterprises are exempt from customs duties, local taxes, and foreign exchange restrictions, and qualify for incentives—tax holidays, rent-free land, no strikes or lockouts, no quotas in EU and US markets, and, under the 2000 African Growth and Opportunity Act (AGOA), preferential tariffs in the US market until 2008. When fully developed, free zones are to encompass industrial production, offshore banking, insurance and reinsurance, international stock, commodities, and mercantile exchanges, agro-allied industry, mineral processing, and international tourist facilities.

In 1995, the military government decreed the establishment of the Nigerian Investment Promotion Commission (NIPC) as well as the liberalization of the foreign exchange market. These, with amendments, remain the bases of Nigeria's policy of encouraging foreign investment. Foreign direct investment (FDI) inflow was reported at \$1.5 billion in 1997, and about \$1 billion in both 1998 and 1999. In late 2002, the Nigerian government announced that since the return to an elected government in May 1999, N56.94 billion in FDI had flowed into the country, from a total of 170 foreign companies.

In 2003, the stock of FDI was estimated at \$24 billion, which accounted for approximately 43% of GDP. Total FDI inflow was \$1.2 billion in 2003. Total FDI outflow was estimated at \$93 million in 2003, while total FDI outward stock was estimated at \$4.6 billion, accounting for 8.3% of GDP. Most FDI inflows continue to fund oil and gas exploration and production, liquefied natural gas projects, and related activities.

³⁹ECONOMIC DEVELOPMENT

The agriculture sector was the focus of intense development interest during the 1990s, with food self-sufficiency the goal. In 1990, agriculture was the subject of a separate three-year development plan involving public and private spending targets concentrating on the family farmer. The program included price stabilization plans and schemes to revitalize the palm oil, cocoa, and rubber subsectors. The Agricultural Development Projects continued through the decade, but implementation of goals was difficult. The country still imports most of its wheat from the United States.

An integrated petrochemical industry was also a priority. Using the output of the nation's refineries, Nigeria produced benzene, carbon black, and polypropylene. The development of liquid natural gas facilities was expected to lead to the production of methanol, fertilizer, and domestic gas. Nigeria's refineries operated at less than optimal rates throughout the 1990s and into the early- and mid-2000s.

In the manufacturing sector, the government was backing a policy of local sourcing whereby locally produced raw materials were converted into finished products. By 2003, manufacturing accounted for 4% of gross domestic product (GDP), down from 13% in 1982.

By the beginning of the 2000s, the government was more concerned about halting corruption and reigning in the state budget than economic development. Nevertheless, the Niger Delta Development Commission (NDDC) was created to coordinate economic and social development in the oil-producing region.

Nigeria's foreign debt stood at around \$30.55 billion in 2004, a large portion of which was interest and payment arrears. The Obasanjo administration in the early 2000s was supporting private-sector-led, market-oriented economic growth, and had begun economic reform programs. Privatization of state-owned enterprises continued. A Stand-By Arrangement with the International Monetary Fund (IMF) approved in 2000 lapsed in 2001 as the government's economic reform program went off track. By 2005, Nigeria had negotiated a deal for forgiveness of 60% of its debt with the Paris Club.

By 2006, the centerpiece of President Obasanjo's policy agenda was the National Economic Empowerment and Development Strategy (NEEDS), which aimed to diversify the economy away from its dependence upon oil. Corruption was an issue that still demanded a great deal of attention. Although the government has called for economic reform, progress in the mid-2000s was held back by strong vested interests opposed to change, especially to privatization and the restructuring of the public sector. With offshore oil production increasing, the need to renegotiate Nigeria's OPEC quota was a priority in 2006. President Obasanjo sought to maintain good relations with Western powers and to promote Nigeria as a leading international and regional power.

⁴⁰SOCIAL DEVELOPMENT

A 2004 law established a unified system of mandatory individual accounts for public employees. The system is not fully implemented in the private sector. The National Social Insurance Trust Fund holds contributions previously made and will transfer the funds into a private pension. Old age pensions are available after age 50, and are not payable abroad. Medical benefits are provided to insured employees of firms with 10 or more workers. Employers fund work injury insurance. There is limited social assistance and health care benefits provided to families.

Although sex discrimination is banned under the constitution, traditional practices still deprive women of many rights and the adoption of Shariah law by many northern states has more severely limited the rights and freedom of women. A Woman may not obtain a passport without her husband's permission. It is customary for all assets to be turned over to the parents after the death of a male, leaving the widow economically destitute. Segregation by gender occurs in some schools, health facilities, and, in some states, on public transportation. Purdah, the Islamic practice of completely segregating a woman from men other than those within her family, is practiced in some families, primarily in the north. In Shariah courts, women's testimony is given less weight than that of men. Female genital mutilation (FGM) is widespread throughout the country despite government opposition. Domestic violence is widespread, and wife beating is permissible under the penal code. According to a 2004 survey, more than 64% of women and 61% of men believed that a husband had justification for beating his wife under certain circumstances, including burning food.

As of 2006, Nigeria's human rights situation had improved, but serious abuses remained. Arbitrary arrest and detention were still used to silence the government's critics. Reports of torture and extrajudicial killings persisted, and prison conditions were considered to be life threatening. Overcrowding and poor sanitary conditions were compounded by limited food, water, and medicine for inmates. Sentences of stoning and amputation were still imposed.

⁴¹HEALTH

Nigeria's health care delivery system consists of a network of primary, secondary, and tertiary facilities. As of 2004, there were an estimated 27 physicians, 66 nurses, 2 dentists, 8 pharmacists, and 52 midwives per 100,000 people. The target areas for mass procurement of medical equipment are the teaching hospitals. The lack of proper facilities and inadequate remuneration of public sector health care workers have also spurred the development of a limited number of privately-owned hospitals which cater to those who can afford them. The country is in need of medical supplies and equipment. Some pharmaceuticals are manufactured in Nigeria. Approximately 57% of the population had access to safe drinking water and 63% had adequate sanitation. Total health care expenditure was estimated at 2.8% of GDP.

Despite the receding influence of such endemic diseases as yellow fever, health problems in Nigeria remain acute. Malaria and tuberculosis are the diseases of most frequent incidence, but serious outbreaks of cerebrospinal meningitis still occur in the north. Just under half of all deaths are thought to be among children,

who are especially vulnerable to malaria and account for 75% of registered malaria deaths. The prevalence of child malnutrition for children under age five was 46%. Goiter was present in 20% of all school-age children. Nigeria had the highest number of measles cases reported of all African nations, and. diarrheal diseases remain prevalent. Close to 15% of all Nigerian children did not live to their fifth birthday. Immunization rates for children up to one year old were as follows: tuberculosis, 53%; diphtheria, pertussis, and tetanus, 45%; polio, 45%; and measles, 69%. Only 1% of children were immunized for yellow fever.

Schistosomiasis, guinea worm (19,766 cases in 1995), trachoma, river blindness, and yaws are other diseases of high frequency. Progress has been made in the treatment of sleeping sickness (trypanosomiasis) and leprosy. The former has been nearly eliminated by the introduction of new drugs, while the introduction of sulfone therapy has nearly halted the incidence of new cases of leprosy in the eastern states. A program for the eradication of river blindness and malaria has been undertaken in cooperation with the World Health Organization.

The government is also working on the control of sexually transmitted diseases, including HIV/AIDS, through public education and behavior change. HIV/AIDS has reached epidemic levels in Nigeria. The HIV/AIDS prevalence was 5.40 per 100 adults in 2003. As of 2004, there were approximately 3,600,000 people living with HIV/AIDS in the country, the third-highest in the world. There were an estimated 310,000 deaths from AIDS in 2003.

Only 15% of married women used contraceptives. The fertility rate in 2000 was 5.3 children per woman surviving her child-bearing years. The life expectancy for the Nigerian was only 46.74 years in 2005. In that year the infant mortality rate was 98.80 per 1,000 live births. As of 2002, the crude birth rate and overall mortality rate were estimated at, respectively, 39.2 and 14.1 per 1,000 people.

⁴²HOUSING

Housing generally has not ranked high on the scale of priorities for social spending and state governments have tended to rely upon local authorities to meet the problem. Efforts at providing low-cost rural housing have been minimal, despite the creation of the Federal Mortgage Bank of Nigeria in 1977, and shantytowns and slums are common in urban areas. Overcrowding in urban housing is a serious problem. It has been estimated that about 85% of the urban population live in single rooms, often with eight to twelve persons per room. Living conditions are poor. The total number of housing units in 1992 was 25,661,000. In 1996, only about 27% of urban dwellers had access to piped water. Less than 10% of urban dwellers had an indoor toilet.

In 1979, at the establishment of a civilian government, about 37% of all housing units were cement or brick roofed with asbestos or corrugated iron; 34% were mud plastered with cement and roofed with corrugated iron. In the same year, 44% of urban dwellings were rented, 37% were owner occupied, 17% were rent free, and 2% were "quasi-rented" at below-average rates. Since then, the government has initiated a number of projects aimed at providing adequate housing at all income levels; but many of these were unsuccessful and because of the poor quality of workmanship in some of developments, many finished dwellings were soon left vacant.

⁴³EDUCATION

The 1979 constitution made primary education the responsibility of the states and local councils. State and federal authorities have concurrent powers over postprimary education. The first six years of primary education were made compulsory in 1976. These are followed by six years of general secondary studies or technical school studies. Primary education begins in the local language but introduces English in the third year. The academic year runs from October to July.

In 2001, about 8% of children between the ages of three and five were enrolled in some type of preschool program. Primary school enrollment in 2003 was estimated at about 67% of age-eligible students; 74% for boys and 60% for girls. The same year, secondary school enrollment was about 29% of age-eligible students; 32% for boys and 26% for girls. It is estimated that about 82.3% of all students complete their primary education. The student-to-teacher ratio for primary school was at about 42:1 in 2003; the ratio for secondary school was about 35:1. In 2003, private schools accounted for about 7% of primary school enrollment and 20.7% of secondary enrollment.

The advancement in education in the southern states, compared with the relative lag in the northern states, reflects the contribution of Christian missions to the Nigerian educational system. Teacher-training colleges are operated by missions or voluntary societies; their schools, however, are regulated and largely supported by the government. There are 13 polytechnic colleges and 4 colleges of technology. A major obstacle to the further advancement of education in Nigeria is the shortage of qualified teachers; large numbers of foreigners are employed, particularly by the universities. In 2003, about 8% of the tertiary age population were enrolled in some type of higher education program. The adult literacy rate for 2004 was estimated at about 66.8%, with 74.4% for men and 59.4% for women.

Public expenditure on education was estimated at less than 1% of GDP.

⁴⁴LIBRARIES AND MUSEUMS

The National Library of Nigeria was founded in Lagos in 1962 and has over one million volumes, including some 35,000 United Nations documents and the National Information and Documentation Center. In 2004 there were 18 state branches of the National Library. The National Archives are in Enugu State. State governments have libraries in their respective capitals and in all the local government headquarters. Almost all of the 20 universities have libraries. The largest public library in Kano holds over 300,000 volumes. The chief university library is that of the University of Ibadan, which contains 450,000 volumes. Other sizable university collections are at the University of Lagos (375,000 volumes), the University of Ife (401,000), and the University of Nigeria at Nsukka and Enugu (717,000). The High Court of Lagos State holds a collection of 600,000 volumes. There are dozens of other privately maintained collections throughout the country.

The National Museum in Lagos contains many specimens of Nigerian art, mostly pieces of statuary and carvings, remarkable for their variety and quality. It also has archaeological and ethnographic exhibits. Other museums represent more specialized interests: the museum at Ife opened in 1955 in response to halt the

looting of national art treasures, and contains world-renowned bronze and terra cotta heads; the decorative arts museum at Benin City has a collection of bronzes; and that at Oron has a valuable collection of ancestor carvings. The museum at Jos, opened in 1952 originally as the National Museum, is a center of research into the prehistoric culture of Nigeria. The Esie Museum, at Ilorin in Kwara State, has stone antiquities, and the National Museum at Kaduna has archaeological and ethnographic exhibits, including a "craft village." The Owo Museum, in Ondo State, displays arts, crafts, and ethnographic relics. There are also museums in Kano, Argungu, and Oshogbo. Lagos also houses the Centre for Black and African Art and Civilization.

⁴⁵MEDIA

Telephone and telegraph communications are the responsibility of the Federal Ministry of Communications through its parastatal NITEL. Trunk lines and UHF links connect all the major towns, and all of these have exchange units, including automatic exchanges at Lagos, Ibadan, Kaduna, Kano, Jos, and Port Harcourt. In 2003, there were an estimated seven mainline telephones for every 1,000 people. The same year, there were approximately 26 mobile phones in use for every 1,000 people. Postal services are provided by another parastatal—NIPOST. There are post offices in all 305 local-government headquarters and other major towns.

Radio broadcasting is the joint responsibility of the federal and state governments, operating under the Federal Radio Corp. of Nigeria, created in 1978; state radio stations broadcast in English and local languages. Television, introduced in 1959, now operates throughout the country under the direction of the Nigerian Television Authority, with stations in all state capitals and channels set aside for the state governments. Several states also run their own stations. In 2001, there were nine television stations and six radio stations that were privately owned. In 2003, there were an estimated 200 radios and 103 television sets for every 1,000 people. The same year, there were 7.1 personal computers for every 1,000 people and 6 of every 1,000 people had access to the Internet. There were 13 secure Internet servers in the country in 2004.

In 2002 there were 26 major daily newspapers in Nigeria, some of them published by the federal or state governments. Leading Nigerian daily newspapers (with their 2002 estimated circulations) are: Daily Times (national, 400,000), National Concord (Lagos, 200,000), Daily Champion (Lagos, 150,000), Nigerian Observer (national, 150,000), The Punch (national, 150,000), Nigerian Tribune (national, 109,000), New Democrat (Kaduna, 100,000), Nigerian Standard (Jos, 100,000), New Nigerian (national, 80,000), The Guardian (Lagos, 80,000).

The constitution provides for freedom of speech and of the press and the government generally respected these rights; however, there were problems in some areas, particularly in restrictions on antigovernment reports.

⁴⁶ORGANIZATIONS

Cooperatives are very important in Nigerian economic life. Many different societies are included in this category—consumers' societies, thrift and credit societies, and others—but the most important are the marketing societies, which play a significant role in handling export produce, and sometimes in the production of both food and cash crops. Examples include the African Ground-

nut Council and the Cocoa Producers' Alliance. However, the Structural Adjustment Program is gradually replacing cooperatives with farmers' societies and export societies. There are chambers of commerce in all 19 state capitals and Abuja, and a National Association of Chambers of Commerce, Industry, Mines, and Agriculture in Lagos and Abuja.

The Girl Guides, the Boy Scouts, YWCA organizations, Muslim societies, Jamat Aid groups, and other community, social, and service groups are active in all towns and villages. There are sports clubs in Lagos and all the state capitals and national chapters of sports associations. Other national youth organizations include the National Association of Nigerian Students, the Ahmadyya Youth Association of Nigeria, 4-H, and the Catholic Youth Organization of Nigeria. National women's organizations include the Nigeria Association of University Women and the National Center for Women in Development.

Literary and art associations meet regularly in Lagos, Kaduna, Enugu, and other major cities. Nigerian Academy of Sciences promotes public interest and education in the sciences. The Nigerian Medical Association promotes research and education on health issues and works to establish common policies and standards in healthcare. There are several other associations dedicated to research and education for specific fields of medicine and particular diseases and conditions.

The Constitutional Rights Project, founded in 1990, is a social action group. Volunteer service organizations, such as the Lions Clubs and Kiwanis International, are also present. International organizations with national chapters include Amnesty International, the Society of St. Vincent de Paul, Habitat for Humanity, Caritas, and the Red Cross.

⁴⁷TOURISM, TRAVEL, AND RECREATION

There are five-star hotels in Lagos, Abuja, and Kaduna, and firstclass hotels in all the state capitals. All of the cities have museums, which attract visitors to their historical artifacts. Many of the beaches are underdeveloped and lack accommodations and tourist facilities. Sports and social clubs offer facilities for swimming, sailing, tennis, squash, golf, and polo.

A passport valid for at least six months from visa purchase, return/onward ticket, and proof of sufficient funds are required for entry into Nigeria. Citizens of 106 countries including the United States and Canada also need visas. Travelers from infected areas are required to show a certificate of yellow fever vaccination. Precautions are recommended against malaria, meningitis, and typhoid.

There were 2,253,115 tourists who visited Nigeria in 2003, of whom 16.5% came from Europe. Receipts from tourism amounted to \$263 million in 2002.

In 2004, the US Department of State estimated the daily cost of staying in Abuja at \$266, and Lagos, \$315.

⁴⁸FAMOUS NIGERIANS

Famous Nigerians of the 19th century include 'Uthman dan Fodio (d.1817), who founded the Fulani empire at the beginning of the century, and Samuel Ajayi Crowther (1809–92), a Yoruba mis-

sionary of the Church of England who was consecrated first bishop of the Niger Territories in 1864.

The Palm Wine Drinkard and other stories by Amos Tutuola (1920–1997) exploit the rich resources of traditional Nigerian folk tales. Benedict Chuka Enwonwu (1921–1994), Nigeria's leading painter and sculptor, gained international fame, as has Wole Soyinka (b.1934), a prominent playwright who was awarded the 1986 Nobel Prize for Literature, the first African so honored. Novelists of note include Chinua Achebe (b.1930) and Cyprian Ekwensi (b.1921). Sports figures include Dick Tiger (1929–71), twice world middleweight champion and once light-heavyweight champion.

Herbert Macaulay (1864-1946) is regarded as the father of Nigerian nationalism. Among contemporary political figures, Dr. (Benjamin) Nnamdi Azikiwe (1904-96), long one of the leading West African nationalists and formerly premier of the Eastern Region, was a founder of the NCNC and first governor-general and president of independent Nigeria. Former chief rival of Azikiwe and founder of the Action Group, Chief Obafemi Awolowo (1909-87) resigned as premier of the Western Region to lead the opposition in the federal House of Assembly. The hereditary leader of the Hausa-Fulani ruling class in northern Nigeria and leader of the NPC until his assassination in January 1966 was Alhaji Sir Ahmadu Bello, sardauna of Sokoto (1909-66), who became prime minister of the Northern Region in 1954. The first prime minister was Alhaji Sir Abubakar Tafawa Balewa (1912-66), who also was assassinated in the 1966 coup. Chief Simeon Olaosebikan Adebo (1913-94), a leading Nigerian diplomat, has held several UN posts. Maj. Gen. Yakubu Gowon (b.1934) headed the Federal Military Government from July 1966 to July 1975, when he was deposed in a bloodless coup during his absence from Nigeria at an OAU meeting. Gowon is credited with formulating the postcivil war policy of reconciliation with the Ibos that resulted in the country's rapid recovery. Alhaji Shehu Shagari (b.1925) served in several high government posts before being elected president in 1979. Reelected in 1983, he was subsequently deposed in a military coup from which Maj. Gen. Muhammadu Buhari (b.1942) emerged as leader of the Supreme Military Council and head of state. Basketball player Hakeem Alajuwon (b.1963) was named one of the 50 Greatest Players in NBA History by the National Basketball Association in 1996–97.

⁴⁹DEPENDENCIES

Nigeria has no territories or colonies.

⁵⁰BIBLIOGRAPHY

Badru, Pade. *Imperialism and Ethnic Politics in Nigeria*, 1960–1996. Trenton, N.J.: Africa World Press, 1998.

Falola, Toyin. *Culture and Customs of Nigeria*. Westport, Conn.: Greenwood Press, 2001.

——. Development Planning and Decolonization in Nigeria. Gainesville, Fla.: University of Florida Press, 1996.

Forrest, Tom. *Politics and Economic Development in Nigeria*. 2nd ed. Boulder, Colo.: Westview Press, 1995.

Ihonvbere, Julius Omozuanvbo. *Nigeria: The Politics of Adjustment and Democracy.* New Brunswick, N.J.: Transaction Publishers, 1994.

Kastfelt, Niels. *Religion and Politics in Nigeria: A Study in Middle Belt Christianity*. New York: British Academic Press, 1994.

King, Mae C. *Basic Currents of Nigerian Foreign Policy*. Washington, D.C.: Howard University Press, 1996.

Oyewole, Anthony, and John Lucas. *Historical Dictionary of Nigeria*. 2nd ed. Lanham, Md.: Scarecrow Press, 2000.

Thompson, Joseph E. American Policy and African Famine: the Nigeria-Biafra War, 1966–1970. New York: Greenwood Press, 1990.

Umoren, Joseph A. *Democracy and Ethnic Diversity in Nigeria*. Lanham, Md.: University Press of America, 1996.

Uwazie, Ernest E. et al, eds. *Inter-Ethnic and Religious Conflict Resolution in Nigeria*. Lanham, Md.: Lexington Books, 1999.

Zeilig, Leo and David Seddon. *A Political and Economic Dictionary of Africa*. Philadelphia: Routledge/Taylor and Francis, 2005.





RWANDA

Republic of Rwanda Republika y'u Rwanda

CAPITAL: Kigali

FLAG: The national flag has three horizontal bands of sky blue (top, double width), yellow, and green, with a golden sun with 24 rays near the fly end of the blue band.

ANTHEM: Rwanda Rwacu (Our Rwanda).

MONETARY UNIT: The Rwanda franc (RFr) is a paper currency. There are coins of 1, 5, 10, 20, and 50 francs and notes of 100, 500, 1,000, and 5,000 francs. RFr1 = \$0.00164 (or \$1 = RFr610) as of 2005.

WEIGHTS AND MEASURES: The metric system is the legal standard.

HOLIDAYS: New Year's Day, 1 January; Democracy Day, 28 January; Labor Day, 1 May; Independence Day, 1 July; Peace and National Unity Day, 5 July; Assumption, 15 August; Anniversary of 1961 Referendum, 25 September; Armed Forces' Day, 26 October; All Saints' Day, 1 November; Christmas, 25 December. Movable religious holidays include Easter Monday, Ascension, and Pentecost Monday.

TIME: 2 PM = noon GMT.

¹LOCATION, SIZE, AND EXTENT

Rwanda, a landlocked country in east-central Africa, has an area of 26,338 sq km (10,170 sq mi), extending 248 km (154 mi) NE-SW and 166 km (103 mi) SE-NW. Comparatively, the area occupied by Rwanda is slightly smaller than the state of Maryland. It is bordered on the N by Uganda, on the E by Tanzania, on the S by Burundi, and on the W and NW by the Democratic Republic of the Congo (DROC—the former Zaire), with a total boundary length of 893 km (555 mi).

Rwanda's capital city, Kigali, is located near the center of the country.

²TOPOGRAPHY

Rwanda lies on the great East African plateau, with the divide between the water systems of the Nile and Congo rivers passing in a north–south direction through the western part of the country. To the west of the divide, the land drops sharply to Lake Kivu in the Great Rift Valley; to the east, the land falls gradually across the central plateau—its grassy highlands are the core areas of settlement of Rwanda's peoples—to the swamps and lakes on the country's eastern border. Almost all of Rwanda is at least 1,000 m (3,300 ft) above sea level; the central plateau is between 1,500 and 2,000 m (4,950–6,600 ft) high. In the northwest on the border with the DROC are the volcanic Virunga Mountains; the highest peak, Mt. Karisimbi (4,519 m/14,826 ft), is snowcapped. Lake Kivu, 1,460 m (4,790 ft) above sea level, drains into Lake Tanganyika through the sharply descending Ruzizi River. The Kagera River, which forms much of Rwanda's eastern border, flows into Lake Victoria.

³CLIMATE

The high altitude of Rwanda provides the country with a pleasant tropical highland climate, with a mean daily temperature range of less than 2°C (4°F). Temperatures vary considerably from region to region because of the variations in altitude. At Kigali, on the central plateau, the average temperature is 21°C (70°F). Rainfall is heaviest in the southwest and lightest in the east. A long rainy season lasts from February to May and a short one from November through December. At Gisovu, in the west, near Kibuye, annual rainfall averages 160 cm (63 in); at Gabiro, in the northeast, 78 cm (31 in); and at Butare, in the south, 115 cm (45 in).

⁴FLORA AND FAUNA

Most of Rwanda is a region of savanna grassland. There is little forest left; the country is one of the most eroded and deforested in all of tropical Africa. Remaining woodlands are small areas of tropical forests along the western border, north and south of Lake Kivu. The most common trees are eucalyptus—imported from the south in the 1890s—acacias, and oil palms.

Wildlife was abundant before the region became agricultural. There are still elephants, hippopotamuses, buffalo, cheetahs, lions, zebras, leopards, monkeys, gorillas, jackals, hyena, wild boar, antelope, flying lemurs, crocodiles, guinea hens, partridges, ducks, geese, quail, and snipe. Because the region is densely populated, these are becoming fewer, and some species are disappearing. As of 2002, there were at least 151 species of mammals, 200 species of birds, and over 2,200 species of plants throughout the country.

⁵ENVIRONMENT

The ability of the nation's agricultural sector to meet the demands of its large population are complicated by the overuse and infertility of the soil. Soil erosion and overgrazing are also serious problems. The remaining forested area is under intense pressure from uncontrolled cutting for fuel. During 1981–85, deforestation averaged 3,000 hectares (7,400 acres) per year. Between 1990 and

2000, the average rate of deforestation was 3.9% per year. In 2000, only about 12.4% of the total land area was forested. Malaria and sleeping sickness have spread because forest clearing and irrigation have increased the breeding areas for disease-carrying insects. Rwanda has about 5 cu km of renewable water resources with 94% of annual withdrawals used for farming and 2% used for industrial activity. About 92% of the nation's city dwellers and 69% of the rural population have access to improved water sources. The nation's cities produce about 0.1 million tons of solid waste per year.

In 2003, about 6.2% of the total land area was protected. In northeastern Rwanda the beautiful Kagera National Park is a game reserve sheltering many types of wildlife. Volcano National Park, which surrounds Mt. Karisimbi and was Africa's first wildlife park, is one of the last existing homes of the mountain gorilla. The national parks suffered from uncontrolled poaching and unauthorized cultivation until recent years. According to a 2006 report issued by the International Union for Conservation of Nature and Natural Resources (IUCN), the number of threatened species included 13 types of mammals, 9 species of birds, 8 species of amphibians, 4 species of invertebrates, and 3 species of plants.

Threatened species include the chimpanzee, African elephant, and black rhinoceros. Sixteen species of fish have become extinct.

⁶POPULATION

The population of Rwanda in 2005 was estimated by the United Nations (UN) at 8,722,000, which placed it at number 87 in population among the 193 nations of the world. In 2005, approximately 2% of the population was over 65 years of age, with another 44% of the population under 15 years of age. There were 94 males for every 100 females in the country. According to the UN, the annual population rate of change for 2005–2010 was expected to be 2.3%, a rate the government viewed as too high. Chief among the government's concerns is whether the economy can support the growing population. The projected population for the year 2025 was 12,906,000. The population density was 331 per sq km (858 per sq mi), making Rwanda the most densely populated country on the African continent.

The UN estimated that 17% of the population lived in urban areas in 2005, and that urban areas were growing at an annual rate of 9.30%. The capital city, Kigali, had a population of 656,000 in that year.

The prevalence of HIV/AIDS has had a significant impact on the population of Rwanda. The UN estimated that 9.1% of adults between the ages of 15–49 were living with HIV/AIDS in 2001. The AIDS epidemic causes higher death and infant mortality rates, and lowers life expectancy.

⁷MIGRATION

Before independence, many Rwandans, compelled by famine and underemployment, migrated to neighboring Zaire (now DROC), Uganda, and Tanzania. The Hutu and Tutsi political quarrels have caused numerous Tutsi to flee their homeland, many of them going to Burundi, where there were 245,600 refugees at the end of 1992. In the mid-1960s, nearly 400,000 Rwandans were listed as permanent residents of Uganda. Some 85,800 Rwandan refugees were in Uganda at the end of 1992.

With renewed violence in 1994, one half of Rwanda's 7.5 million population was forced to flee their homes. Of these displaced per-

sons, 2.4 million refugees fled to neighboring countries. In 1996, violence in Burundi forced 100,000 Rwandans to repatriate. After the civil war in the DROC in October of 1996, 720,000 of the 1.1 million Rwandan refugees were forced to repatriate. In 1996 and early 1997, Tanzania returned 480,000 Rwandan refugees from its western regions. Another 10,000 returned from Uganda. In addition, one million refugees who left Rwanda in the 1950s and 1960s have also returned since 1994. By the end of 1997, fewer than 100,000 Rwandans remained outside the country; some 30,000 of these in the DROC were expected to return. In 2004, 19,743 Rwandans were refugees in the DROC, 19,604 in Uganda, 5,921 in the Congo, and 5,767 in Zambia. In that same year, over 2,000 Rwandans applied for asylum in Europe, Canada, and surrounding African countries.

As of 2004, Rwanda hosted some 67,605 refugees and asylum seekers, mainly Congolese, Burundi, and Ugandans. As in 1999, more than 30,000 refugees from the DROC were situated in two camps, Kiziba in Kibuye Prefecture and Gihembe in Byumba Prefecture. There was also an urban group of refugees and asylum seekers in Kigali

In 2000, the net migration rate was 62.8 migrants per 1,000 population, a significant change from -58.4 per 1,000 in 1990. In 2005, the net migration rate was an estimated zero migrants per 1,000 population. Remittances in 2002 were \$7.2 million.

⁸ETHNIC GROUPS

The population of Rwanda is about 84% Hutu, a Bantu people who are traditionally farmers. The Tutsi, a pastoral people, constitute about 15% of the total population, but many have fled into neighboring territories for refuge, especially since civil strife began in 1959. The Tutsi migrated to Rwanda sometime before the 15th century. An enormous amount of tension exists between the Hutu and the Tutsi and frequently leads to violence. There are also some Batwa (Twa), a tribe of hunters related to the Pygmies of the DROC; the earliest known inhabitants of the region, they now constitute about 1% of the population of Rwanda. There are also small numbers of Asians and Europeans.

⁹LANGUAGES

The main language is Kinyarwanda, a member of the Bantu language family. The official languages are Kinyarwanda, French, and English. Kiswahili, a form of Swahili, is used in commercial centers.

¹⁰RELIGIONS

European missionaries, notably the White Fathers, introduced Christianity to Rwanda in the late 19th century. A 2001 study indicated that about 94% of the population were Christians: 50% Catholic and 44% Protestant. Muslims accounted for about 5% of the total population and about 2% professed no religion at all. A small number of people practice indigenous religions exclusively, but it is believed that many adherents of other faiths incorporate traditional elements into their own practice. These elements include belief in a supreme being, Imaana, and a number of lesser deities, who can be communicated with through the spirits of

ancestors. There are small groups of Baha'is, Hindus, and others. There are several foreign missionary groups.

The constitution allows for freedom of religion; however, some groups have reported restrictions and discrimination from some local government authorities. Certain Christian and Muslim holidays are celebrated as national holidays.

¹¹TRANSPORTATION

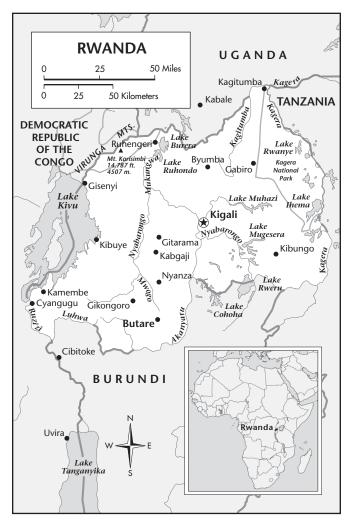
In 2002, an estimated 12,000 km (7,457 mi) of road, one of the most intensive systems in all of Africa, radiated through Rwanda, but only about 996 km (620 mi) were paved. Five principal roads connect Kigali to other Rwandan cities, and an asphalted road connects Butare and Cyangugu. Most roads become impassable during the rainy season, and there are few bridges. In 1995, there were 7,868 automobiles, and 2,048 commercial vehicles in use. Bus service connects Kigali to the 10 prefectures. The most important roads for landlocked Rwanda's external trade run from Kigali to Kibungo and from Kigali to Kakitumba, thence connecting by road and rail with Indian Ocean ports in Tanzania and Kenya. About 90% of foreign trade is via the Kakitumba route, which leads to the Kenyan ports via Uganda. Rwanda has no railroads. There is traffic on Lake Kivu to the DROC from Gisenyi, Kibuye, and Cyangugu, using native craft and shallow-draft barges.

There were an estimated nine airports in 2004, four of which had paved runways as of 2005. International airports are at Kigali-Kanombe and at Kamembe, served by Air Rwanda, Sabena, Air Zaïre, Aeroflot, Air Burundi, Kenya Airways, Air Tanzania, Ethiopian Airlines, and Air France. Direct flights from Europe are available from Brussels, Paris, and Athens. Internal air traffic is provided by Air Rwanda to six domestic airfields.

¹²HISTORY

Stone Age habitation, as far back as 35,000 years, has been reported in the region now called Rwanda. The first known inhabitants of the area were the Twa, a pygmoid group following hunting and gathering subsistence patterns. Later, between the 7th and 10th centuries AD, the Bantu-speaking Hutu people, who followed a settled, agricultural way of life, arrived, probably from the region of the Congo River basin. Between the 14th and 15th centuries, the Tutsi, a pastoral people of Nilotic origin, arrived from the north and formed numbers of small and independent chieftaincies. At the end of the 15th century, a few of these chieftaincies merged to form a state, near Kigali, under the leadership of Ruganzu I Bwimba. In the 16th century, the Tutsi dynasty began a process of expansion that continued into the late 19th century under the prominent Tutsi leader Kigeri IV Rwabugiri (d.1895).

The Tutsi conquest initiated a process of political integration. The ownership of land was gradually transferred from the Hutu tribes to the *mwami*, the king of the Tutsi, who became the supreme head and, in theory, absolute master of the country. He was the incarnation of the state and enjoyed an almost divine prestige. A feudal social system based on caste—the conquering Tutsi and the subject Hutu—was the dominant feature of social relations, and especially of economic and political relations. The ownership of cattle, a vital element in the social system, was controlled by the Tutsi, who in turn parceled out their use to the Hutu. The Hutu did the farming and grew the food, but had no part in government. The Tutsi did no manual labor. To a certain extent, however,



LOCATION: 1°4′ to 2°50′ s; 28°51′ to 30°55′ E. BOUNDARY LENGTHS: Uganda, 169 kilometers (105 miles); Tanzania, 217 kilometers (135 miles); Burundi, 290 kilometers (180 miles); Democratic Republic of the Congo (DROC), 217 kilometers (135 miles).

the castes were open to each other, and the northwest remained Hutu-controlled. Intermarriage, especially between Tutsi males and Hutu females, was common. The Hutu language, Kinyarwanda, was eventually adopted by the Tutsi.

The first European known to have explored the region was John Hanning Speke, who traveled with Richard Burton to Lake Tanganyika in 1858, where he turned north in his search for the headwaters of the Nile. In 1871, Stanley and Livingstone landed at Bujumbura (now the capital of neighboring Burundi) and explored the Ruzizi River region. After the Berlin Conference of 1884-85, the German zone of influence in East Africa was extended to include Rwanda and Burundi, and in 1894, a German lieutenant, Count von Götzen, discovered Lake Kivu. Roman Catholic missionaries soon followed. After the mwami submitted to German rule without resistance in 1899, the Germans administered the territory through the traditional authorities in accordance with the laws and customs of the region. Belgium occupied the territory in 1916 during World War I, and was awarded a mandate that was known as Ruanda-Urundi (present-day Rwanda and Burundi) by the League of Nations in 1923. In 1925, an administrative

union was formed between the Ruanda-Urundi mandate and the Belgian Congo (now the DROC). A key policy of Belgian rule was the strengthening of the effective control of the Tutsi dynasty—under Belgian supervision—throughout Ruanda.

In 1946, Ruanda-Urundi became a UN trust territory under Belgian administration. Events in Africa after World War II aroused Hutu political consciousness and led the Hutu to demand the abolition of social and political inequalities. In November 1959, a Hutu revolution began, continuing sporadically for the next few years. Many Tutsi either were killed or fled to neighboring territories during the nationwide anti-Tutsi campaign named the "wind of destruction." The Belgian authorities, along with the Roman Catholic missionaries, provided crucial support to the Hutu during this troubled period. A provisional government, republican in tendency and composed predominantly of members of the Parmehutu Party, was set up in Ruanda in October 1960. In the following January, the leaders of the Parmehutu proclaimed the deposition of the mwami and the creation of a republican regime. The new regime was recognized de facto by the administering authority, but the UN declared it to have been established by irregular and unlawful means.

On 25 September 1961, legislative elections and a referendum on retaining the institution and person of the mwami were held in Ruanda at the insistence of the UN General Assembly and under the supervision of the UN Commission for Ruanda-Urundi. The elections gave the Parmehutu, led by Grégoire Kayibanda, an overwhelming majority. In the referendum, about 95% of the electorate took part, voting 4 to 1 to abolish the monarchy. The UN strongly urged both Ruanda and Urundi to come to independence united, but reluctantly agreed that neither country wished to do so. On 27 June 1962, the UN General Assembly passed a resolution providing for the independent states of Rwanda and Burundi, and on 1 July, Rwanda became an independent country.

In December 1963, following an abortive invasion by Tutsi refugees from Burundi, a massive repression launched against the remaining resident Tutsi population caused the death of an estimated 12,000 Tutsi. The massacre was the signal for a renewed exodus of Tutsi elements into the neighboring territories of Uganda, Tanzania, the Congo (DROC), and Burundi. In all, approximately 150,000 Tutsi fled between 1959 and 1964.

In January 1964, the monetary and economic union that had existed between Burundi and Rwanda was terminated. Despite severe economic difficulties, Grégoire Kayibanda was reelected to a third four-year term as president in 1969. However, continuing internal unrest led the Rwandan army to overthrow the Kayibanda government in July 1973, and Maj. Gen. Juvénal Habyarimana assumed the presidency. His regime, dominated by officers from the north, took a more moderate stand on the issue of Hutu-Tutsi relationships than had the previous administration.

In 1975, he institutionalized his military regime, creating a one-party state under his National Revolutionary Movement for Development (MRND). A system of ethnic quotas was introduced that formally limited the Tutsi minority to 14% of the positions in the workplace and in the schools.

The regime was corrupt and authoritarian, and popular discontent grew through the 1980s. The MRND agreed to allow partisan competition and several new parties emerged in 1990 and 1991. But the greatest threat to the regime came in October 1990,

when over 1,000 Tutsi refugees invaded Rwanda from Uganda. This group, called the Rwanda Patriotic Front (RPF) had considerable success, considering that around 1,000 French, Belgian, and Zairian paratroopers helped defend the government in Kigali. Government forces retaliated by massacring Tutsi. A cease-fire was worked out later in October and Uganda, Burundi, and Zaire agreed to send in peacekeeping forces to supervise it. But fighting broke out again in January 1991. Further cease-fires were negotiated between government and Tutsi rebels in Brussels, Belgium, in March 1991 and in Arusha, Tanzania, in July 1992, but fighting continued.

In November 1990 Habyarimana announced that political parties would be permitted in 1991 and that tribal names would be abolished from national identity cards. In April 1992 Habyarimana appointed an opposition politician, Dismos Nsengiyaremye, as prime minister. The new cabinet included 9 members of the MRND and 10 opposition party members. Their supporters fought in the streets. Hardliners around Habyarimana were accused of trying to sidetrack the democratization process. By June the government had officially recognized 15 opposition parties. Talks with Tutsi leaders continued on power sharing, but the Hutu-Tutsi division appeared to be beyond reconciliation. A power sharing agreement was signed in Tanzania in January 1993, but this failed to end fighting. Another peace agreement was signed on 4 August 1993. The UN Security Council authorized on 5 October 1993 a peacekeeping force to assist in implementing the agreement. Unrest continued and no transitional government, which the agreement called for, was established.

In 1994 a total breakdown occurred. In February the minister of public works was assassinated. His supporters, in turn, murdered an opposition politician. In April, a rocket downed an airplane carrying the presidents of Rwanda and Burundi. All aboard were killed. They were returning to Kigali from regional peace talks in Tanzania. From that point on, Rwanda became a killing field as members of the Rwandan army and bands of armed Hutu massacred Tutsis and many moderate Hutus, including Prime Minister Agathe Uwilingiyimana. The extremist Coalition for the Defense of the Republic (CDR) encouraged and directed the killing. In response, the RPF stepped up its liberation efforts.

By July 1994 several hundred thousand persons had been killed and several hundred thousand more had fled their homes and the country to Burundi, Tanzania, and Zaire. The RPF occupied over half the country, seizing Kigali and restoring some semblance of order. While the international community was aware of the genocide occurring in Rwanda, little was done until the RPF had occupied a large part of the country. The UN approved a large expansion of the limited peacekeeping force in the area as the RPF consolidated its control and established a government of national unity, headed by a Hutu president, Pasteur Bizimungu. Major General Paul Kagame, a leader of the RPF, became minister of defense and vice president. The government announced that Hutu refugees, numbering in the millions, were safe to return to Rwanda, but few believed them and the conditions at the refugee camps, primarily in Zaire, began to deteriorate as disease and starvation became rampant. A 70-member Transitional National Assembly was formed in late 1994 in the hopes of returning order to the country. In February 1995, the UN Security Council created the International Criminal Tribunal for Rwanda.

Meanwhile, the government of Zaire's policy of forcible repatriation proved catastrophic as thousands of refugees died or disappeared. From April 1994 to 1997, some 100,000 Hutu refugees lost their lives while *Interahamwe* ("those who attack together") guerillas—suspected of having perpetrated the genocide in Rwanda—were allowed free reign in the camps. In Rwanda, almost 90,000 suspected killers were arrested and detained in miserable conditions in whatever facilities the government could find, including soccer stadiums. The slow pace of the trials was a cause of considerable concern, but UN and Rwandan authorities defended the thoroughness, offering it as evidence that the government was not interested in wholesale revenge. Of the nearly 90,000 prisoners, 1,946 had been indicted by 1997. A process of *gacaca*—trial by local communities—began in June 2002 to speed up the trials of some 119,000 detainees.

When it became clear to Rwanda that the refugee camps in Zaire had become little more than training camps for Hutu paramilitaries, Rwandan and Ugandan troops enlisted Zairian rebel leader Laurent Kabila to oust longtime dictator Mobutu Sese-Seko. In less than eight months Mobutu was overthrown, and Kabila was made president the Democratic Republic of the Congo (formerly Zaire) in May 1997. A year later, irreconcilable differences between Kabila and Kagame and Yoweri Museveni of Uganda, led to "Africa's first world war" eventually involving nine African countries. Peace talks in South Africa in 2002 resulted in a formal cease-fire, troop withdrawals, and a plan for a transition government in the DROC, to which Rwanda's proxy, the RCD-Goma, was a signatory. By June 2003 with the backing of UN (MONUC) troops, the transition plan had commenced implementation, but fighting between Congolese soldiers, rebel groups, and Rwandan regulars continued.

In addition to conducting the gacaca trials, Rwanda faced several challenges to national healing and rebuilding. In April 2002, Bizimungu was jailed for possessing documents the government said advocated civil disobedience and ethnic division. (He was held until 2004, when he was sentenced to 15 years in prison.) In May 2002, the DROC filed a case with the International Court of Justice in the Hague accusing Rwanda of genocide against 3.5 million people in DROC. By late 2002, some 19,000 Rwandan refugees had been repatriated home from Tanzania, and another 5,000 from Zambia. In June 2003, Kagame signed a new constitution approved by national referendum into law, but international human and civil rights groups feared the constitution would limit multiparty pluralism and freedom of expression.

In March of 2003, a six-member EU election observation mission was sent to Rwanda in anticipation of a referendum to adopt the new constitution to observe election procedures, voting, and the referendum process.

On 26 May, Rwandans participated in a popular vote, which by 93% approved the parliament-supported draft constitution. On 4 June 2003, the new constitution was signed into law.

In July 2003, the government announced that presidential elections would be held on 25 August and parliamentary elections on 29 September, ending nine years of transitional rule. Opposition presidential candidate Faustin Twagiramungu, having returned from eight years in exile, said that he planned to form a new party before the elections, but he called for postponing them to allow more time for organization. However, his former Mouvement

Démocratique Républicain was banned and a new law passed, giving political parties 15 days to register again, ahead of the polls, and allowing candidates to run as independents—an option that Twagiramungu chose.

In the first post-genocide presidential election, and the first multiparty election since independence in 1962, Paul Kagame won a landslide victory. He ran on a platform of increased justice, economic growth, national unity, and good governance. As of early 2006, the date of the next presidential election was estimated to be 2008.

¹³GOVERNMENT

The constitution of December 1978 provided for a unitary republic with executive, legislative, and judicial branches. The executive was headed by a president elected for a five-year term who presided over the council of ministers and was commander in chief of the armed forces. The secretary-general of the National Revolutionary Movement for Development, the sole legal political party, was empowered to act in the president's stead in the case of incapacity. The president shared legislative power with the country's unicameral legislature, the National Development Council, which consisted of 70 members.

A new constitution was adopted on 18 June 1991. It legalized independent parties. The executive branch consisted of an elected president and a prime minister and a Council of Ministers chosen from the legislature. The unicameral legislature continued the name, National Development Council.

The 4 August 1993 Peace Accord signed with the RPF called for a 22-month transition period leading to multiparty elections and the establishment of several new institutions. By 1994, the Rwandan patriotic Front had established control of the country, instituting a government of national unity, headed by President Pasteur Bizimungu, himself a Hutu.

In May 1995, the 70-seat transitional national assembly (TNA) created a new constitution. In early 2000 Bizimungu resigned, accusing the Tutsi-controlled parliament of unfairly investigating his allies on corruption charges. The vice president, Paul Kigame was inaugurated 22 April 2000, the country's first Tutsi president since independence from Belgium in 1962. In 2001 four additional seats—two for women and two for youth—were added to the TNA.

The 2003 constitution did not drastically change the composition of government. The executive arm of the government is comprised of the chief of state, the president, and the prime minister, who is head of the government. A Council of Ministers is appointed by the president.

The parliament is comprised of a Chamber of Deputies, which is made up of 80 seats, 53 of which are directly elected, and a 26-seat Senate.

¹⁴POLITICAL PARTIES

In the last years of Belgian administration many political organizations were formed. In March 1957, Grégoire Kayibanda and other young Hutu leaders issued the *Hutu Manifesto* demanding a continuation of Belgian rule until the Hutu were better prepared to assume a role in political affairs. In June 1957, they formed the Hutu Social Movement, which, in 1959, became the Party of the Hutu Emancipation Movement (Parti du Mouvement

de l'Emancipation Hutu—Parmehutu). Parmehutu thereupon set a policy of ending Tutsi rule, drawing political definitions along ethnic lines, and abolishing the feudal system.

The Rwanda National Union Party (Union Nationale Rwandaise—UNAR), founded in September 1959 by Prosper Bwanakweli and backed by the mwami, was the leading monarchist party, calling for immediate self-government and independence under a hereditary (Tutsi) constitutional monarchy.

In the 1961 elections, Parmehutu received 77.7% of the votes cast; UNAR won 16.8%, and other minority parties 5.5%. Under a system of proportional representation, 35 of the 44 seats in the National Assembly went to Parmehutu. Parmehutu extended its control in the 1969 elections, and thereafter became the only political party in Rwanda until its disbanding by the military in 1973.

In 1975, President Habyarimana founded and became party president of the National Revolutionary Movement for Development (Mouvement Révolutionnaire Nationale pour le Développement—MRND), which became the nation's only legal party. Party membership was automatic at birth. The president of the MRND was the sole candidate in national presidential elections and appointed the party's secretary-general and central committee. In December 1981, the 64 deputies to the National Development Council were elected from 128 candidates chosen by the MRND. In the elections of December 1983, 140 MRND candidates vied for 70 seats in an enlarged Council; 17 former deputies were defeated.

In November 1990, the president announced that opposition political parties would be permitted to organize in 1991. Several new parties emerged, including the Democratic Republican Movement (MDR), the Liberal Party (LP), the Democratic and Socialist Party (PSD), and the Coalition for the Defense of the Republic (CDR). The latter, headed by Martin Bucyana, was charged with provoking the 1994 massacres.

Cracks within the Tutsi-based Rwandan Patriotic Front (RPF) and the Transitional National Assembly and government of unity widened following corruption probes and political and ethnic infighting.

Following President Bizimungu's resignation, Kagame was overwhelmingly elected president on 17 April 2000 during a special joint session of parliament and the cabinet receiving 81 of a possible 86 votes. Under the Arusha peace accord, the number of seats by party in the transitional government was predetermined and shared by eight parties: FPR 13, Democratic Republican Movement (MDR), 13; Democratic and Socialist Party (PSD), 13; Liberal Party (PL), 13; Christian Democrats (PDC), 6; RPA 6; Rwandan Socialist Party (PSR), 2; Islamic Democrats (PDI), 2; and others, 2.

Legislative elections on 29 September 2003 saw 8 parties and 17 independents compete for representation. On 1 October the RPF, party of President Paul Kagame, won a clear victory with 40 seats. The PSD earned 7 seats, and the PL, 6. The next election for Chamber of Deputies was scheduled for 2008 and for the Senate in 2011.

¹⁵LOCAL GOVERNMENT

Rwanda is divided into 12 prefectures, or provinces, which coincide with former Belgian administrative divisions. The prefectures are supposed to be administered by prefects appointed by the president. The former subchiefdoms and extratribal divisions were reorganized into 143 communes or municipalities. The commune, the basic political and administrative unit in Rwanda, is administered by an elected communal council presided over by a mayor. Until recently, communes had limited scope, however, decentralization has given local governments new powers and authorities previously reserved for central government.

¹⁶ JUDICIAL SYSTEM

The Rwandan legal system is based on Belgian and German civil codes and customary tribal law. The main courts in Rwanda are the Supreme Court of six justices, the High Courts of the Republic, provincial courts, district courts, and mediation committees.

Although the constitution provides for an independent judiciary, certain provisions also give the executive branch and the president authority to appoint and dismiss judges. When the president has the opportunity to nominate for supreme court seats, two nominations are required for each open supreme court seat. In practice, the courts are susceptible to government influence and manipulation.

The constitution guarantees defendants the right to counsel, but not a publicly funded defense. A shortage of attorneys, however, leaves many criminal defendants unrepresented. In many regions the chaos resulting from the 1994 civil war has disrupted the normal functioning of the judicial system. The government asked for help from the international community to rebuild the judiciary and appoint lower court officials.

¹⁷ARMED FORCES

Rwanda's armed forces totaled 51,000 active personnel in 2005, which included paramilitary forces. The Army had 40,000 personnel, whose equipment included 24 main battle tanks, 106 reconnaissance vehicles, and 155 artillery pieces. The Air Force had an estimated 1,000 active members, whose major equipment included a small number of fixed-wing transport and training aircraft, and seven attack helicopters. Paramilitary forces consisted of up to 10,000 national police and local defense forces of approximately 2,000 members. In 2005, the defense budget totaled \$56.8 million. The civil war of 1994 weakened the government armed forces, who could not stop the Hutu–Tutsi tribal conflict.

¹⁸INTERNATIONAL COOPERATION

Rwanda was admitted to the United Nations on 18 September 1962, and is a member of ECA and most of the nonregional specialized agencies, including the FAO, the World Bank, UNESCO, UNIDO, and the WHO. It is also a member of the WTO, the African Development Bank, the ACP Group, COMESA, G-77, the New Partnership for Africa's Development (NEPAD), and the African Union. In 1976, Rwanda joined Burundi and Zaire (now the DROC) in the Economic Community of the Great Lakes Countries, formed to develop the economic potential of the basin of Lakes Kivu and Tanganyika; its headquarters are in Gisenyi. In 1977, Rwanda joined Burundi and Tanzania in forming an economic community for the management and development of the Kagera River Basin. Uganda became a part of the community in

1980. Its headquarters are in Kigali. Rwanda is part of the Non-aligned Movement.

In environmental cooperation, Rwanda is part of the Convention on Biological Diversity, CITES, the Kyoto Protocol, the Montréal Protocol, the Nuclear Test Ban Treaty, and the UN Conventions on climate Change and Desertification.

¹⁹ECONOMY

Rwanda has an agricultural economy with relatively few mineral resources. Coffee and tea are exports. During 1980-90, the Rwandan GDP annually grew by 2.3%, but the average growth rate declined by 3.6% between 1988 and 1998. The 1994 genocide threw the economy into a negative spiral, but foreign aid in the late 1990s brought about positive growth. Real growth rate of GDP in 2001 was 5%. The country has a high population density (the most densely populated in Africa), intensified by a 1.6% annual population growth rate between 1992 and 1998, which puts pressure on the land and the economy. The manufacturing base is limited to a few basic products. Soil erosion has limited growth in the agricultural sector. Poor markets, lack of natural resources, underdeveloped entrepreneurial and managerial skills, and difficult transportation problems all inhibit economic growth, along with the ethnic massacres of 1994 and the subsequent displacement of population. However, the IMF estimated that during 1995 Rwanda had recovered 40% of its pre-1994 economy. In the late 1990s, the government began a privatization program, in association with the World Bank, although the country has found it difficult to attract foreign investment. Rwanda became eligible in 2000 for \$810 million in debt relief under the IMF/World Bank Heavily Indebted Poor Countries (HIPC) initiative. Low world coffee prices in the early 2000s deprived Rwanda of hard currency derived from export earnings.

The GDP growth rate was 2.5% in 2004, up from 2.3% in 2003, but significantly lower than the growth rates registered previously (9.5% in 2002); in 2005, the economy was expected to expand again by 4.0%. Since Rwanda is mostly an agricultural subsistence economy, most of this growth can be attributed to the foreign aid. The inflation rate was 12.0% in 2004, up from 7.1% in 2003.

²⁰INCOME

The US Central Intelligence Agency (CIA) reports that in 2005 Rwanda's gross domestic product (GDP) was estimated at \$11.2 billion. The CIA defines GDP as the value of all final goods and services produced within a nation in a given year and computed on the basis of purchasing power parity (PPP) rather than value as measured on the basis of the rate of exchange based on current dollars. The per capita GDP was estimated at \$1,300. The annual growth rate of GDP was estimated at 4.8%. The average inflation rate in 2005 was 8%. It was estimated that agriculture accounted for 37.6% of GDP, industry 22.8%, and services 39.6%.

According to the World Bank, in 2003 remittances from citizens working abroad totaled \$7 million or about \$1 per capita and accounted for approximately 0.4% of GDP. Foreign aid receipts amounted to \$332 million or about \$39 per capita and accounted for approximately 20.0% of the gross national income (GNI).

The World Bank reports that in 2003 household consumption in Rwanda totaled \$1.42 billion or about \$169 per capita based on a GDP of \$1.7 billion, measured in current dollars rather than

PPP. Household consumption includes expenditures of individuals, households, and nongovernmental organizations on goods and services, excluding purchases of dwellings. It was estimated that for the period 1990 to 2003 household consumption grew at an average annual rate of 2.5%. It was estimated that in 2001 about 60% of the population had incomes below the poverty line.

²¹LABOR

According to official 2002 estimates, about 3.6 million persons were economically active in Rwanda. As of that year, more than 90% were engaged in subsistence agriculture. The government is the largest single employer of wage laborers. There is no data on unemployment in Rwanda.

The Central Union of Rwandan Workers (CESTRAR), Rwanda's largest and formerly sole authorized trade union organization, separated from the government and the MRND in 1991 as part of the political reforms under the new constitution. Four new independent unions were recognized by the government in 1991–92: the Union Association of Health Personnel in Rwanda; the Interprofessional Union of Workers of Rwanda; the Union of Secondary School Teachers; and the Association of Christian Unions, which represents public and private sector workers, small businessmen, and subsistence farmers. Since the 1994 genocide, Rwanda's union movement has somewhat recovered from the collapse which it, like all other institutions in the country, suffered. About 75% of those active in the modern (wage) sector were unionized as of 2001.

While the pre-genocide labor law is still technically in effect, the government is unable to implement its provisions. The minimum legal age for regular employment is 18 (14 for apprenticeships). Minimum wages vary with position and sector. The legal standard workweek is 40 hours, with 45 being the maximum.

²²AGRICULTURE

In 2000, about 91% of Rwanda's economically active population earned their living, directly or indirectly, from agriculture. Except for heavily eroded regions, the soil has a good humus content and is fertile, especially in the alluvial valleys and in the volcanic soils of the northwest. About 1.5 million hectares (3.7 million acres) are under cultivation. Subsistence agriculture predominates, and the basic agricultural unit is the small family farm of about one hectare (2.5 acres).

In 2004, the principal food crops (in tons) were plantains, 2,470,000; sweet potatoes, 908,000; cassava, 912,000; potatoes, 1,072,000; dry beans, 198,000; and sorghum, 164,000. The corn crop came to 88,000 tons and the sugarcane crop to 70,000 tons. The plantain crop is used principally for making beer and wine. Coffee, grown by some 600,000 smallholders, is the chief cash crop; in 2004, 20,000 tons were produced. Tea production came to about 14,500 tons in 2004. Coffee and tea together generally contribute 80% to export earnings. Rwanda also exports quinine and pyrethrum.

Rwanda has had devastating periods of famine. In 1928–29, more than 400,000 Rwandans died or were forced to migrate; in 1943–44, the figure was 300,000. Government planning has aimed at mitigating such catastrophes by striving for annual increases of food-crop production. Included in the government effort has been the introduction of rice cultivation by agronomists from Tai-

wan and China. Export diversification has been encouraged by the government, including production of alternatives such as sunflowers, and fruits and vegetables for the European winter market. In 2004, agricultural products accounted for 35% of exports, but there was an agricultural trade deficit of \$26 million.

²³ANIMAL HUSBANDRY

Most farmers also raise livestock. In 2005 there were 1,004,000 head of cattle, 1,340,000 goats, 464,000 sheep, and 347,000 pigs. Chickens were also widely raised; in 2005 there were an estimated 2 million. Total meat production in 2005 was 50,800 tons, with beef and veal accounting for 45%.

The number of cattle owned by an individual has traditionally been a key indicator of status in Rwanda's social system. This factor has resulted in the accumulation of large herds of poor-quality stock. The government is striving to eliminate excess cattle and to improve the remainder by the introduction of modern stock-raising methods.

²⁴FISHING

Fishing in the lakes and rivers is principally for local consumption. In 2003, Rwanda produced an estimated catch of 8,427 tons. The presence of methane-producing organisms in Lake Kivu limits the development of aquatic life.

²⁵FORESTRY

There are no commercially exploitable woodlands; existing growths are too inaccessible for profitable development, although they are used locally for fuel and building. Erosion and cutting (due to farming and stock raising) have almost entirely eliminated Rwanda's original forests. Remaining growths are concentrated along the top of the Nile-Zaire divide and on the volcanic mountains of the northwest. There are scattered savanna woodlands in the eastern prefectures. Forests cover an estimated 307,000 hectares (759,000 acres). Roundwood removals came to an estimated 5,495,000 cu m (194 million cu ft) in 2003, 91% for fuel.

²⁶MINING

Before the massacres of 1994, mineral commodities typically provided 10% of export earnings, mainly from concentrates of tin, tungsten, and colombium-tantalum ores, and gold bullion. Although by the mid-2000s, Rwanda had recovered most of the mineral output lost in 1994, many obstacles continued blocking full utilization of existing resources. Among them were the absence of high-grade ores, the lack of sufficient capital, continued civil unrest, massive population displacements, a 65% poverty rate, a shortage of skilled labor, the country's landlocked status, transportation costs among the highest in Africa, a recent increase in oil prices, a nagging Hutu extremist insurgency, and involvement in two wars in the Democratic Republic of the Congo. In 2004, mining and quarrying accounted for less than 1% of Rwanda's gross domestic product (GDP).

In 2004, estimated mineral production included: 300 metric tons of tin ore (metal content), compared to 192 metric tons in 2003; tungsten ore, 120 metric tons, compared to 78 metric tons in 2003; cement, 104,205 metric tons; and columbite-tantalite ore and concentrate (gross weight), 200,000 kg, up from 128,000 kg in

2003. There was no recorded mined gold output in 2004. Rwanda also produced natural gas in 2004. Some lava beds of the west and northwest contained potassium compounds useful for fertilizers. Exploitation of the country's peat deposits could become necessary to meet the subsistence farming sector's energy needs, Rwanda's deforestation rate being the third highest in Africa.

The Rwandan mineral industry consisted mostly of a number of small cooperatives and individual artisanal miners who produced ores and concentrates from scattered locations generally in a 30-km-wide (18-mi-wide) zone that extended east-west through Kigali. In 2000, the government privatized Régie d'Exloitation et de Développement des Mines, the state mining exploration company.

²⁷ENERGY AND POWER

Rwanda has no proven reserves of coal, crude oil, or oil refining capacity, although the country has proven reserves of natural gas

All of Rwanda's refined petroleum products are imported. In 2002, demand and imports of refined petroleum products each totaled 6,500 barrels per day. These included, 2,000 barrels per day of distillates, 860 barrels per day of gasoline, 3390 barrels per day of jet fuel, and 250 barrels per day of kerosene. Rwanda's proven natural gas reserves, as of January 2003, were estimated at two trillion cu ft. However, in 2002, there was no recorded production of natural gas or natural gas imports.

Rwanda's electrical energy derives chiefly from hydroelectric sources. Electricity production in 2002 totaled 100 million kWh, of which 2% was from fossil fuels and 98% from hydropower. Consumption of electricity in 2002 was 120 million kWh. Most of the country's electric power comes from four hydroelectric stations. Additional power is imported from the DROC. Total installed capacity in 2002 was 0.035 million kW, almost all of it hydroelectric.

²⁸INDUSTRY

Manufacturing contributed 10% to Rwanda's GDP in 1998. The value added by industry dropped 75% in 1994, reflecting the turmoil and massacres of that year. The industrial sector as a whole contributed 20% to GDP in 2000, and the industrial production growth rate in 2001 was 7%.

Most industrial activity centers around food processing. Manufacturing and processing establishments have been at the artisan level, turning out items such as pottery, wicker baskets, bricks, shoes, tile, and insecticide. Rwanda has light industry which produces sugar, coffee, tea, flour, cigars, beer, wine, soft drinks, metal products, and assembled radios. Rwanda also has textile mills, soap factories, auto repair shops, a match factory, a pyrethrum refinery, and plants for producing paint, cement, pharmaceuticals, and furniture. War in 1994 severely disturbed industry. As of 2001, only 40% of prewar industries had restarted operations. There are abundant natural gas reserves in Lake Kivu, which Rwanda shares with the Democratic Republic of the Congo. Rwanda has expressed interest in exploiting those reserves, and in 2000, the country planned to build an inland methane gas plant.

The industrial production growth rate was 7% in 2001, stronger than the GDP growth rate. By 2004, industry made up 21.2% of the economy, although it employed only a fraction of the working

population; agriculture continues to be the biggest employer (an estimated 90% of all able bodies), and the most important contributor to the economy (41.1%).

²⁹SCIENCE AND TECHNOLOGY

The Institute of Agronomical Sciences of Rwanda, attached to the Ministry of Agriculture, and the Institute of Scientific and Technological Research have their headquarters in Butare, and the Directorate of Geological and Mineralogical Research within the Ministry of Industry is in Kigali. The National University of Rwanda, in Butare, has faculties of sciences, medicine, agriculture, and applied sciences. Science and engineering students account for about 30% of college and university enrollments. In 1987–97, research and development expenditures totaled less than 0.1% of GNP. There were 8 technicians and 35 scientists and engineers per million people engaged in research and development.

³⁰DOMESTIC TRADE

Kigali is the main commercial center in Rwanda. There are a few small supermarkets in Kigali offering imported items at rather high prices. However, smaller outdoor marketplaces selling locally produced foods and goods predominate in most areas. Nearly 90% of the work force is employed in agriculture, primarily at a subsistence level.

Business hours are from 8 AM to noon and from 2 to 5 PM, Monday through Friday. Banks are open from 8:30 AM to noon and from 2 to 5 PM, Monday through Friday.

³¹FOREIGN TRADE

Between 1996 and 1999, exports grew 424%, while imports grew by a considerably smaller 25%. However, the value of imports still equals more than four times the value of exports. Imports for 1999 consisted chiefly of food, machinery and equipment, steel, petroleum products, cement, and construction material.

Rwanda's main commodity exports are coffee (56%) and tea (27%). Other exports include gold (17%) and animal hides and skins (0.9%).

In 2004, exports reached \$70 million (FOB—free on board), while imports grew to \$260 million (FOB). The bulk of exports went to Indonesia (64.2%), China (3.6%), and Germany (2.7%). Imports included foodstuffs, machinery and equipment, steel, petroleum products, cement and construction material, and mainly came from Kenya (24.4%), Germany (7.4%), Belgium (6.6%), Uganda (6.3%), and France (5.1%).

³²BALANCE OF PAYMENTS

The current account balance in relation to GDP was consistently negative through the 1990s, not only because of the 1994 genocide. Although the economy improved dramatically post-1994, export earnings in the early 2000s were hindered by low international coffee prices, depriving the country of hard currency. Rwanda's external debt stood at \$1.3 billion in 2000. In the same year, Rwanda became eligible for \$810 million in debt service relief from the IMF/World Bank Heavily Indebted Poor Countries

Principal Trading Partners – Rwanda (2003)

(In millions of US dollars)

Country	Exports	Imports	Balance
World	50.4	261.2	-210.8
Kenya	20.6	74.1	-53.5
Uganda	13.4	20.0	-6.6
Tanzania	4.1	14.7	-10.6
United Kingdom	3.1	4.3	-1.2
Congo (DROC)	2.1		2.1
Burundi	1.2		1.2
Switzerland-Liechtenstein	0.8	1.5	-0.7
Belgium	0.8	31.9	-31.1
China	0.6	5.0	-4.4
Pakistan	0.6	2.1	-1.5

(...) data not available or not significant.

SOURCE: 2003 International Trade Statistics Yearbook, New York: United Nations, 2004.

(In millions of US dollars)				
Current Account		-126.2		
Balance on goods	-166.1			
Imports	-233.3			
Exports	67.2			
Balance on services	-136.3			
Balance on income	-18.8			
Current transfers	194.9			
Capital Account		65.9		
Financial Account		75.		
Direct investment abroad				
Direct investment in Rwanda	2.6			
Portfolio investment assets				
Portfolio investment liabilities				
Financial derivatives				
Other investment assets	8.0			
Other investment liabilities	-64.9			
Net Errors and Omissions		-36.0		
Reserves and Related Items		20.8		
() data not available or not significa	nt.			

(HIPC) initiative. In 2002, the IMF approved a three-year \$5 million loan to Rwanda.

The US Central Intelligence Agency (CIA) reported that in 2001 the purchasing power parity of Rwanda's exports was \$61 million while imports totaled \$248 million resulting in a trade deficit of \$187 million.

The International Monetary Fund (IMF) reported that in 2001 Rwanda had exports of goods totaling \$93 million and imports totaling \$245 million. The services credit totaled \$50 million and debit \$189 million.

Exports of goods and services reached \$70 million in 2004, up from \$63 million in 2003. Imports grew from \$244 million in 2003 to \$273 million in 2004. The resource balance was consequently negative in both years, reaching -\$181 million in 2003, and -\$176

million in 2004. The current account balance was also negative, improving from -\$132 million in 2003 to -\$53 million in 2004. Foreign exchange reserves (excluding gold) grew to \$315 million in 2004, covering more than a year of imports.

33BANKING AND SECURITIES

From 1922 until the independence of Zaire (Belgian Congo, now DROC) in 1960, the monetary and banking systems of Rwanda and Burundi were integrated with those of the Congo. In July 1962, upon becoming independent, Rwanda and Burundi formed a joint monetary union administered by a common central bank. This bank was dissolved, and its functions as a central banking institution were transferred, in April 1964, to the National Bank of the Republic of Rwanda. The Banque nationale du Rwanda (BNR) was looted in July 1994 but reopened later in the year and has since reopened its branches in Butare and Ruhengeri. The bank imposes foreign exchange controls and administers the import licensing system.

There are four main commercial banks, of which two predate the war and two were established in 1995. The former are the Banque de Kigali, which is jointly owned by the state and two Belgian institutions—Belgolaise Bank and Générale de Banque—and the Banque commerciale du Rwanda, which is majority state-owned. The new institutions are the Banque de commerce, développement, et l'industrie (BCDI), whose main shareholders are Rwandans, and the Gold Trust Bank of Rwanda, whose main shareholders are Ugandan Asians. Rwanda also has a savings bank and a postal savings bank. The Rwandese Bank of Development and the People's Bank of Rwanda are the nation's development banks. The Banque Rwandaise de Développement (BRD) was also looted but reopened in mid-1995 with a large amount of bad debt.

The International Monetary Fund reports that in 2001, currency and demand deposits—an aggregate commonly known as M1—were equal to \$143.6 million. In that same year, M2—an aggregate equal to M1 plus savings deposits, small time deposits, and money market mutual funds—was \$285.9 million. The discount rate, the interest rate at which the central bank lends to financial institutions in the short term, was 13%. There is no stock exchange in Rwanda.

³⁴INSURANCE

The Rwandan National Insurance Co., formed in 1975, is 90% state-owned. The Rwandan Insurance Society was founded in 1984. Insurance companies wishing to do business in Rwanda must be at least 51% Rwandan owned. Sonarwa and Soras, owned by the French group UAP, restarted operations on a modest scale.

³⁵PUBLIC FINANCE

Rwanda has both an ordinary budget for recurrent operations and a development budget for controlling development projects. In the 1960s and 1970s, prudent public finance management and generous foreign aid helped keep deficits and inflation low. With the fall of coffee prices during the 1980s, however, the government increased its control over the economy, and raised annual budget deficits to the equivalent of 11% of GDP by 1990. In 1998, Rwanda

signed a structural adjustment facility with the IMF, and started privatization of state-owned enterprises with the World Bank.

The US Central Intelligence Agency (CIA) estimated that in 2005 Rwanda's central government took in revenues of approximately \$509.9 million and had expenditures of \$584.6 million. Revenues minus expenditures totaled approximately -\$74.7 million. Total external debt was \$1.4 billion.

³⁶TAXATION

Direct taxation includes a tax on industrial and commercial profits, at 35% in 2005. Taxes on dividends and a turnover (sales) tax are also levied. Indirect taxation, forming the bulk of government tax revenue, is derived largely from import and export duties.

Individual taxes are levied in accordance with a progressive schedule with five brackets with a top rate of 35%. The tax law of 2002 provides for a number of additional deductions in calculating taxable income including pension payments, disability benefits, medical expenses, travel expenses, and on-the-job meal and training expenses. Diplomats and diplomatic staff, high ranking executives of international organizations, as well as persons and companies under special agreements ratified by law, are given special tax exemptions. Privileged persons include those dealing in exports as well as with donor-funded projects under an agreement with the government of Rwanda and the donor.

Rwanda has legislated a value-added tax (VAT) with a standard rate of 18% on all taxable goods and services.

³⁷CUSTOMS AND DUTIES

Import duties have been the most important source of tax revenues since independence. There are two kinds of duties, both levied ad valorem: customs duties, averaging 15–30%, and revenue duties, averaging 5–15% (up to 60% for some goods). A 1% handling fee is also levied. Most imports require a license. Rwanda is a member of Common Market of Eastern and Southern Africa (COMESA).

³⁸FOREIGN INVESTMENT

Rwanda has attempted to attract foreign investment. The investment code of 1 July 1962, modified in 1977, offers preferential treatment to foreign companies judged to be of primary importance. These advantages include reduction of, or exemption from, import duties and exemption from the tax on dividends for the first five years. Profits may be repatriated at the official exchange rate. There are no restrictions on personnel recruitment and no demands for Africanization. Nevertheless, foreign investment is small because of Rwanda's small domestic market, inadequate infrastructure, and civil turmoil. Net direct foreign investment in 1995 was \$1 million (0.1% of GDP), down from \$8 million in 1990. In contrast, foreign aid in 1995 amounted to \$711 million, or over 50% of GDP.

In 2004, Rwanda was still heavily dependent on foreign aid (which represented 51% of the government's budget), and lacked a strong middle class and infrastructure developments that usually are sought after by private investors.

³⁹ECONOMIC DEVELOPMENT

Rwanda's attempt to establish food self-sufficiency has delayed many of its development plans in other sectors. Rwanda typically

receives foreign aid from various European donors and the EU. After the 1994 genocide, Rwandan officials requested \$1.4 billion from the UN for reconstruction. Net concessional aid from international financial institutions and UN organizations in 1994 amounted to \$226 million. Foreign aid continued to rise in 1995, and leveled out through the late 1990s. Working with the International Monetary Fund (IMF) and World Bank, Rwanda hopes to restructure the economy and privatize the public sector in order to foster growth.

In 2000, Rwanda became eligible for \$810 million in debt service relief under the IMF/World Bank Heavily Indebted Poor Countries (HIPC) initiative. In 2002, the IMF approved a \$5.6 million three-year Poverty Reduction and Growth Facility (PRGF) Arrangement for Rwanda. Economic performance improved in the early 2000s. Demobilization and reintegration of army soldiers and ex-combatants, the jurisdiction of trials related to the genocide (gacaca courts), and assistance to genocide victims were priorities for government expenditure in 2002–03.

Economic growth in 2005 was, as a result of a good harvest year, higher than predicted. In addition to a strong agriculture sector, services and mining are expected to perform well. Rwanda remains, however, a poverty-stricken country that is heavily dependent on aid from abroad. In addition, it faced criticism from international donors and lending agencies following increased expenditures on defense.

⁴⁰SOCIAL DEVELOPMENT

Social security programs aimed at meeting the individual's basic welfare needs have been established in law since independence. Old age pensions for workers, sickness and maternity benefits, and payments for those injured on the job are provided for all salaried workers. The system is funded by contributions from employees and employers. Old age pensions are available from age 55 to 65, unless the person is deemed prematurely aged. Most of the population live in poverty and engage in subsistence agriculture.

Although sex discrimination is outlawed by the constitution, women have only limited property rights and are not treated equally in employment, education, and other areas. However, women were elected to 40% of the seats in parliament in 2003. Domestic violence and wife beating are prevalent. Child labor and human trafficking are widespread.

The government's human rights record remains poor. Arbitrary arrest and detention continue, as well as life-threatening prison conditions. Freedom of speech and of the press are severely restricted.

⁴¹HEALTH

In 1995, an estimated 500,000–800,000 Rwandan refugees fled to neighboring Zaire (now the Democratic Republic of the Congo). Almost 50,000 died during the first month after the exodus, many of diarrheal diseases. In normal times, malnutrition is the greatest health problem in Rwanda. Animal proteins and fats are scarce. Kwashiorkor, a protein-calorie deficiency, is common, contributing to the death of many children and to liver trouble in older individuals; it also increases the severity of other prevalent diseases, among them pneumonia, tuberculosis, measles, whooping cough, and dysentery. Malaria and trypanosomiasis (sleeping sickness) are endemic. AIDS is a very serious issue in Rwanda.

The HIV/AIDS prevalence was 5.10 per 100 adults in 2003. As of 2004, there were approximately 250,000 people living with HIV/AIDS in the country. There were an estimated 22,000 deaths from AIDS in 2003.

Poor sanitation measures and water pollution also cause serious health problems; in was estimated that 41% of the population had access to safe drinking water and only 8% had adequate sanitation. Tuberculosis remains prevalent. Immunization rates for children up to one year of age included diphtheria, pertussis, and tetanus, 77%, and measles, 66%.

As of 2004, it was estimated that there were fewer than 2 physicians and 21 nurses per 100,000 people. Health care expenditure was estimated at 4.1% of GDP. The World Health Organization, the UN Food and Agriculture Organization, and UNICEF provide aid in public health services. Since the late 1960s, the UN, Belgium, France, and the United States have been assisting Rwanda in specific health-related projects.

As of 2002, the crude birth rate and overall mortality rate were estimated at, respectively, 33.3 and 21.4 per 1,000 people. Average life expectancy in 2005 was 46.96 years with the infant mortality rate estimated at 91.23 per 1,000 live births. Maternal mortality was 210 per 100,000 live births. These rates do not include about 2,000 war-related deaths between 1991 and 1992 (Tutsi and Hutu conflict) and over 500,000 deaths in 1994 (mostly of Tutsi civilians by Hutu militias).

⁴²HOUSING

The basic type of housing in the rural areas has been a structure that is most commonly beehive-shaped, made of mud bricks and poles, and covered with thatch. These residences are dispersed in the collines, farms organized on a family basis, and they accounted for 89% of Rwanda's housing units in 1978. However, in recent years the government initiated a National Habitat Program aimed at improving rural housing conditions and providing new housing for a large number of returning refugees and genocide survivors. One project of "villagization" is meant to construct rural village communities where public services and utilities might be provided more easily and, perhaps, with greater quality. Controversy exists over this project, since it is believed that some rural residents may be forcibly relocated from current homes to the new villages as they are consolidated into specific settlement areas. Part of the program includes a directive that will zone particular areas for housing and prohibit residence in nondesignated areas. Government policies have also been criticized because they do not necessarily address the existing housing shortage, but focus on accommodating returned refugees.

With international assistance, the government has renovated about 100,000 homes. As of 1998, it was estimated that at least 400,000 units, about 25% of the nation's housing stock, was in need of reconstruction or repair simply to accommodate for returning refugees. In 2002, there were about 1,757,426 households representing 7,963,809 people. About 94% of all households lived in a single-family structure. Most families live in homes made of wood and mud or sun-dried mud bricks with an earthen floor. Zinc or tiles are the most common type of roofing material. About 59% of all households get drinking water from a well or spring. Only about 6,729 households have a flush toilet. About 86% of all housing is owner occupied.

⁴³EDUCATION

There were no public schools in Rwanda until the 1950s and secondary education was then attainable only at a school founded in 1929 at Butare by Roman Catholic missionaries. With independence, Rwanda began a major expansion of its educational programs; in 1989, education accounted for 25.4% of total government expenditure. However, the Catholic Church continues to play the leading role in education.

Education is free and compulsory for six years, generally for children ages 7 to 13, but the law is not widely enforced. Primary school is for six years, followed by three years of junior and three years of senior secondary education. Technical school programs are available for students at the secondary level. Most primary and secondary schools are under the direction of religious missions, but many receive state subsidies. The academic year runs from September to June.

As of 2001, less than 3% of children between the ages of four and six were enrolled in some type of preschool program. Primary school enrollment in 2003 was estimated at about 87% of age-eligible students. The same year, secondary school enrollment was estimated at less than 10% of age-eligible students. It is estimated that about 37% of all students complete their primary education. The student-to-teacher ratio for primary school was at about 60:1 in 2003; the ratio for secondary school was about 27:1. In 2003, private schools accounted for about 1% of primary school enrollment and 44% of secondary enrollment.

The National University of Rwanda at Butare was founded in 1963 by the government and a Canadian Roman Catholic order. Other known institutions are the African and Mauritian Institute of Statistics and Applied Economics in Kigali. In 2003, it was estimated that about 3% of the tertiary age population were enrolled in tertiary education programs. The adult literacy rate for 2004 was estimated at about 64%, with 70.5% for men and 58.8% for women.

As of 2003, public expenditure on education was estimated at 2.8% of GDP.

⁴⁴LIBRARIES AND MUSEUMS

The largest library collection is at the National University, which had approximately 199,000 volumes. There is a government library in Kigali, with about 15,000 volumes, and smaller collections are found in the administrative centers of the other prefectures. A National Library was founded in 1989 and had a collection of about 6,000 volumes in 2002. A library of 30,000 volumes is maintained at the Dominican Monastery in Kigali and the French Cultural Institute also maintains a collection in the capital. The Kigali Public Library, Rwanda's first public library, was still under construction as of 2006, with an expected opening day in 2007.

The National Museum in Butare contains an important collection for the study of the cultural evolution of the country and is housed in a building inaugurated in January 1989. An ethnological museum is maintained in Kabgayi and a geological museum in Ruhengeri. Kigali is home to the Geological Museum of Rwanda.

⁴⁵MEDIA

Telephone and telegraphic communications are the responsibility of the Ministry of Posts, Telecommunications, and Trans-

port. Telephone service is limited to Kigali and a few other important centers and is primarily for business and government use. In 2003, there were an estimated 3 mainline telephones for every 1,000 people. The same year, there were approximately 16 mobile phones in use for every 1,000 people.

The government-operated Radio of the Rwandan Republic provides domestic broadcasting service in French, Swahili, and Kinyarwanda. Television Rwandaise is the state-operated television broadcaster. As of 2005 there were at least five private radio stations. In 2003, there were an estimated 85 radios for every 1,000 people. The number of televisions in use is estimated at less than 1,000 nationwide. Also in 2003, 3 of every 1,000 people had access to the Internet.

ARP, a French-language daily press bulletin containing news of government activities, had a circulation of 100,000 in 2002. *Imvaho*, a weekly, had a circulation of 51,000. *La Releve*, a monthly, reached 1,700. All of these are published by the government. *The New Times* and the *Rwanda Herald* are privately owned, Englishlanguage papers.

The Fundamental Law provides for freedom of the press. However, it is said that the government harasses and intimidates the media at any reporting of views contrary to its goals.

⁴⁶ORGANIZATIONS

Under the Belgian administration, various commercial, agricultural, and welfare organizations were founded, and many have continued in operation since independence. There is a chamber of commerce and industry in Kigali and the Rwanda Private Sector Federation, to assist in business and trade. The government has also supported the growth of agricultural cooperatives.

Scouting and YMCA/YWCA programs are available for youth. There are sports associations promoting amateur competitions for athletes of all ages. Organizations dedicated to promoting the rights of women include the Federation of African Women Peace Networks, Pro-Femmes, and the Rwandan Women's Network. There are national chapters of the Red Cross Society, CARE International, UNICEF, the Society of St. Vincent de Paul, and Caritas.

⁴⁷TOURISM, TRAVEL, AND RECREATION

Tourism had declined in the 1990s due to war and economic factors. In 1997 new hotels and inns were opened in an attempt to rejuvenate the tourism industry. Tourists are drawn by Rwanda's mountain gorillas, wild game preserve, and by hiking opportunities in the Volcano National Park and the Akagera National Park.

A valid passport is required of all tourists, and a visa is necessary for all but the nationals of the United States, Germany, Canada, Uganda, Tanzania, Kenya, Burundi, and the Democratic Republic of the Congo. A certificate of vaccination against yellow fever is required of all visitors. Malaria, meningitis, hepatitis, and typhoid are health risks.

In 2005, the US Department of State estimated the daily cost of staying in Kigali was \$177. Other areas were significantly less at \$69 per day.

⁴⁸FAMOUS RWANDANS

Kigeri IV Rwabugiri (d.1895) was one of the most famous rulers of the precolonial Rwanda kingdom. Grégoire Kayibanda (1924–76), the first president of independent Rwanda, studied for the priest-

hood and became a teacher. He founded Parmehutu, the party that led the move to independence. Juvénal Habyarimana (1937–94) became president in July 1973 and remained in office until 1994, when a new government was established with Pasteur Bizimungu (b.1951) as president. Paul Kagame (b.1957), the founder of the Rwandese Patriotic Front and president of the country, is most well known for his role on the Rwandan genocide in 1994, and his destabilising role in the Second Congo War.

⁴⁹DEPENDENCIES

The Republic of Rwanda has no territories or colonies.

⁵⁰BIBLIOGRAPHY

- Adelman, Howard and Astri Suhrke, (eds.). *The Path of a Genocide: the Rwanda Crisis from Uganda to Zaire*. New Brunswick, N.J.: Transaction Publishers, 1999.
- Carr, Rosamond Halsey. Land of a Thousand Hills: My Life in Rwanda. New York: Viking, 1999.
- Chrétien, Jean-Pierre. *The Great Lakes of Africa: Two Thousand Years of History*. New York: Zone Books, 2003.
- Des Forges, Alison Liebhafsky. "Leave None to Tell the Story": Genocide in Rwanda. New York: Human Rights Watch, 1999.
- Dorsey, Learthen. *Historical Dictionary of Rwanda*. Metuchen, N.J.: Scarecrow Press, 1994.

. *Historical Dictionary of Rwanda* [computer file]. Boulder, Colo.: netLibrary, Inc., 2000.

- Education in Rwanda: Rebalancing Resources to Accelerate Post-Conflict Development and Poverty Reduction. Washington, D.C.: World Bank, 2004
- Jennings, Christian. Across the Red River: Rwanda, Burundi, and the Heart of Darkness. London: Phoenix, 2001.
- McElrath, Karen (ed.). *HIV and AIDS: A Global View*. Westport, Conn.: Greenwood Press, 2002.
- Nyankanzi, Edward L. *Genocide: Rwanda and Burundi*. Rochester, Vt.: Schenkman Books, 1998.
- Press, Robert M. *The New Africa: Dispatches From a Changing Continent*. Gainesville: University Press of Florida, 1999.
- Scherrer, Christian P. Genocide and Crisis in Central Africa: Conflict Roots, Mass Violence, and Regional War. Westport, Conn.: Praeger, 2002.
- Turner, Pamela S. *Gorilla Doctors: Saving Endangered Great Apes*. Boston: Houghton Mifflin, 2005.
- Uvin, Peter. *Aiding Violence: the Development Enterprise in Rwanda*. West Hartford, Conn.: Kumarian Press, 1998.
- Zeilig, Leo and David Seddon. *A Political and Economic Dictionary of Africa*. Philadelphia: Routledge/Taylor and Francis, 2005.



SÃO TOMÉ AND PRÍNCIPE

Democratic Republic of São Tomé and Príncipe República Democrática de São Tomé e Príncipe



CAPITAL: São Tomé

FLAG: The flag consists of three unequal horizontal stripes of green, yellow, and green; there is a red triangle at the hoist, and two black stars on the yellow stripe.

ANTHEM: Independéncia Total (Total Independence).

MONETARY UNIT: The dobra (DB) is equal to 100 centimos. There are coins of 50 centimos and 1, 2, 5, 10, and 20 dobras, and notes of 50, 100, 500, and 1,000 dobras. DB1 = \$0.00010 (or \$1 = DB10,414.2) as of 2005.

WEIGHTS AND MEASURES: The metric system is used.

HOLIDAYS: New Year's Day, 1 January; Martyrs' Day, 4 February; Labor Day, 1 May; Independence Day, 12 July; Armed Forces Day, first week in September; Farmers' Day, 30 September. The principal Christian holidays also are observed.

TIME: GMT.

¹LOCATION, SIZE, AND EXTENT

São Tomé and Príncipe, the smallest country in Africa, lies in the Gulf of Guinea, about 360 km (225 mi) off the west coast of Gabon. The nation has an area of 1,001 sq km (386 sq mi). Comparatively, the area occupied by São Tomé and Príncipe is slightly less than 5.5 times the size of Washington, D.C. São Tomé extends about 49 km (30 mi) NNE–ssw and 29 km (18 mi) ESE–WNW. Príncipe has a length of approximately 21 km (13 mi) SSE–NNW and a width of 15 km (9 mi) ENE–WSW.

São Tomé and Príncipe's capital city, São Tomé, is located on the northeast coast of the island of São Tomé.

²TOPOGRAPHY

The islands form part of a chain of extinct volcanoes and are both quite mountainous. Pico de São Tomé, the highest peak on São Tomé, is 2,024 m (6,640 ft) above sea level. Most other peaks rise to only a little more than half that height. Príncipe's plateau area, extending along the northwestern coast, is larger than that of São Tomé. Pico de Príncipe is Príncipe's tallest mountain, reaching 948 m (3,109 ft) above sea level.

³CLIMATE

The islands are tropical, but temperature varies a good deal with altitude. Coastal temperatures average around 27°C (81°F), but the mountain regions average only 20°C (68°F). Seasons are distinguished more by a change in precipitation than by a change in temperature. From October to May, the northern regions of São Tomé and Príncipe receive between 100 and 150 cm (40 to 60 in) of rain. The southern portions receive about 380 to 510 cm (150 to 200 in).

⁴FLORA AND FAUNA

Except for the coastal flatlands where cocoa and coffee plantations predominate, São Tomé and Príncipe are dominated by forest-land. Above 1,370 m (4,500 ft), the tropical rain forest changes to cloud-mountain forest. There is little livestock, but domestic fowl are abundant.

⁵ENVIRONMENT

Water and land pollution are the most significant problems in São Tomé and Príncipe. The purity of the nation's water supply is questionable due to the lack of adequate water treatment systems. The nation's forests are also threatened due to overuse and there is no regulatory policy to regulate their preservation. The nation's cities are threatened by inadequate sewage treatment. Soil erosion and soil exhaustion are other major environmental problems.

According to a 2006 report issued by the International Union for Conservation of Nature and Natural Resources (IUCN), the number of threatened species included 3 types of mammals, 10 species of birds, 1 type of reptile, 3 species of amphibians, 7 species of fish, 1 type of mollusk, 1 species of other invertebrate, and 35 species of plants. Threatened species include the São Tomé shorttail, São Tomé sunbird, the West African seahorse, and at least six species of sharks.

⁶POPULATION

The population of São Tomé and Príncipe in 2005 was estimated by the United Nations (UN) at 153,000, which placed it at number 175 in population among the 193 nations of the world. In 2005, approximately 4% of the population was over 65 years of age, with another 38% of the population under 15 years of age. There were 99 males for every 100 females in the country. According to the

UN, the annual population rate of change for 2005–2010 was expected to be 2.5%, a rate the government viewed as too high. The projected population for the year 2025 was 225,000. The overall population density was 159 per sq km (413 per sq mi), but about 94% of the total populace lives on São Tomé.

The UN estimated that 38% of the population lived in urban areas in 2005, and that urban areas were growing at an annual rate of 2.87%. The capital city, São Tomé, had a population of 54,000 in that year. Santo António is the largest town on Príncipe.

⁷MIGRATION

Historically, São Tomé and Príncipe received a substantial flow of what was allegedly temporary immigration in the form of contract labor. The serviçais, as they were called, came largely from Angola and Mozambique to work on the cocoa plantations; many were never repatriated. More recently, plantation labor has come from drought-stricken Cape Verde. Before 1974, Cape Verdeans were subsidized by the Portuguese government to settle on São Tomé and Príncipe in an effort to boost the islands' plantation economy. After the April 1974 revolution in Portugal and the coming of independence to the Portuguese territories, almost all the 3,000-4,000 European settlers left, while several hundred Angolans fled to São Tomé. Subsequently, more than 10,000 São Toméan exiles returned from Angola, and most Cape Verdeans left São Tomé. In 2000 the number of migrants totaled 7,000. In 2005, the net migration rate was an estimated -2.51 migrants per 1,000 population. The government views the migration levels as satisfactory.

⁸ETHNIC GROUPS

Most of the island's permanent residents are Fôrros, descendants of the Portuguese colonists and their African slaves, who came from Gabon and the Guinea coast. Along the southeast coast of São Tomé lives a group called the Angolares, the descendants of Angolan slaves, shipwrecked in the 16th century, who established independent fishing communities. Others include the mestiço, serviçais (contract laborers from Angola, Mozambique, and Cape Verde), tongas (children of serviçais born on the islands), and Europeans, primarily Portuguese.

9LANGUAGES

Portuguese, the official language, is spoken in a Creole dialect that reveals the heavy influence of African Bantu languages.

¹⁰ RELIGIONS

Christianity is the dominant religion, with Roman Catholics constituting about 80% of the total population and Protestants constituting about 15%. The primary Protestant groups are Evangelicals (about 3.4% of the population), New Apostolic (2%), and Seventh-Day Adventists (1.8%). Approximately 3% of the population are Muslim. About 2% are atheist. A very small number of people practice forms of witchcraft, but this is considered more of a custom than a religion and practitioners are often adherents of one of the other major religions. Certain Christian holidays are cel-

ebrated as national holidays. The constitution provides for religious freedom.

¹¹TRANSPORTATION

Transportation networks on São Tomé and Príncipe reflect the plantation economy. There were approximately 320 km (199 mi) of roadways in 2002. Surfaced roads, about 218 km (135 mi), serve principally to bring export crops to the port towns. Schooners are the main means of transportation for people living far from town. São Tomé and Santo António are the main ports; large freighters must be unloaded from their anchorage by barge because the ports are not deep enough to accommodate them. The Merchant Marine reported 15 ships of 1,000 GRT or more, totaling 79,490 GRT in 2005.

In 2004, there were two airports, both with paved runways. The international airport at São Tomé is serviced principally by the Angolan airline Transportes Aéreos de Angola, although Transportes Aéreos Portugueses and Aeroflot make occasional stops. Equatorial Airline of São Tomé and Príncipe, a government joint venture with a private European airline, flies to Príncipe and Libreville, Gabon. In 2001 (the latest year for which data is available), 35,100 passengers were carried on scheduled domestic and international flights.

¹²HISTORY

São Tomé and Príncipe were probably uninhabited volcanic islands when the Portuguese landed there in 1471. In 1485, São Tomé was made a donatário (concession) of João de Paiva; the donatário provided for de Paiva to administer and profit by his administration of São Tomé according to Portuguese law. Subsequently, São Tomé served as a slave station.

The islands were settled by a group of Europeans and their African slaves. In 1493, 2,000 Jewish children were taken to São Tomé in an effort to populate the islands and raise the children as Christians, but by 1532 only 50 or 60 were left. It was Portuguese policy to deport its criminals, *degradados*, and orphans to remote colonial areas, and many of São Tomé's earliest male settlers came in this fashion. Female settlers were more often African slave women, and from the ensuing marriages a large mestiço population developed. A third group, separate from the European and mestiço populations, consisted of Angolares, descendants of shipwrecked Angolan slaves.

By the mid-16th century, the islands were Africa's leading exporter of sugar. São Tomé and Príncipe were taken over by the Portuguese crown in 1522 and 1573, respectively. Eventually, sugar lost its commercial importance, but in the early 19th century, two new cash crops, coffee and cocoa, were introduced, and by 1908 São Tomé had become the world's largest producer of cocoa. Plantation slavery or slave-like contract labor remained the basis of island labor for hundreds of years, and even when slavery formally ended in 1869, the plantations employed laborers "recruited" on "contract" from other areas of Portuguese-speaking Africa. In 1906, Henry Nevinson published his book, A Modern Slavery, which exposed the use of involuntary recruits, unacceptably high labor mortality, and poor work conditions on the islands. The outcry resulted in a boycott of São Tomé cocoa. The scandal occasioned some reforms, but oppressive conditions continued. As late as 1953, the governor of São Tomé ordered Portuguese troops to

open fire on striking plantation workers, leaving nearly 1,000 people dead, an action that aroused nationalist feeling.

A liberation group formed in the islands in 1960, but Portuguese control made it impossible to wage an effective guerrilla war. The organization, the Committee for the Liberation of São Tomé and Príncipe (later renamed the Movement for the Liberation of São Tomé and Príncipe—MLSTP), remained in exile in Gabon until it was recognized by Portugal in 1974 as the sole legitimate representative of the people of São Tomé and Príncipe.

Independence

An independence agreement was concluded between Portuguese and MLSTP negotiators on 26 November 1974, and a transitional government was installed on 21 December. On 12 July 1975, São Tomé and Príncipe achieved full independence. On the same day, Manuel Pinto da Costa, the secretary-general of the MLSTP, was inaugurated as the country's first president.


Following an alleged plot to overthrow the government, about 1,500 troops from Angola and Guinea-Bissau were stationed on the islands in 1978 at Pinto da Costa's request. Soviet, East European, and Cuban personnel were also reportedly on the islands. In 1979, Prime Minister Miguel dos Anjos da Cunha Lisboa Trouvoada was arrested and charged with attempting to seize power. His post was assumed by Pinto da Costa, and the MLSTP was reported to be seriously split. In the early 1980s there was unrest on Príncipe, apparently provoked by separatists. By 1985, São Tomé and Príncipe had begun to establish closer ties with the West.

Multiparty Democracy Launched

In 1990, a new policy of *abertura*, or political and economic "opening," was adopted. It led to the legalization of opposition parties and direct elections with secret balloting. The secret police were purged and freedom of association and press were encouraged. A number of groups, many led by politicians in exile, united as the Party of Democratic Convergence-Group of Reflection (PDC-GR) and were led by Miguel Trovoada. An independent labor movement was launched and strikes were legalized. Abertura was also reflected in the evolution of a market economy and the privatization of state farms and enterprises.

On 20 January 1991, the nation held its first multiparty legislative elections. The former ruling party (MLSTP) was defeated by the PDC-GR. PDC-GR got 54.4% (33 seats) of the vote, the MLSTP 30.5% (21 seats), and the Democratic Opposition Coalition (CODO) 5.2% (1 seat). In the presidential election on 3 March 1991, Trovoada was elected unopposed. In 1992, the government imposed a strict structural adjustment program at the behest of the IMF and the World Bank, which increased the price of gasoline and depreciated the value of the currency by 40%. The measures prompted massive demonstrations and calls for the dissolution of the government headed by Prime Minister Daniel Lima dos Santos Daio. The parliament then appointed Norberto Alegre prime minister, who then formed a new government.

In 1993, the PDC-GR continued to dominate the central government, but partisan activity accelerated. The president and the prime minister, both PDC-GR, also became involved in a dispute over interpretation of the constitution on the separation of powers. In November, a joint communique by four opposition parties accused government of "leading the country towards a social explosion" and denounced its "authoritarian and repressive attitude."



LOCATION: São Tomé: 0°13′ n and 6°37′ E. Príncipe: 1°37′ n and 7°24′ E. TERRITORIAL SEA LIMIT: 12 miles.

By 1994, Trovoada was forced to again dissolve the government amid continued protests. The PDC-GR was increasingly seen as corrupt and complacent, but Trovoada was viewed with equal skepticism. After firing Alegre, Trovoada appointed a new prime minister from the PDC-GR, but the PDC-GR refused to acknowledge the president's right to do so, expelled the prime minister from the party, and refused to participate further with the government. In response, Trovoada announced new elections for 2 October 1994. The MLSTP won 27 seats; the PCD-GR, 14; and the Independent Democratic Action Party, 14. Carlos Alberto Monteiro Dias da Graça was appointed prime minister. Regional elections

were held on Príncipe in March 1995, resulting in a commanding majority for the MLSTP.

A bloodless coup in August 1995 led by five Army officers temporarily disbanded the government, but international pressure reversed the coup and by year's end, a new government of national unity was created, headed by Prime Minister Armindo Vaz d'Almeida. In June 1996, Trovoada won presidential elections, taking 52% of the vote to (MLSTP) Manuel Pinto Costa's 48% in a rerun. The election was deemed generally free and fair by international observers, despite allegations of an unconstitutional modification of the voter lists between the first and second rounds. In September, the prime minister resigned and was replaced, after much infighting, by Raul Vagner de Conceição Bragança Neto. In March 1998 the civil service went on strike, the first since independence, demanding payment of six months of wage arrears, but government coffers were then said to be empty. Demobilized soldiers threatened to destabilize the country, demanding financial benefits provided for by a pact that ended the 1995 coup.

In the 8 November 1998 election, the MLSTP took 31 of the 55 parliamentary seats. The ADI won 16 and the PCD-GR, 8 seats. After Trovoada's veto of the first cabinet, Prime Minister Guilherme Posser da Costa formed a government in January 1999, announcing an austerity program to relaunch the economy and end corruption.

On 3 September 2001, a relatively unknown wealthy businessman, Fradique Melo Bandeira de Menezes, became São Tomé and Príncipe's third president as the result of free and fair elections held in July. Barred from seeking a third term, President Trovoada needed a successor who would protect his political and financial interests. It was widely speculated that Trovoada and his son Patrice believed they could control de Menezes from behind the scenes. De Menezes adopted a widely popular platform, ran a successful campaign, and gained enough votes on the first round to defeat Manuel Pinto da Costa, the candidate of the Movimento de Libertacao de São Tomé e Príncipe-Partido Social Democrata (MLSTP-PSD).

Despite de Menezes' efforts to clean up government and to eradicate poverty, instability and corruption continued to undermine social and economic progress in the period 2002–2006. Much of the instability could be attributed to the islands' inherently unstable governance structure—there have been seven prime ministers since 2001—and to the intense political competition related to the discovery of oil, auctioning of oil blocks, and desire to control revenues.

In March 2002, legislative elections were held eight months ahead of schedule resulting in a divided parliament with no party winning a majority. The unity government formed afterwards, which had been agreed to prior to the election, proved fractious and weak. Efforts to strip the president of his powers including his right to renegotiate an oil agreement with Nigeria, were rebuffed. A decision to call for fresh legislative elections was reneged upon, and in April 2003, riots broke out resulting in one death and much damage to public property.

A military coup on 16 July 2003 led to the deposing of de Menezes, who was in Nigeria at the time, and the arrests of the senior members of government. However, the president and cabinet were reinstalled following international pressure and an agreement that a new government be formed with oversight over governmental

affairs by an international committee. In October, the first oil licensing round was held, but only one block was awarded to a consortium of American and Norwegian companies.

In September 2004, de Menezes dismissed the government of Maria das Neves over a corruption scandal. The successor government became embroiled in a similar scandal involving embezzlement at the government's aid agency, Gabinete de Gestao da Ajuda. Five more oil blocks were awarded in April 2005, but the process was marred by allegations of corruption in the adjudication process. A public sector strike in June 2005 led to the resignation of Vaz de Almeida; central bank governor Maria do Carmo Silveira was appointed the new prime minister. In July, President de Menezes called for a referendum on the country's constitutional form of government. The referendum sparked controversy, but had been agreed to as a condition in a memorandum of understanding signed by the president and party representatives in 2003. Nevertheless, on 24 November the National Assembly rejected the motion for a referendum by 45 votes to 5. General elections were held March 2006, with the coalition of MDFM-PCD winning 37% of the vote and 23 seats in the National Assembly; Tome Vera Cruz became the prime minister on 21 April 2006. MDFM is the Force for Change Democratic Movement (MDFM) and PCD is the Party for Democratic Covergence.

¹³GOVERNMENT

On 12 July 1975, São Tomé and Príncipe, formerly considered overseas territories of Portugal, became an independent democratic republic. The constitution, drafted by a constituent assembly, took effect on 12 December 1975. The president was chief of state, elected by the 40-member National Assembly for a term of four years. The prime minister, who was elected to a five-year term by the National Assembly on the recommendation of the MLSTP, appointed and headed the cabinet. District popular assemblies elected in August 1985 chose the members of the National Assembly, which elected Pinto da Costa to a third term as president on 30 September 1985. The MLSTP had been the sole legal political party until 1990. A new constitution announced by da Costa in 1989, was adopted by the National Assembly in April 1990, approved in an August referendum, and went into force in September 1990.

Under the 1990 constitution, the president is elected for a maximum of two five-year terms, and is nominally in charge of foreign affairs and defense. The prime minister is chosen by the National Assembly and approved by the president. Members of the 55-member National Assembly serve a four-year term. Suffrage is universal at age 18. Parliamentary elections were held March 2006 with presidential elections scheduled for July 2006.

The power-sharing configuration of government presents a pattern for political conflict that appears to be well-established. Under the country's semi-presidential system, the president must form a government with the opposition. Both presidents Trovoada and de Menezes were embroiled in conflicts with parliament largely stemming from the vague constitutional separation of powers.

¹⁴POLITICAL PARTIES

On 15 October 1974, the government of Portugal recognized the Movement for the Liberation of São Tomé and Príncipe (Movimento de Libertação de São Tomé e Príncipe—MLSTP) as the sole

legitimate representative for the islands. The party, formed in exile in 1960, at a Pan-African conference in Ghana, originally called itself the Committee for the Liberation of São Tomé and Príncipe (Comité de Libertação de São Tomé e Príncipe—CLSTP). In 1965, CLSTP publicly demanded independence and economic reforms for the islands. At a conference in Guinea in 1972, the CLSTP changed its name to the MLSTP and moved its headquarters to Gabon. Until the declaration of 15 October 1974, the MLSTP remained partially underground and in exile, expressing itself through a legal party, the Pro-Liberation Movement Association, led by the poet Alda de Espírito Santo. After independence, the MLSTP became the only political party. Until 1991, Manuel Pinto da Costa was secretary-general of MLSTP and president of the republic.

With the legalization of opposition party activity, several politicians returned from exile to organize their followers. Miguel Trovoada, an MLSTP founder who had been exiled after challenging da Costa's leadership, formed the Democratic Convergence Party-Group of Reflection (PCD-GR) and, in the 1991 elections, it captured control of the National Assembly and the presidency. The Democratic Opposition Coalition (CODO) and the Christian Democratic Front (FDC), and other parties together captured 15% of the vote for the legislature.

In December 1992, the MLSTP came back to score a series of landslide victories in municipal and regional elections. It took control of six of the eight regional governing bodies. In the 1994 elections, the MLSTP solidified its control, taking 27 of the 55 seats. The PDC-GR took 14, as did the Independent Democratic Action Party. Only 42% of registered voters turned up. There was a bloodless and short-lived coup amid massive popular unrest due to wage stagnation in 1995. The military leaders held power only briefly before returning the civilian government to power. In 1996, a government of national unity headed by Prime Minister Armindo Vaz d'Almeida was inaugurated.

Nine parties contested the 8 November 1998 parliamentary elections. The MLSTP further solidified it parliamentary grip to 31 seats. The Independent Democratic Action Party (ADI) increased its seats to 14, whereas the PCD-GR) got only 8 seats. São Tomé and Príncipe was one of 15 countries whose politicians formed the Union of African Parties for Democracy and Development (UAPDD) in Namibia in October 1998, aimed at promoting the interests of the continent.

In the July 2001 presidential elections, de Menezes benefited from the support of the Independent Democratic Action Party (ADI), the country's largest, but comparatively weak opposition, and five other political forces including the PCD, UNDP, Codo, PRD, and the PPP. Under the country's semi-presidential formula, the dominant parties in the parliament wield considerable powers. Therefore, although this coalition reflected the self-interests of the leaders of these political entities, it assured de Menezes of a constituency sufficient to score 56.3 % to 39 % of the vote over Pinto da Costa. Three other opposition figures took 5% of the vote.

On 3 March 2002, São Toméans went to the polls to elect a new parliament. The results ended in a deadlock for the MLSTP-PSD, which gained 39.6% of the vote, and Force for Change Democratic Movement (MDFM-PCD), which took 39.4% of the ballots. Ue-Kedadji coalition received 16.2%. The number of seats by party was: MLSTP-PSD 24, MDFM-PCD 23, Ue-Kedadji coalition 8.

In the run-up to the March 2006 elections, the two main opposition parties—the Force for Change Democratic Movement (MDFM) and the Party for Democratic Convergence (Partido de Convergencia Democrática—PCD) announced a renewal of their alliance. It remained to be seen whether smaller parties would join them. The Ue-Kedadji coalition (comprised of the ADI, PRD, Uniao Nacional para Democracia e Progresso—UNDP, Codo, and Partido Popular do Progresso—PPP remained split over the announcement by the ADI in October 2005 that it intended to contest the elections on its own. An outright victory by the MLSTP-PSD, which had been predicted, and which would have ensured a more stable governance arrangement, was not realized in the March 2006 elections. Instead, the MDFM-PCD won 37% of the vote and 23 seats to MLSTP's 28.9% and 19 seats. ADI won 20% and 12 seats.

¹⁵LOCAL GOVERNMENT

São Tomé and Príncipe is divided into two provinces, corresponding to the two islands, and seven counties, of which six are on São Tomé, each governed by its own assembly. Príncipe was granted political and administrative autonomy, which it has exercised since 29 April 1995.

¹⁶JUDICIAL SYSTEM

The accord signed on 26 November 1974 between the Portuguese government and the MLSTP served as the legal code in the islands until 12 December 1975, when a new constitution was formally implemented.

The present legal system, based on Portuguese law and customary law, provides for an independent judiciary and affords litigants in civil cases the right to a fair public trial and a right to appeal. It affords criminal defendants a public trial before a judge as well as legal representation. A shortage of trained lawyers, however, makes implementing this right difficult. The highest court is the Supreme Court, which is appointed by and accountable to the National Assembly.

¹⁷ARMED FORCES

A small citizen's army was formed by the MLSTP government after Portuguese troops were withdrawn. There are also several hundred Angolan troops.

¹⁸INTERNATIONAL COOPERATION

São Tomé and Príncipe, admitted to the United Nations on 16 September 1975, takes part in ECA and several nonregional specialized agencies, such as the FAO, the World Bank, the ILO, UNESCO, UNIDO, and the WHO. The nation is also a member of the ACP Group, the African Development Bank, G-77, the Alliance of Small Island States (AOSIS), the New Partnership for Africa's Development (NEPAD), and the African Union. The country has observer status in the WTO. São Tomé and Príncipe is part of the Nonaligned Movement. In environmental cooperation, the nation is part of the Convention on Biological Diversity, CITES, the

Montréal Protocol, MARPOL, and the UN Conventions on the Law of the Sea, Climate Change, and Desertification.

¹⁹ECONOMY

São Tomé and Príncipe is one of the poorest countries in the world. It is not self-sufficient in food, and imports 90% of its supply. The economy is based on cocoa-producing plantation agriculture, but the fall of cocoa prices since the early 1980s has created serious problems for the government. One consequence of the price decline was the abandonment of postindependence socialist-style economic policies in favor of market-style policies.

Since 1987, economic policy was driven by a World Bank and IMF-sponsored structural adjustment program with the objective of weaning the economy of its dependence on cocoa exports and foodstuff imports. Since 1991, the government has imposed fiscal and economic austerity measures, continued to devalue the currency, reformed the banking sector, raised electricity and fuel prices, and continued to privatize the nonagricultural sector. In 2000, the country became eligible for \$200 million in debt relief under the IMF/World Bank Heavily Indebted Poor Countries (HIPC) initiative, and international donors pledged additional aid in 2001. The country was expected to benefit from another round of HIPC debt relief in 2006, to help bring down the \$300 million debt burden. In 2005, the government signed on to a new three-year IMF Poverty Reduction and Growth Facility (PRGF) program worth \$4.3 million.

Although the economy contracted in real terms in 1990 and 1991, slow growth resumed in 1992 and continued through the rest of the 1990s. It stood at 4% in 2001, and had risen to an estimated 6% by 2005. Offshore oil production, the diversification of agriculture, and the promotion of tourism were the government's goals for economic growth in 2006. The development of petroleum resources in its territorial waters in the oil-rich Gulf of Guinea, in a 60–40 split with Nigeria, leaves São Tomé and Príncipe optimistic about the future. The first production licenses were sold in 2004, although a dispute over licensing with Nigeria delayed São Tomé and Príncipe's receipt of more than \$20 million in signing bonuses for almost a year.

²⁰INCOME

The US Central Intelligence Agency (CIA) reports that in 2005 São Tomé and Príncipe's gross domestic product (GDP) was estimated at \$214.0 million. The CIA defines GDP as the value of all final goods and services produced within a nation in a given year and computed on the basis of purchasing power parity (PPP) rather than value as measured on the basis of the rate of exchange based on current dollars. The per capita GDP was estimated at \$1,200. The annual growth rate of GDP was estimated at 6%. The average inflation rate in 2005 was 15.1%. It was estimated that agriculture accounted for 16.7% of GDP, industry 14.8%, and services 68.4%.

According to the World Bank, in 2002 remittances from citizens working abroad totaled \$1 million or about \$6 per capita and accounted for approximately 2.0% of GDP.

It was estimated that in 2004 about 54% of the population had incomes below the poverty line.

²¹LABOR

Agriculture and fishing support most of the population. Laborers for the plantation sector come from mainland Africa and Cape Verde on a contract basis; Angola, Mozambique, and Nigeria are the major sources of contract labor. Plantation laborers gained a 400% wage increase on the eve of independence. Soon after, labor disruptions and the reorganization of production reduced the output of plantation crops. There is no numerical data available as to the size of the country's workforce, its occupational breakdown, or the unemployment rate.

Unemployment can reach up to 50% of the workforce, largely because of the unpopularity of plantation work among the Fôrros. Unrelated to the former sole union (an affiliate of the MLSTP), or any political party, the Independent Union Federation (IUF) was formed in 1992 to take advantage of freedom of association provisions now in the constitution. Workers may organize and bargain collectively. However, the IUF has had little luck in organizing the workers on the large state-owned plantations. The government remains the primary mediator for labor, even though privatization has reduced the relative role of the government as an employer.

While the minimum age for employment is legally set at 18, children occasionally do work, especially on state-run plantations. Conditions on the largest state-owned plantations—the nation's largest job sector—have been described as "medieval." The free housing and medical care, which the workers are promised, are inadequate. Food and clothing, supposed to be provided at low cost in "company stores," are typically more expensive than on the open market. Safety and health regulations are ineffectually enforced. The minimum wage is legally set at \$14 per month. The workweek is set at 40 hours, but this is only practiced in the modern economic sector.

²²AGRICULTURE

Plantation agriculture has long dominated the economy of the islands. In 2003, there were 55,000 hectares (96,400 acres) of farmland planted with permanent and seasonal crops. Before nationalization in 1975, private companies owned more than 80% of the arable land. Their plantations were managed by São Tomé mestiços, Cape Verdeans, and São Tomé Europeans. The rest of the arable land was owned by about 11,000 small proprietors. The nationalization law limited the private holdings to 100 hectares (247 acres) and reorganized 29 plantations into 15 state companies. In 1985, however, the government began legally recognizing the right of individual families to cultivate land within the state plantations. The two largest plantations were leased to European management in 1986.

A variety of microclimates enables the cultivation of diverse tropical crops, but soils are especially suited for cocoa (introduced from Brazil in the late 19th century), which is the major export crop. About half of all cultivated land is used for cocoa production. Labor disruptions, a reduced workweek, inadequate investment in repair and maintenance, and the use of worktime to conduct management and cooperative training programs combined to lower the cocoa output from 10,000 tons in 1975 to 3,900 tons in 1987. Production of cocoa was about 3,500 tons in 2004. Cocoa exports accounted for about 90% of export earnings. Coconuts are the second most important crop; production in 2004 totaled

about 28,500 tons. Other agricultural products in 2004 were palm kernels, 2,000 tons; bananas, 27,900 tons; cassava, 5,800 tons; and cinnamon, 30 tons.

Since 1990, economic policy has been driven by a World Bank and IMF-sponsored structural adjustment program aimed at diminishing the dependence on cocoa exports and food imports. The program called for fundamental land reform and accompanying measures to stimulate cultivation of food crops for local consumption.

²³ANIMAL HUSBANDRY

The livestock sector, largely pigs, was plagued by African swine fever once in 1979 and again in 1992, necessitating the destruction of the entire herd of some 30,000 animals. Disease severely affected chicken and egg production in 1993. There is no tsetse-borne disease in São Tomé, but production is limited by tuberculosis. In 2005 there were an estimated 4,600 head of cattle, 3,000 sheep, 5,000 goats, and 2,500 pigs.

²⁴FISHING

The Angolare community of São Tomé supplies fish to the domestic market. In 2003, the catch was 3,283 tons. Between 1976 and 1983, substantial investments were made in fishing by the government, but the investment has not significantly contributed to GDP; rather, it has exacerbated a nearly unsustainable debt service burden. European Union (EU) vessels catch tuna in island waters under license. There are also fishing agreements with Angola and Portugal. Foreign assistance has focused more recently on artisanal fishing.

²⁵FORESTRY

About 27% of São Tomé and Príncipe is covered with primary, though inaccessible, forest. Wood is used on the plantations for fuel to dry cocoa beans and elsewhere as a building material. Unrestricted cutting has been the rule in spite of the legal sanctions against it. In 1993, new forest regulations were issued and guards were trained to enforce them. Reforestation and scientific foresting have been enforced to avoid further loss. Roundwood removals were estimated at 9,000 cu m (317,700 cu ft) in 2004.

²⁶MINING

The mineral industry was not significant in the islands, and mineral wealth remained largely unexplored. Lime deposits were exploited for the local market, and small clay and stone open-pit operations supplied the construction industry.

²⁷ENERGY AND POWER

Hydroelectric facilities are on the Contador River on São Tomé. About 60% of São Tomé's 0.14 million kWh of electric power in 2002 were produced by hydroelectricity; the rest was thermal. Total installed capacity in the islands was 10,000 kW in 2002. Demand for electric power in 2002 totaled 0.013 million kWh. Most of São Tomé is electrified, but only a quarter of the nation's households have electricity.

São Tomé has no proven reserves of oil, natural gas, or coal, nor any refining capacity. All fossil fuel needs are met by imports of refined oil products. In 2002, imports and demand each averaged 630 barrels per day. Distillates and gasoline comprised the bulk

of these imports, at 430 barrels per day and 140 barrels per day, respectively.

²⁸INDUSTRY

São Tomé has very little industry; the industrial sector constituted only 14.8% of the GDP in 2005. Light construction items—textiles, soap, beer, fish, bread, and palm oil—are produced on the islands. Manufacturing declined by two-thirds between 1987 and 1998, while industry as a whole grew. The development of oil resources in its territorial waters promises a new addition to the industrial sector. In January 2006, Chevron Corp. began exploration drilling in the Gulf of Guinea on a block jointly owned by São Tomé and Nigeria.

²⁹SCIENCE AND TECHNOLOGY

The Ministry of Agriculture maintains a library in São Tomé. The Center of Technical and Scientific Documentation, also in São Tomé, has an extensive library of specialized documents on agriculture and fisheries.

³⁰DOMESTIC TRADE

The landholding population of São Tomé and Príncipe grows some produce for the local market, but not on a large scale. Similarly, the Angolare population of São Tomé supplies fish to the local market. However, domestic agriculture and industry are not sufficient to fully supply local consumption, causing the country to rely heavily on imports for most goods. The port towns of São Tomé and Santo António are the principal commercial and distribution centers.

Business hours are Monday through Friday, 7:30 AM to 4:30 PM

³¹FOREIGN TRADE

São Tomé and Príncipe's trade balance depends on price levels for cocoa, which accounts for about 90% of export earnings. Copra is also exported. The value of imports was four times that of exports in 2006. The leading imports are machinery and electrical equipment, food, and petroleum products.

In 2004, the country's primary export partners were: the Netherlands (37.3%); China (12.8%); Belgium (7.6%); Germany (6.6%); Poland (5.3%); France (5%); and Brazil (4.1%). The ma-

$\label{eq:principal Trading Partners - São Tomé and Príncipe (2003)} Principal Trading Partners - São Tomé and Príncipe (2003)$

(In millions of US dollars)

6.6 2.6 2.4 1.0	42.2 0.2 26.8 4.9	-35.6 2.4 -24.4 -3.9
2.4	26.8	-24.4
1.0	19	-3.0
	7.5	-3.5
0.3	0.6	-0.3
0.2		0.2
0.1	4.2	-4.1
0.1	0.2	-0.1
	0.2 0.1	0.2 0.1 4.2

(...) data not available or not significant.

SOURCE: 2003 International Trade Statistics Yearbook, New York: United Nations, 2004.

jor import partners were: Portugal (52.3%); Germany (9.5%); the United States (6%); the Netherlands (4.8%), South Africa (4.3%); and Belgium (4.1%).

³²BALANCE OF PAYMENTS

Since the country cannot supply enough food and clothing for its own people, imports remain high, while export revenues vary according to world agricultural prices. There is also an outflow of remittances for workers employed under contract from abroad.

In 2005, exports were valued at an estimated \$8 million, with imports valued at \$38 million. That year, the current-account balance was estimated at -\$19 million.

³³BANKING AND SECURITIES

The Banco Nacional de São Tomé e Príncipe is the central bank and also handles commercial banking. The Caixa de Crédito is a government savings and loan institution serving industry, agriculture, and housing. There is also a postal savings bank. There is no stock exchange.

In mid-February 1997, the central bank announced it would circulate new banknotes and coins worth \$29 million during the second quarter of 1997, with higher denominations. The new money has become necessary due to persistent high inflation. Inflation reached 20% in 1998. In 1999, several senior central bank officials were dismissed in connection with the embezzlement of \$1 million. The bank governor himself was dismissed on suspicion of corruption, and a government investigation of the bank led to the resignation of a finance minister.

The International Monetary Fund reports that in 2001, currency and demand deposits—an aggregate commonly known as M1—were equal to \$10.8 million. In that same year, M2—an aggregate equal to M1 plus savings deposits, small time deposits, and money market mutual funds—was \$17.8 million. The discount rate, the

In millions of US dollars)			
Current Account			-22.8
Balance on goods		-22.9	
Imports	-28.0		
Exports	5.1		
Balance on services		-0.0	
Balance on income		-4.7	
Current transfers		4.9	
Capital Account			12.1
Financial Account			3.7
Direct investment abroad			
Direct investment in São Tomé and	d Príncipe	3.0	
Portfolio investment assets			
Portfolio investment liabilities			
Financial derivatives			
Other investment assets		-0.3	
Other investment liabilities		0.9	
Net Errors and Omissions			-0.0
Reserves and Related Items			7.0
) data not available or not significa	ant.		

interest rate at which the central bank lends to financial institutions in the short term, was 15.5%.

³⁴INSURANCE

A national insurance and reinsurance company was founded in 1980. There is also an insurance fund for civil servants.

³⁵PUBLIC FINANCE

In 1987, the government instituted an IMF structural adjustment program to encourage private sector growth. This goal has been the focus of economic reform since the early 90s. São Tomé and Príncipe has traditionally received foreign aid from the UN Development Program, the World Bank, the EU, Portugal, Taiwan, and the African Development Bank. In late 2000, the country qualified for enhanced debt relief through the IMF's Heavily Indebted Poor Countries (HIPC) Initiative.

The US Central Intelligence Agency (CIA) estimated that in 2005 São Tomé and Príncipe's central government took in revenues of approximately \$26.3 million and had expenditures of \$59.4 million. Revenues minus expenditures totaled approximately -\$33.09 million. Total external debt was \$318 million.

³⁶TAXATION

Export and import taxes, customs duties, and sales tax are the main sources of revenue from taxation. Income tax accounted for only 7% revenue in 1985. In 1997, the government began a program to improve tax collection. In 2002, remarkable increases in tax revenue were reported. A larger issue was the politics of allotting the country's offshore oil fields for development. Production was projected to begin in 2006 or 2007, bringing a new level of wealth. In July 2003, the military took over the government while the president was out of the country.

³⁷CUSTOMS AND DUTIES

All imports require a license. Customs duties are levied, but recent information on rates and dutiable items is not available. In 1987, a state enterprise marketed all exports and imports of 12 basic commodities.

³⁸FOREIGN INVESTMENT

Since independence, investments have been minimal. An investment code adopted in 1986 allows free transfer of profits, dividends, and liquidated assets, as well as exemption from export duties. Some investors may qualify for tax and import-duty exemptions. As of 2005, investors had to pay 27.4% of gross profit in taxes.

In 1999, the government granted Island Oil Exploration Limited the right to develop an offshore logistics center and port to support future oil and gas operations. The government also hopes for investment in the tourism sector. From 1997 to 2000, annual foreign direct investment (FDI) inflow increased from \$100,000 to \$2.2 million. In 2001, FDI inflow declined to \$1.1 million. FDI as a percentage of GDP rose from 8.17% in 2000 to 16.81% in 2003. In 2003, the total stock of inward FDI was \$28 million.

³⁹ECONOMIC DEVELOPMENT

With the help of the United Nations Development Programme, the government hopes to stabilize cocoa production through long-lease arrangements with private-sector management companies. A shift to black pepper and arabica coffee could revitalize the coffee sector. Food self-sufficiency depends on the success of the government's policy of turning fringe cocoa land over to mixed-agriculture family farmers. Projects to export plantains, cocoyam, and citrus fruits to Gabon are under study. The pork herds are to be reestablished. The fishing, forestry, and tourist industries are being revitalized. The government plans to promote the development of additional food-processing and construction material industries, as well as to improve the paved road network.

A three-year International Monetary Fund (IMF) agreement approved in 2000 provided for the reduction of public service employees, the organization of ports and customs, and the privatization of government industry, in order to help alleviate the growing debt. Also in 2000, the country became eligible for \$200 million in debt service relief under the IMF/World Bank Heavily Indebted Poor Countries (HIPC) initiative. São Tomé expected to benefit from an addition round of HIPC debt relief in 2006. In 2005, the country signed on to a \$4.3 million three-year IMF Poverty Reduction and Growth Facility (PRGF) program. Privatization of the state-owned agricultural and industrial sectors has been a government priority. The development of petroleum resources in the Gulf of Guinea began in 2004 with the sale of production licenses. In January 2006, Chevron Corp. began exploration drilling on a block jointly owned by São Tomé and Nigeria.

⁴⁰SOCIAL DEVELOPMENT

A national social security system was initially set up in 1979, and was amended in 1990. Old age, disability, and survivorship benefits are paid to all employed persons, including civil service and the military. There are also sickness and maternity benefits, worker's compensation, and a voluntary program for the self-employed. Retirement is set at age 62 for men and age 57 for women.

Women enjoy constitutional equality with men, and some have been government ministers, but in general they are limited to a subordinate role by the traditional culture. Female literacy is much lower than that of men, and women are underrepresented in the professions. Traditional views inhibit women from seeking redress for domestic abuse and violence. Economic opportunities are further limited to women due to a very high teenage pregnancy rate.

Human rights were generally well respected, although the country suffers from an inefficient judicial system and harsh prison conditions.

⁴¹HEALTH

The government hopes that crop diversification will help alleviate malnutrition, which continues to plague the country. Tuberculosis is still present in the country. Approximately 57% of the country's children had been vaccinated against measles.

In 2004, there were an estimated 47 physicians, 127 nurses, 30 midwives, and 5 dentists per 100,000 people.

The mortality rate for children under five years old was 82 per 1,000 live births. The infant mortality rate was estimated at 43.11 per 1,000 live births in 2005 and life expectancy at 66.99 years. The total fertility rate was an estimated 5.9 children for each woman during her childbearing years. As of 2002, the crude birth rate and overall mortality rate were estimated at, respectively, 42.3 and 7.3 per 1,000 people.

⁴²HOUSING

Housing on the islands varies greatly, from the estate houses of the plantation headquarters to the thatch huts of the plantation laborers. Some town buildings are wooden; others are mud block with timber, as are plantation-labor dormitories. At the 2001 census, there were about 33,887 occupied dwellings. Of these, about 35% were built in 1975 or earlier. Wood, cement, and zinc are the most common building materials for walls, floors, and roofs.

⁴³EDUCATION

The school system before independence was basically the same as that of Portugal. Schooling is compulsory for four years only. Primary education is for four years and secondary has two stages: the first five years are followed by two more years. In 2001, about 25% of children between the ages of three and six were enrolled in some type of preschool program. Primary school enrollment in 2003 was estimated at about 98.5% of age-eligible students. The same year, secondary school enrollment was about 28.9% of age-eligible students. It is estimated that about 61% of all students complete their primary education. The student-to-teacher ratio for primary school was at about 32:1 in 2003.

The Polytechnic Institute of São Tomé and Príncipe is a public institution, established in 1997. A private institution, Instituto Universitario de Contabilidade, Administracao e Informatica, was established in 1993. The adult literacy rate for has been estimated at about 79.3%, with 85% for men and 62% for women.

⁴⁴LIBRARIES AND MUSEUMS

São Tomé maintains libraries at the Center for Technical and Scientific Documentation (45,000 volumes) and the national assembly (1,000 volumes). A general National Museum was founded in 1976 and located in the Fortress of Saint Sebastian, constructed in 1585. Its exhibits are mainly of African and religious art.

⁴⁵MEDIA

In 2003, there were about 7,000 mainline telephones in use, with an additional 4,800 cellular phone subscribers.

The national government operates radio and television broadcasts in Portuguese. There were no independent radio or television stations as of 2005, but there is no law forbidding them. The Voice of America, Radio International Portugal, and Radio France International all rebroadcast locally. In 2002, there were five FM and one AM radio stations and two television stations. In 1997, there were about 38,000 radios and 23,000 television sets in use throughout the country. In 2003, there were 1,069 Internet hosts serving about 15,000 Internet subscribers.

In 2004, there were two government-owned newspapers. The *Diario da Republica* (1995 circulation: 500) is published weekly by

the government. *Noticias São Tomé e Príncipe* is also a weekly, with a 1995 circulation of 900. There were six independent papers and newsletters in 2004, publishing monthly or bimonthly.

The constitution provides for the freedoms of speech and of the press and the government generally respects these rights in practice.

⁴⁶ORGANIZATIONS

Cooperative movements sponsored by the MLSTP function as part of the government's economic development program. The Youth Movement for the Liberation of São Tomé and Príncipe is a major youth organization for youth ages 15 to 24. There are some sports associations, such as the São Tomé and Príncipe Athletic Federation (track and field) and the São Tomé and Príncipe Football Federation. There are YMCA/YWCA branches in the country. The Red Cross and Caritas also have national chapters.

⁴⁷TOURISM, TRAVEL, AND RECREATION

São Tomé and Príncipe's scenic beauty, wildlife, and unique historic architecture have the potential to attract tourists, but even though the islands have been a port of call for voyagers for centuries. Tourist facilities are minimal and restricted largely to the port towns and their environs. The first tourist hotel opened in 1986 and the government has encouraged greater private investment in the tourist sector. Two sports facilities opened in 1992. São Tomé has beautiful white sand beaches and a number of cof-

fee and cocoa plantations to explore. All visitors must have visas. A yellow fever vaccination certificate is required if traveling from an infected area.

⁴⁸FAMOUS SÃO TOMÉANS

Rei Amador (d.1596), who rebelled against the Portuguese and almost overran the island in 1595, is a national hero. Alda de Espírito Santo (b.1926) is a poet and nationalist leader. Manuel Pinto da Costa (b.1937), the secretary-general of the MLSTP, became the country's first president on 12 July 1975, a post he held until his party was defeated in the elections of 1991. Miguel Trovoada (b.1936) succeeded Manuel Pinto da Costa as president; he served until 2001. Fradique de Menezes (b.1942) began his presidency in 2001.

⁴⁹DEPENDENCIES

São Tomé and Príncipe has no territories or colonies.

⁵⁰BIBLIOGRAPHY

Garfield, Robert. A History of São Tomé and Príncipe Island, 1470–1655: The Key to Guinea. San Francisco: Mellen Research University Press, 1992.

Shaw, Caroline. São Tomé and Príncipe. Oxford: Clio, 1994.

Zeilig, Leo and David Seddon. *A Political and Economic Dictionary of Africa*. Philadelphia: Routledge/Taylor and Francis, 2005.





SENEGAL

Republic of Senegal République du Sénégal

CAPITAL: Dakar

FLAG: The flag is a tricolor of green, yellow, and red vertical stripes; at the center of the yellow stripe is a green star.

ANTHEM: Begins "Pincez, tous, vos koras, frappez les balafons" ("Pluck your koras, strike the balafons").

MONETARY UNIT: The Communauté Financière Africaine franc (CFA Fr) is the national currency. There are coins of 1, 2, 5, 10, 25, 50, 100, and 500 CFA francs, and notes of 50, 100, 500, 1,000, 5,000, and 10,000 CFA francs. CFA Fr1 = \$0.00191 (or \$1 = CFA Fr522.78) as of 2005.

WEIGHTS AND MEASURES: The metric system is the legal standard.

HOLIDAYS: New Year's Day, 1 January; Independence Day, 4 April; Labor Day, 1 May; Day of Association, 14 July; Assumption, 15 August; All Saints' Day, 1 November; Christmas, 25 December. Movable religious holidays include 'Id al-Fitr, 'Id al-'Adha', Milad an-Nabi, Good Friday, Easter Monday, Ascension, and Pentecost Monday.

TIME: GMT.

¹LOCATION, SIZE, AND EXTENT

Situated on the western bulge of Africa, Senegal has a land area of 196,190 sq km (75,749 sq mi), extending 690 km (429 mi) se–nw and 406 km (252 mi) Ne–sw. Comparatively, the area occupied by Senegal is slightly smaller than the state of South Dakota. It is bordered on the N and NE by Mauritania, on the E by Mali, on the S by Guinea and Guinea-Bissau, and on the w by the Atlantic Ocean. Its westernmost point is also that of the African mainland. On the NE the boundary is set by the Senegal River, and on the E by the Falémé River. Senegal surrounds the long, narrow Republic of The Gambia on three sides. The total boundary length of Senegal is 3,171 km (1,970 mi), of which 531 km (330 mi) is coastline.

Senegal's capital city, Dakar, is located on the Atlantic coast.

²TOPOGRAPHY

The northern part of the Senegal coast has dunes from Cap Vert to Saint-Louis, but to the south are muddy estuaries. Behind the coast is a sandy plain, which extends north to the floodplain of the Senegal River. The Casamance region in the south, isolated from the rest of Senegal by the Republic of The Gambia, is low but more varied in relief, while to the southeast lie the Tamgué foothills, which rise to a maximum altitude of 581 m (1,906 ft). Much of the northwest of Senegal (known as the Ferlo) is semidesert, but the center and most of the south, except for the forest of Casamance, are open savanna country. The major rivers—the Senegal, Saloum, Gambie, and Casamance—flow from east to west.

³CLIMATE

Temperatures are lowest along the coast and highest inland; rainfall is highest in the south and lowest in the north. The wet season, which lasts from June to October, is shorter in the north and longer in the south, especially near the southwest coast. The average

annual rainfall ranges from 34 cm (13 in) at Podor in the extreme north to 155 cm (61 in) at Ziguinchor, in the southwest. At Dakar, the average is 57 cm (22 in); at Tambacounda, in the interior, it is 94 cm (37 in). Temperatures vary according to the season, with the highest temperatures registered in the northeast. At Dakar, during the cool season (December–April), the average daily maximum is 26°C (79°F) and the average minimum 17°C (63°F); during the hot season (May–November), the averages are 30°C (86°F) and 20° C (68°F).

An unusually heavy season of rain beginning in August 2005 caused severe flooding in Dakar and the surrounding region. At least 50,000 people had to abandon their homes for makeshift shelters. Unsanitary conditions brought about by flood damage sparked a cholera epidemic that affected over 27,000 nationwide; at least 400 people died from the disease.

⁴FLORA AND FAUNA

Vegetation varies in different areas of Senegal, depending on the average rainfall. The most tropical part of southern Casamance has mangrove swamps and remnants of high forest, including oil palms, bamboo, African teak, and the silk-cotton tree. The dry thornland of the northeast has spiny shrubs, especially acacia, including the gum-bearing species. Most of Senegal is savanna. Trees, which are widely spaced in this region, include the African locust bean, tallow tree, and gingerbread plum, along with cassias and acacias.

The lion and leopard are occasionally found in the northeast, as are chimpanzees, elephants, hippopotamuses, and buffalo. The wild pig, hare, guinea fowl, quail, and bustard are widely distributed. Insects and birds are abundant, and there are numerous lizards, snakes, and other reptiles. As of 2002, there were at least 192

species of mammals, 175 species of birds, and over 2,000 species of plants throughout the country.

⁵ENVIRONMENT

Much of the land is threatened with desertification because of overgrazing, inadequately controlled cutting of forests for fuel, and soil erosion from overcultivation. In 2000, about 32.2% of the total land area was forested. Dakar suffers from such typical urban problems as improper sanitation (especially during the rainy season, when sewers overflow) and air pollution from motor vehicles. The nation has about 26 cu km of renewable water resources with 92% of annual withdrawals used for farming activity and 3% used for industrial purposes. About 90% of the nation's city dwellers and 54% of the people living in rural areas have access to improved water sources. Senegal's cities have produced about 0.6 million tons of solid waste per year. Important environmental agencies include the Ministry of Scientific and Technical Research, which is responsible for coordinating all research and development in Senegal.

Senegal has at least six national parks, covering about 4% of the country's total area; game in forest reserves is classified by law as partially or completely protected, but poaching remains a problem. As of 2003, 11.5% of Senegal's total land area was protected, including four Ramsar wetlands and two natural UNESCO World Heritage Sites. According to a 2006 report issued by the International Union for Conservation of Nature and Natural Resources (IUCN), the number of threatened species included 11 types of mammals, 5 species of birds, 6 types of reptiles, 18 species of fish, and 7 species of plants. Threatened species include the western giant eland and four species of turtle (green sea, olive ridley, hawksbill, and leatherback). The Sahara oryx has become extinct in the wild.

⁶POPULATION

The population of Senegal in 2005 was estimated by the United Nations (UN) at 11,658,000, which placed it at number 71 in population among the 193 nations of the world. In 2005, approximately 3% of the population was over 65 years of age, with another 42% of the population under 15 years of age. There were 97 males for every 100 females in the country. According to the UN, the annual population rate of change for 2005–2010 was expected to be 2.6%, a rate the government viewed as too high, although progress has been made in reducing the fertility rate. The projected population for the year 2025 was 17,348,000. The population density was 59 per sq km (153 per sq mi).

The UN estimated that 43% of the population lived in urban areas in 2005, and that urban areas were growing at an annual rate of 3.61%. The capital city, Dakar, had a population of 2,167,000 in that year. Other important towns and their estimated populations are Thiès, 340,000; Kaolack, the peanut export center, 191,023; and Saint-Louis, 190,000.

⁷MIGRATION

There is considerable seasonal migration between The Gambia and Senegal in connection with cultivation and harvesting of peanuts. Estimates of the number of Guineans who had fled to Senegal for political reasons ranged from 40,000 to more than 500,000,

but all apparently returned after a 1984 military coup in Guinea. Some Senegalese work in France; others have moved to other African countries in search of work, especially to Côte d'Ivoire. Since relations improved between Senegal and Mauritania in 1996, both countries agreed to the return of Mauritanian refugees. Also living in Senegal are some 50,000 French and Lebanese, about a third of whom have Senegalese nationality.

There was a significant increase in the number of Sierra Leonean asylum seekers due to the outbreak of fighting in Sierra Leone in 1999. Conversely, peace was restored in Guinea Bissau in that year, allowing hundreds of Bissau Guineans who sought refuge in Senegal to return home. In 2000, the number of migrants was 284,000, including 20,000 remaining refugees. Worker remittances for that year amounted to \$130 million, or 2.7 GDP. By the end of 2004, there were 20,804 refugees and 2,412 asylum seekers, mainly from Liberia. Refugees were primarily from Mauritania, as they had been since 1994. In 2004, over 7,000 Senagalese were refugees in Guinea-Bissau, and some 900 sought asylum, primarily in Gambia. In 2005, the net migration rate was an estimated 0.2 per 1,000 population. The government views the migration levels as satisfactory.

⁸ETHNIC GROUPS

The largest ethnic group is the Wolof, who make up about 43.3% of the total population; they live mainly in the northwest. The Pular rank as the second-largest group, constituting 23.8% of the population. Closely related to the Wolof are the Serer (14.7%), in west-central Senegal, who are skilled peanut cultivators, and the Lebu, mostly fishermen and farmers, concentrated in the Dakar area.

Other important groups are the Diola of Casamance, making up 3.7% of the populace; the Mandinka, in the southeast and in Casamance, accounting for 3%; the Soninke constituting 1.1%; the Tukulor, who live predominantly in the northeast; and the Fulani (Peul) and Bambara, scattered throughout the country. Europeans and Lebanese make up about 1% of the total population; other various groups constitute the remaining 9.4%.

⁹LANGUAGES

French, the official language, is the language of administration and of the schools. Indigenous languages are also widely spoken, the major ones being Wolof, Pulaar, Diola, and Mandingo.

¹⁰RELIGIONS

Government reports indicate that about 94% of the people are Muslim, with members of the Tijaniya and Muridiya brotherhoods having great social, political, and economic influence. About 4% of Senegalese are Christians, including Roman Catholics and a number of Protestant denominations. The remaining 2% practice exclusively traditional indigenous religions or no religion at all.

The constitution provides for the freedom of religion and defines the country as a secular state. However, the government does offer grant money to religious organizations through an application process that is open to all. Registration is not required, but most organizations do so in order to obtain full legal status to conduct business. The government encourages and supports Muslim pilgrimages to the Mecca and Catholic pilgrimages to the Vatican.



LOCATION:11°30′ to 17°30′ w; 12° to 17° n. BOUNDARY LENGTHS: Mauritania, 813 kilometers (505 miles); Mali, 419 kilometers (260 miles); Guinea, 330 kilometers (205 miles); Guinea-Bissau, 338 kilometers (210 miles); Atlantic coastline, 531 kilometers (330 miles); the Gambia, 740 kilometers (460 miles). Territorial sea limit: 12 miles.

Certain Muslim and Christian holidays are recognized as national holidays.

¹¹TRANSPORTATION

As of 2004, Senegal had 906 km (562 mi) of railroad, all narrow gauge and all owned by the government. The main lines run from Dakar to Thiès and thence to Kidira on the Mali border, and from Thiès to Saint-Louis. There are also branch lines from Guinguineo to Kaolack, from Louga to Linguère, and from Diourbel to Touba, serving the peanut-growing areas. Of Senegal's estimated 14,576 km (9,058 mi) of classified roads in 2000 (the latest year for which data is available), some 4,271 km (2,654 mi) were paved, including 7 km (4.6 mi) of expressways. There are modern roads from Dakar

to Thiès, Saint-Louis, and Matam, and from Dakar to Kaolack and on through The Gambia to Ziguinchor in Casamance. In 2000, there were 70,700 passenger cars and 68,800 commercial vehicles in the combined territory, Senegambia.

Favorably located at the westernmost point of the continent and possessing up-to-date equipment, Dakar is one of the largest deepwater seaports on the West African coast, a major import-export center and a port of call for freight and passenger ships. The port can accommodate ships of up to 100,000 tons. The Senegalese Maritime Navigation Co. (Compagnie Sénégalaise de Navigation Maritime—COSENAM), a river and ocean freight transport line in which the government has an 84% share, was founded in 1979. However, by 2005 there was no Senegalese merchant marine.

The Senegal River, which has a sandbar across its mouth, is navigable by shallow-draft vessels all year round from Saint-Louis to Podor (225 km/140 mi) and between August and October as far as Kayes in Mali (924 km/574 mi). It is closed to foreign ships. The Saloum is navigable by oceangoing vessels to the important peanut port of Kaolack, 114 km (71 mi) upriver. The Casamance River is navigable to Ziguinchor, although not without difficulty. As of 2003, Senegal had 1000 km (622 mi) of internal navigable waterways.

In 2004 there were an estimated 20 airports in Senegal, 9 of which (as of 2005), were paved. Dakar's Yoff International Airport, a West African air center, is served by many foreign airlines. Air France, Air Senegal, and Air Afrique maintain routes connecting Saint-Louis, Thiès, Ziguinchor, Kédougou, Tambacounda, and 10 other towns with secondary air fields. Air Senegal is 50% owned by the government and 40% by Air Afrique, in which Senegal also holds a 7% share. In 2003, about 130,000 passengers were carried on scheduled domestic and international flights.

¹²HISTORY

Very little is known about the history of Senegal before the 16th century. The major feature seems to have been the gradual movement into Senegal of the Wolof and Sérer peoples from the northeast, who reached their present positions between the 10th and 15th centuries AD. At various times parts of Senegal were included in the empires of Tekrur, Ghana, and Mali. At the height of its power at the beginning of the 14th century, Mali controlled the Falémé and Upper Senegal. That century saw the emergence of the Jolof empire, controlling the six Wolof states of Jolof, Kayor, Baol, Walo, Sine, and Salum. In the middle of the 16th century, Kayor revolted and conquered Baol, but the other Wolof states continued to admit a shadowy suzerainty of Jolof. As the power of Kayor and Baol increased toward the end of the 17th century, however, Jolof power declined, probably because it was cut off by those states from access to the sea and European trading. The 18th and early 19th centuries were marked by struggles among the northernmost Wolof states and by sporadic Mauritanian attacks on them.

European activities in Senegal began with the arrival of the Portuguese at the Cap Vert Peninsula and the mouth of the Senegal River in 1444–45. The Portuguese enjoyed a monopoly on trade in slaves and gold until the 17th century, when they were succeeded by the Dutch, who virtually dominated all trade by 1650. The later 17th century brought the beginnings of the Anglo-French rivalry, which dominated the 18th century in Senegal as elsewhere. Throughout the 17th and 18th centuries, the main trading activities were the export of slaves and of gum arabic. Peanut cultivation by African peasants, the foundation of Senegal's modern economy, began in the mid-19th century.

French rule was confined to the old trading posts of Saint-Louis (founded in 1659), Gorée, and Rufisque until its expansion under the Second Empire, during the governorship of Gen. Louis Faidherbe (1854–65). The French occupation of Senegal was consolidated and extended under the Third Republic during the last three decades of the 19th century. In 1871, Senegal was again allowed to send a deputy to the French parliament, a right that had been abolished under the Second Empire. In the following decade, municipalities on the French model were established in Saint-Lou-

is, Gorée, Dakar, and Rufisque, and only the inhabitants of these towns took part in the elections of the deputy.

Between 1895 and 1904, a series of decrees consolidated eight territories into a French West Africa federation, of which Dakar became the capital. In 1920, a Colonial Council, partly elected by the citizens of the old towns and partly consisting of chiefs from the rest of Senegal, replaced the elected General Council previously established for the four towns. All the elected bodies were suppressed in 1940 but restored at the end of the war, and in 1946 Senegal was given two deputies in the French parliament. Under the constitution of 1946, the franchise was extended and a Territorial Assembly was established in Senegal. Universal suffrage was established in 1957. In 1958, Senegal accepted the new French constitution and became an autonomous republic within the French community.

On 17 January 1959, in Dakar, representatives of French Sudan (now Mali), Senegal, Dahomey (now Benin), and Upper Volta (now Burkina Faso) drafted a constitution for a Federation of Mali, but only the assemblies of French Sudan and Senegal ratified it and became members of the federation. The Mali Federation became a sovereign state on 20 June 1960, but conflicting views soon led to its breakup. On 20 August, the Legislative Assembly of Senegal proclaimed Senegal's national independence and announced its withdrawal from the federation. A new republican constitution was adopted on 25 August, and on 5 September, Léopold-Sédar Senghor was elected president and Mamadou Dia became prime minister, in effect retaining a position he had held since 1957.

After an attempt by Dia to avoid a vote of no-confidence in the National Assembly by calling out the national police, the legislature met in special session on 17 December 1962 and overthrew Dia's government by a motion of censure. Dia was arrested, and Senghor was elected by unanimous vote of the deputies as head of government. Less than three months later, the electorate approved a new constitution that abolished the post of prime minister and made the president both chief of state and head of the executive branch. A constitutional amendment in 1970 reestablished the office of prime minister, and Abdou Diouf, former minister of planning and industry, was appointed to the post on 26 February 1970. Dia, in detention since 1962, was released in March 1974 as part of an independence celebration.

Having been reelected president in 1968, 1973, and 1978, Senghor resigned as president at the end of 1980 and was succeeded by Diouf. In the summer of 1981, 2,000 Senegalese troops were sent to The Gambia to put down an attempted military coup there. The Confederation of Senegambia was constituted in February 1982 with Diouf as president. Under the terms of confederation, the two countries pledged to integrate their armed and security forces, form an economic and monetary union, and coordinate foreign policy, communications, and possibly other endeavors. The Senegambia agreement was dissolved on 30 September 1989. Diouf was elected to a full term as president on 27 February 1983, receiving 83.5% of the vote in a five-candidate contest. All parties were guaranteed equal access to the media, but the secret ballot was optional, and independent observers reported widespread electoral irregularities. The office of prime minister—constitutionally regarded as the president's successor—was once again abolished in April 1983.

The ruling Parti Socialiste Sénégalais (PS) was victorious in municipal and rural elections held in November 1984, although 12 of the 15 registered parties boycotted the polls. Diouf liberalized the political process and restructured his administration, making it less corrupt and more efficient. Government advocated modulated reform in the face of reactionary elements in the PS.

In the 1988 national elections, Diouf carried 77% of the vote and the PS took 103 of the 120 seats in the National Assembly. Despite a generally fair election, opposition protests escalated into rioting in Dakar. The city was placed under a three-month state of emergency. Diouf's principal opponent, Maitre Abdoulaye Wade of the Democratic Party, was among those arrested and tried for incitement. Afterwards, Diouf met with Wade and tensions eased.

In April 1989, a nationwide state of emergency was declared and a curfew imposed in Dakar after rioters killed dozens of Mauritanians. Protesters had been enraged by reports of the killing of hundreds of Senegalese in Mauritania. Relations with Mauritania were broken and armed clashes along the border and internal rioting led to the expulsion of most Mauritanians residing in Senegal. Diplomatic relations were reestablished in April 1992 and the northern border along the Senegal River was reopened.

In April 1991, Wade accepted the post of Minister of State in Diouf's cabinet. Diouf appointed Habib Thiam as prime minister on 7 April 1991, who then appointed the Council of Ministers in consultation with President Diouf.

Diouf and PS again won reelection in February 1993. His margin of victory, however, shrank to 58% versus 32% for Wade. The PS took only 84 seats in the May legislative elections and the PDS increased its representation from 17 to 27 seats. The Jappoo Leggeeyal Senegalese Party and the Democratic League won three seats each. Two other parties took the other three seats. Wade and other opponents denounced the elections as fraudulent, though international observers declared them generally free and fair. When the vice president of the Constitutional Court was murdered after the elections were officially certified, Wade and other PDS members were charged in the slaying. He and MPs with parliamentary immunity were later released. Political discontent followed these events and an opposition party demonstration in 1994 left six police officers dead and many civilians injured.

In November 1996, the government initiated a decentralization policy that devolved considerable political and administrative authority to the provinces. In July 1998, it undertook a major reshuffling of ministers and ministerial posts, and in November, it signed a peace accord with Guinea-Bissau that was intended to establish a buffer zone along the southern border. In keeping with the accord, the Senegalese army withdrew its 2,500 troops supporting then president, Joao Bernardo Vieira. Togolese, Gambian and Nigerian soldiers under ECOMOG replaced the Senegalese troops.

Since December 1983, the Movement of Democratic Forces of the Casamance (MFDC) has waged a low-level separatist war against the Senegalese government. The Movement splintered in 1991 and signed peace accords with the Senegalese government in 1991, 1993 and in December 1999 in Banjul. In 1992 and 1995, Senegalese warplanes bombed rebel bases in Guinea-Bissau suspected of providing safe havens and resupply points for the rebels. In March 1996, the two governments reached an accord. President Jammeh of The Gambia, who belongs to the same dominant Dio-

la ethnic group of the Casamance, and officials in Guinea-Bissau have mediated the conflict. Despite Abdoulaye Wade's campaign promises to end the insurgency through negotiations and military means, by June 2003 the fighting continued unabated. A deal reached in December 2004 has held up reasonably; but it could be undermined by in-fighting in the ruling PDS or between groups in the Casamance region.

In January 1999, the PS won highly controversial Senate elections by a landslide taking all 45 elected seats. However, a boycott by the two largest opposition parties undermined the Senate's credibility. The bill to create the Senate had been pushed through by the PS-dominated National Assembly in February 1998, thereby increasing the ruling party's representation. The voting rules also ensured a majority of PS politicians in the electoral college.

In April 2000, Abdoulaye Wade was inaugurated as Senegal's third president. The February–March elections were the first in Senegal's history to result in a change of government. Although Diouf won 41.3% of the vote on the first round, PS defectors Moustapha Niasse (AFP) and Djibo Leyti Ka (URD) threw their support behind Wade to give him 58.5% on the 19 March second round. His victory not only ended 40 years of rule by the Parti Socialiste, but it also ended speculation that Senegal's quasi-democracy was moribund. Using their cell phones, Senegalese youth called in results, which were broadcast by electronic media to prevent fraud.

Wade's record over his first three years in office was mixed. In December 2001, he became head of the Economic Community of West African States (ECOWAS), and the Union Economique et Monétaire Ouest-Africane (UEMOA). In April 2002, Senegal hosted an international conference on the New Partnership for Africa's Development (NEPAD). As promised, he has begun building primary schools around the country. However, strikes by postal workers, bank employees, and teachers indicate considerable social unrest owing to unmet wage and benefits demands. The government's delay of local elections in the fall of 2001 and the replacement of elected officials with appointees (délégations spéciales) were widely criticized as antidemocratic.

Wade has also fallen out with some of the young bright stars with whom he rode to power in 2000. One example is Idrissa Seck. As prime minister, Seck claimed to know Wade's vision intimately; so he needed no prodding to work seamlessly with the president. Yet Seck's dismissal in April 2004 seemed questionable. In July 2005, he was arrested for inflating public contracts; when this spurred protests, he was jailed and then charged for undermining state security. Seck's supporters believed however that his travails were all political; that he had become influential in the PDS and announced his candidature for the 2007 presidential elections. All this, they argue, made him a threat to Wade's political ambition. In February 2006, Seck was released from jail after charges against him were dropped.

The Wade government released a poverty reduction strategy paper (PRSP) within the specified timeframe. It reduced the budget deficit, and improved relations with the IMF.

¹³GOVERNMENT

Under the 1963 constitution, as amended, the president of the republic determines national policy and appoints the prime minister and his council of ministers. As presently constituted, the con-

stitution does not give the president the authority to dissolve the National Assembly or to veto legislation. However, if the National Assembly is requested to reconsider a measure it has enacted, the bill must be passed again by a three-fifths majority before it becomes law. The president also may ask the Supreme Court to rule on the constitutionality of a proposed law. With the consent of the president of the National Assembly and the Supreme Court, the president of the republic may submit any proposed law to national referendum. In his first two months of office, Abdoulaye Wade created a presidential council to coordinate and to execute policy decisions taken by his council of ministers.

Legislative power is exercised by the 120-member (formerly 140-member) National Assembly, elected to serve five-year terms. The Assembly elects the 16 members of the High Court of Justice from among its ranks. Members of the Council of Ministers may not be Assembly members, and are appointed by the prime minister in consultation with the president. The former senate, established in 1998, had 60 members, 48 elected by an electoral college (legislators and local, municipal and regional councilors), and 12 appointed by the president. Major opposition parties boycotted the Senate elections on 24 January 1999, and since 2001 it no longer functions. The next presidential election was due in 2007, and parliamentary elections soon thereafter. Wade seemed certain to run for reelection; and he would have to contend with younger politicians including Idrissas Seck.

¹⁴POLITICAL PARTIES

The Senegal branch of the French Socialist Party (SFIO) won the first postwar elections largely because its leaders constituted the only organized party that had contacts in all parts of the colony. It sought to establish political and juridical equality between French and Senegalese citizens. In 1948, however, its leaders, Ahmadou Lamine-Guèye and Léopold-Sédar Senghor, quarreled. Senghor left the SFIO and founded a new party, the Senegalese Democratic Bloc (Bloc Démocratique Sénégalais—BDS), which was based more in the rural areas than in the old communes, from which Lamine-Guèye derived his political support. The new party emphasized social and economic rather than juridical issues and geared its program closely to peasant interests and grievances. In 1951, it won both Senegalese seats in the French National Assembly and, in 1952, 43 of the 50 seats in Senegal's Territorial Assembly.

In the French National Assembly, Senghor had meanwhile taken a leading part in creating a new parliamentary group, the Overseas Independents (Indépendants d'Outre-Mer—IOM), emphasizing African and colonial problems. It was, however, confronted by another African party, the African Democratic Rally (Rassemblement Démocratique Africain—RDA), founded in October 1946 by African deputies hostile to the provisions of the constitution of 1946 regarding the overseas territories. Although the RDA substantially reduced the number of seats held by the IOM in the French parliament, in Senegal it made no inroads on the two established parties, the BDS and the SFIO.

Senghor and his associate Mamadou Dia secured overwhelming majorities at the parliamentary elections in 1956 and launched a campaign to unite all Senegalese parties. They faced the opposition of Lamine-Guèye, who sponsored a first attempt to create an African Socialist movement loosely associated with the SFIO, and

of the RDA leadership, which aimed at bringing about the unity of all parties within the RDA.

In 1956, Senghor's party, the BDS, was reorganized to become the Popular Senegalese Bloc (Bloc Popular Sénégalais), which took a strongly nationalistic stance. In the Territorial Assembly elections in 1957, the first held under complete universal suffrage, it won 47 seats, while the SFIO won only 12. Lamine-Guèye and Senghor were reconciled in 1958 and their respective parties fused in April 1958 to form the Senegalese Progressive Union (Union Progressiste Sénégalaise-UPS). The UPS supported the new French constitution in the referendum of September 1958, and in the elections to the Senegal legislature in 1959 it won all 80 seats. After independence in 1960, the UPS remained the dominant political party. President Senghor was its secretary-general, and the party's National Council was responsible for major national policy decisions. In 1976, the UPS changed its name to the Senegalese Socialist Party (Parti Socialiste Sénégalais—PS), after joining the Socialist International.

There was no legal opposition party from 1966 until 1974, when Abdoulaye Wade obtained permission from Senghor to create the Senegalese Democratic Party (Parti Démocratique Sénégalais—PDS). The PDS won 17 Assembly seats in 1978, compared with 83 for the PS.

In 1981, the constitution, which had restricted the number of political parties to four, was amended to end all restrictions. In 1982, the government amended the electoral law for the legislature so that half the deputies would be elected on a basis of proportional representation, while the remaining members were chosen by direct suffrage. This helped the regime win the 1983 presidential and legislative elections in which Diouf received 83.5% of the votes cast. Presidential and legislative elections held in 1988 were marred by rioting in cities and minor conflicts in rural areas, but Diouf officially received 73.2% of the votes cast.

Seven parties contested the National Assembly elections of 9 May 1993. The PS won 84 seats; the PDS won 27; the Jappoo Leggeeyal ("Let Us Unite") Party and the Democratic League won three seats each; the Independence and Labor Party (PIT) won two seats; and the Senegalese Democratic Union/Renewal party got one.

Although many people have lamented Senegal's "stalled" democratic transition, democrats may be encouraged by the growth of party competition. From 1983 to 1993, the PDS increased its share of representation in the Assembly from 8 to 27 seats, while the number of PS seats declined from 111 to 84. In presidential elections over the same period of time, Abdoulaye Wade's percentage of the vote climbed from 15% to 32%, while Diouf's dropped from 83% to 58%. The number of officially recognized parties in Senegal has gone from one in 1973 to 26 in 1997. From 1978 to 1996, the number of parties contesting legislative elections went from 4 to 14.

In the February–March 2000 presidential elections, eight parties presented candidates. Diouf's PS enjoyed the support of several tiny parties, and a coalition of four parties known as the Convergence Patriotique (CP). The CP comprised the Bloc des Centristes Gainde (BCG) led by Jean-Paul Dais, the Parti Liberal Senegalais (PLS), led by Ousmane Ngom, Serigne Diop's Parti Démocratique Sénégalais-Renovation (PDS-R), and the Parti Africain de l'Indépendence (PAI) of Majmouth Diop. The PAI was

once Marxist, while the three others emerged from splits in the PDS. On the other hand, Wade's PDS claimed the backing of the Pole de Gauche, a left-wing coalition of the And-jeff/Parti Africain pour la Démocratie et le Socialisme (AJ/PADS), and the Ligue Démocratique-Mouvement Travail (PIT).

However, the real difference in the outcome of the 19 March second round was the support of Moustapha Niasse (AFP) and to a lesser extent, Djibo Ka (URD), both defectors from the PS who formed their own parties. President Wade's subsequent appointment of Mr. Niasse as his prime minister all but confirmed the belief among Mr. Niasse's supporters that they were voting for a Wade-Niasse ticket. On the first round, Diouf obtained 41%, Wade 30%, Niasse 17%, Ka 7%, with four other candidates picking up the remaining 4% of the vote. Wade's second round alliance gave him an easy victory over Diouf with 58.5% of the vote.

The most recent parliamentary elections were held 29 April 2001 giving Wade's SOPI coalition an overwhelming victory with 89 seats to 11 for the AFP, 10 for the PS, and 10 for other parties. In the municipal and local elections 12 May 2002, Wade's coalition, the Convergence des actions autour du Président en perspective du 21ème siècle (CAP 21) captured a majority of the 433 posts. The opposition joined forces under the Cadre Permanent de Concertation (CPC), which included the Parti de l'indépendence et Travail (PIT), the Parti Socialiste (PS), the Union pour le Renouveau Démocratique (URD), and Alliance des Forces de Progrès (AFP). They attacked the government for failing to privatize the electric utility, for bungling groundnut sector reforms, and for mishandling relations with unions and multilateral lending institutions. The next elections were to be held in 2007.

¹⁵LOCAL GOVERNMENT

Senegal's local administrative organization consists of ten regions—Fatick, Kaolack, Kolda, Ziguinchor, Tambacounda, Saint-Louis, Thiès, Diourbel, Louga, and Dakar—each headed by an appointed governor and an elected local assembly. The regions are divided into 28 departments, each headed by a prefect, who is assisted by two special secretaries. The departments in turn are divided into 99 districts (*arrondissements*), each headed by a subprefect. In rural areas the basic administrative unit is the rural community, usually made up of a group of villages with a total population of about 10,000.

In 1996, the assembly passed a comprehensive decentralization law that devolves significant authorities to lower levels of government for taxation, service delivery, and local management of resources, although implementation has been slow and uneven.

¹⁶JUDICIAL SYSTEM

The High Council of the Magistrature, founded in 1960 and headed by the president, determines the constitutionality of laws and international commitments and decides when members of the legislature and the executive have exceeded their authority. A 16-member High Court of Justice, founded in 1962 and elected by the National Assembly from among its own members, presides over impeachment proceedings. The Supreme Court, founded in 1960, is made up of members appointed by the president of the republic on the advice of the High Council of the Magistrature. In June 1973, a Court of State Security was set up to deal with political offenses. Criminal cases are essentially subject to French

criminal law. Petty offenses are dealt with by justices of the peace in each department; ranked next in the judicial system are courts of first instance in each region. There are assize courts in Dakar, Kaolack, Saint-Louis, and Ziguinchor and a Court of Appeal in Dakar. There is also a military court system and a special court for the repression of the unlawful accumulation of wealth.

The constitution declares the independence of the judiciary, from the executive, the legislature and the armed forces. Judges are appointed by the president after nomination by the minister of justice. In practice, low pay and political ties make magistrates vulnerable to outside pressures.

Criminal defendants are presumed innocent until proven guilty and are afforded public trials, and the right to legal counsel, among other procedural rights. Muslims have the right to choose customary law or civil law for cases involving family inheritance.

The legal system is based on French civil law. In 1992 the Supreme Court was replaced by the Council of State for Administrative Questions, the Constitutional Council, and a Court of Appeals.

¹⁷ARMED FORCES

Senegal's armed forces totaled 13,620 active personnel in 2005. The Army's 11,900 personnel included nine infantry or armored battalions, one artillery battalion, and one engineering battalion. The Navy had 600 members, whose major units were 10 patrol and two landing craft. The 770-member Air Force had no dedicated combat aircraft. Equipment included fixed wing transport, training and reconnaissance aircraft, and three support and two utility helicopters. There was also a paramilitary force of some 5,000 gendarmerie personnel. In 2005, the defense budget totaled \$99.6 million. Senegal supplied troops for service in four UN peacekeeping efforts. France maintains an estimated 1,100 military personnel in Senegal.

¹⁸INTERNATIONAL COOPERATION

Senegal was admitted to the United Nations on 28 September 1960 and is a member of ECA and several nonregional specialized agencies, such as the FAO, IAEA, the World Bank, ILO, UNESCO, UNIDO, and the WHO. Senegal was a member of the UN Security Council in 1988–89. Senegal is a member of the ACP Group, the African Development Bank, ECOWAS, the Organization of the Islamic Conference (OIC), G-15, G-77, the WTO, the West African Economic and Monetary Union (WAEMU), the Community of Sahel and Saharan States (CENSAD), and the African Union. The nation is also a part of the Organization for the Development of the Senegal River (founded in 1975) and the Organization for the Development of the Gambia River (founded in 1978). Senegal remains in the Franc Zone. It was one of the founding governments of the New Partnership for Africa's Development (NEPAD).

Senegal has sent troops to Côte d'Ivoire as part of an ECOWAS peacekeeping force. The country has also offered support to UN missions and operations in Kosovo (est. 1999), Liberia (est. 2003), Burundi (est. 2004), and the DROC (est. 1999). Senegal is part of the Nonaligned Movement.

In environmental cooperation, Senegal is part of the Basel Convention, Conventions on Biological Diversity and Whaling, Ramsar, CITES, the Kyoto Protocol, the Montréal Protocol, MAR-

POL, the Nuclear Test Ban Treaty, and the UN Conventions on the Law of the Sea, Climate Change and Desertification.

¹⁹ECONOMY

Senegal's economy is based on its agricultural sector, primarily peanut production, a modest industrial sector, and a growing services sector. Agriculture and the fishing industry, which employ over 70% of the population and accounts for two-thirds of export revenues; is highly vulnerable to declining rainfall, desertification, and changes in world commodity prices. When the first of a series of droughts struck in the latter part of the 1960s, the economy deteriorated rapidly. As of 2005, 45 years after achieving independence, Senegal's resource-poor economy remained fragile and dependent upon foreign donors for continued viability. The country became eligible in 2000 for \$800 million in debt relief from the IMF/World Bank Heavily Indebted Poor Countries (HIPC) initiative.

In 1979 Senegal began a long term structural adjustment program under the direction of the World Bank, the IMF, and bilateral donors. The program was aimed at reducing government deficits, the rate of inflation, and the negative trade balance. The government carried out a major program of privatization of the parastatal enterprises, reducing or eliminating its holdings in 30 of the approximately 40 institutions targeted. Some success was realized and from 1991 to 1992 the economy grew 2.5% on average in real terms. However, due to depressed economic conditions, low world prices for its exports, and its lack of international competitiveness, Senegal failed to meet most of its 1992 structural adjustment targets. Consequently, the country sank deeper into debt and low or no growth was predicted for 1993. In February 1993 President Diouf was reelected for a seven-year term, and his socialist party won a large majority of the legislative seats later that year. In deference to the labor unions and a possibility of political unrest, the government's 1993 budget failed to cut civil service wages. In addition, implementation of legislation to allow employers more flexibility in making layoffs was postponed.

In January 1994, France devalued the CFA franc, causing its value to drop in half. Immediately, prices for almost all imported goods soared as the inflation rate hit 32%. The devaluation was designed to encourage new investment, particularly in the export sectors of the economy, and discourage the use of hard currency reserves to buy products that could be grown domestically. In the face of raising prices, thousands demonstrated against the government. The government responded by imposing temporary price controls in an effort to prevent price-gouging by local merchants and halt the sharp rise in inflation.

After the initial shock, the devaluation began to pay dividends. Senegal was also helped by debt rescheduling and over \$1.5 billion in financial aid from the World Bank and other international donors. In 1995, foreign assistance represented almost 40% of the government's budget. This inflow of foreign aid, which was closely tied to progress on donor mandated economic reforms, helped the economy grow at a rate of 4.5% in 1995 and 1996, and over 5% in through late 1990s. Between 2001 and 2005 GDP grew at an average annual rate of 5% with a high of 6.5% in 2003 and a low of 1.1% in 2001. The inflation rate, which rose to 32% in 1994, fell to 1.6% in 2005.

As of 2005, over 80% of GDP represented private activity, and significant parastatal companies had been privatized, including water, telecommunications, mining, and aviation. However, the government still remained the country's largest single employer. The information technology sector had experienced a boom, as Senegal became fully connected to the Internet in 1996 and Senegalese have become experienced users of that service. Tourism is increasingly a source of foreign exchange, although the fishing sector remained Senegal's chief earner of foreign exchange in 2003 accounting for 46% of exports.

²⁰INCOME

The US Central Intelligence Agency (CIA) reports that in 2005 Senegal's gross domestic product (GDP) was estimated at \$20.6 billion. The CIA defines GDP as the value of all final goods and services produced within a nation in a given year and computed on the basis of purchasing power parity (PPP) rather than value as measured on the basis of the rate of exchange based on current dollars. The per capita GDP was estimated at \$1,800. The annual growth rate of GDP was estimated at 6.1%. The average inflation rate in 2005 was 1.7%. It was estimated that agriculture accounted for 16.1% of GDP, industry 21.4%, and services 62.5%.

According to the World Bank, in 2003 remittances from citizens working abroad totaled \$344 million or about \$34 per capita and accounted for approximately 5.3% of GDP. Foreign aid receipts amounted to \$450 million or about \$44 per capita and accounted for approximately 7.0% of the gross national income (GNI).

The World Bank reports that in 2003 household consumption in Senegal totaled \$5.03 billion or about \$493 per capita based on a GDP of \$6.5 billion, measured in current dollars rather than PPP. Household consumption includes expenditures of individuals, households, and nongovernmental organizations on goods and services, excluding purchases of dwellings. It was estimated that for the period 1990 to 2003 household consumption grew at an average annual rate of 3.2%. In 2001 it was estimated that approximately 46% of household consumption was spent on food, 13% on fuel, 3% on health care, and 15% on education. It was estimated that in 2001 about 54% of the population had incomes below the poverty line.

²¹LABOR

Senegal's workforce was estimated at 4.82 million for 2005. According to a 1990 estimate (the latest year for which data was available), 77% of the labor force was in agriculture. The unemployment rate was estimated at 48% in 2001. The unemployment rate among urban youth was placed at 40%.

Senegal's fundamental labor legislation is based on the French overseas labor code of 1952, which provides for collective agreements between employers and trade unions, for the fixing of basic minimum wages by the government on recommendation of advisory committees. The code also provides for paid annual leave and for child allowances. The right to strike is recognized by law, and there are special labor courts. The largest trade union organization is the National Confederation of Senegalese Workers, which since 1970 has been the official union affiliated with the ruling PS. Its major rival is the National Union of Autonomous Labor Unions of Senegal. The industrial workforce is almost totally unionized. Although the relative number of union members is small, they have

considerable political power due to their control of vital segments of the economy.

The minimum working age is 16, when minors may work in apprenticeships. The prohibition of child labor is strictly enforced in the formal sector, but somewhat less so in the informal and traditional economies. The labor law provides for a workweek of 40 to 48 hours and minimum occupational and safety and health regulations. However, these labor regulations are not effectively enforced outside of the formal economy. The minimum wage was \$0.37 in 2001.

²²AGRICULTURE

Most of Senegal lies within the drought-prone Sahel region, with irregular rainfall and generally poor soils. With only about 5% of the land irrigated, the heavy reliance on rainfed cultivation results in large fluctuations in production. About 70% of the working population is involved in farming. Agriculture (including forestry, livestock, and fisheries) accounts for 17% of GDP. Most Senegalese farms are small (1.5–2.4 hectares/3.7–5.9 acres), and about 60% are in the so-called Peanut Basin, east of Dakar. Much of the agricultural land is still tribally owned. Only about 13% of Senegal's total land area is cultivated; millet took up 27% of the cultivated land in 2004.

Since independence, the Senegalese government has developed a system of generally small cooperatives to rationalize agricultural production and marketing and to free the farmers from chronic indebtedness to private traders; these were replaced in 1984 by a network of "village sections" with financial autonomy. Parastatal agencies guarantee minimum prices of major agricultural crops, including peanuts, millet, sorghum, rice, and cotton.

In theory all peanuts are processed locally, and prices of processed peanut oil and other peanut products are set by parastatal agencies. Production of unshelled peanuts varies widely because of periodic drought, and production is frequently underreported because of unauthorized sales to processors in neighboring countries. In 2004, the reported production was 465,000 tons (95% for oil). Cotton, Senegal's other major export crop, is produced and marketed under the direction of the Society for the Development of Textile Fibers (Société de Développement des Fibres Textiles—SODEFITEX). Seed cotton production was 58,000 tons in 2004. Other oil seed crops in 2004 included sesame seed, 24,000 tons; palm kernels, 5,900 tons; and melonseed, 1,800 tons.

Production of food crops, some of which are grown in rotation with peanuts, does not meet Senegal's needs. Only in years of favorable rainfall does the country approach self-sufficiency in millet and sorghum, the basic staples. Production amounts in 2004 included (in thousands of tons): corn, 423; millet, 379; rice, 265; cassava, 180; and sorghum, 132. Market gardening takes place largely in the Dakar region and to a lesser extent around Thiès. Sugarcane, grown on about 8,000 hectares (19,700 acres), yielded 850,000 tons of sugarcane in 2004.

²³ANIMAL HUSBANDRY

Raising livestock is a primary activity in the northern section of Senegal and a secondary one for farmers in the southern and central regions. Cattle are raised mainly by the Sérer and by nomadic Fulani. Sheep and goats are important in parts of the southwest. Cattle imported from Mauritania meet part of the nation's

meat requirements, but livestock are also exported to neighboring

In 2005, the estimated livestock population included 3.1 million head of cattle; 4.7 million sheep; 4 million goats; 509,000 horses; 412,000 donkeys; 315,000 hogs; 4,000 camels; and 46 million poultry. The slaughter in 2005 yielded an estimated 47,800 tons of beef and veal and 32,000 tons of sheep and goat meat. Hides are exported or used in local shoe production and handicrafts; 9,550 tons of cattle hides were produced in 2005. Substantial quantities of cheese, butter, and canned and powdered milk are imported.

The poultry sector consists of a few commercial producers and an important informal sector that also raises the chicks produced by the commercial sector. Production of poultry meat totaled 65,300 tons in 2005. Egg production was 34,000 tons in 2005. In 1996, an outbreak of Newcastle disease disrupted local egg production, and producers began vaccinating chicks at the breeding farms. Due to the large size of the traditional poultry sector, there is always disease present.

²⁴FISHING

Senegal has a flourishing fishing industry, and Dakar is one of the most important Atlantic tuna ports. In 2003, fish exports amounted to \$282.7 million. The total catch in 2003 was 448,271 tons, 24% of it was round sardinella and 33% Madeiran sardinella.

²⁵FORESTRY

Senegal has about 6.2 million hectares (15.3 million acres) of classified forest, most of it in the Casamance region. Timber production is small, with firewood and charcoal being the most important forest products. About 6.04 million cu m (213 million cu ft) of roundwood was cut in 2004, of which about 87% went for fuel. Senegal is highly vulnerable to declining rainfall and desertification.

²⁶MINING

Phosphate rock, fertilizer, petroleum refining, and the production of construction materials were among the minerals produced by Senegal in 2004. Mining has taken on added importance for Senegal's economy in the postindependence era, with phosphate rock, phosphoric acid, fertilizer production, artisanal gold, and petroleum exploration playing key roles in the country's economy. In 2004, production of aluminum phosphate was estimated at 4,000 metric tons. Calcium phosphate production that same year was estimated at 1.8 million metric tons, up from 1.761 million metric tons in 2003. Calcium phosphate-based fertilizer production was 210,000 metric tons in 2004. In addition to the Taiba phosphate rock mine already exploited northeast of Dakar, the government has identified deposits at Matam, whose 40.5 million tons of reserves would likely remain unexploited under existing phosphate market conditions.

Salt output was estimated at 240,000 metric tons in 2004. Also produced were hydraulic cement, fuller's earth (attapulgite) and other clays, natural gas, crude oil, limestone, and sand. The government's estimate of unreported gold production in 2004 was placed at 600 kg unchanged for 2002 and 2003. Many foreign companies had active exploration permits in Sabodala and Kanoumering, where Precambrian (Birimian) metamorphic rocks were exposed and significant reserves of gold have been reported. Iron ore reserves of 600 million tons have been identified in the Faleme, Fa-

rangalia, and Goto deposits, with a forecast capacity of 12 million tons per year; their development, though, could not justify the cost of creating the extensive port shipping and rail infrastructure needed to exploit the deposits. Eastern Senegal also had 350,000 tons of marble, as well as deposits of peat, uranium, titanium, serpentine, and other minerals.

In 2000, a newly elected government included among its top priorities the development of the country's inadequate infrastructure by improving the highway system, modernizing railroads, and constructing a new airport. In 2001, the African Development Bank Group approved an \$18.7 million loan to help finance the 148-km Diamniadio-Mbour-Kaolack road project. The 25-month project was expected to revitalize economic growth in the region. The Ministère des Mines, de l'Energie at de l'Hydraulique was responsible for the administration over natural resources, and the Direction des Mines et de la Géologie was responsible for the mining sector.

²⁷ENERGY AND POWER

Senegal's electric power generation is based entirely on conventional thermal or fossil fuels. Electric power generating capacity was 239,000 kW in 2002. Production in that year totaled 1.438 billion kWh. Consumption of electricity in 2002 was 1.337 billion kWh.

Although Senegal had proven crude oil reserves of 700 million barrels, and a crude oil refining capacity of 27,000 barrels per day, as of 1 January 2003, there was no recorded crude oil production in 2002. However, imports of crude oil totaled 18,540 barrels per day. Refined oil production averaged 18,890 barrels per day. Refined petroleum imports in 2002 averaged 12,640 barrels per day. Demand for refined oil products in that year averaged 30,050 barrels per day.

Senegal does possess modest natural gas reserves, that as of 1 January 2003 were put at 106 billion cu ft. Natural gas production in 2002 came to 1.77 billion cu ft, all of which went to meet domestic demand There are also extensive reserves of peat along the coast between Dakar and Saint-Louis.

²⁸INDUSTRY

Senegal's manufacturing sector contributed 21.4% to GDP in 2005, registering annual growth increases consistently during the 1980s, 1990s, and into the 21st century. Agroindustry (oil mills, sugar refineries, fish canneries, flour mills, bakeries, beverage and dairy processing, and tobacco manufacturing) plays a key role and accounts for some 40% of value added. Especially important are groundnut-processing mills. The textile industry includes four cotton-ginning mills, factories for weaving, dyeing, and printing cloth, and plants that produce mattresses, thread, and hats. Cement, refined petroleum products, fertilizers, and phosphoric acid are produced. Other industrial products include plywood, boats, bicycles, soap, leather goods, paints, acetylene, sulfuric acid, and cigarettes.

Senegal's oil potential has yet to be completely ascertained. There is a refinery at Dakar, with production capacity of 27,000 barrels per day. Petrosen, the state-owned oil company, is encouraging exploration. One natural gas field has been discovered.

²⁹SCIENCE AND TECHNOLOGY

The African Regional Center for Technology, with 30 member states, has its headquarters in Dakar. Most research facilities in Senegal deal with agricultural subjects. Dakar has centers for mining and medical research and a research institute on African food and nutrition problems. An institute of research for oils and oilseeds is at Bambey. The Senegalese Institute of Agricultural Research, with headquarters at Dakar, operates a national center of agronomical research at Bambey, a national laboratory of livestock and veterinary research at Dakar, an oceanographic center at Dakar, and numerous other technical facilities throughout the country.

The University Cheikh Anta Diop de Dakar, founded in 1949, has faculties of medicine and pharmacy and of sciences, and research institutes in psychopathology, leprosy, pediatrics, renewable energy, applied tropical medicine, applied mathematics, health and development, environmental science, adontology and stomatology, applied nuclear technology, and the teaching of mathematics, physics, and technology. The University of Saint Louis has an applied mathematics unit. Other facilities for scientific training include a polytechnic school at Thiès; an international school of sciences and veterinary medicine, representing 13 French-speaking countries, at Dakar; and an institute of nutritional technology at Dakar. In 1987-97, science and engineering students accounted for 21% of college and university enrollments. For the period 1990-2001 there were three technicians and two scientists and engineers engaged in research and development per million people. In 2002, Senegal had high technology export of \$15 million, or 4% of the country's manufactured exports.

³⁰DOMESTIC TRADE

Dakar is not only the capital and largest city of Senegal but also the nation's largest consumer market and a major commercial and industrial center of West Africa. Many large trading firms have headquarters in France. Lebanese residents also play an important role in trade, however, many of their businesses are gradually being replaced by Senegalese merchants. A small number of supermarkets and larger retail stores deal primarily in imported goods. A few foreign franchise firms have made their way into the country.

Smuggling of goods from The Gambia is a serious problem, since such illicit imports undercut Senegalese products in price. A large informal domestic trade takes place in the Dakar market-place known as Sandaga. Here, street vendors sell a wide variety of goods from cosmetics and shoes to stereo equipment.

Since Senegal ratified the WTO agreement in 1995, the government's role in domestic trade has been reduced. Subsidies for rice, sugar, wheat, and flour have been eliminated.

Normal business hours are from 8 or 9 AM to noon and 3 to 6 PM, Monday–Friday, and 8 or 9 AM to noon on Saturday. Banks are usually open 7:45 AM to 12:15 PM and 1:30 to 3:45 PM, Monday–Friday.

³¹FOREIGN TRADE

Export revenues doubled between 1997 and 2000. The most important commodity exports for Senegal are shellfish (20%), fish (14%), refined petroleum products (11%), peanut oil (9.7%), inor-

Principal Trading Partners - Senegal (2003)

(In millions of US dollars)

Country	Exports	Imports	Balance
World	1,151.2	2,391.5	-1,240.3
Bunkers, ship stores	154.6		154.6
India	147.2	52.6	94.6
France-Monaco	137.5	588.9	-451.4
Mali	114.9		114.9
Italy-San Marino-Holy See	95.6	86.1	9.5
Côte d'Ivoire	61.4	86.1	-24.7
Guinea	59.9		59.9
Spain	56.3	103.5	-47.2
Gambia	42.8		42.8
Mauritania	33.3		33.3

(...) data not available or not significant.

SOURCE: 2003 International Trade Statistics Yearbook, New York: United Nations, 2004.

ganic chemicals (6.7%), and fertilizers (crude and manufactured, 6.2%). Main destinations of exports in 2004 were India (14%), France (10.2%), Mali (10.2%) and Italy (5.8%). During the same year imports came from France (25%), Nigeria (12.1%), Italy (4%) and Thailand (3.8%).

³²BALANCE OF PAYMENTS

Since independence, as in colonial times, Senegal's balance of payments has generally run a deficit on current accounts, mainly covered by foreign aid from France (and, more recently, from other EU members). Remittances from Senegalese working in France, together with small inflows of private capital, have also helped cover the shortfalls.

The Economist Intelligence Unit reported that in 2005 the purchasing power parity of Senegal's exports was \$1.53 billion while

Balance of Payments – Senegal (2002)			
(In millions of US dollars)			
Current Account			-317.0
Balance on goods		-537.4	
Imports	1,603.9		
Exports	1,066.5		
Balance on services		-18.2	
Balance on income		-129.9	
Current transfers		368.6	
Capital Account			126.8
Financial Account			-88.2
Direct investment abroad		-36.2	
Direct investment in Senegal		80.3	
Portfolio investment assets		-25.0	
Portfolio investment liabilities		-13.1	
Financial derivatives		-2.2	
Other investment assets		11.9	
Other investment liabilities		-103.8	
Net Errors and Omissions			30.9
Reserves and Related Items			247.3

SOURCE: Balance of Payment Statistics Yearbook 2004, Washington, DC:

International Monetary Fund, 2004.

imports totaled \$2.41 billion resulting in a trade deficit of \$88 million.

³³BANKING AND SECURITIES

In 1959, the Central Bank of the West African States (Banque Centrale des États de l'Afrique de l'Ouest-BCEAO) succeeded the Currency Board of French West Africa and Togo as the bank of issue for the former French West African territories. In 1962, it was reorganized as the joint note-issue bank of Benin, Côte d'Ivoire, Mauritania (which left in 1973), Niger, Senegal, Togo, and Upper Volta (now Burkina Faso), members of the West African Economic and Monetary Union (UEMOA). BCEAO notes, known as CFA francs, are guaranteed by France without limitation, formerly to the French franc and now to the euro. Foreign exchange receipts of the member states go into the franc area's exchange pool, which in turn covers their foreign exchange requirements. In 1973, the member states of the BCEAO signed new statutes that, among other things, provided for increased Africanization of bank personnel, transfer of headquarters from Paris to Dakar, and greater participation of the bank in the development activities of member states.

Commercial banks operating in Senegal include the International Bank for Occidental Africa (French-owned), Banque Internationale pour le Commerce et l'Industrie du Senegal, Credit Lyonnais, Banque Senegalo Tunisienne, Ecobank, Societe Generale, Citibank, and Banque Islamique du Senegal. The most significant development bank is the government-controlled National Development Bank of Senegal, which participates in development projects and provides credit for government organizations, mixed societies, and cooperatives. Another development financing institution is the Housing Bank of Senegal. A new credit institution, the National Fund for Agricultural Credit, was created in 1984.

The International Monetary Fund reports that in 2001, currency and demand deposits—an aggregate commonly known as M1—were equal to \$727.1 million. In that same year, M2—an aggregate equal to M1 plus savings deposits, small time deposits, and money market mutual funds—was \$1.2 billion. The money market rate, the rate at which financial institutions lend to one another in the short term, was 4.95%. The discount rate, the interest rate at which the central bank lends to financial institutions in the short term, was 6.5%.

There are no securities exchanges in Senegal.

³⁴INSURANCE

As of 1997, at least 14 companies provided insurance in Senegal. Third-party motor insurance is compulsory.

³⁵PUBLIC FINANCE

Although Senegal's finances are recorded as being in balance each year, in fact the country has run persistent deficits since 1976, generally covered by foreign aid which represented 32% of the budget in 2000. Senegal qualified for debt relief under the Heavily Indebted Poor Countries (HIPC) Initiative. Progress on the structural reforms required for the program is on track, but slow. From 1987 to 1998, Senegal's fiscal deficit fell from 12% of GDP to 7% of GDP. Donor mandated economic reforms have helped the government

to restrain spending while the closing of tax loopholes has increased revenues helping Senegal to reduce the deficit.

The US Central Intelligence Agency (CIA) estimated that in 2005 Senegal's central government took in revenues of approximately \$1.6 billion and had expenditures of \$1.9 billion. Revenues minus expenditures totaled approximately -\$269 million. Public debt in 2005 amounted to 46.5% of GDP. Total external debt was \$3.61 billion.

The International Monetary Fund (IMF) reported that in 2000, the most recent year for which it had data, budgetary central government revenues were CFA Fr612.2 billion and expenditures were CFA Fr641.2 billion. The value in US dollars was revenue us\$860 million and expenditures us\$900 million, based on a official exchange rate for 2000 of us\$1 = CFA Fr711.98 as reported by the IMF. Government outlays by function were as follows: general public services, 34.2%; defense, 7.3%; economic affairs, 2.4%; housing and community amenities, 2.8%; health, 3.5%; and education, 13.7%.

³⁶TAXATION

The corporate income tax rate in Senegal in 2005 was 33%. There is also a 10% withholding tax on those profits realized in Senegal by foreign companies that have not been reinvested into the country. Generally, capital gains are taxed at the corporate rate. However if the gains are used to acquire new fixed assets in Senegal within three years, or arise from a merger or other acquisition, the tax can be deferred. Dividends and royalties are subject to withholding taxes of 10% and 20%, respectively. Interest income from long term bonds is subject too a 6% withholding tax. Interest from bank interest or other sources are subject to withholding taxes of 8% and 16%, respectively. Senegal has double-taxation treaties with about 18 countries.

Individual taxes include a salary tax on the employee (3% for a Senegalese worker, and 6% for a foreign worker) and a general income tax with rates ranging up to 50%.

Revenue and Grants	612.2	100.0%
Tax revenue	537.4	87.8%
Social contributions		
Grants	49.9	8.2%
Other revenue	24.9	4.1%
Expenditures	641.2	100.0%
General public services	219	34.2%
Defense	47.1	7.3%
Public order and safety		
Economic affairs	15.5	2.4%
Environmental protection		
Housing and community amenities	18.1	2.8%
Health	22.2	3.5%
Recreational, culture, and religion		
Education	87.9	13.7%
Social protection		

Indirect taxes have long been the mainstay of Senegal's tax system, with import duties by far the most important. Other indirect taxes include the business license tax, export taxes, a real estate tax, and registration and stamp taxes. The value-added tax (VAT) has a standard rate of 18%. An equalization tax is applied to local purchases at 2% and to importations at 5%.

³⁷CUSTOMS AND DUTIES

In January 2000, Senegal put into effect a new tariff scheme that conforms to the common external tariff (CET) scheme agreed on by member nations of the West African Economic and Monetary Union (WAEMU). Under this new tariff structure, Senegal has four simple tariff rate categories: 0% on cultural and scientific goods, agricultural inputs, and capital goods and computer equipment not available from local production; 5% on raw materials, crude oil, and cereals for industry; 10% on semifinished products, intermediate goods, diesel and fuel oil; and 20% on consumer goods, capital goods and computer equipment available from local production, and vehicles. However, there also exists an array of other import tariffs, with a maximum combined rate of 52% and a value-added tax (VAT) of 18% applied to all imports.

In 1982, Senegal abolished its import licensing system, opening the market to all countries on an equal basis; previously, only products from the franc zone and the European Union (EU) could be imported without a license. Certain import restrictions exist on agricultural and industrial products that support the Senegalese economy.

³⁸FOREIGN INVESTMENT

Following independence, Senegal's economic policy shifted from a largely laissez-faire, noninterventionist stance to a policy of increasing government participation in economic affairs. By 1975, the government had effectively nationalized groundnut trade and processing, assumed majority control of the two main phosphate companies, and nationalized water distribution and electricity production. Half a generation later, in 1991, a slow privatization of the parastatal sector was under way.

In spite of its parastatal tradition, Senegal encourages private investment, which remains substantial. The investment code, enacted in 1962 and significantly revised in 1972, 1978, and 1981, encourages both domestic and foreign private investment in industrial, agricultural, mineral, transport, tourist, and other enterprises that conform to the goals of the national development program. Incentives include tax advantages and exemptions from customs and duties.

An industrial free trade zone located outside Dakar offers preferential access to West African Economic Community, ECOWAS, and European Economic Community countries. Aside from exchange-control regulations, there are no restrictions on the repatriation of capital and earnings for amounts up to CFA 200,000; above this amount, prior government approval is required. By the beginning of 1992, 15 firms had begun operations in the zone. In December 1983, Senegal signed a bilateral investment treaty with the United States, becoming the first sub-Saharan African nation to do so.

Foreign investment rose steadily from 13.8% of GDP in 1993 to 16.5% in 1997. In 1997, annual foreign direct investment (FDI) inflows peaked at \$176 million, but have declined since, with some

ups and downs. In 2001, FDI inflow was \$125.5 million, up from \$88 million in 2000. In the period 2001–04, FDI inflows totaled \$239 million at an average rate \$59.75 million per year. Most private investment in Senegal has come from France, and the telecommunications sector has attracted the most foreign investment.

³⁹ECONOMIC DEVELOPMENT

Senegal's development program addresses the basic problems encountered by Senegal's economy: lack of diversified output, the inefficiency of investments, the role of state in economic activity, and the excessive expansion of domestic consumer demand. These problems have been partly addressed by programs focusing on food self-sufficiency, fishing, and tourism, and by strengthening high-return activities. Projects such as the Manantali irrigation project, the phosphate-to-fertilizer recovery project, and the trawler modernization program are examples of what Senegal is doing within this policy framework. In the area of manufacturing, capacity utilization improvement, equipment modernization, and low-capital production are emphasized. Since 1994, the government has made progress in privatizing state-owned enterprises, reducing labor costs to improve competitiveness in the manufacturing sector, and liberalizing trade by eliminating export subsidies and removing restrictions on certain strategic imports. Private economic revenues accounted for roughly over 80% of gross domestic product (GDP) in 2005, but trade liberalization had not progressed as much as planned.

In 2000, Senegal became eligible for around \$800 million in debt service relief under the International Monetary Fund (IMF)/ World Bank Heavily Indebted Poor Countries (HIPC) initiative. In 2003, the IMF approved a \$33 million three-year Poverty Reduction and Growth Facility (PRGF) Arrangement for Senegal, to support the government's economic reform program. In September of 2005, the World Bank and the IMF backed a deal to cancel about \$55 billion of debts owed by 18 of the world's poorest countries, 14 of which are in sub-Saharan Africa including Senegal. The government is committed to continue the donor-supported economic reform program as outlined in the IMF's three-year poverty reduction and growth facility (PRGF). Senegal's Agency for the Promotion of Investment (APIX) aims to promote foreign investment.

⁴⁰SOCIAL DEVELOPMENT

Since 1955, a system of family allowances for wage earners has provided modest maternity and child benefits. The system is financed by employer contributions at the rate of 7% of gross salary; an additional 1–5% contribution finances a fund for occupational health and accident coverage. Shared equally by employer and employee is a 6% contribution to a fund for general medical and hospital expenses. In addition, employees contribute 4.8% of gross salary to a retirement fund and employers contribute 7.2%. The retirement age is 55. This program covers employed persons, including domestic, seasonal and day workers.

According to the UN only 20% of women participate in the work force. Discrimination against women is widespread in both education and employment. Although prohibited by law, female genital mutilation is practiced by ethnic groups in rural areas. Women in urban areas, however, are making progress in the workplace. The government adopted legislation mandating fines and prison

terms of up to three years for sexual harassment. Although minority religions are protected under law and are free to practice their religions, non-Muslims may face discrimination in civil, political, or economic matters.

Despite the vigorous multiparty political activity, there have been charges of human rights violations and electoral irregularities, as well as restrictions on freedom of press and association. Security forces commit abuses including arbitrary arrest and detention, beatings, and torture.

⁴¹HEALTH

As of 2004, there were an estimated 7 physicians, 3 pharmacists, 1 dentist, 7 midwives, and 22 nurses per 100,000 people. Approximately 78% of the total population had access to safe drinking water and 70% had adequate sanitation. Total health care expenditure was estimated at 4.5% of GDP.

Major health problems include measles and meningitis along with such water-related diseases as malaria, trypanosomiasis, onchocerciasis, and schistosomiasis. There were approximately 258 cases of tuberculosis per 100,000 people. Malnutrition was prevalent in 23% of all children under age five. Goiter was present in 41 of 100 school-age children. Immunization rates for children up to one year old were: tuberculosis, 80%; diphtheria, pertussis, and tetanus, 65%; polio, 65%; and measles, 65%. Infant mortality was 54.12 per 1,000 live births in 2005; maternal mortality was 560 per 100,000 live births in 1998. As of 2002, the crude birth rate and overall mortality rate were estimated at, respectively, 37 and 8.1 per 1,000 people. Only around 11% of married women (ages 15 to 49) used contraception. The total fertility rate in the same year was 5.1 children per woman living through her childbearing years. In 2005, life expectancy was 58.90, an improvement over the previous years.

The HIV/AIDS prevalence was 0.80 per 100 adults in 2003. As of 2004, there were approximately 44,000 people living with HIV/AIDS in the country. There were an estimated 3,500 deaths from AIDS in 2003.

⁴²HOUSING

Most housing in Dakar is like that of a European city. Elsewhere, housing ranges from European-type structures to the circular mud huts with thatched roofs common in villages.

Since World War II, the growth of Dakar and other towns has been rapid, with government activity largely concentrated on improvement of urban housing and sanitation. In 1952, the city of Pikine was chosen as a place to rehouse about 100,000 people who were evicted from the slums of Dakar. In 2002, there were about one million people in Pikine. The town of Dalifort, between Pikine and Dakar, has since been chosen as a new site for government projects of rehousing. According to the latest available information for 1980–88, the total housing stock numbered 1,350,000 with 4.9 people per dwelling.

⁴³EDUCATION

Education is compulsory for six years of primary school, for students between ages 6 and 12. For those attending secondary school, there are options for a seven-year general education (in two cycles of four years and three years) or a five-year technical or

vocational program (in two cycles of three years and two years). The academic year runs from October to July.

In 2001, about 3% of children between the ages of four and six were enrolled in some type of preschool program. Primary school enrollment in 2003 was estimated at about 69% of age-eligible students. The same year, secondary school enrollment was less than 19% of age-eligible students. It is estimated that about 47.8% of all students complete their primary education. The student-to-teacher ratio for primary school was at about 49:1 in 2003; the ratio for secondary school was about 27:1. In 2003, private schools accounted for about 11% of primary school enrollment and 25% of secondary enrollment.

The University of Dakar has two graduate schools and numerous research centers. For over 30 years, the University of Dakar offered free tuition and generous subsidies to students. However, in 1994 it began implementing new austerity measures aimed at scaling back enrollment, raising academic standards and getting students to pay for more of the cost of their education. A polytechnic college opened at Thiès in 1973. Other colleges include a national school of administration at Dakar and a school of sciences and veterinary medicine for French-speaking Africa. Universities and equivalent institutions had about 29,000 students in 1998. The adult literacy rate for 2004 was estimated at about 39.3%, with 51.1% for men and 29.2% for women.

As of 2003, public expenditure on education was estimated at 3.6% of GDP.

⁴⁴LIBRARIES AND MUSEUMS

There are four major libraries in Senegal, all located in Dakar. The oldest is the Archives of Senegal, founded in 1913, which has a collection of more than 26,000 volumes. The largest is the Central Library of the University of Dakar, founded in 1952, which has over 306,000 volumes. The Basic Institute of Black Africa (Institut Fondamental d'Afrique Noire—IFAN) and the Alliance Française maintain libraries of over 70,000 and 7,000 volumes, respectively. In addition to these major facilities, there are specialized libraries attached to various research institutes. In total, Senegal had 10 libraries associated with institutes of higher education in 2002.

The Museum of African Art in Dakar and the History Museum and the Museum of the Sea on Gorée Island are operated by IFAN. There are natural history museums in Dakar and Saint-Louis and a local museum in Saint-Louis.

⁴⁵MEDIA

Telephone and telegraph services, publicly owned and operated, are good by African standards, particularly in the coastal area and in the main centers of peanut production. In 2003, there were an estimated 22 mainline telephones for every 1,000 people; about 9,800 people were on a waiting list for telephone service installation. The same year, there were approximately 56 mobile phones in use for every 1,000 people. French submarine cables connect Dakar with Paris, Casablanca, Conakry (Guinea), and Recife (Brazil), and radiotelephone facilities are also in operation. The postal system provides international telephone facilities.

The government-operated radio and television service has transmitters throughout the country. The two national radio networks based in Dakar broadcast mostly in French, while the regional stations in Rufisque, Saint-Louis, Tambacounda, Kaolack,

and Ziguinchor, which originate their own programs, broadcast primarily in six local languages. In 2004, there were over 25 privately-owned radio stations. There are no privately owned television stations in the country, but French and South African satellite services are available. In 2003, there were an estimated 126 radios and 78 television sets for every 1,000 people. The same year, there were 21.2 personal computers for every 1,000 people and 22 of every 1,000 people had access to the Internet. There were three secure Internet servers in the country in 2004.

The constitution guarantees freedom of opinion, which the press is generally free to exercise. In 2004, there were about 15 independent dailies and three government dailies. The main papers with 2002 circulation were: *Le Soleil du Sénégal*, the PS party newspaper, with an estimated 45,000 circulation, and *Sud Quotidien* (30,000). There are also several weekly newspapers and magazines.

⁴⁶ORGANIZATIONS

There are chambers of commerce, industry, and agriculture in the principal cities. Professional and trade associations also exist. The Consumers International Subregional Office for West and Central Africa is located in Dakar.

The Alliance Française sponsors lectures and concerts. Of the many sport and social associations in the towns, those for soccer are especially popular, but racing clubs, aero clubs, and automobile clubs are also active. National youth organizations include the Democratic Youth Movement, the Socialist Youth Movement, Young Workers Movement, YMCA, and the Senegalese Scout Confederation. The John F. Kennedy Center Dakar encourages youth participation in volunteer efforts.

Volunteer service organizations, such as the Lions Clubs International, are also present. The Daniel Boitier Center in Dakar is a Roman Catholic organization for the study of social and economic problems. Panos Institute networks with community groups and organizations to encourage community development projects. The African Council of AIDS Service Organizations is based in Dakar. Other social action groups include the Femmes Developpement Entreprise en Afrique, Goree Institute, and Hope Unlimited. International organizations with national chapters include Amnesty International, Defence for Children International, Caritas, Habitat for Humanity, UNICEF, and the Red Cross.

⁴⁷TOURISM, TRAVEL, AND RECREATION

The comfortable climate, variety of cultural attractions, attractive physical features such as the coastal beaches and the 5,996-sq-km (2,315-sq-mi) Niokolo-Koba National Park, and the relative proximity to Europe have all combined to make Senegal an increasingly popular vacation area and international conference center. Gorée Island, near Dakar, has many former slave houses, where perhaps 20 million slaves were kept before being shipped to America between 1536 and 1848. Wrestling and fishing are popular, and hunting is allowed from December to May on an 80,000-hectare (198,000-acre) reserve.

All visitors arriving from infected areas must have a valid yellow fever vaccination certificate. Visas are required for all foreign nationals except those of: Algeria, Mauritius, South Africa, Japan, Taiwan, Israel, Canada, the European Economic Community

(EEC), the United States, and the Economic Community of West African States (ECOWAS). Visas are valid for up to 90 days.

In 2003, there were 353,539 tourists who arrived in Senegal, a 17% increase from the previous year. Hotel rooms numbered 10,268 with 20,437 beds and an occupancy rate of 37%. The average length of stay was four nights.

According to 2005 US Department of State estimates, the daily cost of staying in Dakar was \$213. Other areas were less at \$114 per day.

⁴⁸FAMOUS SENEGALESE

Blaise Diagne (1872–1934) was the first African to be elected to the French parliament and to hold office in the French government as an undersecretary of state. Léopold-Sédar Senghor (1906–2001), president of Senegal from 1960 until his retirement in 1980, was a French-language poet of distinction; in 1984, he became a life member of the French Academy, the first black African to receive that honor. Abdou Diouf (b.1935) was president of Senegal (1981–2000), after serving as prime minister (1970–80). Abdoulaye Wade (b.1926) became president in 2000. Among Senegalese writers are Birago Diop (1906–89), author of short stories, and David Diop (1927–60), an internationally known poet. Ousmane Sembene (b.1923) is a film director and writer of international repute. Cheikh Anta Diop (1923–86), RND leader, wrote many works of distinction on African history.

⁴⁹DEPENDENCIES

Senegal has no territories or colonies.

⁵⁰BIBLIOGRAPHY

Berg, Elizabeth L. Senegal. New York: Marshall Cavendish, 1999. Boone, Catherine. Merchant Capital and the Roots of State Power in Senegal, 1930–1985. New York: Cambridge University Press,

Clark, Andrew Francis. *Historical Dictionary of Senegal*. 2nd ed. Metuchen, N.J.: Scarecrow Press, 1994.

Gellar, Sheldon. *Senegal: An African Nation between Islam and the West.* 2nd ed. Boulder, Colo.: Westview Press, 1995.

Getz, Trevor R. Slavery and Reform in West Africa: Toward Emancipation in Nineteenth-century Senegal and the Gold Coast. Athens: Ohio University Press, 2004.

Lambert, Michael C. Longing for Exile: Migration and the Making of a Translocal Community in Senegal, West Africa. Portmouth, N.H.: Heinemann, 2002.

Robinson, David. Paths of Accommodation: Muslim Societies and French Colonial Authorities in Senegal and Mauritania, 1880–1920. Athens, Ohio: Ohio University Press, 2000.

Zeilig, Leo and David Seddon. *A Political and Economic Dictionary of Africa*. Philadelphia: Routledge/Taylor and Francis, 2005.



SEYCHELLES

Republic of Seychelles



CAPITAL: Victoria

FLAG: The flag is made up of five oblique bands of (left to right) blue, yellow, red, white, and green.

ANTHEM: Begins "Seychellois both staunch and true."

MONETARY UNIT: The Seychelles rupee (R) is a paper currency of 100 cents. There are coins of 5, 10, and 25 cents and 1, 5, 10, 20, 25, 50, 100, 1,000, and 1,500 rupees and notes of 10, 25, 50, and 100 rupees. R1 = \$0.18182 (or \$1 = \$5.5) as of 2005.

WEIGHTS AND MEASURES: The metric system is the legal standard.

HOLIDAYS: New Year's, 1–2 January; Labor Day, 1 May; National Day, 5 June; Independence Day, 29 June; Assumption, 15 August; All Saints' Day, 1 November; Immaculate Conception, 8 December; Christmas, 25 December. Movable religious holidays include Good Friday, Easter Monday, Corpus Christi, and Ascension.

TIME: 4 PM = noon GMT.

¹LOCATION, SIZE, AND EXTENT

Seychelles, an archipelago in the Indian Ocean, consists of an estimated 115 islands, most of which are not permanently inhabited. The second-smallest country in Africa, Seychelles has an area of 455 sq km (176 sq mi), of which Mahé, the principal island, comprises 144 sq km (56 sq mi). Comparatively, the area occupied by Seychelles is slightly more than 2.5 times the size of Washington, DC. There are two main clusters: one is a granitic group, centering around Mahé; the other, to the sw, includes the coralline Aldabra Islands and the Farquhar group. Situated about 1,600 km (1,000 mi) off the east coast of Africa, Mahé extends 27 km (17 mi) N–s and 11 km (7 mi) E–w.

The capital city of Seychelles, Victoria, is located on the island of Mahé.

²TOPOGRAPHY

The Seychelles Islands are the highest points of the Mascarene Ridge, an Indian Ocean ridge running in a generally north-south direction. The granitic islands rise above the sea surface to form a peak or ridge which, in the case of Mahé, attains an elevation of 912 m (2,992 ft) at Morne Seychellois, the highest point. Rugged crests, towering cliffs, boulders, and domes contribute to the islands' great natural beauty. Here and there, in the hollows in the rock relief, are pockets of lateritic soil, often very thin and easily eroded. Mahé possesses white, sandy beaches behind which are flats of coral and shell known locally as plateaus. Small streams descending the mountain slopes deposit alluvial material, creating the most fertile soils on the island.

The coralline Seychelles are, in contrast, low lying, rising only a few feet above the surface of the sea. Many have the typical Indian Ocean lagoon. Soils tend to be thin, with poor moisture retention. These islands are suited only to the coconut palm and a few other species.

³CLIMATE

Although the Seychelles Islands lie close to the equator, their maritime situation results in coastal temperatures that are fairly constant at about 27°C (81°F) throughout the year. At higher altitudes, temperatures are lower, especially at night. Mean annual rainfall at sea level on Mahé is 236 cm (93 in); in the mountains there may be as much as 356 cm (140 in) a year. On the southwestern coral islands, rainfall is much lower, averaging about 50 cm (20 in) a year on Aldabra. May to October is the relatively dry sunny season; in this period, the southeast monsoon winds bring brief showers every two or three days. The northwest monsoon arrives in December and continues until March, bringing frequent and heavy rain. Humidity is high, especially in the coastal areas.

⁴FLORA AND FAUNA

Primary forest is found only on Praslin and Curieuse islands, northeast of Mahé. On Praslin, native forests of coco-de-mer have been protected in small reserves; its fruit, a huge coconut weighing up to 18 kg (40 lb), is the largest seed in the world and this is the only place were the palm is found growing wild. Virtually all the broadleaf evergreen rain forest has been cut down. In its place are the coconut plantations, with occasional patches of vanilla. Other existing trees are native to the islands and have adapted to the local conditions. Underplanting is quite usual and includes avocado, breadfruit, banana, cinnamon, mango, papaya, patchouli, and pineapple.

Sharks abound in the surrounding oceans, but on land there are no reptiles or mammals that present a threat to human life. The most noteworthy animal is the giant tortoise; once very plentiful, the species is now sorely depleted. There is a great variety of bird life including dozens of the world's rarest species, but very few insects.

⁵ENVIRONMENT

Seychelles does not have the resources to maintain a comprehensive program of environmental regulation. The monitoring of the environment is complicated by the fact that the nation consists of 15 islands distributed over a 1.3 million sq km area. Seychelles has no natural fresh water resources. In addition, the nation has a water pollution problem due to industrial by-products and sewage. Fires, landslides, and oil leakage also affect the environment in Seychelles.

The government Environmental Management Plan of Seychelles 1990–2000 proposed 12 areas of environmental regulation. The Aldabra atoll is a native preserve on the UNESCO World Heritage list, as is the Vallée de Mai Nature Reserve. The Port Launay Coastal Wetlands are listed as a Ramsar site. The Ministry of Planning and External Relations and the Ministry of National Development hold principal environmental responsibility.

According to a 2006 report issued by the International Union for Conservation of Nature and Natural Resources (IUCN), the number of threatened species included 3 types of mammals, 13 species of birds, 3 types of reptiles, 6 species of amphibians, 10 species of fish, 2 types of mollusks, 2 species of other invertebrates, and 45 species of plants. The olive ridley, hawksbill, and green sea turtles and the Seychelles black parrot, Seychelles magpie robin, and Seychelles warbler are threatened species. The Aldabra brush warbler and the Seychelles parakeet (or parrot) have become extinct.

⁶POPULATION

The population of Seychelles in 2005 was estimated by the United Nations (UN) at 81,000, which placed it at number 181 in population among the 193 nations of the world. In 2005, approximately 8% of the population was over 65 years of age, with another 26% of the population under 15 years of age. According to the UN, the annual population rate of change for 2005–2010 was expected to be 1.0%, a rate the government viewed as too high. A National Population Policy, finalized in 2002, contained programs aimed at limiting population growth. The projected population for the year 2025 was 88,000. The overall population density was 180per sq km (466 per sq mi), with 80% of the population living on the island of Mahé.

The UN estimated that 50% of the population lived in urban areas in 2005, and that urban areas were growing at an annual rate of 1.24%. The capital city, Victoria, had a population of 25,000 in that year.

⁷MIGRATION

Entry for the purpose of employment is strictly controlled. Since the 1950s, some retirees from the United Kingdom have settled in Seychelles. In 2000 the total number of migrants was 5,000. In 2005, the net migration rate was an estimated -5.54 migrants per 1,000 population. The government views the emigration level as too high, but the immigration level as satisfactory.

⁸ETHNIC GROUPS

There are no distinct ethnic divisions, apart from small Indian and Chinese groups constituting about 1% of the total population.

The bulk of the population is Seychellois, a mixture of African, French-European, and Asian strains.

⁹LANGUAGES

Creole, a simplified form of French with borrowings from African languages, has been the first language since 1981 and is the initial language in public schools; it is spoken by about 91.8% of the population. English and French are also widely spoken as second languages. English is the first language of about 4.9% of the population. English, Creole, and French are all considered to be official languages; English is the official language of the National Assembly.

¹⁰RELIGIONS

The great majority of the population practices Christianity. According to the most recent estimates, Roman Catholics constituted about 87% of the Christian community; Anglicans totaled another 7%. Other Christian churches include Baptists, Seventh-Day Adventists, the Assemblies of God, the Pentecostal Church, Nazarites, and Jehovah's Witnesses. Hindus, Muslims, and Baha'is are also present.

The constitution provides for freedom of religion and there is no state religion; however, the government does offer sometimes substantial financial assistance to churches from the state budget, primarily in the form of grants, through an application process that is open to all.

¹¹TRANSPORTATION

Until the opening of the international airport on Mahé in 1971, the Seychelles Islands were entirely dependent on the sea for their links with the rest of the world. Until 1970, passenger and cargo service by ship was irregular. In the early 1970s, however, new deepwater facilities were dredged at Victoria Harbor. Private ferries connect Mahé to Praslin and La Digue. As of 2005, there were five merchant ships of 1,000 GRT or more, totaling 42,223 GRT.

The road network totaled an estimated 280 km (174 mi) in 2002, of which 176 km (109 mi) were paved. One road encircles the island and another runs across the island by way of the central mountain ridge. There were 5,100 automobiles and 2,000 commercial vehicles in 1995.

In 2004 there were an estimated 15 airports, 8 of which had paved runways as of 2005. Seychelles International Airport is at Pointe Larue on Mahé. Flights to London, Zürich, Frankfurt, and Rome are in service via Air Seychelles, the national carrier. Air France's scheduled flights connect Seychelles with Europe. In 2001 (the latest year for which data is available) about 420,000 passengers were carried on scheduled domestic and international flights. Ligne Aérienne Seychelles (LAS), a private line, ran charter flights to Australia, Singapore, Botswana, and Malawi.

¹²HISTORY

The Portuguese explorer Vasco da Gama discovered the Seychelles Islands (then uninhabited) in 1502, and an English expedition visited the islands in 1609. The name Seychelles derives from the Vicomte des Séchelles, Louis XV's finance minister. The French first claimed the islands in 1756, but colonization did not begin until 1768, when a party of 22 Frenchmen arrived, bringing with them a number of slaves. As competition grew among European nations

for the lucrative trade with India and Asia, more and more seamen called at the islands to provision their vessels and to pick up commodities useful for trade.

The French and British battled for control of the islands between 1793 and 1813. French bases were blockaded in 1794 and again in 1804; on each occasion, the French capitulated. Under the Treaty of Paris (1814), the islands, together with Mauritius, were ceded to Britain. Both before and after the cession, the islands were administered from Mauritius as dependent territories. When the British made clear that they would enforce the ban on slavery throughout the Empire, many of the French landowners who had continued to import African slaves, largely from Mauritius and Réunion, departed for Africa and elsewhere, taking their slaves with them. However, with slavery ended, thousands of liberated slaves and others came into the islands. Indian labor was introduced to work on the plantations and some Chinese immigrants became shopkeepers.

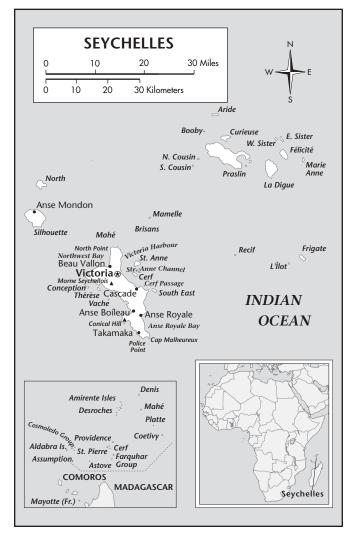
In 1872, a Board of Civil Governors was created, increasing the degree of political autonomy; a Legislative Council and an Executive Council were established in 1888. On 31 August 1903, the islands became a crown colony, no longer subordinate to Mauritius. By this date, the cosmopolitan character of Seychelles had been established. Intermarriage between the descendants of the French, African, and Asian populations produced the Seychellois of today.

In 1948, the first elections were held, filling four seats on the Legislative Council. A new constitution was written in 1966 and promulgated in 1967. It vested authority in a governor and a Governing Council. General elections, the first based on the principle of universal adult suffrage, were held in December 1967 for the new Legislative Assembly. Further amendments to the constitution in March 1970 gave the Seychellois greater autonomy over affairs of internal government.

Seychelles achieved independence at 12:05 AM on 29 June 1976. Upon independence, the UK government recommended the transfer from the British Indian Ocean Territory to Seychelles of the island groups of Aldabra and Farquhar and the island of Desroches. These islands, which had been detached from Seychelles in 1965, were duly returned to the new republic.

James Richard Marie Mancham, then leader of the conservative Seychelles Democratic Party, became president on independence, heading a coalition government that included Seychelles People's United Party (SPUP) leader France Albert René as prime minister. Mancham was overthrown by a coup on 5 June 1977 and went into exile; René became president. He suspended the constitution, dismissed the legislature, and ruled by decree.

In 1978, a new political party, the Seychelles People's Progressive Front (SPPF), absorbed the SPUP. The constitution of March 1979, adopted by referendum, established a one-party state as the country drifted toward a Marxist political system. In November 1981, about 50 mercenaries recruited in South Africa landed in Mahé, briefly seized the airport, and apparently planned to return Mancham to power; however, Seychellois troops forced them to flee. Tanzanian troops, airlifted to Seychelles following this incident, also played a part in restoring order after an abortive army mutiny of 17–18 August 1982 took at least nine lives. All Tanzanian troops had left the country by the end of 1984. A number of other plots have been alleged since then.



Location: $3^{\circ}41'$ to $10^{\circ}13'$ s; $46^{\circ}12'$ to $56^{\circ}17'$ e. Territorial sea limit: 12 miles.

René was reelected president without opposition in June 1984. Since then, the Seychelles made progress economically and socially. Under rising pressure to democratize, in December 1991, René agreed to reform the electoral system. Multiparty elections were held in July 1992 (the first since 1974), and the prospect of reconciliation between René and Mancham supporters was raised. Many dissidents, including Mancham, returned from exile. In June 1993, 73% of the voters approved a new constitution providing for multiparty government.

Since the introduction of multiparty competition, the SPPF has remained dominant, but has gradually seen its popularity weaken. Presidential and National Assembly elections were held 23 July 1993, with René winning the presidency and the SPPF capturing all but one of the directly elected legislative seats. In the 1998 contest, René obtained 66.7% of the presidential vote and his party captured 30 of 34 seats. In August 2001 elections, René again defeated his opponents, but this time by only 54.19%, and in National Assembly elections in December 2002—the first to be held separately from presidential elections—the SPPF captured 23 seats to 11 for the SNP.

In April 2004, after 27 years in power, René—barred constitutionally from running for a third term—handed over power to his

vice president James Michel. The move gave Michel time to establish himself, and as SPPF party chair, René continued to exercise power behind the scenes. One sign of this power was the expansion of the central committee from 20 to 25 members composed of former ministers and key civil servants. In the annual SPPF congress in May 2005, Vice President Joseph Belmont was named to be Michel's running mate.

Whether the SPPF would continue its political dominance was believed to hinge primarily on the economy. Real GDP was expected to contract for the fourth consecutive year in 2006.

¹³GOVERNMENT

The 1976 constitution provided for a multiparty system, but was replaced in 1979 with a document authorizing a one-party state. The June 1993 constitution reestablished multiparty elections for president and for a National Assembly consisting of 33 members, 22 directly elected and 11 allocated on a proportional basis. The president is both head of state and head of government and appoints a cabinet of ministers from outside the National Assembly. Typically, the president also holds key ministerial posts. While the 1993 constitution guarantees extensive political and civil liberties, it also allows the curtailment of freedom of expression in order to protect "the reputation, rights, and freedoms of private lives of persons." This is a thinly veiled limitation on the freedom of the press. The independent media was the target of restrictions under the René administration.

In 1996, the SPPF successfully introduced constitutional changes, including the enlargement of the National Assembly to 35 (with 10 members to be chosen by proportional representation) and creation of the post for a vice president. In 1998, the United Opposition (UO) boycotted the National Assembly meetings protesting the SPPF's heavy-handed behavior. Presently, the National Assembly comprises 34 seats, 25 elected by popular vote and 9 allocated on a proportional basis to parties winning at least 10% of the vote.

The next presidential elections were due to take place by August 2006 with parliamentary elections scheduled to occur no later than the end of 2007. Parliamentary elections may be concurrent with presidential elections. The president and members of the National Assembly serve five-year terms.

¹⁴POLITICAL PARTIES

Before 1978 there were two political parties, the Seychelles Democratic Party (SDP) and the Seychelles People's United Party (SPUP), both founded in 1964. In the last legislative elections prior to independence, on 25 April 1974, the SDP won 13 of 15 elective seats and the SPUP 2. Appointments in June 1975 brought total party strength to 18 for the SDP and 7 for the SPUP. The successor to the SPUP, the Seychelles People's Progressive Front (SPPF), was established in 1979 as the sole legal party, with the avowed objective of creating a Socialist state; the SDP was declared to have "disappeared." There were at least three opposition groups in exile. In the 1979 parliamentary elections, 55 candidates sanctioned by the SPPF competed for 23 elective seats in the People's Assembly. In the 1983 parliamentary elections, 17 of the 23 elected candidates ran unopposed; and in the December 1987 elections, 36 candi-

dates, all of them members of the SPPF, competed for the 23 seats in the People's Assembly.

After René's announcement of a return to multiparty democracy, parties began to organize in preparation for an election to a constituent assembly in July 1992. Many dissidents returned from exile and the Democratic Party (DP) was reestablished. Also established were the Seychelles Party (PS), the Seychelles Democratic Movement (MSPD), and the Seychelles Liberal Party (SLP).

After the 23 July 1993 elections, eight opposition members obtained seats in the 33-seat National Assembly. René won the presidential election with 59.5% of the vote. The Parti Seselwa, the Seychellois National Movement, and the National Alliance Party opposed the adoption of the new constitution in 1993 and contested the July 1993 elections as the United Opposition (UO) coalition. Its presidential candidate, former president Mancham, received 36.6% of the vote. The SPPF won 21 legislative seats to the DP's 1. The SPPF was also given 6 of the 11 seats apportioned according to the percentage of the votes won; the DP, 4 seats; and the UO, 1 seat.

In the 1998 elections, the SPPF captured 30 seats; the UO three; and the DP only one seat. The Reverend Wavel Ramkalawan replaced James Mancham as leader of the opposition, and in late 1998, the UO changed its name to the Seychelles National Party (SNP). In National Assembly elections held in December 2002, the SPPF captured 23 seats to 11 for the SNP. The SPPF retained a strong grassroots structure throughout the islands.

¹⁵LOCAL GOVERNMENT

All seats on the 23 elected district councils (formerly the SPPF district branch committees) are held by SPPF members. In June 2003, SPPF delegates to a special party congress agreed that members of district committees would be appointed rather than elected.

¹⁶JUDICIAL SYSTEM

Magistrates' courts are normally the courts of the first instance. The Supreme Court hears appeals and takes original jurisdiction of some cases. An independent Appeal Court was established in 2005. The president of Seychelles appoints the chief justice—a naturalized citizen—and also appoints all other judges from other Commonwealth countries on seven-year contracts. As of 2005, the court president was Justice Michael Ramodibedi of Lesotho.

Civil law is based on the French Napoleonic Code, while criminal law follows the British model. Members of the armed forces accused of serious offenses are tried by court-martial unless the president decrees otherwise. Executive and ruling party dominance in the judicial system has been challenged unsuccessfully.

The Constitutional Court convenes weekly, or as needed, to consider constitutional and civil liberties issues. The Court of Appeal convenes twice a year and considers appeals from the Supreme Court and Constitutional Court only. In addition, an industrial court and a rent tribunal exist.

¹⁷ARMED FORCES

In 2005 there were 450 active personnel in the armed forces of Seychelles, including an army of 200 (one infantry company and one security unit) and a paramilitary national guard of 250. There was also a 200-member coast guard, that included 80 marines, and

20 others in an air wing. In 2005, the defense budget totaled \$12.6 million

¹⁸INTERNATIONAL COOPERATION

Admitted to the United Nations on 21 September 1976, Seychelles participates in ECA and several nonregional specialized agencies, such as the IAEA, FAO, the World Bank, UNCTAD, UNESCO, UNIDO, and the WHO. The nation belongs to the ACP Group, the African Development Bank, COMESA, SADC, the Cross-border Initiative in Eastern and Southern Africa (CBI), the Alliance of Small Island States (AOSIS), and the Indian Ocean Commission. It also belongs to the Commonwealth of Nations, G-77, and the African Union. The country has observer status in the WTO. It is part of the Nonaligned Movement. IN environmental cooperation, Seychelles is part of the Basel Convention, the Convention on Biological Diversity, CITES, the London Convention, the Kyoto Protocol, the Montréal Protocol, MARPOL, the Nuclear Test Ban Treaty, and the UN Conventions on the Law of the Sea, Climate Change, and Desertification.

¹⁹ECONOMY

Seychelles possesses a thriving economy, but external debt holds back real economic development. Agriculture, fishing, and forestry accounted for about 4% of GDP in 1999. Crop production is limited by mountainous terrain and low soil fertility, leaving the Seychelles dependent on imports for beef, rice, potatoes, and some fresh produce. The manufacturing sector accounts for 26% of GDP. Since the opening of the international airport in 1971, the Seychelles economy has become dependent on tourism. In 1999, tourism employed 30% of the labor force, and provided the majority of foreign exchange earnings, but in 2000, industrial fishing surpassed tourism as the most important source of foreign exchange. Stiff international competition for tourist dollars caused the government to take steps to broaden the economic base by promoting the development of fishing and light manufacturing. The tourism industry was adversely affected by the 11 September 2001 terrorist attacks on the United States and the subsequent decline in air travel. Tuna fishing and canning accounted for 70% of GDP in 2003.

Although private enterprise and private property are permitted, the public sector drives the economy and accounts for more than 40% of GDP. The government controls the importation, licensing, and distribution of virtually all goods and services, and exercises significant control over all phases of the economy. Since 1990, a program to privatize the economy has resulted in progress in several sectors including tourism, fish processing, and agriculture. In 1995, the American food company Heinz and Co. purchased 60% of the previously state-owned Seychelles Tuna Canning Factory, and the joint venture between the government and Heinz is now the single largest employer in the Seychelles. In addition, most state-owned agricultural land has been turned over to private control. The government is attempting to develop an offshore and free trade zone to further develop the economy and move it away from its dependence upon tourism and fishing.

The economy registered a slight expansion of 1.3% in 2002, before it started plummeting—by -6.3% in 2003 and by -2.0% in 2004; in 2005 real GDP growth was -4.0%. Inflation remained fairly stable but was expected to jump to 10% in 2005 as a result

of the economic recession. The tourism sector continues to suffer as vacationers look for cheaper destination like the Comoros, Mauritius, and Madagascar. In addition, Heinz decided that it will sell its 60% stake in the Indian Ocean Tuna cannery as soon as a buyer is found.

²⁰INCOME

The US Central Intelligence Agency (CIA) reports that in 2005 Seychelles's gross domestic product (GDP) was estimated at \$626.0 million. The CIA defines GDP as the value of all final goods and services produced within a nation in a given year and computed on the basis of purchasing power parity (PPP) rather than value as measured on the basis of the rate of exchange based on current dollars. The per capita GDP was estimated at \$7,800. The annual growth rate of GDP was estimated at -3%. The average inflation rate in 2005 was 4.4%. It was estimated that agriculture accounted for 3.2% of GDP, industry 30.4%, and services 66.4%.

According to the World Bank, in 2002 remittances from citizens working abroad totaled \$1 million or about \$12 per capita and accounted for approximately 0.1% of GDP.

²¹LABOR

In 1996, the labor force numbered 30,900. Services accounted for 71% of the workforce, with industry 19% and agriculture the remaining 10%. In addition, there are self-employed people, casual workers, domestic servants, and agricultural workers on small land holdings. There was no data available as of the unemployment rate in Seychelles.

Seychelles had two trade unions organizations as of 2001: the Seychelles Federation of Workers' Union and the Independent Seychelles Workers Union. Employees have the right to organize and bargain collectively, but in practice most wages are set by the government—the country's largest employer. The government has the right to review and approve labor contracts between individuals and large firms. Approximately 15–20% of the workforce is unionized.

The minimum age for employment is 15, but children are encouraged to attend school until the 9th or 10th grade. Apprenticeships and vocational programs are available to those who leave school early. The minimum wage was \$427 per month in 2001. Most workers also receive a variety of free public services. The legal maximum workweek is 45 to 52 hours, but most government workers work less than that. The government has issued comprehensive occupational health and safety regulations but they are not effectively enforced. The government is making attempts to improve this enforcement.

²²AGRICULTURE

Although agriculture has long been the basis of the Seychelles economy, it contributes only about 4% to GDP. Production in 2004 included coconuts, 3,200 tons; and bananas, 1,970 tons. Tea planting began in the early 1960s. Other crops produced for export are cinnamon bark, vanilla, cloves, and patchouli (an essence used in soap and perfume). In 2004, the Seychelles produced 200 tons of cinnamon bark and 225 tons of tea. Sweet potatoes, yams, breadfruit, and cassava are grown in small quantities but are not suffi-

cient to satisfy the local demand. Oranges, lemons, grapefruit, bananas, and mangoes meet the local requirement only in season.

²³ANIMAL HUSBANDRY

Seychelles is self-sufficient in the production of pork, poultry, and eggs. In 2005 there were about 18,500 hogs, 5,150 goats, and 1,400 head of cattle. Cattle of improved strains are imported and maintained on an intensive feedlot system.

²⁴FISHING

Per capita fish consumption in the Seychelles is very high, yet the development of industrial fishing is at its early stages. The development of port services for foreign tuna fishing fleets since the early 1980s has raised incomes and living standards, while diminishing the role of artisanal fishing. Fishing accounts for about 1% of GDP and about 8% of exports. Foreign vessels fishing in Seychelles waters must be licensed to operate within the 322-km (200-mi) economic zone, which encompassed one of the world's richest tuna-fishing grounds. French investments have focused on tuna fishing and canning. The European Community, Korea, and Japan hold the key licenses to Seychelles coastal fishing. Fish landings by the domestic fleet totaled 86,869 tons, including 36,802 tons of skipjack tuna and 34,734 tons of yellowfin tuna. Exports of fish products totaled \$210.8 million in 2003.

²⁵FORESTRY

Little natural forest remains. Coconut plantations are the main source of timber, aside from imports. A reforestation program projects the planting of 100 ha (250 ac) each year. Imports of forest products totaled \$1.4 million in 2004.

²⁶MINING

Seychelles' mineral production in 2004 consisted granite dimension stone, gravel and crushed rock, and sand. Although production of guano (a phosphate fertilizer comprising bird droppings, extracted from Assumption) ceased in the mid-1980s, a plant with a capacity of 5,000 tons per year remained; modest production was unofficially reported in the mid-1990s. Output of granite dimension stone in 2004 was estimated at 93,000 metric tons, up from 92,120 metric tons in 2002. Gravel and crushed rock output in 2004 was estimated at 213,000 metric tons, up from 212,926 metric tons in the previous year. Sand production in 2004 was estimated at 2,200 metric tons, up from 2,165 metric tons in 2002. Polymetallic nodules were known to occur on the ocean bottom near the Admirante Islands. The Seychelles comprised 40 granitic and at least 50 coralline islands.

²⁷ENERGY AND POWER

Seychelles has a total installed electric generating capacity of 28,000 kW, as of 1 January 2003. Output in 2003 reached 0.24 billion kWh, of which 100% came from fossil fuels. Consumption of electricity in 2003 came to 0.22 billion kWh.

As of 1 January 2005, Seychelles had no proven reserves of crude oil, natural gas, or coal, nor any crude oil refining capacity. All fossil fuel and refined petroleum product consumption was met by imports. In 2004, imports and domestic demand for petroleum products each averaged 4,000 barrels per day. There were no recorded imports or consumption of natural gas or coal in 2003.

²⁸INDUSTRY

In 2000, the manufacturing and construction sector contributed 29% to GDP. The average annual industrial growth rate was averaging 10% in the early 2000s. Tuna fishing and canning accounted for 70% of GDP in 2002. The largest plant is the tuna cannery, opened in 1987 and privatized in 1995 with a 60% purchase by US-based Heinz Inc. The tuna business has grown rapidly, and the joint venture between Heinz and the government was the single largest employer in the Seychelles in 2002. Other factories are smaller and process local agricultural products. A tea factory handles locally grown tea. Others process copra and vanilla pods and extract coconut oil. There is a plastics factory, a brewery and soft drink bottler, and a cinnamon distiller. Salt, cigarettes, boats, furniture, steel products, publications, animal feeds, processed meats, dairy products, paints, and assembled televisions are also produced. Oil exploration is underway, and geophysical and geochemical analyses indicate potential for commercial production.

In 2004, the main contributors to the GDP were transport, communications, and distribution (30.3%), manufacturing (16.7%), government services (12.7%), and hotel and restaurants (10.1%). As of 2006, the Heinz company was liquidating its shares in the tuna canning factory, which had been privatized in 1995.

²⁹SCIENCE AND TECHNOLOGY

Seychelles Polytechnic, founded in 1983 at Victoria, has schools of agriculture, engineering, health studies, humanities and science, and maritime studies. In 2002, there were 18 researchers and 30 technicians engaged in research and development per million people. For that same year, R&D spending totaled R4.080 million. Of that amount, 89.7% came from government sources, with private nonprofit organizations accounting for 3.4% and foreign sources 6.9%.

³⁰DOMESTIC TRADE

The Seychelles Marketing Board (SMB), with wide powers over imports, distribution, and quality of goods, was established in 1984. Though its monopoly on the sale of fruits and vegetables was abandoned in 1987, the SMB still operates all major supermarkets.

(In millions of US dollars)			
Country	Exports	Imports	Balance
World	38.0	245.7	-207.7
Saudi Arabia	14.4	39.8	-25.4
France-Monaco	12.8	26.2	-13.4
Madagascar	2.6		2.6
United Kingdom	1.7	19.5	-17.8
South Africa	1.1	22.2	-21.1
Japan	0.9	1.8	-0.9
Netherlands	0.8	3.3	-2.5
Austria	0.7		0.7
Australia	0.4	4.0	-3.6
Denmark	0.4	2.4	-2.0

SOURCE: 2003 International Trade Statistics Yearbook, New York: United Nations, 2004.

The small Chinese merchant class plays an important part in the retail trade. The variety of domestic goods for sale is very limited. There are price controls on most foodstuffs. The capital of Victoria is the major commercial center of the island. Shops range from supermarkets to a traditional open-air market. A small handicrafts and pottery industry creates products primarily for tourists.

Normal business hours are 8 AM to noon and 1:30 to 4 PM, Monday–Friday; 8 AM to noon on Saturday. Most business is conducted in English, but French is widely spoken.

³¹FOREIGN TRADE

Foreign trade is habitually in deficit. Strict trade regulations hinder trade growth. Preserved fish (73%), fresh fish (8.0%), salted, dried, and smoked fish (6.5%), and shellfish (3.7%) account for the majority of Seychelles's commodity exports. Other exports include cinnamon and vanilla (2.4%).

In 2005, exports totaled \$312 million (FOB—free on board), while imports grew to \$460 million. Most of the exports went to the United Kingdom (27.7%), France (15.8%), Spain (12.6%), Japan (8.6%), Italy (7.5%), and Germany (5.6%). Major imports included food and live animals, manufactured goods, fuel, machinery and transport goods, and chemicals, and they mainly came from Saudi Arabia (15.5%), Spain (13.3%), France (10.3%), Singapore (7%), South Africa (6.8%), Italy (6.7%), and the United Kingdom (4.7%).

³²BALANCE OF PAYMENTS

International Monetary Fund, 2004.

Development aid, income from tourism, and earnings from reexports have generally been sufficient to offset Seychelles' persistent visible trade deficit.

The US Central Intelligence Agency (CIA) reported that in 2001 the purchasing power parity of Seychelles's exports was \$182.6

(In millions of US dollars)		
Current Account		-130.0
Balance on goods	-139.6	
Imports	-376.3	
Exports	236.7	
Balance on services	105.2	
Balance on income	-92.5	
Current transfers	-3.8	
Capital Account		5.0
Financial Account		-64.0
Direct investment abroad	-89.0	
Direct investment in Seychelles	61.4	
Portfolio investment assets	0.1	
Portfolio investment liabilities	1.1	
Financial derivatives		
Other investment assets	-9.8	
Other investment liabilities	-9.8	
Net Errors and Omissions		0.9
Reserves and Related Items		189.1

million while imports totaled \$360.2 million resulting in a trade deficit of \$177.6 million.

The International Monetary Fund (IMF) reported that in 2001 Seychelles had exports of goods totaling \$215 million and imports totaling \$387 million. The services credit totaled \$283 million and debit \$193 million.

Exports of goods and services totaled \$629 million in 2004, up from \$620 million in 2003. Imports grew from \$593 million in 2003, to \$629 million in 2004. The resource balance, while positive in 2003 at \$28 million, decreased to \$0 million in 2004, indicating that imports were growing faster than exports. A similar trend was registered for the current account balance, which deteriorated from -\$6 million in 2003, to -\$21 million in 2004. Foreign exchange reserves (including gold) decreased to \$37 million in 2004, covering less than a month of imports.

³³BANKING AND SECURITIES

The Seychelles Monetary Authority, established in 1978 as the bank of issue, became the Central Bank of Seychelles in 1983. Other government banks are the Seychelles Savings Bank and the Development Bank of Seychelles. Five major commercial banks operate in the Seychelles, namely Barclays, Nouvobanq, Banque Française Commerciale Océan Indien, Bank of Baroda, and Habib Bank. Development of an offshore banking center was announced in 1999.

The International Monetary Fund reports that in 2001, currency and demand deposits—an aggregate commonly known as M1—were equal to \$220.5 million. In that same year, M2—an aggregate equal to M1 plus savings deposits, small time deposits, and money market mutual funds—was \$607.0 million. The discount rate, the interest rate at which the central bank lends to financial institutions in the short term, was 1%.

There is no stock exchange in Seychelles.

³⁴INSURANCE

All private insurance companies were nationalized in 1983 and their business transferred to the State Assurance Corp. Two of the companies doing business in the Seychelles in 1997 were H. Savy Insurance Co., and State Assurance Corp. of Seychelles.

³⁵PUBLIC FINANCE

Annual budgets of increasing deficits were common in the 1980s. The public sector is responsible for two-thirds of Seychelles' employment, and the budget amounts to about 40% of GDP. Public investment focuses on social and physical infrastructure, tourism, and export activities. Some privatization has occurred in recent years, including the privatization of some port operations and the Seychelles Tuna Canning Factory, 60% of which was purchased by Heinz.

The US Central Intelligence Agency (CIA) estimated that in 2005 Seychelles's central government took in revenues of approximately \$343.3 million and had expenditures of \$332.2 million. Revenues minus expenditures totaled approximately \$11.1 million. Public debt in 2005 amounted to 129.7% of GDP. Total external debt was \$276.8 million.

The International Monetary Fund (IMF) reported that in 2002, the most recent year for which it had data, central government revenues were R1,607 million and expenditures were R2,172.8

Revenue and Grants	1,607	100.0%
Tax revenue	999.1	62.2%
Social contributions	253.7	15.8%
Grants	25.1	1.6%
Other revenue	329.1	20.5%
Expenditures	2,172.8	
General public services	770.8	35.5%
Defense	78.8	3.6%
Public order and safety	81	3.7%
Economic affairs	165.5	7.6%
Environmental protection		
Housing and community amenities	54.5	2.5%
Health	136.6	6.3%
Recreational, culture, and religion	23.8	1.19
Education	211.8	9.79
Social protection	302	13.99

million. The value of revenues in US dollars was us\$293 million and expenditures us\$333 million, based on a official exchange rate for 2002 of us\$1 = R5.4800 as reported by the IMF. Government outlays by function were as follows: general public services, 35.5%; defense, 3.6%; public order and safety, 3.7%; economic affairs, 7.6%; housing and community amenities, 2.5%; health, 6.3%; recreation, culture, and religion, 1.1%; education, 9.7%; and social protection, 13.9%.

³⁶TAXATION

As of 2005, Seychelles had a progressive corporate income tax structure made up of four bands, with rates of 0%, 25%, 30%, and 40%. There is no capital gains tax in the Seychelles. A withholding tax of 15% is applied to dividends paid to nonresidents. Residents receiving dividends are not taxed. Interest income paid to nonresidents (excluding banks, financial companies, and other firms whose primary business is money lending) are subject to a 10% withholding rate. A 40% withholding rate is applied to interest received by residents or nonresidents holding a security issued by a Seychelles financial institution, and is applied at the time of redemption. Royalties paid to Seychelles citizens are not taxed, while nonresidents are subject to a 15% withholding rate. The principal indirect taxes are customs duties and a goods and services tax (GST). The GST applies a 12% tax on certain locally manufactured goods and on imported goods (in addition to the customs duty). Local services providers and tourism-related services providers are subject to a GST between 7% and 15%. The Seychelles operates as a tax haven. It applies a territorial basis of tax assessment to corporations, so they are taxed only on the income that is derived directly from the country. The makes it an inviting place for international companies to headquarter, because the profits made by branches are not imputed to the center for tax purposes. Also the government imposes no personal income tax,

although it does require social security contributions.

³⁷CUSTOMS AND DUTIES

All imports are controlled by the Seychelles Marketing Board (SMB), which places quotas on certain imports (such as motor vehicles) and other types of restrictions on other items. Prohibited goods include arms and ammunition, dangerous drugs, pornographic materials, and spearguns. Import tariffs are 30%.

The Seychelles International Trade Zone offers tax benefits and other advantages to exporters.

³⁸FOREIGN INVESTMENT

The government offers full repatriation of after-tax profits; normal exemption from import duties for machinery, spare parts, and raw materials; and possible tariff protection. While parastatals are common in Seychelles, there is no policy of nationalization, though joint ventures are preferred when foreign capital is involved. Public and private investment is sought for the tourist, fishing, agriculture, and manufacturing sectors. In 1995, the government established an International Investment Authority which offers incentives and tax concessions to foreign investors.

Annual foreign direct investment (FDI) inflows to the Seychelles from 1997 to 2000 ranged from \$54.4 million in 1997 to \$60 million in 1999. In 2001, FDI inflows slowed to \$34 million. In 2005, attempts were underway to find a buyer for Heinz's share in the Indian Ocean Tuna cannery, which delayed planned investments in the factory.

³⁹ECONOMIC DEVELOPMENT

The 1985–89 plan sought to create jobs and emphasized developing cash crops, tourism, and the fishing industry. The 1990–94 plan emphasized the need to attract foreign investment. Of considerable interest to donors in the 1990s was the 10-year plan to improve the Seychelles environment. In 1999, the government undertook an intensive review of trade policies in connection with its application to join the WTO, which may increase development. As of 2003, the Seychelles' WTO application was still pending.

The economy continued to contract in 2005, and was expected to continue the same trend in 2006. Tourism still suffers from decreasing numbers of incoming visitors, and manufacturing will remain depressed as a result of insufficient foreign exchange. Prospects for 2007 are somewhat brighter as major investments in luxury hotels are expected to put the economy back on track.

⁴⁰SOCIAL DEVELOPMENT

All citizens residing in Seychelles territory and resident foreign employees are entitled to participate in the social security fund. There is voluntary coverage available to the self-employed. Benefits are provided for old age, disability, survivorship, sickness, and maternity. Employees and employers are required to make monthly contributions. Retirement is set at age 63 with at least five years of residency. There is also a workers' compensation scheme. Health services are free for all residents under the National Health Plan. Although there is no statutory unemployment program, daily subsistence wages are provided under certain conditions.

Traditional Seychelles culture is matriarchal and women are accorded considerable respect within society. However, violence against women, particularly domestic violence, remains a prob-

lem, and has been linked to alcohol abuse. Women are fairly well represented in both the public and private sectors. Inheritance laws do not discriminate against women. In 2004, more than 70% of births were out of wedlock.

Human rights are generally respected although there are still arbitrary arrests and detentions. There is some discrimination against foreign workers. Nongovernmental organizations operate freely.

⁴¹HEALTH

In 2004, the Seychelles had an estimated 132 physicians, 5 pharmacists, 467 nurses, 4 midwives, and 12 dentists per 100,000 people. Approximately, 3.9% of the gross national product went to health expenditures. Water and sanitation were available to over 90% of the Seychelles residents.

The infant mortality rate in 2005 was estimated at 15.53 per 1,000 live births and average life expectancy at 71.82 years. In the same year, the birth rate was 17.3 and the overall mortality rate at 6.6. Approximately 99% of the country's children were vaccinated against measles, 99% against hepatitis B, and 97% against polio. Seychelles has also reached the 2000 goal of attaining at least 90% immunization DPT (diphtheria, pertussis, and tetanus). No cases of polio, measles, or neonatal tetanus were reported, however leprosy was still present.

⁴²HOUSING

As of the 2002 census, there were about 20,270 housing units throughout the nation serving 20,933 households. The average household size was four members. Most homes were made of stone block with corrugated iron roofs (77%); others are constructed of wood frames and walls. Some rural houses were thatched. About 73% of all housing was listed in good condition; 66% of all housing was owner occupied. Of all housing units, 94% had flush toilets, 87% had indoor treated water, and 96% had electricity.

The Home Ownership Scheme lends money for building costs to low-income families, and the Housing Loan Fund provides loans for families who want to purchase or build their own homes. Concrete-block housing developments have been constructed.

⁴³EDUCATION

Since 1980, public education has been free and compulsory for 10 years for children between the ages of 6 and 16. Six years of primary education are followed by five years of secondary education. Vocational courses are offered for secondary students. In 2001, about 90% of children between the ages of four and five were enrolled in some type of preschool program. Primary and secondary school enrollment in 2003 was estimated at about 100% of ageligible students. It is estimated that nearly all students complete their primary education. The student-to-teacher ratio for primary school was at about 14:1 in 2003; the ratio for secondary school was also about 14:1.

Seychelles does not provide education at university level, but there is a teacher-training college and a polytechnic institute. Only members of the National Youth Service can apply to the teacher-training college. In the absence of higher education facilities, many students study abroad, mainly in the United Kingdom. The adult literacy rate for 2004 was estimated at about 91.9%.

As of 2003, public expenditure on education was estimated at 5.2% of GDP, or 10.7% of total government expenditures.

⁴⁴LIBRARIES AND MUSEUMS

The National Archives and a National Library (80,000 volumes) are both located in Victoria (Mahé Island). Seychelles Polytechnic University has 12,000 volumes. The Seychelles National Museum of History is located in the same building as the National Library. There is also a Seychelles Natural History Museum in Victoria.

⁴⁵MEDIA

In 2002, there were 21,700 mainline phones in use nationwide. In 2003, there were an additional 54,500 mobile phones in use.

Radio-Television Seychelles, which is government owned, broadcasts in English, French, and Creole. Television service, controlled by the government, began in 1983. License fees for privately owned radio and television stations are so high that an independent media has not been able to develop. As of 1999 there were three AM radio stations and two television stations. There were 627 radios and 150 television sets per 1,000 population in 1998. In 2002, there were about 11,700 Internet subscribers served by over 260 Internet hosts. There is one daily newspaper—Seychelles Nation (2002 circulation 3,500)—published by the government in English, French, and Creole. The president has the authority to censor publications.

⁴⁶ORGANIZATIONS

Trade groups include the Seychelles Chamber of Commerce and Industry and the Seychelles Farmers' Association. The Women's Association and the Youth Organization are arms of the SPPF. Other youth organizations include the National Youth League of the Seychelles and the Scout and Guide Movement of the Seychelles. There are several sports associations representing such pastimes as tennis, squash, yachting, and track and field. There are national chapters of the Red Cross and Caritas.

⁴⁷TOURISM, TRAVEL, AND RECREATION

The prosperity of Seychelles depends on tourism. Visitors can enjoy coral beaches, water sports including scuba diving, waterskiing, and windsurfing, and boat or yacht tours of the islands. The archipelago's wildlife is also a popular tourist attraction. Valid passports are required, but visas are not. If traveling from an infected area a certificate of vaccination is required.

There were 122,038 tourist arrivals in 2003. Most of the visitors came from France and Germany. Hotel rooms numbered 2,435 with 4,926 beds and an occupancy rate of 46%. That same year the US Department of State estimated the daily cost of staying in Seychelles at \$271.

⁴⁸FAMOUS SEYCHELLOIS

Sir James Richard Marie Mancham (b.1939), leader of the SDP, became Seychelles' first president in 1976. He was deposed in 1977 by France Albert René (b.1935), who served until 2004. James Alex Michel (b.1944) became president in 2004.

⁴⁹DEPENDENCIES

Seychelles has no territories or colonies.

⁵⁰BIBLIOGRAPHY

Bennett, George. Seychelles Pramila Ramgulam Bennett. Oxford, England; Santa Barbara, Calif.: Clio Press, 1993.

Carpin, Sarah. Seychelles. 6th ed. Hong Kong: Odyssey, 2005.

McAteer, William. Rivals in Eden: A History of the French Settlement and British Conquest of the Seychelles Islands, 1742–1818. Sussex, Eng.: Book Guild, 1990.

Scarr, Deryck. Seychelles Since 1770: History of a Slave and Post-Slavery Society. Trenton, N.J.: Africa World Press, 1999.

Skerrett, Adrian. *Birds of the Seychelles*. Princeton, N.J.: Princeton University Press, 2001.

Vine, Peter. Seychelles. 2nd ed. London, Eng.: Immel Publishing, 1992.

Zeilig, Leo and David Seddon. *A Political and Economic Dictionary of Africa*. Philadelphia: Routledge/Taylor and Francis, 2005.



SIERRA LEONE

Republic of Sierra Leone



CAPITAL: Freetown

FLAG: The national flag is a tricolor of green, white, and blue horizontal stripes.

ANTHEM: Begins "High we exalt thee, realm of the free, Great is the love we have for thee."

MONETARY UNIT: The leone (LE) is a paper currency of 100 cents. There are coins of $\frac{1}{2}$, 1, 5, 10, 20, and 50 cents, and notes of 1, 2, 5, 10, 20, 50, 100, and 500 leones. LE1 = \$0.00041 (or \$1 = LE2,452.91) as of 2005.

WEIGHTS AND MEASURES: The metric system is employed.

HOLIDAYS: New Year's Day, 1 January; Independence Day, 27 April; Bank Holiday, August; Christmas, 24–25 December; Boxing Day, 26 December. Movable religious holidays include Good Friday, Easter Monday, Whitmonday, 'Id al-'Adha', and Milad an-Nabi.

TIME: GMT.

¹LOCATION, SIZE, AND EXTENT

Situated on the west coast of Africa, Sierra Leone has an area of 71,740 sq km (27,699 sq mi), extending 338 km (210 mi) n-s and 304 km (189 mi) E-w. Comparatively, the area occupied by Sierra Leone is slightly smaller than the state of South Carolina. It is bounded on the n and E by Guinea, on the E by Liberia, and on the E and E by the Atlantic Ocean, with a total boundary length of 1,360 km (845 mi), of which 402 km (250 mi) is coastline. In addition to the mainland proper, Sierra Leone also includes the offshore Banana and Turtle islands and Sherbro Island, as well as other small islets.

Sierra Leone's capital city, Freetown, is located on the Atlantic Coast.

²TOPOGRAPHY

The Sierra Leone Peninsula in the extreme west is mostly mountainous, rising to about 884 m (2,900 ft). The western part of the country, excluding the Peninsula, consists of coastal mangrove swamps. Farther east, a coastal plain extends inland for about $100-160~\rm km$ ($60-100~\rm mi$); many rivers in this area are navigable for short distances. Stretches of wooded hill country lead east and northeast to a plateau region generally ranging in elevation from 300 to 610 m (1,000 to 2,000 ft). There are peaks of over 1,830 m (6,000 ft), reaching a maximum of 1,948 m (6,390 ft) at Loma Mansa (Bintimani) in the Loma Mountains.

³CLIMATE

Temperatures and humidity are high, and rainfall is heavy. The mean temperature is about 27°C (81°F) on the coast and almost as high on the eastern plateau. There are two distinct seasons: the dry season, from November to April, and the wet season, over the rest of the year, with the heaviest precipitation in July, August, and September. Rainfall is greatest along the coast, especially in the mountains, where there is more than 580 cm (230 in) annually, but it averages more than 315 cm (125 in) a year in most of the

country, with 366 cm (144 in) at Freetown. The relative humidity ranges from an average of 80% during the wet season to about 50% during the dry season.

⁴FLORA AND FAUNA

About 25–35% of the land area, mostly in the north, consists of savanna or grasslands; 20-25%, mostly in the south-center, is low bush; another 20-25%, in the southeast, is secondary forest or high bush; 10-20% is swampland; and 3-5% is primary rain forest.

The emerald cuckoo, which has been described as the most beautiful bird in Africa, is found in Sierra Leone, although it has disappeared from the rest of West Africa. Other species include the Senegal firefinch, common bulbul, little African swift, Didric cuckoo, bronze manakin, cattle egret (or "tickbird"), and many birds that breed in Europe but winter in Sierra Leone. Crocodiles and hippopotamuses are indigenous to the river regions of the coastal plain. As of 2002, there were at least 147 species of mammals, 172 species of birds, and over 2,000 species of plants throughout the country.

⁵ENVIRONMENT

Water pollution is a significant problem in Sierra Leone due to mining by-products and sewage. The nation has about 160 cu km of renewable water resource, with 89% of annual withdrawals used for farming and 4% for industrial purposes. Only 75% of the nation's city dwellers and 46% of those living in rural areas have access to improved water sources. The nation's cities have produced an average of about 0.3 million tons of solid waste per year.

Population pressure, leading to an intensification of agriculture, has resulted in soil depletion, while lumbering, cattle grazing, and slash-and-burn farming have decimated the primary forest. By 1985, deforestation had progressed to a total of 23 square miles. Agricultural lands are gradually replacing forestlands due to the need for food by a population that increased by 80% during the period between 1963 and 1990. The forests of the Sierra

Leone Peninsula are protected. The Sierra Leone River Estuary is a Ramsar wetland site. As of 2003, only 2.1% of Sierra Leone's total land area was protected. Government agencies with environmental responsibilities include the Ministry of Agriculture, Natural Resources, and Forestry, Ministry of Mines, Ministry of Lands and Human Development, Ministry of Energy and Power, and Ministry of Economic Planning and National Development.

Hunting for food has reduced the stock of wild mammals, and Cutamba Killimi National Park, which has some wildlife species found only in this part of West Africa, is exploited by poachers. According to a 2006 report issued by the International Union for Conservation of Nature and Natural Resources (IUCN), the number of threatened species included 12 types of mammals, 10 species of birds, 3 types of reptiles, 2 species of amphibians, 8 species of fish, 4 species of invertebrate, and 47 species of plants. Threatened species in Sierra Leone include the white-breasted Guinea fowl, Diana monkey, the African sharp-nosed crocodile, and several species of shark.

⁶POPULATION

The population of Sierra Leone in 2005 was estimated by the United Nations (UN) at 5,525,000, which placed it at number 107 in population among the 193 nations of the world. In 2005, approximately 3% of the population was over 65 years of age, with another 41% of the population under 15 years of age. There were 97 males for every 100 females in the country. According to the UN, the annual population rate of change for 2005–10 was expected to be 2.3%, a rate the government viewed as too high. Contributing to the high growth rate is the low rate of contraception use, at 3.9% of married woman. The projected population for the year 2025 was 8,663,000. The overall population density was 77 per sq km (199 per sq mi), with the Sierra Leone Peninsula the most densely populated region of the country.

The UN estimated that 37% of the population lived in urban areas in 2005, and that urban areas were growing at an annual rate of 3.59%. The capital city, Freetown, had a population of 921,000 in that year. Other main towns are Koindu, Bo, Kenema, and Makeni.

The prevalence of HIV/AIDS has had a significant impact on the population of Sierra Leone. The UN estimated that 7% of adults between the ages of 15–49 were living with HIV/AIDS in 2001. The AIDS epidemic causes higher death and infant mortality rates, and lowers life expectancy.

⁷MIGRATION

Historically, there has been considerable movement over the borders to and from Guinea and Liberia. In the mid-1980s, the number of nonnative Africans was estimated at 30,000. Since the civil war in 1991, hundreds of thousands of refugees have left Sierra Leone. Of these refugees, 250,000 went to Guinea, 120,000 went to Liberia, and 4,000 went to The Gambia. Repatriation by the United Nations High Commissioner for Refugees (UNHCR) began in February 1997, as 1,400 returned home from Liberia and Mali. By February 1998, UNHCR planned to repatriate 240,000 refugees from Guinea, Liberia, and The Gambia. With the signing of the Lomé peace agreement in 1999, UNHCR planned for the repatriation of the remaining 450,000 Sierra Leonean refugees seeking asylum in the subregion, mainly in Guinea and Liberia, but also in

Côte d'Ivoire, The Gambia, and Nigeria. As of 1999, Sierra Leoneans made up UNHCR's largest refugee caseload in Africa. The total number of migrants in the country in 2000 was 47,000, including remaining refugees. In 2004, some 26,271 refugees returned to Guinea and Liberia. However, in that same year there were yet another 65,437 refugees in Sierra Leone, 61,192 from Liberia, and 138 asylum seekers.

In 2005, the net migration rate was an estimated zero migrants per 1,000 population. This was a significant drop from -18.7 per 1,000 in 1990. The government views the migration levels as satisfactory.

⁸ETHNIC GROUPS

The African population is composed of some 20 native ethnic groups, constituting 90% of the total population. The two largest are the Mende (about 30% of the population) and Temne (about 30%). Other peoples, making up the remaining 30% of the African populace, include the Bullom, Fulani, Gola, Kissi, Kono, Koranko, Krim, Kru, Limba, Loko, Malinke, Sherbro, Susu, Vai, and Yalunka. Creoles, descendants of freed Jamaican slaves who settled in the Freetown area in the late 18th century, account for the remaining 10% of the total population. Refugees from Liberia's recent civil war also live in Sierra Leone, along with small numbers of Europeans, Lebanese, Pakistanis, and Indians.

⁹LANGUAGES

English is the official language; however, it is used regularly only by the literate minority. The Mende and Temne languages are widely spoken in the south and north, respectively. Krio, the mother tongue of the Creoles, derived largely from English, with words added from various West African languages, is the lingua franca and a first language for about 10% of the population, but is understood by 95%.

¹⁰RELIGIONS

Reliable data on the exact numbers of practitioners of major religions is not available. However, most sources estimate that the population is 60% Muslim, 30% Christian, and 10% practitioners of traditional indigenous religions. Muslims were traditionally concentrated in the northern part of the country, and Christians in the south. However, an ongoing civil war has prompted relocation by large masses of the population. Reportedly, many syncretic practices exist, with up to 20% of the populace practicing a mixture of either Muslim or Christianity with traditional indigenous religions. Certain Muslim and Christian holidays are recognized as national holidays. The Inter-Religious Council serves an important role in civil society and works to promote the peace process within the country.

¹¹TRANSPORTATION

In 1970 there were more than 580 km (360 mi) of railway, but by the end of 1975, following an IBRD recommendation, Sierra Leone had dismantled most of its rail system and replaced it with new roadways; since the mid-1980s, only 84 km (52 mi) of narrow-gauge railway has remained, connecting the closed iron mines at Marampa with the port of Pepel, on the Sierra Leone River. The line remains operable but is in limited use. In 2002, Sierra Leone had about 11,700 km (7,270 mi) of roads, of which

some 904 km (562 mi) were paved. In 2003, there were 29,650 registered motor vehicles, including 20,300 automobiles, and 9,350 commercial vehicles.

Freetown has one of the finest natural harbors in the world, with an excellent deepwater quay, built in 1953. In 1970, work was completed on an extension that provides the port with berth facilities for six to eight ships and about 24 hectares (60 acres) of storage area. Pepel specializes in the export of iron ore, and Point Sam, the Sherbro River terminal, handles bauxite and rutile. Bonthe and Sulima are other ports. As of 2005, the merchant marine consisted of two petroleum tankers of 1,000 GRT or more, totaling 7,435 GRT. Sierra Leone has many rivers, however, some are navigable only over short distances for about three months of the year, during the rainy season. Of the 800 km (497 mi) of waterways, 600 km (373 mi) are navigable year round.

In 2004 there were an estimated 10 airports, however, as of 2005, only one had a paved runway, and there were also two heliports. An international airport at Lungi is connected by ferry to Freetown, across the bay. Extension of the runway was completed in 1968, bringing the airport to top-class international airport standard. It is served by about a dozen international airlines with regular flights to Europe, North and South America, and the rest of West Africa. Domestic service operates from Hastings Airfield, 22 km (14 mi) from Freetown, linking the capital to nearly all the large provincial towns.

The national air carrier, founded in 1961 as Sierra Leone Airways, was reconstituted in 1982 as Sierra Leone Airlines, under the management of Alia-Royal Jordanian Airline, which holds a 20% share. In 2003, about 14,000 passengers were carried on scheduled domestic and international flights.

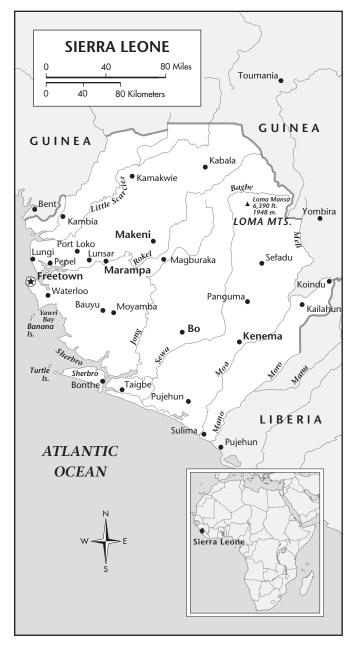
¹²HISTORY

Archaeological research indicates that by AD 800 the use of iron had been introduced into what is now Sierra Leone and that by AD 1000 the coastal peoples were practicing agriculture. Beginning perhaps in the 13th century, migrants arrived from the more advanced savanna lands to the north and east.

European contact began in 1462 with the Portuguese explorer Pedro da Cintra, who gave the mountainous Peninsula the name Sierra Leone ("Lion Mountains"). From the 16th to the early 19th century, the region was raided for slaves for the Atlantic trade, and later in the 19th century, it was ravaged by African war leaders and slavers.

The colony of Sierra Leone was founded by British philanthropists to relieve the horrors of this slave trade. Granville Sharp, a leader in the movement to abolish slavery, planned it as a home for African slaves freed in England. In 1787, he sent out the first settlers to what he called "The Province of Freedom." In the following year, one of the Temne kings and his subordinate chiefs sold and ceded a strip of land on the north shore of the Sierra Leone Peninsula to Capt. John Taylor on behalf of the "free community of settlers, their heirs and successors, lately arrived from England, and under the protection of the British Government." A few years later, they were joined by settlers of African origin from England, Nova Scotia (freed slaves who, as loyalists, had fled the American Revolution), and Jamaica.

The Sierra Leone Company, of which Sharp was a director, was formed in 1791 to administer the settlement. The land did not



LOCATION: 6°55′ to 10° n; 10°16′ to 13°18′ w. BOUNDARY LENGTHS: Guinea, 652 kilometers (405 miles); Liberia, 306 kilometers (190 miles); Atlantic coastline, 406 kilometers (252 miles). Territorial sea limit: 12 miles.

prove as fertile as described, and the settlement was the victim of attacks by neighboring tribes and by a French squadron. The burden of defense and settlement proved too heavy for the company, and Sierra Leone was transferred to the crown in 1808. The colony received additions of land up to 1861 through various treaties of friendship and cession from the local chiefs.

After 1807, when the British Parliament passed an act making the slave trade illegal, the new colony was used as a base from which the act could be enforced. Beginning in 1808, hundreds, and sometimes thousands, of slaves were freed each year, most of them remaining in Sierra Leone. In 1896, a British protectorate was declared over the hinterland of Sierra Leone, which was separate from the colony. Revolts in 1898 were provoked main-

ly by attempts to extend British colonial jurisdiction into the protectorate.

A 1924 constitution provided for the election of three members to a Legislative Council on a restricted franchise, and the constitution of 1951 provided for an elected majority, resulting in African rule. In 1957, the Legislative Council was replaced by a House of Representatives, most members of which were elected, and the literacy requirement for voters was dropped. In 1958, Milton Margai became Sierra Leone's first prime minister; in 1960, he led a delegation to London to establish conditions for full independence.

Independence

Sierra Leone became an independent country within the Commonwealth of Nations on 27 April 1961. Milton Margai continued as prime minister until his death in 1964, when he was succeeded by his half-brother, Albert Margai, who held office until the national elections in March 1967. The outcome of the elections was disputed, but the All-People's Congress (APC) claimed a plurality of the seats in the House of Representatives. Before Siaka Stevens, chairman of the APC, could take office as prime minister, he was ousted in a bloodless coup led by the army chief, Brig. David Lansana. Martial law was declared, and a National Reformation Council remained in control for 13 months, until 18 April 1968, when it was overthrown by the Anti-Corruption Revolutionary Movement, a military group that formed the National Interim Council. On 26 April 1968, Stevens was installed as prime minister of a civilian government. Continuing political unrest prompted the declaration of a state of emergency in 1970 and a ban on the newly created United Democratic Party, an opposition group whose leaders were arrested.

In 1971, after an abortive military coup which was suppressed with aid from Guinea, a new constitution was adopted. The country was declared a republic on 19 April 1971. Two days later, Siaka Stevens, then prime minister, became the nation's first president. National elections were held in May 1973, and the APC won a nearly unanimous victory following the decision of the opposition Sierra Leone People's Party to withdraw its candidates because of alleged electoral irregularities. An alleged plot to overthrow Stevens failed in 1974, and in March 1976, he was elected without opposition for a second five-year term as president. In 1978, a new constitution was adopted, making the country a one-party state.

An economic slowdown, coupled with revelations of government corruption, led to a general strike in September 1981, called by the Sierra Leone Labour Congress; some labor leaders and other government critics were temporarily detained under emergency regulations, but the government met a key demand of the strikers by moving to reduce the prices of basic commodities. Violence and irregularities marked the parliamentary elections held in 1982, which were limited to the APC.

Stevens did not run for reelection as president in 1985, yielding power to his handpicked successor, Maj. Gen. Joseph Saidu Momoh, the armed forces commander, whose nomination by the APC was ratified in his unopposed election in October 1985. Parliamentary elections were held in May 1986. Following an alleged attempt to assassinate Momoh in March 1987, over 60 persons were arrested, including First Vice President Francis Minah, who was removed from office. An extensive reshuffling of the cabinet followed. Further reports of alleged coup attempts followed.

In April 1991, Sierra Leone was invaded from Liberia by forces commanded by Liberian rebel, Charles Taylor. Domestic support within Sierra Leone mounted and by 29 April 1992, Momoh was overthrown in a military coup. Momoh fled to Guinea. A National Provisional Ruling Council (NPRC) was created but, shortly afterward, on 2 May, the head of the five-member junta, Lt. Col. Yahya, was arrested by his colleagues and replaced by 29-year-old Capt. Valentine Strasser, who was formally designated head of state.

The Strasser government soon began ruling by a series of decrees and public notices limiting political freedoms. The NPRC dissolved parliament and political parties. Strasser talked of returning Sierra Leone to multiparty democracy, but his main goal was to end the fighting in the southeast where the forces of the National Patriot Front of Liberia (NPFL) and Sierra Leone dissidents were engaging a weakly-committed Sierra Leone armed force. Forces from the ECOWAS Monitoring Group sought to create a buffer along the boundary between the two countries. A rebellion led by Foday Sankoh of the Revolutionary United Front (RUF) simmered throughout 1993, although it seemed to falter as the Liberian rebels across the border lost ground. Facing a military stalemate, in November 1993 Strasser announced a unilateral cease-fire, an amnesty for rebels, and issued a timetable for a transition to democracy.

Through 1992 and 1993, Strasser used the security situation to consolidate his power. In December 1992, the government executed 26 alleged coup plotters from the Momoh government. In mid-1993, Strasser arrested his vice president, Capt. Solomon Musa. Policy was formulated and implemented by the NPRC, which established a Supreme Council of State comprising NPRC members, military officers and one civilian.

In 1996, Deputy Brig. Gen. Julius Maada Brio ousted Strasser and provided him safe conduct out of the country. Presidential and parliamentary elections took place in February 1996, but were opposed violently by rebel forces resulting in 27 deaths. Neither candidate, Ahmad Tejan Kabbah (United Peoples Party) or Dr. John Karefa-Smart, received a majority of the vote and a runoff election was held on 15 March 1996. Kabbah won the election with 59.4% of the vote.

In May 1997, Maj. Johnny Paul Koromah of the Armed Forces Revolutionary Council (AFRC) overthrew Kabbah. Clashes between the rebels and Nigerian troops followed, forcing 12,000 Freetown residents to flee the capital. With ECOMOG's support, President Kabbah returned from exile on 10 March 1998. However, rebel forces remained firmly in control of the north, the Kono diamond field, and areas along the Liberian border.

A violent rebel offensive in January 1999 led by the AFRC and Revolutionary United Front (RUF) forced the evacuation of diplomatic and foreign aid personnel from Freetown. As many as 5,000 residents were killed, 150,000 dislocated, and 20% of Freetown was destroyed. Rebels amputated the hands and feet of thousands of civilians "to send a message" to the government. Human rights reports documented unspeakable abuses on all sides. The attack was repelled, but rebels gained control of two-thirds of the country.

In March 1999, President Kabbah was forced to grant temporary amnesty to Corporal Foday Sankoh of the RUF. Sankoh received four ministerial positions and three deputies, bringing the rebel presence in government to seven. Peace talks resumed, and

a cease-fire was signed in May. In July, Jesse Jackson and ECOW-AS chairman, Gnassingbe Eyadema, were present at the signing of the Lomé Peace Accord. In December 1999, ECOMOG forces began their withdrawal to be replaced by 11,000 UN observer troops (UNAMSIL), which eventually reached a troop strength of 17,000.

Disgruntled over the distribution of ministries in the unity government, the RUF resumed war in early May 2000, captured 500 UN personnel, and advanced to within 25 miles of the capital. However, on 17 May, Foday Sankoh was captured and eventually died in government custody in July 1993. Liberian President Charles Taylor, a supporter of the RUF, helped obtain the release of some of the peacekeepers, but insisted that Sankoh be part of the solution to the war. By June 2000, the rebels offered to trade their remaining captives for Sankoh's release, but the trade never materialized. Instead UNAMSIL routed the RUF and other armed groups, and concluded a peace agreement, which became fully effective January 2002. President Kabbah and his party won overwhelming victories at the presidential and parliamentary polls that followed on 14 May 2002.

Kabbah proceeded with restructuring and downsizing the army and security forces, and began to prosecute war criminals under a UN Special Court. In October 2002, Kabbah established a Truth and Reconciliation Commission (TRC) to accelerate emotional healing. The TRC's mandate expired in April 2004. By February 2003, some 1,400 people had provided testimony containing information about 3,000 victims who had suffered more than 4,000 violations, including 1,000 deaths and 200 cases of rape and sexual abuse. Militarily, nearly 50,000 combatants were demobilized and disarmed of some 15,000 weapons. Koroma, who escaped from the police in a failed coup attempt in 2003, had not been heard from and was presumed dead. In May 2003, authorities in Liberia produced the corpse of Col. Mosquito, the RUF bush commander.

UNAMSIL completed the first phase of its downsizing in late 2002 and in early May 2005, UN Secretary-General Kofi Annan said that the remaining troops except for a small rapid reaction force would be phased out by end of 2005. In local elections on 22 May 2004—the first such elections in over 30 years—the strong showing of the main opposition party APC sent a general message of discontent to the SLPP.

In June 2004, the first UN Special Court of War Crimes began its first trial of leaders of the pro-government militias, the Civil Defense Force (the Kamajors), and the RUF. In March 2005, trials for the AFRC defendants began. By early 2006, 13 people had been indicted (three posthumously—Foday Sankoh, Sam 'Mosquito' Bockarie, and Johnny Paul Koroma). Charles Taylor, who also faced charges under the Court, was exiled in Nigeria. The Nigerian government said that it would consider an extradition request from a democratically elected government of Liberia, but newly-elected President Ellen Johnson-Sirleaf had not made extradition a priority of her new government.

¹³GOVERNMENT

A new constitution came into force on 1 October 1991, replacing the June 1978 constitution and subsequent modifications. However, it was suspended by the military junta after the 29 April 1992 coup. Shortly thereafter, the parliament and political parties were dissolved and the NPRC ruled by decree through a Supreme

Council of State (SCS) and a Council of State Secretaries (CSS-Cabinet). In November 1993 they announced a timetable leading to multiparty democracy and general elections in 1996. The constitution was suspended after the military coup in May 1997, but came into force again following the reinstatement of the Kabbah government in March 1998. A government of national unity formed in October 1999 as part of the Lomé Accords, but was short-lived.

In February 2002, a district block (proportional) representation system for the election of MPs came into force, replacing the first-past-the-post constituency system, which would be reinstated for the 2007 elections. As of 2005, the unicameral parliament had 124 seats—112 elected by popular vote and 12 filled by paramount chiefs elected in separate polls; members serve five-year terms. President Kabbah had indicated that he would step down after completing his current five-year term.

¹⁴POLITICAL PARTIES

Party politics in Sierra Leone have a long and lively history. The Sierra Leone People's Party (SLPP), formed in 1951, dominated politics from its inception until 1967, when the All People's Congress (APC) claimed to have won a plurality of the seats in a disputed parliamentary election. The SLPP combined the Sierra Leone Organization Society, founded in the protectorate in 1946, and the Freetown People's Party, founded in the colony by the Rev. Etheldred Jones, also known as Lamina Sankoh. Although the SLPP won only two of the seven seats open to election in 1951, it was given recognition when the indirectly elected protectorate members and eight paramount chiefs joined with it. In 1953, Milton Margai became chief minister, and in 1957, the SLPP won 26 of the 39 seats being contested.

During the pre-APC period, the National Council of Sierra Leone (NCSL), founded in 1951, was the principal opposition group. It was influential only in the colony and favored a federal constitution with separate assemblies for the colony and the protectorate. When universal adult suffrage was introduced in 1957, the NCSL lost all its seats in the legislature. The United People's Party (UPP) was founded in 1956 by Cyril Rogers-Wright and Wallace Johnson to unite the interests of the colony and the protectorate. In the 1957 general elections, it won one seat in the legislature and gained three more after election petitions to the courts, so that it then constituted the principal legislative opposition.

In September 1958, Siaka Stevens and Milton Margai's half-brother, Albert Margai, withdrew from the SLPP and formed the People's National Party (PNP) to pursue a more militant policy. In 1960, the PNP and UPP joined the United National Front of all parties for the April constitutional talks in London. A national coalition government was formed, and Albert Margai became a cabinet minister.

Stevens left the United Front to form a new opposition group, the Elections Before Independence Movement (EBIM). Expelled from the PNP, he transformed the EBIM into the APC and, with support from younger radicals and much of the trade union movement, campaigned for a neutralist foreign policy and the need for a general election before independence. In March 1961, Stevens and some of his supporters were charged with sedition, libel, and incitement and were jailed just before independence under emer-

gency regulations. They were later released and acquitted of the charges.

In the election of 25 May 1962, the SLPP won 28 of 62 seats for ordinary members of the House of Representatives, the APC 16, the Sierra Leone Progressive Movement 4, and independents 14. After the election returns were announced, 12 of the independents declared themselves members of the SLPP, and Milton Margai was able to form a new government. Upon his death on 28 April 1964, Albert Margai became prime minister. Thirteen months of military rule followed the disputed 1967 elections, after which Siaka Stevens, leader of the APC, became prime minister.

Siaka Stevens, president from 1971 to 1985, created the APC in 1960. The APC dominated from 1967 until April 1992. In September 1970, another opposition group, the United Democratic Party, was formed. Shortly afterward, a state of emergency was declared, and on 8 October, the party was banned. The SLPP won 15 seats in the 1977 elections, the last in which an opposition party was allowed to participate. In the 1983 balloting, 173 candidates competed for 66 seats, and the remaining 19 elective seats (mostly held by members of the outgoing government) were uncontested. In 1978, a new constitution made the APC the sole legal party, and the SLPP was formally dissolved. Members of parliament were required to declare themselves members of the APC on penalty of losing their seats.

In the 1986 balloting, 335 candidates competed for the 105 popularly elected seats. Over half the sitting members, including three cabinet ministers, were defeated, and over 60% of those elected were newcomers to the House. After the April 1992 military coup, all political parties were banned and parliament was dissolved. In 1993 a timetable was prepared for a return to civilian rule and a multiparty democracy. Captain Valentine Strasser assumed leadership during the 1992 coup, but was overthrown in 1996.

In February 1996, Ahmad Tejan Kabbah, candidate of the National Peoples Party, was elected president with 59.4% of the vote. Fifteen parties registered for the 1996 elections. In the parliamentary competition for 80 seats (68 elected members; 12 paramount chiefs), the SLPP took 27 seats, the UNPP 17, the PDP 12, the APC 5, the NUP 4, and the DCP 3. These were the first elections since the former House of Representatives had been shut down by the military coup of April 1992. In November 1999, the RUF changed its name to the Revolutionary United Front Party (RUFP) and Foday Sankoh gave addresses around the country as though he were running for president.

With a cease-fire in place, presidential elections were held in May 2002. In a landslide victory, Ahmed Tejan Kabbah, candidate of the SLPP obtained 70.06% of the vote to defeat Ernest Koroma of the APC. Koroma received 22.4% of the vote, while the Peace and Liberation Party (PLP) gained 3%, and others took 4.59%. The Revolutionary United Front Party (RUFP) and its chairman Foday Sankoh, were thoroughly discredited. In the parliamentary contest for 112 elected seats, the SLPP captured 83 seats, the All People's Congress (APC) 27 seats, and the PLP 2 seats.

In May 2004, the APC won local elections in Freetown, but also fared well elsewhere winning 22% of the vote, 4 councils, and 116 councilors. The SLPP, which continued to dominate overall, won 70% of the vote, 15 councils, and 330 councilors. Independents elected 10 councilors, but won no councils. Both the SLPP and

APC alleged that the other side was guilty of vote-rigging, coercion, and multiple- and under-aged voting.

At the SLPP convention in September 2005, Solomon Berewa, the country's vice president, assumed leadership of the party and was designated the party's candidate for the 2007 presidential elections. Berewa defeated Charles Margai—son of the late prime minister Albert Margai—and a number of other aspirants. At its convention the main opposition party, the APC, chose Ernest Koroma, a Muslim, who also was confirmed as party chairman. Although the APC has made inroads into SLPP territory, it also will need to balance its ticket to be competitive in the south. A number of independents formed a new party, the Republican Movement, and several small parties met in June 2005 to strategize on the creation of a "third force". In addition, Charles Margai left the SLPP to form his own party, the PMDC.

¹⁵LOCAL GOVERNMENT

Sierra Leone is divided into the Western Area (the former colony) and the Northern, Eastern, and Southern provinces (formerly the protectorate). The three provinces are divided into a total of 12 districts with 148 chiefdoms. Local government in the Western Area is administered by municipalities. Rural areas are governed by village committees, which send members to district councils, which in turn are represented in a rural area council.

Each province has a resident minister as administrative head. Local units within the provinces are, in ascending order of importance, villages, extended villages or sections, chiefdoms, and district councils. The 19 district councils, which contain elected members as well as paramount chiefs, are responsible for primary education, health centers, agricultural extension work, social welfare, community development, and transportation services (roads, bridges, and ferries). The war incapacitated local government by severely disrupting social institutions, and uprooting some two million refugees and internally displaced persons.

¹⁶JUDICIAL SYSTEM

Local courts apply traditional law and customs in the chiefdoms. Elected indigenous leaders preside over the local courts. Magistrates hold court in the various districts and in Freetown, administering the English-based code of law. Appeals from magistrates' courts are heard by the High Court, which also has unlimited original civil and criminal jurisdiction. Appeals from High Court decisions may be made to the Court of Appeal and finally to the Supreme Court, consisting of a chief justice and not fewer than three other justices. The attorney general is a cabinet minister and head of the state law office, which is administered by the solicitor-general. Many of the justices, magistrates, and other lawyers are Sierra Leoneans trained in British universities or at Inns of Court in London. Judges serve until the age of 65.

The judiciary is not independent in practice and remains subject to manipulation. A UN Special Court for War Crimes, established at the end of the war, continued to hear cases of alleged war criminals in 2006.

¹⁷ARMED FORCES

In 2005, the armed forces of Sierra Leone had about 12,000–13,000 active members. This was a new, UK-trained army formed after the dismantling of various factions. There were about 200

naval personnel, with five patrol craft. In 2005, the defense budget totaled \$26.1 million.

¹⁸INTERNATIONAL COOPERATION

Admitted as the 100th member of the United Nations on 27 September 1961, Sierra Leone participates in ECA and several non-regional specialized agencies, such as the FAO, IAEA, ILO, UNC-TAD, UNESCO, UNIDO, and the WHO. The country belongs to the WTO, the ACP Group, the African Development Bank, Commonwealth of Nations, ECOWAS, G-77, Organization of the Islamic Conference (OIC), the Islamic Development Bank, the New Partnership for Africa's Development (NEPAD), and the African Union. In 1980–81, then president Siaka Stevens served as chairman of the African Union and Freetown hosted the organization's summit conference in July 1980.

In October 1973, Sierra Leone and Liberia concluded the Mano River Union agreement, aimed at establishing an economic union of the two countries; Guinea joined the union in 1980. Trade restrictions among the three nations were abolished in 1981 and a common external tariff was established for most items of trade. The government is participating in efforts to establish a West African Monetary Zone (WAMZ) that would include The Gambia, Ghana, Guinea, Liberia, Nigeria, and Sierra Leone. The union, has been scheduled to come on-stream in January 2003, but has been rescheduled for December 2009.

Sierra Leone signed a defense pact with Guinea in 1971 allowing for the exchange of some army personnel. The United Nations Mission in Sierra Leone (UNAMSIL) was established in 1999 to cooperate with government officials by monitoring the implementation of peace agreements and the disarmament of civil and revolutionary forces. UNAMSIL is supported by 31 countries. Sierra Leone is part of the Nonaligned Movement.

In environmental cooperation, Sierra Leone is part of the Convention on Biological Diversity, Ramsar, CITES, the Montréal Protocol, MARPOL, the Nuclear Test Ban Treaty, and the UN Conventions on the Law of the Sea, Climate Change, and Desertification.

¹⁹ECONOMY

Although Sierra Leone is a potentially rich country with diverse resources, which include diamonds, gold, rutile, bauxite, and a variety of agricultural products, the economy has been severely depressed over the past two decades. The country has a chronic balance-of-payments deficit aggravated by a rebellion in the export-producing diamond regions of the country. The economy suffers from low production, poor export performance, large budget deficits, shortage of essential goods, deterioration of infrastructure, inability to service external debts, a pervasive parallel market, an influx of refugees from the civil war in Liberia, and inflation.

The government adhered to a structural adjustment program established in 1991–92 that called for a reduction in the number of civil service employees, increased privatization of the economy, increased taxation, and fiscal discipline. The program produced some improvements in the stability of the exchange rate and reduced inflation. Consequently, although some donors suspended aid, Sierra Leone gained the support of the World Bank, IMF, and other international agencies. In 1994, after the devaluation of the CFA franc, the inflation rate was at 104%.

Civil unrest in 1997 and the Army's takeover of the democratically elected government cast doubt on whether support would last. Less than a third of \$230 million dollars pledged in 1996 for the first stage of a five-year recovery program was given and it was likely that the donors would renege on the remainder if the political situation worsened. In 1997, GDP weakened by 20%, and remained at this depressed rate; in 1998, GDP gained by only 0.7%. Peace talks in 1998 broke down during the same year, and fighting continued into 2002.

In 2002, Sierra Leone qualified for \$950 million in debt relief under the IMF/World Bank Heavily Indebted Poor Countries (HIPC) initiative. Under the IMF's Poverty Reduction and Growth Facility (PRGF), and with the aid of bilateral donors, the country is implementing strategies to reduce poverty and introduce stability by decentralizing government functions, supporting good governance and restoring local government, improving education and health programs, building an effective police force, and fighting corruption. The smuggling of diamonds out of the country from rebel-controlled areas remains a catalyst for instability and undermines the legitimate economy. Bauxite and rutile mines that were closed during the war had not reopened by 2003.

²⁰INCOME

The US Central Intelligence Agency (CIA) reports that in 2005 Sierra Leone's gross domestic product (GDP) was estimated at \$5.0 billion. The CIA defines GDP as the value of all final goods and services produced within a nation in a given year and computed on the basis of purchasing power parity (PPP) rather than value as measured on the basis of the rate of exchange based on current dollars. The per capita GDP was estimated at \$800. The annual growth rate of GDP was estimated at 5.5%. The average inflation rate in 2002 was 1%. It was estimated that agriculture accounted for 49% of GDP, industry 31%, and services 21%.

According to the World Bank, in 2003 remittances from citizens working abroad totaled \$26 million or about \$5 per capita and accounted for approximately 2.6% of GDP. Foreign aid receipts amounted to \$297 million or about \$56 per capita and accounted for approximately 39.0% of the gross national income (GNI).

The World Bank reports that in 2003 household consumption in Sierra Leone totaled \$759 million or about \$142 per capita based on a GDP of \$1.0 billion, measured in current dollars rather than PPP. Household consumption includes expenditures of individuals, households, and nongovernmental organizations on goods and services, excluding purchases of dwellings. It was estimated that for the period 1990 to 2003 household consumption grew at an average annual rate of -4.2%. In 2001 it was estimated that approximately 47% of household consumption was spent on food, 9% on fuel, 3% on health care, and 13% on education. It was estimated that in 2004 about 70.2% of the population had incomes below the poverty line.

²¹LABOR

There are approximately 1.4 million workers in Sierra Leone, but only 65,000 of those are actual wage earners. Subsistence agriculture is the occupation of vast majority of the population. There

was no further data available on occupational breakdown or the unemployment rate in Sierra Leone.

The 1991 constitution provides for the right of association, and all workers (including civil servants) have the right to join trade unions of their choice. The trade union movement in Sierra Leone, one of the oldest in West Africa, dates back to 1913, when Wallace Johnson organized the Customs Employees Union. Under his influence, other unions developed, and in 1943, the first Sierra Leone Trade Union Council (TUC) was formed. The Sierra Leone Council of Labor, which replaced the TUC in 1946, merged in May 1966 with the Sierra Leone Federation of Labor to form the Sierra Leone Labor Congress (SLLC). All unions are members of the SLLC, although membership is voluntary. In the mid-1980s, the SLLC had over a dozen constituent unions totaling about 40,000 members. With the decline of manufacturing, union membership has declined since then, although exact figures are unavailable. In 2001, about 60% of workers in urban areas (including government employees) were unionized, but unions have had little success in organizing workers in the agricultural and mining sectors.

The minimum working age is 18, but this is not enforced and children routinely work as vendors and petty traders in urban areas and work seasonally on family subsistence farms in rural areas. The standard workweek is 38 hours but most workweeks exceed that amount. Health and safety regulations set by law are not enforced. The minimum wage is set at \$10.50 per month.

²²AGRICULTURE

Agriculture is the primary occupation in Sierra Leone, employing two-thirds of the labor force and accounting for 50% of GDP. Most Sierra Leoneans live on small, scattered farms, following a scheme of bush-fallow rotation, slash-and-burn field preparation, and limited use of fertilizer. Agricultural exports in 2004 amounted to nearly \$13.9 million and consisted of coffee, cocoa, palm kernels, piassava, kola nuts, and ginger.

Rice, grown by 80% of farmers, is the most important subsistence crop and, along with millet in the northeast, is a food staple; 265,000 tons were produced in 2004, down from an annual average of 508,000 tons during 1989 to 1991. The Rice Research Institute, located in the Northern Province, breeds high-yielding varieties for seed. Other domestic food crops include cassava, yams, peanuts, corn, pineapples, coconuts, tomatoes, and pepper.

Coffee is grown in the eastern and southern provinces; production totaled 18,000 tons in 2004. Cocoa is grown in the Kenema and Kailahun districts of the Eastern Province and in the Pujehun District of the Southern Province, mainly on smallholdings of about 0.4–1.2 hectares (1–3 acres). In 2004, an estimated 11,000 tons of cocoa beans were produced. Palm produce is derived from stands of wild palms, mainly in the northeast and southeast; production in 2004 included 24,375 tons of palm kernels and 39,000 tons of palm oil. Although there is substantial local consumption of palm kernels, they are a major agricultural export. Piassava, a raffia palm fiber used for broom and brush bristles, is grown in the swampy areas of the extreme south. Small amounts of kola nuts were also exported, and modest crops of bananas, pineapples, and sugarcane were grown.

The 1991 invasion of rebels from Liberia in the eastern and southeastern provinces severely damaged agricultural production

and exports. Whereas annual agricultural growth averaged 3.1% during 1980–90, it declied by -0.1% during 1990–2000. However, during 2002–04 crop production had improved by 8.9% over 1999–2001.

²³ANIMAL HUSBANDRY

Estimates of livestock in 2005 were 400,000 head of cattle, 375,000 sheep, 220,000 goats, and 52,000 hogs. Large numbers of Ndama cattle are kept, mainly by nomads in the savanna area of the northeast. Poultry farmers had an estimated 7.5 million chickens in 2005. Total meat production in 2005 was 23,259 tons, 48% of it poultry.

²⁴FISHING

Fresh fish is not a staple for the country as a whole but is much prized in Freetown and other parts of the Peninsula. The fishing industry, which once was confined to inshore waters, has spread into the middle waters and includes canoe, industrial, freshwater, and shellfish fisheries. Total fish and shellfish production in 2003 was 96,926 tons, with bonga shad accounting for 28,516 tons. Shrimp is the main export; fisheries exports were valued at \$11.5 million in 2003. The government has a joint venture agreement with Maritime Protection Services Sierra Leone Ltd., the purpose of which is to prevent poaching, protect artisanal fishing, increase revenue, and conserve maritime resources.

²⁵FORESTRY

About 15% of Sierra Leone is covered by forests. Much of Sierra Leone's rain forests have been cleared, with only remnant areas in the south and east; intensive farming gradually eliminated most of the forest area. There are still about 1 million hectares (2.5 million acres) of forests, with most of the prime forestland in the government estate in the mountainous eastern half of the country and in the Western Area hills. In 2004, an estimated total of 5.5 million cu m (194 million cu ft) of roundwood was harvested, 98% of it for fuel. Forests comprise both evergreen and semi-deciduous rain forests, swamp forests, mangrove forests, and significant areas of secondary and regenerating forests. The Gola Forest in the southeast is the largest remaining tract of rain forest.

²⁶MINING

The mining of diamonds was Sierra Leone's leading industry in 2003. In addition to diamonds, the country is also a producer of cement, gypsum, and salt. Although civil strife has adversely affected investment in natural resource development since 1995, conditions were expected to improve with the declaration that war had ended in 2001.

Diamond output in 2003 was reported at 506,819 carats, up sharply from 351,860 carats in 2002. However, these figures do not reflect smuggled artisanal output. National diamond output was placed at 600,000 carats annually from 1999 through 2001, and at 250,000 carats in 1998. It was believed that a substantial portion of the diamonds close to the earth's surface was smuggled out of the country. Alluvial diamonds, first discovered in Kono District in 1930, were widely scattered over a large area, but particularly along the upper Sewa River. The main diamond deposits were the Koidu and Tongo fields. DiamondWorks Ltd., of Canada,

which owned 60% of the Koidu mine (reserves of 2.67 million carats), announced in 2001 that it was returning to Sierra Leone. DiamondWorks also held diamond exploration licenses on the Sewa River with reserves containing 1.7 million carats. There was no recorded gold production from 1999 through 2003.

Cement production in 2003 totaled 169,500 metric tons, up from 144,100 metric tons in 2002. Gypsum output was estimated at 4,000 metric tons annually from 1999 through 2003. Salt production in 2003 was estimated at 1,800 metric tons, unchanged from 2002. There was no recorded output of rutile in Sierra Leone in 2003, although it had been announced that rutile mining would resume by that year.

Sierra Leone is known to have reserves of bauxite and other minerals including antimony, cassiterite, columbite, corundum, fluorspar, ilmenite, lead, lignite, magnetite, molybdenum, monazite, platinum, silver, tantalite, tin, titanium, tungsten, and zinc.

A 1999 amendment to the 1994 Mines and Minerals Act introduced procedures for sale and export of precious minerals by license holders, and penalties for unlawful possession or smuggling of precious minerals. In 2001, Sierra Leone and Angola introduced a diamond certification scheme in response to UN sanctions aimed at prohibiting importation of diamonds from rebel-controlled areas in the countries.

²⁷ENERGY AND POWER

Total national electricity production totaled 255 million kWh in 2002, with 100% from fossil fuels. Consumption of electricity in 2002 was 237 million kWh. Installed capacity in 2002 was 124,000 kW.

Sierra Leone, as of 1 January 2003, had no proven reserves of crude oil or natural gas. However, the country, as of 1 January 2003 did possess a modest crude oil refining capacity of 10,000 barrels per day. In 2002, imports of all petroleum products averaged 6,710 barrels per day, which included crude oil imports of 5,040 barrels per day. Refined oil production that year averaged 4,810 barrels per day, while demand averaged 6,410 barrels per day. There were no recorded imports or consumption of natural gas or coal in 2002.

²⁸INDUSTRY

Industry accounted for 30.6% of GDP in 2003, and is oriented toward the processing of raw materials and of light manufactured goods for domestic consumption. The sector has suffered from a lack of foreign exchange, high import costs, unreliable local services, and political instability. The Wellington Industrial Estate, covering 46 hectares just east of Freetown, was developed in the 1960s by the government to encourage investments. Its factories produce a variety of products, including cement, nails, shoes, oxygen, cigarettes, beer and soft drinks, paint, and knitted goods. Timber for prefabricated buildings is milled, and another factory produces modern furniture. Small factories in the Freetown area process tuna and palm oil. Oyster farming and shrimp production dominate the fishing industry. There are no proven oil reserves in the country, but there is one oil refinery. In 1992 the oil refinery in Freetown closed due to lack of capital for crude oil imports; in 1994 the facility was sold to Unipetrol of Nigeria. Its production capacity in 2002 was 10,000 barrels per day. Village craft products

include a popular cloth, rope, sail canvas, boats, wood carvings, baskets, and leather goods.

²⁹SCIENCE AND TECHNOLOGY

The Institute of Marine Biology and Oceanography, founded in 1966, affiliated with Fourah Bay College of the University of Sierra Leone at Freetown. The college itself, founded in 1827 by the Church Missionary Society, has faculties of engineering and pure and applied sciences and an institute of marine biology and oceanography. Also part of the university is Njala University College (founded in 1964), which has faculties of agriculture and environmental sciences, and the College of Medicine and Allied Health Sciences (founded in 1987). In 1987-97, science and engineering students accounted for 17% of college and university enrollments. A paramedical school in Bo operates with funds from the government and the European Community. The Ministry of Mines has a geological survey division to locate mineral deposits and advise on all matters relating to the earth. The Sierra Leone Medical and Dental Association, founded in 1961, is headquartered in Freetown.

³⁰DOMESTIC TRADE

As of mid-1997, domestic commerce was hampered by political instability and guerilla raids on villages. Fuel and food staples are in short supply and many businesses and banks remained closed. Foreign investment has been stalled by all these factors.

Freetown is the principal commercial and distribution center. Internal trade is normally carried on by trading firms that deal in a variety of merchandise. Bo is the commercial center for the central region of the country, with most significant trading activity in ginger, rice, coffee, cocoa, and palm oil and kernels. Makeni, in central Sierra Leone, is a trading center for the Temne people, who mainly produce rice.

Normal business hours were from 8 AM to 12:00 PM and 2 to 4:45 PM, Monday through Friday, with a half day on Saturday. Banks were open from 8 AM to 1:30 PM, Monday through Thursday, and 8 to 2 PM on Friday.

³¹FOREIGN TRADE

Principal imports are foodstuffs, machinery and transportation equipment, fuels, and lubricants. Civil war has inhibited foreign trade since 1995. Sierra Leone's most important exports are diamonds (45%) and rutile (27%). Other exports include vegetable oil (4.4%), fresh fish (3.9%), shellfish (3.8%), coffee (3.5%), and cocoa (1.7%). In 1999, Sierra Leone shipped 7,000 tons of rutile to the United States, the first cargo since the mine was closed by rebels in early 1995.

About half of Sierra Leone's exports go to Belgium, in the form of diamond exports to Antwerp. In 1999, diamond exports fell from a high of \$500 million to \$30 million. An immense black market for diamonds exists, probably accounting for the majority of exports from Sierra Leone. In 2003, principal exports were diamonds (\$126.2 million), cocoa beans (\$2.6 million) with other commodities bringing in \$17.5 million.

Principal imports during the same year included fuel and lubricants (\$78.2 million), food (\$74.5 million), machinery and transport equipment (\$56.4 million), and manufactured goods (\$42.2 million). Principal trading partners for Sierra Leone's exports in

2004 were Belgium (63.1%), Germany (12%), the United States (5.5%) and India (7.3%). Imports came from Germany (16.3%), Côte d'Ivoire (9.3%), the United Kingdom (8.6%) and the United States (7.3%).

³²BALANCE OF PAYMENTS

Sierra Leone's frequently negative balance of trade and habitual deficit in current accounts are somewhat counterbalanced by capital inflows, generally from foreign governments.

The Economist Intelligence Agency reported that in 2005 the purchasing power parity of Sierra Leone's exports was \$200 million while imports totaled \$330 million resulting in a trade deficit of \$130 million.

33BANKING AND SECURITIES

The Bank of Sierra Leone, established in 1963, is the central bank and bank of issue. The Banking Act of 1964 provides for the regulation of commercial banks by the central bank, including the control of money supply. Poor revenue collection, failure to control expenditures, and heavy debt servicing requirements as a result of past borrowing characterized government finances in the 1980s and early 1990s.

In the 1990s, there were six commercial banks operating in the country. Standard Chartered Bank Sierra Leone and Barclays Bank of Sierra Leone are both foreign banks that are locally incorporated, with Sierra Leonean staff. The International Bank of Trade and Industry opened in 1982, with funds from Lebanese and Sierra Leonean investors.

The National Development Bank was established in 1968 to finance agricultural and industrial projects. The National Cooperative Development Bank, established in 1971, serves as a central bank for all cooperatives and makes modest loans to individual farmers and cooperatives for agricultural improvements. Sierra

(In millions of US dollars)		
Current Account		-74.7
Balance on goods	-202.2	
Imports	-311.2	
Exports	109.0	
Balance on services	-25.2	
Balance on income	-9.9	
Current transfers	162.6	
Capital Account		61.4
Financial Account		-3.9
Direct investment abroad		
Direct investment in Sierra Leone	0.2	
Portfolio investment assets	-25.4	
Portfolio investment liabilities		
Financial derivatives		
Other investment assets	0.7	
Other investment liabilities	20.6	
Net Errors and Omissions		44.2
Reserves and Related Items		-27.0
() data not available or not significant.		

Leone also has a Post Office Savings Bank. Most banks closed during the rebel attacks of the late 1990s.

The International Monetary Fund reports that in 2001, currency and demand deposits—an aggregate commonly known as M1—were equal to \$95.4 million. In that same year, M2—an aggregate equal to M1 plus savings deposits, small time deposits, and money market mutual funds—was \$146.4 million.

There is no securities exchange in Sierra Leone.

³⁴INSURANCE

The National Insurance Co. is government owned. All insurance companies in Sierra Leone are supervised by the Ministry of Finance.

³⁵PUBLIC FINANCE

The government of Sierra Leone has been prevented from having any significant economic influence in the country thanks to a shortage of foreign exchange, deep-seated corruption, and uncertainty surrounding the civil wars that periodically take place. The minister of finance came under attack in 2000 for declaring expenditures reaching \$30,000 on the war during the month of May alone, because government officials reportedly siphoned off money into private bank accounts. Payroll fraud in the same year to the tune of \$400,00 in the accounting office also took a toll on government respectability.

The US Central Intelligence Agency (CIA) estimated that in 2000 Sierra Leone's central government took in revenues of approximately \$96 million and had expenditures of \$351 million. Revenues minus expenditures totaled approximately -\$255 million. Total external debt was \$1.61 billion.

³⁶TAXATION

The main items of taxation are customs duties and direct taxes, which include income taxes. A 1963 amendment to the income

(In billions of leones, budgetary central government figures)			
Revenue and Grants	151.21	100.0%	
Tax revenue	82.34	54.5%	
Social contributions			
Grants	65.39	43.2%	
Other revenue	3.48	2.3%	
Expenditures	252.88	100.0%	
General public services			
Defense			
Public order and safety			
Economic affairs			
Environmental protection			
Housing and community amenities			
Health			
Recreational, culture, and religion			
Education			
Social protection			
) data not available or not significant.			

tax act abolished all personal deductions except medical and dental expenses and the costs of passage to and from Sierra Leone. A husband and wife are assessed separately for income tax on their individual incomes. Income tax is charged at a flat rate, with one rate for citizens and a higher rate for noncitizens. Also levied are a 55% corporate tax, property tax, payroll tax, social security contributions, and taxes on goods and services. In 2003, Sierra Leone's main indirect tax was its 20% sales tax.

³⁷CUSTOMS AND DUTIES

All import licensing requirements were eliminated in 1989 and all other restrictions, including those on cigarettes, ended in early 1992. Imports from other Mano River Union (MRU) members enter duty-free. Most duties for non-MRU imports average 20% but range from 0 to 100% on luxury goods. There is an additional 12.5% sales tax levied on all imports.

³⁸FOREIGN INVESTMENT

The government encourages the development of plantations and the investment of foreign private capital in agriculture and worthwhile new enterprises. Safeguards are provided against nationalization, and repatriation of capital, profits, and interest is permitted. Legislation in 1983 offered tax relief for up to five years, preferential access to import licenses, exemption from customs and duties on capital equipment and new materials, and special bonuses for companies setting up outside Freetown.

Sierra Leone attracted few foreign investors in the early 1990s. Progress in reforming the economy was expected to reverse that trend, but renewed civil disturbances in 1997 threatened those prospects. Rex Mining, the first company to invest in Sierra Leone after the civil war, suspended work at its diamond mine after the military coup in May of 1997. Production in the rutile and bauxite plants resumed in 2000, but continuance was unsure because of political unrest.

Foreign direct investment inflow (FDI) was \$9.6 million in 1997, but this was more than reversed by a net divestment outflow in 1998 of -\$9.8 million. Net FDI inflow was \$6 million in 1999 and averaged \$4.45 million a year in 2000 and 2001. In UNCTAD's ranking of 140 countries in terms of their potential for attracting foreign investment in the period 1998 to 2000, Sierra Leone was ranked number 140. In 2001–04 Sierra Leone continued to perform poorly in attracting FDI, attracting only \$2 million in 2002, \$3 million in 2003, and \$5 million in 2004. This can be explained by the fact that the country is still recovering from years of civil year, which ended in January 2002. The discovery of large iron ore deposits could result in far higher inflows of FDI.

³⁹ECONOMIC DEVELOPMENT

The Sierra Leone government, in addition to stabilizing its balance-of-payment and budgetary deficits and meeting its debt obligations, seeks investors in its mining sector. A parallel economy, lawless conditions, and a crumbling infrastructure continue to constrain economic growth. The government in the early 2000s was working with foreign donors to undertake rural development and agricultural projects. In 2001, the government created a mining community development fund to direct a portion of diamond export taxes to diamond mining communities. The govern-

ment encourages foreign investment. Senegal formed the Mano River Union (MRU) customs union with Liberia and Guinea to implement development projects and promote regional economic integration.

In 2001, the International Monetary Fund (IMF) approved a \$169 million three-year Poverty Reduction and Growth Facility (PRGF) Arrangement for Sierra Leone, to support the government's economic reform program. In 2002, Sierra Leone became eligible for nearly \$950 million in debt service relief under the IMF/World Bank Heavily Indebted Poor Countries (HIPC) initiative. Agreement on a new IMF poverty reduction and growth facility in 2005 is expected to shape economic policy in the coming years.

⁴⁰SOCIAL DEVELOPMENT

All employees in the public and private sectors are covered under the social insurance plan initiated in 2001. There is voluntary coverage for the self-employed. The program is funded by employee and employer contributions, with the government providing funding for government employees only. Old age, disability, and survivorship benefits are available. Employers provide medical care for employees and their families through collective agreements.

Women are guaranteed equal rights under the constitution, and a number of women have held prominent posts. Even so, discrimination and violence against women are frequent. Women carry out most of the strenuous agricultural work, and are responsible for child rearing. According to a 2004 study, girls were denied an education more often than boys, and traditional beliefs kept women confined to the household. They do not have equal access to economic opportunities, health care, or social freedoms. Female genital mutilation, a practice which is painful and sometimes life threatening, is an entrenched cultural practice. It is estimated that as many as 80–90% of girls and women may have been affected. There is considerable local opposition to advocates campaigning to have the practice banned. Domestic abuse and violence is a widespread social problem.

The government's human rights record has improved, although there are continued reports of the mistreatment of detainees and illegal detention.

⁴¹HEALTH

Sierra Leone had 52 hospitals and 263 dispensaries and health treatment centers. There was one hospital bed per 1,000 inhabitants. Only 38% of the population had access to health care services. As of 2004, there were an estimated seven physicians and 33 nurses per 100,000 people. Total health care expenditure was estimated at 5.3% of GDP.

Lassa fever has continued to spread in the Kenema district since 1996. A World Health Organization (WHO) mission investigated the outbreak and is helping to remedy short supplies in this wartorn country. With WHO and UNICEF technical assistance, an endemic diseases control unit reduced the incidence of sleeping sickness and yaws, and began a leprosy control campaign. Malaria, tuberculosis, and schistosomiasis remain serious health hazards, as does malnutrition.

As of 2002, the crude birth rate and overall mortality rate were estimated at, respectively, 44.6 and 18.8 per 1,000 people. The in-

fant mortality rate was 162.55 per 1,000 live births in 2005, the third highest in the world. Since 1994, UNICEF estimated that Sierra Leone has one of the highest mortality rates in the world.

Only around 4% of married women (ages 15 to 49) were using contraception. The fertility rate was 5.8 children per woman surviving through the childbearing years. The prevalence of child malnutrition was 23% of children under five. Immunization rates for children up to one year old included: diphtheria, pertussis, and tetanus, 26%, and measles, 28%. Life expectancy in 2005 was 39.87 years, among the lowest in the world.

The HIV/AIDS prevalence was 7.00 per 100 adults in 2003. As of 2004, there were approximately 170,000 people living with HIV/AIDS in the country. There were an estimated 11,000 deaths from AIDS in 2003.

⁴²HOUSING

In 1999, as a result of the invasion of rebels, about 5,932 homes were completely destroyed in Freetown and the surrounding areas of Kissy, Wellington, Calaba Town, and Allen Town. The town of Koidu, which was once the second-largest town in the nation, suffered major destruction. National estimates indicate that by 2001, 300,000 homes were destroyed as a result of the internal rebellion. Approximately 1.2 million people were internally displaced or have fled to neighboring countries.

As of the 2004 census, there were an estimated 967,300 households counted representing about 4,836,500 people. Village houses in the provinces are traditionally made of sticks with mud walls and thatch or grass roofs; they may be circular or rectangular in shape. In some villages, wattle-and-daub construction has been replaced by sun-dried mud blocks, and roofs of grass, palm thatch, or palm tiles are giving way to corrugated iron sheeting. In Freetown, older two-story wooden houses have been being replaced by structures built largely of concrete blocks, with corrugated iron or cement-asbestos roofs.

In a 2003 survey, about 75.7% of all housing had mud walls; only 15% were constructed of stone or cement. Zinc was the most common roofing material (64.2% of all housing), followed by thatch (31.5%). Flooring is typically mud or stone. Nearly 83% of all housing units were single-story, one-household detached dwellings. About 81.5% of all dwelling units were owner occupied. Only about 16.3% of all housing was listed as needing no repairs; 11.7% was in need of complete reconstruction. In 2003, about 49.4% of all households relied on a communal pit for toilet facilities. Another 40.5% used a nearby bush or river. Only 1% of all households had indoor flush toilets. About 42.6% of all households drew their water supply from a river or stream and 25.9% had an ordinary well. Only 1.2% of all households had indoor piped water.

The government has made reconstruction a priority and has initiated a National Housing Policy to work on programs of reform, resettlement, and reconstruction. Through one program, the government has planned to sell public housing and to use the proceeds to build more housing units. Building is controlled in the major towns, and designs are subject to approval.

⁴³EDUCATION

Primary education is neither wholly free nor compulsory, but the ultimate goal of the government is to provide free primary school facilities for every child. Primary school last for three years, followed by three years of junior secondary school and three years of senior secondary school. The academic year runs from October. In 2001, about 4% of all children between the ages of three and five were enrolled in some type of preschool program. In 2001, there were 554,000 students enrolled in primary school and 156,000 students enrolled in secondary school. It is estimated that about 56% of all students complete their primary education. The student-to-teacher ratio for primary school was at about 37:1 in 2000; the ratio for secondary school was about 27:1.

Fourah Bay College, the oldest institution of higher learning in West Africa, was founded in 1827 by the Church Missionary Society, primarily to provide theological training. It was affiliated with the University of Durham in England in 1876 and received a royal charter in 1959 as the University College of Sierra Leone. In 1967, the University of Sierra Leone was chartered with two constituent colleges, Fourah Bay (in Freetown) and Njala University College (in Moyamba District). In 2001, there were about 9,000 students enrolled in higher education programs.

As of 2003, public expenditure on education was estimated at 3.7% of GDP.

⁴⁴LIBRARIES AND MUSEUMS

The library of Fourah Bay College, University of Sierra Leone, founded in 1827 has 200,000 volumes. Public collections are maintained by the Sierra Leone Library Board. The central public library collection is at Freetown, which holds 80,000 volumes. There are at least 10 branch locations. The American Cultural Center and the British Council both maintain small collections. The Sierra Leone National Museum contains documents concerning Sierra Leone and its history and various works of sculpture, especially Nomolis stone fetishes representing seated figures of unknown origin that have been found in the Mende areas. The Sierra Leone Railway Museum opened in 2005.

⁴⁵MEDIA

International cablegram, telex, and telephone services are provided by Sierra Leone External Telecommunications. In 2003, there were an estimated five mainline telephones for every 1,000 people. The same year, there were approximately 13 mobile phones in use for every 1,000 people.

The Sierra Leone Broadcasting Service manages radio and television transmissions. Radio Sierra Leone, the oldest broadcasting service in English-speaking West Africa, broadcasts mainly in English, with regular news and discussion programs in several indigenous languages and a weekly program in French. The Sierra Leone Television Service was inaugurated in 1963. Private stations do exist, but license fees are high, prohibiting some sources from operating on a regular basis. As of 1999 there were 1 AM and 9 FM radio stations and 2 television stations. In 2003, there were an estimated 259 radios and 13 television sets for every 1,000 people. The same year, 2 of every 1,000 people had access to the Internet.

In 2004, there were over 50 newspapers throughout the country. The only major daily newspaper is the government-owned *Daily Mail* (with a 2002 circulation of 10,000), but there were several privately owned weekly newspapers, including *New Shaft* (circulation 10,000) and *Weekend Spark* (20,000). Under legislation enacted in 1980, all newspapers must register with the Ministry of Information and pay a sizable registration fee.

The 1991 constitution provides for free speech and a free press, though in practice authorities are said to beat, detain, and otherwise harass journalists for publishing articles unflattering to the government.

⁴⁶ORGANIZATIONS

There is a chamber of commerce in Freetown. The cooperative movement has grown rapidly since the 1960s.

National youth organizations include the National Union of Sierra Leone Students, Sierra Leone Association of Students in Economics and Commerce, Sierra Leone Scouts Association, YMCA/YWCA, and the Sierra Leone National Youth League. There are several sports associations in the country with programs for amateur athletes of all ages.

Several voluntary associations exist, mostly in the Freetown area; most of these are women's religious, cultural, political, or economic groups. Coordinating bodies include the Federation of Sierra Leone Women's Organizations, and the United Church Women. The Sierra Leone Association of Non-Governmental Organizations serves as another coordinating group. International organizations with national chapters include Amnesty International, Caritas, and the Red Cross.

⁴⁷TOURISM, TRAVEL, AND RECREATION

Sierra Leone has magnificent beaches, including Lumley Beach on the outskirts of Freetown, perhaps the finest in West Africa. Natural scenic wonders include Bintimani and the Loma Mountains, Lake Sonfon, and the Bumbuna Falls. There are several modern hotels in Freetown, as well as a luxury hotel and casino at Lumley Beach. There has been a slow response from the international community to change the image of the country to that of a tourist destination. A certificate of vaccination against yellow fever is required if traveling from an infected area. Tourist arrivals numbered about 285,000 in 2003. That same year there were 1,457 hotel rooms with 1,718 beds and an occupancy rate of 13%.

According to 2005 estimates of the US Department of State, the average cost of staying in Freetown was \$217 per day.

⁴⁸FAMOUS SIERRA LEONEANS

Sir Samuel Lewis (1843–1903) was a member of the Legislative Council for more than 20 years and the first mayor of Freetown. Sir Milton Augustus Strieby Margai (1895–1964), the grandson of

a Mende warrior chief, was the founder of the SLPP and the first prime minister of Sierra Leone, a post he held until his death. Sir Albert Michael Margai (1910–80) succeeded his half-brother as prime minister from 1964 to 1967. Siaka Probyn Stevens (1905–88), the founder of the APC, was prime minister from 1968 to 1971 and became the republic's first president from 1971 to 1985. John Musselman Karefa-Smart (b.1915) served as minister of lands, mines, and labor, in which capacity he organized Sierra Leone's diamond industry, and also served as assistant directorgeneral of WHO from 1965 to 1970. Davidson Nicol (1924–94) was his country's permanent representative to the UN from 1969 to 1971, served as president of the Security Council in 1970, and became executive director of UNITAR in 1972. Foday Sankoh (1937–2003) was the leader of the Revolutionary United Front, a guerrilla group that terrorized villages in the early 1990s.

⁴⁹DEPENDENCIES

Sierra Leone has no territories or colonies.

⁵⁰BIBLIOGRAPHY

Adebajo, Adekeye. Building Peace in West Africa: Liberia, Sierra Leone, and Guinea-Bissau. Boulder, Colo.: Lynne Rienner, 2002.

Binns, Margaret. *Sierra Leone*. Oxford, England; Santa Barbara, Calif.: Clio Press, 1992.

Fyle, C. Magbaily. *Historical Dictionary of Sierra Leone*. Lanham, Md.: Scarecrow, 2006.

Greene, Graham. *The Heart of the Matter*. New York: Viking, 1948.

Kessler, Cristina. *No Condition Is Permanent*. New York: Philomel Books, 2000.

Larémont, Ricardo René. *Borders, Nationalism, and the African State*. Boulder, Colo.: Lynne Rienner, 2005.

Reno, William Sampson Klock. *Corruption and State Politics in Sierra Leone*. New York: Cambridge University Press, 1995.

Thompson, Bankole. *The Constitutional History and Law of Sierra Leone*. Lanham, Md.: University Press of America, 1997.

Zack-Williams, Alfred. Tributors, Supporters and Merchant Capital: Mining and Underdevelopment in Sierra Leone. Brookfield, Vt.: Avebury, 1995.

Zeilig, Leo and David Seddon. *A Political and Economic Dictionary of Africa*. Philadelphia: Routledge/Taylor and Francis, 2005.



SOMALIA



CAPITAL: Mogadishu (Muqdisho)

FLAG: The national flag is light blue with a five-pointed white star in the center.

ANTHEM: Somalia Hanolato (Long Live Somalia).

MONETARY UNIT: The Somali shilling (sH) of 100 cents is a paper currency. There are coins of 1, 5, 10, and 50 cents and 1 shilling, and notes of 5, 10, 20, 100, 500, and 1,000 shillings. sh1 = \$0.00009 (or \$1 = sh11,000; as of 2000).

WEIGHTS AND MEASURES: The metric system is in use.

HOLIDAYS: New Year's Day, 1 January; Labor Day, 1 May; National Independence Day, 26 June; Foundation of the Republic, 1 July. Muslim religious holidays include 'Id al-Fitr, 'Id al-Adha', 'Ashura, and Milad an-Nabi.

TIME: 3 PM = noon GMT.

¹LOCATION, SIZE, AND EXTENT

Situated on the horn of East Africa, Somalia has an area of 637,657 sq km (246,201 sq mi), extending 1,847 km (1,148 mi) NNE–SSW and 835 km (519 mi) ESE–WNW. Comparatively, the area occupied by Somalia is slightly smaller than the state of Texas. It is bounded on the N by the Gulf of Aden, on the E and S by the Indian Ocean, on the SW by Kenya, on the W and NW by Ethiopia, and on the NW by Djibouti, with a total land boundary of 2,340 km (1,454 mi) and a coastline of 3,025 km (1,880 miles). The boundary with Djibouti has been fixed by international agreement, but the western border with Ethiopia remains in dispute.

Somalia's capital city, Mogadishu, is located on the Indian Ocean coast.

²TOPOGRAPHY

The northern region is somewhat mountainous, containing two main ranges, the Migiurtina and the Ogo, with plateaus reaching between 900 and 2,100 m (3,000–7,000 ft). To the northeast there is an extremely dry dissected plateau that reaches a maximum elevation of nearly 2,450 m (8,000 ft). South and west of this area, extending to the Shabeelle River, lies a plateau region called the Mudug Plain whose maximum elevation is 685 m (2,250 ft). The region between the Juba and Shabeelle rivers is low agricultural land, and the area that extends southwest of the Jubba River to Kenya is low pastureland.

The Jubba and Shabeelle rivers originate in Ethiopia and flow toward the Indian Ocean. They provide water for irrigation but are not navigable by commercial vessels. The Shabeelle dries up before reaching the ocean. Despite its lengthy shoreline, Somalia has only one natural harbor, Berbera.

³CLIMATE

Somalia has a tropical but not torrid climate, and there is little seasonal change in temperature. In the low areas, the mean temperature ranges from about 24°C to 31°C (75° to 88°F). The plateau region is cooler, the southwest warmer. The periodic winds, the southwest monsoon (June–September), and the northeast monsoon (December–March) influence temperature and rainfall. Rain falls in two seasons of the year: heavy rains from March to May, and light rains from September to December. Average annual rainfall is estimated at less than 28 cm (11 in). Droughts are not infrequent.

⁴FLORA AND FAUNA

Acacia thorntrees, aloes, baobab, and candelabra trees are native to the semiarid regions. trees that provide frankincense and myrrh are native to the region as well. Southern forests include eucalyptus and mahogany. Mangrove, kapok, and papaya grow along the rivers. Coconut, dune palm, pine, juniper, cactus, and flowering trees such as the flamboyant were imported and have become widespread in the populated areas.

Along with its large livestock herd, Somalia has one of the most abundant and varied stocks of wildlife in Africa. Animal life includes the elephant, lion, wildcat, giraffe, zebra, hyena, hippopotamus, waterbuck, gazelle, dik-dik, lizard, crocodile, turtle, porcupine, baboon, and boar. There is a large variety of snakes, the best known being the puff adder, the spitting cobra, and the krait. Domestic animals are camels, sheep, goats, and cattle. The most common birds are the ostrich, duck, guinea fowl, bustard, partridge, green pigeon, sand grouse, and heron. As of 2002, there were at least 171 species of mammals, 179 species of birds, and over 3,000 species of plants throughout the country.

⁵ENVIRONMENT

The increasing aridity of the Somali climate, coupled with excessive timber cutting and overgrazing, has led to deforestation and desertification. In nearly every five-year period, Somalis can anticipate two years of drought. Overgrazing between Mogadishu and Chisimayu has resulted in the gradual movement of coastal

sand dunes inland, posing a serious threat to agricultural areas and human habitation. Somalia has about 6 cu km of renewable water resources with 97% of annual withdrawals used for farming, and 3% for urban and domestic use.

The hunting and trapping of antelopes and gazelles for their skins was banned in 1969. However, many species continue to be adversely affected by growing numbers of livestock, exclusion from watering spots by human settlement, and the cutting of bush vegetation and tree cover. According to a 2006 report issued by the International Union for Conservation of Nature and Natural Resources (IUCN), the number of threatened species included 15 types of mammals, 13 species of birds, 2 types of reptiles, 16 species of fish, 1 type of mollusk, and 17 species of plants. Threatened species in Somalia include the black rhinoceros, cheetah, Pelzeln's dorcas gazelle, Swayne's hartebeest, several species of shark, and the green sea, hawksbill, and leatherback turtles.

⁶POPULATION

The population of Somalia in 2005 was estimated by the United Nations (UN) at 8,592,000, which placed it at number 88 in population among the 193 nations of the world. However, there has not been an official census since 1987 make reliable population data difficult to obtain. In addition, there is no central government to initiate positive population management policies. According to UN estimates in 2005, approximately 3% of the population was over 65 years of age, with another 45% of the population under 15 years of age. There were 98 males for every 100 females in the country. The UN estimated the annual population rate of change for 2005–2010 to be 2.9%. The projected population for the year 2025 was 14,862,000. The population density was 14 per sq km (35 per sq mi).

The UN estimated that 33% of the population lived in urban areas in 2005, and that urban areas were growing at an annual rate of 5.40%. The capital city, Mogadishu (Muqdisho), had a population of 1,175,000 in that year. Hargeysa (the former capital of British Somaliland), had an estimated 150,000 inhabitants. Other cities included Chisimayu, Berbera, and Merca. Approximately 60% of the population is nomadic.

⁷MIGRATION

Since about half of all Somalis are nomadic or seminomadic, there are substantial movements back and forth across the frontiers in the normal range of grazing activities. Within the country there has been a gradual migration toward the south and southwest, especially since the north was drought-stricken in the 1970s and early 1980s. A campaign of political terror began in 1986; so severe were the effects that it was estimated in 1993 that three-quarters of the population had been internally displaced since 1988.

The conflict with Ethiopia led to the influx of many refugees from the Ogaden, most of them ethnic Somalis. In 1990, an estimated 586,000 were being assisted by the UN High Commissioner for Refugees in refugee camps. The government claimed the total number in refugee camps exceeded 1.3 million. Yet the political violence in Somalia was so extreme that about 600,000 people fled the country between 1988 and 1991.

After Siyad Barre's regime fell in January 1991, fighting began between 16 different rival factions in Somalia. These clan wars and the long drought led to over 900,000 Somalis fleeing to neighboring nations. Of these, some 400,000 went to Kenya. As of May 1997, there were still 285,000 Somali refugees in Ethiopia, 131,000 in Kenya, 20,000 in Djibouti, and 10,000 in Yemen. The total number of migrants living in Somalia in 2000 was estimated at 22,000. By the end of 2004, Somalis had expanded their search for refugee, and had fled in large numbers ten countries: 153,627 to Kenya; 63,511 to Yemen; 36,700 to the United Kingdom; 31,110 to the United States; 17,331 to Djibouti; 16, 470 to Ethiopia; and the remainder to Denmark, the Netherlands, South Africa, and Norway. More than half of these refugees were assisted by the United Nations High Commissioner for Refugees (UNHCR). In that same year over 10,000 Somalis applied for asylum in 23 countries, principally in South Africa.

In 2004, there were 357 refugees in Somalia, 334 asylum seekers, and 18,069 returned refugees to Djibouti and Ethiopia. In 2005, the net migration rate was an estimated 5.9 migrants per 1,000 population. This was a significant change from -21.9 per 1,000 in 1990. The government views the migration levels as satisfactory.

⁸ETHNIC GROUPS

The Somalis are classified as a Hamitic people with a Cushitic culture. It is believed that the Somalis descend from people who migrated from the equatorial lakes of Africa to settle in the area of Somalia's two rivers, there to intermix with pastoral groups from the north and migrants from the Arabian Peninsula, the Persian Gulf, and perhaps Southeast Asia.

Ethnic Somalis, who make up about 85% of the population, are divided into two main clan families: the Samaal, which includes the Darod, Isaaq, Hawiye, and Dir clan groups; and the Saab, which includes the Rahanweyn and Digil clans and other smaller clan groups. The Samaal are principally nomadic or seminomadic pastoralists; the Digil and Rahanweyn are primarily farmers and sedentary herders. There are also small Bantu-groups who living along the Shabeelle and Jubba rivers. Other smaller minority groups include the Benadiri, the Rer Hamar, Brawanese, Swahili, Tumal, Yibir, Yaxar, Madhiban, Hawrasmae, Muse Dheryo, and Faqayaqub.

The nonindigenous population consists primarily of Arabs, Italians, Pakistanis, and Indians. The Italians are mainly engaged in teaching, business, and banana production; the Arabs, Pakistanis, and Indians are primarily shopkeepers.

9LANGUAGES

Somali, classified as a lowland Eastern Cushitic language, is spoken by all Somalis, with dialectal differences that follow clan family divisions. Loanwords from Arabic, English, and Italian have been thoroughly assimilated by Somali phonetic rules. Until 1972, the official languages of Somalia were oral Somali, Arabic, English, and Italian. In 1973, a written form of Somali, with a script based on the Latin alphabet, was adopted as the nation's chief official language. This official script largely replaced the use of English and Italian in newspapers and public documents. It is used in all



LOCATION: 12° N to 1°39′ s; 41°30′ to 51° E. BOUNDARY LENGTHS: Total coastline, 3,025 kilometers (1,874 miles); Kenya, 682 kilometers (424 miles); Ethiopia, 1,626 kilometers (1,016 miles); Djibouti, 58 kilometers (36 miles). TERRITORIAL SEA LIMIT: 200 miles.

schools. However, Arabic, English, and Italian are all still widely spoken and understood.

¹⁰RELIGIONS

The Somalis are primarily Sunni Muslims of the Shafi'i sect. According to tradition, their ultimate ancestors were of the Quray-

shitic lineage of the Prophet Muhammad. Except for a small number of urbanites influenced by higher education, all Somalis belong to one of the following brotherhoods: Qadiriyyah, Salihiyyah, Ahmadiyyah, and Rifaiyyah. As Muslims, they adhere to the law of the Shariah whenever it does not conflict with local customary law. A small, extremely low-profile Christian community

does exist.

In 2004, a transitional government had not yet adopted a constitution; however, a Transitional Charter has established Islam as the state religion. Christian mission schools closed in 1972 and foreign Protestant missionaries were expelled in 1976. Proselytizing of any religion but Islam is illegal.

¹¹TRANSPORTATION

Of 22,100 km (13,733 mi) of roads in Somalia in 2002, only 2,608 km (1,621 mi) were paved. A 1,054-km (655-mi) road constructed with Chinese financing and work crew participation, completed in 1978, tied together the northern and southern parts of the country for the first time. Motor vehicles in use in 1995 numbered 24,000, divided equally between passenger cars and commercial vehicles. There are no railways and no commercial water transport facilities.

The ports of Mogadishu, Chisimayu, and Berbera are served by vessels from many parts of the world, as well as by Somali and Arab dhows. Mogadishu in recent years handled more than 70% of Somalia's export and import traffic. In 1995, the state-owned shipping line operated two oceangoing vessels totaling 5,529 GRT. However, by 2005 no merchant marine existed.

In 2004, there were an estimated 60 airports, but only 6 had paved runways as of 2005. The major airfields are in Mogadishu and Berbera. International air service has been provided by the state-owned Somali Airlines (among other carriers), which also has regular flights connecting Mogadishu with regional centers and with Kenya, Djibouti, Saudi Arabia, the Comoros, Yemen, the Persian Gulf states, Frankfurt, Cairo, and Rome.

¹²HISTORY

Somalia was known as the Land of Punt by ancient Egyptians, who came to Somalia's northern shores for incense and aromatic herbs. In the 9th or 10th century, Somalis began pushing south from the Gulf of Aden coast. About this time, Arabs and Persians established settlements along the Indian Ocean coast. During the 15th and 16th centuries, Portuguese explorers attempted without success to establish Portuguese sovereignty over the Somali coast. Meanwhile, the main coastal centers continued to be controlled by Arab merchant families under the nominal suzerainty of the sultanate of Oman, which transferred its seat to Zanzibar in the early 19th century.

After the British armed forces occupied Aden in 1839, they developed an interest in the northern Somali coast. By 1874, Egyptians occupied several points on the shore, but their occupation was short-lived. From 1884 to 1886, the British signed a number of "protectorate" treaties with Somali chiefs of the northern area. The protectorate was first administered by the resident in Aden and later (1907) by the colonial office. From 1899 to 1920, British rule was constantly disrupted by the "holy war" waged by 'Abdallah bin Hasan (generally known in English literature as the "Mad Mullah").

Italian expansion in Somalia began in 1885, when Antonio Cecchi, an explorer, led an Italian expedition into the lower Juba region and concluded a commercial treaty with the sultan of Zanzibar. In 1889, Italy established protectorates over the eastern territories then under the nominal rule of the sultans of Obbia and of Alula; and in 1892, the sultan of Zanzibar leased concessions along the

Indian Ocean coast to Italy. Direct administrative control of the territory known as Italian Somaliland was not established until 1905. The Fascist government increased Italian authority by its extensive military operations. In 1925, the British government, in line with secret agreements with Italy during World War I, transferred the Jubaland (an area south of the Jubba River) to Italian control. During the Italo-Ethiopian conflict (1934–36), Somalia was a staging area for Italy's invasion and conquest of Ethiopia. From 1936 to 1941, Somalia and the Somali-inhabited portion of Ethiopia, the Ogaden, were combined in an enlarged province of Italian East Africa.

In 1940-41, Italian troops briefly occupied British Somaliland but were soon defeated by the British, who conquered Italian Somaliland and reestablished their authority over British Somaliland. Although the Ogaden was returned to Ethiopia in 1948, British administration over the rest of Italian Somaliland continued until 1950, when Italy became the UN trusteeship authority. A significant impetus to the Somali nationalist movement was provided by the UN in 1949 when the General Assembly resolved that Italian Somaliland would receive its independence in 1960. By the end of 1956, Somalis were in almost complete charge of domestic affairs. Meanwhile, Somalis in British Somaliland were demanding self-government. As Italy agreed to grant independence on 1 July 1960 to its trust territory, the United Kingdom gave its protectorate independence on 26 June 1960, thus enabling the two Somali territories to join in a united Somali Republic on 1 July 1960. On 20 July 1961, the Somali people ratified a new constitution, drafted in 1960, and one month later confirmed 'Aden 'Abdullah Osman Daar as the nation's first president.

From the inception of independence, the Somali government supported the concept of self-determination for the people of the Somali-inhabited areas of Ethiopia (the Ogaden section), Kenya (most of the northeastern region), and French Somaliland (now the Republic of Djibouti), including the right to be united within a greater Somalia. Numerous border clashes occurred between Somalia and Ethiopia, and between Somalia and Kenya. Soviet influence in Somalia grew after Moscow agreed in 1962 to provide substantial military aid.

Abdirashid 'Ali Shermarke, who was elected president in 1967, was assassinated on 15 October 1969. Six days later, army commanders seized power with the support of the police. The military leaders dissolved parliament, suspended the constitution, arrested members of the cabinet, and changed the name of the country to the Somali Democratic Republic. Maj. Gen. Jalle Mohamed Siad Barre, commander of the army, was named chairman of a 25-member Supreme Revolutionary Council (SRC) that assumed the powers of the president, the Supreme Court, and the National Assembly. Siad Barre was later named president.

In 1970, President Siad Barre proclaimed "scientific socialism" as the republic's guiding ideology. This Marxist ideology stressed hard work and public service and was regarded by the SRC as fully compatible with Islam. A number of industries and large firms, especially foreign banks and oil companies, were nationalized. Self-help projects were instituted to clean up the towns and villages, construct roads and sidewalks, dig and maintain wells and irrigation canals, build infirmaries and schools, and stabilize sand dunes. In 1972, the SRC proclaimed the adoption of a Latin script for Somali; in 1973, it inaugurated widespread literacy campaigns.

The drought that affected large areas of Africa from 1968 to 1973 became severe in Somalia in late 1974, and in November of that year, the SRC declared a state of emergency, set up relief camps, and initiated food rationing.

Controversy arose in 1975 over US charges that the USSR was developing a military installation at the port of Berbera. Somalia denied the charges and invited inspection by journalists and US congressmen, who reported that they had found evidence of Soviet missile-handling facilities there. Somali officials did acknowledge receipt of Soviet military and technical advisers. Meanwhile, Ethiopia claimed that a Soviet-equipped Somalia represented a threat to its security. That same year, Siad Barre extended formal recognition to the Western Somali Liberation Front in the Ogaden. Somali forces took part in the fighting but were defeated in 1977, soon after the USSR had swung its support to Ethiopia. Late in the year, Siad Barre expelled the Soviets. Relations with the United States warmed, and in 1980, in return for military and economic aid (about \$80 million in 1982), Siad Barre agreed to allow the United States use of air and naval facilities at the northern port of Berbera, facilities that had been built by the USSR, and also at Mogadishu.

A new constitution was ratified in 1979. On 30 December 1979, an unopposed list of 171 candidates was elected to the People's Assembly, which, the following month, elected Siad Barre unanimously to a new term of office. (Unopposed elections were again held on 31 December 1984.) In October 1980, Siad Barre declared a state of emergency and reestablished the SRC, responding to the activities of an Ethiopian-backed opposition movement, the Somali Salvation Democratic Front (SSDF). The state of emergency was lifted in March 1982, but at midyear the insurgents, supported by a reported 10,000 Ethiopian troops, invaded Somalia. By December, however, only a small area was in insurgent or Ethiopian hands.

In January 1986, Siad Barre met with Lt. Col. Mengistu Haile Mariam, Ethiopia's head of state, in Djibouti, in an effort to improve relations between the two countries. Two other meetings of Somali and Ethiopian officials were held in May and August, but no agreement was reached. After Barre's unopposed reelection on 23 December 1986—the first direct presidential election in Somalia—Barre appointed a prime minister for the first time, Lt. Gen. Mohamed 'Ali Samater, the first vice president and minister of defense. The SSDF had virtually crumbled by the end of 1986, but in 1987 another insurgent group, the Somali National Movement, was conducting operations in the north (the former British Somaliland). In February 1987 relations between Somalia and Ethiopia deteriorated following an Ethiopian attack on six settlements. Growing out of the Soviet shift to the Ethiopian side, American-Somali relations became closer during the administration of US president Ronald Reagan. This included a 10-year agreement providing US forces access to naval and air facilities at Berbera and increasing US military aid to Somalia.

In 1988, both the Ethiopian and Somalian governments, faced by growing internal resistance, pledged to respect their border. But by 1990, the Somali regime was losing control. Armed resistance from the Somali Salvation Democratic Front (SSDF), the Somali Democratic Alliance (SDA), the Somali Democratic Movement (SDM), the Somali National Movement (SNM), the Somali Patriot Movement (SPM), and the United Somali Congress (USC)

were turning Somali territory into a death trap. Government forces were no less ruthless. Each was led by a clan leader or local warlord. Donor nations threatened to cut off aid unless the atrocities were ended.

In March 1990, Barre called for dialogue and, possibly, an end to single-party rule, but he was eventually ousted and, in January 1991, he fled Mogadishu. The USC seized the capital, but fighting continued. The SNM controlled much of the north and declared its territory the independent state of "Somaliland." By December, the USC had split in two. One faction was led by Ali Mahdi Muhammad, the interim president, the other by Gen. Muhammad Farrah Aideed. They were from different subclans of the Hawiye clan. The fighting continued and the warring factions prevented people from planting and harvesting crops. Several hundred thousand people died. Far more were threatened by starvation. Over a half-million fled to Kenya. Contagious disease spread through refugee camps inside the country. The starvation and total breakdown of public services was publicized in the western media. Calls for the UN to intervene mounted. Yet, the food relief that was sent was stolen by soldiers and armed looters. Private relief efforts were frustrated and subject to extortion. Late on 3 December 1992, the UN Security Council passed a resolution to deploy a massive USled international military intervention (UNITAF-United Task Force) to safeguard relief operations. By the end of December, Aideed and Ali Mahdi had pledged to stop fighting. The UNITAF spread throughout the country. Violence decreased dramatically. But later, gunmen began to appear again.

US forces shifted their mandate toward the UN-Boutros-Ghali position of trying to confiscate arms and "technicals"—vehicles with mounted heavy weapons. Although the problem of relief distribution had largely been solved, there was no central government, few public institutions, and local warlords and their forces became increasingly emboldened.

By early 1993, over 34,000 troops from 24 UN members—75% from the United States—were deployed. Starvation was virtually ended, a modicum of order was restored, and hope had returned. Yet, little was done to achieve a political solution or to disarm the factions. From January 1993 until 27 March, 15 armed factions haggled in Addis Ababa, Ethiopia, and finally reached agreement to end hostilities and to form a transitional National Council for a two-year period to serve as the political authority in Somalia.

On 4 May 1993, the relief effort, Operation Restore Hope, was declared successful and US force levels were sharply reduced. Command of relief, disarmament, and reconstruction work was assumed by the UN. This effort, UNOSOM II, featured Pakistani, US, Belgian, Italian, Moroccan, and French troops, commanded by a Turkish general. However, on 23 June 1993, 23 Pakistani soldiers were killed in an ambush, and the UN Security Council ordered the arrest of those responsible. Gen. Aideed's forces were blamed and a \$25,000 bounty was placed on Aideed's head.

Mogadishu subsequently became a war zone. In early October 1993, 18 US Army Rangers were killed and 75 were wounded in a firefight. American public opinion turned against the effort forcing President Bill Clinton to withdraw US troops. Despite diplomatic overtures by his special envoy, Charles Oakley, and an inclusive UN-, and then Ethiopian-, sponsored set of talks, mediation failed. Kenya's President Daniel Arap Moi also mediated. After the US pullout, some 19,000 UN troops remained. Security Council

Resolution (897) redefined the UNOSOM II mandate—emphasizing peacemaking and reconstruction—but it was a recognition that the assertive, coercive strategy of the UN had failed and that a more neutral role was necessary.

The United States completed its withdrawal of troops in March 1995, after which Mogadishu again disintegrated into chaos. The last of three major battles was engaged after peace talks between the factions collapsed in November 1996. Some 300 people, many civilians and aid workers, were killed in a month of fighting.

The hope for restored order was rekindled with the death of Gen. Aideed on 1 August 1996. Aideed's rivals declared a cease-fire, although his son and successor, Hussein Muhammad Aideed, vowed revenge and renewed the fight.

Because the factional splits were not based on ideological, religious, or issue differences, but instead were quests for power and riches, there was little hope for the restoration of a central government, and by the year 2000 the country was split into four pieces—Somaliland to the far north, Puntland to the northeast, South Mogadishu controlled by Hussein Muhamad Aideed and North Mogadishu dominated by Ali Mahdi. Islamic courts took on the task of establishing law and order.

Despite overtures by Libya to influence the political configuration, clan elders met in neighboring Djibouti, and at the Arta Peace Conference on 26 August 2000 established a three-year Transitional National Government (TNG) with Abdiqassim Salad Hassan as president. The purpose of the TNG was to restore stability. However, the TNG controlled only pockets of the capital and country, and by August 2003 the TNG was due to expire.

Meanwhile, on 14 April 2003 citizens in the self-declared republic of Somaliland, went to the polls to elect a president in Somaliland's first multiparty election. After disputing the results, the Kulmiye party's presidential candidate, Ahmad Muhammad Silanyo, said that the intervention of elders and others had persuaded him to accept the outcome, perhaps with promises for a power-sharing deal. Incumbent president Dahir Riyale Kahin of the Unity of Democrats Party (UDUB) was declared the winner by the Somaliland Election Commission (SEC), a decision that later was confirmed by the constitutional court.

By July 2003, more than 350 delegates had gathered for a national conference held in Kenya—Somalia's 14th peace talks in ten years—to vote on a parliament that would elect an interim president, who would then appoint a prime minister. Delegates, who were to elect a president from among more than 30 candidates, broke through a serious impasse by selecting a federal system of government and nominating a 351-member parliament to serve a four-year term. However, Hassan threatened to withdraw from the talks unless various grievances were resolved including complaints that the parliament was too large, that elders alone should elect the president, and that Arabic must not be considered a second language. Further, the proposal to federate the country according to existing jurisdictions was rejected by Hassan because in his opinion it would dismember Somalia into a collection of small states and deepen existing divisions in the country. Indeed, some counterterrorism experts feared that a federal system would encourage warlordism and provide safe havens for international terrorists. Finally, in late 2004 a new federal transitional parliament (FTP) was formed.

Moving the FTP to Somalia proved a dangerous proposition. The prime minister's first visit to Mogadishu was marred by an explosion at a rally, and in November 2005, six people were killed and 20 injured in an attack on his convoy. That same month, the son of an FTP official was shot and killed, and some 12 people were killed and 21 wounded as the result of fighting triggered by Islamic militias bent on closing cinemas and video stores. In early 2006 clan militias killed some 30 people and wounded 70 more in fighting in the southern port city of Chisimayu and in towns in Mudug and Galguduud.

In December 2005 the peace process was jeopardized further when the Mogadishu faction of the FTP elected a regional council to govern Banaadir (greater Mogadishu). Many of the electees belonged to the Hawiye clan, which surrounds Mogadishu. Some observers viewed this development as a direct affront to the authority of and a formal break with the Jowhar interim government.

The following month, thanks to mediation by Yemen, President Yusuf and Parliament Speaker Sharif Hassan Sheikh Aden—the leader of the Mogadishu faction—declared that they would cooperate with each other, and in February the FTP met on Somali soil for the first time at a food warehouse in the central town of Baidoa. Some 205 of the 275 MPs attended. Surrounded by heavy security, President Yusuf made strong appeals for peace, unity, and national security. Those not attending the meeting were mostly Mogadishu warlords, who were determined to move the government from Jowar (56 miles north of Mogadishu) back to Mogadishu. They also disagreed over the perceived need for foreign peacekeepers in the country.

According to a report by the International Crisis Group (ICG), international donors were most likely to succeed in promoting peace in Somalia by not backing one faction over another in the divided TFG, and instead support the transitional federal charter, revive the parliament, and establish a government of national unity. This approach, according to ICG, stood the best chance of preventing Somalia from becoming a haven for terrorists.

¹³GOVERNMENT

Somalia is perhaps the world's best-known example of a failed state. Its governments have been as fractured as they have been ineffective, and since independence have only nominally ruled the territory within its borders. Since 1991, there has been no recognized permanent central government, and both Somaliland and Puntland—formally part of Somalia—have declared their autonomy. Puntland, which has exercised self-rule since 1998, has not declared its intention to become independent, while Somaliland seeks international recognition as an independent state.

From July 1961 to October 1969, Somalia was a parliamentary democracy based on the principle of separation of powers. After the army's seizure of power in October 1969, Maj. Gen. Siad Barre was named chairman of the 25-member SRC, which then elected him president. A constitution, approved in January 1979 by the ruling Somali Revolutionary Socialist Party and ratified by popular referendum on 25 August, vested legislative authority in the People's Assembly of 177 members serving five-year terms. This assembly could be dissolved by a two-thirds vote of its members or by the president. The People's Assembly was given the right to elect the president to a six-year, renewable term. (This was changed in 1984 to a direct popular election for a seven-year

term.) The president was authorized to appoint members of the cabinet and to act as its chairman. He was declared commander in chief of the armed forces, with the power to declare war and to appoint the president of the Supreme Court. An article of the document allowed him to invoke emergency rule. On 24 October 1980, Siad Barre issued a decree suspending those constitutional provisions that were incompatible with the state of emergency triggered by the conflict with Ethiopia.

Large-scale fighting among clan factions from 1989 to January 1991 brought about the collapse of the Barre regime and his flight from Mogadishu. An interim administration (based on the 1969 constitution) was created by the United Somali Congress, but it collapsed in November 1991 and its two warring factions plunged Somalia into total civil war. The northern province declared its independence on 18 May 1991 as the sovereign state of "Somaliland," the name it bore under British colonial rule. That independence, so far, has brought relatively orderly rule. On 5 May 1993, Mohammed Ibrahim Egal was elected president by members of the central committee.

Barre's overthrow in June 1991 marked the end of viable central government. Some 15 armed factions have been fighting continuously, except for the relatively peaceful early months of UN-US administration from December 1992 until around June 1993. UNOSOM II was technically in control until March 1995, when the UN withdrew the last of its troops from the country. With the UN's departure, the country split into zones controlled by the various factions. Gen. Aideed's death on 1 August 1996 renewed prospects for political stability as rival warlords Osman Ali Atto and Ali Mahdi Muhammed declared a cease-fire. It was also hoped that the moderate Osman Atto, Aideed's clansman and a former advisor, would assume control of Aideed's forces. But Aideed's immediate successor, his son Hussein Muhammad Aideed, renewed the fight against his father's rivals.

As of 2005, Somalia was nominally ruled by a transitional national government (TNG)—established October 2000—with a president, prime minister, and 91-member cabinet. The president was Abdullahi Yusuf Ahmed, the prime minister was Ali Mohamed Ghedi. Dahir Riyale Kahin was president of the Somaliland Republic. In September 2004, an interim 275-member Federal Transitional Parliament (FTP) was formed of representatives of Somalia's four major clans, each with 61 seats, while a fifth grouping of minority clans held 31 seats. Somaliland, Puntland, and traditional clan and faction strongholds are beyond the token control of the TNG. New elections were scheduled to take place in 2009 depending on political conditions.

Although not yet recognized as an independent nation, Somaliland maintains an army, a police force, a currency, a judicial system, and levies taxes. It has not been free of the factional fighting that pervades the south, but it enjoys far more stability and less lawlessness. It successfully held parliamentary elections in September 2005, although the opening of the 82-member body was marred by protests outside the building and a brawl inside. Nonetheless, because of concern with extremists and instability in the Horn of Africa, the United States, United Kingdom, and the EU were reported to be leaning toward recognition of Somaliland as an independent state.

¹⁴POLITICAL PARTIES

Political parties in Somalia may be thought of more accurately as collections of clans and sub-clans vying with each other for political power. Prior to October 1969, Somalia had a nominal multiparty system of government where opposition in parliament came from within the majority party as well as from opposition parties. The Somali Youth League (SYL), the largest party, was formed in 1943 as the Somali Youth Club. Its program included the unification of all Somalis (including those in Kenya, Ethiopia, and French Somaliland); social, political, and economic development; and nonalignment in international affairs. It represented almost all government personnel, entrepreneurs, and skilled and quasiskilled workers of the southern area, formerly Italian Somaliland. In the first national elections after independence, held on 30 March 1964, the SYL won an absolute majority of 69 of the 123 parliamentary seats. The remaining seats were divided among 11 parties. In general elections held in March 1969, the ruling SYL, led by Mohammed Ibrahim Egal, was returned to power. A total of 64 political parties contested the elections. In October 1969, the Supreme Revolutionary Council (SRC) prohibited all political parties and announced that elections would be held in due course. In 1976, the SRC was abolished and its functions transferred to the leadership of the newly formed Somali Revolutionary Socialist Party (SRSP), which was led by the former SRC members. Siad Barre was general secretary of the SRSP, which remained the sole legal party until his overthrow in January 1991. Subsequently, the Somali National Movement (SNM) seized control of the north and established the independent state of "Somaliland." Since then, armed factions largely identified with clans and sub-clans divided up the territory as they fought and negotiated to expand their influence.

Many of the factions bear the titles of political parties; e.g., the Somali Democratic Movement, the Somali National Union, the Somali Patriotic Movement, and the United Somali Congress (USC). In fact, their bases are not national. The USC controlled Mogadishu and much of central Somalia until late in 1991 when it split into two major factions. Aideed's Somali National Alliance (SNA) identified with the Habar Gadir subclan of the Hawiye clan and Ali Mahdi's Somali Salvation Alliance (Abgal subclan of the Hawiyes). Currently the latter exists as the "Group of Twelve" coalition and these are the two dominant claimants to national power.

Aideed was killed on 1 August 1996 and was succeeded by his son, Hussein Muhammad Aideed. Some observers believe he could be displaced by Osman Ali Atto, an elder clansman and former Aideed advisor who was a rival of the general's at the time of the latter's death. Osman Atto is considered more moderate than Aideed, and more receptive to a political solution for Somalia.

The main political factions comprising the FTP are the National Salvation Council (NSC); the Somali Restoration and Reconciliation Council (SRRC); and various civil society and traditional leaders. The 91-member cabinet is split between proponents of locating the government at Jowhar and those who want to move it back to Mogadishu. Somaliland's main parties are the Democratic United National Party (UDUB), led by the president; Kulmiye ("unifier"); and the Justice Party (UCID).

¹⁵LOCAL GOVERNMENT

Somalia is divided into 18 regions (*gobolka*): Awdal, Bakool, Banaadir, Bari, Bay, Galguduud, Gedo, Hiiraan, Jubbada Dhexe, Jubbada Hoose, Mudug, Nugaal, Sanaag, Shabeellaha Dhexe, Shabeellaha Hoose, Sool, Togdheer, and Woqooyi Galbeed.

Until 1973, the country was divided into eight regions, each headed by an official chosen by the central government. The regions were subdivided into 48 districts, headed by district commissioners also appointed by the government. There were 83 municipalities and sub-municipalities. The powers of the municipal councils included local taxation, town planning, registry and census, public services, and approval of the local budget. The major educational, economic, and social services were financed and maintained by the central government, which also exerted supervisory control over the municipal councils through its power to remove mayors and to dissolve the councils.

¹⁶JUDICIAL SYSTEM

Owing to the collapse of national government, no national judicial system exists. However, much of the country has reverted to Shariah with the possibility for appeals; secular courts exist in some localities. The UN operation in Somalia oversaw administration of the Somalia penal code in those areas under UN supervision. Islamic law and traditional mediation continue to be applied to settle disputes over property and criminal offenses. The fear of renewed anarchy interferes with impartial administration of justice, and prosecution of war crimes is difficult.

In 1993, plans were released for a three-tier judicial system with courts of appeals, regional courts, and district courts. In the self-declared Republic of Somaliland, adoption of a new constitution is pending and the pre-1991 penal code is in effect. In North Mogadishu and part of South Mogadishu, the middle Shabelle and the Gedo and Hi'ran regions, court decisions are only based on Shariah law.

Historically, under the 1961 constitution the Supreme Court was the highest juridical organ of the republic, having ultimate jurisdiction over all civil, penal, and administrative matters, and over all rights established by the constitution and by the laws of the state. Other judicial organs were qadi courts (Muslim courts), district courts, provincial courts, and courts of assize. Judicial organs of second instance were a tribunal of qadis, a court of appeals, and an appeals court of assize. Somali citizens participated as jurors in the courts of assize and the appeals court of assize. The Ministry of Justice administered the prison system and the offices and employees of the judicial organs. It prepared projects and regulations dealing with judicial matters and it supervised notaries, the bar, and the Office of State Attorney.

When the SRC assumed all judicial as well as executive and legislative powers in October 1969, it suspended the Supreme Court. However, the court was reopened in December 1969, and the rest of the court system was left much as before. A new National Security Court was empowered to rule on cases involving persons accused of attempting to undermine the independence, unity, and security of the state. The 1979 constitution established the Constitutional Court (composed of the Supreme Court and delegates to the People's Assembly) to decide on the constitutionality of laws. It also empowered the Higher Judicial Council, chaired by the presi-

dent and composed of high-ranking SRC members, to be responsible for the selection, promotion, and discipline of members of the judiciary.

¹⁷ARMED FORCES

The regular armed forces disintegrated in the revolution of 1991, leaving the nation awash with Russian, Chinese, and European weapons. Clan gangs armed with these weapons terrorized relief workers during their humanitarian efforts sponsored by international and private organizations, and battled a UN and US expeditionary force to a standstill. Between December 1992 and March 1994 over 100,000 US military personnel served in Somalia. As of late 2005, the national armed forces had not been reconstituted, and the country was torn between the Republic of Somaliland declared by the Somali National Movement in the north and insurgent groups in the south. There was no data on military expenditures for 2005 or on the exact number of armed Somalis.

¹⁸INTERNATIONAL COOPERATION

Somalia, which joined the United Nations on 30 September 1960, participates in ECA and several nonregional specialized agencies, such as the FAO, the World Bank, ILO, UNESCO, UNHCR, UNIDO, and the WHO. It is also a member of the ACP Group, the African Development Bank, the Arab Fund for Economic and Social Development, the Council of Arab Economic Unity, the Islamic Development Bank, the Organization of the Islamic Conference (OIC), the New Partnership for Africa's Development (NEPAD), the Community of Sahel and Saharan States (CENSAD), G-77, the Arab League, and African Union.

Since 1960, the Somali government has sponsored a policy known as Pan-Somalism that strives for the unification of all Somali populations within the region into a Greater Somalia. This issue has a major impact on relations with Ethiopia, Kenya, and Djibouti and tensions between Somalia and these countries has escalated to violence in the past. Somalia is part of the Nonaligned Movement. In environmental cooperation, Somalia is part of CITES, the Montréal Protocol, and the UN Conventions on the Law of the Sea and Climate Change.

¹⁹ECONOMY

Somalia's economy, one of the poorest in the world, is an agricultural one based primarily on livestock and, to a lesser extent, on farming. Livestock accounts for about 40% of GDP and a large percentage of export earnings, mainly from Saudi Arabia; bananas are the main cash crop and account for nearly 50% of export earnings. Other crops produced for domestic consumption are cotton, maize, and sorghum. There are plans to develop the fishing industry. Northern Somalia is the world's largest source of incense and myrrh. There has been little exploitation of mineral resources, which include petroleum, uranium, and natural gas. Since 1990, the economy has been a shambles, the consequence of drought and of protracted civil strife which has left the country without central authority. By early 1992, virtually all trade, industrial and agricultural activities had stopped, large numbers of people were forced from their homes, and more than six million people were at risk of starvation. In 1993, donors pledged \$130 million toward Somalia's reconstruction. The aid, together with good rains and increased stability, helped ease the food situation and few commu-

nities were at risk of widespread famine in 1997; however, the lack of rains in spring 2001 caused major food shortages in the south of the country. Continued fighting and the lack of a central authority in 2003 prevented significant improvements in economic conditions. The UN through its various relief agencies is the country's largest employer. Although Somalia was largely still in a state of anarchy in 2003, despite ongoing peace talks, the telecommunications sector was functioning, with most major cities having wireless telephone services. By 2005 Somalia was still a chaotic country with little political stability in sight. According to the US Central Intelligence Agency, Somalia's economic fortunes are driven by its deep political divisions with economic life continuing in part because much activity is local and relatively easily protected.

²⁰INCOME

The US Central Intelligence Agency (CIA) reports that in 2005 Somalia's gross domestic product (GDP) was estimated at \$4.8 billion. The CIA defines GDP as the value of all final goods and services produced within a nation in a given year and computed on the basis of purchasing power parity (PPP) rather than value as measured on the basis of the rate of exchange based on current dollars. The per capita GDP was estimated at \$600. The annual growth rate of GDP was estimated at 2.4%. It was estimated that agriculture accounted for 65% of GDP, industry 10%, and services 25%.

It was estimated that for the period 1980 to 1990 household consumption grew at an average annual rate of 1.3%.

²¹LABOR

There are approximately 3.7 million workers in Somalia, with nomadic shepherds and subsistence farmers accounting for 71% of the working population. Industry and services employed the remaining 29.9%. Since the overwhelming majority of the population was engaged in stock herding or agriculture, the number of unemployed was not large, but there was considerable unemployment in the urban centers. There was no further data available on unemployment in Somalia.

Labor codes were enacted in the early 1960s for minimum wages, hours of work, employment of women and children, vacations, and collective bargaining. After the 1969 revolution, the SRC dissolved the existing unions and took action to organize the General Federation of Somali Trade Unions along lines more in keeping with its plans for a Socialist state, but it was believed to have ceased functioning with the collapse of the government in 1992. As of 2001, the recent constitution of Somaliland provided the right to unionize, but no unions had been formed yet. There are no systems in place to implement acceptable work conditions, child labor regulations, workweek standards or wage minimums.

²²AGRICULTURE

Only 1.7% of Somalia's total land area is cultivated, and 69% is permanent pasture. There are two main types of agriculture, one indigenous and the other introduced by European settlers. The Somalis have traditionally engaged in rain-fed dry-land farming or in dry-land farming complemented by irrigation from the waters of the Shabeelle and Jubba rivers or from collected rainwater. The rainy season lasts from April to June and these rains typically bring about 75% of Somalia's annual cereal production. Corn, sor-

ghum, beans, rice, vegetables, cotton, and sesame are grown by both methods. Bananas and sugarcane have been the main commercial crops, grown on irrigated land along the two rivers. Sugarcane is cultivated at Giohar and Jilib. Somalia is the world's leading producer of frankincense.

Between 1975 and 1991, all land was nationalized. Existing customary rights were generally honored, but the state took over large areas of irrigable land in the river valleys. Plantations had to register to obtain a concession grant, with the value of the land itself excluded from the selling price. In 1993, privatization and assistance from Italy (the main market for banana exports) began to help revitalize the agricultural sector. In 2001, agricultural products accounted for 47% of exports and 17% of imports; there was an agricultural trade surplus of \$10.2 million. In 2001 a severe drought affected southern Somalia and the UN appealed for food aid for half a million people.

²³ANIMAL HUSBANDRY

The majority of Somalis raise livestock; in some areas, particularly in the north, this is the only means of subsistence. During the civil war, herds were looted and killed. The national cattle herd was estimated at 5.3 million head at the end of 2001. At that time, Somalia also had 13.1 million sheep, 12.7 million goats, and 6.2 million camels. Live animals along with hides and skins are significant exports.

Having no official central government, the traditional Somali system of customary law and politics has been instrumental in maintaining economic stability. Somalia's animal herding sector is stronger than that of either of its neighbors, Kenya or Ethiopia. During the 1990s, Somalia accounted for more than 60% of all livestock exports in East Africa. In the northern part of Somalia (Somaliland and Puntland), sheep and goat exports from the major ports of Berbera and Bossaso now exceed pre-1991 levels. By Somali custom, the cross-border livestock trade is facilitated by brokers who certify that traded livestock are not stolen, and thus act as insurance agents for cross-border trading. Fees are lower on the Somali side of the cross-border trade than on the Kenyan side, indicating that rustling may be a more severe problem in Kenya than in Somalia. According to data from the Kenyan government, Somalia's export of cattle to Kenya more than doubled between 1991 and 2000. In 2000, severe drought struck Somalia, and Kenya closed its border to Somali livestock to prevent importing any animals infected with Rift Valley Fever.

²⁴FISHING

Approximately 1% of the population is engaged full-time in fishing. Fish-processing plants produced fish flour, inedible oil, and semirefined edible oil. In 1985, fish—tuna, sardines, mackerel, and lobster—and fish products accounted for 10.7% of exports. The catch in 2003 was 18,000 tons. Fisheries exports have declined from about \$14.8 million in 1990 to \$3.4 million in 2003. In 1993, the yearly potential catch was estimated at 200,000 tons, which could bring in an estimated \$26 million in revenue each year. One of the government's aims has been to establish fishing coopera-

tives; in 1975, thousands of nomads from the drought-affected area were resettled in fishing villages.

²⁵FORESTRY

Forests cover 12% of Somalia's land area, but only 4% of the land has dense tree stands. Somalia is one of the few areas in the world where frankincense is produced; incense trees of the genus Boswellia are found in the northeast. Gum arabic in small quantities is also produced. In the scant forests along the rivers of the Jubba region, Euphorbia ruspoli is milled and used for the production of banana crates. Roundwood production was estimated at 10,576,000 cu m (373.3 million cu ft), with almost 99% of it burned as fuel.

²⁶MINING

The Somali minerals sector, which was not a significant economic force before the 1991 overthrow of the government, failed to expand in the ensuing years of political and economic instability. In 2003, small quantities of gypsum, marine salt, and sepiolite (meerschaum) were exploited, and the country also presumably produced clays, sand and gravel, crushed and dimension stone, and limestone (for lime manufacture and/or agriculture). Officially reported mineral and trade data have been unavailable owing to lack of a central government from 1991 to 2000, and the secession of Somaliland and Puntland. In 2003, Somalia's output of gypsum, marine salt and sepiolite were estimated at 1,500 metric tons, 1,000 metric tons and 6 metric tons, respectively. The civil war forced the closure of Somalia's cement plant and oil refinery (a leading industry), and halted exploration for natural gas and other resources. There were unexploited deposits of anhydrite, bauxite, columbite, feldspar, natural gas, iron ore, kaolin, quartz, silica sand, tantalum, thorium, tin, and uranium, and recent discoveries of amethyst, aquamarine, emerald, garnet, opal, ruby, and sapphire. Mining of the gemstones, in Somaliland, has been limited by a lack of modern equipment, civil strife, and damage to the infrastructure; a EU-funded nongovernmental organization was working with Somaliland's government to exploit gemstone resources. Tin was mined by the British before World War II, and charcoal was the fifth-leading export commodity. The outlook showed little change for the short run.

²⁷ENERGY AND POWER

Somalia has no reserves of oil, or coal, nor any refining capacity, but does have modest reserves of natural gas.

Somalia relies on imported petroleum products for the production of its electric energy. Installed capacity in 2002 was 80,000 kW, all of it based on conventional thermal fuels. Total production in that year was 240 million kWh, with domestic demand at 223 billion kWh.

In 2002, Somalia's imports and consumption of refined oil products each averaged 4,800 barrels per day. Although Somalia had proven reserves of natural gas in 2002 of 2.833 billion cu m, there was no production, imports or demand for natural gas in that year. An oil refinery, built with Iraqi assistance, was opened at Gesira, near Mogadishu, in 1978 but has not operated since 1991. There was no demand or imports of coal in 2002. The only immediately exploitable domestic sources of energy are firewood and charcoal.

²⁸INDUSTRY

Before the start of civil war in the early 1990s, the manufacturing sector was beginning to develop. However, all industries suffered major losses during the civil war, accounting in 2000 for only 10% of GDP. Industries mainly serve the domestic market and, to a lesser extent, provide some of the needs of Somalia's agricultural exports, such as the manufacture of crates for packing bananas. Most industries have been looted, however, and many sold for scrap metal.

The most important industries were petroleum refining (as of 2000 shut down), the state-owned sugar plants at Jowhar and Gelib, an oilseed-crushing mill, and a soap factory. Other industries manufactured corrugated iron, paint, cigarettes and matches, aluminum utensils, cardboard boxes and polyethylene bags, and textiles. A cement plant at Berbera was completed in 1985.

The fish- and meat-canning export industries operate below capacity. Textiles are produced at the SOMALTEX plant, which supplies virtually the entire domestic market. Most major enterprises were government-owned, but private plants produce food, beverages, chemicals, clothing, and footwear. There are also plants for milk processing, vegetable and fruit canning, and wheat flour and pasta manufacturing, as well as several grain mills. The country's first pharmaceuticals factory, near Mogadishu, opened in 1986. Local craft industries produce sandals and other leather products, cotton cloth, pottery, baskets, and clay or meerschaum vessels.

The oil refinery at Mogadishu, with a production capacity of 10,000 barrels per day, has been out of operation since 1991. There is one natural gas field, but exploration and exploitation of oil and natural gas has been suspended since political conflict began.

²⁹SCIENCE AND TECHNOLOGY

In 1993, the Somali National University in Mogadishu had faculties of medicine, agriculture, veterinary medicine, engineering, geology, and industrial chemistry. Also located in Mogadishu were the Institute for the Preparation of Serums and Vaccines, the Laboratory of Hygiene and Prophylaxy, and the Society of Medicine and Tropical Hygiene. In Mogadishu there is the school of public health and a veterinary college; the Geological Survey Department of the Ministry of Water Development and Mineral Resources and the Survey and Mapping Department of the Ministry of Public Works. A technical college is located in Burao.

³⁰DOMESTIC TRADE

Despite the lack of a central government, domestic commerce in Somalia is still active, although on a small scale. Some merchants, using satellite telephones or radios coordinate distribution networks that transport food and other goods between various rival territories. Small shops barter or sell a limited number of such imported and domestic items as tea and coffee, kerosene, sugar, cotton goods, spices, cereals, skins, hides, and ghee. Outside the urban centers, the barter system is often employed. In the urban centers, small traders deal essentially in a cash economy.

Mogadishu is a primary business and commercial center and hosts a large number of shops and markets offering a variety of goods. In the south, at the mouth of the Juba River, Kismayu serves as an important port, particularly for banana exports.

Hargeisa serves as a watering and trading center for many of the nation's nomadic herders.

Usual business hours are from 8 AM to 12:30 PM and from 4:30 PM to 7 PM, Saturday to Thursday.

³¹FOREIGN TRADE

Exports consist largely of livestock (camels, sheep, and goats), bananas, hides, and fish. Principal imports are manufactures, petroleum products, food, and petroleum. Imports also include guns, medicine, and khat (a stimulant leaf chewed by Somalis). Foreign trade is handled by local traders who coordinate transactions despite factional fighting and the lack of a central government. Many traders in the north have relocated from Berbera to Bosaso in order to avoid foreign exchange regulations imposed by the selfproclaimed Somaliland government in the northwest. Livestock is normally driven from northeast Ethiopia to ports, and then shipped to Saudi Arabia. In 1998, Saudi Arabia imposed a 16month ban on the import of livestock because of low health standards. Government revenues fell from \$45 million to \$25 million in that year. Although the ban was lifted in 1999, it was recently re-imposed in 2005 because of Rift Valley Fever concerns, severely hampering this sector. Remittances from Somalis working abroad constitute one of the Somalia's main sources of foreign exchange, reaching an estimated \$500 million in 1999.

³²BALANCE OF PAYMENTS

Since independence, Somalia has consistently had an unfavorable balance of payments on current accounts, caused by deficits of trade and invisible transactions. In the 1980s, Somalia depended on direct transfers and capital assistance from other governments, and became even more dependent after civil war and ensuing anarchy broke out in 1991. Economic aid reached \$192 million in 1995. Total external debt in 2003 was estimated at \$2.84 billion.

33BANKING AND SECURITIES

The Central Bank of Somalia, a government institution with branches in every region, controls the issue of currency and performs the central banking functions of the state. All banks were nationalized in 1970. The Central Bank was set up in 1960. The Commercial and Savings Bank, formed in 1975 from a merger of the National Commercial Bank and the Somali Savings and Credit Bank, was closed in June 1990. The Somali Development Bank was created in 1983, and the Commercial Bank of Somalia was opened in July 1990. The formal banking system no longer functions.

As of 1996, the Somali shilling was still widely in use despite the lack of a government to back the currency, which was holding its value because there were no new notes. In 1999, the mass distribution of counterfeit Somali shillings reduced the value of the shilling against the US dollar from 7.5 to 10,000. The exchange rate was at 2,600 in 2000. Four competing versions of the national currency were reported to be in circulation.

A new bank, the Barakat Bank of Somalia, was established in Mogadishu at the end of October 1996. Initially capitalized at \$2 million, the bank intended to use the dollar as its working currency; and to specialize in small loans to Somali traders, foreign currency exchange, and currency transactions abroad. The bank aimed to establish a further 90 branches across the country.

There are no securities exchanges in Somalia.

³⁴INSURANCE

A small number of European agencies which had acted as agents for foreign insurance companies were replaced by a state-owned insurance company, the National Insurance Co. of Somalia, in 1972.

35 PUBLIC FINANCE

The Somali budget has been in deficit since the early 1970s. Disintegration of the national economy since 1991 has led to relief and military intervention by the UN. No central government authority existed as of 2006, so there was no functioning system of civil administration to collect and disburse public finances.

The US Central Intelligence Agency (CIA) estimated that Somalia's total external debt was \$3 billion.

³⁶TAXATION

Direct taxes are imposed on income and profits, when officials can collect them. In 1986, tax rates on wages and salaries ranged from 0–18.9%. Income from trade and the professions was taxed at rates of up to 35%. Indirect taxes are imposed on imports, exports, mortgages, vehicle registration, sugar, alcohol, and a number of other goods and services. In 2003, Somalia's sales tax rate was 10%.

³⁷CUSTOMS AND DUTIES

Customs and duties are levied primarily to provide income for the state and to offer protection to local industries. Most duties are ad valorem and range from zero to 100%. Unspecified goods are dutiable at 25% ad valorem. A general sales tax of 10% for imported goods is also levied.

³⁸FOREIGN INVESTMENT

Civil strife and the lack of a central government have discouraged foreign investment. Although the UN and associated foreign governments spent \$4 billion dollars to restore order to the country, no productive assets remained after their departure in 1995. The only economic spin-off appears to have been contracts issued to local companies to dispose of military debris and trash. Foreign investment in the late 1990s centered around the communications structure in mobile phone technology and energy creation, but continuation of political conflicts well into 2002 drove away investment. For the period 1997 to 2001, annual foreign direct investment (FDI) ranged from \$1.1 million in 1997 to a negative divestment of -\$800,000 in 1999. Across the five years, net FDI flows were barely positive, at \$400,000. However the ongoing chaos and periodic violence in Somalia continue to be a major obstacle to FDI inflows. For example, in 2002, FDI inflows turned negative, offsetting the small momentum registered from the gains of 2000.

³⁹ECONOMIC DEVELOPMENT

Successive Somali governments have sought to stimulate production in all sectors of agriculture, commerce, and industry. However, drought, inflation, civil strife, and the rise of oil prices have severely hampered these programs. Government priorities prior to the civil war included the expansion of the fishing fleet, food self-sufficiency based on the development of the Baardheere dam

project, livestock breeding, and meat export programs, and transport and telecommunication improvements.

Clan warfare has left Somalia without a central government since 1991. Economic development at the beginning of the new millennium was expected to be devoted in large part to the rebuilding of the Somali civil administration. Despite a continuing lack of infrastructure in the early 2000s, domestic trade was thriving and the clan system had sufficiently organized the economic system to support the population. The ongoing civil disturbances and clan rivalries have interfered with any broad-based economic development and international aid arrangements. In 2004 and 2005 Somalia's overdue financial obligations to the IMF continued to grow. Experts agree that the return of peace and security to the whole country is essential for viable economic growth. According to the Economist Intelligence Unit, the recent influx of armaments in 2005 indicated that increased stability is unlikely, which will further delay any significant resumption of large-scale assistance from the international community.

⁴⁰SOCIAL DEVELOPMENT

Since 1989, internal fighting and widespread drought conditions have severely disrupted government and its ability to provide social services. Private humanitarian agencies tried to fill the need but fighting, extortion, and the activities of armed factions and looters chased many of them away. The UN has also tried to help, but it too finds operations difficult. Somalia in effect has no national government, and current data for social services is unavailable.

Although the constitution prohibits discrimination based on sex or ethnicity, societal discrimination and violence against women and children are prevalent. Women play a subordinate role in Somalia's culture and politics. Polygyny is practiced and female genital mutilation is nearly universal. The punishment for murdering a women is half as severe as that for killing a man. Rape is a common occurrence.

Serious human rights violations included suppression of civil and political rights, disappearances, arbitrary detention, and harsh prison conditions. As of 2004, many civilians were still being killed in factional fighting.

⁴¹HEALTH

In 1972, all health facilities and the services of all private medical personnel were placed under state control. Government policy was eventually to provide free medical treatment for all. One of the self-help projects instituted by the SRC was the construction of local clinics. As of 2004, it was estimated that there were fewer than 5 physicians per 100,000 people, and only 19 nurses, and fewer than one dentist or pharmacist per 100,000 population.

Somalia has a high incidence of tuberculosis, schistosomiasis, and pulmonary disturbances. Malaria and intestinal parasites are endemic. Serious dietary deficiencies are found, particularly in the north. Only 31% of the population had access to pure drinking water, which is rarely available outside the larger cities. Water outside these centers needs to be filtered, boiled, or chemically treated. Somalis, however, take few of these precautions. A very low 17% of the population had adequate sanitation, and only 27% had access to health care services.

As of 2002, the crude birth rate and overall mortality rate were estimated at, respectively, 46.8 and 18 per 1,000 people. Only 1%

of married women (ages 15 to 49) have used contraception. Average life expectancy in 2005 was only 48.09 years and the infant mortality rate was 116.70 per 1,000 live births. The maternal mortality rate was a very high 1,100 per 100,000 live births in 1991.

Immunization rates for children up to one year old were: tuberculosis, 31%; diphtheria, pertussis, and tetanus, 18%; polio, 18%; and measles, 30%. The rates for DPT and measles were, respectively, 18% and 26%. The HIV/AIDS prevalence was 1.00 per 100 adults in 2003. As of 2004, there were approximately 43,000 people living with HIV/AIDS in the country.

⁴²HOUSING

According to the latest available information for 1980–88, the total number of housing units was 710,000 with 6.8 people per dwelling. However, year's of civil war and the 2004 tsunami took a toll on the nation's housing stock. The war caused internal migration and displacement to the extent that some areas are highly overpopulated while other neighborhoods have been abandoned. In 2005, it was estimated that about 85% of the total population was living in slums or partially destroyed housing. About 40 villages were damaged or destroyed by the tsunami of December 2004, which was generated by a massive earthquake in the Indian Ocean.

Development schemes aided by UN and foreign assistance programs have helped alleviate some housing shortages. Town planning and housing are under the jurisdiction of municipalities, and assistance is given by the central government only when it has approved a project submitted by the municipality. The typical Somali house is either a cylindrical hut with a conical thatched roof or a rectangular hut with an angular roof of thatch or metal.

⁴³EDUCATION

Private schools were closed or nationalized in 1972 and all education was put under the jurisdiction of the central government. In 1975 primary education was made compulsory. A minimum of eight years of schooling at the primary level is mandatory; however, many prospective students, particularly among the nomadic population, cannot be accommodated. Secondary education lasts for four years.

Primary school enrollment in 1995 was estimated at less than 10% of age-eligible students. The same year, secondary school enrollment was at less than 6% of age-eligible students.

Mogadishu University is the primary source for higher education. All institutions at the higher level had 817 teachers and 15, 672 students in 1986. The adult literacy rate for 2001 was estimated at about 37.8%, with 49.7% for men and 25.8% for women.

⁴⁴LIBRARIES AND MUSEUMS

The National Museum of Somalia in Mogadishu (3,000 volumes) maintains a highly specialized library dealing primarily with African and Somali culture, government, and history. The National Library, under the supervision of the of the Ministry of Higher Education and Culture, has 9,000 volumes, and the Somali Institute of Public Administration also has a book collection; both are in Mogadishu. The Amoud University Library has about 65,000 volumes. The National Museum in Mogadishu is a restored residence of the viceroy of the sultan of Zanzibar. Besides its comprehensive

collection of Somali ethnographic material, the museum has local art objects, fossils, and old coins.

⁴⁵MEDIA

In 2003, there were an estimated ten mainline telephones for every 1,000 people. The same year, there were approximately three mobile phones in use for every 1,000 people.

The transitional government operates Radio Mogadishu. There are several privately owned radio and television stations, many of which are local or regional in range. Most of the country can receive transmissions from British Broadcasting. In 2001, there were three main television stations, two in Mogadishu and one if Hargeisa. In 2003, there were 60 radios and 14 television sets for every 1,000 people. The same year, about nine of every 1,000 people had access to the Internet. There were four Internet hosts in 2004.

In 2004, there were two daily newspapers, one government and one independent. There was also an English language weekly newspaper. And several other small weekly papers. Freedom of speech and the press are severely limited, according to reports. Factional infighting creates an atmosphere of mistrust, and media representatives such as comedians, actors, and journalists have been arrested, detained, or otherwise harassed. Most news comes from foreign broadcasts.

⁴⁶ORGANIZATIONS

Private organizations that existed in the 1960s have largely been replaced by government-sponsored groups. Among party-controlled groups are the Union of Somali Cooperatives Movement, the Somali Women's Democratic Organization, and the Somali Revolutionary Youth Organization.

There are active sports associations promoting amateur competitions among athletes of all ages in pastimes such as squash, tennis, badminton, dance sport, and weightlifting; some of these, such as the Somalia Football Federation, are affiliated with international organizations as well.

Volunteer service organizations, such as the Lions Clubs International, are also present. There is a national chapter of the Red Crescent Society.

⁴⁷TOURISM, TRAVEL, AND RECREATION

Somalia's modest tourist industry has declined since the civil war began in 1991. Every person entering Somalia is required to have a valid passport and a proper visa. An official certificate showing immunization against yellow fever is necessary if traveling from an infected area.

Before the war, Somalia offered lovely beaches, excellent diving, and numerous species of East African wildlife.

⁴⁸FAMOUS SOMALIS

The most important historical figure in Somali history is Muhammad 'Abdallah bin Hasan (known popularly in English literature as the "Mad Mullah"). He was born about 1860 and during his youth devoted himself to religious studies. In August 1899, with his followers of the Salihiyyah confraternity, he declared a holy war against the British, Italians, and Ethiopians. His resistance to the British lasted until his death in November 1920. Muhammad, also known as one of Somalia's greatest poets, was the first to call

for Somali unity. Other important historical figures include Sharif Abu Bakr bin 'Abdallah al-'Aydarus (d.1503), who founded the Qadiriyyah confraternity in the Somali region; Sheikh 'Ali Maye Durogba of Marka (d.1917), who founded the Ahmadiyyah sect in Somalia; and Sheikh Muhammad Guled (d.1918), who started the Salihiyyah sect in Somalia.

'Abdullahi 'Issa Mohamed (b.1921) was prime minister during the Italian trusteeship administration (1956-60) and was Somalia's first foreign minister. Aden 'Abdullah Osman Daar (b.1908) is regarded as the Somali most responsible for bringing about the transition of the Somali territory from dependence to independence; he was the nation's first president. Abdirashid 'Ali Shermarke (1919-69) was Somalia's first prime minister after independence and the nation's second president. He was assassinated on 15 October 1969 by a member of his bodyguard. Maj. Gen. Jalle Mohamed Siad Barre (1921-95) was the leader of the bloodless coup that took over the government six days later and established the SRC. He subsequently became president of the Somali Democratic Republic. Mohamed 'Ali Samatar (b.1931), first vice-president and minister of defense, became prime minister in 1986. Mohammed Farah Aidid (1934-96) was the clan leader that gained control over much of Somalia during the civil war. His son, Hussein Aidid (b.1962), a former US marine, took over after his death. Abdigasim Salad Hassan (b.1941) was recognized as president in exile in Djibouti in 2000, serving until 2004. In October of that year, Abdullahi Yusuf Ahmed (b.1934) was named the transitional president of Somalia. Osman Hasan Ali (b.1950) became famous as the wealthy financier of clan militias during the civil war.

⁴⁹DEPENDENCIES

Somalia has no territories or colonies.

⁵⁰BIBLIOGRAPHY

Abdullahi, Mohamed Diriye. *Culture and Customs of Somalia*. Westport, Conn.: Greenwood Press, 2001.

Besteman, Catherine and Lee V. Cassanelli, eds. *The Struggle for Land in Southern Somalia: The War Behind the War.* Boulder, Colo.: Westview Press, 1996.

Clarke, Walter S. and Jeffrey Ira Herbst, eds. *Learning from Somalia: The Lessons of Armed Humanitarian Intervention*. Boulder, Colo.: Westview, 1997.

Mohamoud, Abdullah A. State Collapse and Post-Conflict Development in Africa: The Case of Somalia (1960–2001). West Lafayette, Ind.: Purdue University Press, 2006.

Mubarak, Jamil Abdalla. From Bad Policy to Chaos in Somalia: How an Economy Fell Apart. Westport, Conn.: Praeger, 1996.

Mukhtar, Mohamed Haji. *Historical Dictionary of Somalia*. Lanham, Md.: Scarecrow, 2003.

Nnoromele, Salome. Somalia. San Diego, Calif.: Lucent, 2000.

Woodward, Peter. *The Horn of Africa: Politics and International Relations.* New York: I.B. Tauris, 2003.

Zeilig, Leo and David Seddon. *A Political and Economic Dictionary of Africa*. Philadelphia: Routledge/Taylor and Francis, 2005.





SOUTH AFRICA

Republic of South Africa Republiek van Suid-Afrika

CAPITAL: Pretoria (administrative); Cape Town (legislative); Bloemfontein (judicial)

FLAG: The national flag, adopted in 1994, consists of a blue-black triangle placed vertical to the hoist and bordered in gold-yellow. Bands of red, white, green, white, and blue appear horizontally.

ANTHEM: Two anthems are currently in use: the official anthem, *Die Stem van Suid-Afrika (The Call of South Africa)*, and *Nkosi Sikelel' Afrika (God Bless Africa)*, a hymn adopted by most liberation groups.

MONETARY UNIT: The South African rand (R) is a paper currency of 100 cents. It is used throughout the South African monetary area. There are coins of 1, 2, 5, 10, 20, and 50 cents and 1 rand, and notes of 2, 5, 10, 20, and 50 rand. R1 = 0.16155 (or R1 = 0.16155) as of 2005.

WEIGHTS AND MEASURES: The metric system is in use.

HOLIDAYS: New Year's Day, 1 January; Republic Day, 31 May; Kruger Day, 10 October; Day of the Vow, 16 December; Christmas, 25 December; Goodwill Day, 26 December. Movable religious holidays include Good Friday and Ascension; Family Day is a movable secular holiday.

TIME: 2 PM = noon GMT.

¹LOCATION, SIZE, AND EXTENT

The area of South Africa is 1,219,912 sq km (471,011 sq mi). Comparatively, the area occupied by South Africa is slightly less than twice the size of the state of Texas. Considered as a whole, South Africa extends 1,821 km (1,132 mi) NE–sw and 1,066 km (662 mi) SE–NW. It is bounded on the N by Botswana and Zimbabwe (formerly Rhodesia), on the NE by Mozambique and Swaziland, on the E by the Indian Ocean, on the s by the confluence of the Indian and Atlantic oceans, on the w by the Atlantic Ocean, and on the NW by Namibia. South Africa also controls two small islands, Prince Edward and Marion, which lie some 1,920 km (1,200 mi) southeast of Cape Town. South Africa's capital city, Pretoria, is located in the northeastern part of the country.

²TOPOGRAPHY

South Africa has a mean altitude of about 1,200 m (3,900 ft), and at least 40% of the surface is at a higher elevation. Parts of Johannesburg are more than 1,800 m (6,000 ft) above sea level. There are three major zones: the marginal regions, which range in width from 80 to 240 km (50–150 mi) in the east to 60–80 km (35–50 mi) in the west, and including the eastern plateau slopes, Cape folded belt, and western plateau slopes; a vast saucer-shaped interior plateau, separated from the marginal zone by the Great Escarpment; and the Kalahari Basin, only the southern part of which projects into north-central South Africa. The land rises steadily from west to east to the Drakensberg Mountains (part of the Great Escarpment), the tallest of which is Mt. Injasuti (3,408 m/11,181 ft), on the border with Lesotho.

The coastal belt of the west and south ranges between 150 and 180 m (500 and 600 ft) above sea level and is very fertile, producing citrus fruits and grapes, particularly in the western Cape.

North of the coastal belt stretch the Little and the Great Karoo highlands, which are bounded by mountains, are semiarid to arid, and merge into sandy wastes that ultimately join the arid Kalahari. The high grass prairie, or veld, of the Orange Free State and the Transvaal is famous for its deposits of gold and silver; other minerals are found in the Transvaal's bush veld. From the Drakensberg, the land falls toward the Indian Ocean in the rolling hills and valleys of Natal, which are covered with rich vegetation and, near the coast, subtropical plants, including sugarcane.

The two most important rivers draining the interior plateau are the Orange (with its tributary the Vaal), which flows into the Atlantic Ocean, and the Limpopo, which empties into the Indian Ocean through Mozambique. Of the fast-flowing rivers with steeply graded courses that produce spectacular waterfalls, the largest is the Tugela, which rises in the Mont-aux-Sources and flows swiftly to the Indian Ocean.

³CLIMATE

South Africa lies almost wholly within the southern temperate zone, and its climate is more equable than that of corresponding northern latitudes because of its surrounding waters. Temperature differentials between east and west coasts stem from the influences, respectively, of the warm Mozambique (Agulhas) Current and the cold Benguela Current. The average daily minimum temperature at Durban, on the east coast, ranges from 11°C (52°F) in July to 21°C (70°F) in February; on the west coast, at Port Nolloth, the range is from 7°C (45°F) to 12°C (54°F) during the corresponding months. Temperatures are cooler in the highlands: at Johannesburg, the average daily minimum is 4°C (39°F) in June and July and 14°C (57°F) in January. On the high yeld there are sharp differ-

ences of temperature between day and night, but there is less daily fluctuation nearer the coast.

Rainfall is unpredictable in large parts of the country, and prolonged droughts are a serious restriction on farming in such areas. While the mean annual rainfall is 46 cm (18 in), 21% of the country receives less than 20 cm (8 in) and 31% gets more than 60 cm (24 in). Much of South Africa gets its rain in the summer months, but the western coastal belt is a winter rain area. Along the Cape south coast, rain falls during both seasons.

⁴FLORA AND FAUNA

The variety of South Africa's climate and altitude accounts for its diversified flora and fauna. Major vegetation zones include the forest and palm belt of the east, south, and southwest coasts; the temperate grasslands (veld) of the eastern portion of the interior plateau; the desert and semidesert (Karoo) vegetation of the western interior; and the bushveld (savanna) of the Kalahari and the northeast. Of the 200 natural orders of plants in the world, over 140 are represented and South Africa has over 25,000 species of flora, including a floral kingdom found nowhere else. There are 200 species of euphorbia, about 350 different kinds of heath in the Cape Province alone, and more than 500 species of grass. Wild flowers (including the protea, South Africa's national flower) grow in great profusion throughout the Cape region.

Aardvark, jackal, lion, elephant, wild buffalo, hippopotamus, and various kinds of antelope are still found in some parts of the country. In the great game parks, animals may be seen living in natural surroundings. So extensive is the variety both of smaller mammals and of plants that they have not yet all been identified. The number of different kinds of birds is estimated at well over 300; that of snakes, 200. The number of species of insects is estimated at 40,000, and there are about 1,000 kinds of fish.

⁵ENVIRONMENT

Recent industrialization and urbanization have taken their toll on the South African environment, as have such agricultural practices as veld fires, overgrazing of livestock, and intensive use of pesticides. Soil erosion and desertification are two more significant environmental issues in South Africa. Three hundred to four hundred million tons of soil per year are lost. The country's limited water resources have been impaired by mineralization, eutrophication, and acidic mine drainage. South Africa has 45 cu km of renewable water resources, with 72% of annual withdrawals used for farming and 11% for industrial activity. The country's cities produce about 4.2 million tons of solid waste per year. Air pollution in urban areas stems primarily from coal burning and motor vehicle exhausts. The government has taken steps to address these issues: Johannesburg was the site of the 2002 World Summit on Sustainable Development, and South Africa is seen as a leader of the developing world on issues such as climate change, conservation, and biodiversity.

The principal environmental bodies are the Department of Water Affairs, the Department of Environmental Affairs, and the Department of National Health and Population Activities. Pursuant to a government "white paper" about environmental conservation policy, approved in 1980, a comprehensive environmental protection bill was given parliamentary approval in 1982. It included development of a comprehensive technology for treating sewage

and industrial effluents, surveys of threatened natural habitats, research on marine pollution, monitoring of atmospheric pollutants, and a program of environmental education in the public schools.

According to a 2006 report issued by the International Union for Conservation of Nature and Natural Resources (IUCN), the number of threatened species included 29 types of mammals, 36 species of birds, 20 types of reptiles, 21 species of amphibians, 49 species of fish, 18 types of mollusks, 109 species of other invertebrates, and 75 species of plants. Threatened species in South Africa include the riverine rabbit, Cape Mountain zebra, Treur River barb, and several species of butterfly. Twelve species have become extinct, including the cape warthog, bluebuck, Burchell's zebra, and quagga.

About 5.5% of the total land area is protected and there are numerous nature and game reserves and national parks. Some 120 rare Addo elephants are protected in Addo Elephant National Park, 56 km (35 mi) north of Port Elizabeth; Bontebok National Park (near Swellendam, Cape Province) is a habitat for the last surviving herd of bontebok antelope; Mountain Zebra National Park (near Cradock, in Cape Province) is a refuge for several hundred rare mountain zebras and springbok; and Kruger National Park, in northeastern Transvaal, has almost every species of South African wildlife in its natural habitat.

⁶POPULATION

The population of South Africa in 2005 was estimated by the United Nations (UN) at 46,923,000, which placed it at number 27 in population among the 193 nations of the world. In 2005, approximately 4% of the population was over 65 years of age, with another 33% of the population under 15 years of age. There were 96 males for every 100 females in the country. According to the UN, the annual population rate of change for 2005–2010 was expected to be 0.7%. The projected population for the year 2025 was 47,779,000. The overall population density was 39 per sq km (100 per sq mi); however, more than a third of the people live on only 4% of the land area.

The UN estimated that 53% of the population lived in urban areas in 2005, and that urban areas were growing at an annual rate of 0.65%. The administrative capital, Pretoria had a population of 1,209,000 in that year. Johannesburg, the largest city and the commercial and industrial center of the country, had a metropolitan population of 3,228,000; Cape Town, the legislative capital, had a population of 3,103,000. Other major cities include East Rand, 3,043,000; Durban, 2,643,000; West Rand, 1,297,000; Sasolburg, 1,259,000; and Port Elizabeth, 998,000; Bloemfontein, the judicial capital, approximately 300,000.

The prevalence of HIV/AIDS has had a significant impact on the population of South Africa. The UN estimated that 21.3% of adults between the ages of 15–49 were living with HIV/AIDS in 2001. The AIDS epidemic causes higher death and infant mortality rates, and lowers life expectancy.

⁷MIGRATION

Preference was given in the past to immigrants from those countries from which South Africa's present white population is derived. Between 1963 and 1984, the number of immigrants averaged about 37,000 annually, and the number of emigrants about 12,000. Between 1980–84, some 72,528 Zimbabwe residents em-



LOCATION: 16°28′ to 32°54′ E; 22°8′ to 34°50′ s. BOUNDARY LENGTHS: Botswana, 1,778 kilometers (1,105 miles); Zimbabwe, 225 kilometers (140 miles); Mozambique, 491 kilometers (305 miles); Swaziland, 449 kilometers (279 miles); total coastline, 2,954 kilometers (1,836 miles); Namibia, 1,078 kilometers (670 miles); Lesotho, 909 kilometers (565 miles). TERRITORIAL SEA LIMIT: 12 miles.

igrated to South Africa. After 1984, immigration fell, and, perhaps as a consequence, the white population actually declined between 1980–91. Of the 63,495 immigrants between 1986–91, 16,815 came from other African countries, 16,056 from the United Kingdom, 16,512 from other European countries, and 14,112 from other parts of the world. Emigration came to 46,541 during these years.

In 1986, it was estimated that between 1.5 million and 2 million black Africans migrate temporarily to South Africa each year to fulfill work contracts, although only about 500,000 foreign male Africans are living and working in the country at any given time. South Africa was providing informal sanctuary to perhaps

200,000 refugees from Mozambique in 1992, most of whom repatriated by 1996.

Since 1999, one of South Africa's main challenges has been the increasing cross-border migration. In addition to the large number of undocumented migrants that enter the country, as of 1999, the country was hosting some 55,000 asylum seekers, only 8,500 of whom had been recognized as refugees. Also in 1999, xenophobia was on the rise, with 30 refugees and asylum seekers having been killed in attacks on foreigners since 1995. The number of migrants living in South Africa in 2000 was 1,303,000, including refugees. In 2004 there were 27,683 refugees and 115,224 asylum seekers. Over 7,000 refugees were from Somalia, 5,000 were from

Angola, and the remainder from the DROC. Asylum seekers were from Zimbabwe, the DROC, Somalia, Nigeria, and Pakistan.

In 2005, the net migration rate was an estimated -0.21 migrants per 1,000 population. The government views the migration levels as satisfactory.

⁸ETHNIC GROUPS

Legal separation of the racial communities was a cornerstone of government policy through most of the 20th century. This racial policy, often called apartheid but referred to in South African government circles as "separate development," created and maintained one of the most rigidly segregated societies in the world. During the 1970s and 1980s, enforcement of separatist policies eased, but the division of the population into four racial communities, Africans (blacks), whites, coloreds, and Asians, remained. The rules of apartheid were formally abolished in 1991, but most citizens still describe themselves as one of the four traditional categories.

At the 2001 census, about 79% of the population were black Africans. This black population includes a large number of peoples, including the Zulu, Xhosa, Northern Sotho, Southern Sotho, Tswana, Shangana-Tsongo, and Swazi. Whites account for about 9.6% of the total population. About 60% of the whites are descendants of Dutch, French Huguenot, and German settlers, and about 40% are of British descent; South Africans of European, especially Dutch, descent are called Afrikaners. The Cape Coloureds, accounting for about 8.6% of the total population, are a long-established racial amalgam of white, Hottentot, and other African, Indian, and Malay lineage. Asians make up about 2.5% of the population; they include descendants of Indian, East Indian, and Chinese indentured laborers who were not repatriated after their brief period of service as miners. There are a few thousand Khoikhoi within the country, an indigenous nomadic people who are primarily sheep and cattle herders.

9LANGUAGES

The interim constitution adopted in 1993 recognized 11 languages as official at the national level: Afrikaans, English, Ndebele, Sepedi, Sesotho, Swazi, Tsonga, Tswana, Venda, Xhosa, and Zulu. All were still recognized officially in 2005. The African languages spoken in South Africa are of the Niger-Congo family. In general, English is more commonly spoken in the cities, and Afrikaans in the rural areas.

Afrikaans is a variant of the Dutch spoken by the 17th-century colonists, and it includes lexical items, phrases, and syntactic structures from Malay, Portuguese, the Bantu group, Hottentot, and other African languages, as well as from English, French, and German. Afrikaans has borrowed from English words such as *gelling* (gallon), *jaart* (yard), *sjieling* (shilling), and *trippens* (three pence), while English has taken over *kraal*, *veld*, and other Afrikaans words. More than 70% of South African whites are bilingual. Afrikaans is the primary language of about 13.3% and English of 8.2%. The most widely spoken primary language is Zulu, spoken by about 23.8% of the population. Xhosa follows with about 17.6% of the population as primary speakers. Sepedi is spoken by 9.4% of the population, Setswana by 8.2%, Sesotho by 7.9%, and Tsonga by 4.4%. The remaining 7.2% included speakers of German, Portuguese, and other languages.

¹⁰ RELIGIONS

According to a 2001 census, approximately 80% of the population claimed to be Christian, with the largest group of Christian churches linked to the African Independent Churches. These include the Zion Christian Church (accounting for about 11% of the population) and the Apostolic Church (about 10% of the population), as well as some Pentecostal offshoots which were founded as breakaways from various missionary churches, or the socalled Ethiopian churches. The Dutch Reformed churches make up about 6.7% of the population and include the Nederduits Gereformeerde, Nederduitsch Hervormde, and the Gereformeerde Churches. The next-largest denomination was the Roman Catholic Church at 7.1% of the population, followed by the Methodists at 6.8%, Anglicans at 3.8%, Lutherans at 2.5%, Presbyterians at 1.9%, Baptists at 1.5%, and Congregationalists at 1.1%. There are a number of Pentecostal and charismatic churches as well as congregations of Greek Orthodox and Seventh-Day Adventists. About 87% of all whites are Christian, as are about 80% of all Blacks and 87% of all Coloureds.

About 1.2% of the population are Hindu and another 1.5% are Muslim, with most adherents being of Indian descent. There are very small numbers of Jews, Buddhists, Confucians, and Rastafarians. About 15% of the population claim no formal religious affiliation, but many of these individuals practice traditional indigenous customs, including the veneration of deceased ancestors and the use of herbs, therapeutic techniques, and even black magic to manipulate the powers of the spirits. There are some who combine traditional practices with Christianity.

Though there is no state religion, Christian holidays are officially observed. Relations between most religious groups is amicable. The South African Council of Churches is an interfaith and interracial groups that promotes mutual understanding among religions and maintains good relations with the government.

¹¹TRANSPORTATION

South Africa's transportation network is among the most modern and extensive on the continent. In 2002, there were an estimated 275,971 km (171,654 mi) of national and provincial roads, of which 57,568 km (35,807 mi) were paved, including 2,032 km (1,264 mi) of expressways. There were 4,154,593 automobiles and 2,079,860 commercial vehicles in 2003.

The South African Transport Service, a government department under the minister of transport affairs, operates the railways, principal harbors, South African Airways, and some road transportation services. In 2004, South Africa's railroad network totaled 20,872 km (12,982 mi), all of it narrow gauge. Of that total, 10,436 km (6,491 mi) were electrified.

In 2005, the South African merchant fleet consisted of two ships of 1,000 GRT or more, with a total volume of 31,505 GRT. South Africa's seven ports, owned and operated by the government, include the deepwater ports of Durban, Port Elizabeth, and Table Bay (at Cape Town); other ports with good facilities are Richards Bay, Saldanha Bay, East London, and Mosselbaai (or Mossel Bay).

Airports in 2004 totaled an estimated 728, of which 146 had paved runways as of 2005. The government-owned South African Airways operates both international and domestic flights. Jan Smuts Airport, near Johannesburg, is the major international air-

port; other international airports are located at Cape Town and Durban. In 2003, about 9.481 million passengers were carried on domestic and international flights.

¹²HISTORY

Fossil skulls suggest that South Africa may have been one of the earliest scenes of human evolution. Little is known of the original settlers, but when Europeans first arrived, there were two distinct groups of peoples—the Bushmen, primitive nomadic hunters of the western desert upland country, and the Hottentots, a pastoral people who occupied the southern and eastern coastal areas. Before AD 100, Bantu-speaking peoples entered the Transvaal from the north, settling territories in the north and east.

In 1488, the Portuguese sailor Bartholomeu Dias discovered the Cape of Good Hope, and on Christmas Day of 1497, Vasco da Gama discovered Natal. The first European settlement at the Cape was made in 1652 under Jan van Riebeeck on behalf of the Dutch East India Co., which needed a refreshment station on the route to the East. Because there was a shortage of farm labor, the Dutch imported slaves from West Africa, Madagascar, and the East Indies, and because of the scarcity of European women, mixed marriages took place, eventually producing the Cape Coloured people. Huguenot settlers joined the small Dutch settlement in 1688. Continued demands for meat and relatively poor agricultural production encouraged the development of cattle farming, which in turn led to the need for more grazing land. Settlements were established on the coastal plain, along the valleys, and on the Great Karoo. The European population multiplied, but the Bushmen and Hottentots declined in numbers. The first contacts with Bantu-speaking Africans were made along the Great Fish River, which, in 1778, the Cape authorities proclaimed the boundary between the colonists and the Africans. The first serious clash came in 1779, when invading Xhosa tribesmen were driven back across the river border. Three more frontier wars were fought by 1812.

In 1795, Britain occupied the Cape, and in 1814, the area was ceded to the United Kingdom by the Treaty of Vienna. The free Coloured inhabitants of the Cape were given the same legal and political status as whites, and in 1834, slavery was abolished. Because of severe droughts and in reaction to British policy and administration, about 6,000 Boers (Dutch farmers) undertook the Great Trek in 1834-36, migrating northward into the present Orange Free State and the Transvaal. Some crossed the Drakensberg Mountains into Natal. The British annexed Natal in 1843 and extended their rule over Kaffraria in 1847, Griqualand West in 1871, and Zululand and Tongaland in 1887. The Transvaal was annexed in 1877 but returned to independence after a revolt in 1880-81, culminating in a British defeat by the Boers at Majuba Hill. In 1881, Swaziland also was declared independent. After a war between the Boers and Basutos, the British proclaimed Basutoland (now Lesotho) a British territory, and in 1884, it became a British protectorate. The British granted local self-government to the Cape in 1872 and to Natal in 1897.

Meanwhile, the spread of European settlements into areas occupied by Africans led to the setting aside of large native reserves and to the development of separate white and black communities. In 1860, indentured Indians were brought into Natal to work on the sugarcane plantations; by 1911, when India halted the emigration because of what it called "poor working conditions," more

than 150,000 Indians had come to South Africa as contract laborers. It was in South Africa, while pursuing the Indians' claims of injustice, that Mohandas (Mahatma) Gandhi, then a young lawyer, developed his philosophy of nonviolent resistance.

The discovery around 1870 of diamonds along the Orange and Vaal rivers and in the Kimberley district led to an influx of foreigners and brought prosperity to the Cape and the Orange Free State. Railways were built and trade increased. The discovery of gold on the Witwatersrand in 1886 brought in thousands of additional newcomers and made Transvaal potentially the wealthiest state. Tension between the Boers and outsiders attracted to Transvaal was accentuated by an unsuccessful attempt to capture Johannesburg by Dr. Leander Starr Jameson (Jameson Raid) in 1895-96 and culminated in the South African (or Boer) War in 1899-1902. After a desperate struggle against the larger British forces, the Boer republics of Transvaal and the Orange Free State gave up their independence by the Treaty of Vereeniging on 31 May 1902 but shortly thereafter were granted self-government by the British. In a convention during 1908-9, the leaders of the Afrikaners (as the Boers were now called), together with those from the Cape and Natal, drafted a constitution for a united South Africa that passed the British Parliament as the South Africa Act in 1909 and became effective on 31 May 1910. The constitution provided for a union of the four territories or provinces, to be known as the Union of South Africa. In 1913, the Union Parliament passed the Bantu Land Act, setting aside 8.9 million hectares (22 million acres) of land as black areas; an additional 6.3 million hectares (15.6 million acres) were added to the black homelands by another parliamentary act in 1936.

The Union of South Africa fought with the Allies in World War I, signed the Treaty of Versailles, and became a member of the League of Nations. In 1920, the League gave South Africa a mandate over the former German colony of South West Africa (now generally called Namibia), which lasted until 1946, when South Africa refused to recognize UN authority over the area and regarded it as an integral part of the country. In 1926, a British declaration granted South Africa national autonomy and equal legal status with the United Kingdom. Mining and industrialization advanced in the period between the two wars. More intensive exploitation of the wealth of the country led to better living standards. South Africa sent troops to fight the Nazis in World War II, although many Afrikaners favored neutrality. In 1948, the National Party (NP) took power, influencing the general character of life in South Africa and, in particular, enforcing its policies of apartheid, or racial separation (officially called "separate development" after 1960) of whites and nonwhites.

South Africa's white electorate approved a republican form of government in a 1960 referendum, and South Africa became a republic on 31 May 1961. The republican constitution did not deviate substantially from the former one, the only major change being the substitution of a president for the monarch as the head of state. As a result of objections from nonwhite members of the Commonwealth of Nations to South Africa's presence, South Africa withdrew its application for continued Commonwealth membership in 1961.

The immediate period surrounding the creation of the republic was one of mounting pressures applied to the government because of its apartheid policies. In 1960, black unrest swelled to the point

where a state of emergency was declared. On 21 March 1960, a black demonstration was staged against the "pass laws," laws requiring blacks to carry "reference books," or internal passports, thus enabling the government to restrict their movement into urban areas. The demonstration resulted in the killing at Sharpeville of 69 black protesters by government troops and provided the touchstone for local black protests and for widespread expressions of outrage in international forums. During 1963–64, the government acted to stiffen its control over blacks living in white areas. After 1 May 1963, the General Law Amendment Act allowed the government to hold people for consecutive 90-day periods without trial (the length was decreased to 15 days in 1966). In 1965, the Suppression of Communism Amendment Bill renewed the government's authority to detain for security reasons persons who had completed prison sentences.

As the Portuguese colonial empire disbanded and blacks came to the fore in Mozambique and Angola during the mid-1970s, South African troops joined the Angolan civil conflict, in an unsuccessful attempt to prevent a Soviet-backed faction from coming to power, but then withdrew from Angola in March 1976. South Africa subsequently launched sporadic attacks on Angola (which supported insurgents seeking to end South African rule over Namibia) and Mozambique and aided insurgencies in the two former Portuguese territories; these operations (and other raids into Botswana, Lesotho, and Zimbabwe) were apparently in response to the aid and political support given by South Africa's neighbors to the African National Congress (ANC), a black nationalist group.

Beginning in June 1976, the worst domestic confrontation since Sharpeville took place in Soweto, on the outskirts of Johannesburg, where blacks violently protested the compulsory use of Afrikaans in schools; suppression of the riots by South African police left at least 174 blacks dead and 1,139 injured. The Afrikaans requirement was subsequently modified. During the late 1970s, new protest groups and leaders emerged among the young blacks. After one of these leaders, 30-year-old Steven Biko, died on 12 September 1977 while in police custody, there were renewed protests. As a result, on 4 November, the UN Security Council approved a mandatory arms embargo against South Africa—the first ever imposed on a member nation.

As of 1981, the government had designated four of the ten black homelands as "sovereign" states: Bophuthatswana, Ciskei, Transkei, and Venda. All members of the ethnic groups associated with these homelands automatically lost their South African citizenship; the government's stated intent to grant independence to the remaining six homelands meant that the vast majority of South Africa's blacks would eventually lose their South African citizenship. In an effort to conciliate nonwhites and international opinion, the government scrapped many aspects of apartheid in the mid-1980s, including the "pass laws" and the laws barring interracial sexual relations and marriage. A new constitution established legislative houses for Coloureds and Indians in 1984, although only 31% and 20% of the respective eligible voters went to the polls.

These measures failed to meet black aspirations, however, and as political violence mounted, in July 1985, the government imposed a state of emergency in 36 magisterial districts, embracing nearly all of the urban black population, which lasted over seven months. During this time, 7,996 persons were detained and 757

people died in political violence, by government count. A new, nationwide state of emergency was imposed in June 1986, with police and the military exercising extraordinary powers of arrest and detention. At least 4,000 and possibly as many as 10,000 were detained in 1986, including over 1,400 aged 18 or under.

In 1984, South Africa and Mozambique signed an agreement by which each country pledged not to aid the antigovernment forces in the other country; also in 1984, South Africa signed an agreement under which it withdrew forces that it had sent into southern Angola in an effort to forestall aid to guerrillas in Namibia. However, the government continued to hold its neighbors responsible for ANC violence, and South African raids into Botswana, Zambia, and Zimbabwe were conducted during 1985–86. In 1987, the government announced that it was withdrawing troops that it had sent into Angola to aid the rebels fighting against the Angolan government, which was supported by Cuban and Soviet troops.

In July 1987, the government cracked down on the United Democratic Front (UDF), an umbrella organization of over 600 civic, sports, church, trade union, women's, professional, youth and student bodies opposed to apartheid. Some 22 of its leaders were charged with treason and many more were forced to go underground. The government banned 17 antiapartheid organizations, including the UDF and the largest trade union, on 24 February 1988. Repression increased throughout 1987 and 1988, as did protest against state policies. Alternative newspapers, New Nation and Weekly Mail, were prohibited briefly from publishing. Various antiapartheid leaders were assassinated by secret hit squads identified with the police and military intelligence. Others were detained and otherwise restricted; still others were served with banning orders. In retaliation, protest strikes and demonstrations mounted, as did organization efforts among antiapartheid activists.

In 1989, President P.W. Botha resigned as head of the NP after a "mild stroke" in January. He was replaced by F. W. de Klerk who, on 15 August, was also named acting state president. After the general election, held 6 September, de Klerk was elected to a five-year term as president.

De Klerk launched a series of reforms in September 1989 that led speedily to the release of ANC leader Nelson Mandela and others on 10 February 1990. The ANC and other resistance militants, including the Communist Party, were legalized. Mandela had been in prison 27 years and had become a revered symbol of resistance to apartheid.

At that point, the ANC began to organize within South Africa. Government began "talks about talks" with the ANC and in August 1990, the ANC suspended its armed struggle. Most leaders of the ANC returned from exile. Still, fighting continued, largely between ANC activists and supporters of the Zulu-dominated Inkatha Freedom Party, strongest in Natal province. More than 6,000 people were killed in political violence in 1990 and 1991, many victims of fighting provoked by a "third force" of operatives employed by hardliners within the Defense Force and the police.

In 1991, de Klerk introduced and parliament passed measures to repeal laws that had institutionalized apartheid policies—the Land Act (1913 and 1936), the Group Areas Act (1950), and the Population Registration Act (1950). A number of repressive security acts were repealed as well.

In July, the ANC convened its first full conference in South Africa in 30 years. They elected Mandela president and Cyril Ramaphosa the secretary general. The ailing Oliver Tambo moved from president to a new post, National Chairman.

Meanwhile, negotiations continued over constitutional changes and plans for nonracial elections and the transition to majority rule. Numerous parties engaged in a Convention for a Democratic South Africa (CODESA) starting in December 1991. On 14 September 1991, government, the ANC and Inkatha signed a pact to end factional fighting. Other groups signed on, but it hardly stemmed the high levels of violence. The militant right wing refused to cooperate with any negotiations and agreements. In order to strengthen his negotiating hand, de Klerk called a whitesonly referendum for 17 March 1992. Of the 85% turnout, 68.7% supported de Klerk's efforts to negotiate a settlement. By May, however, CODESA talks bogged down. The ANC mounted a series of mass protests against the stalemated CODESA talks. After 42 residents were horribly murdered at Boipatong Township by Zulu hostel dwellers allegedly assisted by police, the ANC withdrew from CODESA. On 7 September, 24 ANC supporters were killed by the Ciskei army troops as they marched in protest on the homeland's capital.

Later that month, negotiations began again between government and the ANC. A 26 September summit between Mandela and de Klerk produced a Record of Understanding that met several key ANC demands. But this angered KwaZulu Chief Mangosuthu G. Buthelezi, so he withdrew from the talks. In February 1993, government and the ANC reached agreement on plans for a transition to democracy. Multiparty negotiations followed in April. An interim parliament was to be elected for a five-year period after a general election in April 1994. All parties gaining over 5% of the vote would be represented in the new cabinet. The new parliament would also serve as a constituent assembly to iron out details of a new constitution. The broad guidelines were agreed upon by the government, the ANC, and other parties in late December 1993. A transitional Executive Council to oversee some aspects of government, including security, came into existence in December 1993. Inkatha, led by Buthelezi, and the right wing Conservative Party refused to participate. The Conservative Party and Inkatha boycotted the talks on multiparty government. But just a few days before the scheduled elections, Inkatha agreed to participate. White conservatives tried to hold out for an Afrikaner homeland, yet the white right was divided on whether to participate in preelection talks, in the election itself, or whether to take up arms as a last resort. There were inefficiencies and some claims of electoral fraud and intimidation, especially by the ANC against Inkatha in Natal province. The elections proceeded relatively peacefully and with great enthusiasm. They were pronounced "free and fair" by international observers and the independent Electoral Commission.

The results left the ANC as the major vote getter with 62.5%. The NP gained 20.4%; the Inkatha Freedom Party, 10.5%; the Freedom Front, 2.2%; the Democratic Party, 1.7%; and the Pan-Africanist Congress, 1.2%. ANC, thus, was awarded 252 of the 400 seats in parliament. It was the governing party in all but two of the nine regions. The IFP carried KwaZulu/Natal and the NP held the Western Cape. Mandela became president and the ANC's Thabo Mbeki and the NP's de Klerk, deputy presidents. Even Buthelezi was persuaded to take a ministerial post in the cabinet.

In May 1994, the Constitutional Assembly convened to lay the groundwork for the new constitution. All parties were included in the initial sessions, but Inkatha boycotted the Assembly's drafting of an interim constitution when its demand for international mediation on regional autonomy was not met. At the same time, violent clashes between Inkatha and ANC supporters flared anew in the Natal Province.

South Africa held local elections on 1 November 1995, although last-minute changes to the interim constitution allowed for seven provinces—including Kwa-Zulu Natal—to delay elections until 1996. The ANC also swept the provincial elections, with the NP winning the largest minority share of the vote.

Bishop Desmond Tutu convened a Truth and Reconciliation Commission in early 1996 to expose apartheid atrocities committed in the years of white rule. Although those who refused to cooperate with the commission could be subject to criminal penalties, the commission granted immunity and amnesty to those who admitted their roles in apartheid crimes. Testimony in a 1995 court case also linked death squads to the highest levels of government, including the prime minister's office.

In 1997, the Constitutional Court ratified the new constitution after rejecting a first submitted draft in 1996. The new constitution was inaugurated in February 1997. It granted a strong central government with some limited powers vested in the provinces. Inkatha, which boycotted the drafting sessions to the end, accepted the Constitutional Court's decree.

The NP withdrew from the government of national unity immediately after ratification of the constitution to take its place as the official opposition party. De Klerk, who would leave politics in August 1997, also resigned his post to head the opposition party.

By 1997, the exuberance of the new constitutional era and two years of economic expansion had given way to uncertainty in the months following ratifications. South Africa was struggling with the new political structure, a flagging economy, revolutions of the Truth and Reconciliation, and a crime wave seemingly out of control. The latter was deemed by citizens as the number one problem facing the new government. The murder rate had grown to ten times higher than the murder rate in the United States. Robbery, assault, and carjackings had left downtown Johannesburg in ruins, and vigilante groups were prevalent throughout the nation. The high crime rate had deterred foreign investment and affected the tourist industry as well.

Early in 1999, Nelson Mandela, president of South Africa since 1994, delivered his final "state of the nation" address. The vote in June 1999 passed without a single political killing and was quickly embraced by all political parties. Despite the increase in crime in the nation, the second parliamentary elections held in June 1999 were peaceful and generally fair. In the 3 June elections, the ruling African National Congress (ANC) won 266 of 400 parliamentary seats (63%), just one seat shy of the two-thirds majority required to change the constitution. Thabo Mbeki was sworn in as South Africa's second democratically elected president at a glittering inauguration ceremony, which saw Nelson Mandela step down after steering the country away from apartheid rule and oppression. However, the one-sided vote in favor of ANC was itself troubling. Critiques noted that the dominance of the ANC had the coloring of a de facto one party state.

The dominance of the ANC was clearly illustrated in the 14 April 2004 elections. The African National Congress (ANC) of President Thabo Mbeki, which had been in power since the end of the apartheid system in 1994, was reelected with an increased majority. The ANC obtained 69.7% of votes cast on the national ballot winning 279 seats, theoretically allowing them to change the constitution —though they pledged not to. Only about 56% of eligible voters took part in the election. The main opposition party, the Democratic Alliance, also obtained an increased percentage on the national ballot; 12.4% or 50 seats in the national assembly. The New National Party, a descendant of the ruling party of the apartheid era, lost most of their support, dropping from 6.9% in 1999 to 1.7%. In the 1994 elections it received 20.4% of the votes. Many of their supporters were unhappy with the party's alliance with the ANC. The Independent Democrats surprised many observers by obtaining more votes than the New National Party, becoming the fifth-largest party. The Inkatha Freedom Party which obtained 7.0% (28 seats) of the vote lost some support even in its stronghold province of Kwazulu-Natal. The United Democratic Movement also lost support winning only 2.3% of the vote. Several other smaller parties also contested in these elections. Overall the elections were deemed free and fair. The next presidential election was due April 2009 and the next parliamentary elections were due in 2009, as well.

The first four years of Mbeki in office were marked by an active foreign policy and controversy over his AIDS policy. Along with Botswana, South Africa sent peacekeeping forces to Lesotho in 1999 to quell rioting and civil unrest following the 1998 elections there. Subsequently, the government played host to the belligerents of Africa's "first world war" in the Great Lakes region, helping them reach power sharing and peace agreements in December 2002 and April 2003. In addition to sending peacekeeping troops to the DROC, South Africa also took the lead in providing peacekeepers for Burundi in early 2003 following peace negotiations by Nelson Mandela in that country. Mbeki has been one of four African heads of state to champion the New Partnership for Africa's Development (NEPAD), a continent-wide initiative that promises accountable governance in exchange for donor resources and technical assistance. South Africa hosted the World Summit on Sustainable Development in Johannesburg in August 2002.

However strong this record, it has been tarnished by Mbeki's feeble response to the flawed March 2002 elections in Zimbabwe, and by his de-linking of HIV—the virus that the world scientific community says causes AIDS—from the disease itself. His government's reluctance to introduce anti-retroviral therapy widely and affordably has damaged his credibility at home and abroad. Given HIV prevalence rates of 23% among adults 15–49 years old, Mbeki was roundly booed at the world AIDS summit in Durban in July 2000.

Although South Africa's economy is highly developed, the exclusionary nature of apartheid and distortions caused in part by the country's international isolation until the 1990s left major weaknesses. As of 2005 the economy was in a process of transition as the government seeks to address the inequities of apartheid, stimulate growth, and create jobs. South Africa is increasingly becoming integrated into the international system, and foreign investment has increased dramatically. Still, the economic dispari-

ties between population groups are expected to persist for many years, remaining an area of priority for the government.

¹³GOVERNMENT

The terms of a new constitution adopted in February 1997 were hammered out prior to the 27-29 April 1994 election. There is a 400-seat National Assembly chosen by proportional representation (200 nationally and 200 from regional lists). Following the implementation of the new constitution on 3 February 1997, the former senate was disbanded and replaced by the National Council of Provinces with essentially no change in membership and party affiliations-although the new institution's responsibilities have been changed somewhat by the new constitution. Of 90 members, 10 come from each province or region and selected by each provincial assembly. The members serve as both a legislature and a constituent assembly. They also elect the president and deputy presidents. Elections for the National Assembly and National Council of Provinces were last held 2 June 1999 with the next to be held by 2 August 2004. The president names a cabinet, divided proportionally between parties that have gained at least 5% of the vote.

The next presidential elections were scheduled for sometime between May and July 2004.

Although the degree of autonomy and the level of power given to the regions remains contentious with the IFP's longstanding grievance about the way power is devalued to the regions, the nine provinces have assemblies based on the total number of votes cast in the general election. Thus, the number of members each provincial legislature has depends on the number of votes cast divided by 50,000. The executive branch of the provincial governments is, like the legislatures, allocated proportionally.

¹⁴POLITICAL PARTIES

The early division in the South African party system was between those who promoted Afrikaner nationalism and those Afrikanns-speaking and English-speaking persons who worked together toward goals on which both sides could agree. When General Louis Botha formed the first cabinet in 1910, he combined the moderate Afrikaners and English into the South African National Party, which confronted an English-speaking opposition. Soon afterward, however, General J.B.M. Hertzog formed the National Party (NP), dedicated to placing the interests of South Africa above those of the British Empire and to developing the Afrikaner group until it was as powerful as were English South Africans.

Hard-pressed by Hertzog's NP in 1920, General Jan Christiaan Smuts, who succeeded Botha, fused the South African National Party with the English-speaking Unionists, establishing the alignment of the English-speaking, except those in the Labour Party (LP), with moderate Afrikaners. The LP allied itself with Hertzog, who achieved office in 1924. Together they carried through the so-called civilized labor policy, designed to safeguard a wide area in the economy for white labor.

Economic crisis during the Depression forced a new alignment of parties that brought Hertzog and Smuts into coalition in 1933 and fusion in the United Party (UP) in 1934. Daniel F. Malan broke with Hertzog in 1934 to form the "purified" NP, dedicated to a more exclusive and radical Afrikaner nationalism than Hertzog had ever preached.

When World War II broke out, Hertzog wished to remain neutral. Smuts swung the House of Assembly in support of the Allies and became prime minister with the support of all English-speaking South Africans and a substantial group of moderate Afrikaners in the UP. Malan won the 1948 election, the first whose campaign was waged chiefly on the racial issue. The sharpest division between the two parties arose from NP efforts to remove the Coloureds from the common voting roll.

The basic division in the party system was between the NP, which favored the policy of apartheid, or totally separate development of the different races, and the UP, which favored social and residential segregation but economic integration. The members of the NP were mainly Afrikaans-speaking and those of the UP were English-speaking, but each party had a considerable number of members of the other language group. Beginning in 1950, the Nationalists implemented their program of apartheid. Between 1953 and 1987, the NP won nine successive parliamentary elections under four party leaders: Malan (in 1953); Hendrik Frensch Verwoerd (1958, 1961, 1966); Balthazar Johannes Vorster (1970, 1974, 1977); and Pieter W. Botha (1981-87). Vorster, who succeeded Verwoerd as prime minister after the assassination of Verwoerd in 1966, left the office in 1978 to become president. In the following year, however, he was forced to resign because of a political scandal involving the misappropriation of government funds to finance clandestine political and propaganda activities in the United States, Norway, and other Western countries. The Nationalists' program met with little effective opposition from the UP, which formally disbanded in 1977. In that year, leaders of the UP and its splinter group, the Democratic Party, which had formed in 1973, established the New Republic Party (NRP), with support from English-speaking voters in Natal and the Eastern Cape. The NRP endorsed continuing white rule, but with a softening of apartheid. In the same year, another merger produced the Progressive Federal Party (PFP), which drew its main backing from English-speaking voters in urban areas and stood for universal suffrage within a federal system, with guarantees of minority rights. In the 1987 elections, the NP increased its representation from 116 (in 1981) to 123 seats. The PFP fell from 26 to 19 seats; the NRP lost 4 of its 5 seats. In 1989, the last national race-based parliamentary elections, the NP suffered a setback, winning just 48% of the vote and 93 seats. The PFP dissolved itself in favor of the Democratic Party, which took 33 seats.

The Conservative Party (CP) opposed any form of power sharing with nonwhites. It was led by a former cabinet minister, Andries Treurnicht. The CP became the official opposition party after winning 23 seats in the 1987 elections and 39 in 1989.

Several Coloured and Indian parties participated in the August 1984 elections for the houses of Parliament created for their respective ethnic groups. The Labour Party, a Coloured party headed by the Rev. Allan Hendrickse, won 76 of the 80 directly elected seats; it opposed the new constitution, advocated repeal of all discriminatory measures, and said that it was campaigning on behalf of all nonwhites but was vague on the question of whether it would accept a unitary state governed on the principle of one-person, one-vote. All five Indian parties participating in the elections favored protection of minority rights and rejected government in a unitary state on the basis of one-person, one-vote. The National People's Party won 18 and Solidarity 17 of the 40 directly

elected seats; the two parties formed a governing alliance in January 1986.

In 1985, the government repealed a law that had prohibited people of different racial groups from belonging to the same political party.

Several extraparliamentary organizations of Africans and Asians have formed on a national basis. The African National Congress (ANC) and the South African Indian Congress have cooperated with each other and have sought to cooperate with white liberal organizations. Banned in 1960, the ANC turned from its earlier tradition of nonviolence toward sabotage and other terrorist acts. In 1987, the government offered to legalize the group if it renounced violence. In 1987 and onward, talks were held outside the country between the ANC and diverse groups of white South Africans.

Notable among the more militant African groups was the Pan-Africanist Congress (PAC), which broke away from the ANC in 1959 and was banned in 1960. The ANC and PAC had been recognized by the UN General Assembly as "the authentic representatives" of the people of South Africa. During the 1970s, a loose coalition of African student groups known as the Black Consciousness Movement developed under the leadership of Steven Biko. The United Democratic Front (UDF) was founded in 1983, claiming at its peak to be a multiracial alliance of nearly seven hundred groups representing nearly two million people. It dissolved itself in August 1991, after having continued resistance to apartheid while the ANC was in exile. Considerable ferment occurred among political parties in the run-up to the 1994 elections. The Inkatha Freedom Party (IFP) headed by Zulu Chief Mangosuthu Buthelezi, at first had a cozy relationship with the NP, but that dissolved once the NP began negotiating in earnest with the ANC. Not until just days before the elections in 1994 did the IFP agree to run candidates. It captured over 10% of the national vote and managed to win the election for the provincial government in Natal. The Freedom Front (FF) became the electoral vehicle for Gen. Constand Viljoen, former head of the Defense Force. He contested the results (2.2% of the vote, nine seats) despite resistance from the CP and other right-wing bodies. The FF sought to work within the system to achieve the creation of an autonomous Afrikaner state.

In February 1993 the ANC allowed minority parties to participate in the government for five years after the end of apartheid. Also in February 1993 the first nonwhites entered the cabinet, thus broadening the base of the NP.

The 1994 elections resulted in an overwhelming victory for the ANC, headed by Nelson Mandela, as did the 1995 local elections. The new government included six ministers from the NP and the IFP.

Any political party that wins 20% or more of the National Assembly votes in a general election is entitled to name a deputy executive president; any party that wins 20 or more seats in the National Assembly is entitled to become a member of the governing coalition. As of 1997 the ANC, the IFP, and the NP constituted a Government of National Unity.

In the second post-apartheid parliamentary elections in 1999, the ANC won handsomely, taking 266 of 400 parliamentary seats (66%), just one seat shy of the two-thirds majority required to change the constitution. The remaining seats went to 12 other

parties as follows: Democratic Party (DP) 38; Inkatha Freedom Party (IFP) 34; New National Party (NNP) 28; United Democratic Movement (UDM) 14; African Christian Democratic Party (ACDP) 6; Pan Africanist Congress (PAC) 3; United Christian Democratic Party (UCDP) 3; Vryheidsfront/Freedom Front (VF/FF) 3; Federal Alliance (FA) 2; Minority Front (MF) 1; Afrikaner Eenheids Beweging (AEB) 1; and Azanian People's Organization (Azapo) 1.

In the third post-apartheid parliamentary elections in 2004, the ANC won decisively, taking 279 of 400 parliamentary seats (69.7%), more than the two-thirds majority required to change the constitution. The remaining seats went to 11 other parties as follows: Democratic Alliance (DA) 50; Inkatha Freedom Party (IFP) 28; United Democratic Movement (UDM) 9; Independent Democrats (ID) 7; New National Party (NNP) 7; African Christian Democratic Party (ACDP) 6; Pan Africanist Congress (PAC) 3; United Christian Democratic Party (UCDP) 3; Vryheidsfront/Freedom Front (VF/FF) 4; Minority Front (MF) 2; Azanian People's Organization (Azapo) 2. The next parliamentary elections were scheduled to take place in 2009.

¹⁵LOCAL GOVERNMENT

Historically, the four provinces—Cape, Natal, Transvaal, and Orange Free State—dealt chiefly with local matters, such as hospitals, roads, municipal government, and educational matters that can be classified as general affairs (applying to all population groups). The provinces receive annual subsidies from the national government. Elected provincial councils were abolished in 1986 and replaced by regional services councils, with representation by local authorities. Executive power in each province is exercised by an administrator and executive committee appointed by the state president and responsible to the national government.

Under the 1984 constitution, local government was to be assigned to the three parliamentary houses, as applicable, or, in regard to general affairs, to the Department of Constitutional Development and Planning. However, residents in each (segregated) residential area, including blacks, elected primary local authorities, who rendered certain services as well as represented their constituents at the provincial level. As far as local government and administration for whites were concerned, elected municipal councils were retained. The local affairs of blacks living in the six black homelands within the Republic of South Africa were administered by the respective homeland governments.

Under the post-1994 election arrangements, nine provincial governments were established (Northern Province, Gauteng, Mpumalanga, Free State, Kwazulu-Natal, Eastern Cape, Western Cape, Northern Cape, and North-West). Their legislatures were determined (in size and party representation) by proportional representation. The actual distribution of governmental powers and responsibilities has to be worked out by the constituent assembly.

A transitional local government arrangement prevails. The 1995 local election results were as follows: ANC, 76.66%; NP, 18.58%; FF, 2.36%. The remaining few parties, including the Inkatha Freedom Party, split the remainder of the votes. There were 5.3 million valid votes cast and 12.7 million registered voters.

¹⁶JUDICIAL SYSTEM

South Africa has a unified judicial system. The Supreme Court has a supreme appellate division and provincial and local divisions with both original and appellate jurisdictions. The Court of Appeals, with its seat in Bloemfontein, the judicial capital, normally consists of the chief justice and a variable number of appellate judges. Special superior courts may be constituted to try security cases, and there were, in 1986, 309 magistrates' offices vested with certain judicial as well as administrative powers. Judges are appointed by the state president. There were no nonwhite judges as of 1987.

The common law of the Republic of South Africa is Roman-Dutch law, which has evolved from the uncodified law of the Netherlands as it existed when the Cape of Good Hope was ceded to Great Britain. It has been influenced by English common law in procedures more than in substantive matters. Trial by jury was abolished in 1969.

Black tribal chiefs and headmen have limited jurisdiction to hear cases in traditional courts. There are appeals courts, divorce courts, and children's courts for blacks. In self-governing black homelands, lower courts have been established by the legislative assemblies.

The judiciary has moved in the direction of more independence from the other branches with instances of alleged political interference with courts on the decline. Prospects have considerably improved for nonwhite law school graduates to receive "Articles of Clerkship" which qualify them for admission to the bar.

A new constitution went into effect partially in February 1997, with complete implementation scheduled for 1999. The 1994 interim constitution provided for an independent judiciary and the authorities respect this provision in practice. There is also a constitutional court as highest court for constitutional issues. It provides for due process, including the right to a fair, public trial, legal counsel, and the right to appeal.

¹⁷ARMED FORCES

In 2005 South Africa had 55,750 active military personnel, with 60,000 reservists. The Army had 36,000 troops, with over 168 main battle tanks, 176 reconnaissance vehicles, 1,200 armored infantry fighting vehicles and 1,467 artillery pieces. The total strength of the Navy was 4,500 personnel, in addition to 2,000 civilian prsonnel. Major naval units included three tactical submarines, four corvettes, 34 patrol/coastal craft and nine mine warfare vessels. The Air Force, with 9,250 personnel, had an estimated 50 to 130 combat capable aircraft, that included 26 fighters and 12 fighter ground attack aircraft. Other aircraft included 12 assault helicopters. There is also a medical corps of 6,000. South Africa provided troops to UN peacekeeping efforts in three African countries. In 2005, the defense budget totaled \$3.4 billion.

¹⁸INTERNATIONAL COOPERATION

South Africa became a charter member of the United Nations on 7 November 1945 and has technically remained a member continuously, despite past disputes and international sanctions over apartheid and the country's unwillingness to place its League of Nations mandate, Namibia, under UN international trusteeship. Namibia gained independence in 1990. South Africa is part of ECA and

several nonregional specialized UN agencies, such as the FAO, the World Bank, IAEA, UNHCR, UNESCO, UNIDO, ILO, and the WHO. The nation is also a member of the ACP Group, WTO, the African Development Bank, the New Partnership for African Development (NEPAD), the Commonwealth of Nations, G-24. G-77, the Southern African Custom Union, and the Southern African Development Community. South Africa served as the African Union's first president from July 2003 to July 2004.

The nation was diplomatically isolated from other states on the African continent after Angola, Mozambique, and Zimbabwe were constituted as black-ruled countries during 1975–80, leaving South Africa as the continent's only white-minority regime. South African teams were excluded from international competition, such as the Olympic Games (from 1960). Following changes in South Africa's political situation, the country was reinstated to international competition by the International Olympic Committee.

South Africa has supported peace negotiations in a variety of African nation conflicts, including UN missions and operations in Ethiopia and Eritrea (est. 2000), Liberia (est. 2003), Burundi (est. 2004), and the DROC (est. 1999). The nation is part of the Nonaligned Movement and a member of the Zangger Committee and the Nuclear Suppliers Group (London Group).

In environmental cooperation, South Africa is part of the Antarctic Treaty, the Basel Convention, Conventions on Biological Diversity and Whaling, Ramsar, CITES, the London Convention, the Kyoto Protocol, the Montréal Protocol, MARPOL, the Nuclear Test Ban Treaty, and the UN Conventions on the Law of the Sea, Climate Change, and Desertification.

¹⁹ECONOMY

The opening of the political process to all South Africans and the election of a new multiracial government in 1994 marked a turning point in South Africa's economic history. With a modest agriculture sector (though known for excellent fruits and wine), fabulous mineral wealth (gold accounts for over one-third of exports), a diverse manufacturing sector (centered in metals and engineering, and especially steel-related products), and growing financial services and tourism sectors, South Africa's influence extends well beyond its borders. It has a mixed economy, with substantial government intervention and a number of state-owned enterprises existing jointly with a strong private sector. A chief characteristic of the private sector is the high concentration of ownership by a small group of integrated conglomerate structures.

Real economic growth in the GDP fell from 1.1% in 1991 to about 0.5% in 1998 and rose to 2.7% in 2001. Between 2001 and 2005 GDP increased steadily from 2.7% in 2001 to 5.0% in 2005. Still, analysts estimate that the economy must grow at between 5 and 10% if South Africa is going to overcome unemployment rates estimated at 26.2% in 2004. Although the white minority enjoys living standards equal to those in the rest of the industrialized world, most of the remaining 85% of the population has Third World living standards. The high prevalence of HIV/AIDS remains the major obstacle to achieving economic growth, and, with 5.3 million people living with the disease in 2003 and over 370,000 deaths caused by it, social upheaval only adds to the crisis. High unemployment, rigid labor laws, low skill levels, crime, and corruption hamper economic progress. Emigration has also emerged as one of South Africa's challenges, as those South Africans who

are highly skilled find better markets for their skills abroad, especially in Australia, New Zealand, the United Kingdom, Canada, and the United States.

Foreign direct investment in 2003 remained below levels targeted by the government; plans were made to build a knowledge and technology-based economy to attract investment. Structural economic changes and policies geared to lower inflation helped temper the effects on the South African economy of the global economic downturn that began in 2001. A rise in interest rates and a strong rand contributed to a fall in inflation in 2003, but so did an accounting error by the government, which caused many borrowers to pay more in interest on loans than they would have had the correct economic statistics been reported by the government. Business activity and consumer confidence subsequently fell. Nonetheless, the GDP in 2005 grew by 5%.

²⁰INCOME

The US Central Intelligence Agency (CIA) reports that in 2005 South Africa's gross domestic product (GDP) was estimated at \$527.4 billion. The CIA defines GDP as the value of all final goods and services produced within a nation in a given year and computed on the basis of purchasing power parity (PPP) rather than value as measured on the basis of the rate of exchange based on current dollars. The per capita GDP was estimated at \$11,900. The annual growth rate of GDP was estimated at 4.5%. The average inflation rate in 2005 was 4.6%. It was estimated that agriculture accounted for 3.4% of GDP, industry 31.6%, and services 65.1%.

According to the World Bank, in 2003 remittances from citizens working abroad totaled \$436 million or about \$10 per capita and accounted for approximately 0.3% of GDP. Foreign aid receipts amounted to \$625 million or about \$14 per capita and accounted for approximately 0.4% of the gross national income (GNI).

The World Bank reports that in 2003 household consumption in South Africa totaled \$99.16 billion or about \$2,165 per capita based on a GDP of \$165.4 billion, measured in current dollars rather than PPP. Household consumption includes expenditures of individuals, households, and nongovernmental organizations on goods and services, excluding purchases of dwellings. It was estimated that for the period 1990 to 2003 household consumption grew at an average annual rate of 2.8%. It was estimated that in 2000 about 50% of the population had incomes below the poverty line.

²¹LABOR

As of 2005, South Africa's economically active population was estimated at 15.23 million. As of 2003, the services sector accounted for 65.1% of the labor force, with agriculture at 10.3%, and industry at 24.5%. Undefined occupations accounted for the remainder. In 2005, South Africa's unemployment rate was estimated at 25.2%.

In 2003, unions had a total membership of about 3.3 million or 42% of the workforce in the formal economy. The Labor Relations Act provides protection to workers. The government does not interfere with collective bargaining. The constitution provides for the rights to unionize and strike, both of which are reinforced by the Labor Relations Act of 1995. In industries and trades where employers and employees are not organized, the Minister of Labor, acting on the advice of the government-appointed wage board, may prescribe compulsory wages and conditions of employment.

As of 2005, the standard workweek was 45 hours. In addition, the law also authorized four months of maternity leave for women and time-and-a-half pay for overtime. Some collective agreements provide for three weeks' annual leave, and many industries work a five-day week. Employers must provide satisfactory working conditions and accident-prevention measures. Enforcement of safe working conditions is irregular although the government is making attempts to improve the means of enforcement. The National Economic Forum, a tripartite structure representing labor, business, and government, is involved in nurturing job creation and job training.

There is no legally mandated national minimum wage, rather negotiations between labor and management set minimum wage standards industry by industry. In addition, the Minister of Labor can set wages by sector. As of July 2005, the rate for farm workers in urban areas was about \$141 per month and \$117 per month in rural areas. However, compliance rates depended upon the province and in that same year ranged from 65–90%. Employment of minors under 15 is illegal. Child labor laws are enforced in the formal economy, but in the agricultural and informal sectors, child labor is widespread. The Ministry of Welfare does allow exceptions to the child labor laws in some sectors of the economy, such as in the performing arts.

²²AGRICULTURE

Over 80% of the total land area is available for farming, but only 13% is cultivated. Many areas suffer from erratic rainfall and soil erosion; cultivated land is not expected to exceed 15% in the future because of these adversities. Only 9.5% of cultivated land was irrigated in 2003. The worst drought of the 20th century in southern Africa resulted in near to total crop failure in 1991–92. Many farmers subsequently abandoned the countryside for urban areas. After many years of dry weather, South Africa had abundant rainfall in the 1995/96 growing season. Except for rice, tea, coffee, and cocoa, the country is typically self-sufficient in essential food production. The average annual growth rate of agricultural output was 0.6% during 1990–2000. During 2002–04, crop production was up another 0.6% compared with 1999–2001. Agriculture contributed an estimated 4% to GDP in 2003.

The principal crop is corn ("mealies"), which is grown mainly on the plateau of the Orange Free State and Transvaal. Some 27% of the sown area is planted in corn; output totaled 9,737,000 tons in 2004. Wheat can be grown only in winter; production of wheat totaled 1,761,000 tons in 2004. An indigenous sorghum ("Kaffir corn") is used to make beer and is also an important source of protein. Less important, but planted in considerable quantities, are the other winter cereals—barley, oats, and rye. Potato production totaled 1,574,000 tons in 2004.

Sugarcane, indigenous to the Natal coastal belt, was grown before World War II (1939–45) in quantities sufficient to export. Increasing domestic demand after the war absorbed the total output, but with a rise in production and an expansion of the capacity of sugar mills, South Africa became a large sugar exporter. Sugarcane production totaled 19,095,000 tons in 2004. Deciduous and citrus fruits, some of them exported, are also profitable. Vegetables, peanuts, sunflower seeds, groundnuts, soy beans, coffee, ginger, tobacco, cotton, and various types of fodder plants are used domestically. In 2004, 1,683,000 tons of grapes were produced.

Wine is an important product; production in 2004 was estimated at over 91 million liters.

²³ANIMAL HUSBANDRY

Until the end of the 19th century, cattle were kept mainly for draft purposes and bred for strength and endurance; meat and fat needs were provided by sheep. The cattle gave little milk and yielded poor-quality meat, while the sheep gave only fat mutton and no wool. The introduction of foreign breeds and crossbreeding gradually improved the stock, providing excellent meat, wool of fairly good quality, and good milk yields. The country's sheep breeds consist mainly of Merino for wool and Dorpes for mutton. Cattle breeds include the introduced Hereford and Aberdeen Angus as well as the indigenous Afrikaner. Dairy cows are mostly Fresian, forming a well-developed dairy industry.

The livestock in 2005 included 25.3 million sheep; 13.7 million head of cattle; 6.4 million goats; 1.6 million hogs; and 121 million chickens. Output of fresh cow's milk in 2005 was 2.5 million tons; eggs, 340,000 tons; cheese, 41,600 tons; and wool (greasy), 44,100 tons. Meat production in 2005 included (in tons): beef, 643,000; pork, 122,000; mutton and lamb, 122,000; and poultry, 925,000. South Africa does not produce enough meat to satisfy domestic demand and typically imports live animals from Namibia and meat from Botswana.

Exports of meat in 2004 amounted to \$74.9 million. Exports of raw hides, skins, and leather in 2004 were valued at \$98.9 million; wool (greasy), \$72.7 million.

²⁴FISHING

After Morocco, South Africa is Africa's most important fishing nation. The Fisheries Development Corp., established in 1944, has helped modernize equipment, secure better conditions of life for fishermen, and stimulate the catching and canning of fish. The commercial fishing fleet is operated mainly from Cape Town harbor. In 2003, South Africa's fishing fleet increased by 27 vessels of 100 gross tons or larger.

The total catch for 2003 was 862,574 tons, according to the FAO. The value of fish exports was estimated at \$393.5 million that year. More than 90% of the catch is taken from the productive cold waters off the west coast. Shoal fishing by purse-seine accounts for most of the volume. Hake accounts for 70% of all deep-sea landings. Anchovy, pilchard, mackerel, round herring, snoek, abalone, kingklip, rock lobster, oysters, and mussels are other important species. One-third of the hake catch and nearly all of the abalone are exported. Anchovy, pilchard, and round herring are processed into fishmeal, fish oil, and canned fish.

Rock lobster is caught mainly along the western and southern Cape coasts; about 2,594 tons of rock lobster were caught in 2003, with much of it processed into frozen lobster tails for export. About 75% of the lobster catch is exported. South Africa ceased whaling in 1976 and is a member of the International Whaling Commission.

Oyster farming at Knysna began decades ago. Interest in mariculture has grown in recent years and permits have been granted for farming abalone, prawns, red-bait, and mud crab.

Besides commercial fishing, there are thousands of anglers who fish for recreation from the shore and small craft. There are size restrictions and limits for sport fishing. A total ban has been placed

on the catching of four species: the great white shark, Natal basse, and the potato and brindle bass.

²⁵FORESTRY

South Africa is sparsely wooded, with a wooded and forested area of about 8.9 million hectares (22 million acres), or about 7.3% of the land area. Cutting in indigenous forests is strictly controlled. Commercial forestry covers 1.2 million hectares (31 million acres), with pine and commercial softwoods, eucalyptus, and wattle the principal timbers produced. South Africa is an important producer of wattle and wattle extract, used in the tanning of leather. The timber cut was 33,159,000 cu m (1.17 billion cu ft) in 2004, with 37% used as fuel wood. Sawn wood production was 2,171,000 cu m (76.6 billion cu ft) in 2004; wood-based panels, 1,021,000 cu m (36 million cu ft); wood pulp, 2,075,000 tons; and paper and paperboard, 2,566,000 tons. Domestic timber production satisfies 90% of domestic needs. Wood is imported for furniture manufacture, railroad ties, and high-quality paper.

²⁶MINING

Since the late 19th century, South Africa's economy has been based on the production and export of minerals, which, in turn, have contributed significantly to the country's industrial development. One of the largest and most diverse mineral producers, In 2003, South Africa was the largest producer and exporter of chromium and vanadium, as well as the leading producer of alumino-silicates (andalusite) gold, gem diamonds, ferrochromium, platinum (88% of world reserve base of platinum-group metals, or PGMs), and manganese (80% of world reserve base of ore). South Africa was also the second-largest producer of zirconium and titanium minerals, as well as a major producer of cobalt, copper, iron ore, lead, nickel, silver, uranium, zinc, aggregate and sand, asbestos, dimension stone, fluorspar, lime, limestone, phosphate rock, sulfur, and vermiculite. South Africa was self-sufficient in the vast majority of its mineral needs, the bulk of which were produced in the northern half of the country. South Africa was among the top five countries in terms of reserves, ranking first in reserves of andalusite, chromite, gold, manganese, PGMs, and vanadium. De Beers, the South African mining giant, accounted for 94% of the country's diamond production and controlled 80% of the world's uncut diamond trade.

In 2003, the mining industry accounted for 7.1% of South Africa's \$466.4 billion gross domestic product (GDP). Primary mineral exports in 2003 accounted for 34% of the South Africa's merchandise trade, or \$11.5 billion. The leading export earners in 2003 were in descending order: gold, PGMs coal, ferroalloys (ferrochromium, ferromanganese, ferrosilicon, and ferrovanadium), diamonds, and aluminum. The production of iron, steel, chemicals, and fertilizers ranked among the country's top industries.

The 2003 output of PGMs (platinum, palladium, rhodium, ruthenium, and others) was 266,150 kg. Production came almost exclusively from mines in the Bushveld Complex, north of Pretoria. Anglo American Platinum Corp. Ltd. (Anglo Platinum), in 2003 was the world's largest PGM producer.

Primary gold output in 2003 was 372,767 kg, down from 398,300 in 2002. South Africa's gold output in 2003 accounted for about 15% of world production, compared to around 11% of world output by Australia and the United States, and 8% from China.

Iron ore and concentrate output (by metal content) in 2003 was 38.086 million tons (preliminary). Kumba Resources Ltd. in 2003 continued its expansion of the Sishen iron ore mine's capacity, which was to increase to 30 million tons annually by 2003, and 38 million tons per year by 2007. The Sishen Mine was previously owned by Iscor, South Africa's largest crude steel producer.

Chromium output in 2003 (gross weight) was 7.406 million tons (preliminary), compared to 6.436 million tons in 2002. Mined copper output in 2003 was 89,501 metric tons (preliminary), down from 129,589 metric tons in 2002. The country's total copper reserve base (metal content) was 13 million tons. Antimony production in 2003 (by gross weight) was put at 9,000 metric tons (preliminary). Proven and probable reserves of antimony amounted to 1.5 million tons, and mineral resources exclusive of reserves totaled 8.6 million tons. The country's total antimony reserve base was 250,000 tons.

Output of manganese ore and concentrate (primarily metallurgical-grade, but also chemical) was 3.501 million tons (gross weight) in 2003 (preliminary), up from 3.322 million tons in 2002. Total proven reserves were 12.8 million tons (44.61% manganese, 7.30% iron), and measured, indicated, and inferred resources were 237 million tons (41.24% manganese, 7.98% iron). The country's total manganese reserve base was four billion tons.

Preliminary production outputs for the other principal metals in 2003 were: vanadium, 15,000 metric tons (with a reserve base of 12 million tons); titanium (ilmenite and rutile concentrates), 2.15 million tons (with a reserve base of 146 million tons); zirconium concentrate (baddeleyite and zircon), 300,000 tons (a reserve base of 14.3 million tons); and mined nickel (metal content), 40,842 metric tons (a reserve base of 11.8 million tons). South Africa also produced cobalt, lead, silver, uranium, and zinc.

Preliminary output of natural gem and industrial diamonds in 2003 were put at 5,144,000 carats and 7.540 million carats, respectively. Approximately 94% of South Africa's diamond production in 2003 came from mines owned by De Beers Consolidated Mines Ltd. The country's total diamond reserve base was 1,127 million carats. Alluvial diamonds were discovered along the Orange River in 1867, and surface diamonds, at Kimberley, in 1870.

Preliminary output of other industrial minerals in 2003 included: chrysotile asbestos, 6,218 metric tons; vermiculite, 183,802 metric tons; and limestone and dolomite, 15.980 million tons. South Africa also produced aluminosilicates (andalusite, with a reserve base of 50.8 million tons), barite, calcite, hydraulic cement, clays (attapulgite, bentonite, fire clay, raw and calcined flint clay, and kaolin), feldspar, fluorspar (acid-grade and metallurgical-grade, with a total reserve base of 36 million tons), tiger's eye (semiprecious gem), gypsum, industrial or glass sand (silica), lime, crude magnesite, mica, nitrogen, perlite, phosphate rock (a reserve base of 2.5 billion tons), natural mineral pigments (ochers and oxides), salt, natural sodium sulfate, dimension stone (granite, norite, and slate), crushed and broken stone (quartzite and shale), aggregate and sand, sulfur, talc and pyrophyllite (wonderstone),and brick clay.

The South African minerals industry operated on a free-enterprise, market-driven basis. Government involvement was primarily confined to ownership of the national electric power supply and the national oil and gas exploration company. Mineral land holdings and production has historically been controlled either

by the government or by private entities. However, under the new Minerals and Petroleum Resources Act, existing mineral rights will revert to the South African government, unless companies act within a five year period to convert "old order" exploration and mining rights into "new" rights under terms specified in the new legislation. Since 1994, the minerals industry has undergone a major corporate restructuring, or "unbundling," aimed at simplifying a complex system of interlocking ownership, at establishing separate core-commodity-focused profit centers, and at diversifying and rationalizing nonperforming assets.

The well-developed railway and port infrastructure was built mainly to transport mineral products, and minerals continued to constitute a major part of the nation's freight. Domestic and foreign investors have committed more than \$10 billion to develop and expand new mining and value-added mineral processing capacity by 2007. The impact of HIV/AIDS on the able-bodied skilled and semiskilled work force in the country was of concern to investors. There was also increased attention to environmental issues.

²⁷ENERGY AND POWER

South Africa is the second-largest energy producer on the African continent, surpassed only by Algeria, and is the continent's largest consumer of energy.

Coal is the primary energy source produced and consumed in South Africa. The country's recoverable coal reserves are the seventh-largest in the world, which in 2002 were estimated at 54.6 billion short tons. In 2002, South Africa produced an estimated 245.3 million short tons, with domestic consumption estimated at 171.6 million short tons and exports estimated at 73.7 million short tons, for that year.

South Africa has only small proven reserves of oil. As of 1 January 2005, the country's proven oil reserves were estimated at 15.7 million barrels, according to the Oil and Gas Journal. In 2003, oil production was estimated at 194,000 barrels per day, of which 165,000 barrels per day were synthetic. The country's crude oil refining capacity, as of 1 January 2005, was estimated at 519,547 barrels per day. Demand for oil in 2003 was estimated at 469,000 barrels per day, with net oil imports estimated at 274,000 barrels per day, for that same year.

South Africa's proven reserves of natural gas, as of 1 January 2005, were estimated at 1 billion cu ft, according to the Oil and Gas Journal. Domestic consumption of natural gas and natural gas imports were each estimated by the South African Department of Minerals and Energy at 1.3 trillion cu ft in 2003.

The bulk of South Africa's electric power generating capacity is based upon conventional thermal fuels. In 2002, the country's electric generating capacity was 40.481 million kW, of which thermal capacity amounted to 38.020 million kW, followed by nuclear at 1.800 million kW and hydropower at 0.661 million kW. Electric generation totaled in 2002 totaled 205.673 billion kWh of which 92.9% was from fossil fuels, 5.8% from nuclear power, and the remainder from hydropower and other renewable sources. South Africa's demand for electricity in 2002, came to 192.199 billion kWh.

South Africa's synthetic fuels industry is highly developed and is backed by offshore condensate and natural gas production in Mossel Bay, and a plentiful supply of coal. The South African Coal, Oil, and Gas Corporation (Sasol) is the world's leader in oil-from-coal technology. SASOL operates two coal gasification plants in Secunda and one in Sasalburg. SASOL has a capacity to produce 150,000 barrels per day, mostly to the gasoline market. South Africa's other leading synthetic fuel producer is the Petroleum Oil and Gas Corporation of South Africa (PetroSA) with capacity of 50,000 barrels per day.

²⁸INDUSTRY

The manufacturing sector has evolved over the past 70 years, beginning with light consumer industry in the 1920s and expanding into heavy industry with the creation of ISCOR (Iron and Steel Corporation of South Africa) in 1928. Industry is localized in Gauteng, Western Cape, the Durban-Pinetown area of KwaZulu-Natal, and the Port Elizabeth-Uitenhage area of Eastern Cape.

The largest industrial sector is the metal products and engineering sector dominated by ISCOR, now privatized. South Africa is the world's largest gold, platinum, manganese, chromium, vanadium, alumino-sillicates, and titanium producer; and the second-largest of vermiculite and zirconium; third for fluorspar; fourth for antimony; and fifth for zinc, coal, lead, and uranium. The steel industry feeds a substantial motor vehicle sector, which experienced a 14% increase in production from 2000 to 2001. Companies like Columbus Stainless Steel and Billiton's Hillside Aluminum Smelter produce processed industrial minerals, instead of just primary commodities. A dip in gold prices during the late 1990s threatened the gold mines, but only temporarily. The mining industry contributes more than 50% to exports, and some estimates go up to 70%.

Other than Swaziland, South Africa is the only African state to produce pulp and paper. The clothing and textiles sector and the electronics sector were experiencing strong growth in 2002, as was the construction sector, which employed 260,000 people. The chemical sector centers on sizeable fertilizer production and the Modderfontein explosives factory. The sector is also home to the synthetic fuels production industry which, with three plants in operation that produce oil and petrochemicals from coal, serves 40% of the nation's motor fuels demand. There are four oil refineries in South Africa, with a total production capacity 469,000 barrels per day.

²⁹SCIENCE AND TECHNOLOGY

Among South Africa's earliest research ventures was the Royal Observatory at the Cape of Good Hope, established by the British Admiralty in 1820. Societies of leading engineers, architects, chemists, metallurgists, and geologists were organized in the 1890s, and the South African Association for the Advancement of Science was established in 1902. The Council for Scientific and Industrial Research (founded in 1945) has 13 research divisions. The Atomic Energy Corporation established an experimental nuclear reactor in 1965 and has since directed the government's nuclear program. In 1970, it was announced that its researchers had devised a new uranium-enrichment process, subsequently developed by the national Uranium Enrichment Corp. The Scientific Advisory Council to the Minister of National Education (estab-

lished in 1962) promotes the application of scientific knowledge and recommends national science policies and programs.

The Hartebeestheek Radio Astronomy Observatory's 26-meter-diameter antenna was originally constructed to serve as a tracking station for NASA's Deep Space Network. In Johannesburg are located a geological museum, the Adler Museum of the History of Medicine, and the James Hall Museum of Transport. Botanical and zoological gardens are located, respectively, in Durban and Pretoria. South Africa has 30 universities and colleges offering courses in basic and applied sciences. In 1987–97, science and engineering students accounted for 29% of college and university enrollments.

In 2002, expenditures for research and development (R&D) totaled \$3.1 billion, or 0.68% of GDP. In 1998 (the latest year for which the following data is available), the business sector accounted for the largest portion of R&D spending at 49.4%, followed by the government at 33%. Higher education accounted for 10%, with foreign sources at 7%. In 2002, there were 192 scientists and engineers, and 74 technicians per million people that were actively engaged in R&D. High technology exports in that same year were valued at \$740 million, or 5% of the country's manufactured exports.

³⁰DOMESTIC TRADE

South Africa has largely dismantled its old economic system that involved extensive government involvement in the domestic economy through state-owned enterprises. Approximately 90% of the population and consumer market surrounds the cities of Johannesburg, Cape Town, Durban, Pretoria, and Port Elizabeth.

Retail establishments are extremely diverse, ranging from local convenience stores and specialty shops to department stores, supermarkets, and chain stores. There are some wholesale outlet stores as well and hypermarkets are beginning to find a place in some suburban areas. In rural areas, merchants sponsor cooperative stores. Nearly 90% of consumer goods are domestically sourced. The number of franchises continues to grow, with about 300 firms represented as of 2002. The government maintains price controls on petroleum products and certain food products. There

(In millions of US dollars)					
Country	Exports	Imports	Balance		
World	31,635.9	34,543.1	-2,907.2		
Areas nes	3,844.2	1,129.0	2,715.2		
United Kingdom	3,197.5	3,000.8	196.		
Japan	3,147.7	2,434.0	713.		
Gemany	2,439.8	5,128.5	-2,688.		
Netherlands	1,508.7	466.5	1,042.		
Belgium	985.4	715.2	270.		
Italy-San Marino-Holy See	913.1	180.0	733.		
Australia	889.1	797.8	91.		
Zimbabwe	858.6	347.8	510.		
Spain	830.8	376.5	454.		

SOURCE: 2003 International Trade Statistics Yearbook, New York: United Nations, 2004.

are many advertising agencies, with the five largest accounting for 70% of all advertising billings.

Business hours for most offices and shops are from 8:00 AM to 1:00 PM and 2:00 PM to 4:30 PM, Monday through Friday, and from 8:30 AM until 1:00 PM on Saturday. Banks are usually open from 9 AM to 3:30 PM weekdays, and from 8:30 to 11 AM on Saturdays.

³¹FOREIGN TRADE

Gold, diamonds and other metals and minerals are the most valuable export commodities. Exports of gold, platinum, coal, and iron account for approximately 17% of commodity exports. The share of gold as a percentage of total merchandise exports fell from 51.4% in 1980 to 13% in 2000. In 1995, processed primary product exports exceeded those of gold for the first time. The top four exports in 2004 are as follows: metals and metal products (\$6.3 billion), gold (\$5.6 billion), diamonds (\$2.9 billion), and machinery and transport equipment (\$2.6 billion). The United States and South Africa established bilateral trade agreements in the late 1990s. Main destinations of exports in 2004 were as follows: United States (10.1%), United Kingdom (9.1%), Japan (8.8%), and Germany (7%).

³²BALANCE OF PAYMENTS

Gold invariably represents the great majority of the country's international reserves, but decreased demand for gold lowered world prices in the 1990s, slowing financial flows. The current account balance improved at the end of 2000 due to increased merchandise export earnings, which rose by 15%. This can be attributed in part to the depreciation of the rand, which strengthened the competitiveness of South African manufactures. Petroleum imports rose that year as well.

The Economist Intelligence Unit reported that in 2005 the purchasing power parity of South Africa's exports was \$51.587 billion while imports totaled \$52.059 billion resulting in a trade deficit of

(In millions of US dollars)				
Current Account			-1,456.0	
Balance on goods		3,701.0		
Imports	-35,002.0			
Exports	38,703.0			
Balance on services		-952.0		
Balance on income		-3,386.0		
Current transfers		-818.0		
Capital Account			2.0	
Financial Account			6,289.0	
Direct investment abroad		-721.0		
Direct investment in South Africa		820.0		
Portfolio investment assets		-132.0		
Portfolio investment liabilities		893.0		
Financial derivatives				
Other investment assets		3,216.0		
Other investment liabilities		2,214.0		
Net Errors and Omissions			2,927.0	
Reserves and Related Items			-7,762.0	
() data not available or not significan				

\$472 million. However, between 2001 and 2003 South Africa registered a healthy and positive trade balance.

³³BANKING AND SECURITIES

The South African Reserve Bank (SARB), the central bank of issue, began operations in 1921, and in 1924 assumed liability for the outstanding notes of the commercial banks. It is the fourth oldest central bank to have been established outside Europe. It purchases and disposes of the entire gold output. In September 1985, because of a net outflow of capital arising from South Africa's declaration of a state of emergency, a two-tier foreign-exchange system was adopted by the bank, involving a commercial rand for current transactions and a financial rand for investments or disinvestments by nonresidents. At the same time, certain debt payments, mainly to foreign banks, were frozen. Limited payments were resumed in April 1986, and the two-tier foreign-exchange system was discarded.

The top four banks—Standard Bank Investment Corp. (Stanbic), Amalgamated Banks of South Africa (ABSA), First National Bank (FNB), and Nedcor—accounted for at least 80% of total bank assets in the country in 2002. Foreign interest grew with groups such as Citibank, Morgan Guaranty, and Standard Chartered, setting up and targeting the business end of the market. Although foreign banks are not allowed to accept deposits, over 41 fully licensed institutions, 15 local branches of foreign banks, and 61 representative offices of foreign banks were operating in South Africa in 2002. Offshore lending is popular.

Each bank is required to maintain a reserve balance with the South African Reserve Bank equal to 8% of its short-term liabilities. Since the commercial banks have restricted themselves to traditional functions, many other institutions have been established to make loans or investments to stimulate economic growth and development. The government has sponsored financial institutions such as the Development Bank of South Africa, the Corporation for Public Deposits, the Industrial Development Corp. (IDC), the Fisheries Development Corp., and the Corporation for Economic Development.

The International Monetary Fund reports that in 2001, currency and demand deposits—an aggregate commonly known as M1—were equal to \$36.3 billion. In that same year, M2—an aggregate equal to M1 plus savings deposits, small time deposits, and money market mutual funds—was \$67.6 billion. The money market rate, the rate at which financial institutions lend to one another in the short term, was 8.84%. The discount rate, the interest rate at which the central bank lends to financial institutions in the short term, was 9.5%.

The Johannesburg Stock Exchange (JSE) ranks 10th in the world in market capitalization. At the end of 2001, its total capitalization was \$140 billion. As of 2004, the JSE's market capitalization stood at \$455.536 billion. A total of 403 firms were listed on the JSE that same year. The JSE dwarfs all sub-Saharan Africa's other active stock exchanges put together, accounting for 96% of their total market capitalization at the end of 1995. On 8 November 1995, the JSE underwent its "Big Bang" when the Stock Exchange Control Act came into effect, changing the system under which the market had operated for years. New capital adequacy requirements placed major financial obligations on broking firms, and the easy fixed-commission system for brokers disappeared.

Most visibly, the traditional trading floor-the open outcry marketbecame a thing of the past as firms carried out all their trading by computer. Restructuring of the stock exchange also allowed banks to enter the securities markets as stockbrokers for the first time. However, market capitalization is now at about half of that peak level in 1995.

³⁴INSURANCE

Automobile third-party liability, unemployment insurance and workers' compensation insurance are all compulsory, the last of which is a virtual government monopoly. At the beginning of 1994, a consortium of black investors negotiated a deal to buy 51% of African Life, a life insurance company serving over two million customers, from majority share holders. Other insurance companies include Old Mutual and Sanlam.

Life insurance companies and pension funds are controlled by the Registrar of Financial Institutions. The main long-term capital institutions are the pension funds and life assurance companies, which invest mainly on the JSE secondary market. In 2003, the value of all direct insurance premiums written totaled \$25.398 billion, of which life insurance premiums accounted for \$20.728 billion.

³⁵PUBLIC FINANCE

The fiscal year runs from 1 April to 31 March. The minister of finance presents the budget to parliament in March for authorization of expenditures and imposition of the necessary taxes. In 1994, the ANC inherited a government that owned about half of all capital assets, one-quarter of them parastatal corporations. Since then, privatization has moved slowly, but steadily.

The US Central Intelligence Agency (CIA) estimated that in 2005 South Africa's central government took in revenues of approximately \$65.9 billion and had expenditures of \$70.6 billion. Revenues minus expenditures totaled approximately -\$4.7 billion.

(In millions of rand, central government figures)				
Revenue and Grants	328,088	100.0%		
Tax revenue	304,083	92.7%		
Social contributions	7,440	2.3%		
Grants	1,989	0.6%		
Other revenue	14,576	4.4%		
Expenditures	359,253	100.0%		
General public services				
Defense				
Public order and safety	•••			
Economic affairs	•••			
Environmental protection	•••			
Housing and community amenities	•••			
Health	•••			
Recreational, culture, and religion				
Education				
Social protection				
) data not available or not significant.				

Public debt in 2005 amounted to 37.7% of GDP. Total external debt was \$44.33 billion.

The International Monetary Fund (IMF) reported that in 2003, the most recent year for which it had data, central government revenues were R328,088 million and expenditures were R359,253 million. The value of revenues in US dollars was us\$43,371 million, based on a principal exchange rate for 2003 of us\$1 = R7.56475 as reported by the IMF.

³⁶TAXATION

As of 1 January 2001, South Africa's territorial system of taxation (or source-based system) was replaced with one based on world-wide incomes for resident companies, including resident branches of foreign companies. In order to preserve some of South Africa's appeal as an offshore location for international headquarters, a separate regime for nonresident International Holding Companies (IHCs) is maintained which allows for income from foreign subsidiaries not to be counted in the IHC's tax liability (under Controlled Foreign Entity provisions in the tax law).

As of 2004, the standard corporate tax in South Africa consisted of two parts: a 30% flat rate plus an additional 12.5% secondary tax (STC) on net dividends. Branch offices of nonresident companies are subject to a 35% corporate tax rate. Those branches and other nonresident companies are not subject to the STC. Dividends distributed out of mining income by oil and gas companies are also exempt from the STC. Dividends from South African sources paid to a resident individual by a South African company are tax-exempt, but, as of 23 February 2000, dividends from foreign sources received by residents are taxed at 12.5%. The maximum effective rate for companies that distribute all their after-tax profits as dividends is 37.8%.

Capital gains, untaxed before 2001, are taxed at an effective rate of 15%. For companies that rate is applied to 50% of the gains realized. For individuals, that rate is applied to 25% of the gains realized. South Africa also has a preferential offshore tax regime for international holding corporations, as well as a program of tax incentives administered by the its Industrial Development Corporation designed to assist entrepreneurs in the establishing and/or expansion of economically viable manufacturing industries.

Individual income tax is assessed according to a progressive scale with a top rate of 40% (as of 2004). Above an exempted limit, gifts are taxed at 20%, but there is no inheritance tax. The transfer of property is tax on a progressive scale depending on the value of the property. Royalties paid to nonresidents are subject to a withholding tax of 12%.

The main indirect tax is South Africa's value-added tax (VAT) with a standard rate of 14%. However, certain fuels, exports, some farming goods and basic foodstuffs, and international transport are zero-rated. Residential rents, educational services, some financial services and domestic passenger transport are exempt from the VAT. Other taxes include provincial and city taxes.

³⁷CUSTOMS AND DUTIES

Although South Africa has signed GATT and has been liberalizing import controls with the intention of eventually removing them completely, some classes of imports are still subject to licenses and control regulations. Many goods enter South Africa dutyfree. Goods that are subject to a duty pay an average rate of 12%.

There are six levels of tariffs: 0%, 5%, 10%, 15%, 20%, and 30%. For protected industries such as textiles and automobiles, high tariffs were supposed to be reduced from 100% to about 45–50% within 8 to 12 years.

South Africa maintains a common customs area with Botswana, Lesotho, Namibia, Swaziland, and the black homelands of Bophuthatswana, Ciskei, Transkei, and Venda, through the South African Customs Union. The South African Development Community intended to open a free trade area between member countries by 2000. Common customs, excise, and a value-added tax (VAT) of 14% are levied. Specific excise duties of about 10% are levied on beverages, tobacco, petroleum products, and motor vehicles. Ad valorem excise duties are levied on office machinery, film, and luxury consumer goods. Export licenses are required for a number of products.

³⁸FOREIGN INVESTMENT

Despite a considerable increase in recent years in domestic savings available for investment, foreign capital investment plays a significant role in South African economic development, and a number of manufacturing and industrial concerns have been established by the United Kingdom, the United States, and continental European companies since World War II. UK capital has been invested primarily in manufacturing, heavy engineering, and in the development of new gold fields in Transvaal and the Orange Free State. US investments are mainly in mining and manufacturing, and in wholesale and retail trade. Some 250 American companies accounted for about one-fifth of total foreign investment in South Africa as of 1982. However, between 1984 and 1987, the number of US companies with direct investments in South Africa dropped from 325 to 259. In 1986, the United States and the EEC banned new investment in South Africa.

The establishment of a multiracial government in 1994 and the lifting of sanctions led to an increase in foreign investment in South Africa. The number of multinational corporations with direct investments or employees in South Africa increased by over 20%. By 1997, total foreign direct investment (FDI) exceeded \$18 billion. The inflow of FDI in 1997 was over \$3.8 billion, but fell to \$561 million in 1998. Inward FDI flows increased to \$1.5 billion in 1999 and to \$888 million in 2000. Contrary to worldwide trends in the economic slowdown of 2001, FDI inflow in South Africa reached a record \$6.79 billion. However, the flows declined to \$757 million in 2002 to \$720 million in 2003 and \$585 million in 2004. However, for 2005 FDI inflows will be boosted by the Goldfields-Norilsk and Metcash-Metzo deals and the takeover of Amalgamated Banks of South Africa (ABSA)—one of the country's "big four" banks-by Barclays of the United Kingdom, and the purchase by Vodafone of a further 15% stake in the mobilephone operator, Vodacom. The Barclays-ABSA transaction is estimated to have boosted FDI inflows by about \$5 billion in the third quarter of 2005, and Vodafone's purchase of the additional shares in Vodacom by \$2.4 billion.

Barclays' purchase is the largest single FDI inflow into South Africa since the transition to multiparty rule in 1994. The inflows from both Barclays and Vodafone have stimulated foreign interest in South Africa and signal a vote of confidence for the country's political and economic prospects for the medium and long term. The United Kingdom has been the largest investor with almost

half of the total, followed by the United States, Germany, the Netherlands, Malaysia, and Switzerland. Manufacturing and business services gained the lion's share of FDI, led by telecommunications; major investors included Petronas, SDC Communications, Dow Chemicals, Telecom Malaysia, Coca-Cola, and Lafarge.

³⁹ECONOMIC DEVELOPMENT

The recession of 1989 to 1993 was provoked by a drop in investment from 24% to 15%. With the inauguration of multiracial government in 1994, this investment was restored from about \$13 billion in 1994 to about \$18 billion in 1998, creating new jobs and generating growth. Tremendous changes in the structure of the economy are required as well to relieve the pressures of poverty and inequality which resulted from apartheid. A realistic strategy that attends to popular expectations and aspirations as well as to sound economic principles will look to reducing tariffs and other restrictive practices, linking wages and output, ending exchange controls, reforming taxes, and optimizing welfare allocations. The government implemented a Growth, Employment, and Redistribution (GEAR) plan to cover the years 1996-2000. The plan was successful in bringing macroeconomic stability to the country, but formal employment continued to decline, and wealth remained unequally distributed along racial lines.

South Africa has what may be called a dual economy—one comparable to industrialized nations and another comparable to developing countries. Trade liberalization increased from the early 1990s to the early 2000s. The Mbeki government in 2003 maintained a cautious fiscal policy, but due to the global economic slowdown, growth remained at 2.6% (it was forecast to rise to 3.5% in 2004). The government's monetary policy was geared to bring inflation down to the Reserve Bank's target of 3–6% by the end of 2004. This was clearly achieved as inflation was estimated at 4.3% in 2004 and 4% in 2005.

The government continues to be committed to responsible fiscal management while increasing spending on infrastructure, social services and socio-economic "upliftment" programs. Revised real GDP figures indicate that the economy has grown more rapidly and is larger than had previously been estimated, and growth for 2005 is now estimated to rise by 5%, from 4.5% in 2004. Inflation has steadily declined.

However, unemployment in 2004 was estimated at 26.2%, but unofficial sources place it at around 41%. The government adopted plans to encourage development in specific regions and in small and medium enterprise development, in part to promote growth and the creation of jobs. South Africa is a member of the Southern African Customs Union (SACU) and the Southern African Development Community (SADC).

⁴⁰SOCIAL DEVELOPMENT

South Africa has a comprehensive system of social legislation, which includes unemployment insurance, workers' compensation, old age pensions, disability pensions, war veterans' pensions, pensions for the blind, maternity grants, and family allowances. The first statutory benefits were initiated in 1928, and the current system was updated in 2004. The cost of most of these benefits is borne by the national government, but the cost of industrial accident insurance is borne by employers, while contributions to the unemployment insurance fund are made by employers, employ-

ees, and the government. The retirement age is 65 for men and 60 for women. Sickness and maternity benefits both pay 45% of weekly earnings; maternity benefits are payable up to a total of 26 weeks. The government funds assistance to families of limited means.

The ANC government of national unity sought to provide more social services for its black constituents within the constraints of a weakened economy. Its top priorities are housing, health, education, and the creation of more jobs in the formal economic sector.

Despite legal protection, sex discrimination is still widespread, especially in connection with economic issues including wage disparity, credit access and property rights. Domestic abuse is widespread, and victims who seek redress are not treated adequately by law enforcement, medical personnel, or the judicial system. The incidence of rape is extremely high due to general lack of security and the prevailing attitude condoning violence against women. There are many governmental and nongovernmental organizations monitoring and promoting human rights for women.

Although South Africa's human rights record has improved, there are continued reports of detainees dying in custody. Criminal activity is widespread, and vigilante and mob justice is increasing. Prison conditions are harsh.

⁴¹HEALTH

As of 1992, the South African government increased its spending in the public and private sectors of health care. South Africa's governmental policy has been directed toward a more streamlined and equitable public health service to bridge the country's social and ideological divisions. Emphasis on better health care resulted in numerous projects to expand and modernize existing hospitals and clinics, as well as build new ones. There was also emphasis on preventive health care, as well as a greater demand for laboratory analysis and therapeutic equipment and disposables. Most electronic and high-tech equipment is imported. Provincial administrations maintain most major hospitals and receive subsidies from the national government. Hospital care is free for those unable to bear the costs, but medical treatment is generally conducted on a private basis.

About 80% of doctors take care of urban citizens. Large sectors of the population live in conditions nearer to those of a developing country. There are 684 hospitals, with Baragwanath Hospital near Johannesburg the largest in southern Africa. As of 2004, there were an estimated 69 physicians, 388 nurses, 10 dentists, and 24 pharmacists per 100,000 people. Chains of independent hospitals have been established. Total health care expenditure was estimated at 7.2% of GDP.

There are medical schools at the universities of Cape Town, Stellenbosch, Witwatersrand, Pretoria, Natal, and the Orange Free State. Between 1959 and 1994, most black medical students attended the medical school at the University of Natal. In addition, the Medical University of Southern Africa (near Pretoria) was opened for black students in 1978. Following the introduction of democracy in 1994, the government sought to reverse the discrimination against blacks by building 780 community clinics by the year 2000. However, the money to fund these clinics comes from the medical school budgets funded publicly. The South African Institute for Medical Research in Johannesburg is well known

for its studies of silicosis and other diseases to which mine workers are subject.

The HIV/AIDS epidemic in South Africa is among the worst in the world. As of 2004, there were approximately 5,300,000 people living with HIV/AIDS in the country, the highest number of any nation. The HIV/AIDS prevalence was 21.50 per 100 adults in 2003. There were an estimated 370,000 deaths from AIDS in 2003. An increasing percentage of those infected are infants and young children and it is estimated that nearly one-fourth of pregnant women are HIV positive, although the rate of infection varies widely among provinces. In some hospitals more than one-third of the beds are occupied by AIDS patients.

Aside from HIV/AIDS, other prevalent infectious diseases reported in South Africa include tuberculosis, measles, typhoid, malaria, and viral hepatitis. Leprosy had been reduced to less than 1 per 100,000, but malaria and tuberculosis still cause serious problems. About 52% of the male and 16% of the female populations over age 15 smoked in 1995. Between 1983 and 1992, there were about 15,000 deaths due to political and ethnic violence.

As of 2002, the crude birth rate and overall mortality rate were estimated at, respectively, 20.6 and 18.9 per 1,000 people. Average life expectancy was 43.27 years in 2005. Infant mortality in 2005 was 61.81 per 1,000 live births and the maternal mortality rate was estimated at 340 per 100,000 live births. Children up to one year of age were immunized against tuberculosis, 95%; diphtheria, pertussis, and tetanus, 73%; polio, 73%; and measles, 76%.

⁴²HOUSING

In the late 1990s, there was an explosive growth of shacks and shantytowns surrounding South Africa's major urban areas. In 1994 the housing backlog was estimated to be 1.2 million homes for the black population, while there is a surplus of white housing units of 83,000. This backlog and demand translated into the need to build 250,000 dwelling units a year in the last years of the 20th century, or roughly 1,000 units per working day; however, only about one-tenth of that number—25,000 dwelling units—were built each year, leaving the country with a serious housing shortage. Most of the black townships and squatter settlements lack the basic infrastructure and services of water, sewage, and electricity. Efforts to solve South Africa's housing problem must focus not only on construction, but on servicing current and prospective sites by building roads and providing electricity, sanitation, and water.

At the 2001 census, there were about 11,205,705 households counted, which translates into about the same number of dwelling units. About 55.6% of all households were living in what was described as a house on a separate stand; 16% of all households were living in shacks. Some 32.3% of all households had access to piped water inside their dwelling. Another 29% had piped water in their yard. Nearly 52% of all dwellings had some type of flush toilet. Another 27% used pit latrines.

⁴³EDUCATION

The challenge facing the post-apartheid government has been to create an educational system that provides quality education to all citizens of South Africa. The educational legacy left by the apartheid government has not been easy to dismantle. Literacy rates among blacks remain low, and educational facilities in the town-

ships and rural areas need to be upgraded. During the apartheid government, education for whites was free and compulsory between the ages of 7 and 16 while attendance was not generally compulsory for blacks. Adult literacy was close to 100% for whites and about 50% for blacks in the mid-1980s.

After the Soweto riots of 1976, the national government increased expenditures for black education, and black student enrollment did rise sharply. The government reported by the early 1990s that primary and secondary schools enrolled about one million white students; 5.8 million blacks; 900,000 colored; and 300,000 Asians.

The Government of National Unity established a National Ministry of Education in 1994 and an educational system comprised of nine provincial subsystems was developed. National policies set clear educational guidelines, and the Provincial Legislatures have been accorded significant authority in setting specific priorities and policies for that province.

In 1995, President Mandela launched the Presidential Lead Project on Developing the Culture of Learning and Teaching. The program revised school governance structures, increasing school attendance and renovating hundreds of schools around the country.

Education is now compulsory for nine years, which is covered by six years of primary school and three years of junior secondary school. Students may then enter either a two-year technical school program or a three-year general senior secondary program. In 2001, about 35% of all six-year-olds were enrolled in some type of preschool program. Primary school enrollment in 2003 was estimated at about 89% of age-eligible students. In 2001, secondary school enrollment was about 62% of age-eligible students. It is estimated that about 98% of all students complete their primary education. The student-to-teacher ratio for primary school was at about 34:1 in 2003; the ratio for secondary school was about 30:1.

South Africa has 21 universities and 15 technikons that provide tertiary level vocational training. In 2003, it was estimated that about 15% of the tertiary age population were enrolled in tertiary education programs. The adult literacy rate for 2004 was estimated at about 82.4%, with 84% for men and 80.9% for women.

As of 2003, public expenditure on education was estimated at 5.3% of GDP, or 18.5% of total government expenditures.

⁴⁴LIBRARIES AND MUSEUMS

The National Library of South Africa is made up of two branches: in Pretoria (formerly known as the State Library, 787,000 volumes) and in Cape Town (formerly known as the South African Library, 750,000 volumes). The University of Witwatersrand's main collection holds over one million volumes. Major public libraries are located in Johannesburg (850,000 volumes) and Cape Town (1.4 million volumes).

The Kaffrarian Museum in King William's Town has imposing collections of indigenous animals. The National Museum in Bloemfontein contains an ictidosaur skeleton and the Florisbad human fossil skull. The East London Museum houses the first coelacanth to be caught (the entire family had previously been thought to be extinct). The South African National Gallery is in Cape Town. Founded in 1871, it houses an extensive European collection and well as one of Africa's finest collections of contemporary African art. The South African Cultural History Museum

is also in Cape Town, as is the Castle Military Museum, which opened in 1995. Robben Island, 12 kilometers from Cape Town, is a former prison and is now a museum. Johannesburg has several archaeological museums as well as the University Art Galleries of the University of Witwatersrand. Pretoria houses the Kruger Museum, chronicling the life of Paul Kruger; the Natural Cultural History Museum; and the Museum of Anthropology and Archaeology.

⁴⁵MEDIA

The government operates the postal, telegraph, and telephone services through the Department of Posts and Telecommunications. In 2003, there were an estimated 107 mainline telephones for every 1,000 people. The same year, there were approximately 364 mobile phones in use for every 1,000 people.

The South African Broadcasting Corp. (SABC), a semigovernmental organization, offers transmissions in English, Afrikaans, and nine Bantu languages. It derives its income from listeners' licenses and from its commercial services. External broadcasting services are operated by the Voice of South Africa. The country's first television service was begun in January 1976 under government auspices. In 1981 a separate channel began broadcasting in native languages. There are several privately held television and radio stations. As of 1999, there were 15 AM and 164 FM radio stations and 556 television broadcast stations, with transmissions in English, Afrikaans, and four Bantu languages. In 2003, there were an estimated 336 radios and 177 television sets for every 1,000 people. The same year, there were 72.6 personal computers for every 1,000 people and 68 of every 1,000 people had access to the Internet. There were 909 secure Internet servers in the country in 2004.

The English and Afrikaans populations have their own newspapers, distinguished not only by language but also by the variety and slant of news. Nearly all newspapers in South Africa are published by members of the Newspaper Press Union (NPU). Its main function is to hear and decide complaints against the press in cases where the complaints do not fall under the jurisdiction of the courts. The Media Council, established by the NPU, seeks to maintain editorial standards and to deal with infringements of the NPU press code. The largest daily newspapers (with language of publication and 2002 circulations) are: *The Sowetan* (English, 225,000), *The Star* (English, 162,316), *Beeld* (Afrikaans, 111,958), *Die Burger* (Afrikaans, 105,841), *Cape Argus* (English, 85,000), and *The Daily News* (English, 71,600).

The three largest-circulation Sunday newspapers are the English-language *Sunday Times* (458,000) and *Sunday Tribune* (113,000) and the Afrikaans-language *Rapport* (353,000). *Ilanga* and *Umafrika* are Zulu-language weeklies. About 150 local newspapers appear weekly or biweekly. Magazines and general periodicals are divided equally between Afrikaans and English.

The constitution provides for free speech and a free press, and the government now is said to respect these rights. News coverage and editorial opinion is vigorous and unfettered.

⁴⁶ORGANIZATIONS

The cooperative movement began before the consummation of the Union, concentrating then as now on marketing agricultural produce. The movement's rapid advance, however, dates from 1922, when the first Cooperative Societies Act was passed. Every branch of farming has its own associations, to which about 75% of all farmers belong; these groups are affiliated with provincial organizations, which, in turn, are members of the South African Agricultural Union. The Agricultural Research Council is an important group for the advancement of the farming industry. Other similar groups include the Sugar Milling Research Institute, the South African Sugarcane Research Institute, and the ARC-Institute for Tropical and Subtropical Crops.

The South African Federated Chamber of Industries is the chief employers' organization. The Association of Chambers of Commerce (ASSOCOM) was formed in 1892 to promote commerce and industry in South Africa. In 1990 the South African Chamber of Business (SACOB) was formed by the merger of the Association of Commerce and Industry and the South African Federated Chamber of Industries. One hundred and two chambers of commerce and industry are members of SACOB.

To provide special aid to Afrikaans-speaking businesspeople, the Afrikaanse Handelsinstituut was established in Pretoria in 1942. It now assists all Afrikaner businesses involved in commerce, finance, and mining. Membership is offered if at least half the capital of a firm is owned by Afrikaners.

The Royal Society of South Africa, founded in 1877, is the leading scholarly organization. The South African Academy of Science and Arts was founded in 1909 and is based in Arcadia. The Geological Society of South Africa (founded in 1895) has published important research in its transactions, and its influence extends beyond South Africa. The African Music Society, an international organization that specializes in the recording of music of all parts of Africa, has its headquarters near Johannesburg. Shakespeare Society of Southern Africa is based in Grahamstown. Other organizations have been established for studies in Afrikaans, archaeology, economics, medicine, technology, and other fields. Groups for hobbyists and other amateur actives are also available, such as the All Breeds Cat Club, the Cape Lancia Club (a car club), and the Federation of Rose Societies of South Africa (R.O.S.A).

Organizations dedicated to health and welfare include the Association of Societies for Occupational Safety and Health, Health Systems Trust–South Africa, the South African Medical Research Council, the Democratic Nursing Organization of South Africa, and the Colleges of Medicine of South Africa. The South African Medical Association promotes research and education on health issues and works to establish common policies and standards in healthcare. There are several other associations dedicated to research and education for specific fields of medicine and particular diseases and conditions, such as the Cancer Association of South Africa and Diabetes South Africa.

There are a number of sports associations throughout the country. National youth organizations include the ANC Youth League, Girl Guides Association of South Africa, Junior Chamber, National Catholic Federation of Students, YMCA/YWCA, South African Scout Association, South African Student Congress, South African Young Christian Workers, and Youth for Christ. Sports associations promote amateur competition among athletes of all ages for a variety of pastimes.

Women's organizations include the ANC Women's League, the African Gender Institute, National Council of Women of South Africa, the Nisaa Institute for Women's Development, and pro-

grams through the Office on the Status of Women. Black Sash Trust is an organization, primarily of women, dedicated to promoting human rights and civil liberties through the principles of democracy.

There are several national environmental associations in the country, including Birdlife South Africa, Endangered Wildlife Trust, the Grassland Society of Southern Africa, Wildlife and Environment Society of South Africa, African Conservation Trust, and the Environmental Monitoring Group.

National organizations promoting causes of social justice include the Friedrich Naumann Foundation—Africa Regional Office and the Legal Resources Centre. There are national chapters of the Red Cross Society, Caritas, Habitat for Humanity, the Society of St. Vincent de Paul, UNICEF, and Amnesty International.

⁴⁷TOURISM, TRAVEL, AND RECREATION

The tourism industry is based on private enterprise, but the government oversees tourist facilities through the South African Tourist Corporation, which also promotes tourism abroad. In addition to the principal cities and many ocean beaches, popular attractions include the Kruger National Park, situated in the northeast, on the Mozambique and Zimbabwe borders, and several game reserves; the Castle of Good Hope fortress at Cape Town (built during 1666–82); and the Kimberley Mine Museum at the site of the famous Big Hole diamond mine. Entertainment facilities include symphony halls, theaters, movies, nightclubs, and discos. Among popular pastimes are golf, tennis, bowls (lawn bowling), hunting, horse racing, rugby, football (soccer), cricket, and water sports.

Foreign nationals who travel to South Africa must have a valid passport. Visas are required for visitors from all countries except the United States, Japan, Scandinavia, and most Western European and Commonwealth Countries.

There were 6.5 million visitors who arrived in South Africa in 2003. Hotel rooms numbered 52,329 with 110,479 beds and an occupancy rate of 57%. Tourism expenditure receipts totaled \$5.2 billion that year.

In 2005, the US Department of State estimated the daily cost of staying in Johannesburg at \$191; in Cape Town, \$234 per day; and other areas, \$202.

⁴⁸FAMOUS SOUTH AFRICANS

Among the most famous tribal leaders in what is now South Africa were Shaka (1773-1828), who built the Zulu into a powerful nation, and Cetewayo (d.1884), who led the Zulu in an unsuccessful war against the British in 1879. Other outstanding figures of 19th-century South Africa were Stephanus Johannus Paulus (Oom Paul) Kruger (1825-1904), president of the Transvaal and leader of the Boers, and British-born Cecil John Rhodes (1853-1902), entrepreneur and empire builder, after whom the Rhodesias (now Zambia and Zimbabwe) were named. Jan Christiaan Smuts (1870-1950), statesman and military leader, was one of the great men of the first half of the 20th century. He and two other prime ministers of Boer descent—Louis Botha (1862–1919) and James Barry Munnik Hertzog (1866-1942)-attempted to merge the two white nationality groups in a common loyalty to the British Commonwealth. Daniel François Malan (1874–1959), an Afrikaner Nationalist leader, led his party to victory in 1948 and served as prime minister (1948-54) when South Africa's racial separation policies were codified. Hendrik Frensch Verwoerd (1901–66), Nationalist prime minister from 1958 until his assassination, vigorously enforced separate development of the races and created the black homelands. His successor, Balthazar Johannes Vorster (1915–83), served as prime minister from 1966 until his elevation to the presidency in 1978; he resigned in the following year because of a political scandal. Pieter Willem Botha (b.1916) became prime minister in 1978 and president in 1984. Frederik Willem de Klerk (b.1936) was the last state president of apartheid South Africa, serving from 1989 to 1994.

Among the best-known South African writers in the English language was Olive (Emily Albertina) Schreiner (1855-1920), whose Story of an African Farm has become a classic. A collection of short stories about Afrikaner farmers, The Little Karoo, by Pauline Smith (1882-1957), is regarded as a masterpiece. South African authors of novels and short stories such as Sarah Gertrude Millin (Liebson, b. Russia, 1889–1968), Alan Stewart Paton (1903-88), Sir Laurens Van der Post (1906-96), Peter Abrahams (b.1919), Ezekiel Mphahlele (b.1919), Nadine Gordimer (b.1923), Dan Jacobson (b.1929), and John M. Coetzee (b.1940) have won considerable attention in the United Kingdom and the United States. Ignatius Roy Dunnachie Campbell (1901-57) was an eminent South African poet, and his friend William Charles Franklyn Plomer (1903-73) was a highly regarded novelist, poet, essayist, and critic. Athol Fugard (b.1932) has written internationally acclaimed plays about South African race relations.

Well-known authors and poets in the Afrikaans language are Cornelis Jacob Langenhoven (1873–1932), author of the national anthem; Christian Frederick Louis Leipoldt (1880–1947); N.P. van Wyk Louw (1906–70); the poet, playwright, and critic Uys Krige (1910–87), who also wrote in English; and André Brink (b.1935). Eugène Nielsen Marais (1871–1936), a journalist, lawyer, poet, and natural historian, was an outstanding student of animal and insect behavior. Breyten Breytenbach (b.1939) has earned international recognition as an important Afrikaans poet; he served seven years in prison (1975–82) after pleading guilty to a passport violation and to illegal contacts with an African political group.

V. (J.E.A.) Volschenck (1853–1935) is sometimes called the "father of South African art," and Anton Van Wouw (b.Netherlands, 1862–1945) is called the "doyen" of South African sculpture. Other artists include the painters Robert Gwelo Goodman (b.England, 1871–1939), Jacob Hendrik Pierneef (1886–1957), and Walter W. Battiss (b.England, 1906–82), also an authority on Bushman art; and sculptor Coert Laurens Steynberg (1905–82).

Other noted South Africans are historian George McCall Theal (b.Canada, 1837–1919); the physical anthropologist Raymond Arthur Dart (b.Australia, 1893–1988); Clement Martyn Doke (b.England, 1893–1983), an authority on Bantu philology; the social anthropologist Isaac Schapera (1905–86); Louis Franklin Freed (b.Lithuania, 1903–81), a specialist on tropical diseases; and pioneer open-heart surgeon, Christiaan Neething Barnard (1922– 2001). Lord Henry de Villiers of Wynberg (1842–1914) was chief justice of Cape Colony and of the Union of South Africa.

South Africa's first Nobel Prize winner (for peace in 1961) was Chief Albert John Luthuli (1898–1967), a former president of the ANC, who maintained a policy of nonviolence and of cooperation between whites and blacks. Desmond Mpilo Tutu (b.1931), the secretary general of the South African Council of Churches

during 1979–84 and an outspoken foe of apartheid, received the 1984 Nobel Prize for peace. As archbishop of Cape Town, he became the Anglican primate for southern Africa in 1986. Nelson R. Mandela (b.1918), a prominent leader of the ANC, was sentenced to life imprisonment in 1964; his release was a principal demand of antigovernment activists. He became South Africa's first president elected in fully-representative democratic elections. Oliver Tambo (1919–93), the president of the ANC since 1977, directed the group from exile. Another outspoken critic of the government was the Rev. Allan Boesak (b.1945), a UDC founder and the former president of the World Alliance of Reformed Churches. More conciliatory toward the regime was Gatsha Buthelezi (b.1928), the chief of the Zulu people, who heads the Inkatha movement.

⁴⁹DEPENDENCIES

South Africa has no territories or colonies. South Africa once maintained a civil administration and a military presence in Namibia (South West Africa). Namibia, a sovereign state, is discussed under its own heading elsewhere in this volume.

⁵⁰BIBLIOGRAPHY

- Ballard, Sebastian. South Africa Handbook 2000. 4th ed. Bath: Footprint, 1999.
- Black, David R., and Larry A. Swatuk (eds.). *Bridging the Rift: The New South Africa in Africa*. Boulder, Colo.: Westview Press, 1997.
- Buthelezi, Gatsha. *South Africa: My Vision of the Future.* London: Weidenfeld and Nicolson, 1990.
- Crankshaw, Owen. Race, Class, and the Changing Division of Labor under Apartheid. New York: Routledge, 1997.
- Fox, Roddy and Kate Rowntree. *The Geography of South Africa in a Changing World*. Oxford, Eng.: Oxford University Press, 1999.
- Guest, Emma. Children of AIDS: Africa's Orphan Crisis. Sterling, Va.: Pluto Press, 2001.
- Juckes, Tim J. Opposition in South Africa: The Leadership of Z. K. Matthews, Nelson Mandela, and Stephen Biko. Westport, Conn.: Praeger, 1995.

- Kamoche, Ken M. (ed.). *Managing Human Resources in Africa*. New York: Routledge, 2004.
- Kanfer, Stefan. The Last Empire: De Beers, Diamonds and the World. New York: Farrar Straus Giroux, 1993.
- Keegan, Timothy J. Colonial South Africa and the Origins of the Racial Order. Charlottesville: University Press of Virginia, 1996.
- Lawson, George. Negotiated Revolutions: The Czech Republic, South Africa and Chile. Burlington, Vt.: Ashgate, 2005.
- Lemon, Anthony (ed.). *The Geography of Change in South Africa*. New York: J. Wiley, 1995.
- Mandela, Nelson. *The Struggle Is My Life*. Rev. ed. New York: Pathfinders, 1986.
- McElrath, Karen (ed.). *HIV and AIDS: A Global View*. Westport, Conn.: Greenwood Press, 2002.
- Robinson, Jennifer. *The Power of Apartheid: State, Power, and Space in South African Cities.* Boston: Butterworth-Heinemann, 1996.
- Rotberg, Robert I. Ending Autocracy, Enabling Democracy: The Tribulations of Southern Africa, 1960–2000. Cambridge, Mass.: World Peace Foundation, 2002.
- Saunders, Christopher and Nicholas Southey. *Historical Dictionary of South Africa*. 2nd ed. Lanham, Md.: Scarecrow, 2000.
- Summers, Randal W., and Allan M. Hoffman (ed.). *Domestic Violence: A Global View*. Westport, Conn.: Greenwood Press, 2002.
- Thompson, Leonard Monteath. *A History of South Africa*. Rev. ed. New Haven: Yale University Press, 1995.
- Waldmeir, Patti. Anatomy of a Miracle: The End of Apartheid and the Birth of the New South Africa. New York: W.W. Norton, 1997.
- Worden, Nigel. *The Making of Modern South Africa: Conquest, Segregation and Apartheid.* Cambridge, Mass.: Blackwell, 1995.
- Zeilig, Leo and David Seddon. *A Political and Economic Dictionary of Africa*. Philadelphia: Routledge/Taylor and Francis, 2005.





SUDAN

Republic of the Sudan *Jumhuriyat as-Sudan*

CAPITAL: Khartoum

FLAG: The national flag consists of a tricolor of red, white, and black horizontal stripes, with a green triangle at the hoist.

ANTHEM: Jundi al-Allah (Soldiers of God).

MONETARY UNIT: The Sudanese dinar (sd) is a paper currency of 100 piasters (qurush) or 1,000 milliemes. sd1 = \$0.00405 (or \$1 = sd247.17) as of 2005.

WEIGHTS AND MEASURES: The metric system is the legal standard, but a highly diverse system based on Egyptian and British standards is in local use.

HOLIDAYS: Independence Day, 1 January; Unity Day, 3 March; Uprising Day, 6 April; Decentralization Day, 1 July; Christmas, 25 December. Movable Muslim religious holidays include the 1st of Muharram (Muslim New Year), 'Id al-'Adha', and Milad an-Nabi.

TIME: 2 PM = noon GMT.

¹LOCATION, SIZE, AND EXTENT

Situated in northeast Africa, Sudan is the largest country on the continent, covering an area of 2,505,810 sq km (967,499 sq mi), with a length of 2,192 km (1,362 mi) SSE–NNW and a width of 1,880 km (1,168 mi) ENE–WSW. Comparatively, the area occupied by Sudan is slightly more than one-quarter the size of the United States. It is bounded on the N by Egypt, on the NE by the Red Sea, on the E by Eritrea and Ethiopia, on the s by Kenya, Uganda, and the Democratic Republic of the Congo (DROC), on the W by the Central African Republic and Chad, and on the NW by Libya.

The Anglo-Egyptian Agreement of 19 January 1899 established the parallel of 22°N as the international boundary between Egypt and Sudan. In 1902, however, a special administrative boundary was delineated between the Nile and the Red Sea, in order to facilitate the administration of nomadic tribes and to maintain the continuity of certain tribal areas in the border region. In 2001, the countries agreed to discuss the creation of an "area of integration" for this overlapping territory and both governments agreed to withdraw military forces from the region. The Egypt-Sudan boundary west of the Nile runs 892 km (554 mi); east of the Nile, the international boundary is 383 km (238 mi), and the administrative boundary is 357 km (222 mi). Including this administrative line, Sudan's total boundary length is 8,550 km (5,313 mi).

Sudan's capital city, Khartoum, is located in the northeast central part of the country.

²TOPOGRAPHY

The greatest part of Sudan is a vast plain traversed by the northward-flowing Nile River and its tributaries. Widely separated mountain chains and many hilly areas often reach altitudes of more than 2,000 m (6,500 ft). The highest elevation is at Mount Kinyeti 3187 m (10,456 ft) along the southern border with Ugan-

da. The northern area is mainly desert, including the Nubian Desert, with rock at or near the surface covered by thin soils of low fertility. The western undulating sandy wastes merge into the Red Sea Hills to the east. Regions of swampland lie in the south.

The dominating geographic feature is the Nile River, formed near Khartoum by the confluence of the Blue Nile and White Nile rivers. There are natural harbors at Port Sudan (Bur Sudan) and Suakin on the Red Sea.

³CLIMATE

In the northern plains and desert region, average temperatures range from 32°C (90°F) in winter (November to February) to 42°C (108°F) in summer (March to June); the hottest months are May and June. In the central and southern regions, average temperatures are 27° to 29°C (80° to 85°F). Rainfall decreases from south to north, the annual average varying from 120 cm (47 in) in the south to less than 10 cm (4 in) in the north; the rainy season is from July to September. Climatic hazards—sandstorms in the northern deserts and flooding rains in the central belt—often interfere with railroad traffic. The most temperate climate occurs in the Red Sea Hills.

⁴FLORA AND FAUNA

The acacia desert shrub and acacia short-grass shrub grow in the northern desert and the grasslands of the west. The broad-leafed tropical woodland and forest region is for the most part in the southwest, where areas of luxuriant growth and closed forests are found; grass covers much of the steppe area of the southeast. Date palms line the banks of the Nile. Wildlife includes most of the mammals, birds, and reptiles common to central Africa. Many varieties of fish are found in the rivers and in the coastal waters of the Red Sea. As of 2002, there were at least 267 species of mammals,

280 species of birds, and over 3,100 species of plants throughout the country.

⁵ENVIRONMENT

A shortage of potable water inhibits agriculture, animal husbandry, and human settlement in much of Sudan. Sudan has 30 cu km of renewable water resources, of which 96% of the annual withdrawal is used for farming and 2% is used for domestic purposes. Serious health problems are caused by diseases carried in the water supply; Only about 64% of the nation's rural dwellers and 78% of its city dwellers have access to improved water sources. The water on the nation's coasts is also polluted by industrial by-products, oil, and sewage. Sudan's cities produce about 1.1 million tons of solid waste per year. The nation's agricultural land is threatened by the advance of the desert. Government agencies vested with environmental responsibilities include the National Committee for Environment (within the National Council for Research) and the ministries of agriculture, natural resources, irrigation, energy, and health.

Due to uncontrolled hunting, the nation's wildlife is threatened. In 2003, about 5.2% of the total land area was protected, including Dinder National Park, which is listed as a Ramsar wetland site. According to a 2006 report issued by the International Union for Conservation of Nature and Natural Resources (IUCN), the number of threatened species included 16 types of mammals, 10 species of birds, 2 types of reptiles, 8 species of fish, 2 species of other invertebrates, and 17 species of plants. Threatened species included the waldrapp, northern white rhinoceros, Tora hartebeest, slender-horned gazelle, and hawksbill turtle. The Sahara oryx has become extinct in the wild.

⁶POPULATION

The population of Sudan in 2005 was estimated by the United Nations (UN) at 40,187,000, which placed it at number 30 in population among the 193 nations of the world. The country has conducted four censuses of population since 1956; however, the most recent (1993) did not include the southern part of the country. As of 2006, plans for the fifth census were delayed due to the ongoing civil unrest. In 2005, approximately 2% of the population was over 65 years of age, with another 44% of the population under 15 years of age. There were 101 males for every 100 females in the country. According to the UN, the annual population rate of change for 2005–2010 was expected to be 2.7%; international organizations were attempting to support government efforts to reduce the fertility rate, which stood at 4.8 births per woman in 2005. The projected population for the year 2025 was 61,339,000. The population density was 16 per sq km (42 per sq mi).

The UN estimated that 36% of the population lived in urban areas in 2005, and that urban areas were growing at an annual rate of 3.85%. The capital city, Khartoum, had a population of 4,286,000 in that year. Other major cities include Port Sudan (the only modern seaport), Wad Madanī, Al Ubayyid (the principal city of central Sudan), and 'Atbarah.

⁷MIGRATION

Many Sudanese were working abroad in the mid-1990s, chiefly in Saudi Arabia and other Persian Gulf countries but also in Libya. Although their remittances were significant for the Sudanese economy, the absence of these workers, many of them skilled, constituted a "brain drain" of serious proportions. Perhaps 200,000 were expelled from Persian Gulf countries in 1991 because Sudan supported Iraq in the Gulf war.

As a result of the Sudanese government fighting the Sudanese People's Liberation Army in the south, there were still 209,000 Sudanese refugees in Uganda, 110,000 in the DROC, 78,000 in Ethiopia, 28,000 in Kenya, and 27,000 in the Central African Republic in June 1997.

Since the 1970s, the Sudanese government has welcomed refugees as a result of war or famine. As a result of the United Nations High Commissioner for Refugees (UNHCR) repatriation programs, 25,000 Eritreans and 62,000 Ethiopians were sent home in 1994 and 1995. The total number of migrants in 2000 was 780,000, including 415,000 refugees. In 2004 Sudan experienced a political and humanitarian crisis; a severe drought coupled with genocide in Darfur as the government supported Arab militias against Black Sudanese. Over 50,000 people died and 1.6 million Black Sudanese were displaced. The UN labeled Sudan the "world's worst humanitarian crisis" in 2004. At the end of 2004, Sudan was hosting 141,588 refugees, mainly from Eritrea, Ethiopia, Chad, and Uganda. In that same year there were 4,271 asylum seekers and 290 returned refugees. However, there were also 662,302 internally displaced persons who were at a camp in West Darfur, and another 37,416 former Eritrean refugees in Sudan. In 2005, the net migration rate was an estimated -8.78 migrants per 1,000 population. Worker remittances in 2003 amounted to \$1.2 billion.

⁸ETHNIC GROUPS

Indigenous Sudanese include Nilotic or Negroid peoples, of whom the Dinka form the largest portion, and constitute about 52% of the national population; Arabs account for an estimated 39% of the population and Beja for 6%. In all, there are nearly 600 ethnic groups. Foreigners constitute 2% of the total populace; other groups another 1%.

⁹LANGUAGES

Arabic, the official language, is the mother tongue of about half the population. Besides standard Arabic, Nubian and Ta Bedawie are also commonly spoken. English is used widely, in many cases serving as a lingua franca among the southern tribes. In all, more than 400 diverse dialects of Nilotic, Nilo-Hamitic, and Sudanic languages are spoken.

¹⁰RELIGIONS

The state religion is Islam, whose adherents, primarily Sunni, account for about 65% of the population; most of them live in the north. As an important transit station for Mecca-bound African pilgrims, Sudan remains intimately linked with the Islamic world. Among the Muslims, religious brotherhoods (tarigat) play an important role in sectarian and communal life. The two most popular brotherhoods are the Ansar, which is closely associated with the Umma Party, and the Khatimia, which is associated with the Democratic Unionist Party.

About 25% of the population are practitioners of traditional indigenous religions. About 10% of the population are Christians, particularly in the south, where Christianity is reported to be growing rapidly. Most of the Christian community are professed



LOCATION: 23° to 3° N; 22° to 38° E. BOUNDARY LENGTHS: Egypt 1,273 kilometers (789 miles); Red Sea coastline, 853 kilometers (529 miles); Eritrea, 605 kilometers (376 miles); Ethiopia, 1,606 kilometers (998 miles); Kenya, 232 kilometers (144 miles); Uganda, 435 kilometers (270 miles); Democratic Republic of the Congo (DROC), 628 kilometers (390 miles); Central African Republic, 1,165 kilometers (724 miles); Chad, 1,360 kilometers (845 miles); Libya, 383 kilometers (238 miles).

TERRITORIAL SEA LIMIT: 12 miles.

Roman Catholics. Greek Orthodox, Coptic, and Anglican Christians are found in small numbers in towns. There is reported evidence, however, that many Christians continue to practice elements of traditional indigenous religions.

The 1973 constitution guaranteed unrestricted freedom of religion, but Islam was cited as the official religion. Christian mission schools in the south were nationalized in 1957 and foreign missionaries were expelled from the south in 1963–64. At present, religious organizations are subject to the 1994 Societies Registration

Act, which replaced the controversial 1962 Missionary Societies Act. Theoretically, it allows churches to engage in a wider range of activities; however, churches are subject to the same restrictions placed on nonreligious corporations. Religious groups must be registered and approved in order to be recognized or gather legally.

The civil war that resumed in 1983 is largely religious. The government is dominated by northern Muslims while southern rebel groups are mostly Christians and traditionalists. The govern-

ment, which claims Islam as the state religion, supports adherence to Shariah (Islamic) law and has declared a jihad, or holy war, against the rebel factions. The primarily Christian rebel group, the Sudan People's Liberation Movement (SPLM) supports a secular government, but seems willing to allow Shariah law in the northern states.

The government and Muslim majority continue to discriminate against and persecute non-Muslims. Many non-Muslims have been fired from jobs in civil service and non-Muslim business owners are often harassed and discriminated against in matters of government contracts and trade licenses. Students of Christian schools are often kept from completing their compulsory military service, which is required in order to move on to the university. Many Muslim employers do not allow Christian employees time off to attend Sunday worship services. Throughout the civil war, several non-Muslim women and children have been captured by Muslims, sold into slavery and forced to convert to Islam. Conversion from Islam to any other religion is punishable by death.

¹¹TRANSPORTATION

With the exception of a few interurban bus lines and taxi systems, all land, sea, river, and air transportation facilities are owned by the state. As of 2004, the country's 5,995 km (3,725 mi) of railroad track (all of it narrow gauge) linked most of the main towns of Sudan. The principal terminals are: Khartoum and Port Sudan in the east; Wadi Halfa' in the north (on the Egyptian border); Al Ubayyid in the center of the country; Nyala in the west; and Waw in the south. 'Aţbarah on the Nile River (north of Khartoum) is an important junction and seat of the central administration, repair shops, and equipment-manufacturing plants of the Sudan Railways Corp.

In 1966, a bridge linking Khartoum North and Omdurman, and the enlargement of the bridge on the White Nile between Khartoum and Omdurman were completed, facilitating the circulation of traffic around these three towns. A major road (1,197 km/744 mi) linking Port Sudan with Khartoum was completed in 1980. In 2002, the overall road system totaled 11,900 km (7,395 mi), of which 4,320 km (2,684 mi) were paved. As of 2003, there were 37,100 passenger cars and 47,465 commercial vehicles.

Sudan, as of 2004, had 4,068 km (2,530 mi) of navigable inland waterways, of which 1,723 km (1,072 mi) on the Blue and While Nile rivers are open year round. River transport services link many communities. The White Nile route between Kusti and Juba (1,436 km/892 mi) is of crucial importance. Port Sudan, on the Red Sea, is primarily a cargo port, handling all of Sudan's cotton exports as well as most food imports. Passenger traffic is insignificant except for Mecca-bound pilgrims. A small Sudanese merchant marine was founded with assistance from the former Yugoslavia. As of 2005, it had two vessels (a cargo ship and a livestock carrier) of 1,000 GRT or more, totaling 20,466 GRT.

There were an estimated 75 airports in 2004. In 2005, a total of 14 had paved runways, and there was also one heliport. The international airport is at Khartoum. The state-owned Sudan Airways Corp., founded in 1947, links the main cities and provides extensive international service. Flights to the south were suspended in the mid-1980s because of the civil war. In 2003, about 421,000 passengers were carried on scheduled domestic and international flights.

¹²HISTORY

The salient events in recorded Sudanese history occurred in the northern half of the country. The kingdom of Kush (or Cush), rich in gold and iron and sustained by irrigation from the Nile floodwaters, broke away from Egyptian rule about 1000 BC. It became a separate kingdom, with its capital at Napatan, and developed under the pervasive influence of Egyptian culture. It conquered Egypt for a time (736–657 BC), moved its capital to Meroe (now Merowe) in 538 BC, and was destroyed about AD 350 by the Aksumite (or Axumite) Empire in Ethiopia.

Following the fall of Kush, two successor kingdoms arose: Maqurra, in northern Sudan, with its capital at Old Dongola; and Alwa, in central Sudan, with its capital at Soba. Maqurra fell in the 15th century to an alliance of Arabs and Mamlukes from Egypt. Around the beginning of the 17th century, Alwa was conquered by an alliance of Arabs and a loose confederation of tribes ruled by the "Black Sultans" of the Funj dynasty, with their capital at Sennar. The inhabitants of the south, until the 20th century, lived in primitive tribal isolation, interrupted only by explorers and perennial slave raiding.

In the 1820s, the autonomous Ottoman viceroy of Egypt, Muhammad 'Ali, defeated the Funj sultan and brought Sudan under Turco-Egyptian rule, which lasted until 1885. By then, most of the Sudanese tribes had revolted against the harshness and corruption of the regime and rallied under the leadership of a northern shipwright, Muhammad Ahmad bin 'Abdallah. He proclaimed himself the Mahdi (Rightly Guided One), whose coming to achieve the complete victory of Islam had been prophesied in Muslim tradition. After decisively defeating a series of punitive expeditions, the Mahdi took possession of Khartoum in 1885, whereupon his troops captured and beheaded the governor, Gen. Charles Gordon, one of the British officers in the employ of Egypt. The Mahdi installed himself as head of a theocratic state, which survived until 1898, when an Anglo-Egyptian invasion force under Gen. Horatio Herbert Kitchener defeated the Mahdi's successor, the Khalifa ('Abdallah bin Muhammad), in the battle of Omdurman. British rule was set up under a nominal Anglo-Egyptian "condominium" following a French attempt to seize parts of Sudan, an effort thwarted by Kitchener at Fashoda (now Kodok) in an incident that almost provoked a war between France and Great Britain. British administration did much to restore law and order, repress slave trading, and bring modern government and economic stability to Anglo-Egyptian Sudan, as it was then called.

Sudanese nationalism erupted after World War I with Egyptian support and received its decisive impetus during World War II, when British-led Sudanese troops distinguished themselves in repelling a vastly superior Italian force. An Egyptian scheme to join Egypt and Sudan in a dual monarchy under King Faruk miscarried, as did other proposals for the "unity of the Nile Valley." Prolonged Anglo-Egyptian negotiations for agreement on a mutually acceptable form of Sudanese independence reached fruition in 1953, after Faruk was deposed.

The new Republic of the Sudan, under a parliamentary government, was proclaimed on 1 January 1956. On 17 November 1958, a military dictatorship was installed, headed by Lt. Gen. Ibrahim Abboud, commander-in-chief of the armed forces, after a bloodless coup that had the support of some party leaders. President

Abboud's military regime was overthrown on 26 October 1964, and civilian politicians ruled for the next five years.

A revolutionary council led by Col. Gaafar Mohammed Nimeiri (Ja'far Muhammad Numayri) overthrew the government in a bloodless coup on 25 May 1969 and established the Democratic Republic of the Sudan. The new government suspended the constitution, the Supreme Council of State, the National Assembly, and all political parties; the ex-president and former ministers were arrested. Nimeiri became prime minister in October 1969. On 25 May 1971, he proclaimed that Sudan would become a oneparty state, with the Sudanese Socialist Union the sole political organization. A provisional constitution was promulgated on 13 August 1971, and Nimeiri, running unopposed, was elected president in September, receiving 98.6% of the votes cast. One of Nimeiri's most significant acts was to bring an end to the sporadic civil war that had plagued Sudan since independence. A settlement with autonomist forces in the south was reached in February 1972, when negotiators for the Sudanese government and the South Sudan Liberation Front, the Anyanya rebels, agreed on a cease-fire and on autonomy for the southern provinces.

Nimeiri was reelected without opposition in 1977 and 1983, but his regime had to weather considerable turmoil both domestically and in relations with neighboring countries, especially Libya. An abortive left-wing coup attempt in July 1971 led to the execution of leading Sudanese Communists; the banning of the Trade Union Federation, the Public Servants Union, and the Teachers Union (all formerly Communist-dominated); and the expulsion of East German security advisers. Another alleged coup was foiled in January 1973, and an abortive, Libyan-inspired attempt on Nimeiri's life was disclosed by the Sudanese government in April 1974. Student riots and disclosure of yet another abortive coup came in October 1974, and during the following year the Nimeiri government faced and successfully suppressed at least two military rebellions.

In July 1976, an attempted coup by the Ansar brotherhood, allegedly with Libyan support, was crushed. In subsequent years, Nimeiri charged repeatedly that Libya was aiding Muslim dissidents in Sudan. On 16 March 1984, Omdurman was bombed by what Sudan, Egypt, and the United States claimed (but Libya denied) was a Libyan air force TU-22. Nimeiri declared a state of emergency in April 1984 to cope with protests over rising prices and a new government Islamization program (in July of that year, the National People's Assembly rejected his attempt to make Sudan an official Islamic state). The state of emergency ended in September 1984, but by then a new rebellion was under way in the south, which had become alienated by Nimeiri's efforts to restrict its autonomy and apply Shariah (Muslim law). Many Sudanese were shocked by the execution of Mahmoud Mohammed Taha, a popular Muslim political and religious leader, for heresy (in criticizing the application of Shariah) in January 1985.

Riots broke out in the spring of 1985, when, in order to gain new loans from international creditors, Nimeiri removed subsidies on basic commodities, causing prices to rise. On 7 April 1985, Nimeiri was replaced by a military council headed by Gen. Abdel-Rahman Swar ad-Dhahab. The country was renamed the Republic of Sudan, the ruling Sudanese Socialist Union was abolished, political and press freedom was restored, and food prices were lowered. Sudan reverted to a policy of nonalignment in foreign policy, backing away from its close ties with Egypt and the United States.

Unrest in the South

General elections held in April 1986 resulted in a moderate civilian coalition government headed by Prime Minister Sadiq al-Mahdi. The government's chief problem was the continuing rebellion by the Sudanese People's Liberation Army (SPLA), which controlled much of the south and prevented voting there. The SPLA halted air traffic (including food relief) to the south and opposed two major projects vital to the economy—oil exploration and a canal that would provide water to the parched north. The coalition government was headed by the northern-based Ummah. It began searching for a formula to unite the country with the SPLA which, unlike the earlier Anyanya, was also committed to unity. Divisions with government over meeting key SPLA demands, most especially the repeal of Islamic law, prolonged the civil war. In March 1989, a new government composed of Ummah Party and Democratic Unionist Party (DUP) ministers agreed to accommodate the SPLA.

However, on 30 June 1989, a group of army officers led by Brig. Omar Hasan al-Bashir overthrew the civilian government. Mahdi was arrested and fighting in the south escalated. The coup makers created a National Salvation Revolutionary Command Council (RCC), a junta composed of 15 military officers assisted by a civilian cabinet, suspending the 1985 transitional constitution, abrogating press freedoms, and dissolving all parties and trade unions. In September 1989 the government sponsored a "National Dialogue Conference on the Political System" which produced a proposal for a new federal system of government. On 23 April 1990, Bashir declared a state of emergency and dissolved parliament. An alleged coup attempt prompted that move. The following day, 28 officers were court martialed and executed.

Despite these measures and the efforts by third parties, including former US president Jimmy Carter and Nigeria, to further the peace process, few positive results were obtained. With the fall of Ethiopia's Marxist government in 1991, the SPLA rebel faction lost its chief patron. A 1992 government offensive, coupled with a major political split in the SPLA, reduced rebel-held territory while increasing casualties and displaced persons with the latter numbering, at times, over two million.

Civilian rule returned nominally to Sudan in 1993, when the RCC was formally dissolved and Bashir was declared president. However, Bashir retained control of the military, and the government was dominated by the fundamentalist National Islamic Front (NIF), under the leadership of Hassan al-Turabi. Bashir was elected president with a reported 75% of the vote in the 1996 national elections, which were boycotted by major opposition groups; following the elections, al-Turabi was elected speaker of parliament.

In the 1990s, because of its militant Islamic policies, Sudan became increasingly isolated internationally. Sudan has given sanctuary to Muslim rebels from Tunisia and Algeria, to the Hezbollah (Party of God), to Palestinian rebels, and to the Lord's Resistance Army in Uganda. Iran assists Sudan militarily. The regime purged the civil service, the armed forces, the judiciary and the educational system of non-Muslims. It also promulgated a Penal Code based on Islamic Law. The UN General Assembly condemned Sudan's human rights violations in 1993. The United States added Sudan to its list of countries spawning international terrorism that year, and tensions with Egypt grew as well. Under international pressure, Sudan adopted a new constitution in 1998 providing

for a multiparty government; registration of new parties began in 1999

In the same year, fighting in the oil-rich southern part of the country escalated into wholesale destruction. Human rights abuses multiplied as factional rivalries intensified between rebels loyal to SPLA leader John Garang and militants of the Nasir faction of the SPLA. The latter rejected all cooperation with the Islamic north. Famine relief efforts in the region had to be suspended owing to rebel attacks. In March 2000, a number of nongovernmental organizations (NGOs) left the country after refusing to comply with restrictions imposed by rebel authorities.

In the meantime, a power struggle between President Bashir and Hassan Turabi, party leader, parliamentary speaker, and architect of the nation's Islamist policies, ended with Turabi's forced removal and the dismissal of the National Assembly in a military raid ordered by Bashir in December 1999. In widely boycotted and discredited elections held in December 2000, Bashir was reelected and the NCP gained 355 seats to five for nonpartisans in the National Assembly. The struggle between Bashir and Turabi continued; Bashir had Turabi imprisoned March 2004–June 2005.

On 26 May 2004, the Khartoum government and the SPLA signed a power-sharing agreement in Naivasha, Kenya. On 19 November the two sides signed a pledge to commit themselves to end the 21-year civil war, a pledge which was signed in front of the 15 UN Security Council members meeting in Nairobi; this was only the fourth time the Security Council had met outside its New York headquarters. On 9 January 2005, a comprehensive peace agreement was signed, ending more than two years of intense negotiations. In July 2005, John Garang of the SPLA was sworn in as vice-president of Sudan (Bashir remained president) and three weeks later he was killed in a helicopter crash. Rioting broke out in Khartoum and other cities upon news of his death and within a week the death toll was more than 130.

Darfur

Beginning in 2003 in Darfur—the western region of Sudan which is slightly larger than France-Arab nomads supported by the Khartoum military and government-backed Janjaweed militia groups began to attack the Fur people, subsistence farmers who make up the major ethnic group in the region. The Fur are supported by the rebel Sudan Liberation Movement/Army (SLM/A) and the Justice and Equality Movement (JEM) faction of the SLM/ A. The SLM/A in early 2003 began to attack government and military outposts, with the intent of gaining influence in the affairs of the region after having been systematically marginalized socioeconomically. The government armed the nomads and sent the Janjaweed—translated "men with guns on the backs of beasts"—to raid black villages on horseback, on camels, and in trucks, with guns and machetes. The Janjaweed rampages resulted in what has been called one of the world's worst humanitarian crises: countless rapes, the murders of more than 70,000 people, and the displacement of nearly two million people. The rebels claimed the depopulation of villages and consequent changes in land ownership were part of a government strategy to change the entire demography of Darfur. The government denied all humanitarian agencies access to the region; refugees were housed in camps on the border of Chad. In April 2004, the two sides agreed to a temporary ceasefire to allow for humanitarian agencies to reach those in need of help, but the Janjaweed continued their attacks. In May 2004, the United Nations condemned the attacks on civilians and called on the Khartoum government to prevent the Janjaweed from carrying out strikes against the black African population. In July 2004, the US Congress declared the mass killings of civilians in Darfur to be genocide. A Declaration of Principles for the Resolution of the Sudanese Conflict in Darfur was signed in July 2005. By that time, estimates of the number of dead—many from hunger and disease in addition to violence—ranged from 70,000 to nearly 350,000.

¹³GOVERNMENT

Until 2005, the government was led solely by President Lt. Gen. Omar Hasan Ahmad al-Bashir, who assumed supreme executive power in 1989 and retained it through several transitional governments in the early and mid-90s before being popularly elected for the first time in March 1996. The president is both the chief of state and head of government, and he appointed the Council of Ministers. The president serves a five-year term.

An election was held 13–23 December 2000, but it was widely dismissed as rigged and was boycotted by all opposition parties. The unicameral National Assembly consists of 360 seats—270 popularly elected and 90 elected by a supra assembly of interest groups known as the National Congress. Members serve four-year terms. Elections were held from 13–22 December 2000. The next presidential as well as legislative elections were scheduled to take place in 2009.

Historically, the government has experienced several coups and reconfigurations. A constitution took effect only on 8 May 1973—Sudan's first permanent governing document since independence in 1956. It established a presidential system and a one-party state, with the Sudanese Socialist Union (SSU) as the only political party. Nominated by the SSU for a six-year renewable term, the president (after confirmation by national plebiscite) appointed vice presidents, a prime minister, and cabinet ministers, who were answerable to him. The president was also supreme commander of the armed forces. Legislative power was vested in the 151-seat National People's Assembly.

This constitution was suspended on 6 April 1985. A temporary constitution was established on 10 October 1985, pending a permanent one to be drawn up by the National Assembly elected in 1986. A six-member civilian Supreme Council, including a president, was established as the nation's executive body in 1986, replacing the military council that had seized power in 1985. A Council of Ministers, led by a prime minister and responsible to the National Assembly, was also established to carry out executive powers.

After the 1989 military coup, the 1985 transitional constitution was suspended. In January 1991, the RCC imposed Islamic law in the six northern provinces. Executive and legislative authority was vested in a 15-member Revolutionary Command Council (RCC). Its chairman, acting as prime minister, appointed a 300-member transitional National Assembly. In mid-October 1993, Bashir dissolved the RCC and officially declared himself president. On 30 October 1993, President Bashir announced a new, predominantly civilian cabinet that consisted of 20 federal ministers, most of whom retained their previous cabinet positions. On 9 February 1995 Bashir abolished three ministries and divided their portfo-

lios to create several new ministries. These changes had the effect of increasing the National Islamic Front's presence at the ministerial level and consolidating its control over the Ministry of Foreign Affairs. Bashir was elected to a five-year term in March 1996. In 1998, a new constitution was promulgated that nominally provided for a multiparty political system. Registration of new parties took place in 1999.

In 2005, President Bashir and Sudanese People's Liberation Army (SPLA) leader John Garang signed a comprehensive peace plan, including a permanent cease-fire, and protocols on sharing power and wealth. The government and the southern rebels agreed to set up a 39,000-strong army, composed of fighters from both sides. They agreed that the south should be autonomous for six years, after which a referendum would be held on the key issue of independence. Shariah law would remain in the north, but not in Khartoum proper. The two sides agreed to a 70 to 30 split of all jobs in the central administration, in favor of the government. In the oil-rich central regions of Abyei, Blue Nile State, and the Nuba mountains, administrative jobs would be divided 55 to 45, once again in favor of the government. Sudan's oil wealth itself is to be divided equally between the north and south. After Garang's death in July 2005, Salva Kiir was sworn in as first vice-president. Bashir remained president.

¹⁴POLITICAL PARTIES

The political groupings that emerged in Sudan's struggle for independence focused on personalities or specific interest groups rather than ideology or party machinery. The most powerful force before 1958 was the Ansar sect and the Ansar-sponsored Ummah Party. Other parties were closely affiliated with the Khatmiyah sect, led by Sayyid 'Ali al-Mirghani; the leftist-dominated labor unions; the Graduates Congress, an organization of college graduates; and leaders of the black tribes of the south. For the first three years of the country's independence, these parties were strongly divided on such issues as union with Egypt (opposed by the Ummah Party); alignment with the West in economic and foreign affairs (opposed by the Khatmiyah, the labor unions, and the Graduates); Communism (courted by elements in most parties and labor unions); political secularization (sought by leaders not aligned with the religious sects); federalism (demanded by southern spokesmen); and fear of the royal aspirations of the Mahdi family. These divisions helped bring about the downfall of several coalition cabinets and finally weakened the parliamentary system to the point where the army could successfully carry out a coup without encountering resistance. Political activity was banned in 1958 and was not resumed until the overthrow of the Abboud government in October 1964.

In 1966, the Ummah Party split into two groups, one conservative, the other progressive. The following year, the Democratic Unionist Party (DUP) was formed from the amalgamation of the National Unionist Party and the People's Democratic Party. In the May 1968 elections, the DUP won 101 of 218 parliamentary seats, while no other party captured more than 36.

After the 1969 military takeover, existing political parties were banned and a special attempt was made, beginning in 1971, to suppress the powerful Communist Party. The 1973 constitution provided for a one-party state, with the Sudanese Socialist Union (SSU), established by Nimeiri in 1971, as the sole legal political

organization. In elections for the National People's Assembly, only candidates approved by the SSU were allowed to run.

In April 1986, in the first free elections held since 1968, the Ummah Party won 99 of 301 parliamentary seats, the DUP won 63, and the fundamentalist National Islamic Front (NIF) won 51. The remaining seats went mainly to regional parties, but 37 seats from the south were unfilled because of the civil war and the boycott of the elections by the Sudanese People's Liberation Front. The Ummah Party, the DUP, and four southern parties formed a coalition government, with the NIF in opposition. In August 1987, the coalition fell apart when the DUP broke away from the Ummah Party after an election in which it lost one of its two seats on the Supreme Council to an Ummah candidate, reportedly because the DUP candidate had been a close aide of Nimeiri. Prime Minister Sadiq al-Mahdi, aligned with the Ummah Party, retained his position until his overthrow in June, 1989.

In the elections for the National Assembly, held (except in the south) from 21 April to 8 May 1965, the Ummah again emerged as the most important party, gaining 76 of the 173 contested seats. The National Unionist Party, a right-wing party favoring close relations with Egypt, won 53 seats and formed a coalition government with the Ummah Party. During the mid-1960s, two regional parties—the Southern Front, formed in 1964 by Southerners living in the north, and the Sudan African National Union (SANU), formed in 1966 by Sudanese exiles in Uganda—advocated self-determination and independence for the south.

The Revolutionary Command Council (RCC) banned all parties in 1989 except for the NIF, whose members and supporters held most key positions. After the dissolution of the RCC in October 1993, the NIF further tightened its grip on the state. The RCC's executive and legislative powers were transferred to the president and the Transitional National Assembly (TNA), Sudan's appointed legislative body, which was replaced by the National Assembly elected in March 1996.

The main opposition to the central government became the Sudan's People's Liberation Army (SPLA) which joined forces in 1997 with a new alliance of northern rebels known as the National Democratic Alliance. This opposition was sponsored by Ethiopia and Eritrea, and encouraged by the United States, which holds the government of Sudan responsible for sponsoring international terrorism and for committing atrocities against its Christian population in the south.

A new constitution adopted in 1998 and revised in 2000 recognized political parties other than the NIF for the first time since 1989. However, parties had to accept the constitution and refrain from advocating or using violence against the regime. Approved parties include the ruling National Congress Party (NCP) led by Ibrahim Ahmed Umar, Popular National Congress (PNC) led by Hassan al-Turabi, and over 20 minor pro-government parties. In the fall of 1998, the National Islamic Front (NIF) changed its name to the National Congress Party.

In presidential elections held in December 2000, al-Bashir was reelected president with 86.5% of the vote, followed by Ja'afar Muhammed Numayri with 9.6%. Three other candidates received less than a combined 4% of the vote. In the boycotted parliamentary elections of 13–22 December 2000, the NCP took 355 of 400 seats. The next elections were scheduled to take place in 2009.

¹⁵LOCAL GOVERNMENT

Local government experienced reorganizations in 1983, 1989, and 1994. The constitutional decree of 2 February 1994 created 26 states, each subdivided into 66 provinces and 218 districts. President Bashir stated his intention to devolve executive and legislative powers "never experienced in remote areas" to state governments. In theory, states are to be led by elected governors, deputy governors, and a cabinet of ministers.

¹⁶JUDICIAL SYSTEM

The court system includes regular courts (both criminal and civil), special security courts, military courts, and tribal courts. The chief justice of the Supreme Court, as the senior judge, presides over the judiciary and according to the 1973 constitution, is directly responsible to the president through a council headed by the president. Civil justice is administered by the Supreme Court, courts of appeal, and lower courts, while criminal justice is administered by major courts, magistrates' courts, and local people's courts.

As of 20 January 1991, the now defunct Revolutionary Command Council imposed Islamic law in the northern states. For Muslims, justice in personal matters such as domestic relations and probate, is administered by Muslim law courts, which form the Shariah Division of the Sudan judiciary. The Shariah Division includes a court of appeal, high courts, and qadis' courts. The president of the Shariah judiciary is the grand qadi.

The judiciary remains largely subservient to the government. In 1989 the National Salvation Revolution Command Council (RCC) placed responsibility for supervision of the judiciary with the Ministry of Justice. The 1989 Special Courts Act created three-person security courts to handle offenses involving violations of constitutional decrees, emergency regulations and some sections of the penal code. A 1993 decree dissolving the RCC gave the NIF-dominated transitional National Assembly the power to issue constitutional decrees.

¹⁷ARMED FORCES

Sudanese armed forces totaled approximately 104,800 active personnel in 2005. The Army had an estimated strength of 100,000 personnel, whose equipment included 200 main battle tanks, 70 light tanks, 218 reconnaissance vehicles, 75 armored infantry fighting vehicles, 241 armored personnel carriers and over 1,105 artillery pieces. The Navy had an estimated 1,800 personnel. Major naval units included 18 patrol craft and 2 amphibious landing craft. The Air Force numbered 3,000 personnel and was equipped with 34 combat capable aircraft, that included 26 fighters and 8 fighter ground attack aircraft. The service also had 10 attack helicopters. Paramilitary forces numbered 17,500 active members and 85,000 reserves. In 2005, the defense budget totaled \$483 million. The Sudanese armed forces, largely Muslim, face an estimated 25,000 rebels of the Sudanese People's Liberation Army and another 3,000 in other opposition groups.

¹⁸INTERNATIONAL COOPERATION

Sudan joined the United Nations on 12 November 1956; it participates in ECA and several nonregional specialized agencies, such as the FAO, UNESCO, UNHCR, the World Bank, IAEA, and the WHO. The nation belongs to the African Development Bank, the

Arab Bank for Economic Development in Africa, the Arab Fund for Economic and Social Development, the Islamic Development Bank, the ACP Group, the Council of Arab Economic Unity, the Organization of the Islamic Conference (OIC), G-77, the Arab League, the Community of Sahel and Saharan States (CENSAD), COMESA, the New Partnership for Africa's Development (NE-PAD), and the African Union. Sudan holds observer status in the WTO.

Though the government has shown cooperation in international counterterrorism talks, Sudan has remained on the US list of State Sponsors of Terrorism for its alleged support of such groups as the Egyptian Islamic Jihad, the Palestinian Islamic Jihad, Hamas, and the Lord's Resistance Army. Sudan is part of the Nonaligned Movement. In environmental cooperation, Sudan is part of the Convention on Biological Diversity, CITES, the Kyoto Protocol, the Montréal Protocol, the Nuclear Test Ban Treaty, and the UN Conventions on the Law of the Sea, Climate Change, and Desertification.

¹⁹ECONOMY

Sudan has an agricultural economy, employing 80% of the workforce, holding considerable potential for irrigated production. Cotton and sesame account for almost a quarter each of export earnings. The livestock sector is sizable as well. However, droughts have led to famines, and civil war has led to the virtual collapse of the economy. The slave trade is alive and prospering in Sudan, operating at about \$50 a head in 1999. It is estimated that in the south as many as one million civilians have died and more than five million have been uprooted because of civil war. Economic development is also hindered by a poor transportation system that increases the cost of transporting goods over long distances; Sudan is the largest country in Africa.

Sudan's failure to service its international debt, together with a poor human rights record, led, in 1993, to the World Bank suspending financing of 15 development projects, and to the IMF suspending Sudan's voting rights in the organization (they were restored in 2000). Sudan was the world's largest debtor to the IMF in 2003, with arrears of over \$1 billion. Total foreign debt exceeds \$24 billion, and high inflation has put consumer goods beyond the reach of most. In 2003, the civil war and Sudan's international isolation continued to inhibit growth in the nonagricultural sectors, although progress on the peace process was being made with strong backing from the international community. Petroleum discoveries in the south-central region of Sudan and their export in 1999 raised hopes of economic salvation, but political instability undermines the prospect for lasting improvement in the economy. The economy, in terms of GDP, grew at an annual rate of 6.32% between 2001 and 2005, largely due to increased oil production, enhanced light industry, and an expansion of export processing zones.

²⁰INCOME

The US Central Intelligence Agency (CIA) reports that in 2005 Sudan's gross domestic product (GDP) was estimated at \$85.5 billion. The CIA defines GDP as the value of all final goods and services produced within a nation in a given year and computed on the basis of purchasing power parity (PPP) rather than value as measured on the basis of the rate of exchange based on current

dollars. The per capita GDP was estimated at \$2,100. The annual growth rate of GDP was estimated at 8.6%. The average inflation rate in 2005 was 11%. It was estimated that agriculture accounted for 38.7% of GDP, industry 20.3%, and services 41%.

According to the World Bank, in 2003 remittances from citizens working abroad totaled \$1.224 billion or about \$37 per capita and accounted for approximately 6.9% of GDP. Foreign aid receipts amounted to \$621 million or about \$19 per capita and accounted for approximately 3.8% of the gross national income (GNI).

It was estimated that in 2004 about 40% of the population had incomes below the poverty line.

²¹LABOR

There were an estimated 11 million people in the Sudanese labor force as of 1996 (the latest year for which data was available). As of 1998 (the latest year for which data was available), industry and commerce engaged an estimated 7% of the labor force, with government accounting for 13% and agriculture 80%. Unemployment was estimated at 18.7% in 2002.

The trade union movement was reconstituted after the 1971 coup attempt. Strikes, banned by the government in May 1969, were legalized in 1985. The 1989 coup, however, brought a swift end to the strong labor movement which had been growing under the Sadiq al-Mahdi administration. The National Salvation Revolution Command Council (RCC) abolished labor unions and prohibited strikes by decree on 30 June 1989. The right to organize and join a union has since been restored, but the government dominates the leadership of all unions and tightly controls their activities. The largest union is the Sudan Workers Trade Union Federation with some 800,000 members in 2002.

The presence of slavery and forced labor continue to persist in Sudan and have increased in recent years. Slaves are generally taken in one of the southern war zones and then sent north to work as domestic servants, agricultural workers, or to be sent abroad. The minimum wage is about \$11 per month and is insufficient to support the average family. Although the minimum age for employment is legally set at 18 years, this is not enforced and children as young as 11 years old work full-time in all areas including industry. The legal workweek is set at six eight-hour days, with Friday designated as a day of rest.

²²AGRICULTURE

About one-third of the total area of Africa's largest country is suitable for agricultural development. Abundant rainfall in the south permits both agriculture and grazing grounds for the large herds owned by nomadic tribes. In the north, along the banks of the Nile and other rivers, irrigation farming prevails. Of an estimated 17.4 million hectares (43 million acres) of arable landing 2003, about 1.9 million hectares (4.7 million acres) were irrigated. Principal cash crops are cotton, sesame, peanuts, sugarcane, dates, citrus fruits, mangoes, coffee, and tobacco; the principal subsistence crops are sorghum, millet, wheat, beans, cowpeas, pulses, corn, and barley. Cotton is the principal export crop and an integral part of the country's economy. In 2004, agricultural products accounted for 23.5% of imports and 15.2% of exports; there was an agricultural trade deficit of \$242.4 million.

Government regional development schemes have played a decisive part in the economy since the 1920s. The Gezirah Scheme,

located between the Blue and White Niles near their confluence at Khartoum, is the world's largest under a single management and provides a substantial portion of foreign exchange and government revenue. This storage irrigation project, which covers 840,000 hectares (more than 2 million acres) but has an additional potential of 2 million hectares (5 million acres), dates back to 1911 and was put into operation by a British firm. After the expiration of the firm's contract with the Sudanese government in 1950, the land was leased to tenant farmers, who numbered over 100,000 in 1987. They manage the scheme jointly with the government through the Gezirah Board. In July 1980, construction began on the 354-km (220-mi) Jonglei Canal, intended to drain the Sudd swamp and channel water from the White Nile to the arid northern Sudan and to Egypt. Built by a French consortium at a projected cost of \$260 million and scheduled for completion in 1985, the canal could irrigate up to 243,000 hectares (600,000 acres) of Sudanese land. By 1984, however, the project had been halted by SPLA opposition, with less than 100 km (62 mi) to be excavated. In 1992, the public and private agricultural sectors invested heavily in land preparations, pesticides, and related inputs. Agricultural funding for such projects comes from the World Bank, the African Development Bank, and the International Fund for Agricultural Development. However, completion of these projects has been complicated by debt-repayment problems. In spite of efforts to improve Sudan's agricultural resources, famine conditions have existed in southern Sudan since 1986. Inadequate rains, a poor distribution infrastructure, and civil war have hampered relief efforts.

Among agricultural products in 2004 were sorghum, 2,600,000 tons; peanuts, 1,200,000 tons; sesame, 325,000 tons (the fourth-highest in the world after India, China, and Myanmar); and wheat, 332,000 tons. Cotton fiber production in 2004 was 187,000 tons. Production in 2004 also included sugarcane, 5,500,000 tons; millet, 784,000 tons; cottonseed, 269,000 tons; tomatoes, 700,000 tons; dates, 330,000 tons; yams, 137,000 tons; and corn, 60,000 tons.

²³ANIMAL HUSBANDRY

In 2005, the livestock population was estimated at 47 million sheep, 38.3 million head of cattle, 42 million goats, 3.3 million camels, and 37 million chickens. The national livestock herd was second only to that of Ethiopia in Africa. Cattle, found mostly in the southern rainfall area, are of two types: the shorthorn zebu of Asian origin and the longhorn sanga. Nomadic or seminomadic pastoral tribes own the bulk of the cattle. Sudanese sheep have hairy coats and are grown for meat rather than wool. They are owned almost exclusively by nomadic or seminomadic tribes. The tsetse fly prevents livestock raising in an area of approximately 200,000 sq km (77,000 sq mi) in the south. Livestock products in 2005 included an estimated 3,264,000 tons of cow's milk, 714,000 tons of meat, and 47,000 tons of eggs. Widespread smuggling also reduces income available to the government from livestock exports.

²⁴FISHING

In the southern provinces and towns, fish, particularly the Nile tilapia, is a diet staple. The river yields some 110 varieties of fish, and the Red Sea is another valuable fishing ground. In 2003, the total catch was 59,607 tons, 92% from freshwater sources.

²⁵FORESTRY

About 26% of Sudan is covered by forests. About 61.6 million hectares (152.2 million acres) of Sudan are covered by forests, half of which are dense stands of trees, mostly in the south. Sudan supplies over 80% of the world's needs of gum arabic, extracted from the acacia. Production of roundwood was estimated at 19.6 million cu m (693.8 million cu ft) in 2003, with 89% used as fuel. Timber production, apart from cutting for local village needs, is confined to forests lying within reach of navigable rivers or areas served by roads and railways. The Ministry of Agriculture and Natural Resources maintains forests, administers public preserves, and operates sawmills. Around 11% of Sudan's forests are in protected areas. The annual average deforestation rate during 1990–2000 was 1.4%.

²⁶MINING

Sudan was not rich in mineral resources, and the mineral sector has traditionally made a negligible contribution to the economy, although rising production of gold and crude petroleum in recent years has substantially increased the sector's influence. In 2002, mining accounted for 9% of Sudan's gross national product (GDP), which grew by 5.8% in 2003 and by 6% in 2002.

Estimated mineral production in 2003 included salt, 84,000 metric tons; mine chromite (gross weight), 47,000 metric tons (reported); gold, from the Red Sea Hills, 5,000 kg, down from 5,239 kg in 2002 (excluding artisanal output); gypsum, 4,600 metric tons; and hydraulic cement, 320,000 metric tons, up from 195,300 metric tons in 2002. In addition, Sudan presumably produced in 2003 clay and/or shale for cement, limestone for cement, lime, construction aggregate and fill, other construction materials (clays, sand and gravel, and stone), and marble for export. In 2003 Sudan produced an estimated 3,300 kg of silver. Sudan was also known to have deposits of barite, copper, iron ore (large reserves near Port Sudan), kyanite, lead, nickel, silver, tungsten, wollastonite, and zinc; however, little exploitation of these deposits was expected, because of civil unrest.

²⁷ENERGY AND POWER

Sudan has seen its proven reserves of crude oil increase dramatically since 2001, with crude oil output and exports increasing.

Sudan's proven oil reserves, as of 1 January 2005, have more than doubled from those in 2001, to 563 million barrels versus 2001's total of 262 million barrels, according to the Oil and Gas Journal. However, Sudan's oil reserves may be even larger because much of the country's oil exploration has centered on its central and south-central regions. In 2003 estimated oil production was put at 271,000 barrels per day and at an estimated 343,000 barrels per day in 2004. In 2004, oil consumption averaged 91,000 barrels per day, with net oil exports in that year estimated at 252,000 barrels per day. As of 1 January 2005, according to the Oil and Gas Journal, the country's crude oil refining capacity was estimated at 121,700 barrels per day at three refineries: Port Sudan at 21,700 barrels per day; El Gily at 50,000 barrels per day; and at Khartoum at 50,000 barrels per day.

Although Sudan had natural gas reserves estimated as of 1 January 2005 of 3 trillion cu ft, according to the Oil and Gas Journal,

there appears to be no recorded production or consumption as of 2002.

In 2002, Sudan's electric generating capacity totaled 0.728 million kW, of which conventional thermal based capacity totaled 0.405 million kW and hydroelectric generating capacity 0.323 million kW. Production of electricity in 2002 amounted to 2.787 billion kWh, of which 54.2% was from fossil fuels and the rest from hydropower. Consumption of electricity in 2002 was 2.592 billion kWh.

²⁸INDUSTRY

Sudan's industrial sector has been buffeted by a series of events leading to a significant contraction of output. Foreign exchange was very scarce in the 1980s and led to shortages of raw materials, skilled labor, and energy. In February 1985, the granting of import licenses and letters of credit was suspended. Over 100 manufacturing enterprises shut down as a result. By 1989, many factories were thought to be operating at 5% of capacity. Industry contributed 17% to GDP in 1999 and 24.1% in 2003.

Prior to this difficult period, Sudan's industries supplied many items that had formerly been imported—cotton textiles, sugar, hides and skins, cement, tires, flour, soap, shoes, cigarettes, batteries, sesame oil, biscuits, confectionery, household appliances, paints and varnishes, and plastics. Textiles, the largest industry, were part of a decade-long (1985–95) rehabilitation project. There are a number of cotton ginning plants, including the large Gezira plant. Sudan has a sizeable number of spinning and weaving mills

The country's reserves of oil and gas are vast, and Sudan is considered to be underexplored. There are three oil refineries, with a total production capacity of 122,000 barrels per day.

Other factories process cotton seed and groundnuts into oil and cake. The Kenana sugar complex, commissioned in 1980, is one of the largest sugar plantation and refining installations in the world, jointly owned by the Sudanese government, the governments of Kuwait and Saudi Arabia, and other private interests.

²⁹SCIENCE AND TECHNOLOGY

The National Council for Research, founded in 1970 at Khartoum, is responsible for planning and directing national research programs in agriculture, medicine, energy, and other fields. The Agriculture Research Corporation of the Ministry of Agriculture, founded in 1904, has its headquarters in Wad Medani, and a Forestry Research Center and the Geological Research Authority operate in Khartoum. The universities of Gezirah, Juba, Khartoum, and Nilayn all have faculties or colleges in scientific and technical fields, and the Sudan University of Science and Technology, founded in 1950 at Khartoum, has colleges of agriculture, engineering, and sciences. In 1987-97, science and engineering students accounted for 16% of college and university enrollments. As of 2002, there were 278 researchers and 112 technicians engaged in research and development per million people. High technology exports in 2002 were valued at \$4 million, or 7% of the country's manufactured exports.

³⁰DOMESTIC TRADE

Sudan's mercantile community is well organized through the Sudan Chamber of Commerce, which supplies information and facilitates negotiations with the authorities. The major foreign-owned trading companies, which had controlled all Sudanese trade, were nationalized in 1970.

Omdurman is a commercial center for livestock and handicrafts. The cities of El Fasher, El Gedaref, Juba, Kassala, and Wau serve as regional trade and market centers, primarily for agricultural goods. The few modern shops feature imported products. Most retail trade is conducted in open-air markets or in stalls in buildings near market centers. Because of the low literacy rate, newspaper advertising is of limited significance. Window and sidewalk displays and outdoor advertising are the principal marketing aids. An international trade fair is held annually at Khartoum.

Markets usually function from 7 Am to 2 PM, in order to escape the afternoon heat. Business hours are from 8 Am to 2 PM and 6 to 8 PM, Saturday through Thursday, with Friday as the day of rest. Normal banking hours are 8:30 Am to noon, Saturday through Thursday. Government hours are 8 Am to 2:30 PM.

³¹FOREIGN TRADE

Sudan relies on agriculture and animal husbandry for its export commodities. The most important exports are oil seeds, especially sesame (22%), cotton (17%), and sheep (12%). Other exports include gold (7.6%), vegetable oil (6.4%), crude vegetable materials (5.3%), and sugar (3.7%). As of 2000 it was expected that the development of oil reserves estimated at over 211 billion barrels might change Sudan's foreign trade situation. Since then this has indeed happened. Crude oil is now the major export commodity from Sudan. In 2004 oil accounted for 87% of export revenues while Sesame accounted for 5%, livestock for 4%, and the rest which includes cotton and gum Arabic the remaining 4%. In 2000, Sudan imported about \$17 million worth of irrigation materials from China. In 2004, 64% of exports went to China and 13% to Japan, while imports came mainly from Saudi Arabia and China.

(In millions of US dollars)			
Country	Exports	Imports	Balance
World	1,616.6	2,492.8	-876.
China	940.2	254.5	685.
Saudi Arabia	167.7	316.7	-149.
United Arab Emirates	70.9	189.5	-118.
Singapore	65.5	6.3	59.
United Kingdom	64.0	127.1	-63.
Egypt	38.9	83.0	-44.
Areas nes	36.1	173.4	-137.
Lebanon	24.9		24.
Japan	24.7	135.2	-110.
Italy-San Marino-Holy See	17.4	75.8	-58.

SOURCE: 2003 International Trade Statistics Yearbook, New York: United Nations, 2004.

³²BALANCE OF PAYMENTS

There is a habitual payments deficit and Sudan continued to suffer from a severe shortage of foreign exchange. Remittances from Sudanese working abroad are discouraged by inequitable exchange rate policies. The 1997 trade embargo with the United States added to stresses on the balance of payments. However, Sudan began implementing IMF macroeconomic reforms in 1997. Sudan began exporting crude oil in 1999, and in the fourth quarter of that year, the country realized its first trade surplus. Approximately 70% of Sudan's crude oil production is exported. The country's external debt stood at \$25 billion in 2005, most of which was in arrears, and international credit is generally not available to Sudan.

The Economist Intelligence Unit reported that in 2005 the purchasing power parity of Sudan's exports was \$5.25 billion while imports totaled \$5.03 billion resulting in a trade surplus of \$220 million.

33BANKING AND SECURITIES

(In millions of US dollars)			
Current Account		-762.	
Balance on goods	-296.6		
Imports	-2,651.2		
Exports	2,354.6		
Balance on services	-549.3		
Balance on income	-582.3		
Current transfers	701.6		
Capital Account			
Financial Account		1,319.2	
Direct investment abroad			
Direct investment in Sudan	1,349.2		
Portfolio investment assets	35.3		
Portfolio investment liabilities			
Financial derivatives	•••		
Other investment assets	296.5		
Other investment liabilities	-361.7		
Net Errors and Omissions		-231.0	
Reserves and Related Items		-361.7	
() data not available or not significa	ant.		

The traditional banking system was inherited from the Anglo-Egyptian condominium (1899–1955). When the National Bank of Egypt opened in Khartoum in 1901, it obtained a privileged position as banker to and for the government, allowing it to operate as a semiofficial central bank. Other banks followed, but the National Bank of Egypt and Barclays Bank dominated and stabilized banking in Sudan until after World War II. Post-World War II prosperity created a demand for an increasing number of commercial banks.

Before Sudanese independence, there had been no restrictions on the movement of funds between Egypt and Sudan, and the value of the currency used in Sudan was tied to that of Egypt. This situation was unsatisfactory to an independent Sudan, which established the Sudan Currency Board to replace Egyptian and Brit-

ish money. It was not a central bank because it did not accept deposits, lend money, or provide commercial banks with cash and liquidity. In 1959, the Bank of Sudan was established to succeed the Sudan Currency Board and to take over the Sudanese assets of the National Bank of Egypt. In February 1960, the Bank of Sudan began acting as the central bank of Sudan, issuing currency, assisting the development of banks, providing loans, maintaining financial equilibrium, and advising the government.

In 1996, there were 27 banks in Sudan, of which one, El Nilein Industrial Development Bank, was state-owned. The Bank of Khartoum was privatized at the end of 1995. Banks were nationalized in 1970 but in 1974, foreign banks were allowed to open branches in Sudan.

In December 1990 the government decided to adopt Islamic banking principles. Seven banks in Sudan are based on the principles of Islamic banking that were introduced in September 1984, namely Faisal Islamic Bank of Sudan (FIBS), Islamic Cooperative Development Bank, Tadamun Islamic Bank of Sudan, Sudanese Islamic Bank, Al-Baraka Bank, Islamic Bank of Western Sudan, and Bank of Northern Sudan. In 1999, there were 14 commercial banks in Sudan.

Banks are required to maintain 20% of total deposits as a statutory reserve with the central bank. They must also direct to the agricultural sector 40% of the funds that they have for lending under the new credit ceilings.

The International Monetary Fund reports that in 2001, currency and demand deposits—an aggregate commonly known as M1—were equal to \$1.0 billion. In that same year, M2—an aggregate equal to M1 plus savings deposits, small time deposits, and money market mutual funds—was \$1.7 billion.

No stock exchange exists in the Sudan.

³⁴INSURANCE

All foreign insurance companies were nationalized in 1970; there were at least 20 Sudanese insurance companies in 1997 and a National Reinsurance Co.

³⁵PUBLIC FINANCE

Sudan's budgets were in deficit from the 1960s through the 1990s. The budget deficit soared to 22% of GDP in 1991/92, which aggravated inflation. As of 2000, neither the budget deficit nor inflation showed signs of shrinking as civil war disturbs commerce, trade, and aid.

The US Central Intelligence Agency (CIA) estimated that in 2005 Sudan's central government took in revenues of approximately \$6.1 billion and had expenditures of \$5.7 billion. Revenues minus expenditures totaled approximately \$429 million. Public debt in 2005 amounted to 79% of GDP.

The International Monetary Fund (IMF) reported that in 1999, the most recent year for which it had data, budgetary central government revenues were sp216,803 million and expenditures were sp227,265 million. The value of revenues in US dollars was us\$858 million and expenditures us\$900 million, based on a market exchange rate for 1999 of us\$1 = sp252.55 as reported by the IMF. Government outlays by function were as follows: general public services, 54.7%; defense, 27.5%; public order and safety, 7.8%; economic affairs, 1.1%; housing and community amenities, 0.1%;

(In millions of dinars, budgetary central government figures)			
Revenue and Grants	216,803	100.0%	
Tax revenue	172,295	79.5%	
Social contributions			
Grants	1,241	0.6%	
Other revenue	43,267	20.0%	
Expenditures	227,265	100.0%	
General public services	124,414	54.7%	
Defense	62,528	27.5%	
Public order and safety	17,696	7.8%	
Economic affairs	2,531	1.1%	
Environmental protection			
Housing and community amenities	133	0.1%	
Health	2,183	1.0%	
Recreational, culture, and religion	327	0.1%	
Education	17,368	7.6%	
Social protection	85	0.0%	

health, 1.0%; recreation, culture, and religion, 0.1%; and education, 7.6%.

³⁶TAXATION

International Monetary Fund, 2004.

Sudan, as of 2005, had a standard corporate tax rate of 35%. However, the rates varied depending upon the type of company. Banks, investment and insurance companies were subject to the standard rate. Manufacturing firms were subject to a 10% rate, while agricultural and dairy companies were exempt. Unless they fell into the aforementioned business classifications, joint stock companies and limited liability companies were subject to tax rates of 15% and 35%, respectively. Capital gains derived from the sale of land and buildings were subject to a tax rate of 5%. Capital gains from the sale of automobiles were taxed at 2.5%. Other capital gains and dividends were not taxed.

Other taxes included an income tax on salaries, various consumption and production taxes, stamp duties, miscellaneous fees and charges, including a development tax, and the Zakat, an annual religious tax of 2.5% on entities operating in Sudan. The personal income tax was first imposed in July 1964, and an income tax on Sudanese working abroad was added later. Income from property, hitherto exempt from any tax, became subject to the business profits tax on 1 January 1964. There was also a value-added tax (VAT) of 10%.

³⁷CUSTOMS AND DUTIES

The Sudan has a liberal trade policy, although it restricts imports of some goods considered competitive with those produced locally. The customs tariff applies to goods from all countries except Egypt and Jordan, which receive preferential treatment.

Most tariff rates are ad valorem and range from zero to 1,100%. Export duty is 10% on cotton and gum arabic and 5% for all other items. Specific rates are applied mostly to alcoholic beverages and tobacco. Commodities not included in the tariff schedule are dutiable at 40% ad valorem. Also levied are royalties, a consumption

tax of 10%, and a 10% defense tax. An additional tax of 5–150% is imposed on a list of 122 items. The average tariff rate in 1999, as determined by the IMF, was 19.3%. The customs service is known to be extremely corrupt. In 1997, the United States implemented a trade embargo on Sudan because of terrorist activities.

³⁸FOREIGN INVESTMENT

In 1971, Sudan nationalized the holdings of foreign investors, mostly British. A privatization effort and a move toward a mixed economy began slowly in the early 1980s and picked up momentum via negotiations with the IMF in 1985. The 1980 Encouragement of Investment Act provided for repatriation of profits, tax incentives, customs relief, industrial rates for transport and electricity. However, the introduction of Shariah law in 1983 (unenforced since 1985), along with foreign exchange shortages, discouraged investors through 1986. In 1990, the government invited foreign investors to purchase companies in the parastatal sector. Key properties in the agricultural, tourist, transportation and communications sectors were identified as candidates for privatization under the National Economic Salvation Program. In 1992, the creation of four free-trade zones was announced in an attempt to encourage additional foreign investment.

In 1999, a new investment act guaranteed the equal status of foreign and national projects; and encouraged investment in the sectors of agriculture, industry, and tourism, amongst others. It gave total tax exemptions for business profits and customs duties for 10 years on capital projects and 5 years for nonstrategic industries. Foreign investment in 2000 included inflows from Canadian and Araki oil interests, as well as European investment.

Annual foreign direct investment (FDI) inflows were \$98 million in 1997, but rose to an average of \$378 million during 1998 to 2000. In 2001, FDI inflow increased to \$574 million. Since then Sudan has experienced record inflows of FDI. Between 2002 and 2004 FDI averaged \$1.2 billion reaching a record high of \$1.51 billion in 2004.

³⁹ECONOMIC DEVELOPMENT

The suspension of foreign aid and balance-of-payment support by a growing list of countries in the recent past had all but stopped economic development. In spite of this, Sudan's government continued to retain food self-sufficiency as a priority goal and sought to reallocate investment toward agriculture and other productive sectors. Private investment was welcome as the parastatal sector was privatized. Since 2000, oil exploitation began to boost economic development. The economic expansion due to increased oil production led to the International Monetary Fund (IMF) lifting Sudan's suspension on voting rights, after the country made payments to the Fund and improved its economic performance since 1997. Sudan's voting and other rights in the IMF had been suspended since 1993. However, the country's foreign debt exceeds \$25 billion, more than its annual gross domestic product (GDP). However, economic expansion for Sudan is expected to continue, driven by increases in oil production, with real GDP growth set to reach 8.5% and 8.2% in 2006 and 2007 respectively. Rising oil earnings will cause the current-account deficit to narrow from an estimated \$1.5 billion (5.5% of GDP) in 2005 to around \$400 million (0.9% of GDP) in 2007.

⁴⁰SOCIAL DEVELOPMENT

The social insurance system provides benefits for employed persons and the self-employed. This program excludes domestic workers, home workers, and family laborers. A separated program is in place for the armed forces and all public employees. The social insurance system is funded by employee contributions of 8% of wages, with employer contributions of 15% of payroll. Self-employed individuals contribute 25% of their monthly income. The program includes old-age and disability pensions, workers' compensation, and survivor benefits. Retirement is set at age 60, but reduced for those in arduous labor.

The fundamentalist Islamic government has redefined the place of women in society. Prior to that, the state sought to guarantee basic rights and freedoms to all women, both Muslim and non-Muslim. They were afforded opportunities in trade, the professions, and higher education. These freedoms are currently curtailed. Women have been removed from the civil service and have limited educational opportunities. They are no longer free to travel abroad without the permission of a male family member. Women who walk in public with an uncovered head or wearing slacks are often stopped and taken to police stations. Female university students in Khartoum were sentenced to be flogged, reportedly for wearing pants. Female circumcision (also referred to as female genital mutilation), although illegal, is prevalent, especially in the most drastic form. The city of Khartoum ordered the separation of the sexes in public to conform with strict Muslim law. This separation requires barriers between men and women at social events and bans them from sitting facing each other; the law dictates that the barriers be used at weddings, parties, and picnics and prohibits certain other practices perceived as inappropriate in an Islamic society. The government does not address the problem of violence against women. Women in Darfur are especially vulnerable, where rape and assaults are commonplace.

Sudan's human rights situation remained dismal. Government and SPLA continued to regularly commit abuses, including massacres, kidnapping, enslavement, forced conscription, and rape. According to human rights groups, the practice of slavery has grown as a result of the civil war that has intermittently raged in the Sudan since its independence in 1956. Freedom of speech, press, assembly, association, and political choice are repressed throughout the Sudan.

⁴¹HEALTH

Between 1984 and 1992, there were about 506,000 civil war-related deaths. The government of Sudan announced a cease-fire in the 12-year-old civil war in the southern part of the country in 1995, permitting health organizations to accelerate efforts to administer vaccinations and distribute vitamin A. Despite the extension of medical services and supervision, such diseases as malaria, schistosomiasis, sleeping sickness, tuberculosis, and various forms of dysentery persist. Total health care expenditure was estimated at 3.3% of GDP. Close to 75% of the population had access to safe drinking water and 62% had adequate sanitation.

The central government operates most research laboratories and dispensaries. Hospital facilities and medical and public health services are free. As of 2004, there were an estimated 16 physicians and 85 nurses per 100,000 people.

As of 2002, the crude birth rate and overall mortality rate were estimated at, respectively, 37.2 and 9.8 per 1,000 people. About 10% of married women (ages 15 to 49) were using contraception in 2002. An estimated 89% of Sudanese women underwent female genital mutilation.

In 2005, average life expectancy was estimated at 58.54 years and the infant mortality rate was 62.50 per 1,000 live births. The maternal mortality was 500 per 100,000 live births. Immunization rates for children up to one year old were quite high: tuberculosis, 88%; diphtheria, pertussis, and tetanus, 76%; polio, 77%; and measles, 74%. Approximately 34% of children under five years old were considered malnourished.

The HIV/AIDS prevalence was 2.30 per 100 adults in 2003. As of 2004, there were approximately 400,000 people living with HIV/AIDS in the country. There were an estimated 23,000 deaths from AIDS in 2003.

⁴²HOUSING

Most Sudanese live in simple houses of their own or rent from landlords or agricultural-scheme authorities. At last report, over half of all housing units were *gottias*—single rooms with round mud walls and a conical straw roof; about one-third were *menzils*—multi-room houses with toilet facilities. Of all dwellings, over 80% were owned. Almost every house, even in the cities, has a walled courtyard or garden. In the big cities, bungalows are provided for important government officials and high-level foreign employees. A national housing authority provides low-cost housing to government employees, rural schoolteachers, and persons in low-income groups. A town-planning ordinance provides for slum clearance and replanning of towns. Khartoum has a number of modern apartment buildings.

⁴³EDUCATION

Schooling is compulsory for eight years of basic education. This may be followed by three years of general secondary school. At the secondary level, vocational programs for industrial, commercial, and agricultural studies are available for boys. Home economic programs are available for girls. The academic year runs from July to March.

Primary school enrollment in 2002 was estimated at less than 58% of age-eligible students; about 45% of those enrolled were girls. The same year, secondary school enrollment was less than 32% of age-eligible students. It is estimated that about 49% of all students complete their primary education. The student-to-teacher ratio for primary school was at about 29:1 in 2003; the ratio for secondary school was about 26:1.

The University of Khartoum was established in 1956. A branch of Cairo University was opened at Khartoum in 1955. Other institutions include the Islamic University of Omdurman and the universities of El-Gezirah (at Wad Madanī) and Juba. In 1999, it was estimated that about 7% of the tertiary age population were enrolled in tertiary education programs. The adult literacy rate for 2004 was estimated at about 59%, with 69.2% for men and 49.9% for women.

⁴⁴LIBRARIES AND MUSEUMS

The University of Khartoum Library, in eight branches, is the principal library network with 350,000 volumes. The Library of

the Ahfad University for Women has a collection of about 80,000 books. The library at the Institute of Education in Bakhter Ruda has 28,000 volumes; the Khartoum Polytechnic collection has 30,000; and the Educational Documentation Center, also in Khartoum, has 20,000 volumes. Minor library facilities are maintained by secondary schools, houses of worship, government agencies, and foreign community centers. The National Records Office, in Khartoum, serves as the national archives and contains over 20 million documents, including 13,000 bound volumes covering Sudanese history since 1870.

There are antiquities museums in Khartoum and Merowe, which is also the site of excavations of buildings from the kingdom of Kush. The Khalifa's tomb in Omdurman contains relics of Mahdist and other recent history. The National Botanic Garden in Khartoum contains rare specimens of Sudanese flora. Khartoum also has an ethnographic museum, a natural history museum, and the Sudan National Museum. There are also museums at Al Ubayyid, Port Sudan, Wadi Halfa', Wad Madanī, Merowe, Omdurman, and other locations.

⁴⁵MEDIA

Postal and telegraph services are state-owned. In 2003, there were an estimated 27 mainline telephones for every 1,000 people; about 444,000 people were on a waiting list for telephone service installation. The same year, there were approximately 20 mobile phones in use for every 1,000 people.

The Sudan Broadcasting Service, the government-controlled radio network, transmits daily in Arabic, English, French, Amharic, Somali, and other languages. Television service was inaugurated in 1963; an earth satellite station was completed in November 1974. The government controls all radio and television broadcasts, with particular attention to insuring that content is consistent with government policies. The only privately owned radio station is strictly limited to music. In 2003, there were an estimated 461 radios and 386 television sets for every 1,000 people. The same year, there were 6.1 personal computers for every 1,000 people and nine of every 1,000 people had access to the Internet.

Much of the press is privately owned, but the state still has great influence over publications. There are several daily papers. The largest dailies in 2002 were *Al Sudani* (305,000), *Al Ayam* (200,000), *Al Siasa* (60,000), *Al Khartoum* (25,000), and the English-language *Sudan Standard*.

The constitution provides for freedom of thought, expression, and press as regulated by law. In practice, the government is said to severely limit free speech and the press through intimidation, surveillance, and economic control. Sudan television has a permanent military censor to ensure that all broadcasts reflect government views.

⁴⁶ORGANIZATIONS

The cooperative movement, which began in the 1930s, has achieved some importance, especially in the irrigation schemes. In the Gezirah Scheme, tenant farmers have formed many cultural, educational, and recreational groupings.

The Sudan Chamber of Commerce (Khartoum), comprising both local and foreign business interests, performs various functions for the government. There are several smaller chambers, most of them organized by resident European and Egyptian trad-

ers. More than 30 clubs serve foreign and minority groups and business firms. Such clubs serve as principal centers of social activity in Sudanese towns.

The National Center for Research, established in 1991, promotes study and research in various branches of science. The multinational African Laser, Atomic and Molecular Sciences Network is based in Khartoum.

National youth organizations include the General Sudanese Students Union, Girl Guides Association of The Sudan, YMCA/YWCA, Sudan Boy Scouts Association, and Sudan International Youth and Student Movement for the United Nations. Other youth programs and organizations are sponsored through the Supreme Council of Youth and Sports.

The Babiker Badri Scientific Association for Women's Studies serves as a social action group for the rights and education of women. There are national chapters of the Red Cross Society, UNICEF, the Society of St. Vincent de Paul, and Caritas.

⁴⁷TOURISM, TRAVEL, AND RECREATION

The main tourist attractions are big-game hunting in the forests of the south, boat excursions down the Nile through the forest and desert, deep-sea fishing, the Red Sea Hills, the underwater gardens at Port Sudan, and archaeological sites in the north. Horse racing has been popular in the Sudan since its introduction in 1929. However, since the civil war and the advent of Islamic rule, tourism in the Sudan is virtually nonexistent. There were 50,000 tourists who arrived in Sudan in 2001. Visitors to Sudan require a passport and a visa. A vaccination certificate against yellow fever is required if traveling from an infected area. Precautions against typhoid, meningitis, and malaria are recommended.

According the US Department of State, in 2005 the estimated daily cost of staying in Khartoum was \$298.

⁴⁸FAMOUS SUDANESE

The one Sudanese to achieve world renown in modern history was the Mahdi (Muhammad Ahmad bin 'Abdallah, 1843–85), who set out on a self-appointed mission to purify Islam, a mission he hoped would carry him ultimately to Istanbul and to the apex of the Muslim world. Under his banner, the people of Sudan rose against their Egyptian overlords and for over a decade kept most of their country free from foreign rule. The Mahdi died shortly after the seizure of Khartoum. His able but harsh successor, the Khalifa ('Abdallah bin Muhammad at-Ta'a'ishi, d.1899), organized an independent government, which lasted until 1898, when an Anglo-Egyptian expeditionary corps reconquered Sudan.

The Mahdist wars provided the background for the exploits of famous British soldiers and administrators, among them generals Charles George Gordon (1833–85), Horatio Herbert Kitchener

(1850–1916), and Sir Francis Reginald Wingate (1861–1953), the first governor-general of the condominium, as well as other foreign officers and explorers in the service of Egypt, such as the Italian Romolo Gessi (1831–81), the German Emin Pasha (Eduard Carl Oscar Theodor Schnitzer, 1840–92), the American Charles Chaillé-Long (1842–1917), and the Austrian Sir Rudolf Carl von Slatin (1857–1932).

Osman Digna ('Uthnab Abu Bakr Digna, c.1840–1926), an organizer and leader of the Mahdist armies, and Sayyid 'Abd ar-Rahman al-Mahdi (1885–1959), posthumous son of the Mahdi, are revered by Sudanese. The most influential figure in recent years was Gaafar Mohammed Nimeiri (Ja'far Muhammad Numayri, b.1930), leader of Sudan from the 1969 coup until 1985. Sadiq al-Mahdi (b.1936) was prime minister during 1966–67 and 1986–89. He was overthrown in a coup led by Field Marshal Omar Hasan Ahmad al-Bashir (b.1944) who subsequently became a dictatorial president.

⁴⁹DEPENDENCIES

Sudan has no territories or colonies.

⁵⁰BIBLIOGRAPHY

Anderson, G. Norman. *Sudan in Crisis: the Failure of Democracy*. Gainesville: University Press of Florida, 1999.

Burr, Millard. Africa's Thirty Years War: Libya, Chad, and the Sudan, 1963–1993. Boulder, Colo.: Westview Press, 1999.

Hale, Sondra. Gender Politics in Sudan: Islamism, Socialism, and the State. Boulder, Colo.: Westview, 1996.

Lobban, Richard A., Jr., Robert S. Cramer, and Carolyn Fluehr-Lobban. *Historical Dictionary of the Sudan*. Lanham, Md.: Scarecrow Press, 2002.

O'Sullivan, Meghan L. Shrewd Sanctions: Statecraft and State Sponsors of Terrorism. Washington, D.C.: Brookings Institution Press, 2003.

Patterson, Donald. *Inside Sudan: Political Islam, Conflict, and Catastrophe.* Boulder, Colo.: Westview Press, 1999.

Sikainga, Ahmad Alawad. *Slaves into Workers: Emancipation and Labor in Colonial Sudan*. Austin, Tex.: University of Texas Press, 1996.

Verney, Peter. *Sudan: Conflict and Minorities*. London: Minority Rights Group, 1995.

Woodward, Peter. *The Horn of Africa: Politics and International Relations.* New York: I.B. Tauris, 2003.

Zeilig, Leo and David Seddon. *A Political and Economic Dictionary of Africa*. Philadelphia: Routledge/Taylor and Francis, 2005.



SWAZILAND

Kingdom of Swaziland



CAPITAL: Mbabane (administrative and judicial); Lobamba (royal and parliamentary)

FLAG: Blue, yellow, crimson, yellow, and blue stripes with the shield and spears of the Emasotsha regiment superimposed on the crimson stripe.

ANTHEM: National Anthem, beginning "O God, bestower of the blessings of the Swazi."

MONETARY UNIT: The lilangeni (pl. emalangeni; E) of 100 cents is a paper currency equal in value to the South African rand, which also is legal tender. There are coins of 1, 2, 5, 10, 20, and 50 cents, 1 lilangeni, and notes of 2, 5, 10, 20, and 50 emalangeni. E1 = \$0.16129 (or \$1 = E6.2) as of 2005.

WEIGHTS AND MEASURES: The metric system replaced imperial weights and measures in September 1969.

HOLIDAYS: New Year's Day, 1 January; Commonwealth Day, 2nd Monday in March; National Flag Day, 25 April; Birthday of King Sobhuza II, 22 July; Umhlanga (Reed Dance) Day, last Monday in August; Somhlolo (Independence) Day, 6 September; UN Day, 24 October; Christmas Day, 25 December; Boxing Day, 26 December. Movable religious holidays include Good Friday, Holy Saturday, Easter Monday, Ascension, and the Incwala Ceremony.

TIME: 2 PM = noon GMT.

¹LOCATION, SIZE, AND EXTENT

A landlocked country in southern Africa, Swaziland has an area of 17,363 sq km (6,704 sq mi), extending 176 km (109 mi) N-s and 135 km (84 mi) E-w. Comparatively, the area occupied by Swaziland is slightly smaller than the state of New Jersey. It is bounded by Mozambique on the NE and by the Republic of South Africa (including the homelands) on the SE, S, W, and N, with a total boundary length of 535 km (332 mi).

Swaziland's capital city, Mbabane, is located in the northwest part of the country.

²TOPOGRAPHY

The country is divided west-to-east into four well defined regions, the first three being of roughly equal breadth. The four regions extend north and south and are known as the high, middle, and low veld, and the Lebombo plain and escarpment. The high veld on the west has an average altitude of 1,050 m to 1,200 m (3445 to 3,937 ft). The middle veld averages about 450 to 600 m (1,476 to 1,969 ft), and the low or bush veld less than 300 m (984 ft). The Lebombo plain, at an average height of 610 m (2,000 ft), extends to the Lebombo escarpment, which is part of the Lebombo Mountains in the east. The entire country is traversed by rivers or streams, making it one of the best watered areas in southern Africa. The longest river is the Great Usutu, which stretches roughly from west to east across the center of the country for a total distance of 217 km (135 mi).

³CLIMATE

The high veld has a humid near-temperate climate with about 140 cm (55 in) of mean annual rainfall. The middle veld is subtropical

and somewhat drier, with about 85 cm (33 in) of annual rainfall; the low veld, almost tropical, is subhumid, receiving about 60 cm (24 in) of rain in an average year. Rainfall tends to be concentrated in a few violent storms in the summer (October–March). Temperatures range from as low as -3°C (27°F) in winter in the highlands to as high as 42°C (108°F) in summer in the lowlands. At Mbabane, temperatures average 20°C (68°F) in January and 12°C (54°F) in July.

⁴FLORA AND FAUNA

Grassland, savanna, mixed bush, and scrub cover most of Swaziland. There is some forest in the highlands. Flora include aloes, orchids, and begonias. Large indigenous mammals include the blue wildebeest, kudu, impala, zebra, waterbuck, and hippopotamus; however, wildlife has become very scarce outside the protected areas. Crocodiles live in the lowland rivers. Bird life is plentiful and includes the European stork, sacred ibis, and gray heron.

⁵ENVIRONMENT

The chief environmental problem is soil erosion and degradation, particularly because of overgrazing. Population growth and the increased demand for fuel has threatened the country's forests, and the resulting deforestation has contributed to the loss of valuable soil. Swaziland has at least four protected areas for wildlife—two wildlife sanctuaries and two nature reserves—totaling 40,045 ha (98,953 acres), all in the northern half of the country. As of 2003, 3.5% of the nation's total land area was protected.

Another significant environmental problem in Swaziland is air pollution from transportation vehicles and emissions from other countries in the area. Water pollution from industrial and agricul-

tural sources is also a problem, as well as contamination by untreated sewage, which contributes to the spread of life-threatening diseases.

According to a 2006 report issued by the International Union for Conservation of Nature and Natural Resources (IUCN), the number of threatened species included 6 types of mammals, 6 species of birds, and 11 species of plants. Burchell's zebra has become extinct. Threatened marine species include the Baltic sturgeon, Danube salmon, and marsh snail. The cheetah and the cape vulture are listed among the vulnerable species.

⁶POPULATION

The population of Swaziland in 2005 was estimated by the United Nations (UN) at 1,138,000, which placed it at number 150 in population among the 193 nations of the world. In 2005, approximately 3% of the population was over 65 years of age, with another 43% of the population under 15 years of age. There were 93 males for every 100 females in the country. According to the UN, the annual population rate of change for 2005–2010 was expected to be 0.3%, a rate the government viewed as too high. The projected population for the year 2025 was 1,009,000. The population density was 66 per sq km (170 per sq mi).

The UN estimated that 25% of the population lived in urban areas in 2005, and that urban areas were growing at an annual rate of 0.98%. The administrative capital, Mbabane, had a population of 70,000 in that year.

The prevalence of HIV/AIDS has had a significant impact on the population of Swaziland, with the number of AIDS orphans growing rapidly as of 2006. The UN estimated that 33.7% of adults between the ages of 15–49 were living with HIV/AIDS in 2001. The AIDS epidemic causes higher death and infant mortality rates, and lowers life expectancy.

⁷MIGRATION

Over the years, there has been a noticeable drift of educated Africans, many of whom have acquired British citizenship, from South Africa to Swaziland. Conversely, many itinerant asylum seekers were making a practice of using Swaziland as a stepping stone to gain access to South Africa in 1999. The total number of migrants in 2000 was 42,000. As of 2004, Swaziland harbored some 1,010 refugees and asylum seekers, mainly from the Great Lakes region. In 2005, the net migration rate was an estimated zero per 1,000 population, compared to -10.8 per 1,000 in 1990. The government views the migration levels as satisfactory.

⁸ETHNIC GROUPS

The indigenous African population in Swaziland constitutes 97% of the total populace and comprises more than 70 clans, of which the Nkosi Dlamini, the royal clan, is dominant. Europeans make up the remaining 3%.

⁹LANGUAGES

English and Siswati, which is spoken by almost all Swazi, are the official languages. Government business is conducted in English.

¹⁰RELIGIONS

Most of the population is Christian, with about 40% of the population affiliated with the Zionist Church, professing a blend of

Christianity and indigenous ancestral worship. About 20% of the population are Roman Catholic. Other Christian denominations include Anglicans, Methodists, and Mormons (the Church of Jesus Christ of Latter-Day Saints). About 10% of the population are Muslims and there are small groups of Jews and Baha'is. Muslims and Baha'is are generally located in urban areas. The constitution does not specifically guarantee religious freedom, but that right is generally respected by the government and relations between religious groups are amicable.

¹¹TRANSPORTATION

The country had 3,800 km (2,364 mi) of roads in 2002, of which at least 1,064 km (662 mi) were paved. A highway runs between the southern boundary with South Africa and the eastern boundary with Mozambique. There were 30,000 passenger cars and 9,000 commercial vehicles in use in 1995. As of 2004, there were 301 km (187 mi) of railway in the country, all of it narrow gauge, and which links iron mines at Ngwenya with the Mozambique Railway and the port of Maputo in Mozambique. In the 1970s, a 94-km (58-mi) southern spur was constructed to the South African border. A 115-km (71-mi) northern spur to the South African border was completed in 1986. Airports numbered an estimated 18 in 2004, only one of which had a paved runway (as of 2005). Matsapa Airport, near Manzini, provides service—via Royal Swazi National Airways—to South Africa, Mozambique, Zambia, Malawi, Zimbabwe, Botswana, Kenya, and Tanzania. In all, about 89,500 passengers were carried on scheduled international and domestic flights in 2003 (the latest year for which data was available).

¹²HISTORY

Like other parts of southern Africa, Swaziland was originally occupied by hunting and gathering peoples known as Bushmen. In the 16th century, according to tradition, Bantu-speaking peoples advanced southwest to what is now Mozambique. During the migration, these groups disintegrated to form the various ethnic groups of southern Africa. In fact, however, the Swazi do not appear to have broken away from the main body of the Bantu until the middle of the 18th century. The Swazi emerged as a distinct ethnic group at the beginning of the 19th century and were in constant conflict with the Zulu; they moved gradually northward and made their first formal contact with the British in the 1840s, when their ruler, Mswati II, applied to the British for help against the Zulu. The British succeeded in improving relations between the two ethnic groups.

About this time, the first Europeans came to Swaziland to settle. The independence of Swaziland was guaranteed by the British and Transvaal governments in 1881 and 1884, but owing to the excessive number of concessions (including land, grazing, and mineral rights) granted to European entrepreneurs by Mbandzeni (the king) during the 1880s, the United Kingdom decided some form of control was necessary. In 1890, a provisional government was established, representing the Swazi, the British, and the Transvaal. From 1894 to 1899, the Transvaal government undertook the protection and administration of Swaziland. After the South African (Boer) War of 1899–1902, the administration of Swaziland was transferred to the British governor of the Transvaal. An order in council established the relationship between the Swazi and

the United Kingdom in 1903, providing the basic authority under which British administration was conducted for 60 years.

Independence

Responsibility for Swaziland was transferred in 1907 to the high commissioner for South Africa. An elected European Advisory Council was constituted in 1921. By the provisions of the Native Administration Proclamation of 1941, the position of the ngwenyama (paramount chief) as native authority was recognized. In 1963, constitutional discussions looking toward independence were opened in London. The following year, elections for a legislative council were held under the country's first constitution. After further constitutional talks, held in London in 1965, Swaziland became an independent nation within the Commonwealth on 6 September 1968.

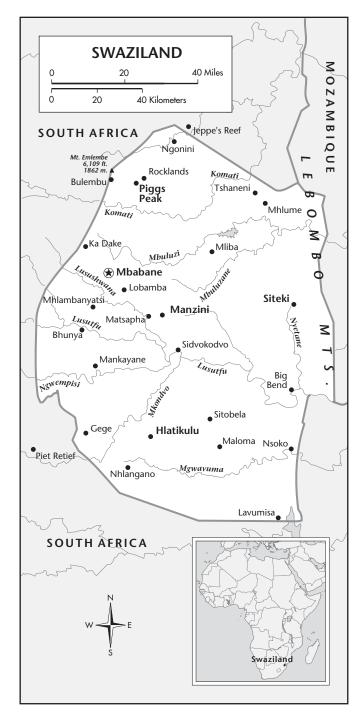
On 12 April 1973, King Sobhuza II, who had been head of the Swazi nation since 1921, announced that the constitution had been repealed and that he had assumed supreme executive, legislative, and judicial powers. In 1979, a new parliament was chosen, partly through indirect elections and partly through royal appointment.

After Sobhuza died in 1982, a prolonged power struggle took place. At first his senior wife, Queen Mother Dzeliwe, became head of state and regent. Members of the Liqoqo, the king's advisory council, seized effective power and appointed a new "Queen Regent" in August 1983 (Ntombi, one of Sobhuza's other wives). At that time it was announced that Makhosetive, the 15-year-old son of Ntombi and one of Sobhuza's 67 sons, would ascend the throne upon reaching adulthood. He was crowned King Mswati III on 25 April 1986. The intrigues continued until the new king approved the demotion of the Liqoqo back to its advisory status. He has ruled through his prime minister and cabinet.

In 1982, South Africa and Swaziland secretly signed a security agreement. Under pressure from South Africa, Swaziland arrested and deported members of the African National Congress, the leading black nationalist group in South Africa. On three different occasions in late 1985 and 1986, South African commando squads conducted raids in Swaziland, killing a number of ANC members and supporters. In November 1987, a new parliament was elected and a new cabinet appointed. Obed Dlamini was the prime minister from 1989 until 1993. In September and October 1993, popular elections were held for parliament and a new prime minister, Prince Mbilini, took office, replacing Dlamini, who was defeated in the second round of voting. Barnabas Sibusiso Dlamini was appointed prime minister in July 1996.

The Swaziland Federation of Trade Unions and the National Association of Civil Servants have organized strikes as a means to pressure the government for greater democratic control by the people of Swaziland. The strikes led the government to ban trade unions in 1995. The ban was later lifted but the country was again disrupted in 1996 by a general strike supported by the SFTU, which resulted in three leaders being detained, and the formation of a Constitutional Review Commission charged with the task of soliciting views from the Swazi nation as to the type of constitution preferred. The commission must meet with all the country's constituencies and submit a report to government officials.

The history of Swaziland during the early 2000s was dominated by controversy over drafting of the new constitution. In July 2005, after release of several drafts—in May 2003 and November 2004—



LOCATION: 25°43′ to 27°20′ s; 30°48′ to 32°8′ E. BOUNDARY LENGTHS: Mozambique, 108 kilometers (67 miles); South Africa, 446 kilometers (277 miles).

and missed deadlines, parliament passed the Swaziland constitution. The king signed it 26 July 2005, and the new constitution entered into force January 2006. However, the constitution did not open up the political space to political parties, as civil society and human rights organizations in Swaziland and elsewhere had expected. Rather, the new constitution encoded the king's absolute governing powers into the land's grand law, reinforcing the ban on political parties and allowing human rights clauses to be suspended by the king if he finds them in conflict with some undefined "public interest".

Political, civil society, and human rights organizations, and the international community, were unanimous in their criticism of the process that resulted in the new document, calling it "palace-controlled," nontransparent, not consultative enough, and undemocratic. The constitution was written by two commissions led by the king's brothers, Prince Mangaliso Dlamini and Prince David Dlamini, who is also justice minister. The critics charge that widely publicized "consultation" meetings with traditional leaders called by King Nswati III were window dressing. They further alleged that the king's last-minute decision to channel approval of the constitution though a parliament he controlled, reversing his earlier decision to decree the constitution into law, was designed to mask a faulty process and to gain back-door legitimacy for the document. However, several attempts to challenge the process legally failed. For their part, royalists contended that democracy is a dividing force in the country, whereas the monarch is a strong unifying force. The king repeatedly asserted that the constitution enjoyed the full support of the Swazi people.

As of 2006, Swaziland acknowledged that it was grappling with a humanitarian crisis caused by the devastating HIV/AIDS pandemic. According to UNAIDS, Swaziland has the highest prevalence rates of HIV/AIDs in the world, ahead of neighboring Botswana, which made some strides against the disease. Nearly 4 in 10 adults are infected with the virus, and the rate is rising. In January 2004 the government revealed that over one in five Swazis were orphans and vulnerable children, and announced a program to pay primary school fees for 60,000 orphans, mostly children of HIV/AIDS victims. Combined with several years of equally devastating drought and famine, HIV/AIDS has significantly undermined the economy, which was already dependent on the regional giant South Africa. Unemployment was nearly 34% and some 70% of the population were living below the UN poverty line of a dollar a day.

In the midst of such daunting challenges, King Mswati III often came under heavy local and international criticism for lavish living, including luxury cars and mansions for his ten wives and two fiancés.

¹³GOVERNMENT

Swaziland was a constitutional monarchy until King Sobhuza II repealed the constitution in 1973 and assumed absolute power through a state of emergency decree, which was still in force as of 2006. The king then ruled the country as king-in-council, on the advice of his former cabinet and two traditional Swazi councils, one consisting of all the chiefs and other notables, the other of the king, the queen mother, and (in theory) all adult males.

A constitution was promulgated in 1978. In 1979, a new parliament was created with a House of Assembly consisting of 50 members, 40 of whom were chosen by indirect election and 10 appointed by the crown; the 20-member Senate had 10 members chosen by indirect election and 10 appointed by the crown. To become law, legislation passed by parliament must be approved by the crown. The cabinet is presided over by a prime minister appointed by the crown from among the members of parliament.

In response to popular moves calling for reform, King Mswati III appointed several commissions to review the tinkhundla (local government) system. In July 1992, the second Tinkhundla Review Commission (popularly called Vusela II) reported to the king.

Government accepted its main recommendations—increase tink-hundla centers, allow direct representation in parliament, and institute a secret ballot. Opposition parties complained that Vusela II did not consult a broad range of Swazis and that the reforms did not address the issue of the legality of political parties. The king followed the Vusela II recommendations, rejected the creation of a multiparty system and, on 21 August 1993, the electoral process got started with nomination of candidates. On 25 September primary elections selected three candidates for each district. In October, in runoff elections, voters chose 55 members for the House of Assembly. The king appointed 10 more. A 30-member Senate was chosen, with 10 members elected by the House of Assembly and 20 appointed by the king.

After many postponements, new elections were held in 1998. Amidst tight military and police security, Swazis went to the polls on 24 October 1998 in parliamentary elections. Over 85,000 people voted, which is an estimated 40% of the voting population. During the voting, harassment by the authorities of anti-electoral groups like the Peoples United Democratic Movement (Pudemo) and the Swaziland Youth Congress (Swayoco), which were encouraging a boycott because they believed the elections would be rigged, was widespread. In addition to the 53 elected members of parliament, the king selected 10 more for the House of Assembly, 20 senators, and 10 cabinet ministers. The king also reappointed Prime Minister Sibusiso Dlamini to head the new government following the 1998 general elections.

Elections for the House of Assembly were held again on 18 October 2003. The next elections were expected October 2008. On 14 November 2003 Mswati appointed the Absolom Themba Dlamini to be prime minister. The House of Assembly had 65 seats by the 2003 election; 10 were appointed by the king and 55 elected by popular vote.

Mswati was reluctant to share power. He ruled by decree, even though the Court of Appeal has ruled against the legality of such decrees, and has often been criticized for silencing his opponents in a heavy-handed manner. The king's disregard for the rule of law triggered what the IRIN News Network calls a rule-of-law crisis. In November 2002, in protest of government's refusal to abide by Swaziland's Court of Appeals' decisions on two important rulings, the six members of the court resigned en masse and refused to hear cases for a period of two years. In a stinging report released in July 2004, the international human rights organization Amnesty International challenged Swaziland to "back up its recent commitments to international human rights standards by re-establishing the rule of law and confronting the systematic violation of civil, political, economic and social rights." Facing considerable international pressure for democratization and adherence to the rule of law, Prime Minister Absolom Dlamini made overtures to the court, which resumed hearing cases in November 2004.

The state heavily controls the media, and strictly restricts freedom of expression. For instance, the palace instituted a press ban on photographs of King Mswati's cars, following embarrassing exposure of his lavish tastes and purchase of the world's most expensive automobile, reported to have cost us\$500,000. Some local prodemocracy groups have been forced to hold political demonstrations in neighboring countries after a government ban on political meetings and the brutal force with which demonstrators had been handled.

¹⁴POLITICAL PARTIES

All parties are banned under the 1978 constitution, but this ban is defied by the People's United Democratic Movement (Pudemo), the Swaziland Liberation Front, the Swaziland Youth Congress, the Swaziland Communist Party, the Imbokodvo National Movement or INM, the Ngwane National Liberatory Congress (NNLC), the Swaziland National Front, and the Convention for Full Democracy in Swaziland, which operate openly. Pudemo went so far as to declare itself legal in February 1992, and to demand a national convention of all political factions and a referendum on the constitution.

In March 2005 Swaziland's High Court upheld a ban on legal recognition of opposition political parties, dealing a serious blow to Swaziland's two largest political organizations, PUDEMO and NNLC, which together with labor unions sought to challenge and forestall the new draft constitution. The pro-democracy groups argued that the constitutional process was illegal as it had gone against a 2002 decision by the Court of Appeal that ruled King Mswati III had no legal basis to decree laws. In their judgment the five justices invoked another decree, a 1973 state of emergency pronounced by Mswati's father, King Sobhuza, that gave absolute power to the monarchy and banned organized political opposition to royal rule. The 2005 constitution approved by the king and parliament maintained the ban on political parties. However, some local groups see the government's recently published policy guidelines for the creation, registration and running of nongovernmental organizations providing small openings for political activity.

Prodemocracy groups have vowed to continue testing provisions of the constitution in court. However, if government claims (denied by PUDEMO) linking PUDEMO with fire-bombing incidences of several locations in Mbabane the first week of October 2005 proved true, it would mark a militant and violent turn for antiroyalist political groups.

¹⁵LOCAL GOVERNMENT

Swaziland is divided into four districts: Hhohho, Manzini, Shiselweni, and the largest, Lubombo. District commissioners are appointed by the central government. Mbabane, Manzini, and two other towns have municipal governments. Paralleling statutory government structure is a traditional system consisting of the king and his traditional advisors, traditional courts, and 55 tinkhundla subregional districts in which traditional chiefs are grouped.

¹⁶JUDICIAL SYSTEM

The dual judicial system consists of a set of courts based on a western model and western law and a set of national courts which follows Swazi law and custom. The former consists of a Court of Appeals and a High Court, plus magistrate's courts in each of the four districts. The traditional courts deal with minor offenses and violations of traditional Swazi law and custom. Sentences in traditional courts are subject to appeal and review to the Court of Appeals and High Court. The king has authority to appoint a special tribunal with its own procedural rules in treason and sedition cases.

The judges of the Courts of Appeals are expatriates, usually from South Africa, and serve on a two-year renewable contract basis. Local judges serve indefinitely on good behavior.

Although the courts are supposed to be independent of executive and military control or influence, there have been poor relations between the judiciary and the government. Matters came to head in November 2002. The government refused to follow rulings of the Supreme Court of Appeals on two major cases, one declaring the kKings frequent decrees as illegal, and another ordering the return to their homes of Chief Mliba Fakudze and 200 of his followers forcibly evicted and exiled from their homes in Macetjeni by the Government in 2000, after defying an apparent palace order installing King Mswati's brother, Prince Maguga Dlamini, as their new chief. Government defiance sparked public protests, international condemnation, and resulted in the resignation of the entire bench in November 2002. Relations began to turn around in November 2004 when the Appeals Court resumed hearing cases after promises by the new Prime Minister Absolom Dlamini that the government would respect court decisions.

¹⁷ARMED FORCES

The Umbutfo Swaziland Defense Force has fewer than 3,000 personnel and functions as a border patrol and an internal security force. A royal guard battalion was formed in 1982. Military expenditures for 2001–02 were \$20 million or 4.8% of GDP.

¹⁸INTERNATIONAL COOPERATION

Swaziland joined the United Nations on 24 September 1968 and participates in ECA and several nonregional specialized agencies, such as the FAO, UNESCO, UNIDO, the World Bank, and the WHO. Swaziland also belongs to the ACP Group, the African Development Bank, the Commonwealth of Nations, G-77, WTO, the Southern African Customs Union (SACU), COMESA, the Southern African Development Community (SADC), and African Union. The country is also a part of the Nonaligned Movement. In environmental cooperation, Swaziland is part of the Convention on Biological Diversity, CITES, the Montréal Protocol, the Nuclear Test Ban Treaty, and the UN Conventions on Climate Change and Desertification.

¹⁹ECONOMY

Swaziland's economy is based firmly on free market principles. The benefits of a modern economy are primarily enjoyed by the growing urban population. The majority supports itself through subsistence agriculture on rural homesteads. A relatively diversified industrial sector accounts for the largest component of the formal economy at 43% of GDP in 1999. Because of its small size, Swaziland relies heavily on the export sector, composed primarily of large firms with predominantly foreign ownership.

Surrounded almost entirely by South Africa, Swaziland's economy is heavily influenced by its dominant neighbor. The economy benefited considerably from investments that might otherwise have gone to South Africa during the period when there were international sanctions imposed on that country. On the other hand, the Swazi economy will likely suffer as a reformed South Africa attracts investment that had been going to Swaziland. In 1996, South Africa accounted for an estimated 96% of Swaziland's imports, 60% of its exports, and 50% of its foreign direct investment. In addition, remittances from Swaziland nationals working in South African mines substantially add to domestically earned income. This overwhelming presence has led some analysts to

view the Swazi economy as a small, developing part of the much larger South African economy. The economy grew by 3.6% between 1988 and 1998, and by 2.6% between 2001 and 2005. Projected growth in the South African economy is expected to boost Swazi exports and in turn stimulate growth.

In 2002, the budget deficit was estimated at 4.8% of GDP. The government had taken few steps to restructure the public sector and privatize state-owned enterprises. As of 2003, the government had plans to build a new international airport, convention center, hotel, and theme park. Swaziland's membership in the Southern African Customs Union (SACU) with South Africa, Botswana, Lesotho, and Namibia, allows for the virtually unimpeded exchange of goods between the countries, subject to South Africa's import control requirements.

²⁰INCOME

The US Central Intelligence Agency (CIA) reports that in 2005 Swaziland's gross domestic product (GDP) was estimated at \$6.2 billion. The CIA defines GDP as the value of all final goods and services produced within a nation in a given year and computed on the basis of purchasing power parity (PPP) rather than value as measured on the basis of the rate of exchange based on current dollars. The per capita GDP was estimated at \$5,300. The annual growth rate of GDP was estimated at 1.8%. The average inflation rate in 2005 was 4%. It was estimated that agriculture accounted for 15.1% of GDP, industry 49.7%, and services 35.3%.

According to the World Bank, in 2003 remittances from citizens working abroad totaled \$62 million or about \$56 per capita and accounted for approximately 3.3% of GDP. Foreign aid receipts amounted to \$27 million or about \$24 per capita and accounted for approximately 1.4% of the gross national income (GNI).

The World Bank reports that in 2003 household consumption in Swaziland totaled \$1.21 billion or about \$1,096 per capita based on a GDP of \$1.9 billion, measured in current dollars rather than PPP. Household consumption includes expenditures of individuals, households, and nongovernmental organizations on goods and services, excluding purchases of dwellings. It was estimated that for the period 1990 to 2003 household consumption grew at an average annual rate of 3.0%. In 2001 it was estimated that approximately 25% of household consumption was spent on food, 9% on fuel, 6% on health care, and 13% on education. It was estimated that in 2004 about 66% of the population had incomes below the poverty line.

²¹LABOR

In 2003, Swaziland's labor force totaled 155,700. In 2004, unemployment was estimated at 40%. There was no data available on the occupational breakdown of the country's labor force.

The law allows unions to organize and bargain collectively. About 80% of the formal private sector was organized as of 2001. The Swaziland Federation of Trade Unions is the major labor organization. There is also an employers' federation, as well as a second, breakaway labor group, the Swaziland Federation of Labor Officially. The right to strike is severely limited but unions have still engaged in strikes.

The minimum age of employment is 15, and children are rarely employed in the formal economy. Child labor is more common in

the agricultural and informal economies. Swaziland has a legally mandated sliding scale of minimum wages depending on the type of work. The minimum monthly wage for a domestic servant was approximately \$21 in 2001. For an unskilled worker it was \$33 and for a skilled worker, \$52. The government protects workers with health and safety regulations. The maximum workweek is set at 48 hours, with one day of rest.

²²AGRICULTURE

Swazi nation land, which comprises over 60% of the total land area, is held in trust by the crown for the Swazi people and supports about 70% of the population. Nearly half of the remaining land, which is freehold title, is owned by Europeans; the rest is owned by government or parastatal bodies. Under the traditional land tenure system, farmers till small plots, averaging less than 3 hectares (7.4 acres), but have no title or right to sell this land. The average freehold title farm, by contrast, is about 800 hectares (2,000 acres), and over 60% of freehold title cropland is irrigated. In this modern sector, agriculture expanded considerably in the early 1970s, mainly because of improved irrigation, better strains, and widespread introduction and use of fertilizers. Sugar is the most important cash crop, and corn is the staple crop. Most of the sugar produced is exported to Western Europe and North America. Output in 2004 included sugarcane, 4.5 million tons, and corn, 70,000 tons. Much of the sugar is exported to the EU, in accordance with the Sugar Protocol of the Lomé Convention; increasing amounts, however, are sold and refined domestically. Production of grapefruit in 2004 was about 37,000 tons; oranges, 36,000 tons; and pineapple, 32,000 tons. Cotton fiber production in that year was 2,000 tons. Between 1970 and 1982, 17 Rural Development Areas were established to assist traditional farmers; the program was planned to extend eventually to all Swazi nation land. The 1991/92 drought caused corn and cotton production to seriously decline; as a result the government sought emergency food assistance. By 1999, crop production was 90% of what it had been during 1989-91. During 2002-04, crop production was 5.9% lower than during 1999-2001.

²³ANIMAL HUSBANDRY

Livestock raising, like agriculture, is divided into two sectors: a traditional system of grazing on communal lands for subsistence needs, and modern, commercial ranches on freehold title land. Livestock numbers recovered in 1991 from a previous drought-related selloff. In 2005, Swaziland had about 580,000 head of cattle, 274,000 goats, 27,000 sheep, 30,000 hogs, 14,000 equines, and 3.2 million chickens. The country produced 12,500 tons of beef in 2005. However, the meat processing industry has been unstable since 1988.

²⁴FISHING

By 1982, several commercial fish farms had been established and some Rural Development Areas had fish ponds. Annual production was estimated at 70 tons in 2003.

²⁵FORESTRY

Swaziland's forests (pine and eucalyptus) are among the world's largest planted forests, covering 161,000 hectares (398,000 acres),

or about 9% of the land area. The total forest area in 2000 was 522,000 hectares (1,290,000 acres), or 30% of the land area. Roundwood output totaled 890,000 cu m (31.4 million cu ft) in 2004, about 70% coniferous. Sawn wood production was 102,000 cu m (3.6 million cu ft). Of Swaziland's planted forests, half supply the Usutu pulp mill, a large export earner producing unbleached wood pulp. About 3% of Swaziland's forests are in protected nature reserves and game sanctuaries.

²⁶MINING

The historic mineral sector of Swaziland has essentially collapsed. The kingdom contained the world's oldest known mine site, the Lion Cavern, at the Ngwenya iron mine, on Bomvu Ridge, northwest of Mbabane. Carbon-14 dating estimated that mining of hematite (libomvu) and specularite ochres, for cosmetic and ritual uses, took place at the site from 43,000–41,000 BC until at least 23,000 BC; the mine was closed in 1977. Mining's role in Swaziland's economy has been declining in recent years, and as of 2004, accounted for only a minor factor in its overall economy. Asbestos mining ceased in 2000, diamond mining ceased in 1996, and mining of the once-major export of iron ore stopped in the late 1970s (it reached 2.24 million tons in 1975).

In 2004, Swaziland produced an estimated 300,000 cu m of quarry stone products, and also produced brick clay, anthracite coal, pyrophyllite, and sand and gravel. Small-scale, unreported gold mining has taken place. The mining of chrysolite fiber asbestos, once the dominant source of mining revenue, employing 1,000 workers at Bulumbe, one of the world's largest asbestos mines, ceased because of declining reserves, environmental concerns, and weak markets. In 2000, the last year of asbestos production, 12,690 metric tons was produced. An estimated 1,150 metric tons of ferrovanadium was produced in 2004, up from 1,011 metric tons in 2003. Although fewer than 1,000 Swazis were directly employed in the mining sector, 1,000 people processed timber from the country's extensive pine populations for mines in South Africa, and 10,000–15,000 Swazis were employed in South African mines.

²⁷ENERGY AND POWER

Swaziland's primary fossil fuel resource is coal. The country has no proven reserves of oil or natural gas, and thus must rely on imports to meet its petroleum and natural gas needs.

As of 1 January 2005, Swaziland had no proven reserves of crude oil, or natural gas, nor any petroleum refining capacity. In 2004, the country's imports and consumption of petroleum products each averaged 3,000 barrels per day.

Coal is Swaziland's only fossil fuel resource. As of 2003, these reserves came to 229 million short tons. Demand and production for coal that year each came to 410,000 short tons.

As of 1 January 2003, Swaziland's total installed electric generating capacity totaled 0.124 million kW, of which conventional thermal capacity accounted for 0.080 million kW and hydropower accounting for 0.044 million kW of capacity. Electric power output in 2002 totaled 0.395 billion kWh, of which 0.202 billion kWh came from conventional thermal sources and 0.193 from Hydroelectric sources. Demand for electric power in 2002 totaled 1.166 billion kWh.

²⁸INDUSTRY

Manufacturing consists primarily of the following export-oriented industries: wood pulp production, drink processing, fruit canning (Swazican), and sugar processing. Manufacturing growth in the mid-1990s was mostly attributable to increased production of drink processing at Bromor Foods and the sugar-based production activities of the Royal Swaziland Sugar Corporation and Cadbury Confectioneries. Swaziland's three sugar mills have an annual production capacity of 500,000 tons. Usutu Pulp, Swaziland's largest employer, is the leading wood pulp processing company, with an annual capacity to produce 220,000 tons of bleached kraft pulp. Sappi, a London-based company, manages the Usutu Pulp Company. Cement, agricultural machinery, electronic equipment, and refrigerator production are also important parts of Swaziland's manufacturing sector. Textiles, footwear, gloves, office equipment, confectionery, furniture, glass, and bricks are also manufactured. Industry accounts for over 40% of GDP.

Sanctions against South Africa in the late 1980s and internal unrest inspired interest in the relocation of South African-based industry, such as Coca-Cola, in Swaziland. Reexports of South African manufactures with "Made in Swaziland" labels also appeared at that time. The industrial sector growth of the 1980s slowed in the early 1990s as stability returned to South Africa and sanctions were eliminated. Textile manufacturing, which flourished when South African tariffs were high, began to wither when they were equalized.

Creation of the Southern African Development Community further marginalized the previous industry benefits to operating in Swaziland. The privatization of state-owned industry in 2000 increased foreign interest in Swaziland's industrial sector. There are no known oil or natural gas reserves in Swaziland.

In 2005, the government announced plans to reduce the budget deficit, including a reduction in expenditure on personnel. However, the government's willingness to carry this out has been called into question by recent salary increases for the cabinet and parliamentarians. Inflation has risen, but is expected to decline in the short term as food prices come down.

²⁹SCIENCE AND TECHNOLOGY

The University of Swaziland, founded originally as part of the University of Botswana, Lesotho, and Swaziland in 1964, has faculties of agriculture and science. The Swaziland College of Technology, founded originally in 1946 as a trade school, offers courses in various fields of engineering. The Geological Survey and Mines Department, founded in 1946 at Mbabane, conducts mining research, and three other institutes conduct agricultural research. In 2002, high technology exports were valued at \$3 million, or 1% of the country's manufactured exports.

³⁰DOMESTIC TRADE

South Africa's substantial presence in Swaziland's domestic economy essentially means that South African business is the driving force in Swaziland's domestic commerce. South African employers and investors dominate certain sectors of local trade. Recently, however, the government has been working on programs to encourage local ownership and operation of small to medium-sized

establishments. A few franchises have been established. Bargaining is an accepted practice in many Swazi business deals. The most developed distribution routes are those connecting to South Africa. Mbabane and Manzini are the principal commercial centers. Manufactured articles are generally available in all urban centers and are marketed mostly by South Africans.

Business hours are from 8:15 or 8:30 AM to 1 PM and from 2 to 5 PM, Monday–Friday, and from 8:15 or 8:30 AM to 1 PM, Saturday. Banks are open weekdays from 8:30 AM to 1 PM and Saturdays from 8:30 to 11 AM.

³¹FOREIGN TRADE

Swaziland's exports have traditionally equaled a significant portion of GDP. As a result, the country's entire economy tends to mirror world commodity prices, and especially the state of the South African economy.

The value of exports has risen steadily during the 1990s; while the value of imports rose until 1997, when purchases suddenly dropped by 27%. This was probably due to the creation of the South African free trade area. Principal exports in 2003 included sugar, soft drink concentrates (a large US investment), wood pulp and lumber, cotton yarn, and fruit. Principal imports were motor vehicles, machinery, transport equipment, food, petroleum products, and chemicals.

Almost 96% of imports either originate in or transit through South Africa, and direct sales to and transshipments through South Africa account for about 72% of Swaziland's exports. About 12% of exports go to the European Union.

³²BALANCE OF PAYMENTS

A decline in long-term capital inflows, increasing government deficits, and a drop in donor assistance plagued Swaziland with a current account deficit for much of the 1990s. The goods and services account has been negative since the 1980s. Payments made by the Southern African Customs Union (SACU) to Swaziland, along with donor assistance, have offset this deficit, but these sources of revenue are threatened. Increased government deficits have also weakened the position of the current account.

(In millions of US dollars)			
Country	Exports	Imports	Balance
World	974.1	797.8	176.3
South Africa	657.5	675.3	-17.8
United States	78.3	1.7	76.6
Mozambique	52.2	3.5	48.7
Kenya	30.0	0.7	29.3
Zimbabwe	28.2	0.4	27.8
Australia	22.7		22.7
Tanzania	13.3		13.3
New Zealand	12.7		12.7
United Kingdom	12.3	3.6	8.7
Angola	7.5		7.5

SOURCE: 2003 International Trade Statistics Yearbook, New York: United Nations, 2004.

(In millions of US dollars)		
Current Account		-46.3
Balance on goods	-79.4	
Imports	-1,034.6	
Exports	955.2	
Balance on services	-25.6	
Balance on income	48.3	
Current transfers	10.3	
Capital Account		0.
Financial Account		26.
Direct investment abroad	9.2	
Direct investment in Swaziland	45.0	
Portfolio investment assets	0.5	
Portfolio investment liabilities	-0.1	
Financial derivatives	···	
Other investment assets	-50.4	
Other investment liabilities	22.6	
Net Errors and Omissions		18.9
Reserves and Related Items		0.2
() data not available or not significa	nt.	
SOURCE: Balance of Payment Statistics International Monetary Fund, 2004.	Yearbook 2004, Washington	, DC:

The Economist Intelligence Unit reported that in 2005 the purchasing power parity of Swaziland's exports was \$2.007 billion while imports totaled \$2.096 billion resulting in a trade deficit of \$89 million.

33BANKING AND SECURITIES

The Central Bank of Swaziland is the nation's central bank. Swaziland has been experiencing excess liquidity for some time. The nation's commercial banks were Standard Bank, First National and the Nedbank as of 1998. The Swaziland Development and Savings Bank was undergoing reconstruction in that year after a 1995 bankruptcy. The Swaziland Building Society provided mortgages for housing.

The International Monetary Fund reports that in 2001, currency and demand deposits—an aggregate commonly known as M1—were equal to \$62.2 million. In that same year, M2—an aggregate equal to M1 plus savings deposits, small time deposits, and money market mutual funds—was \$189.7 million. The money market rate, the rate at which financial institutions lend to one another in the short term, was 5.06%. The discount rate, the interest rate at which the central bank lends to financial institutions in the short term, was 9.5%.

The Swaziland Stock Market was established in 1990, and has only five company listings.

³⁴INSURANCE

The Swaziland Royal Insurance Corp., 41% state owned, began operating in 1974. It is majority-owned by South African insurance and reinsurance companies. The Swaziland National Provident Fund is a mandatory savings institution for employees.

³⁵PUBLIC FINANCE

In the past, the government maintained a prudent fiscal policy by avoiding large deficits and restricting public sector growth. From 1987 to 1991, large budgetary surpluses were registered, and the

government began making repayments on the external debt as a net creditor to the bank. Budgetary deficits during the 1990–2000s reflected extravagant government spending on the monarchy and his family. The civil service was overstaffed as well, prompting a reduction of 5,000 employees in 2000.

The US Central Intelligence Agency (CIA) estimated that in 2005 Swaziland's central government took in revenues of approximately \$805.6 million and had expenditures of \$957.1 million. Revenues minus expenditures totaled approximately -\$151.5 million. Total external debt was \$357 million.

The International Monetary Fund (IMF) reported that in 2000, the most recent year for which it had data, budgetary central government revenues were £2,817.1 million and expenditures were £2,899.7 million. The value of revenues in US dollars was us\$1,945 million and expenditures us\$2,002 million, based on a official exchange rate for 2000 of us\$1 = £1.4481 as reported by the IMF. Government outlays by function were as follows: general public services, 30.6%; defense, 7.6%; public order and safety, 8.1%; economic affairs, 21.1%; housing and community amenities, 3.6%; health, 8.0%; recreation, culture, and religion, 0.6%; education, 19.8%; and social protection, 0.4%.

³⁶TAXATION

Swaziland has a progressive personal income tax system with rates ranging from 0–30%. There are no local taxes. As of the year ending 30 June 2005, the corporate income tax was levied at a rate of 30%. There are no capital gains tax, tax on dividends from companies paid to residents, or estate taxes. Swaziland has double taxation treaties with several countries including South Africa. The standard rate for the sales tax was increased from 12% to 14% in 2003, with higher rates for items like liquor (25%) and tobacco. Exempted from sales tax are fresh foodstuffs, drugs, medicines, furniture and building supplies.

³⁷CUSTOMS AND DUTIES

Swaziland belongs to the Southern African Customs Union (SACU) with South Africa, Lesotho, Botswana, and Namibia. South Africa levies and collects most of the customs, sales, and excise duties for the five member states, paying a share of the revenues to the other four. Local import duties are applied to wines, spirits, and beer. Swaziland also signed a double taxation agreement with the United States in 2000.

³⁸FOREIGN INVESTMENT

Cognizant of its subordinate relationship to South Africa, Swaziland has fostered an investment climate agreeable to foreign businesses. More than half of all enterprises are foreign owned or joint ventures. South African investment has consistently accounted for

around 45% of FDI. It is surmised that British entities inject the largest portion of the remaining 55%, followed by Taiwan. The United States, Denmark, the Netherlands, and Germany are also present. Foreign investors pay a reduced 10% corporate tax and are exempted from withholding tax on dividends for the first 10 years.

In 1997, Swaziland experienced divestment of foreign direct investment (FDI) amounting to -\$15.1 million, but in 1998 annual FDI inflow rose to \$151 million. Inflow was \$100 million in 1999,

Public Finance – Swaziland (2000)

(In millions of emalangeni, budgetary central government figures)

Revenue and Grants Tax revenue	2,817.1 2,571.8	100.0% 91.3%
Social contributions Grants	 108.9	3.9%
Other revenue	136.4	4.8%
Expenditures	2,899.7	100.0%
General public services	888.6	30.6%
Defense	221.7	7.6%
Public order and safety	236.2	8.1%
Economic affairs	612	21.1%
Environmental protection		
Housing and community amenities	103	3.6%
Health	232.3	8.0%
Recreational, culture, and religion	18.5	0.6%
Education	575.3	19.8%
Social protection	12.1	0.4%

(...) data not available or not significant.

SOURCE: Government Finance Statistics Yearbook 2004, Washington, DC: International Monetary Fund, 2004.

but there was a reverse flow of -\$18.5 million in 2000. FDI inflow in 2001 was \$68 million, in 2002 was \$48.7 million, and in 2003 was \$60.8 million. FDI grew by 10.4% in 2003 and much of this growth was through reinvested earnings. There is no policy of encouraging Swazis or Swazi business to invest abroad generally, but a handful of Swazi businesses invest abroad, primarily in South Africa.

³⁹ECONOMIC DEVELOPMENT

The growth that was experienced in past years left unaffected the 60% of Swazis who live on small family farms. While manufacturing employment has risen, about half of Swazis are unemployed and actively seeking work. It is hoped that the existence of a multiracial government will prove beneficial to ongoing Swaziland-South African economic development. Economic activity weakened in the early 2000s, however, in part due to drought and closures by foreign firms. Food shortages and the spread of HIV/AIDS have exacerbated the dire conditions of high unemployment, income inequality, and poverty. A National Emergency Response Committee (NERCHA) was established in 2001 to combat HIV/AIDS.

⁴⁰SOCIAL DEVELOPMENT

Social services have developed slowly. A system of pensions exists for formally employed persons. Old-age, disability, and survivorship is covered. The program is funded by 5% contribution by both employees and employers. Retirement is allowed between ages 45 and 50 and pensions may be paid as a one-time lump sum or divided into installments. Private work injury insurance is mandatory for all employers.

Women do not have full legal equality with men, and a married woman is virtually a legal minor. Women may not open a bank account, buy land, or leave the country without her husband's permission. In addition, women do not automatically transmit citizenship to their children, and cannot transfer property to them either. Domestic violence is commonplace, and rape is viewed as a

minor offense by most men. Women are inhibited from reported violence, and the court system is unsympathetic. Child abuse is also a widespread social problem despite legislation protecting the rights of children.

There are continued reports of the use of excessive force by police, and torture during interrogation. The law does not provide for freedom of speech and of the press, and the government restricts these activities. However, human rights organizations are permitted to operate.

⁴¹HEALTH

Major health problems include bilharzia, typhoid, tapeworm, gastroenteritis, malaria, kwashiorkor, and pellagra. In 2004, there were an estimated 18 physicians, 2 dentists, 4 pharmacists, and 320 nurses per 100,000 people. Traditional healers are still consulted by over 80% of the population. Only about 43% of the population has access to safe water, and 36% has adequate sanitation. About 56% of the population had access to health care services.

About 27% of married women used contraceptives. As of 2002, the crude birth rate and overall mortality rate were estimated at, respectively, 39.6 and 23.2 per 1,000 people. In 2005, average life expectancy was 33.22 years, the lowest in the world. The infant mortality rate was 72.92 per 1,000 live births. The immunization rates for children under one year of age were as follows: diphtheria and pertussis, 96%; polio, 96%; measles, 94%; tuberculosis, 100%; and tetanus, 75%.

The HIV/AIDS prevalence was 38.80 per 100 adults in 2003, the highest rate in the world. As of 2004, there were approximately 220,000 people living with HIV/AIDS in the country. There were an estimated 17,000 deaths from AIDS in 2003.

⁴²HOUSING

The search for jobs in urban settings has caused a housing shortage in these areas. Several squatter settlements have developed, accounting for as much as half of annual shelter production in cities. It has been estimated that about 60% of the urban population resides in temporary shelters, and that number grows as more and more households are unable to afford the high cost of home ownership. In response, the government has been working with international programs, such as the World Bank, to create and improve urban housing. In 2001, the Swaziland National Housing Board provided for over 1,000 rental units and 500 units for ownership to low- and middle-income families.

⁴³EDUCATION

The majority of primary and secondary schools are run by missions with grants from the government. Children go through seven years of primary and five years of secondary schooling (in three and two-year cycles). Schooling is not compulsory, and nominal fees are charged to parents. The academic year runs from August to May.

Primary school enrollment in 2003 was estimated at about 75% of age-eligible students. The same year, secondary school enrollment was about 32% of age-eligible students. It is estimated that about 75% of all students complete their primary education. The

student-to-teacher ratio for primary school was at about 31:1 in 2003; the ratio for secondary school was about 16:1.

Higher education is provided by the University of Swaziland and the Swaziland College of Technology. In 2003, it was estimated that about 5% of the tertiary age population were enrolled in tertiary education programs. The adult literacy rate for 2004 was estimated at about 79.2%, with 80.4% for men and 78.1% for women.

As of 2003, public expenditure on education was estimated at 7.1% of GDP.

⁴⁴LIBRARIES AND MUSEUMS

The Swaziland National Library Service was founded in 1971; with 250,000 volumes, it has 12 branches throughout the country and operates school libraries at secondary levels. There is also a mobile library service. The University of Swaziland in Kwaluseni has 180,000 volumes. The Swaziland Library Association was founded in 1984. The Swaziland National Museum in Lobamba, founded in 1972, contains collections primarily of ethnographic material and cultural objects of South Africa Bantu groups.

⁴⁵MEDIA

In 2003, there were an estimated 44 mainline telephones for every 1,000 people; about 15,600 people were on a waiting list for telephone service installation. The same year, there were approximately 84 mobile phones in use for every 1,000 people.

The government-operated Swaziland Broadcasting Service broadcasts radio programs in English and Siswati and television programs in English. As of 2004, there were two government-owned radio stations and one independent (religious) radio station. There was one privately owned television station, however, the latter was owned by a relative of the former king. The government also has a television station. In 2003, there were an estimated 162 radios and 34 television sets for every 1,000 people. The same year, there were 28.7 personal computers for every 1,000 people and 26 of every 1,000 people had access to the Internet. There were two secure Internet servers in the country in 2004.

There are two major daily English language newspapers, the *Times of Swaziland* and the *Swaziland Observer*, with circulations in 2002 of 18,000 and 11,000, respectively. Freedom of speech and of the press are said to be limited, especially on political matters.

⁴⁶ORGANIZATIONS

There are more than 123 cooperative societies, including the Swaziland Central Cooperatives Union. The national chamber of commerce and industry is in Mbabane. The National Consumer's of Swaziland was established in 1994. There are active professional associations, such as the Swaziland Nurses Association and Swaziland National Association of Teachers.

Educational organizations include the Swaziland Educational Research Association and Fundza, which works to establish school libraries throughout the country.

National youth organizations include the Swaziland Boy Scouts Association, Swaziland Workcamp Association, and the Swaziland Youth Forum. There are several sports associations in the country promoting amateur competition for athletes of all ages in a variety

of pastimes; many of these groups are affiliated with international counterparts, as well as with the Swaziland Olympic and Commonwealth Games Association.

Volunteer service organizations, such as the Lions Clubs International, are also present. Social action and development groups include the Human Rights Association of Swaziland and Emanti Esive (Water for Community Development), a health and wellness organization. There are national chapters of the Red Cross Society, UNICEF, and Caritas.

⁴⁷TOURISM, TRAVEL, AND RECREATION

Swaziland offers the tourist a magnificent variety of scenery and casinos at Mbabane, Nhlangano, and Pigg's Peak. The tea estates near the Mdzimba Mountains are also an attraction. Popular sports are tennis, squash, hiking, fishing, white-water rafting, lawn bowls (bowling on a green), and golf. If traveling from an infected area vaccination against yellow fever is required. Precautions against cholera, typhoid, polio, and malaria are recommended. Passports and travel documents are required of all visitors as well as visas from more than 145 countries including China and Russia.

In 2003, there were 218,813 visitors who arrived in Swaziland. Hotel rooms numbered 1,339 with 2,436 beds and a 33% occupancy rate. Over 50% of the visitors came from African nations.

According to 2005 US Department of State estimates, the daily cost of staying in Mbabane was \$247.

⁴⁸FAMOUS SWAZI

Sobhuza II (1899–1982) was king, or ngwenyama, of the Swazi nation from 1921 until his death. Mswati III (b.1968) became king in 1986.

⁴⁹DEPENDENCIES

Swaziland has no territories or colonies.

⁵⁰BIBLIOGRAPHY

Booth, Alan R. *Historical Dictionary of Swaziland*. Lanham, Md.: Scarecrow Press, 2000.

Bowen, Paul N. A Longing for Land. Tradition and Change in a Swazi Agricultural Community. Brookfield, Vt.: Avebury, 1993.

Gillis, D. Hugh. *The Kingdom of Swaziland: Studies in Political History*. Westport, Conn.: Greenwood Press, 1999.

Harris, Betty J. The Political Economy of the Southern African Periphery: Cottage Industries, Factories, and Female Wage Labour in Swaziland Compared. New York: St. Martin's, 1993.

Hope, Kempe R. *AIDS and Development in Africa: A Social Science Perspective.* New York: Haworth Press, 1999.

McElrath, Karen (ed.). *HIV and AIDS: A Global View*. Westport, Conn.: Greenwood Press, 2002.

Penn, Helen. *Unequal Childhoods: Children's Lives in Developing Countries.* New York: RoutledgeFalmer, 2005.

Zeilig, Leo and David Seddon. *A Political and Economic Dictionary of Africa*. Philadelphia: Routledge/Taylor and Francis, 2005.





TANZANIA

United Republic of Tanzania Jamhuri Ya Muungano Wa Tanzania

CAPITAL: Dodoma

FLAG: The flag consists of a black diagonal stripe running from the lower left corner to the upper right corner, flanked by yellow stripes. The diagonal stripes separate two triangular areas: green at the upper left and blue at the lower right.

ANTHEM: The Tanzanian National Anthem is a setting to new words of the widely known hymn *Mungu Ibariki Afrika (God Bless Africa)*.

MONETARY UNIT: The Tanzanian shilling (SH) of 100 cents is a paper currency. There are coins of 5, 10, 20, and 50 cents and 1, 5, 10, and 20 shillings, and notes of 10, 20, 50, 100, 200, 500, and 1,000 shillings. SH1 = \$0.00089 (or \$1 = SH1,123.2) as of 2005.

WEIGHTS AND MEASURES: The metric system is used.

HOLIDAYS: Zanzibar Revolution Day, 12 January; Chama Cha Mapinduzi Day, 5 February; Union Day, 26 April; International Workers' Day, 1 May; Farmers' Day, 7 July; Independence Day, 9 December; Christmas, 25 December. Movable religious holidays include 'Id al-Fitr, 'Id al-'Adha', Milad an-Nabi, Good Friday, and Easter Monday.

TIME: 3 PM = noon GMT.

¹LOCATION, SIZE, AND EXTENT

Situated in East Africa just south of the equator, mainland Tanzania lies between the area of the great lakes—Victoria, Tanganyika, and Malawi (Niassa)—and the Indian Ocean. It contains a total area of 945,087 sq km (364,900 sq mi), including 59,050 sq km (22,799 sq mi) of inland water. Comparatively, the area occupied by Tanzania is slightly larger than twice the size of the state of California. It is bounded on the N by Uganda and Kenya, on the E by the Indian Ocean, on the s by Mozambique and Malawi, on the sw by Zambia, and on the w by Zaire, Burundi, and Rwanda, with a total boundary length of 4,826 km (2,999 mi), of which 1,424 km (885 mi) is coastline. Tanzania claims part of Lake Malawi, although its internationally recognized boundary is the eastern shore.

The section of the United Republic known as Zanzibar comprises the islands of Zanzibar and Pemba and all islets within 19 km (12 mi) of their coasts, as well as uninhabited Latham Island, 58 km (36 mi) south of Zanzibar Island. Zanzibar Island lies 35 km (22 mi) off the coast, and Pemba Island is about 40 km (25 mi) to the NE. The former has an area of 1,657 sq km (640 sq mi), and the latter 984 sq km (380 sq mi).

Tanzania's capital city, Dodoma, is located on the Indian Ocean coast.

²TOPOGRAPHY

Except for the islands and a coastal strip varying in width from 16 to 64 km (10–40 mi), Tanzania lies at an altitude of over 200 m (660 ft). A plateau averaging 900–1,800 m (3,000–6,000 ft) in height makes up the greater part of the country. Mountains are grouped in various sections. The Pare range is in the northeast,

and the Kipengere Range is in the southwest. Kilimanjaro (5,895 m/19,340 ft), in the north, is the highest mountain in Africa.

On the borders are three large lakes: Victoria, the second-largest freshwater lake in the world, exceeded only by Lake Superior; Tanganyika, second only to Lake Baykal as the deepest in the world; and Lake Malawi. Lakes within Tanzania include Natron, Eyasi, Manyara, and Rukwa.

Tanzania has few permanent rivers. During half the year, the central plateau has no running water, but in the rainy season, flooding presents a problem.

Two-thirds of Zanzibar Island, to the center and the east, consists of low-lying coral country covered by bush and grass plains and is largely uninhabited except for fishing settlements on the east coast. The western side of the island is fertile and has several ridges rising above 60 m (200 ft). Masingini Ridge, at 119 m (390 ft), is the highest point on the island. The west and center of Pemba Island consists of a flat-topped ridge about 9.5 km (6 mi) wide, deeply bisected by streams. Pemba is hilly, but its highest point is only 95 m (311 ft). Apart from the narrow belt of coral country in the east, the island is fertile and densely populated.

³CLIMATE

There are four main climatic zones: (1) the coastal area and immediate hinterland, where conditions are tropical, with temperatures averaging about 27°C (81°F), rainfall varying from 100 to 193 cm (40 to 76 in), and high humidity; (2) the central plateau, which is hot and dry, with rainfall from 50–76 cm (20–30 in), although with considerable daily and seasonal temperature variations; (3) the semitemperate highland areas, where the climate is healthy and bracing; and (4) the high, moist lake regions. There is little seasonal variation in the Lake Victoria area, but the eastern sec-

tions average only 75–100 cm (30–40 in) of rain, while the western parts receive 200–230 cm (80–90 in). A small area north of Lake Niassa receives 250 cm (100 in) of rain. There are two rainy seasons in the north, from November to December and from March through May. In the south there is one rainy season, from November to March.

The climate on the islands is tropical, but the heat is tempered by sea breezes that are constant throughout the year, except during the rainy seasons. The seasons are well defined. From December to March, when the northeast monsoon blows, it is hot and comparatively dry. The heavy rains fall in April and May, and the lesser in November and December. It is coldest and driest from June to October, during the southwest monsoon.

⁴FLORA AND FAUNA

Common savanna species cover most of the drier inland areas—amounting to about one-third of the country—between altitudes of 300 and 1,200 m (1,000 and 4,000 ft). Two main types of closed-forest trees—low-level hardwoods and mountain softwoods—are found in high-rainfall areas on the main mountain masses and in parts of the Lake Victoria Basin. Wooded grasslands are widely scattered throughout the country. The drier central areas include bushlands and thickets. Grasslands and heath are common in the highlands, while the coast has mangrove forest. There are over 10,000 species of plants throughout the country.

The 4 million wild mammals include representatives of 316 species and subspecies, notably antelope, zebra, elephant, hippopotamus, rhinoceros, giraffe, and lion. Various types of monkeys are plentiful.

There are over 230 species of birds found in the country, ranging in size from ostrich to warbler. Insect life, consisting of more than 60,000 species, includes injurious species and disease carriers. There are at least 25 species of reptiles and amphibians and 25 poisonous varieties among the 100 species of snakes. Fish are plentiful.

The flora and fauna of Zanzibar and Pemba are varied. Mammals common to both are galagos, fruit-eating and insectivorous bats, genets, mongooses, small shrews, rats, and mice. Zanzibar has the leopard, Syke's monkey, civet, and giant rat. Unique species of tree coney are found on Pemba and Tumbatu Islands. There are also five unique mammals—Kirk's colobus (monkey), two elephant shrews, duiker antelope, and squirrel.

⁵ENVIRONMENT

The Ministry of Natural Resources and Tourism, the Tanzania National Parks Department, and the Ministry of Lands, Housing, and Urban Development are the government agencies entrusted with environmental responsibilities in Tanzania. One of the nation's major concerns is soil degradation as a result of recent droughts. Also of concern is the drop in water level at Lake Victoria. Some reports estimate that in the period of 1995–2005, the water level dropped by one meter.

The nation's land is also affected by the related problem of desertification. Tanzania lost 14.4% of its forest and woodland area between 1983 and 1993. Tanzania has 82 cu km of renewable water resources with 89% of annual withdrawals used for farming and 2% for industrial activity. About 92% of urban dwellers and 62% of the people living in rural areas have access to improved

water sources. The nation's cities produce about 1.8 million tons of solid waste per year.

According to a 2006 report issued by the International Union for Conservation of Nature and Natural Resources (IUCN), the number of threatened species included 34 types of mammals, 37 species of birds, 5 types of reptiles, 40 species of amphibians, 28 species of fish, 17 types of mollusks, 16 species of other invertebrates, and 239 species of plants. The nation's marine habitats are threatened by damage to its coral reefs caused by the fishing industry's use of dynamite. Threatened species included the Uluguru bush-shrike, green sea turtle, hawksbill turtle, olive ridley turtle, and Zanzibar suni. At least 16 species of fish have become extinct.

⁶POPULATION

The population of Tanzania in 2005 was estimated by the United Nations (UN) at 36,481,000, which placed it at number 33 in population among the 193 nations of the world. In 2005, approximately 3% of the population was over 65 years of age, with another 45% of the population under 15 years of age. There were 99 males for every 100 females in the country. According to the UN, the annual population rate of change for 2005–2010 was expected to be 2.4%, a rate the government viewed as too high and sought ways to reduce the fertility rate, which stood at more than five births per woman. The projected population for the year 2025 was 52,604,000.

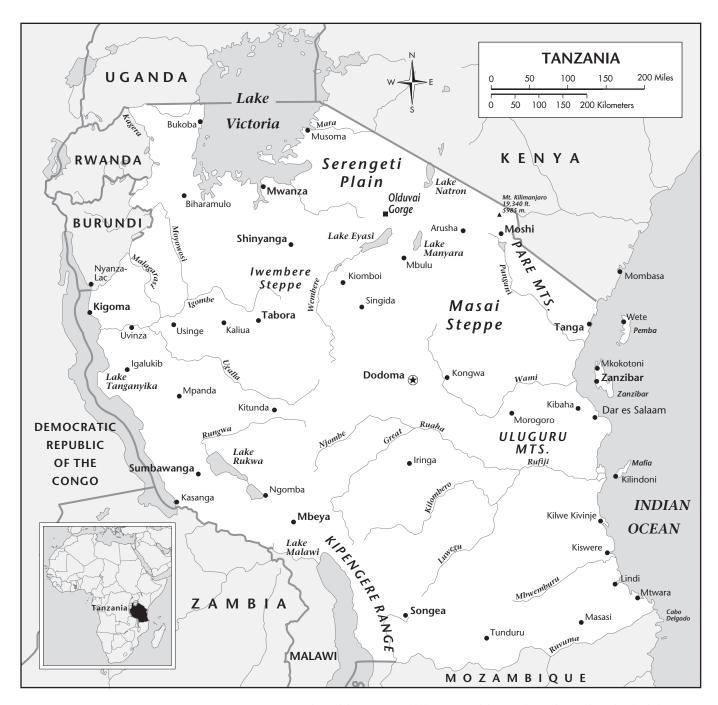
The overall population density was 39 per sq km (100 per sq mi). The most densely populated regions are the well-watered or elevated areas, particularly in the Usambara Mountains around Kilimanjaro and Meru, on the shores of Lake Victoria, in the Southern Highlands, and in the coastal areas around Tanga and Dar es Salaam.

The UN estimated that 32% of the population lived in urban areas in 2005, and that urban areas were growing at an annual rate of 4.24%. The 2002 Tanzania census reported a metropolitan population for Dodoma, the capital, of 1,698,996. Other large cities and their 2002 regional populations include Mwanza, 2,665,956; Dar es Salaam, 2,497,940; Tanga, 1,742,412; Kigoma, 1,240,939; Arusha, 1,221,890; and Zanzibar 1,003,794.

The prevalence of HIV/AIDS has had a significant impact on the population of Tanzania. The UN estimated that 7.8% of adults between the ages of 15–49 were living with HIV/AIDS in 2001. The AIDS epidemic causes higher death and infant mortality rates, and lowers life expectancy.

⁷MIGRATION

Out of an estimated Asian population of 100,000 in 1967, almost half, most of them with British passports, had left the country by 1980. Arabs, who were the dominant group on Zanzibar before the 1964 revolution, despite forming less than 20% of the population, fled after the event to the mainland or the Middle East. There is some emigration of laborers seeking work in neighboring countries, but Tanzanians who leave the country without authorization are subject to prosecution on return. During the clove harvest, labor moves from the towns to the clove plantations, from Zanzibar to Pemba, and from the mainland territories to Pemba. As a result of migration from rural areas to the cities, the urban population



LOCATION: 1° to 11°45′ s; 29°21′ to 40°25′ E. BOUNDARY LENGTHS: Uganda, 418 kilometers (260 miles); Kenya, 769 kilometers (478 miles); total coastline (including coasts of Zanzibar and Pemba islands), 1,271 kilometers (790 miles); Mozambique, 756 kilometers (470 miles); Malawi, 451 kilometers (280 miles); Zambia, 322 kilometers (200 miles); Democratic Republic of the Congo, 459 kilometers (285 miles); Burundi, 451 kilometers (280 miles); Rwanda, 217 kilometers (135 miles).

TERRITORIAL SEA LIMIT: 50 miles.

is estimated to be growing by 6.5% per year. Urban authorities are empowered to return the unemployed to their villages.

In October 1993, around 250,000 Burundian refugees fled to Tanzania to escape from a military coup in Burundi. Most of these refugees returned within three months. Following the genocide in Rwanda, 500,000 Rwandan refugees arrived in April 1994. In 1996, 220,000 Rwandan refugees in Burundi fled to Tanzania to escape from the fighting in northern Burundi; they were allowed to enter based on humanitarian grounds. By December 1995, around

500,000 were repatriated following an agreement between Tanzania, Rwanda, and the United Nations High Commissioner for Refugees (UNHCR). In 1995, 18,000 Mozambicans entered Tanzania. Since 1997, 33,000 Zaireans and 59,000 Burundians have entered Tanzania. The total number of migrants living in Tanzania in 2000 was 893,000. As of 2004, there were 602,088 refugees in Tanzania, including some 443,000 from Burundi, and 153,000 from DROC. There were also 166 asylum seekers and 2 returned refugees. In 2004, Tanzania remained the fourth-largest asylum country.

In 2005, the net migration rate was estimated as -3.11 per 1,000 population. The government viewed the migration levels as satisfactory.

⁸ETHNIC GROUPS

Mainland-native Africans constitute 99% of the total population. About 130 tribes have been categorized into 5 ethnic groups distinguishable by their physical characteristics and languages. Approximately 95% of Tanzanians may be roughly classified as Bantu, a comparatively recent blend mainly of Hamitic and Negroid stocks. Tribes range in membership from only a few thousand to the Sukuma tribe, which numbers more than two million. Other major tribes include the Nyamwezi, Makonde, Haya, and Chagga. The Luo, east of Lake Victoria, are the only people of Nilotic origin; the Masai of the northern highlands are Nilo-Hamites. A very small number of Bushmen-like people are scattered throughout northern Tanzania, where small tribes of Cushitic origin also live. The inhabitants of Zanzibar and Pemba are chiefly descendants of mainland Africans or are of mixed African and Arab extraction. The remaining 1% of the populace is made up of non-Africans, including Arabs, Asians, and Europeans.

⁹LANGUAGES

Most Tanzanians speak variations of Bantu languages and dialects. Various languages also have Hamitic or Nilotic origins. Swahili (or Kiswahili) is the official language, as well as the lingua franca, and is understood in most parts of the country, although its usefulness declines toward the west. English, also an official language, is the primary language of commerce, administration, and higher education. Kiunguja, a form of Swahili, and Arabic are widely spoken in Zanzibar. The first language of most people is one of the local languages.

¹⁰RELIGIONS

Since religious demography has been removed from government censuses as of 1967, reliable statistics on religious affiliation are difficult to obtain. Sociologists and religious leaders estimate that between 30–40% of the total population are Christian and that about an equal percentage are Muslim. The Christian churches represented include Roman Catholic, Pentecostal, Protestant, Seventh-Day Adventist, the Church of Jesus Christ of Latter-Day Saints, and Jehovah's Witnesses. A majority of the Muslims are Sunni, while others belong to one of several Shia groups. On the island of Zanzibar, about 99% of the inhabitants are Muslim.

Though the constitution forbids religious discrimination, many Muslims believe that they are disadvantaged with less representation in civil service, government, and other public institutions. A number of fundamental Muslims argue that the government is attempting to institute a Christian state. A 2001 Mufti Law allows the president of Zanzibar to appoint a mufti (Islamic leader) as a Zanzibar government official who settles religious disputes involving Muslims and generally monitors Muslim activities on the island. On the mainland, the National Muslim Council of Tanzania (BAKWATA) is a nongovernmental organization that has elected their own mufti. Several Muslims object to the government support shown for the appointment or elections of muftis, believing that it will only lead to government control of Islamic religious affairs. Fundamental Muslim groups on Zanzibar have initiated

highly confrontational, anti-Christian proselytizing campaigns, and Christian fundamentalists have responded by calling Muslims "servants of Satan." Tension also exists between fundamental and moderate Muslim groups, as the fundamentalists criticize secular Muslims who drink alcohol and marry Christian women. Certain Christian and Muslim holidays are celebrated as national holidays.

¹¹TRANSPORTATION

As of 2004, the Tanzanian Railways Corporation operated domestic railway services on 3,690 km (2,218 mi) of track, all of it narrow gauge. The Central Line extends 1,255 km (780 mi) from Dar es Salaam to Kigoma; its main branch lines are Tabora to Mwanza (381 km/237 mi) and Kaliua to Mpanda (211 km/131 mi). The Northern Line, extending from Dar es Salaam and Tanga to Moshi and Arusha, is linked to the railway systems of Kenya and Uganda. The 1,857-km (1,154-mi) Tazara railway, operated by the Tanzania-Zambia Railway Authority, links Dar es Salaam in Tanzania with Kpiri Mposhi in Zambia; 962 km (598 mi) of the line are in Tanzania. The Tazara railway is used mainly to transport goods for Zambia and Malawi. In 2002, Tanzania had 85,000 km (52,819 mi) of roads, 4,250 km (2641 mi) of which were paved. In 2003, there were 20,100 passenger cars and 50,200 commercial vehicles.

Tanzania has a small national merchant shipping line of three freighters and one tanker. The principal ports on the mainland are Dar es Salaam, Mtwara, Tanga, and Lindi, all of which are managed by the Tanzanian Harbours Authority. Tanzanian ports handle cargo for landlocked Zambia, Zaire, Uganda, Rwanda, and Burundi. Freight and passenger vessels serve Mwanza and other Lake Victoria ports, among them Bukoba and Musoma. A joint Burundian-Tanzanian shipping company operates on Lake Tanganyika, and the Tanzanian Railways Corporation operates vessels on lakes Tanganyika, Victoria, and Niassa. Tanzania's rivers are not navigable. In 2005, Tanzania's merchant fleet comprised 11 ships of 1,000 GRT or more, totaling 25,481 GRT.

Airports in 2004 totaled an estimated 123, only 11 of which had paved runways as of 2005. Most internal air services are operated by Air Tanzania, which also flies internationally. Charter companies operate flights to government-maintained airports, landing fields, and privately owned airstrips. Foreign airlines provide service from international airports at Dar es Salaam and in the vicinity of Mt. Kilimanjaro (opened in 1971). There is also an international airport on Zanzibar, which maintains its own airline, Zanair. In 2003, scheduled airline traffic carried about 150,000 passengers.

¹²HISTORY

Paleontologists Louis and Mary Leakey, working at Olduvai Gorge and elsewhere in northern Tanzania, uncovered fossil evidence that humanlike creatures inhabited the area at least as early as 3.7 million years ago. Excavations of Stone Age sites have revealed that the hunter-gatherers of the late Stone Age, known as Bushmen, were gradually displaced by successive waves of Cushitic, Bantu, and Nilotic peoples. By the 1st millennium AD, the Iron Age Urewe culture had developed along the western shore of Lake Victoria.

Arabs from the Persian Gulf area were engaged in trade along the Indian Ocean coast by the 9th century AD and by the 12th cen-

tury had established trading posts on the mainland and the offshore islands. Intermarriage between the Arabs and coastal Bantu-speaking peoples resulted in the creation of the Swahili people and language. (Swahili literally means "of the coast.")

The first contacts of European nations with the East African coast were incidental to their quest for spices. In 1498, Vasco da Gama rounded the Cape of Good Hope, and thereafter the Portuguese established trading and supply posts on the East African coast for their ships on the way to India. Eventually, the Portuguese lost control of the sea routes, and in 1698, the Ya'aruba imam of the Ibahdi Arabs of Oman, Sa'if bin Sultan, expelled the Portuguese from every position that they held north of Mozambique. The Ibahdis of Oman long remained in at least nominal control of East Africa, and there was a lucrative trade in slaves and ivory.

Sayyid Sa'id bin Sultan (the ruler of Oman during 1806–56), above all others, must be regarded as the founder of modern Zanzibar. Sa'id first visited Zanzibar in 1828, and in 1840, he made the island his capital. A believer in free trade, he encouraged foreign merchants, including Indians, broke up Arab monopolies, and made commercial treaties with the United States and the United Kingdom. Zanzibar is indebted to him most for his establishment of the clove tree. By the time he died in 1856, he had established a large, loosely held empire that included Oman, Zanzibar, and the East African coast inland to the Great Lakes and the Congo. Zanzibar produced three-quarters of the world's clove supply on plantations worked by slaves from the mainland. British pressure forced the closing of the slave trade in 1876, although slavery itself was not abolished until 1897.

The rise of Zanzibar as a commercial center was largely due to its trading links to the interior. Many of the caravan routes that stretched across East Africa were pioneered by African mainland societies. For example, the Yao living around Lake Malawi supplied the southern Tanzania trading town of Kilwa with slaves and ivory. African societies that gained control over the trade routes enhanced their power and wealth. In northeast Tanzania, a powerful trading and military state emerged in the 1860s in Urambo. Its leader, Mirambo was an excellent military and commercial strategist. He challenged the position of coastal traders in the area as well as the leading states that were closely aligned to Zanzibar.

The first Europeans to explore the interior were the British Sir Richard Francis Burton and John Hanning Speke, who crossed the country in 1857 to search for the source of the Nile, which Speke discovered in 1858. In 1866, Sultan Majid of Zanzibar began building the coastal town of Dar es Salaam ("Haven of Peace"). In 1871, Scottish missionary and explorer David Livingstone had reached Ujiji when his whereabouts became unknown to the outside world; the Anglo-American explorer Henry Morton Stanley, commissioned by a US newspaper, located him there later in that year. Tanganyika (the name for the mainland prior to the 1964 union with Zanzibar) came under German influence in 1884–85, when Karl Peters concluded treaties with chiefs of the interior in order to secure a charter for his German East Africa Company.

In 1890, two treaties between Germany and Great Britain were signed: the first partitioned the territories on the mainland hitherto controlled by the sultan of Zanzibar; the second officially recognized Anglo-German spheres of influence, excluded Germany from the Upper Nile, and established a British protectorate over Zanzibar and Pemba. Tanganyika and Ruanda-Urundi (now

Rwanda and Burundi) became recognized as German East Africa in 1891. As they occupied the interior, the German-led troops put down African opposition and uprisings. Intense military opposition to the European imperialism was led by Mirambo of the Nyamwezi in northwest Tanzania, by Mkwawa of the Hehe in southern highlands and by Meli of the Chagga around Kilimanjaro. However, the most bloody and intense opposition to German rule was the Maji-Maji war from 1905-1907. This war was inspired by Kinjekitile, a charismatic spiritual leader from southern Tanzania, succeeded in uniting a large number of African societies to fight the Germans. People who took Kinjekitile's medicine were told that the "white man's' bullets" could not harm them. After initial battlefield successes, the Germans initiated a scorched earth policy that eventually starved southern Tanzania into submission. During World War I, a small German force led by Gen. Paul von Lettow-Vorbeck fought a long defensive guerrilla war against British armies, and much of Tanganyika was laid waste.

Moving Toward Independence

Beginning in 1920, the United Kingdom administered Tanganyika as a mandate of the League of Nations. A customs union was established with Kenya and Uganda, the cultivation of export crops was encouraged, and a system of indirect rule was instituted. A Legislative Council for Tanganyika was created in 1926, but not until 1945 were seats reserved for Africans. In 1946, Tanganyika became a UN trust territory. After 1954, the Tanganyika African National Union (TANU) petitioned the UN Trusteeship Council to put pressure on the UK administration to establish a timetable for independence. TANU-supported candidates won the elections of 1958–60 for the Legislative Council, and Julius Nyerere became chief minister in September 1960. On 9 December 1961, Tanganyika became an independent nation. On 9 December 1962, it was established as a republic, headed by Nyerere as president.

In Zanzibar, a Legislative Council with an elected element had been established in 1957. On 24 June 1963, a deeply divided Zanzibar attained internal self-government; it became completely independent on 10 December 1963 under the (ZNP) Zanzibar Nationalist Party. On 12 January 1964, however, the ZNP government was overthrown by African nationalists allowing ZNP's bitter rivals the ASP (Afro-Shirazi Party) to take power. The sultan, who had fled, was deposed, and Abeid Karume was installed as president. On 26 April 1964, Tanganyika merged with Zanzibar and became the United Republic of Tanganyika and Zanzibar, with Nyerere as president; in October, the name was changed to Tanzania. Karume, still president of Zanzibar and a vice president of Tanzania, was assassinated on 7 April 1972; his successor as head of the Zanzibar Revolutionary Council was Aboud Jumbe.

Under Nyerere, Tanzania became steadily more socialist. In international affairs, Tanzania became one of the strongest supporters of majority rule in southern Africa, backing liberation movements in Mozambique, Southern Rhodesia (now Zimbabwe) and South Africa. Growing differences between the East African Community's three members (Kenya, Tanzania, and Uganda) led to the breakup in 1977 of the 10-year-old group. Tanzania's border with Kenya remained closed until 1983. On 30 October 1978, Ugandan forces invaded Tanzania; Nyerere retaliated by sending 20,000 Tanzanian troops into Uganda. Ugandan President Idi Amin's forces were routed in April 1979, and former president Milton

Obote, who had been living in exile in Tanzania, was returned to power. In 1982, Tanzanian troops helped put down an army mutiny in the Seychelles.

In 1980, Nyerere was reelected without opposition to his fifth and last term as president. During the early 1980s, Tanzania was plagued by poor economic performance, and there was a small, unsuccessful army mutiny against Nyerere in January 1983. There was also rising dissatisfaction in Zanzibar over the islands' political ties to the mainland; an attempt to overthrow Jumbe in June 1980 failed. In 1984, Jumbe and his colleagues, including his Chief Minister Seif Shariff Hamad, attempted to push for more autonomy for Zanzibar. As a result, Aboud Jumbe was pressured by the union government to resign his posts as vice president of Tanzania and president of Zanzibar in January 1984. His Chief Minister, Seif Shariff Hamad was detained. Ali Hassan Mwinyi, Jumbe's successor, was elected president of Zanzibar in April 1984. He was succeeded by Idris Abdul Wakil in October 1985. Mwinyi succeeded Nyerere as president of Tanzania in November 1985, following presidential and parliamentary elections, and was reelected in 1990. Mwinyi was identified with those in the ruling party, Chama Cha Mapinduzi (CCM), seeking greater political and economic liberalization, and in 1990 Nyerere resigned as chairman of the CCM. On 14 October 1999 Julius Nyerere died of leukemia. Idris Wakil, died shortly after on 15 March 2000.

Liberalization was not easy to attain. Except for religion, the CCM controlled almost all areas of social affairs. Party cells at work and in the community shadowed Tanzanians constantly. In February 1992, at an extraordinary national conference of CCM, delegates voted unanimously to introduce a multiparty system. On 17 June 1992, Mwinyi signed into law constitutional amendments that allowed new parties (with certain exceptions) to participate in elections. The first multiparty elections since the reinstitution of multiparty politics were local government elections held in 1994. In the elections the ruling party CCM soundly defeated the opposition parties. Despite strong government and CCM support for liberalization, the state is at least rhetorically committed to socialism as the concept of "socialism and self-reliance" is retained in article nine of the union constitution.

Rifts between the mainland (Tanganyika) and Zanzibar grew in the 1990s, often linked to the ongoing Christian–Muslim division. In December 1992, in violation of the constitution, the government in heavily Muslim Zanzibar covertly joined the Organization of Islamic Countries (OIC). In August 1993, parliament debated a motion calling for constitutional revisions to create a separate government for Tanganyika, to parallel the Zanzibar government. At that point, Zanzibar agreed to withdraw from the OIC and to allow Tanzanians from the mainland to visit without passports.

In April 1993, fundamentalist Muslims were arrested for attacking owners of pork butcheries in Dar es Salaam. Demonstrations at their trials led to more arrests and a government ban on the Council for the Propagation of the Koran. Around the same time the government also arrested an evangelist pastor named Christopher Mtikila who had formed a political party not recognized by the government. Mtikila, a populist preacher, accused the government of selling the country off to Arabs and Zanzibaris and his actions helped to heighten Christian–Muslim tensions. Mwinyi shuffled his cabinet several times in 1993 to balance Christian and Muslim interests. Later under the Mkapa regime, religious ten-

sions became apparent again when Muslims protested over the arrest of a religious leader from the Mwembechai Mosque in Dar es Salaam on the grounds that he was threatening peace and stability through his provocative sermons. In a demonstration that followed the arrest, two people were shot dead by the police and 135 demonstrators were arrested.

From the constitutional amendment of 1992 sprang the elections of October 1995, the first multiparty elections in Tanzania since the 1960s. However, the CCM commitment to a fair and open election was questioned. CCM candidate Benjamin Mkapa was elected union president in a vote that opposition parties and international observers considered flawed. On Zanzibar, international observers and the opposition Civic United Front (CUF) believed that CCM intimidation and vote rigging influenced the election results for the islands' government to favor CCM. The CUF claimed victory, only to have the CCM reject the results. The CCM-dominated electoral commission then declared CCM candidate Salmin Amour the winner of the presidential race and gave the CCM the majority of seats in Zanzibar's House of Representatives. CUF boycotted sessions of the Zanzibar House and refused to recognize the Amour government until a 1999 Commonwealth-brokered agreement was reached between the two rival parties. Despite the agreement, political tensions on the islands were high as the October 2000 elections approached.

Among the major problems inherited by Mkapa was the fate of the 700,000 refugees living in camps near the northern and western borders. Tanzania had taken in some 500,000 Rwandan refugees who fled the violence in their country since 1980. In one day at the height of the 1994 genocide in Rwanda, 200,000 refugees crossed over the border. Additionally, the government took in 200,000 refugees from Burundi. The strain on the country's resources, coupled with incursions into Tanzania by Tutsi dominated Burundi government forces chasing Hutu rebels, led the government to close its borders in 1995. In February 1997, Tanzania implemented its much-criticized plan to repatriate or expel its refugee population. In 1998 Tanzania severed its relations with Burundi and refused to recognize the military government of Maj. Pierre Buyoya. In response, Burundi closed its embassy in Dar es Salaam. Repatriation of Rwandan refugees was nearly completed by end of 2002.

On 7 August 1998, simultaneous bombings of the US embassies in Nairobi and Dar es Salaam—claiming 12 Tanzanian lives—were attributed to Osama bin Laden's al-Quaeda organization. Combined investigations and close cooperation between the Tanzanian and US governments facilitated the capture of a number of the terrorists. However, in early 2003 Western governments issued warnings to their citizens of possible terrorist threats on Zanzibar, which had a devastating impact on the economy with some hotel bookings down by 50%.

In October 2000, Tanzanians went to the polls reelecting Benjamin Mkapa and giving the ruling CCM party 244 of 272 seats in the parliament. The CUF disputed the results in Zanzibar, and in January 2001 after the government declared a protest march illegal, security forces shot and killed approximately 30 persons, seriously injured 300, and displaced some 2,000 more. On 26 February 2001, in what appeared to be a revenge murder, the CCM secretary general for Pemba was found killed with machete slashes to his skull and body. Following year-long talks between the CCM

and CUF, a constitutional amendment act was passed by the Zanzibari parliament on Pemba island towards the implementation of a reconciliation agreement signed by the two parties in October 2001. The passage of the act meant a review of the judiciary and Zanzibar Electoral Commission (ZEC), as well as the introduction of a director of public prosecution.

Presidential and parliamentary elections were held on 14 December 2005. Originally scheduled for 30 October, the elections were postponed due to the death of a vice presidential candidate. These polls were the third since the country returned to multiparty rule in 1992. They were also significant in that the incumbent President Benjamin Mkapa, who has served two consecutive terms, stepped down in accordance with the constitution. Jakaya Kikwete was elected president winning 80.3% of the votes. The next presidential election was scheduled for 2010.

Elections for the presidency of Zanzibar and its House of Representatives took place on 30 October 2005, as scheduled. Amani Abeid Karume of CCM won 53.18% of the votes and Seif Sharif Hamad of CUF won 46.07% of the votes in the presidential election. Voter turnout was high at 90.8% of registered voters. Immediately after the results were announced, riots broke out and a number of people were beaten and shot by the police. CUF protested the results claiming that Karume had won the presidency in Zanzibar through rigging. In the Zanzibar House of Representatives, CCM won 30 of the 50 seats and CUF took 19, with one seat being invalidated.

As of mid-2005, Tanzania faced a number of issues and challenges. According to the UNDP human development report for 2005, Tanzania ranked 164 out of 173 countries making it one of the world's poorest nations. The HIV adult prevalence rate was 11% with over two million people infected with the virus. The US State Department report on democracy and human rights observed that while Tanzania had improved its respect for human rights in recent years, the government's overall record remained poor. The report found that police were more disciplined in recent years, but members of the police and security forces committed unlawful killings and mistreated suspected criminals. The most serious violations of human rights resulted from election-related violence in Zanzibar in 2001 and in October 2005.

¹³GOVERNMENT

A new constitution, replacing the 1965 interim document, went into effect April 1977 and was substantially amended in October 1984 and in 1992. It has been amended eight times.

The president, who is both chief of state and head of government, can be elected for no more than two five-year terms by universal adult suffrage. Before the constitutional amendments in 1992, the sole legal party Chama cha Mapinduzi (CCM) nominated the president. Two vice presidents, whom he appointed, assisted him: one was the prime minister and the other was the president of Zanzibar. As of 1995, the president is assisted by a vice president, prime minister, and cabinet. If the president of Tanzania is from Zanzibar, the vice president must be from the mainland and vice-versa.

As of 1995, the 274-seat unicameral national assembly consists of 232 members elected by universal adult suffrage for five-year terms, 36, or 15%, of the seats reserved for women nominated by their parties (parties nominate the women members of parliament

in proportion to the number of seats they control), and 5 members from the Zanzibar House of Representatives and the attorney general. Presidential and legislative elections are held concurrently, and in each legislative constituency. All candidates in competing in elections must belong to political parties. The prime minister, who is chosen from the assembly members, heads the assembly. If the president withholds his assent from a bill passed by the assembly, it does not become a law unless the assembly passes it again by a two-thirds majority. The president may dissolve the assembly and call for new presidential and legislative elections if he refuses to assent to a law passed by such a majority within 32 days of its passage.

The Revolutionary Council of Zanzibar, which held power on the islands since 1964, adopted a separate constitution in October 1979, which it replaced in January 1984. The new constitution provides for a popularly elected president and a 75-member Council of Representatives, 50 of whom are popularly elected and 25 appointed. The government of Zanzibar has exclusive jurisdiction over internal matters, including immigration, finances, and economic policy. Since the 1990s, a trend toward greater autonomy for Zanzibar has been the basis of political tension with the mainland.

The Articles of Union and Acts of Union of 1964 provided for two governments: the union government, which also handled mainland issues, and the Zanzibar government, which dealt with nonunion matters pertaining to Zanzibar. The Tanganyikan constitution of 1962 was amended to accommodate the two government arrangement, which has remained in place ever since. However, the two-government system has been criticized as favoring Zanzibar because there is no separate government for the mainland. Moreover, Zanzibar's representation in parliament is considered to be disproportionate to its small population. In August 1993, following Zanzibar's attempt to join the OIC in violation of the constitution, the National Assembly adopted a resolution that provided for the possibility of setting up a mainland or Tanganyikan government to parallel that of Zanzibar. The issue of a federated system with three governments has remained a bone of contention between CCM and the opposition parties.

Renegotiation of the Union pact was the key issue of the 1995 elections, the first contested elections on Tanzania in 20 years. Although the former ruling party emerged from those elections with the Zanzibar presidency and a majority in the House of Representatives, the secessionist movement remained strong on the islands. The Zanzibar government established its own department of revenue and foreign affairs.

In February 2000 the Zanzibar CCM and the mainland CCM factions clashed over a constitutional amendment that would have allowed Zanzibar's President Salmin Amour to seek a third term. CCM's National Executive Committee postponed consideration of the issue until after the 2000 elections, effectively blocking Amour's bid. On 29 October 2000, Zanzibar elected Amani Abeid Karume president, and Benjamin Mkapa was returned president of the Tanzanian republic. In 2005 Jakaya Kikwete was elected president with 80.3% of the votes. In controversial Zanzibar elections held in October 2005, Karume won 53.18% of the votes to retain the Zanzibar presidency.

¹⁴POLITICAL PARTIES

At independence in 1961, Tanganyika (Tanzania Mainland) had a multiparty political system. The Tanganyika African National Union (TANU), established in 1954, was the overwhelmingly dominant political party in preindependence Tanganyika. Other political parties of this era included the United Tanganyika Party, the African National Congress, and the All Muslim National Unity of Tanganyika. In Zanzibar, there were three important political parties prior to independence. These were the ZNP (Zanzibar Nationalist Party, ASP (Afro-Shirazi Party), and ZPPP (Zanzibar and Pemba Peoples's Party). On 5 February 1977, ASP the ruling party of Zanzibar and TANU merged into the Chama Cha Mapinduzi (CCM) or Revolutionary Party. It became the sole legal political party in Tanzania. All candidates had to be approved by the CCM and were permitted to campaign only on the CCM platform. Elections within the single party framework were competitive, however. In the balloting on 13 and 27 October 1985, 328 candidates competed for 169 elective seats in the National Assembly. In 1987, former president Julius K. Nyerere was reelected chairman of the CCM. He stepped down in 1990, to be succeeded by Ali Hassam Mwinyi.

The CCM officially favors nonracism and African socialism. The basic aims, laid down in Nyerere's Arusha Declaration of 1967, are social equality, self-reliance, economic cooperation with other African states, *ujamaa* (familyhood), and the development of forms of economic activity, particularly in rural areas, based on collective efforts. However, since the late 1980s, CCM has slowly transformed itself into a pro-market, pro-business party. The party is divided into locally organized branches, which are grouped into districts, which in turn are grouped into regions. The 172-member National Executive Committee is the principal policymaking and directing body of the CCM. A central committee of 18 members is elected at periodic party congresses.

Although Tanzania amended its constitution in 1992 to become a multiparty state, the CCM still controls government. Other parties have tried to organize, and have complained of harassment by government and CCM activists. Before taking part in elections, the new parties undergo a six-month probation during which they can recruit and organize. Some 20 opposition groups had registered in the first four months of their legality. However, parties representing regional, racial, ethnic, or religious groups are explicitly prohibited.

Multiparty elections were held in Zanzibar on 25 October 1995 and union-wide on 29 October 1995. International observers and opposition parties accused the CCM of voter fraud and intimidation of opposition candidates in Zanzibar. While Civic United Front (CUF) claimed victory, on 26 October, the election commission declared CCM presidential candidate Salmin Amour the winner by 1,565 votes over the CUF's Seif Shariff Hamad. The CCM also won 26 of the 50 seats in the House of Representatives. Citing fraud in the election, the CUF boycotted the House and refused to recognize the Amour government. CCM-CUF tension in Zanzibar increased dramatically after the government arrested eighteen CUF members and charged them with treason, an offence punishable by death. Four of those charged with treason were CUF members of the Zanzibar House of Representatives. The Commonwealth Secretary General, Chief Emeka Anyaoku, tried to reconcile the two parties. An agreement was reached between the two parties in 1999 but tensions on the island remained high as CUF charged CCM with not living up to the agreement. As the 2000 elections approached, the treason suspects were still behind bars and clamoring to run for office from prison.

The Union election held on 29 October 1995 was so disorganized that it was cancelled in Dar es Salaam and held again on 19 November. In the presidential election, CCM candidate Benjamin Mkapa won with 61.8% of the vote. Former Deputy Prime Minister Augustino Mrema of the National Convention for Constitutional Reform received 27.7%; Ibrahim Lipumba of the Civic United Front won 6.4%, and John Cheyo of the United Democratic Party captured 3.97%. Parliamentary election results saw the CCM win 59.2% of the vote and 186 seats; NCCR, 21.83% and 16 seats; CUF, 5% and 24 seats; Chadema, 6.2% and 3 seats, and UDP, 3.3% and 3 seats.

As of the October 2000 elections there were 12 permanently registered opposition parties: Civic United Front/Chama Cha Wananchi (CUF), the National Convention for Constitutional Reform (NCCR-Mageuzi), the Union for Multiparty Democracy (UMD), Chama cha Demokrasia na Maendeleo (CHADEMA), the National League for Democracy (NLD), the Tanzania Peoples Party (TPP), the Tanzania Democratic Alliance (TADEA), the National Redemption Alliance (NRA), the Popular National Party (PONA), the United Peoples Democratic Party (UPDP), the United Democratic Party (UDP), and the Tanzania Labor Party (TLP).

In the presidential elections on 29 October 2000, CCM candidate Benjamin William Mkapa was reelected president with 71.7% of the vote, defeating CUF candidate Ibrahim Haruna Lipumba who garnered 16.3%. TLP candidate Augustine Lyatonga Mreme managed to obtain 7.8%, and John Momose Cheyo of the UDP 4.2%. In the National Assembly, the CCM won 244 of 272 seats to 16 for the CUF, 4 for CHADEMA, 3 for TLP, and 2 for UDP. In the Zanzibar House of Representatives the CCM won 34 seats to 16 for CUF. However, on Zanzibar the elections and postelections period were marred by violent civil unrest.

The results of the 2005 National Assembly election were as follows: CMM, 206 seats; CUF, 19 seats; CHADEMA, 5 seats; other, 2 seats; 37 women were appointed by the president, and Zanzibar representatives, 5 seats. The results of the 2005 Zanzibar House of Representatives election were as follows: CCM, 30 seats; CUF, 19 seats; and 1 seat was nullified with a rerun scheduled.

In the Union elections scheduled for December 2005, ten political parties fielded candidates for the presidency of Tanzania. Benjamin Mkapa of CCM stepped down as mandated by the constitution. CCM fielded Jakaya Kikwete who won the presidency with 80.3% of the votes, while Sauti ya Umma (SAU) was represented by Henry Kyara and CUF supported Ihrahim Lipumba who won 11.7% of the votes. Other presidential candidates included Emmanuel Makaidi of National League for Democracy (NLD); Freeman Mbowe of Chama cha Demokrasia na Maendeleo (CHADEMA) (won 5.9% of the votes); Augustine Mrema of Tanzania Labour Party (TLP); Christopher Mtikila of Democratic Party (DP); Sengondo Mvungi of National Convention for Construction and Reform-Mageuzi (NCCR-Mageuzi) also supported by the Forum for the Restoration of Democracy (FORD), National Reconstruction Alliance (NRA), Union for Multiparty Democracy (UMD), and United People's Democratic Party (UPDP);

Anna Senkoro of Progressive Party of Tanzania-Maendeleo (PPT-Maendeleo); and Leonard Shayo of Demokrasia Makini (MAKI-NI). The next general elections were to be held December 2010.

¹⁵LOCAL GOVERNMENT

Mainland Tanzania is divided into 20 administrative regions, which are subdivided into 86 districts. Zanzibar and Pemba are divided into five regions. Regional commissioners are appointed by the central government, as are district commissioners and development directors for the districts.

The units of local government are district development councils. Each district development council includes elected members, but these bodies are only advisory. In Zanzibar, revolutionary committees are responsible for regional administration.

¹⁶JUDICIAL SYSTEM

Mainland Tanzanian law is a combination of British, East African customary law, and Islamic law. Local courts are presided over by appointed magistrates. They have limited jurisdiction, and there is a right of appeal to district courts, headed by either resident or district magistrates. Appeal can be made to the High Court, which consists of a chief justice and 17 judges appointed by the president. It has both civil and criminal jurisdiction over all persons and all matters. Appeals from the High Court can be made to the five-member Court of Appeal. Judges are appointed to the Court of Appeal and the High Court by the president on the advice of the chief justice and to courts at lower levels by the chief justice.

In 1985, the Zanzibar courts were made parallel to those of the mainland. Islamic courts handle some civil matters. Cases concerning the Zanzibar constitution are heard only in Zanzibar courts. All other cases may be appealed to the Court of Appeal of the Republic.

Although declared independent by the constitution, the judiciary is subject to executive branch influence and is criticized as inefficient and corrupt. Questions have been raised as to the availability of a fair trial in politically charged cases.

¹⁷ARMED FORCES

Tanzania's armed forces totaled 27,000 active personnel in 2005, with reserves numbering 80,000. The Army had 23,000 personnel in 5 infantry brigades, 1 tank brigade, 6 artillery battalions, 2 mortar battalions, 2 antitank battalions, 2 air defense battalions, and 1 engineering regiment. Equipment included 45 main battle tanks, 55 light tanks and 378 artillery pieces. The Navy had an estimated 1,000 personnel, whose major units consisted of six patrol/coastal vessels and two amphibious landing craft. The Air Defense Command numbered an estimated 3,000, operating 19 combat capable aircraft, including 9 fighters and 10 fighter ground attack aircraft. Police field forces, which included naval and air units, numbered 1,400. In 2004 (the latest year for which data was available), the defense budget totaled \$362 million.

¹⁸INTERNATIONAL COOPERATION

Tanganyika was admitted to United Nations membership on 14 December 1961, and Zanzibar on 16 December 1963; following their union into what was eventually called Tanzania, the two regions retained a single membership. Tanzania is a member of ECA and several nonregional specialized agencies, such as the

FAO, ILO, the World Bank, UNESCO, UNHCR, UNCTAD, and the WHO. It is also a member of the African Development Bank, the East African Development Bank, the Commonwealth of Nations, the ACP Group, G-6, G-77, the WTO, the Southern African Development Community (SADC), and the African Union. Along with Rwanda, Burundi, and Uganda, it belongs to the Kagera Basin Organization. Julius Nyerere, Tanzania's first president, was one of the founding members of the Nonaligned Movement. Tanzania, Uganda, and Kenya signed an East African Cooperation Treaty in September 1999. A second treaty establishing a Customs Union was signed in March 2004.

In environmental cooperation, Tanzania is part of the Basel Convention, the Convention on Biological Diversity, CITES, the Kyoto Protocol, the Montréal Protocol, and the UN Conventions on the Law of the Sea, Climate Change, and Desertification.

¹⁹ECONOMY

Tanzania has an agricultural economy whose chief commercial crops are sisal, coffee, cotton, tea, tobacco, pyrethrum, spices, and cashew nuts. Agriculture accounts for 48% of GDP, provides 85% of exports, and employs 80% of the workforce. The most important minerals are gold and diamonds. Industry is mainly concerned with the processing of agricultural materials for export and local consumption. Gas production in the Rufiji Delta was scheduled for 2002. The multimillion dollar Songosongo gas pipeline project was being developed in 2003.

After 25 years of socialist experimentation achieved important advances in education and health, poor economic performance led the government, in 1986, to adopt market-style reforms in conjunction with the IMF structural adjustment program. Since then, significant progress has been made in revitalizing the economy and donors have pledged additional funds to rehabilitate Tanzania's deteriorated economic infrastructure. The high inflation rate dropped to 5% in 2001 and 4.1% in 2004. Growth averaged 4.2% in 1996–2000, and picked up steadily to 6.2% in 2002, before slightly dropping in 2003 to an estimated 5.7% because of drought, and then recovering to 6.7% in 2004.

In 2001, bilateral donor countries pledged \$1 billion in aid for the country's reform programs, including education. Tanzania in 2003 was receiving \$3 billion over time in debt relief under the IMF/World Bank Heavily Indebted Poor Countries (HIPC) initiative, and the net present value of Tanzania's external debt was being reduced by 54%. The economy was improving, with the mining, tourism, agriculture, construction, telecommunications, and utilities sectors all showing potential for growth. The government had sold off state-owned enterprises, was welcoming foreign investment, and had implemented strict fiscal and monetary policies. Nonetheless, Tanzania's macroeconomic progress had not translated into better lives for its rural poor.

²⁰INCOME

The US Central Intelligence Agency (CIA) reports that in 2005 Tanzania's gross domestic product (GDP) was estimated at \$26.6 billion. The CIA defines GDP as the value of all final goods and services produced within a nation in a given year and computed on the basis of purchasing power parity (PPP) rather than value as measured on the basis of the rate of exchange based on current dollars. The per capita GDP was estimated at \$700. The annual

growth rate of GDP was estimated at 6.1%. The average inflation rate in 2005 was 4.1%. It was estimated that agriculture accounted for 43.2% of GDP, industry 17.2%, and services 39.6%.

According to the World Bank, in 2003 remittances from citizens working abroad totaled \$7 million or about \$0 per capita and accounted for approximately 0.1% of GDP. Foreign aid receipts amounted to \$1,669 million or about \$47 per capita and accounted for approximately 16.3% of the gross national income (GNI).

The World Bank reports that in 2003 household consumption in Tanzania totaled \$7.94 billion or about \$221 per capita based on a GDP of \$10.3 billion, measured in current dollars rather than PPP. Household consumption includes expenditures of individuals, households, and nongovernmental organizations on goods and services, excluding purchases of dwellings. It was estimated that for the period 1990 to 2003 household consumption grew at an average annual rate of 1.8%. In 2001 it was estimated that approximately 67% of household consumption was spent on food, 5% on fuel, 4% on health care, and 12% on education. It was estimated that in 2002 about 36% of the population had incomes below the poverty line.

²¹LABOR

Over 80% of Tanzania's working population was estimated to be engaged in agriculture in 2002, with the industrial and services sectors accounting for the remaining workforce. The labor force was estimated at 19.22 million in 2005. The was no data available on unemployment in Tanzania.

In 1964, by legislation of the National Assembly, the existing 13 trade unions were dissolved and amalgamated into a single national institution, the National Union of Tanzanian Workers. This was reorganized in 1978 to take in Zanzibar trade union activity as the Organization of Tanzania Trade Unions (OTTU), which still is the only labor union organization. The OTTU was renamed the Tanzania Federation of Trade Unions (TFTU) in 1995. As of 2002, only approximately 5–7% of the wage-earning labor force was organized. Strikes are permitted after a lengthy and complicated arbitration procedure which delays a resolution for months. Collective bargaining does not regularly occur, and public sector employee wages and benefits are set by the government.

With the permission of a parent, a child as young as 12 years old may work on a day-to-day basis. Employment of a long-term contractual nature cannot begin until a minor is at least 15. Enforcement of these provisions is inadequate and has actually declined in recent years with increased privatization. The standard workweek is 40 hours for government workers, while most private employers retain a 44 to 48-hour workweek. A minimum wage is fixed by law; as of 2002, it was about \$38 a month.

²²AGRICULTURE

About 5.8% of the total land area is cultivated, with about twothirds belonging to farmers owning or operating farms of five hectares (12.4 acres) or less. A massive collectivization and cooperative agricultural program was begun in 1967; by the end of 1980, 8,167 self-help villages, involving more than 14 million people, had been established. The program was coupled with the takeover of large estates.

The principal food crops are corn, millet, rice, sorghum, and pulses. The chief cash crops are coffee, cotton, and cashew nuts; si-

sal, cloves, sugar, tea, pyrethrum, and tobacco are also important. Tanzania is one of Africa's leading producers of sisal; in 2004, production was 23,500 tons. Other estimated agricultural production in 2004 included manioc, 6,890,000 tons; corn, 2,800,000 tons; sorghum, 650,000 tons; rice, 647,000 tons; and millet, 270,000 tons. Production in 2004 also included coffee, 47,000 tons; cotton, 109,000 tons; cashew nuts, 100,000 tons; tea, 25,500 tons; tobacco, 24,500 tons; sweet potatoes, 970,000 tons; white potatoes, 260,000 tons; and 83,000 tons of peanuts. Sugarcane production in that year was an estimated 1,800,000 tons; bananas, 150,400 tons; plantains, 601,600 tons; dry beans, 280,000 tons; seed cotton, 330,000 tons; and cottonseed, 210,000 tons.

Tanzania is the third leading producer of cloves, which are grown mostly on Pemba; production totaled 12,500 tons in 2004. Tanzania is also an important producer of coconuts (370,000 tons in 2004), mostly from the island of Zanzibar.

There was a steady decline in agricultural production during the late 1970s and early 1980s because of drought and low prices paid by the state crop-marketing agencies. In addition, there was a shortage of farm implements; only 3,000 of the nation's 10,000 tractors were in working order in 1982, and even hand hoes and oxen plows were in acute shortage. By 2003, there were some 7,600 tractors in service (down from 8,000 in 1985). Beginning in 1986, reforms of the cooperative unions and crop marketing boards have aided production. The purchase of crops (especially coffee, cotton, sisal, tea, and pyrethrum) has been opened to private traders.

²³ANIMAL HUSBANDRY

Although large areas are unsuitable for livestock because of the tsetse fly, considerable numbers of cattle, sheep, and goats are kept, and livestock raising makes a substantial contribution to the economy. The estimated livestock population in 2005 included 17,800,000 head of cattle, 12,550,000 goats, 3,521,000 sheep, 455,000 pigs, and 30,000,000 poultry. About 364,000 tons of meat were produced in 2005. Milk production that year consisted of 940,000 tons from cows and 104,000 tons from goats.

²⁴FISHING

With over 6% of Tanzania's area consisting of open lake waters, inland fishing, especially on Lake Tanganyika, occupies an important place in the economy. There is also fishing in the Indian Ocean. The total catch was 363,522 tons in 2003, about 83% from inland waters. Nile perch, dagaas, and tilapias are the main species caught.

²⁵FORESTRY

Some 38,811,000 hectares (95,902,000 acres), or 43.9% of Tanzania's total land area, is classified as forest. There are about 13,000,000 hectares (32,000,000 acres) of permanent forest reserves. Small plantations for fast-growing trees have been established in these reserves. On the islands, remains of former forests are found only in two reserves.

Production in 2004 included about 23.8 million cu m (840 million cu ft) of roundwood, with 90% used as fuel wood. Sawn wood production was 24,000 cu m (847,000 cu ft) that year.

²⁶MINING

With the rebirth of the gold industry, in 1999, gold has dominated the mineral industry in Tanzania, and was expected to grow substantially in the near future. Because of significant exploration successes and government investment incentives, Tanzania's mining sector has been playing an increasingly important role in the economy. Mining sector output, by value, grew by about 17% in 2003, and by 15% in 2002. From 1999 through 2003, substantial increases in gold production spurred growth in the country's mining sector by around 15% annually. Tanzania's gross domestic product (GDP) grew by 7.1% in 2003, of which mining and quarrying accounted for 3% of GDP in that year. Gold was the top export commodity in 2003, accounting for \$504.1 million out of a total of \$560.2 million in mineral exports for that year. Overall, mineral exports accounted for 48% of Tanzania's exports by value in 2003

Output of refined gold in 2003 totaled 48,018 kg, up from 43,320 kg in 2002. With the opening of three new mines, and planned investment of \$1.5 billion, gold production reached 30,088 kg in 2001 and was expected to reach 57,000 kg in 2007.

Diamond output in 2003 was 236,582 carats, down from 239,761 carats in 2002. Diamonds, 85% of which were gem-quality or semigem-quality, were mined at the Williamson field, in Mwadui. The deposits were jointly-owned by the government and Willcroft, of Canada. Diamond production has declined since the 1967 peak (988,000 carats), because of depletion of higher-grade ores and equipment failure. Production hit a low in 1994, of 17,177 carats. Diamond resources were 114 million tons containing 6.5 million carats. The output of other gemstones (including amethyst, aquamarine, chrysoprase, emerald, garnet, kyanite, opal, peridot, lolite, ruby, sapphire, tanzanite, and tourmaline) was 1,530,000 kg in 2003, compared to 196,000 in 2002. African Gem Resources, the new owner of block C of the Merlani mining area, estimated that block C, with resources of 2.24 million tons of ore, grading 22 carats per ton, contained two-thirds of the world's known deposits of tanzanite.

In 2003, Tanzania produced 23,176 metric tons (preliminary) of crude gypsum and anhydrite, as well as calcite, hydraulic cement, crushed limestone, salt, and presumably stone, and sand and gravel. Resources of limestone totaled 155 million tons; marble resources for lime production totaled 137 million tons; and calcitic marble resources amounted to 121 million tons. No iron ore or graphite was produced in 2003. Resources and proven reserves of iron ore, in Itewe, Liganga, and the Uluguru Mountains, totaled 103 million tons. Deposits of cobalt, copper, lead, mica, nickel, phosphates, tin, titanium, tungsten, and uranium were also known to occur, and companies were exploring for cobalt and nickel and planning to produce copper concentrate from a gold mine.

²⁷ENERGY AND POWER

Tanzania has proven reserves of natural gas and coal but must rely on imports for all its crude oil.

Tanzania, as of January 2003, had no proven reserves of crude oil, but as of that date, did possess a crude oil refining capacity of 14,900 barrels per day. However, the refinery, as of February 2004, was reported to be no longer operational and was being used as an

oil storage area. In 2002, the country's imports and consumption of refined oil products each averaged 21,720 barrels per day. There were no recorded imports or consumption of natural gas in 2002.

Coal is Tanzania's most abundant resource. Reported as of February 2004, the country has recoverable coal reserves of 220 million short tons. In 2002, coal output totaled 91,000 short tons.

Tanzania electric power generating capacity in 2002 came to 0.832 million kW, of which 0.560 million kW was hydroelectric capacity, with conventional thermal capacity at 0.302 million kW. Electric power output in 2002 totaled 2.952 billion kWh, of which hydroelectric power provided 2.709 billion kWh and conventional thermal sources 0.243 billion kWh. Demand for electric power in 2002 totaled 2.773 billion kWh. Electric power imports that year totaled 0.028 billion kWh.

²⁸INDUSTRY

Manufacturing output increased by an average of 1.1% during the decade 1980–90, and by 1.7% between 1988 and 1998, when it accounted for 6.8% of GDP. Industry in general accounted for 17% of GDP in 2000. Along with the results of parastatal inefficiencies; fuel and import costs, lack of foreign exchange, power shortages, lack of spare parts, and unreliable local services have tested the manufacturing sector severely. By 2001, 333 of 395 state-owned companies had been privatized, including tobacco and cashew farms, mines, the brewery, and a cigarette factory.

Tanzanian industry is centered on the processing of local agricultural goods. Some products are exported to neighboring countries: textiles and clothes, shoes, tires, batteries, transformers and switchgear, electric stoves, bottles, cement, and paper. Other industries include oil refining, fertilizers, rolling and casting mills, metal working, beer and soft drinks, vehicle assembly, bicycles, canning, industrial machine goods, glass and ceramics, agricultural implements, electrical goods, wood products, bricks and tiles, oxygen and carbon dioxide, and pharmaceutical products. In the early 2000s, the industrial sector was relatively weak, but made small gains in the production of cement, soft drinks, corrugated iron sheeting, food processing, chemicals, leather products, and textiles. The construction industry was growing at a slow pace at that time, at less than 5% per year.

Oil and natural gas exploration are encouraged, and natural gas reserves were estimated at 2 trillion cubic feet (Tcf) in 2000. Tanzania has one oil refinery at Dar es Salaam with a production capacity of 15,000 barrels per day.

²⁹SCIENCE AND TECHNOLOGY

The Tanzania Commission for Science and Technology, founded in 1958 at Dar es Salaam, advises the government on science and technology policy. Much of the scientific and technical research in Tanzania is directed toward agriculture. Facilities include the Livestock Production Research Institute at Dodoma (founded in 1905), the National Institute for Medical Research at Amani and Mwanza (founded in 1949), the Silviculture Research Institute at Lushoto (founded in 1951), the Agricultural Research Institute of the Ministry of Agriculture at Mlingano (founded in 1934), and the Tropical Pesticides Research Institute at Arusha (founded in 1962). The University of Dar es Salaam (founded in 1961) has faculties of science, medicine, and engineering and an institute of marine sciences; Sokoine University of Agriculture at Morogoro

(founded in 1984) has faculties of agriculture, forestry, and veterinary medicine. The Open University of Tanzania (founded in 1992 at Dar es Salaam) has faculties of science, technology, and environmental studies. In 1987–97, science and engineering students accounted for 37% of college and university enrollments. In 2002, high technology exports were valued at \$1 million, or 2% of the country's manufactured exports.

³⁰DOMESTIC TRADE

Dar es Salaam is Tanzania's main distribution center. Mombasa, in Kenya, and inland Tanzanian towns also serve as trade centers. Previously, Tanzania used nontariff trade barriers to protect local industries and domestic commerce. With trade liberalization, tariff barriers have been adjusted for this purpose. Most retail shops are small, privately owned establishments that specialize in one or two specific products.

Normal business hours are 7:30 am to 2:30 PM, Monday through Friday; firms that take a lunch break at noon may stay open to 4 or 4:30 PM. Banks are open from 8:30 am to noon, Monday through Friday, and 8:30 to 11 AM on Saturday.

³¹FOREIGN TRADE

Nations, 2004.

The chief imports are transport equipment and intermediate and industrial goods machinery. The big traditional export commodities for Tanzania are coffee (17.1%), fish and shellfish (11.6%), and fruits and nuts (including cashews-16.8%). Other exports include unfinished tobacco (8.6%) and cotton (7.4%). Since peaking in 1996-97, growth in traditional commodity exports has stagnated. Traditional commodity exports (coffee, cotton, sisal, tea, tobacco, cashew nuts and cloves) reached \$435 million in 1997, but averaged only \$218 million annually in 2001-04. This is largely due to the falling prices at international markets for these commodities. On the other hand, Tanzanian nontraditional exports rose to \$327.5 million in 1996, but fell back to \$232.2 million in 1998. The fall mainly reflected a decline in exports of petroleum products and manufactured goods. Petroleum exports have been adversely affected by smuggling and by the reforms currently under way in the sector, which have led to the restructuring of the Tanzanian and Italian Petroleum Refinery (Tiper). However, the

(In millions of US dollars)			
Country	Exports	Imports	Balance
World	1,218.4	2,189.5	-971.1
United Kingdom	386.9	108.2	278.7
Japan	88.7	169.7	-81.0
Kenya	83.5	116.3	-32.8
France-Monaco	79.5	40.9	38.6
India	74.4	167.5	-93.1
Netherlands	67.8	32.2	35.6
Uganda	48.1		48.1
South Africa	39.1	306.3	-267.2
Congo (DROC)	36.6		36.6
Belgium	35.6	33.4	2.2

(In millions of US dollars) **Current Account** -251.3 Balance on goods -608.8 -1,511.3 Imports **Exports** 902.5 Balance on services -46.8 Balance on income -16.2**Current transfers** 420.5 **Capital Account** 1,168.0 **Financial Account** -507.0Direct investment abroad 240.4 Direct investment in Tanzania Portfolio investment assets Portfolio investment liabilities Financial derivatives Other investment assets 2.9 -750.3 Other investment liabilities **Net Errors and Omissions** -83.8 **Reserves and Related Items** -325.9 (...) data not available or not significant. SOURCE: Balance of Payment Statistics Yearbook 2004, Washington, DC: International Monetary Fund, 2004.

Balance of Payments - Tanzania (2002)

start of large-scale gold mining has resulted in dramatic increases in export earnings for this nontraditional sector expanding export earnings to \$911.2 million in 2003.

³²BALANCE OF PAYMENTS

Tanzania typically runs a current account deficit, although long term capital investment from abroad resulted in surpluses for several years during the 1970s. Agricultural marketing reforms and flexible exchange policies are expected to provide export growth in upcoming years, as exports move from the underground to the official market.

The Economist Intelligence Unit reported that in 2005 the purchasing power parity of Tanzania's exports was \$1.573 billion while imports totaled \$2.391 billion resulting in a trade deficit of \$818 million.

³³BANKING AND SECURITIES

On 5 February 1967, Tanzania nationalized all banks after the adoption of the Arusha Declaration. From then until 1991, banking was a state monopoly led by the central Bank of Tanzania (BoT) and the National Bank of Commerce (NBC). In 1991, the financial services sector was opened to private and foreign capital. In 1993, the first private banks opened their doors. These were Meridien BIAO and Standard Chartered, the latter being among the UK-owned banks that were nationalized in 1967. Meridien's Zambian-based African network collapsed in 1995, and Stanbic of South Africa took over the Tanzanian subsidiary after its seizure by the BoT. The Kenyan-owned Trust Bank opened in March 1995, to be followed by Eurafrican Bank (a Belgian-led venture). Also in early 1995, the only private bank to be majority-owned by indigenous Tanzanians, First Adili Bank, began business.

In 2002, the BoT was still the central bank and bank of issue, provided advice to the NBC. The NBC, which used to accounted for over 75% of the country's transactions, was split in 1997 into

NBC 1997 and the National Microfinance Bank (NMB). Other Tanzanian banks include the People's Bank of Zanzibar, the Tanzania Investment Bank, the Tanzania Housing Bank, the Rural Cooperative and Development Bank (CRDB), and the Tanganyika Post Office Savings Bank. Foreign banks include Citibank, Stanbic Bank, Standard Charter, Bank of Great Britain, EuroAfrican Bank, Akiba Commercial Bank, and Exim Bank.

The International Monetary Fund reports that in 2001, currency and demand deposits—an aggregate commonly known as M1—were equal to \$874.0 million. In that same year, M2—an aggregate equal to M1 plus savings deposits, small time deposits, and money market mutual funds—was \$1.9 billion. The discount rate, the interest rate at which the central bank lends to financial institutions in the short term, was 8.7%.

The establishment of a local stock market, the Dar es Salaam Stock Exchange (DSE), occurred in March 1998. By 2003 there were four companies listed on the exchange with a total market capitalization of about \$500 million: Tanzania Breweries Limited, Tanzania Tea Packers Limited, TOL Limited (producer of industrial gases), and Tanzania Cigarette Company Limited.

³⁴INSURANCE

All insurance companies were nationalized in 1967. There is one national insurance company, the National Insurance Corporation of Tanzania, that covers life, fire, automobile, marine, and general accident insurance.

³⁵PUBLIC FINANCE

The Tanzanian budget covers cash expenditures and receipts for the mainland only, and does not include Zanzibar government revenues and expenditures. Total expenditures include a development budget and revenues include profits from privatization sales. The fiscal year ends on 30 June. In the early 1980s, the annual budget deficit went over 10% of GDP, and payment arrears on external debts started to mount. Since 1986, the government has improved its fiscal and monetary policies, with mixed results. Tanzania qualified for debt relief under the Heavily Indebted Poor Countries (HIPC) Initiative.

The US Central Intelligence Agency (CIA) estimated that in 2005 Tanzania's central government took in revenues of approximately \$2.2 billion and had expenditures of \$2.6 billion. Revenues minus expenditures totaled approximately -\$434 million. Public debt in 2005 amounted to 5% of GDP. Total external debt was \$7.95 billion.

³⁶TAXATION

The corporate income tax rate in 2005 was 30% of taxable profits. Withholding taxes include: a 10% general rate for dividends (5% for companies listed on the Dar es Salaam Stock Exchange); 10% for interest; 15% on royalties; and a 10% rate on rents for residents (15% rate for nonresidents). Capital gains are treated as ordinary business income and subject to the corporate rate.

Income taxes are also levied on wages and salaries. There is a Housing Levy and a Vocational Education Training Levy on gross payroll. There is a value-added tax (VAT) with a standard rate of 20%, as of 2005. Exemptions from VAT include computers, tour operations, hospital equipment, and investments in educational equipment. Other taxes include a stamp duty on sales, a transport

withholding tax, local government development levies, an entertainment tax (for non-VAT-registered taxpayers), and airport and seaport departure charges.

³⁷CUSTOMS AND DUTIES

Tanzania has a single column tariff with many items dutiable ad valorem. Customs duties range from 0–25%, not including the VAT. In 1992, the government abolished duties and taxes on raw materials for industry as part of an economic reform program. In 1995, a uniform 5% tax was levied on imported capital goods. Import duties and sales tax apply according to the value of goods. There is a value-added tax of 20%. There are no export controls, except for protected wild animals, and there are no prohibited imports, except for narcotics and other internationally prohibited drugs. Import and export licenses are not needed.

³⁸FOREIGN INVESTMENT

From independence in 1961, Tanzania followed state-centered socialist policies. With the initiation of economic reforms in 1986, investment interest in Tanzania has grown considerably in all sectors. Under the Tanzania Investment Promotion Policy of 1990 the Investment Promotion Center was established and by 1997, it had approved about 1,025 projects worth \$3.1 billion. The operations of foreign banks were authorized in 1991, and the banking industry was substantially reformed to make it more competitive. In 1992, the Zanzibar Investment Promotion Agency (ZIPA) Act established the Tanzania Investment Center (TIC) as a one-stop shop for facilitating and coordinating private-sector investment, and for issuing certificates of incentives to qualifying investors. The incentive package includes 100% capital allowances in computing gains and profits of an enterprise; 0% import duty on capital equipment in "lead" sectors (mining, oil and gas, tourism, and infrastructure development), and 5% import duty on equipment for projects in "priority" sectors (agriculture, aviation, commercial buildings, development banks, export processing, special regions, human resources development, manufacturing, natural resources, radio and TV broadcasting, and tourism); and an automatic permit to employ up to five foreign nationals. The Tanzania Investment Act of 1997 was strengthened by the Land Act of 1999 and the Village Land Act of 1999, which provide the right to acquire land in urban and rural areas, respectively. As a further impetus for reform, the Tanzanian government has taken steps to qualify under the US Africa Growth and Opportunity Act (AGOA), effective 2001, that mandates tariff-free and quota-free access to the US market for countries making market-based reforms.

From 1997 to 2004, annual foreign direct investment (FDI) inflows increased steadily from \$157.8 million to \$527 million in 2003, slightly dropping to \$470 million in 2004. The annual average of foreign direct investment between 1997 and 2004 was \$393 million. The 10 leading countries that have invested in Tanzania are the United Kingdom, the United States, Kenya, Canada, South Africa, China, Germany, Italy, the Netherlands, and India. Foreign investment has mainly gone into mining, manufactures, agriculture, and tourism.

³⁹ECONOMIC DEVELOPMENT

The Tanzanian government has focused in recent years on reorganizing and restructuring its economic institutions. Progress

has been encouraging and private sector investors are increasingly interested in mining, transport, tourist, and fishing sector opportunities.

The fourth five-year development plan (1981–86) was not fully carried out because of Tanzania's economic crisis. Among the projects implemented were an industrial complex, a pulp and paper project, a machine-tool plant, a phosphate plant, and the development of natural gas deposits. The Economic and Social Action Plan of 1990 scaled back the government's ambitions and sought to continue moderate growth in the economy, improve foreign trade, and alleviate some of the social costs of economic reform. Development planning is now conducted on an annual basis, with recent development priorities set in the areas of transport infrastructure, health, and education.

In 2000, the International Monetary Fund (IMF) approved a three-year \$181.5 million Poverty Reduction and Growth Facility (PRGF) Arrangement for Tanzania (it expired in June 2003). With the inception of this program, gross domestic product (GDP) growth averaged more than 5%, while inflation declined to below 5%. The servicing of Tanzania's over \$8 billion external debt absorbs around 40% of total government expenditures. In 2001, Tanzania became eligible for \$3 billion in debt service relief under the IMF/World Bank Heavily Indebted Poor Countries (HIPC) initiative. The government has taken steps to attract foreign investment, including revamping tax codes, floating the exchange rate, licensing foreign banks, and creating an investment promotion center to trim bureaucratic red tape. Poverty remains pervasive, however, and is the main target for economic development.

At the annual meeting of the IMF and the World Bank in Washington, DC in September of 2005, the IMF announced its new policy support instrument (PSI), which is likely to replace PRGF programs in countries such as Tanzania that have successfully completed multiple PRGFs. At this meeting, the possibility of a complete write-off of Tanzania's multilateral debt moved closer as the G8 and IMF and World Bank agreed a debt-forgiveness package to be implemented in early 2006.

⁴⁰SOCIAL DEVELOPMENT

A social insurance system was implemented in 1998. It covers employees in the private sector, and some public workers and self-employed persons. Domestic workers are excluded, although voluntary coverage is available. Employers contribute 10% of payroll and employees contribute 10% of their wages. Coverage includes old age, disability, and survivorship payments, as well as medical care and maternity benefits. The labor code requires employers to provide severance pay to employees with continuous service of at least three months.

The government advocates equal rights and employment opportunities for women. However, discrimination and violence against women are widespread. The law does not specifically address spousal abuse and victims are hesitant to seek assistance. Female genital mutilation is prevalent. Rape is a significant problem, and the police are ill equipped to deal with the few cases that are actually reported. In Zanzibar, unmarried women who become pregnant and are under the age of 21 are subject to two years' imprisonment. Inheritance laws favor men.

Tanzania's human rights record remains poor. Police abuse of prisoners and detainees is widespread. Prison conditions are poor,

and dysentery, malaria, and cholera are common. There are reports that the government has blocked the registration of local human rights organizations.

⁴¹HEALTH

In 1975, the government began to nationalize all hospitals, including those run by Christian missions; private medical practice was ended in 1980. Medical treatment is free or highly subsidized in company clinics as well as hospitals. The pyramid structure of Tanzania's national health care system, stressing primary care at an affordable cost, makes it a pioneer in sub-Saharan Africa. Approximately, 54% of the population had access to safe drinking water and 90% had adequate sanitation. An estimated 80% of the population had access to health care services and public health care expenditures were 3% of GDP. Life expectancy was 45.24 years in 2005.

There are close to 3,000 rural health facilities, 17 regional hospitals, and 3 national medical centers. As of 2004, it was estimated that there were fewer than 4 physicians per 100,000 people. Medical staff morale was low due to declining wages and management and operational difficulties in the central medical stores and domestic pharmaceuticals industries. Imports of drugs are overseen by the Pharmaceutical Board; there are four local manufacturers.

Special programs of disease control have been carried out with the assistance of the World Health Organization and UNICEF for most major diseases, including malaria, tuberculosis, sleeping sickness, schistosomiasis, poliomyelitis, and yaws. As of 2000, an estimated 44% of children under five were malnourished. Children up to one year old were immunized against tuberculosis, 82%; diphtheria, pertussis, and tetanus, 74%; polio, 73%; and measles, 69%. Tanzania's tuberculosis treatment program is less than 20 years old and consists of inexpensive drugs that cut recovery time in half.

As of 2002, the crude birth rate and overall mortality rate were estimated at, respectively, 39.1 and 13 per 1,000 people. About 25% of married women (ages 15 to 49) used contraception in 2000. Infant mortality in 2005 was 98.54 per 1,000 live births. Maternal mortality was an estimated 530 per 100,000 live births.

The female genital mutilation prevalence in Tanzania was lower than most African nations. An estimated 1.5 million or 10% suffered from the procedure. The government of Tanzania has not prohibited it.

The HIV/AIDS prevalence was 8.80 per 100 adults in 2003. As of 2004, there were approximately 1,600,000 people living with HIV/AIDS in the country. There were an estimated 160,000 deaths from AIDS in 2003. The Tanzanian government is working to stop the spread of AIDS by improving the treatment of sexually transmitted diseases. Intervention on some STDs has shown a reduction in HIV prevalence.

⁴²HOUSING

Tanzania has developed a serious urban housing shortage as a result of the influx of people to the towns. All development planning has included considerable financial allocations for urban housing schemes. With private enterprise unable to meet the demand, the

government in 1951 launched a low-cost housing program, which has been continued since that time.

A significant number of dwellings are constructed from mud and poles or from mud bricks and blocks. A smaller percentage of dwellings are made of concrete and stone, or of baked and burned bricks. Piped indoor water is available to about one-fourth of households and over half have private toilets. In 1995, it was estimated that about 70% of the urban population was living in temporary shelters of squatter/slum areas. The housing deficit in urban areas was estimated at 1.2 million units. In 2002, there were an estimated 6,996,036 households; the average household size was 4.9 members.

⁴³EDUCATION

Education is compulsory for seven years, generally for children between the ages of 7 and 14. This is covered by a two-stage primary school program (four years plus three years). Students may then attend four years of lower secondary and two years of upper secondary school. In the upper secondary level, students choose three courses of study from the following topics: languages, arts, social sciences, mathematics, sciences, commercial subjects, military science, and technology. All senior secondary students take a course in political education. The academic year runs from September to July.

Primary school enrollment in 2003 was estimated at about 69% of age-eligible students. In 2000, secondary school enrollment was about 4.6% of age-eligible students. It is estimated that about 57.7% of all students complete their primary education. The student-to-teacher ratio for primary school was at about 56:1 in 2003.

The University College in Dar es Salaam opened in 1961 and achieved university status in 1970. The Sokoine University of Agriculture, at Morogoro, was founded in 1984. Other educational facilities in Tanzania include trade schools, the Dar es Salaam Technical College, University College of Lands, Architecture, and Survey (Formerly Ardhi Institute of Dar es Salaam), the Institute of Finance Management and a political science college (both in Dar es Salaam), the College of African Wildlife Management at Mweka, the Institute of Development Management at Morogoro, and the College of National Education in Korogwe. The School of Art at Bagamoyo, devoted to preserving traditional cultures, is one of the few national art schools in sub-Saharan Africa. In 1995, an Open University was established to offer distance learning programs to students in remote areas. The first university to be established on Zanzibar, the University of Zanzibar, opened in 1998. In 2003, it was estimated that about 1% of the tertiary age population were enrolled in tertiary education programs. The adult literacy rate for 2004 was estimated at about 69.4%, with 77.5% for men and 62.2% for women.

As of 2003, public expenditure on education was estimated at 2.2% of GDP.

⁴⁴LIBRARIES AND MUSEUMS

The Tanzania Library Service was established in 1964. It maintains the National Central Library in Dar es Salaam (656,000 volumes), 20 regional public libraries, a school library service, and a rural extension service. The British Council Library and the American Center Library are also in Dar es Salaam. The other major library is the University of Dar es Salaam Library (750,000 volumes). The

library at Dar es Salaam Technical College circulates books by mail to all parts of the country. Also in the capital is the library of the East African Literature Bureau. Zanzibar's National Archives has a collection of Arabic manuscripts. The Tanzanian Library Association was founded in 1973.

The National Museums of Tanzania, with branches in Dar es Salaam and Arusha, have ethnographical, archaeological, historical, geological, and natural history sections; the discoveries from Olduvai Gorge are located there. The Department of Geological Survey maintains a geological museum in Dodoma. There are also museums in Arusha, Bagamoyo, Mikumi, Mwanza, and Tabora.

In Zanzibar, the Government Museum has extensive exhibits illustrating the history, ethnography, industries, and natural history of Zanzibar and Pemba. Tabora has the Livingstone and Stanley Memorial site. There is a fine arts museum in Marangu.

⁴⁵MEDIA

In 2003, there were an estimated 4 mainline telephones for every 1,000 people; about 8,000 people were on a waiting list for telephone service installation. The same year, there were approximately 25 mobile phones in use for every 1,000 people.

Radio Tanzania, a government corporation, broadcasts internally in Swahili and English and abroad in English, Afrikaans, and several indigenous African languages. Radio Tanzania Zanzibar broadcasts in Swahili. Private radio and television stations broadcast from Dar es Salaam. As of 1999 there were 12 AM and 4 FM radio stations and 3 television stations. In 2003, there were an estimated 406 radios and 45 television sets for every 1,000 people. The same year, there were 5.7 personal computers for every 1,000 people and 7 of every 1,000 people had access to the Internet. There was one secure Internet server in the country in 2004.

In 2004, there were about 110 newspapers published in English and Kiswahili, including 19 dailies and 53 weeklies. Many of the papers are privately owned. The largest dailies, both published in Dar es Salaam, are the government-owned *Daily News* (in English), with a circulation of about 50,000 in 2002, and the CCM-owned *Uhuru* (in Swahili), with a circulation of 100,000. *Kipanga* (in Swahili) is published on Zanzibar by the government. The constitution provides for freedom of speech and the press; however, the government is said to pressure journalists into self-censorship.

⁴⁶ORGANIZATIONS

In most of the larger centers, chambers of commerce represent commercial, agricultural, and industrial interests. Rural cooperatives, dissolved in 1976, were reintroduced in 1982 to take over from state bodies the functions of crop purchasing and distribution of agricultural products. There are professional associations and unions for a number of fields, such as the Tanzania Teachers' Union and the Tanzania Sports Medicine Association. The Tanzania Consumers Protection Association is active.

The CCM has five principal affiliates: the Umoja Wa Wawawake Wa Tanzania, a women's organization; the Youth League; the Workers' Organization; the Union of Cooperative Societies; and the Tanzania Parents' Association. Cultural organizations include the National Kiswahili Council, which promotes the use of the Swahili language.

The Tanzanian Scout Association, Girl Guides, and YMCA/YWCA programs are available for youth. There are also several sports associations offering youth programs for athletes interested in a variety of pastimes, such as badminton, cricket, lawn tennis, squash, and track and field.

Social action groups include the Catholic Women Organization of Tanzania, the Center for Human Rights Promotion, National Peace Council of Tanzania, and the Tanzania Gender Networking Program. The multinational African Medical and Research Foundation–Tanzania is based in Dar es Salaam. The Center for Women and Children's Rights, established in 1998, and the Huruma Rehabilitation Programme, established in 1994, are dedicated to promoting and supporting the rights and social welfare of women. Volunteer service organizations, such as the Lions Clubs International, are also present. International organizations with national chapters include Amnesty International, Habitat for Humanity, Africare, Caritas, and the Red Cross.

⁴⁷TOURISM, TRAVEL, AND RECREATION

Tanzania has great natural resources along its Indian Ocean coast-line, 29 game reserves and 13 national parks, especially the 14,763 sq km (5,700 sq mi) Serengeti National Park, famed for its profusion of wildlife. Tourists also enjoy the dramatic view of Mt. Kilimanjaro. As of 2006, scientists were predicting that Kilimanjaro's ice cap, which had visibly shrunk during the 1990s, would completely disappear by 2015. Other attractions are the national dancing troupe and the ebony wood sculptures of the Makonde tribe. Visas are required and are valid for Zanzibar as well.

Yellow fever immunizations are required if traveling from an infected area, and malaria suppressants advised.

In 2005, the US Department of State estimated the cost of staying in Dar es Salaam at \$255 per day. Other areas were significantly less with daily expenses of \$187.

⁴⁸FAMOUS TANZANIANS

The most famous 19th-century Zanzibari was Sayyid Sa'id bin Ahmad al-Albusa'idi (b.Oman, 1791–1856), who founded the Sultanate. Mkwawa, chief of the Hehe, carried on guerrilla warfare against the Germans for three years until he was betrayed for a reward in 1898. The Germans cut off his head and sent it to the anthropological museum in Bremen; in 1961, Mkwawa's skull was returned to the Hehe. The foremost present-day figure is Julius Kambarage Nyerere (1922–99), the founder and first president of independent Tanganyika (and later of Tanzania) from 1962 to 1985, when he stepped down. He was succeeded by 'Ali Hassan Mwinyi (b.1925), who had been president of Zanzibar during 1984–85. Abeid Karume (1905–72), a sailor of Congolese origin, was the first president of Zanzibar and first vice president of Tanzania until his assassination. He was succeeded by Aboud Jumbe (b.1920), who resigned both posts in 1984. Since 1985, the pres-

ident of Zanzibar has been Idris Abdul Wakil (b.1925). Edward Moringe Sokoine (1938–84), a prime minister during 1977–80 and 1983–84, was regarded as Nyerere's most likely successor until he died in a car crash. Salim Ahmed Salim (b.1942) was a president of the UN General Assembly during 1979–80, a foreign minister during 1980–84, and a prime minister during 1984–85. An internationally known Tanzanian runner is Filbert Bayi (b.1953), a former world record holder at 1,500 m.

⁴⁹DEPENDENCIES

Tanzania has no territories or colonies.

⁵⁰BIBLIOGRAPHY

Assensoh, A. B. African Political Leadership: Jomo Kenyatta, Kwame Nkrumah, and Julius K. Nyerere. Malabar, Fla.: Krieger Pub., 1998.

Collier, Paul. Labour and Poverty in Rural Tanzania: Ujamaa and Rural Development in the United Republic of Tanzania. New York: Oxford University Press, 1990.

Creighton, Colin, and C. K. Omari, eds. *Gender, Family and Household in Tanzania*. Brookfield, Vt.: Avebury, 1995.

Darch, Colin. Tanzania. Santa Barbara, Calif.: Clio, 1996.

Giblin, James L., Isaria N. Kimambo, and Gregory Maddox, eds. Custodians of The Land: Ecology and Culture in the History of Tanzania. Athens: Ohio University Press, 1996.

Kamoche, Ken M. (ed.). *Managing Human Resources in Africa*. New York: Routledge, 2004.

Lugalla, Joe. Crisis, Urbanization, and Urban Poverty in Tanzania: A Study of Urban Poverty and Survival Politics. Lanham, Md.: University Press of America, 1996.

McElrath, Karen (ed.). *HIV and AIDS: A Global View*. Westport, Conn.: Greenwood Press, 2002.

Ofcansky, Thomas P. *Historical Dictionary of Tanzania*. 2nd ed. Lanham, Md.: Scarecrow Press, 1997.

——. *Historical Dictionary of Tanzania*. [computer file]. Boulder, Colo.: netLibrary, Inc., 2000.

Okema, Michael. *Political Culture in Tanzania*. Lewiston: E. Mellen, 1996.

Sadleir, Randal. *Tanzania, Journey to Republic*. New York: Radcliffe Press; Distributed in the United States and Canada by St. Martin's Press, 1999.

Sender, John. *Poverty, Class, and Gender in Rural Africa: A Tanzanian Case Study*. New York: Routledge, 1990.

Tripp, Aili Mari. Changing the Rules: The Politics of Liberalization and the Urban Informal Economy in Tanzania. Berkeley: University of California Press, 1997.

Zeilig, Leo and David Seddon. *A Political and Economic Dictionary of Africa*. Philadelphia: Routledge/Taylor and Francis, 2005.



TOGO

Republic of Togo République Togolaise



CAPITAL: Lomé

FLAG: The national flag consists of five alternating horizontal stripes of green and yellow. A five-pointed white star is at the center of a red square that spans the height of the top three stripes.

ANTHEM: Terre de nos aïeux (Land of Our Fathers).

MONETARY UNIT: The Communauté Financière Africaine franc (CFA Fr) is a paper currency of 100 centimes. There are coins of 1, 2, 5, 10, 25, 50, 100, and 500 CFA francs and notes of 50, 100, 500, 1,000, 5,000, and 10,000 CFA francs. CFA Fr1 = \$0.00192 (or \$1 = CFA Fr521.74) as of 2005.

WEIGHTS AND MEASURES: The metric system is the legal standard.

HOLIDAYS: New Year's Day, 1 January; National Liberation Day, 13 January; Economic Liberation Day, 24 January; Victory Day, 24 April; Independence Day, 27 April; Labor Day, 1 May; Martyrs' Day, 21 June; Assumption, 15 August; All Saints' Day, 1 November; Anniversary of the failed attack on Lomé, 24 September; Christmas, 25 December. Movable religious holidays include Easter Monday, Ascension, Whitmonday, 'Id al-Fitr, and 'Id al-'Adha'.

TIME: GMT.

¹LOCATION, SIZE, AND EXTENT

Situated on the west coast of Africa, Togo has an area of 56,785 sq km (21,925 sq mi), extending 510 km (317 mi) N-s and 140 km (87 mi) E-w. Comparatively, the area occupied by Togo is slightly smaller than the state of West Virginia. Togo is bounded on the N by Burkina Faso, on the E by Benin, on the S by the Gulf of Guinea, and on the w by Ghana, with a total boundary length of 1,703 km (1,058 mi), of which 56 km (35 mi) is coastline.

Togo's capital city, Lomé, is located on the Gulf of Guinea coast.

²TOPOGRAPHY

Togo is traversed in the center by a chain of hills, the Togo Mountains, extending roughly southwest into Ghana and northeastward into Benin and averaging about 700 m (2,300 ft) in height. The highest elevation is Mt. Agou (986 m/3,235 ft). To the north and west of these hills, the Oti River drains in a southwesterly direction into the Volta River, which constitutes a part of the upper boundary with Ghana. To the north of the Oti River Valley lies gently undulating savanna country. From the southern spurs of the central hills, a plateau stretches gradually southward to a coastal plain. The coastline consists of a flat sandy beach thickly planted with coconut trees and partially separated from the mainland by lagoons and lakes that are the former estuaries of several rivers.

³CLIMATE

Togo has a humid, tropical climate, but receives less rainfall than most of the other countries along the Gulf of Guinea. In the south there are two rainy seasons, from March to early July and in September and October. The heaviest rainfall occurs in the hills of the west, southwest, and center, where the precipitation averages about 150 cm (60 in) a year. North of the Togo Mountains there is one rainy season, lasting from April to August. Rainfall in this region averages 100 cm (40 in) a year. The coast gets the least rainfall, about 78 cm (31 in) annually. The average maximum and minimum temperatures are 30°C (86°F) and 23°C (73°F) at Lomé, on the southern coast, and 35°C (95°F) and 15°C (59°F) at Mango, in the north.

⁴FLORA AND FAUNA

Natural vegetation is chiefly of the savanna type, luxuriant in the rainy season, brittle grass and shrub during the dry season. Dense belts of reeds are found along the coastal lagoons. Much of the largest wildlife has been exterminated in the southern area, but in the north, elephants and lions still can be found. Hippopotamuses and crocodiles live in and along the rivers, and monkeys are fairly common. The coastal swamps abound in snakes. As of 2002, there were at least 196 species of mammals, 117 species of birds, and over 3,000 species of plants throughout the country.

⁵ENVIRONMENT

The dense tropical rain forests that once covered much of the country are now found only along the river valleys and in isolated pockets of the Atakora Mountains. Slash-and-burn agriculture and the cutting of wood for fuel are the major causes of forest depletion. Between 1990 and 2000, Togo lost an average of 3.4% of its forest and woodland each year. Soils are generally of poor quality, requiring intensive fertilization and cultivation to be productive. The soil and water supply are threatened by pesticides and fertilizers. The nation's land is also threatened by desertification.

Water pollution is a significant problem in Togo, where only 80% of urban dwellers and 36% of the people living in rural areas have access to improved water sources. Contamination of the water supply contributes to the spread of disease.

696 Togo

Responsibility in environmental matters is vested in the Ministry of Rural Development and the Ministry of Environment and Tourism. The government of Togo has tried to protect the nation's environment through a comprehensive legislative package, the Environmental Code of 1988. As of 2003, 7.9% of Togo's total land area was protected.

The nation's wildlife population is at risk due to poaching and the clearing of land for agricultural purposes. According to a 2006 report issued by the International Union for Conservation of Nature and Natural Resources (IUCN), the number of threatened species included 7 types of mammals, 2 species of birds, 2 types of reptiles, 3 species of amphibians, 8 species of fish, and 10 species of plants. Threatened species included the African elephant, Diana monkey, and West African manatee.

⁶POPULATION

The population of Togo in 2005 was estimated by the United Nations (UN) at 6,145,000, which placed it at number 101 in population among the 193 nations of the world. In 2005, approximately 3% of the population was over 65 years of age, with another 43% of the population under 15 years of age. There were 98 males for every 100 females in the country. According to the UN, the annual population rate of change for 2005–2010 was expected to be 2.7%, a rate the government viewed as satisfactory. The projected population for the year 2025 was 9,613,000. The population density was 108 per sq km (280 per sq mi), with density greatest in the south, exceeding 500 per sq km (200 per sq mi) in some areas.

The UN estimated that 33% of the population lived in urban areas in 2005, and that urban areas were growing at an annual rate of 3.96%. The capital city, Lomé, had a population of 799,000 in that year. Other important centers with estimated populations are Sokodé, 86,500; Kpalimé, 75,000; Atakpamé, 64,000; and Aného, 24,000.

The prevalence of HIV/AIDS has had a significant impact on the population of Togo. The number of AIDS orphans increased by 17,000 from 2003–04. The UN estimated that 6% of adults between the ages of 15–49 were living with HIV/AIDS in 2001. The AIDS epidemic causes higher death and infant mortality rates, and lowers life expectancy.

⁷MIGRATION

There is a steady migration of laborers from rural to urban areas. Members of the Ewe group migrate to and from Ghana. Formerly, an estimated 100,000 workers went to Ghana from Togo each year, but because of Ghana's declining economy, this number has probably decreased. There is also much movement of Ouatchi, Adja, Kabré, and Losso peoples to and from Benin. Some of the aliens expelled from Nigeria in 1983 were Togolese; moreover, Togo suffered the disruptive effect of the hundreds of thousands of Ghanaians who returned home from Nigeria via the Togolese coastal roads. Foreign refugees in Togo, including Ewe dissidents in exile from Ghana, are entitled to employment and free medical treatment, although they retain the status of aliens. About 7% of the population consists of noncitizens. The total number of migrants in Togo in 2000 was 179,000 including refugees. As of 2004, there were 11,285 refugees, including 11,208 Ghanaian refugees in northern Togo, and 390 asylum seekers, and 120 returned refugees. In 2005, the net migration rate was estimated as zero migrants per 1,000 population. This was a significant change from

-6.7 per 1,000 in 1990. The government views the migration levels as satisfactory.

⁸ETHNIC GROUPS

Native Africans constitute 99% of Togo's total population. About 40 tribal groups comprise a mosaic of peoples of distinct languages and histories. The main ethnic group consists of the Ewe and such related peoples as the Ouatchi, Fon, and Adja; they live in the south and constitute about 20–25% of the population. Next in size are the Kabye, accounting for about 10-15% of the population. As elsewhere in Africa, political and ethnic boundaries do not coincide. Thus, the Ewe are divided by the Togo-Ghana boundary, and large numbers of Ouatchi, Adja, Kabye, and Losso live in adjacent Benin. Other significant groups are the Mina (5% of the population), Cotocoli (10-15%), Moba (10-15%), Gourma, Akposso, Ana, Lamba, Ehoué, and Bassari. Despite Togo's complex ethnic, linguistic, and racial makeup, a major distinction can be made between the tribes of Sudanic origin that inhabit the northern regions and those of the true Negroid Bantu type found in the south. The remaining 1% of Togo's populace is non-African, mostly European and Syrian-Lebanese.

⁹LANGUAGES

French is the official language. Most newspapers are printed in French, and trade and commerce passing through Anécho and Lomé usually are conducted in that language; however, the public schools combine French with Ewe and Mina in the south, Kabiye and Dagomba in the north. In northern Togo, Hausa is also widely spoken. Pidgin English and French are used widely in the principal trading towns. In all, more than 44 different languages and dialects are spoken in Togo.

¹⁰ RELIGIONS

The most recent statistics indicate that about 47% of the population are Christian. Of these nearly 28% are Catholic. About 14% of the population are Sunni Muslim. Nearly 33% practice a variety of traditional indigenous religions or other faiths, including Vodoun (Voodoo), which is believed to have originated in the region that is now Togo. Most of the Muslims live in the central and northern parts of the country, while Christians are found primarily in the south.

The government requires registration of religious groups, but this involves a fairly easy process and no applications have been rejected outright. The constitution provides for freedom of religion and this right is generally respected in practice. Certain Muslim and Christian holidays are celebrated as national holidays.

¹¹TRANSPORTATION

Togo has a relatively well-developed road system of about 7,520 km (4,673 mi), of which 2,376 km (1,476 mi) were paved in 2002. One main road, completely paved since 1980, runs north from Lomé to the border with Burkina Faso; another runs east along the coast from Lomé to Aného and onward to the Benin border; and a third runs west along the coast to the Ghana border. Because of extreme variations in weather, the roads that are not paved require constant attention. During the dry season, they are very dusty and crack easily, but during the rainy season they become extremely

muddy and are frequently washed out. In 2003, there were 97,800 passenger cars and 43,200 commercial vehicles.

As of 2004, Togo had 568 km (326 mi) of meter gauge (narrow gauge) railroad, including three major lines from Lomé: to Kpalimé (116 km/72 mi), to Aného (44 km/27 mi), and to Atakpamé and Blitta (276 km/171 mi). An 80-km (50-mi) spur goes to Tabligbo. The rail system is operated by Chemin de Fer Togolais.

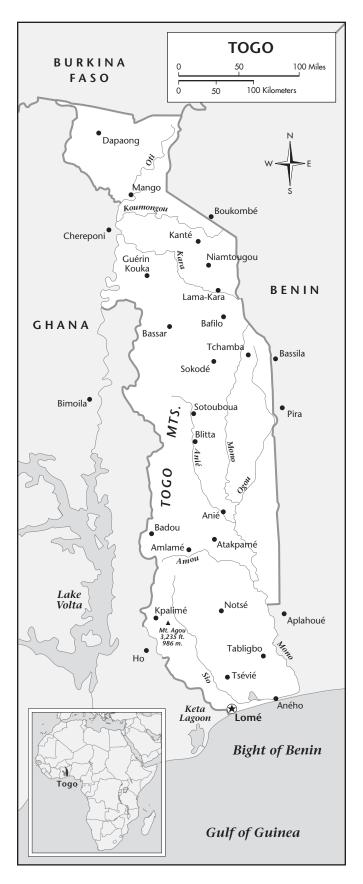
Togo lacks a natural harbor, but in 1968 a major deepwater port east of central Lomé was completed with a loan from the Federal Republic of Germany (FRG). An autonomous free port at Lomé serves landlocked Burkina Faso, Niger, and Mali. There is also a phosphate-handling port at Kpémé. A small merchant-shipping fleet was created in 1974 as a joint venture with the FRG. In 2005 there were two ships of 1,000 GRT or over, totaling 3,918 GRT. As of 2003, Togo's navigable inland waterways consisted of a 50 km (31 mi) stretch of the Mono River, in which navigation is seasonal and dependent upon rainfall.

There were an estimated nine airports in 2001, only two of which had paved runways as of 2005. The international airport at Lomé links Togo with other countries of West and Central Africa and with Europe; a second international airport, at Niamtougou, was completed in the early 1980s. Among the international airlines serving Togo is Air Afrique, of which Togo owns a 7% share. Air Togo operates domestic service, flying to airstrips at Atakpamé, Sokodé, Sansanné-Mango, Lama-Kara, Niamtougou, and Dapaong. In 2003, about 46,000 passengers were carried on scheduled domestic and international airline flights.

¹²HISTORY

Between the 12th and the 18th century, the Ewe, Adja, and related peoples, who now constitute a majority of the population of southern Togo and adjoining Ghana, came to this area from the Niger River Valley as a result of pressure from the east. Portuguese sailors visited the coast in the 15th and 16th centuries. Slave shipments began from Grand Popo (now in Benin), Petit Popo (now Anécho), and other coastal villages; traders introduced the growing of cassava, coconuts, corn, and other crops in order to provision their slave ships. The French established trading posts at Petit Popo in 1626 and again in 1767, but abandoned them each time. The French were again active there and at Porto-Séguro, east of Lomé, from 1865 to 1883.

German traders came to Grand Popo as early as 1856, but did not arrive in significant numbers until 1880. Germany finally established control over the area, its first African acquisition, on 5 July 1884, when Dr. Gustav Nachtigal made a treaty with the chief of Togo, a village on the north side of a lagoon behind Porto-Séguro. The treaty established a German protectorate over a small coastal enclave, and the village name eventually was given to the entire territory. The Germans established a capital first at Baguida, then at Zebe, and in 1897 at Lomé. Boundary delimitations with the British and French were made in 1897 and 1899. Although the Volta River formed a natural boundary between Togo and the Gold Coast (now Ghana), as a result of the negotiations, the frontier diverged from the river about 320 km (200 mi) north of Lomé and descended diagonally, so that the so-called Volta Triangle on the left bank became part of the Gold Coast. The boundary arrangements resulted in splitting the Ewe, Adja, Ouatchi, Fon, and other peoples between the Gold Coast, Togo, and Dahomey (now Benin). As the Germans extended their control to the north, they



LOCATION: 6°5′ to 11°11′n; 0°5′ to 1°45′ e. BOUNDARY LENGTHS: Burkina Faso, 126 kilometers (78 miles); Benin, 644 kilometers (400 miles); Gulf of Guinea coastline, 56 kilometers (35 miles); Ghana, 877 kilometers (545 miles).

TERRITORIAL SEA LIMIT: 30 miles.

built roads and railroads and established administrative, legal, economic, educational, and other institutions.

Soon after the outbreak of World War I in August 1914, neighboring French and British units gained control of Togo. In a provisional arrangement, the British took the coastal area and the railways, and the French assumed control of the interior. League of Nations mandates were established in 1922.

Following World War II, both the United Kingdom and France placed their spheres of Togoland under UN trusteeship. Beginning in 1947, leaders of the Ewe people repeatedly petitioned the UN first for Ewe unification and subsequently for Togoland unification. At the time, the Ewe were under three different administrations: the Gold Coast, British Togoland, and French Togoland. For nine years thereafter, the Togoland question was before the UN. Its resolution was difficult not only because of the resistance of the British and French governments to the Ewe demands, but also because both the Ewe and non-Ewe of the two Togolands were deeply divided on the form self-determination should take. The problem was partially resolved by a plebiscite held in British Togoland on 9 May 1956 under UN supervision. A majority of the registered voters decided in favor of integration of British Togoland with an independent Gold Coast. Consequently, when the Gold Coast became the independent state of Ghana, British Togoland ceased to exist.

On 28 October 1956, in a referendum held in French Togoland, 72% of the registered voters chose to terminate French trusteeship and to accept the status of internal autonomy and continued association with France that had been proffered them by the French government. This unilateral effort to terminate French trusteeship was not accepted by the UN.

In April 1958, new elections were held under UN supervision. The Committee for Togolese Union, pledged to secure complete independence, won control of the Togo Assembly, and its leader, Sylvanus Olympio, subsequently became prime minister. On 13 October 1958, the French government announced that full independence would be granted, and on 27 April 1960, the Republic of Togo became a sovereign nation, with Olympio as president.

President Olympio was assassinated on 13 January 1963 by military insurgents. At the insurgents' behest, Nicolas Grunitzky, the exiled leader of the Togolese Party for Progress, returned to Togo and formed a provisional government. He abrogated the constitution, dissolved the National Assembly, and called new elections. In the May 1963 balloting, Grunitzky was elected president, a new 56-member National Assembly was chosen, and a new constitution was approved by national referendum.

Grunitzky held office through 1966. The final months of his presidency were marked by antigovernment demonstrations involving many of Olympio's former supporters and sympathizers. On 13 January 1967, the Grunitzky government was overthrown by a military coup led by Col. Kléber Dadjo, who was succeeded in April 1967 by Lt. Col. Étienne Éyadéma. The constitution was again suspended and the Assembly dissolved, and Éyadéma declared himself president.

In 1969, Éyadéma proposed the establishment of a national party of unification, the Togolese People's Rally (Rassemblement du Peuple Togolais—RPT). At its first party congress in November 1971, the RPT representatives opposed the idea of constitutional government and asked for a national referendum in support of the

Éyadéma regime. This took place in January 1972, with 99% of the population voting for Éyadéma. Survivors of a 1970 plot to overthrow the regime were pardoned after the referendum, and several former members of Olympio's government joined the RPT. Others of Olympio's supporters went into exile or into business, and there was no coherent opposition to the government.

In 1974, Éyadéma began to advocate a "cultural authenticity" policy, stimulated at least in part by the crash of his private plane in January 1974, from which he escaped uninjured. The crash (the cause of which he believed suspicious) followed his nationalization of the phosphate industry and appeared to spur his drive for further Africanization in Togo. At this time, Éyadéma dropped his first name, Étienne, using instead his African second name, Gnassingbé.

Éyadéma was reelected as president without opposition on 30 December 1979, when the voters also approved a draft constitution for what was called the Third Republic (succeeding the republics headed by Olympio and Grunitzky). A 67-member National Assembly was elected at the same time. Éyadéma remained firmly in control in the early 1980s, despite the disruptions caused by Nigeria's expulsion of illegal aliens and the economic decline attributable to falling phosphate prices. An alleged plot to assassinate Éyadéma on 13 January 1983, while French president, François Mitterrand, was visiting Togo, apparently misfired. Éyadéma reportedly blamed Gilchrist Olympio, the son of the former president, for the coup attempt.

On 23–24 September 1986, about 60 insurgents, mostly Togolese in exile, attempted to seize control of Lomé but were repulsed. About 150 French and 350 Zairian troops were flown in to help restore order. The official death toll was 26. The coup attempt was reportedly financed by Gilchrist Olympio, who was sentenced to death in absentia. Another 12 men were given death sentences, and 14 were sentenced to life imprisonment. Éyadéma accused Ghana and Burkina Faso of aiding the insurgents. In National Assembly elections on 24 March 1985, 216 candidates, all approved by the RPT, contested 77 seats; only 20 deputies were reelected. Éyadéma was elected unopposed to a new seven-year term as president on 21 December 1986.

Opposition to Éyadéma's rule came to a head in March 1991 when, after police clashes with thousands of antigovernment demonstrators, the government agreed to institute a multiparty system and to grant amnesty to dissidents. On 28 August 1991, Éyadéma ended 24 years of military rule by surrendering authority to Joseph Kokou Koffigoh, an interim prime minister selected by a National Conference. The RPT was to be disbanded and Éyadéma barred from running for the presidency.

In October and November 1991, armed forces loyal to Éyadéma failed several times to overthrow Koffigoh. On 3 December 1991, however, they attacked the government palace and seized him. The French refused to help Koffigoh; instead, he was forced to compromise; he then formed a coalition government with Éyadéma and legalized the RPT.

On 5 May 1992, opposition leader Gilchrist Olympio was severely wounded in an ambush, and in July another opposition figure was assassinated. The transitional government several times rescheduled the referendum on a new constitution. Finally, on 27 September 1992, it was approved. The legislative and presidential elections were postponed again and again until August 1993.

The Army, composed largely of Kabyé (Éyadéma's group) has never accepted Éyadéma's ouster, the National Conference, or Koffigoh. Eventually, Koffigoh's interim government was dissolved in 1992, and Éyadéma consolidated his powers. However, in January 1993 he reappointed Koffigoh prime minister of a government which cooperated closely with Éyadéma, now president. On 25 August 1993, Éyadéma easily won reelection as president (97% of the vote). The electoral process, however, was marred by a low turnout (all major opposition candidates refused to participate) and serious irregularities.

Following delays, legislative elections were held in two rounds in February 1994. With the exception of Olympio's Union of the Forces of Change (UFC), the main opposition parties participated. The RPT reportedly took 33 of the 81 seats in the first round. The Action Committee for Renewal (CAR), won 19. Koffigoh's New Force Coordination failed to take a single seat. Nonetheless, the armed forces continued to attack opposition politicians. The second round voting was marred by violence, with armed gangs attacking voting stations and opposition supporters. Still, international observers declared the election satisfactory.

On 24 February 1994 the National Electoral Commission released results for 76 seats as follows: opposition, 38 seats; RPT, 37 seats; Koffigoh, 1 seat. The Supreme Court ordered new elections for 3 seats of the Action Committee for Renewal and the Togolese Union for Democracy, lowering their totals to 34 and 6 seats, respectively. Defections from the CAR to the RPT and the merging of the Union of Justice and Democracy (UJD) with the RPT gave the RPT a narrow majority with 42 seats.

In June 1998 Éyadéma officially won the presidential elections with 52%, but the opposition rejected the election as rigged. Éyadéma's dubious victory precipitated a national crisis, and led the opposition to boycott the legislative elections delayed and then scheduled for March 1999. In July, the RPT and opposition parties signed the Lomé Framework Agreement, which included a pledge by Éyadéma to respect the constitution and not to seek another term. The Agreement ensured among other things political rights for opposition leaders, the safe return for refugees, and compensation for victims of political violence. Éyadéma also agreed to dissolve the National Assembly in March 2000 and hold new legislative elections, to be supervised by an independent national election commission (CENI). The March deadline passed, as did deadlines in October 2001 and March 2002. The elections were finally held on 27 October 2002, but under a boycott from the Union of the Forces for Change (UFC) and the Action Committee for Renewal (CAR), grouped as the Coalition of Democratic Forces (CFD). The RPT took 72 of the 81 seats.

In December 2002, parliament amended the constitution to allow Éyadéma to seek a third term, and to bar Gilchrist Olympio, leader of the UFC, from running by instituting residence requirements. In February 2003, a new nine-member CENI was formed, including four representatives each of the RPT and the opposition umbrella group CFD. The ninth member was the president of the Lomé Court of Appeal. However, the UFC withdrew from the CFD because it regarded CENI's mandate as curtailed by the government, and because it regarded the CFD's actions and strategies as incoherent. In June, Éyadéma won the election with 57.8% of the vote, but no international observers were present, and the

opposition refused to accept the outcome as a free and fair expression of the will of the people.

Facing a new political stalemate, the government initiated talks in late 2003 and into 2004 with the opposition via the Cotonou Convention platform (2000) sponsored by the EU. Despite the regime's new promises to implement reforms, the opposition mostly boycotted the talks. In December 2004, the boycott seemed to be having an effect as Éyadéma dissolved the parliament and announced new elections for 2005. However, in February 2005, he died unexpectedly leaving a succession void, which was precipitously filled by his son, Faure Gnassingbé. Although Gnassingbé had the support of the army, strong pressure from ECOW-AS forced him to step down and to organize fresh elections. On 24 April, Gnassingbé won the election, but again the opposition dismissed the exercise as fraudulent, and neither the EU nor the United States recognized the outcome as legitimate. In rioting that followed, more than 150 people were killed, and thousands fled the country in the face of government crackdowns. Gnassingbé also appointed his brother Kpatcha Gnassingbé to be defense minister.

In the months that followed, Nigerian president Obasanjo insisted on a government of national unity with an opposition prime minister. Bowing to concerted pressure, Gnassingbé finally appointed an opposition leader, Edem Kodjo—a former head of the OAU—to be the new prime minister, however, this appointment was refused by the UFC. Talks held in Rome between Gnassingbé and Gilchrist Olympio sponsored by the Italian Catholic community of Sant Egidio, revealed a number of sticking points including a mutually acceptable electoral framework and constitutional rules.

Specifically, the opposition demanded a return to the 1992 constitution while the RPT refused to reverse the amendments made in 2002 that disqualify Olympio's candidacy, but allow Gnassingbé to hold office. In the meantime, Lomé became a dangerous city beset by violent organized crime. Owing to government crackdowns, poor military accountability and harassment by pro-government militias, the number of Togolese seeking refuge in neighboring Benin and Ghana grew to about 45,000 by 2006.

¹³GOVERNMENT

The constitution of 30 December 1979 provided for a president nominated by the RPT and elected for a seven-year term by universal adult suffrage at age 18. The president nominated and presided over the cabinet and may rule by decree after declaring a state of emergency. Members of the National Assembly were nominated by the RPT and directly elected for five years. The legislature, which may be dissolved by the president, met twice a year.

A new constitution mandating multiparty elections was approved in a referendum on 27 September 1992. Although opposition parties are permitted, they are subjected to intimidation and coercion. Chief of state, President Gen. Gnassingbé Éyadéma, held power between April 1967 and February 2005, which made him sub-Saharan Africa's longest ruling leader at the time. The cabinet is a Council of Ministers appointed by the president and the prime minister. Given the weakness of the legislature, and the RPT's majority, public decision-making authority resides with the executive.

According to the constitution, the president is elected by popular vote for a five-year term. In December 2002, the National Assembly amended the constitution, revoking the two-term limit on the presidential office (allowing Éyadéma to run again), instituting a single rather than two-round system of voting (to prevent the opposition from forcing a run-off against their best-placed candidate), insisting that presidential candidates be residents of Togo for at least 12 months prior to the election (to prevent Gilchrist Olympio from running), and to lower the minimum age for presidential candidates to 35, (enabling Faure Gnassingbé to run). The 81-seat National Assembly is selected in national, multiparty elections.

The next presidential election was scheduled in principle for 2010, and the next parliamentary election was scheduled for 2007 with the possibility that an agreement would be reached to hold it in 2006.

¹⁴POLITICAL PARTIES

Political parties in Togo were considerably more active and competitive before independence than after, and from 1969 till the legalization of opposition parties in 1991, Togo was a one-party state. In the first Territorial Assembly elections in 1946, there were two parties, the Committee of Togolese Unity (Comité de l'Unité Togolaise—CUT) and the Togolese Party for Progress (Parti Togolais du Progrès—PTP). The CUT was overwhelmingly successful, and Sylvanus Olympio, the CUT leader and Assembly president, campaigned for Ewe reunification. The CUT controlled all Assembly seats from 1946 to 1952. In the 1952 elections, however, the CUT was defeated, and it refused to participate in further elections because it claimed that the PTP was receiving French support. In the territorial elections of 1955, the PTP won all 30 Assembly seats, and when Togo was given autonomy in 1956, Nicolas Grunitzky, PTP leader, became prime minister.

In the UN-supervised elections of April 1958, the CUT regained power with a demand for independence from France, while the PTP and the Union of Chiefs and Peoples of the North (Union des Chefs et des Populations du Nord—UCPN) advocated that Togo remain an autonomous republic within the French Union. The two defeated parties merged in October 1959 to form the Togolese People's Democratic Union (Union Démocratique des Populations Togolaises—UDPT), under Grunitzky's leadership.

In March 1961, the National Assembly enacted legislation that based elections to the Assembly on a party-list system, with a single ballot in which a majority would be decisive. In the April 1961 elections, which were held on this single-list system, candidates from the alliance of the UDPT and the Togolese Youth Movement (Mouvement de la Jeunesse Togolaise—Juvento) were prevented from registering and were not permitted on the ballot. Consequently, the new Assembly consisted entirely of CUT members.

After Olympio (who had become president in 1960) was assassinated by military insurgents, Grunitzky, who was living in exile in Benin (then Dahomey), was invited back to Togo to form a provisional government. Grunitzky announced that free elections would be held, but in fact the delegates of the four leading parties—UDPT, Juvento, the Togolese Unity Movement (Unité Togolaise, formed from the CUT after Olympio's assassination), and the Togolese Popular Movement (Mouvement Populaire Togolais)—as well as the insurgents' Committee of Vigilance, agreed

on a single national union list of candidates. In the elections of 5 May 1963, Grunitzky became president and Antoine Meatchi vice-president; a new 56-member Assembly was elected; and a new constitution was approved by national referendum. In early 1967, however, Grunitzky was deposed, and a military regime took power, with no constitution and no legislature.

Organized political activity was suspended until 1969, when the Togolese People's Rally (Rassemblement du Peuple Togolais—RPT) was founded as the nation's sole legal political party. The President heads the RPT, which has a Central Committee and a Political Bureau. In the 1979 and 1985 legislative elections, all candidates were nominated by the RPT. In the 1994 legislative elections, however, other parties participated.

Political opposition to Éyadéma became bolder after 1990. For years, an anti-Éyadéma group, the Togolese Movement for Democracy (Mouvement Togolais pour la Démocratie), functioned in exile from Paris. After opposition parties were legalized on 12 April 1991, and especially after the National Conference engineered a governmental change in August 1991, other parties began to function, albeit in an atmosphere of threat from the armed forces and pro-Éyadéma gangs. Among the country's parties as of 1996 were the Coordination des Forces Nouvelles (CFN), Rally of the Togolese People (RPT), Togolese Union for Democracy (UTD), Action Committee for Renewal (CAR), Union for Democracy and Solidarity (UDS), Pan-African Sociodemocrats Group (GSP—an alliance of three radical parties: CDPA-Democratic Convention of African Peoples, PDR-Party for Democracy and Renewal, and PSP—Pan-African Social Party), Union of Forces for Change (UFC), and Union of Justice and Democracy (UJD).

All major opposition parties boycotted the 1993 elections, delaying elections until February 1994. The winners distributed the seats as follows: CAR 36, RPT 35, UTD 7, UJD 2, CFN 1. However, as a result of defections from the CAR to the RPT and the merging of the UJD with the RPT, representation in the National Assembly in August 1997 was RPT 42, CAR 32, UTD 5, CFN 1, independent 1, giving Eyadema's party a narrow majority.

Disagreements between the divided opposition and the RPT thwarted efforts to achieve a national consensus on how the 1998 elections were to be conducted. The opposition boycotted the elections in March 1999 to protest the alleged cheating by Éyadéma and his supporters in the June 1998 presidential election. But progress was made in defining the role of the national electoral commission (CENI), and by April 2000, the two sides agreed to return to the table to discuss endorsement of an electoral bill, and related issues pertaining to national reconciliation. Legislative elections were delayed throughout 2000, 2001, and early 2002; they were finally held on 27 October 2002. The elections were judged to be democratic and transparent by international election observers, but the two main opposition parties--the UFC and the CAR-grouped as the Coalition of Democratic Forces (CFD), boycotted the elections, and the RPT emerged with 72 of the 81 seats. Also winning seats were the Rally for Democracy and Development (Rassemblement pour le souteien de la démocratie et du développement—RSDD), 3; the Union for Democracy and Social Progress (Union pour la démocratie et le progrès social—UDPS), 2; Juvento, 2; the Believers' Movement for Equality and Peace (Mouvement des croyants pour l'égalité et la paix-MOCEP), 1; and an independent won 1 seat.

In early 2003, the UFC pulled out of the CFD umbrella opposition organization, due to disagreements with its strategies and its agreement to sit on the newly reformed electoral commission, CENI, which the UFC judged to be manipulated by the government. In the June 2003 presidential contest, Éyadéma scored 57.8% of the vote to 33.7% for the UFC candidate, Emmanual Bob-Akitani, Gilchrist Olympio's replacement. In the April 2005 presidential contest, Bob-Akitani ran against Éyadéma's son, Faure Gnassingbé, and was defeated 60.1% to 38.3%. The main opposition declared both polls fraudulent, and has refused to accept the results. The UFC and the CAR remained outside the government of national unity.

¹⁵LOCAL GOVERNMENT

Togo is divided into five administrative regions—Maritime, Plateaux, Centrale, Kara, and Savanes—each supervised by an inspector. The regions are subdivided into 30 prefectures and four sub-prefectures. Inspectors and prefects are appointed by the president. The prefectures and sub-prefectures are subdivided into cantons. The prefectures in theory are supposed to be governed by elected councils, but these elections have never been held.

A policy of decentralization has been undertaken in Togo, and local communities comprise 30 communes, 9 of them "fully independent" with an elected mayor, and 21 "semi-independent" with the prefect acting as mayor. Communes have popularly elected municipal councils.

¹⁶JUDICIAL SYSTEM

Maintaining the independence of the judiciary is the responsibility of the Superior Council of Magistrates, which was set up in 1964 and includes the president of the republic as chairman, the minister of justice, the president and vice president of the Supreme Court, and others. A Constitutional Court is the highest court of jurisdiction in constitutional matters. The Supreme Court sits in Lomé; there is also a sessions court (Court of Assizes), and Appeals Courts. Tribunals of first instance are divided into civil, commercial, and correctional chambers; labor and children's tribunals; and the Court of State Security, set up in September 1970 to judge crimes involving foreign or domestic subversion. A Tribunal for Recovery of Public Funds handles cases involving misuse of public funds.

The judicial system blends African traditional law and the Napoleonic Code in trying civil and criminal cases. In practice, the judiciary is subject to the influence and control of the executive branch.

Defendants in criminal cases are presumed innocent and are afforded the right to counsel. Village chiefs or a Council of Elders may try minor criminal cases in rural areas. Appeals from such rulings may be taken to the regular court system.

Trials are open and judicial procedures are generally respected. However, the judicial system suffers from the lack of personnel and remains overburdened.

¹⁷ARMED FORCES

In 2005, Togo's armed forces numbered 8,550 active personnel. The Army numbered some 8,100 troops including a Presidential Guard unit. Equipment included two main battle tanks and nine *Scorpion* light tanks. The 250-member Air Force had 16 combat

capable aircraft that included 4 fighter ground attack aircraft. The country's estimated 200-member Navy had two coastal patrol vessels. Paramilitary forces numbered 750 members. In 2005, the defense budget totaled \$38.3 million.

¹⁸INTERNATIONAL COOPERATION

Togo was admitted to the United Nations on 29 September 1960. It is a member of ECA and several nonregional specialized agencies, such as the World Bank, UNESCO, UNIDO, the ILO, FAO, and the WHO. Togo also belongs to the African Development Bank, the ACP Group, the Arab Bank for Economic Development in Africa, ECOWAS, G-77, the WTO, the Organization of the Islamic Conference (OIC), the West African Economic and Monetary Union, the New Partnership for Africa's Development (NE-PAD), the Community of Sahel and Saharan States (CENSAD), and the African Union. Togo has been an active member of the Conseil d'Entente, which includes Côte d'Ivoire, Niger, Burkina Faso, and Benin. Togo hosted the signing ceremony for the Lomé Convention (providing for preferential treatment by the European Community for developing countries) in February 1975. The nation is part of the Franc Zone.

In environmental cooperation, Togo is part of the Convention on Biological Diversity, Ramsar, CITES, International Tropical Timber Agreements, the Kyoto Protocol, the Montréal Protocol, MARPOL, the Nuclear Test Ban Treaty, and the UN Conventions on the Law of the Sea, Climate Change, and Desertification.

¹⁹ECONOMY

Togo has an agricultural economy with over 65% of its people engaged in subsistence and commercial agriculture. Togo is drought-prone but is food self-sufficient in years of ample rainfall. Coffee, cocoa, and cotton are the major cash crops, and the food crops include corn, sorghum, millet, cassava, and yams. The nation also has an active commercial sector and significant phosphate deposits upon which it draws for foreign exchange.

Political instability led to the suspension of international aid in 1992 as donors pressured the government into quicker action toward democratic reforms. Economic activity was further disrupted by an eight-month general strike that lasted until July 1993.

In January 1994 France suddenly devalued the CFA franc, cutting its value in half overnight. Immediately, prices for almost all imported goods soared, including prices for food and essential drugs. The devaluation was designed to encourage new investment, particularly in the export sectors of the economy, and discourage the use of hard currency reserves to buy products that could be grown domestically. Unfortunately, political instability and a general atmosphere of uncertainty prevented the country from taking advantage of the devaluation to improve the economy. Excessive military expenditures and stalled progress on privatizing state-owned enterprises were factors keeping the World Bank and IMF from resuming aid. During the 1995 to 1997 structural adjustment program, Togo succeeded in meeting demands and capturing funds only for the last year.

The 1998 presidential elections and 1999 legislative elections were characterized as undemocratic. These events led to reconciliation talks in July 1999 that laid the groundwork for a more democratic government, bringing back substantial development aid. However, legislative elections held in 2002 were boycotted

by opposition parties, and the presidential elections of 2003 were deemed by opposition leaders to be marred by irregularities and fraud. This political climate did little to encourage foreign investors, increase donor contributions, and provide the stability needed for economic progress. While most bilateral and multilateral aid to Togo remained frozen as of early 2006, the EU initiated a partial resumption of cooperation and development aid to Togo in late 2004, based upon commitments by Togo to expand opportunities for political opposition and liberalize portions of the economy.

²⁰INCOME

The US Central Intelligence Agency (CIA) reports that in 2005 Togo's gross domestic product (GDP) was estimated at \$9.0 billion. The CIA defines GDP as the value of all final goods and services produced within a nation in a given year and computed on the basis of purchasing power parity (PPP) rather than value as measured on the basis of the rate of exchange based on current dollars. The per capita GDP was estimated at \$1,600. The annual growth rate of GDP was estimated at 2.8%. The average inflation rate in 2005 was 5.5%. It was estimated that agriculture accounted for 39.5% of GDP, industry 20.4%, and services 40.1%.

According to the World Bank, in 2003 remittances from citizens working abroad totaled \$103 million or about \$21 per capita and accounted for approximately 5.9% of GDP. Foreign aid receipts amounted to \$45 million or about \$9 per capita and accounted for approximately 2.6% of the gross national income (GNI).

The World Bank reports that in 2003 household consumption in Togo totaled \$1.49 billion or about \$307 per capita based on a GDP of \$1.8 billion, measured in current dollars rather than PPP. Household consumption includes expenditures of individuals, households, and nongovernmental organizations on goods and services, excluding purchases of dwellings. It was estimated that for the period 1990 to 2003 household consumption grew at an average annual rate of 3.9%. It was estimated that in 1989 about 32% of the population had incomes below the poverty line.

²¹LABOR

Togo's labor force in 2002 (the latest year for which data was available) was estimated at two million. In 1998, about 65% of the labor force engaged in agriculture, 30% in services, and 5% in industry. The majority of families engage in subsistence farming. Data on unemployment in Togo was not available.

Trade unions in Togo, which once were the base for left-wing opposition to the military regime, have been incorporated into the one-party system. The Central Committee of the RPT dissolved the central bodies of all Togolese trade unions in December 1972, and the National Workers Confederation of Togo (Confédération Nationale des Travailleurs du Togo—CNTT) was established in 1973 as the sole national union. In 1991, the National Conference suspended the automatic withholding of CNTT dues for all workers, and it froze CNTT's assets. Several trade unions left the CNTT, some of which then affiliated with two new federations: the Labor Federation of Togolese Workers and the National Union of Independent Syndicates. Since 1991, all of Togo's labor federations have taken a more active role in independent collective bargaining. About 60–70% of the workforce in the formal (wage) sector (about 20% of the entire workforce) was unionized as of 2002.

The minimum working age is 14 (18 for certain industrial employment) but it is not enforced and many children work, especially on their family's subsistence farms. The minimum wage varies for different categories of employment and ranged from \$20 to \$33 monthly in 2002. This does not provide a living wage for a family. The workweek is limited to 72 hours, with one mandatory rest period of 24 hours.

²²AGRICULTURE

Togo is predominantly an agricultural country, with about four-fifths of the work force engaged in farming. Approximately 12% of the land area is arable. Most food crops are produced by subsistence farmers who operate on family farms of less than 3 hectares (7 acres). Peanuts and sorghum are grown in the extreme north; sorghum, yams, and cotton in the region around Niamtougou; sorghum, cotton, and corn in the central region; coffee, cocoa, and cotton in the southern plateau; and manioc, corn, and copra near the coast. Agriculture accounted for about 39.5% of GDP in 2003.

In the late 1990s, the government emphasized food production. Main food crops in 2004 (in tons) included manioc, 725,000; yams, 570,000; corn, 485,000; sorghum, 180,000; and millet, 50,000. Although Togo is basically self-sufficient in food, certain cereals—notably wheat, which cannot be grown in Togo—must be imported.

Leading cash crops are coffee and cocoa, followed by cotton, palm kernels, copra, peanuts, and shea nuts (karité). Coffee production decreased from 22,000 tons in 1991 to 13,500 tons in 2004. Cocoa production amounted to just 8,500 tons in 2004 less than half the amount produced 15 years earlier. When world prices for both coffee and cocoa fell in the mid-1980s, there was a greater emphasis on cotton production, with cotton exports increasing by over 400% from 1984 to 1992. Cotton production averaged 7,000 tons annually from 1979 to 1981; production in 2004 totaled 76,000 tons of fiber. A new state organization, the Togolese Cotton Co., had been set up in 1974 to develop the industry. Production of palm kernels, historically erratic, was estimated at 21,000 tons in 2004. There are over 100,000 coconut trees in Togo; about 2,000 tons of copra are produced annually. The peanut crop in 2004 was 33,000 tons (shelled). Some attempts are being made to export pineapples, house plants, vegetables, and palm oil.

²³ANIMAL HUSBANDRY

Alleviation of the tsetse fly in the savanna area north of the Atakora Mountains has permitted the development of small-scale cattle raising. Most of the cattle thus produced, principally the humpless West African shorthorn type, are either consumed locally or, when there are surpluses, driven south for consumption in the main cities and towns. Few cattle are exported. Grazing is communal, in the south on family group lands and in the north on tribal lands. Water supplies are short in certain areas.

Livestock in 2005 included an estimated 1.48 million goats, 1.85 million sheep, 320,000 hogs, 280,000 head of cattle, and 9 million chickens. There are slaughterhouses at Lomé, Atakpamé, Sokodé, Lama-Kara, Sansanné-Mango, and Dapaong.

²⁴FISHING

Fishing remains relatively unimportant, in part because of the country's limited territorial waters. Production, mostly by small operators employing pirogues, amounted to an estimated 28,706 tons in 2003; about 78% of that was caught in Atlantic waters and the rest inland. Almost all fish is sold smoked or dried. A new fishing quay has been constructed at Lomé, and a joint Libyan-Togolese fishing company has been established. Togo imports fish from Europe and its West African neighbors.

²⁵FORESTRY

Although much of Togo once was forested, the country now must import wood. Production of roundwood in 2004 was estimated at 5,914,000 cu m (208,700,000 cu ft), of which 96% was for fuel.

²⁶MINING

As of 2004, Togo was a producer of cement, clinker, diamonds, gold, limestone and phosphate rock, the latter of which is found mostly in the coastal region and whose production accounts for most of the country's industrial activity. Phosphate rock is also a leading export commodity, accounting for around 24% of the country's gross domestic product (GDP). Phosphate rock production (by gross weight) in 2004 was 1.115 million metric tons, down from 1.441 million metric tons in 2003. Togo's output of phosphate rock has been declining since production hit a high of 2.73 million metric tons in 1996. Virtually the entire output was exported, the principal destination being the European Union (EU). However, the phosphate rock currently mined in the coastal region contains a high amount of cadmium (about 150 milligrams per kilogram; mg/kg), and the EU is considering setting a 60mg/ kg cadmium limit on imports of phosphate rock within five years, followed by a 20mg/kg limit within 15 years. Although cadmiumfree resources have been identified in Togo's northwest, they are not currently being mined. The phosphate industry was nationalized in 1974, and production was carried-on by the Togolese Office of Phosphates (Office Togolais des Phosphates-OTP), one of Togo's largest employers. Although the government was pursuing the privatization of its phosphate mines; no serious offers were made.

Exploitation of marble reserves in the region around Niamtou-gou was begun in 1970 by the Togolese Marble Co. The state-run Nouvelle Sotoma closed operations in 1991, and the government has been looking for private investors to lease or purchase the operation.

Iron ore reserves, east of Bassari, were 95 million tons, averaging more than 40% iron. There was some artisanal recovery of diamond and gold. Other mineral deposits included attapulgite, barite, bauxite, bentonite, brick clay, chromite, copper, dolomite, garnet, granite, gypsum, kaolin, kyanite, limestone, manganese, monazite, nickel, peat, rutile, silica sand, and dimension stone. The government considered many of these potential small-scale operations.

²⁷ENERGY AND POWER

Togo, as of 1 January 2003 had no proven reserves of crude oil, natural gas, or oil refining capacity. All hydrocarbon needs were met by imports. In 2002, Togo's imports and consumption of re-

fined petroleum products averaged 11,870 barrels per day. There were no recorded imports or consumption of natural gas in 2002.

Togo's main energy source is electricity. Togo's installed electrical generating capacity in 2002 totaled 0.035 million kW, of which 0.032 million kW of capacity came from conventional thermal plants, and 0.003 million kW came from Hydroelectric sources. Electric power production in 2002 amounted to 0.115 billion kWh, of which conventional thermal plants produced 0.112 billion kWh, and hydroelectric plants the rest. Demand for electric power that year came to 0.602 billion kWh, necessitating electricity imports of 0.500 billion kWh.

²⁸INDUSTRY

Manufacturing represents a small part of the economy (6–8%), with textiles and the processing of agricultural products—palm oil extraction, coffee roasting, and cotton ginning and weaving—being the most important sectors. Cocoa, coffee, and cotton generate some 40% of export earnings, with cotton being the most important cash crop. Other industries were developed to provide consumer goods—footwear, beverages, confectioneries, salt, and tires. Phosphate mining, however, is the most important industrial activity, accounting for 5% of GDP and 26–28% of exports in 2002. Togo as of 2006 was the world's fourth-largest producer of phosphate. Until the mid-1980s, most industries were partly or totally government owned. Sales and leases reduced the parastatal sector by nearly half by 1990, but by 2006 most privatization had stalled.

The government-owned phosphates plant put out a maximum of 3.3 to 3.5 metric tons a year, at the Office Togolaise de Phosphates (OTP). Togo's cement clinker plant, Cimtogo, is operated and owned by a Norwegian company, Scancem. The textile complex at Kara, along with a second plant at Dadja, were bought by American and Korean interests in 1987. A cotton ginning plant opened in 1991 in Talo; as of 2002 there were six cotton-producing factories in Togo, with a capacity of 205,000 metric tons. A plastics factory is 25% state owned and 75% owned by Danish and Swiss interests. The steel rolling mill in Lomé reopened in 1991. The state-owned national oil refinery was leased to Shell Togo and converted into a storage facility. The national dairy was bought by a Danish company in 1995. A free-trade zone opened in Lomé in 1990. Following the election of Faure Gnassingbé as president in 2005, there was more interest in this program, as the country wished to attract foreign business from Asia and Europe in the industry and service sectors.

Togo is involved in the \$500 million West Africa Gas Pipeline. The pipeline's estimated capacity is 400 million cubic feet per day, and is expected to supply industry in Nigeria, Ghana, Benin, and Togo. Construction of the pipeline began in 2005.

²⁹SCIENCE AND TECHNOLOGY

The National Institute of Scientific Research, founded in 1965 at Lomé, is the central scientific coordinating body. Several French research institutes have branches in the capital, and there are pilot farm projects throughout the country. The University of Benin at Lomé maintains faculties of sciences and medicine and schools of engineering and agriculture. Togo also has an agricultural school at Kpalimé and a technical college at Sokodá. In 1987–97, science and engineering students accounted for 35% of college and uni-

versity enrollments. In the same period, expenditures for research and development totaled 0.5% of GNP. For the period 1990–2001, there were an estimated 102 scientists and engineers, and 65 technicians engaged in research and development per million people. High technology exports in 2002 were valued at \$1 million, accounting for 1% of the country's manufactured exports.

³⁰DOMESTIC TRADE

The Togolese are among the most active traders on the West African coast, with much of the domestic trade handled by women. The national trade organization, Société Nationale de Commerce (SONACOM), has a monopoly on importation and distribution of soaps, cereals, sugar, salt, and industrial products, but there is still a flourishing free market both within Togo and with neighboring countries.

Most wholesalers have their headquarters in Lomé, the principal commercial and financial center. In Lomé, some shops specialize in such lines as dry goods, foodstuffs, and hardware. Elsewhere, retailers deal in a wide variety of goods rather than specializing in a few products. In the smaller towns, individual merchants deal in locally grown products and items of the first necessity. Kpalimé, Sokodé, and Tsévié are smaller regional commercial and trade centers.

Business hours are from 8 AM to 5:30 PM, Monday through Friday, and from 7:30 AM to 12:30 PM on Saturday. Banks are normally open from 8 AM to 4 PM on weekdays only.

³¹FOREIGN TRADE

Togo's export earnings in 2000 fell to nearly half their 1999 level due to sharp declines in coffee, cotton, and gold output. Togo's main export commodities are crude fertilizers, cotton, and cement. Other exports include coffee and cocoa.

In 2004, Togo's primary export partners were: Burkina Faso (16.3%), Ghana (15%), Benin (9.4%), Mali (7.6%), China (7.4%), and India (5.6%). Primary import partners included: China (25.5%), India (13.3%), and France (11.5%).

(In millions of US dollars)			
Country	Exports	Imports	Balance
World	250.6	405.3	-154.7
Ghana	53.8	8.1	45.7
Benin	33.1	3.0	30.1
Burkina Faso	32.6		32.6
Other Asia nes	15.8		15.8
Niger	11.6		11.6
Australia	9.2		9.2
New Zealand	8.5		8.5
South Africa	5.9	8.1	-2.2
Poland	5.9		5.9
India	5.9	4.8	1.1
() data not available o	r not significant.		

(In millions of US dollars)		
Current Account		-139.9
Balance on goods	-151.4	
Imports	-575.6	
Exports	424.2	
Balance on services	-58.1	
Balance on income	-21.6	
Current transfers	91.2	
Capital Account		13.6
Financial Account		150.8
Direct investment abroad	-2.7	
Direct investment in Togo	53.7	
Portfolio investment assets	-1.1	
Portfolio investment liabilities	13.0	
Financial derivatives		
Other investment assets	-3.8	
Other investment liabilities	91.7	
Net Errors and Omissions		5.0
Reserves and Related Items		-29.6
() data not available or not significan	t.	
SOURCE: <i>Balance of Payment Statistics</i> International Monetary Fund, 2004.	Yearbook 2004, Washington,	DC:

³²BALANCE OF PAYMENTS

In 2005, the value of Togo's exports was estimated at \$768 million, and the value of imports at \$1.047 billion. The current account balance was estimated at -\$223 million. Togo had an external debt burden of \$2 billion in 2005. The country had \$331 million in reserves of foreign exchange and gold.

³³BANKING AND SECURITIES

The bank of issue is the Central Bank of the West African States (Banque Centrale des États de l'Afrique de l'Ouest-BCEAO), based in Dakar, which also acts in that capacity for Benin, Côte d'Ivoire, Niger, Senegal, and Burkina Faso. Togo has a 10% share in the BCEAO, the development bank of which has its headquarters in Lomé.

The most important commercial and savings banks include the Banque Internationale de L'Afrique (BIA), ECOBANK Togo, the Bank of Credit and Commerce International, the Libyan Arab-Togolese Bank of Foreign Commerce, the Banque Togolaise de Commerce et de L'Industrie (BTCI), and the Union Bank of Togo (the latter two with a state share of 35%).

Development banks include the Togolese Development Bank, founded in 1967, which has a 50% state share; the 36.4% state-owned National Farm Credit Fund; and the state-owned National Investment Co., which is intended to mobilize savings, guarantee loans to small- and medium-sized domestic enterprises, and amortize the public debt. The banking and credit systems are not well developed, and large sections of the population remain outside the monetary economy. The banking system was virtually shut down by the general strike in the first half of 1993 and a limited service operated until the second half of 1994.

The International Monetary Fund reports that in 2001, currency and demand deposits—an aggregate commonly known as M1—were equal to \$220.3 million. In that same year, M2—an aggregate equal to M1 plus savings deposits, small time deposits,

and money market mutual funds—was \$327.0 million. The money market rate, the rate at which financial institutions lend to one another in the short term, was 4.95%. The discount rate, the interest rate at which the central bank lends to financial institutions in the short term, was 6.5%.

There are no securities exchanges in Togo.

³⁴INSURANCE

The Togolese Insurance Group is 63% state owned; about a half-dozen French companies were also operating in Togo in the 1990s.

35 PUBLIC FINANCE

By the late 1970's, public investment expenditures had reached an unsustainable level (exceeding 40% of GDP), touched off by an earlier rise of commodity prices. As a result, large payment arrears on the external debt began to mount. In the mid-1980s, the fiscal deficit was reduced largely through IMF credits and debt reschedulings. The civil unrest of 1991 resulted in decreased revenues and increased expenditures, and led to an overall budget deficit of 7.5% of GDP. In 1992, further civil unrest widened the budget deficit to 8.5% of GDP. In 1994, Togo entered into new programs with the IMF and the World Bank.

The US Central Intelligence Agency (CIA) estimated that in 2005 Togo's central government took in revenues of approximately \$251.3 million and had expenditures of \$292.9 million. Revenues minus expenditures totaled approximately -\$41.6 million. Total external debt was \$2 billion.

³⁶TAXATION

Taxes are levied on individual incomes and on corporate profits and capital gains. A transactions tax, a tax on fuel consumption, and social security contributions are also paid. There are also registration and stamp taxes and a tax on income from securities. A 5% "solidarity" surtax on salaries was imposed in 1983 as an austerity measure. There was a value-added tax of 18% in 1998.

³⁷CUSTOMS AND DUTIES

There are no export controls. Tariffs are based on a nondiscriminatory schedule at 5%, 10%, or 20% and there is a customs stamp tax and a 3% statistical tax. A common external tariff (CET) for members of the West African Economic and Monetary Union (WAEMU) is set at a maximum of 22% for goods coming from outside the WAEMU. Restricted or prohibited goods include arms, ammunition, narcotics, and explosives.

³⁸FOREIGN INVESTMENT

In the 1980s, Togo was distinguished by a relatively pro-Western, entrepreneurial stance, but incidents of political violence from 1991 to 1994—including the targeting of foreign-owned shops (principally Lebanese and Indian) by rioters in January 1993—and in 1998, following the contested presidential election in June, together with the maintenance of many restrictions on foreign investment and evidence of increased corruption have deterred foreign investment as well as stalled the privatization process. Togo's current investment code, enacted April 1990, was designed as an

improvement over the previous code, and offers foreign investors guaranteed repatriation of capital and profits. The former investment code offered tax exemptions, but these were abused, and were removed in the 1990 revision. The investment code, which applies only to foreign investment of about \$42,000, allows foreign participation up to 100% ownership in eight listed sectors (agriculture, fishing, and forestry; manufacturing; mining; lowcost housing; tourist infrastructure; agricultural storage; applied research; and socio-cultural activities), requires that the business must employ at least 60% local workers and provide at least 25% of the funding. The 1989 export processing zone (EPZ) law gives companies the advantages of duty-free imports of materials for production, a less restrictive labor code, and the ability to hold foreign currency accounts. About 35 firms were operating in the EPZ in 2002, representing investments from France, Italy, Norway, Denmark, the United States, India, and China. A severe electricity shortage in the EPZ from March to May 1998 hurt manufacturing enterprises particularly. Prospects for foreign investment in the EPZ in the industrial and service sectors looked brighter after the election of Faure Gnassingbé in 2005. In 2000 a Franco-Canadian consortium took over the state power company.

The annual inflow of foreign direct investment (FDI) to Togo rose from \$23 million in 1997 to a high of almost \$70 million in 1999. FDI inflow declined to \$57.2 million in 2000, but recovered to \$67 million in 2001. As a percent of gross fixed capital formation, FDI inflows rose from 11.3% in 1997 to nearly 35% in 1999, averaging about 30% in 2000 and 2001. In 2003, FDI amounted to 1.12% of GDP.

Major foreign investors include the United States, France, Germany, and Denmark. Petroleum products distribution, seafood processing, construction, textile milling, and agricultural processing are the main foreign businesses. The top corporate tax rate in 2006 was 40%.

³⁹ECONOMIC DEVELOPMENT

The 1981–85 development plan called for spending roughly equal allocation levels for rural development (26.5%), industry (29.2%), and infrastructure (29.5%). In the 1986–90 development plan, principal allocations were for infrastructure and rural development.

Of the development funds for the 1986-90 plan, 90% were sought from foreign sources. Principal sources of development aid are France, Germany, the United States, China, the EU, the World Bank, and IDA. France ranked first among the bilateral donors, with Germany second. The government was diverted from implementing the plan by international financial considerations and concerns over the process of democratization. In 1998 the EU and World Bank suspended aid because of such considerations, and poor economic performance. Accords signed in 1999 brought back some interest in developing the country economically, but the major setback remained inadequate political development. While most bilateral and multilateral aid to Togo remained frozen as of early 2006, the EU initiated a partial resumption of cooperation and development aid to Togo in late 2004, based upon commitments by Togo to expand opportunities for political opposition and liberalize portions of the economy.

Togo is a member of the Economic Community of West African States (ECOWAS), whose development fund is located in Lomé.

The country is also a member of the West African Economic and Monetary Union (UEMOA). Affiliated with the UEMOA is the West African Development Bank, also based in Lomé.

⁴⁰SOCIAL DEVELOPMENT

The government's social welfare program, under a 1973 law, amended in 2001, includes family allowances and maternity benefits; old age, disability, and death benefits; and workers' compensation. Retirement is normally allowed at age 55. The program covers employed persons, students, apprentices and members of cooperatives. Maternity benefits are provided for 14 weeks to working women. The labor code requires employers to provide paid sick leave. Family allowances are available for almost all workers with children, including domestic, casual, and temporary laborers. The program supplements a continued strong sense of social obligation to one's family or clan, even among those in urban centers.

The status of women is improving, but they are still subject to legal and social restrictions. A husband may deny his wife the right to work and has legal control over her earnings. Women face discrimination in employment and access to education. A wife has no financial rights in a divorce and no inheritance rights upon the death of her husband. Polygamy is practiced. Although illegal, female genital mutilation is performed on numerous girls and women. Domestic abuse and violence are widespread. Child labor also continued to be a problem.

The human rights record of the Togolese government remains poor. Abuses include political repression, excessive force by police (with little accountability), and arbitrary arrest and detention. Prison conditions remained very harsh. Human rights organizations are permitted to exist, although they may be subject to intimidation by the government.

⁴¹HEALTH

Medical services include permanent treatment centers and a mobile organization for preventive medicine. Special facilities treat leprosy, sleeping sickness, and mental illness. All services are free except at the clinic attached to the hospital in Lomé, where some patients pay a nominal fee. In 2004, there were an estimated 6 physicians, 17 nurses, 1 dentist, 3 pharmacists, and 7 midwives per 100,000 people. About 61% of the population had access to health care services, and total health care expenditure was estimated at 2.6% of GDP. Approximately 54% of the population had access to safe drinking water and 34% had adequate sanitation.

The Mobile Service for Hygiene and Preventive Medicine performs mass inoculations, carries out pest control campaigns, and provides education in hygiene and basic preventive measures. Its activities have led to significant decreases in mortality caused by smallpox, yellow fever, and sleeping sickness. Yaws, malaria, and leprosy continue to be major medical problems. Immunization rates for children up to one year old were: tuberculosis, 73%; diphtheria, pertussis, and tetanus, 71%; polio, 71%; and measles, 58%. Rates for DPT and measles were, respectively, 41% and 43%.

The crude birth rate and overall mortality rate were estimated at, respectively, 36.1 and 11.3 per 1,000 people. The fertility rate in 2000 was five children per woman living through her childbearing years. The infant mortality rate was 62.20 per 1,000 live births in 2005 and the maternal mortality rate was 480 per 100,000 live births. Average life expectancy in 2005 was 57.01 years.

The HIV/AIDS prevalence was 4.10 per 100 adults in 2003. As of 2004, there were approximately 110,000 people living with HIV/AIDS in the country. There were an estimated 10,000 deaths from AIDS in 2003.

At least 50% of the women in Togo underwent female genital mutilation. The government has published a policy opposing the practice.

⁴²HOUSING

With the limited resources at its disposal, the government is endeavoring to solve the problem of urban overcrowding by promoting housing schemes and establishing sanitation facilities. According to the latest available information for 1980–88, total housing units numbered 470,000 with 6.2 people per dwelling.

Rural dwellings are generally made from sun-dried mud bricks and mud plaster, with straw roofs. Urban dwellings are made of cement blocks and/or bricks with brick or iron sheeted roofs.

⁴³EDUCATION

Six years of primary education (ages 6–12) is compulsory and free of charge. Secondary education lasts for seven years, with students attending either general or technical secondary schools. Mission schools play an important role in education.

In 2001, about 2% of children between the ages of three and five were enrolled in some type of preschool program. Primary school enrollment in 2003 was estimated at about 91% of age-eligible students. In 2000, secondary school enrollment was about 26.6% of age-eligible students. It is estimated that about 77.8% of all students complete their primary education. The student-to-teacher ratio for primary school was at about 34:1 in 2000; the ratio for secondary school was about 31:1. In 2000, private schools accounted for about 40% of primary school enrollment and 18% of secondary enrollment.

The University of Lomé and the University of Kara are the primary sites for higher education. Lomé also has colleges of administration, architecture, and urban planning. In 1999, it was estimated that about 4% of the tertiary age population were enrolled in tertiary education programs. The adult literacy rate for 2004 was estimated at about 53%, with 68.5% for men and 38.3% for women.

As of 2003, public expenditure on education was estimated at 2.6% of GDP, or 13.6% of total government expenditures.

⁴⁴LIBRARIES AND MUSEUMS

The National Library in Lomé has a collection of approximately 18,000 volumes. The University of Lomé Library offers some library services to the public. There is a public library with 26 service points holding a total of 63,000 volumes. The National Museum, founded in Lomé in 1975, has ethnography, history, and art exhibits. There are regional museums in Aného, Kara, Savanes, and Sokode.

⁴⁵MEDIA

Telecommunications links are maintained with major African, European, and American cities. There is an automatic telephone exchange in Lomé. In 2003, there were an estimated 12 mainline telephones for every 1,000 people; about 27,500 people were on a waiting list for telephone service installation. The same year,

there were approximately 44 mobile phones in use for every 1,000 people.

The government owns the only major television station as well as the primary radio stations. The radio network presents programs in French, English, and local languages. Television service, broadcast in French and local languages, began in 1973. In 2003, there were an estimated 263 radios and 123 television sets for every 1,000 people. The same year, there were 32 personal computers for every 1,000 people and 42 of every 1,000 people had access to the Internet. There was one secure Internet server in the country in 2004.

The Journal Official de la République du Togo is published daily in Lomé; another Lomé daily, Togo-Presses, published in French and Ewe, had a circulation of 15,000 in 1999. Both are government owned. In 2005, there were at least six privately owned weekly papers.

The constitution of Togo provides for freedom of speech and of the press; however, though the government is said to generally respect these rights, it has on one occasion intimidated journalists through threats, detention, and other persecution. Opposition media are tolerated, though sometimes censored or prevented access to information.

⁴⁶ORGANIZATIONS

The Chamber of Commerce, Agriculture, and Industry is active in Lomé. The Federation of Non-Government Organizations of Togo helps promote small enterprise development by providing training and lobbying services. The African Organization of Supreme Audit Institutions, a large multinational organization promoting high ethical business and accounting standards, is based in Lomé.

The major women's and youth groups are affiliated with the RPT. There is also a Junior Chamber, the Scout Association of Togo, and YMCA/YWCA programs for youth. Sports associations promote amateur competitions in such pastimes as tae kwon do, baseball and softball, badminton, and track and field. Cultural organizations, all located in Lomé, include the Alliance Française, American Cultural Center, Goethe-Institute, and Togolese Association for Cultural Exchanges with Foreign Countries.

Social action organizations include Islands of Peace, the Adventist Development and Relief Agency, and the Togo Association of Volunteers for Development. Volunteer service organizations, such as the Lions Clubs International, are also present. There are national chapters of the Red Cross Society, Caritas, UNICEF, and CARE Togo.

⁴⁷TOURISM, TRAVEL, AND RECREATION

Tourist attractions include the Mandouri hunting reserve in the northeast, and the beaches and deep sea fishing of the Gulf of Guinea coast. Even though social and political calm has been restored after disturbances in the early 1990s, there has been lack of financial resources for the development of tourism. In 2003, there were 60,592 tourist arrivals creating an 11% occupancy rate in the 4,480 hotel rooms with 6,720 beds. Tourism receipts totaled about \$16 million in 2002.

According to 2005 estimates of the US Department of State, the average daily cost of staying in Lomé was \$170, and Lama Kara and other small areas were significantly smaller averaging \$72.

⁴⁸FAMOUS TOGOLESE

Togo's most prominent statesman was Sylvanus Olympio (1902–63), who led his country's fight for independence and was its first president. Gnassingbé Éyadéma (Étienne Éyadéma, 1937–2005) was president of Togo from 1967 until his death in 2005, when his son Faure Essozimna Gnassingbé (b.1966) became president. Edem Kodjo (b.1938) was OAU secretary-general, 1978–84.

⁴⁹DEPENDENCIES

Togo has no territories or colonies.

⁵⁰BIBLIOGRAPHY

Decalo, Samuel. Togo. Santa Barbara, Calif.: Clio, 1995.

Curkeet, A. A. Togo: Portrait of a West African Francophone Republic in the 1980s. Jefferson, N.C.: McFarland and Co., 1993.

Decalo, Samuel. *Historical Dictionary of Togo*. 3rd ed. Lanham, Md.: Scarecrow Press, 1996.

Zeilig, Leo and David Seddon. *A Political and Economic Dictionary of Africa*. Philadelphia: Routledge/Taylor and Francis, 2005.





TUNISIA

Republic of Tunisia Al-Jumhuriyah at-Tunisiyah

CAPITAL: Tunis

FLAG: Centered on a red ground is a white disk bearing a red crescent and a red five-pointed star.

ANTHEM: Al-Khaladi (The Glorious).

MONETARY UNIT: The Tunisian dinar (D) is a paper currency of 1,000 millimes. There are coins of 1, 2, 5, 10, 20, 50, and 100 millimes and of $\frac{1}{2}$, 1, and 5 dinars, and notes of 1, 5, 10, and 20 dinars. D1 = \$0.78125 (or \$1 = D1.28) as of 2005.

WEIGHTS AND MEASURES: The metric system is the legal standard.

HOLIDAYS: New Year's Day, 1 January; Independence Day, 20 March; Martyrs' Day, 9 April; Labor Day, 1 May; Victory Day, 1 June; Republic Day, 25 July; Women's Day, 13 August; Evacuation Day, 15 October; Accession of President Ben Ali, 7 November. Movable religious holidays include 'Id al-Fitr, 'Id al-'Adha', 1st of Muharram (Muslim New Year), and Milad an-Nabi.

TIME: 1 PM = noon GMT.

¹LOCATION, SIZE, AND EXTENT

Situated on the northern coast of Africa, Tunisia has an area of $163,610 \, \mathrm{sq} \, \mathrm{km} \, (63,170 \, \mathrm{sq} \, \mathrm{mi})$, extending $792 \, \mathrm{km} \, (492 \, \mathrm{mi}) \, \mathrm{N-s}$ and $350 \, \mathrm{km} \, (217 \, \mathrm{mi}) \, \mathrm{E-w}$. Comparatively, the area occupied by Tunisia is slightly larger than the state of Georgia. It is bounded on the N and E by the Mediterranean Sea, on the SE by Libya, and on the W by Algeria, with a total boundary length of $2,572 \, \mathrm{km} \, (1,598 \, \mathrm{mi})$, of which $1,148 \, \mathrm{km} \, (713 \, \mathrm{mi})$ is coastline.

Tunisia's capital city, Tunis, is located on the northern coast.

²TOPOGRAPHY

The Nemencha mountains—eastern extensions of the Atlas chain—divide the country into two distinct regions, the well-watered north and the semiarid south. The latter includes Tunisia's highest point, Jebel Chambi, 1,544 m (5,064 ft), near Kasserine. The northern region is further divided into three subregions: the northwest, with extensive cork forests; the north-central, with its fertile grasslands; and the northeast, from Tunis to Cape el-Tib, noted for its livestock, citrus fruits, and garden produce. The southern region contains a central plateau and a desert area in the extreme south, which merges into the Sahara and is characterized by date palm oases and saline lakes, the largest of which is Chott el Djerid. The Medjerda, the most important river system, rises in Algeria and drains into the Gulf of Tunis.

³CLIMATE

Tunisia consists of two climatic belts, with Mediterranean influences in the north and Saharan in the south. Temperatures are moderate along the coast, with an average annual reading of 18°C (64°F), and hot in the interior south. The summer season in the north, from May through September, is hot and dry; the winter,

which extends from October to April, is mild and characterized by frequent rains. Temperatures at Tunis range from an average minimum of 6°C (43°F) and maximum of 14°C (57°F) in January, to an average minimum of 21°C (70°F) and maximum of 33°C (91°F) in August. Precipitation in the northern region reaches a high of 150 cm (59 in) annually, while rainfall in the extreme south averages less than 20 cm (8 in) a year.

⁴FLORA AND FAUNA

Tunisia has a great variety of trees, including cork oak, oak, pines, jujube, and gum. More than one-fourth of the country is covered by esparto grass, which is the characteristic vegetation of the steppe region. Jackal, wild boar, and several species of gazelle are numerous. Horned vipers and scorpions are common in the Sahara. The sleeved mouflon, a species of wild sheep, is found in the mountains. As of 2002, there were at least 78 species of mammals, 165 species of birds, and over 2,100 species of plants throughout the country.

⁵ENVIRONMENT

Loss of agricultural land to erosion, and degradation of range and forest lands because of overgrazing or overcutting of timber for fuel are major concerns. Erosion threatens about 76% of the nation's land area. Overcrowding and poor sanitation in urban centers are also major environmental problems. Pollution from industry and farming activities threatens the nation's limited water supply. Tunisia has about four cu km of renewable water resources with 86% of annual withdrawals used for farming and 1% for industrial purposes. Only 60% of the people living in rural areas have access to improved water sources. The nation's cities produce

about 0.9 million tons of solid waste; inadequate disposal of toxic and hazardous wastes poses health risks.

There are four national parks, including one natural UNESCO World Heritage Site; however, in 2003 less than 1% of the total land area was protected. According to a 2006 report issued by the International Union for Conservation of Nature and Natural Resources (IUCN), the number of threatened species included 10 types of mammals, 9 species of birds, 3 types of reptiles, 9 species of fish, and 5 species of invertebrates. Threatened species in Tunisia include the Barbary hyena, Barbary leopard, two species of gazelle (Cuvier's and slender-horned), the Mediterranean monk seal, and oryx. The Bubal hartebeest has become extinct. A World Wildlife Fund project succeeded in rescuing the Atlas deer from near extinction.

⁶POPULATION

The population of Tunisia in 2005 was estimated by the United Nations (UN) at 10,043,000, which placed it at number 80 in population among the 193 nations of the world. In 2005, approximately 7% of the population was over 65 years of age, with another 27% of the population under 15 years of age. There were 102 males for every 100 females in the country. According to the UN, the annual population rate of change for 2005–2010 was expected to be 1.1%. The government has had a commitment to family planning and reproductive health since the 1990s. The projected population for the year 2025 was 11,583,000. The overall population density was 61 per sq km (159 per sq mi), ranging from only about 4 per sq km (10 per sq mi) in the south to over 1,000 per sq km (400 per sq mi) in the thickly settled north.

The UN estimated that 65% of the population lived in urban areas in 2005, and that urban areas were growing at an annual rate of 1.59%. The capital city, Tunis, had a population of 1,996,000 in that year. Other cities are Sfax (Safaqis); Ariana (a suburb of Tunis); Bizerte (Binzart); Gabes; and Sousse (Susa).

⁷MIGRATION

French and Italian migration to Tunisia dates from the French military occupation of 1881. There were 255,000 Europeans in Tunisia in 1956, but most have since left the country. With the conclusion of the Franco-Algerian war in 1962, 110,000 Algerian refugees returned to their homeland.

Internal migration constitutes a serious problem. Rural unemployment has caused significant population movement to urban centers, where conditions are often harsh. Since 1964, the government has sought to decentralize industry and to resettle nomads and seminomads in permanent villages. Many Tunisians seek employment abroad; in the early 1990s there were approximately 350,000 Tunisian workers in foreign countries, mostly Libya and France. The total number of migrants in 2000 was 38,000. In 2003, the Tunisian government, along with the Algeria and Morocco, cracked down on sub-Saharan migration that was heading toward Europe.

In 2004, there were some 90 refugees and 12 asylum seekers. The net migration rate in 2005 was estimated as -0.54 migrants per 1,000 population. The government views the migration levels as satisfactory. Worker remittances in 2003 were \$1.1 billion.

⁸ETHNIC GROUPS

Tunisia has a highly homogeneous population, almost entirely of Arab and Berber descent (98%). The small European population (1%) consists mostly of French and Italians. Tunisian Jews and other groups make up the remaining 1% of the populace.

⁹LANGUAGES

Arabic is the official language and one language used in commerce. French is taught to all school children and is also commonly used in commerce and administration. Small numbers of people speak Berber.

¹⁰ RELIGIONS

Islam is the state religion and nearly all Tunisians are Sunni Muslims. A small number are of the mystical Sufi branch. The Christian community, which contains only about 25,000 people, is made up primarily of Roman Catholics, Russian Orthodox, French Reformists, Anglicans, Greek Orthodox, and a small number of Jehovah's Witnesses and Seventh-Day Adventists. There are approximately 1,500 Jews in the country and about 150 Baha'is.

The constitution provides for the free exercise of religions that do not disturb the public order. Under this stipulation, the government restricts groups that are considered to be part of Islamic fundamentalist movements. Though members of other established, non-Muslim religions are generally allowed to practice freely, proselytizing is prohibited by law. Muslims who convert to another faith are often denied the right to vote, obtain a passport, and to enlist in the army, as well as facing social discrimination. Members of the Baha'i faith are only allowed to practice their faith in private, since the government considers the religion to be a heretical sect of Islam. The government offers some state support of the Jewish community, such as paying the salary of the grand rabbi, presumably based on the point that Judaism is considered to be indigenous to the country. The government prohibits the formation of political parties based on religious doctrines.

¹¹TRANSPORTATION

As of 2002, Tunisia had 23,100 km (14,354 mi) of highway, of which 18,226 km (11,326 mi) were paved, including 142 km of expressways. Roads connected the major cities and provided access to most regions of the country. In 2003, there were 585,194 passenger cars and 288,285 commercial vehicles. The Tunisian National Railway Co. (Société National des Chemins de Fer Tunisiens) operates over 2,152 km (1,337 mi) of standard, narrow and dual gauge track, located mostly in the northern region and central plateau. Most of the country's rail system is narrow gauge, accounting for 1,674 km (1,040 mi), followed by standard gauge at 468 km (291 mi). The remainder—10 km (6.2 mi)—consists of dual gauge right-of-way. A metro rail system for Tunis opened in 1985.

Tunisia has excellent shipping facilities at Tunis, the principal port, and at Sfax, Sousse, Bizerte, and Gabes; Sekhira is the port for oil exports. The free port terminal at Zarzis is scheduled for further development at an estimated cost of \$20.8 million, in order to expand harbor and storage facilities. Tunisia's modest merchant fleet, established in 1958, operates a freighter service principally to French ports. As of 2005 there were 12 ships of 1,000 GRT

or more, totaling 124,733 GRT. The Tunisian Navigation Co. is the principal shipping firm.

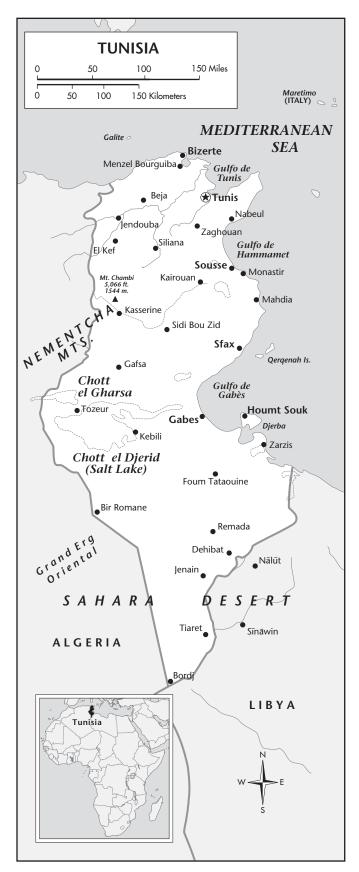
Airports in 2004 numbered an estimated 30, of which 14 had paved runways as of 2005. Tunis-Carthage Airport, about 14 km (9 mi) from the capital, provides direct connections to most of the major cities of Europe and the Middle East. There are five other international airports, at Menzel Bourguiba (Monastir), Zarzis (Jerba), Tozeur, Tabarka, and Sfax. Tunis Air, the national airline, is owned by the Tunisian government (51%), Air France, and Tunisian citizens. In 2003, about 1.720 million passengers were carried on scheduled domestic and international flights.

¹²HISTORY

The history of early Tunisia and its indigenous inhabitants, the Berbers, is obscure prior to the founding of Carthage by seafaring Phoenicians from Tyre (in present-day Lebanon) in the 9th century BC. A great mercantile state developed at Carthage (near modern-day Tunis), which proceeded to dominate the western Mediterranean world. The great Carthaginian general Hannibal engineered the monumental trans-Alpine assault on Rome in 211 BC and inflicted costly losses on the Roman Empire until choosing suicide rather than capture in 183 BC. Carthage was eventually burned to the ground by the Romans at the culmination of the Punic Wars in 146 BC. The Romans subsequently rebuilt the city, making it one of the great cities of the ancient world. With the decline of the Roman Empire, Tunisia fell successively to Vandal invaders during the 5th century AD, to the Byzantines in the 6th century, and finally to the Arabs in the 7th century. Thenceforth, Tunisia remained an integral part of the Muslim world.

In the 9th century, the governor of Tunisia, Ibrahim ibn Aghlab, founded a local dynasty nominally under the sovereignty of the 'Abbasid caliphs of Baghdad. The Aghlabids conquered Sicily and made Tunisia prosperous. In 909, the Fatimids ended Aghlabid rule, using Tunisia as a base for their subsequent conquest of Egypt. They left Tunisia in control of the subordinate Zirid dynasty until the 11th century, when the Zirids rebelled against Fatimid control. The Fatimids unleashed nomadic Arab tribes, the Banu Hilal and Banu Sulaym, to punish the Zirids, a move resulting in the destruction of the Zirid state and the general economic decline of Tunisia. In the 13th century, the Hafsids, a group subordinate to the Almohad dynasty based in Morocco, restored order to Tunisia. They founded a Tunisian dynasty that, from the 13th century to the 16th, made Tunisia one of the flourishing regions of North Africa. In the beginning of the 16th century, however, Spain's occupation of important coastal locations precipitated the demise of Hafsid rule.

In 1574, the Ottoman Turks occupied Tunisia, ruling it with a dey appointed by the Ottoman ruler. The dey's lieutenants, the beys, gradually became the effective rulers, in fact if not in name. Ultimately, in 1705, the bey Husayn ibn 'Ali established a dynasty. Successive Husaynids ruled Tunisia as vassals of the Ottomans until 1881 and under the French until 1956, the year of Tunisia's independence (the dynasty was abolished in 1957). During the 19th century, the Tunisian dynasts acted virtually as independent rulers, making vigorous efforts to utilize Western knowledge and technology to modernize the state. But these efforts led to fiscal bankruptcy and thus to the establishment of an international commission made up of British, French, and Italian representa-



LOCATION: 7°33′ to 11°38′E; 29°54′ to 37°21′ N. BOUNDARY LENGTHS: Mediterranean coastline, 1,028 kilometers (639 miles); Libya, 459 kilometers (285 miles); Algeria, 958 kilometers (595 miles). TERRITORIAL SEA LIMIT: 12 miles.

tives to supervise Tunisian finances. Continued rivalry between French and Italian interests culminated in a French invasion of Tunisia in May 1881. A protectorate was created in that year by the Treaty of Bardo; the Convention of La Marsa (1883) allowed the Tunisian dynasty to continue, although effective direction of affairs passed to the French. French interests invested heavily in Tunisia, and a process of modernization was vigorously pursued; at the same time, direct administration in the name of the dynasty was gradually expanded. The Tunisians, in turn, supported France in World War I.

The beginnings of modern nationalism in Tunisia emerged before the outbreak of the war, with hopes of greater Tunisian participation in government encouraged during the war by pronouncements such as the Fourteen Points (1918) of Woodrow Wilson. When these hopes were not realized, Tunisians formed a moderate nationalist grouping, the Destour ("Constitutional") Party. Dissatisfaction over the group's poor organization led, in 1934, to a split: the more active members, led by Habib Bourguiba, founded the Neo-Destour Party. France responded to demands for internal autonomy with repression, including the deposition and exile of the sovereign Munsif Bey. On 23 August 1945, the two Destour parties proclaimed that the will of the Tunisian people was independence. But the French still held firm. In December 1951, they again rejected a request by the Tunisian government for internal autonomy. The situation worsened when extremists among the French colonists launched a wave of terrorism. Finally, on 31 July 1954, French Premier Pierre Mendès-France promised the bey internal autonomy. After long negotiations accompanied by considerable local disorder, a French-Tunisian convention was signed on 3 June 1955 in Paris. On 20 March 1956, France recognized Tunisian independence.

In April 1956, Habib Bourguiba formed the first government of independent Tunisia, and on 25 July 1957, the National Assembly, having established a republic and transformed itself into a legislative assembly, elected Bourguiba chief of state and deposed the bey. A new constitution came into effect on 1 June 1959. Bourguiba won the first presidential election in 1959 and was reelected in 1964, 1969, and 1974, when the National Assembly amended the constitution to make him president for life.

Economic malaise and political repression during the late 1970s led to student and labor unrest. A general strike called by the General Union of Tunisian Workers (UGTT) on 26 January 1978, in order to protest assaults on union offices and the harassment of labor leaders, brought confrontations with government troops in which at least 50 demonstrators and looters were killed and 200 trade union officials, including UGTT Secretary-General Habib Achour, were arrested. Prime Minister Hedi Nouira was succeeded by Mohamed Mzali in April 1980, marking the advent of a political liberalization. Trade union leaders were released from jails, and Achour ultimately received a full presidential pardon. In July 1981, the formation of opposition political parties was permitted. In elections that November, candidates of Bourguiba's ruling Destourian Socialist Party, aligned in a National Front with the UGTT, garnered all 136 National Assembly seats and 94.6% of the popular vote. An economic slump in 1982-83 brought a renewal of tensions; in January 1984, after five days of rioting in Tunis, the government was forced to rescind the doubling of bread prices that had been ordered as an austerity measure.

After independence, Tunisia pursued a nonaligned course in foreign affairs while maintaining close economic ties with the West. Tunisia's relations with Algeria, strained during the 1970s, improved markedly during the early 1980s, and on 19 March 1983 the two nations signed a 20-year treaty of peace and friendship. Relations with Libya have been stormy since the stillborn Treaty of Jerba (1974), a hastily drafted document that had been intended to merge the two countries into the Islamic Arab Republic; within weeks after signing the accord, Bourguiba, under pressure from Algeria and from members of his own government, retreated to a more gradualist approach toward Arab unity. A further irritant was the territorial dispute between Libya and Tunisia over partition of the oil-rich Gulf of Gabes, resolved by the international Court of Justice in Libya's favor in 1982. Tunisian-Libyan relations reached a low point in January 1980, when some 30 commandos (entering from Algeria but apparently aided by Libya) briefly seized an army barracks and other buildings at Gafsa in an abortive attempt to inspire a popular uprising against Bourguiba. In 1981, Libya vetoed Tunisia's bid to join OAPEC and expelled several thousand Tunisian workers; more Tunisian workers were expelled in 1985.

Following the evacuation of the Palestine Liberation Organization (PLO) from Lebanon in August 1982, Tunisia admitted PLO Chairman Yasir Arafat and nearly 1,000 Palestinian fighters. An October 1985 Israeli bombing raid on the PLO headquarters near Tunis killed about 70 persons. By 1987, the PLO presence was down to about 200, all civilians.

In 1986 and 1987, Bourguiba dealt with labor agitation for wage increases by again jailing UGTT leader Achour and disbanding the confederation. He turned on many of his former political associates, including his wife and son, while blocking two legal opposition parties from taking part in elections. Reasserting his control of Tunisian politics, Bourguiba dismissed Prime Minister Mzali, who fled to Algeria and denounced the regime. A massive round-up of Islamic fundamentalists in 1987 was the president's answer to what he termed a terrorist conspiracy sponsored by Iran, and diplomatic relations with Tehrān were broken. On 27 September 1987, a state security court found 76 defendants guilty of plotting against the government and planting bombs; seven (five in absentia) were sentenced to death.

General Zine el-Abidine Ben Ali, the trusted minister of interior who had conducted the crackdown, was named prime minister in September 1987. Six weeks later, Ben Ali seized power, ousting Bourguiba, whom he said was too ill and senile to govern any longer. He assumed the presidency himself, promising political liberalization. Almost 2,500 political prisoners were released and the special state security courts were abolished. The following year, Tunisia's constitution was revised, ending the presidency for life and permitting the chief executive three five-year terms. Elections were advanced from 1991 to 1989 and Ben Ali ran unopposed. Candidates of the renamed Destour Party, the Constitutional Democratic Rally (RCD), won all of the 141 seats in the Chamber of Deputies, although the Islamist party, an-Nahda, won an average of 18% of the vote where its members contested as independents.

The constitution does not permit political parties based on religion, race, regional, or linguistic affiliation, and thus Islamist parties in Tunisia face an uphill battle in gaining official recognition.

After an attack on RCD headquarters in 1990, the government moved decisively against its Islamist opposition. Thousands were arrested and in 1992 military trials, 265 were convicted.

In the March 1994 presidential election, two men not Islamist-affiliated, after announcing their candidacy for the presidency, were arrested and Ben Ali again was unopposed and was reelected with 99.9% of the vote. In the electoral system established for the 1994 Chamber of Deputies elections, the number of seats had been increased from 144 to 163. That year, a new proportional system was established where 144 of the seats were to be contested and were won by the majority party and the remaining 19 were to be distributed to the remaining contesting parties according to their vote draw at the national level. In the parliamentary elections the president's RCD took all 144 seats with the remaining six parties dividing up the 19 set-aside seats. In the 1995 municipal elections, out of 4,090 seats contested in the 257 constituencies, independent candidates and members of the 5 recognized political parties won only 6 of the seats.

In July 1998 Ben Ali announced his plans to contest the presidential elections scheduled for October 1999. Two other candidates, Mohamed Belhaj Amor of the PUP and Abderrahmane Tlili of the UDU also announced their candidacy. The parliament had again been enlarged to 182 members, with 34 seats guaranteed to the opposition. In the 1999 elections Ben Ali received 99.4% of the votes, with Amor receiving 0.3% and Tlili 0.2%. The RCD was awarded with 148 seats and the 5 other official parties splitting the remaining 34 seats.

In the 1990s Tunisia continued to follow a moderate, nonaligned course in foreign relations, complicated by sporadic difficulties with its immediate neighbors. Relations with Libya remained tense after ties were resumed in 1987. However, Ben Ali pursued normalized relations, which dramatically improved over the next few years. Thousands of Tunisians found work in Libya as the border was reopened. In 1992 the UN Security Council imposed sanctions against Libya due to its decision not to hand over for trial suspects in the Pan Am bombing affair. Tunisia did not wholeheartedly support all of the UN Security Council sanctions due to the real economic ties that the two countries have. Due to these ties Libya's difficulties impacted on the ability of Tunisia and the Union of the Arab Maghreb (UAM) to establish closer relations with the European Union. From 1995 forward, Tunisia lobbied at the international level for the cessation of the sanctions due to the suffering that was caused to the Libyan people as well as to the regional tensions that the sanctions were creating. By 1997 Tunisia had quietly resumed joint economic projects and bilateral visitation with Libya. Following Libya's 1998/99 decision to hand over the Pan Am bombing suspects for trial in the Netherlands for the 1988 Pam Am explosion over Lockerbie, Scotland, Tunisia moved to normalize relations with Libya, including resumption of TunisAir flights to Tripoli in June 2000.

Ben Ali also appeared committed to the promotion of the UAM, an organization that became formalized in 1989 with Mauritania, Morocco, Algeria, Tunisia, and Libya. Ben Ali became president of the organization for 1993, though at this point the active work toward unification of the five countries was put on hold due in large part to the political and economic difficulties that Algeria and Libya faced internally and internationally. In 1999 the leaders of Mo-

rocco and Tunisia again called for a resuscitation of the organization and pledged to work toward that end in the following year.

Tunisia's relations with Algeria in the 1990s were controlled by the Islamist issue. The leadership of Tunisia's not-officially-recognized ah-Nahda party continued to be closely watched by both countries. With the decision of the Algerian military to annul their January 1992 elections in order to prevent the Islamists from gaining control of the government, relations improved between the two countries. Algeria signed a border agreement in 1993 with Tunisia, ratified during a state visit of the Algerian leader. Reciprocal visits between the leadership of the two countries reinforced their commitment to controlling their joint border and fighting "extremism."

In 1988 'Abu Jihad, the military commander of the PLO, was assassinated near Tunis by Israeli commandos, provoking a Tunisian protest to the United Nations Security Council and a following resolution of condemnation of the Israeli aggression by the Council. However, relations with Israel then improved, and in 1993, Tunisia welcomed an official Israeli delegation as part of the peace process. Joint naval exercises between the two countries took place in March 1994. The PLO offices in Tunis were closed in 1994 as the new Palestinian Authority (PA) took up residence in Gaza. In 1996, following PA elections, Tunisia moved to establish low-level diplomatic relations with Israel as it also announced its decision to recognize PA passports. However, with the slowing of the peace process and the election of the Netanyahu government in Israel, improving relations between Israel and Tunisia cooled and remained on hold.

Ben Ali also moved to normalize relations with Egypt and visited Cairo in 1990 to that end, the first such trip by a Tunisian president since 1965. In 1997 several agreements regarding economic and cultural cooperation were signed between the two countries.

Although the United States has provided economic and military aid, Tunisia opposed American support for Kuwait following Iraq's invasion in 1990. The support of Iraq in this crisis caused a rift in relations with Kuwait that were finally healed, through Ben Ali's efforts, with the visit of Kuwait's crown prince to Tunis in 1996 and a loan from the Kuwait-based Arab Fund for Economic and Social Development being granted to Tunisia. At the same time, Tunisia continued good relations with Iraq and continued to call for a cessation of UN sanctions against Baghdād.

The consistent stance of Ben Ali's government toward Islamist parties has brought him friends in the West, though his own poor human rights record has provoked consternation from Western governments and vocal criticism from Western media and human rights organizations. Complaints against his regime have included torture under interrogation, deaths in custody, secret or unfair trials and long prison sentences for opposition leaders, inhumane prison conditions, and restrictions on free speech and the press, including controls on the use of satellite dishes. Ironically, the UN Committee against Torture (along with numerous other human rights groups and including the Arab Commission of Human Rights) denounced the police and security forces in Tunisia, while Tunisia was unanimously elected to the UN Human Rights Commission in 1997. This caused international controversy, and by 2006, a Human Rights Council replaced the UN Human Rights Commission. The Human Rights Council was meant to be a standing body that would meet year-round to promote and

protect human rights with a membership that excluded the worst human rights violators.

In July 1995, Tunisia signed an association agreement with the European Union that in 2007 would make the country part of a free-trade area around the Mediterranean known as the European Economic Area, the first southern Mediterranean country to be brought into the planned association. The United States has continued to offer praise to Tunisia and encouragement of US investment, but has held off on requested military aid. Relations with Italy, Tunisia's second-largest trading partner after France, have been complicated by the issues of illegal immigration from Tunisia and of fishing rights.

On 6 April 2000, Bourguiba died at age 96. A seven-day period of mourning was declared, and thousands of mourners lined his funeral procession route.

Following the 11 September 2001 terrorist attacks on the United States, the United States called upon all states to implement counterterrorism measures. On 11 April 2002, a truck exploded at a synagogue on the Tunisian resort island of Djerba, killing 21 people, including 14 German tourists. German intelligence officials reported the bombing was a terrorist attack, and cited links to the al-Qaeda organization. In November, Ben Ali called for an international conference on terrorism to establish an international code of ethics to which all parties would be committed. In December, the United States praised Tunisia for its efforts in combating terrorism, and for its "record of moderation and of tolerance in the region."

In a referendum held on 26 May 2002, voters overwhelmingly approved a series of constitutional amendments that would make a marked change in the country's political structure. They included: additional guarantees regarding the pretrial and preventive custody of defendants; the creation of a second legislative body; the elimination of presidential term limits, along with the setting of a maximum age ceiling of 75 years for a presidential candidate; and the consecration of the importance of human rights, solidarity, mutual help, and tolerance as values enshrined in the constitution.

In November 2002, Ben Ali announced a series of electoral reform measures. In addition to the creation of a second legislative body (Chamber of Advisors approved by the May referendum) these included provisions to further guarantee the fairness of voter registration and election processes, and provisions to reduce the minimum requirement for campaign financing and reimbursement by the state. He also called on radio and television operators to provide wider coverage of opposition parties and nongovernmental organizations, and introduced a bill that would guarantee citizens' privacy and protection of personal data.

Presidential and legislative elections were held on 24 October 2004. Ben Ali was reelected for a fourth term with 94.5% of the vote. His contenders included Mohamed Bouchiha (PUP), Mohamed Ali Halouani (Ettajdid), and Mounir Beji (PSDL). The main opposition group, the Democratic Progressive Party (PDP), pulled out of the election two days before the vote, saying its participation would only legitimize a masquerade of democracy. The legislative election for the Chamber of Deputies was dominated by the RCD, as was the election for the new Chamber of Advisors held on 3 July 2005. The next presidential and Chamber of Depution

ties elections were to be held in October 2009. The next Chamber of Advisors election was to be held July 2011.

¹³GOVERNMENT

According to the constitution of 1959, Tunisia is an Islamic republic, although since independence it has been a thoroughly secular state. The president, who is chief of state, must be a Muslim and a Tunisian citizen, born of a Tunisian father and grandfather, and at least 40 years old. He serves a five-year term. The president enjoys extensive powers, initiating and directing state policy and appointing judges, provincial governors, the mayor of Tunis, and other high officials, The cabinet, headed by a prime minister, varies in size and is under presidential domination.

The unicameral National Assembly or Chamber of Deputies (Majlis al-Ummah) was expanded in 1993 to 163 members and again in 1997 to 182 members, elected by general, free, direct, and secret ballot. Since 1994 the opposition has been guaranteed a number of seats in the assembly, with the changes introduced in 1997 guaranteeing them 20% of the assembly seats. All citizens 20 years of age or older may vote; candidates must be at least 25 years old and born of a Tunisian father or Tunisian mother. The assembly sits twice a year for five years, but may be extended in the event that a national emergency prevents new elections. Presidential ratification is required before a bill passed by the legislature can become law, but the assembly may override the president's veto by a two-thirds majority. The president may enact decrees in an emergency or when the assembly is in recess.

A series of constitutional amendments were overwhelmingly approved by voters in a 26 May 2002 referendum. Civil liberties were expanded, and human rights were guaranteed. Provisions for a second legislative body, a Chamber of Advisors, were made. Presidential term limits were abolished, and the age limit for a presidential candidate was raised from 70 to 75, thereby making Ben Ali, then age 65, eligible for reelection in 2004 and 2009.

¹⁴POLITICAL PARTIES

The Constitutional Democratic Rally (RCD) dominates the country's political life. Its leader from its founding as the Neo-Destour Party in 1934 to 1987 was Habib Bourguiba. In the first national elections in 1956, all 98 seats in the National Assembly were won by the National Union, a united front of the Neo-Destour Party with the UGTT, the National Union of Tunisian Farmers, and the Tunisian Union of Craftsmen and Merchants. In the November 1959 elections for the National Assembly, the Communist Party (Parti Communiste Tunisien) presented a list of 13 candidates in Tunis and Gafsa; elsewhere, the Neo-Destour Party was unopposed, and the ruling party won all 90 seats at stake. From 1959 to 1994, the RCD (acting in 1981 as part of a National Front with the UGTT) held a monopoly of Assembly seats.

Banned in 1963, the Communist Party was the first opposition group to be fully legalized under the political liberalization of 1981. Two other parties, the Movement of Social Democrats (Mouvement des Démocrates Socialistes—MDS) and the Party of Popular Unity (Parti de l'Unité Populaire—PUP), failed to retain their provisional authorization when each fell short of receiving a 5% share of the total vote in the November 1981 election but nevertheless were formally legalized in 1983. The principal Islamist

party, an-Nahda, has been outlawed. In 1992, it was hit hard by the jailing of many of its senior leaders.

Due to a change in the 1994 electoral code to guarantee the opposition would win seats, opposition parties such as the Movement of Social Democrats (MDS) entered the Chamber of Deputies. As of 2006, there were seven officially recognized opposition parties: MDS, PUP, the Union of Democratic Unionists (UDU), Ettajdid (also called the Renewal Movement), the Social Democratic Liberal Party (PSDL), plus the Democratic Progressive Party (PDP) and the Democratic Forum for Labor and Liberties (FDTL), the only two not represented in the Chamber of Deputies as of the October 2004 elections. The RCD held 152 of the 182 seats as of 2006. The Islamist an-Nahda remained an outlawed party.

¹⁵LOCAL GOVERNMENT

Tunisia is divided into 23 provinces (*wilayets*, or governorates). Each province is headed by a governor appointed by the president through the secretary of interior. The governor is assisted by elected municipal councils and a governmental council, members of which are appointed for a three-year term by the central government on the governor's nomination. Each province is in turn divided into delegations (*mutamadiyat*), the number of which varies with the size and social and economic importance of the province. The number of communes, or municipalities, in 2006 was 257. In local elections boycotted by the opposition in 1990, RCD candidates won control of all but one of the councils. In 1990 proportional representation for municipal elections was introduced, where the winning party would receive 50% of the council seats with the remaining seats to be proportionally divided between the other political parties according to their electoral draw.

Municipal elections were held in May 2005. Local council members serve five-year terms.

¹⁶JUDICIAL SYSTEM

The constitution provides for an independent judiciary. The judiciary is susceptible to being influenced by the executive branch in practice. Magistrates are appointed by the president upon recommendation of the Supreme Council of the Magistracy; its members are drawn from the Department of Justice and the courts of appeal and cassation. In 2006, there were 51 cantonal courts, 23 courts of first instance, and 3 courts of appeal, located in Tunis, Sousse, and Sfax. A Court of Cassation in Tunis has three civil sections and one criminal section; it acts as the ultimate court of appeal. In addition, a High Court is constituted for the sole purpose of prosecuting a member of the government accused of high treason. The Council of State is an administrative tribunal empowered to resolve conflicts between citizens and the state and public authorities; as an accounting department, it is empowered to audit and examine government records.

Civil and criminal law generally follows French-influenced practices that evolved during the period of the protectorate. Since 1956 there has been a steady reform of existing Islamic legislation, including the abolition of polygamy. Shariah courts were abolished in 1956.

A military tribunal consisting of a presiding civilian judge from the Court of Cassation and four military judges hears cases involving military personnel as well as cases concerning civilians when national security is deemed to be at stake. Decisions of the military tribunal may be appealed to the Court of Cassation.

¹⁷ARMED FORCES

As of 2005, Tunisia had an Army of 27,000 active personnel equipped with 84 main battle tanks, 48 light tanks, 60 reconnaissance vehicles, 268 armored personnel carriers, and 276 artillery pieces. The Navy numbered 4,500 personnel. Major naval units totaled over nineteen patrol boats and two logistics/support vessels. The Air Force had 3,500 personnel, with 27 combat capable aircraft that included 12 fighters and 3 fighter ground attack aircraft, in addition to 11 search and rescue, 11 support, and 37 utility helicopters. Paramilitary forces consisted of a 12,000-member National Guard. Tunisia participated in peacekeeping efforts in the DROC, Burundi, Côte d'Ivoire and Ethiopia/Eritrea. The defense budget in 2005 totaled \$436 million.

¹⁸INTERNATIONAL COOPERATION

Admitted to the United Nations on 12 November 1956, Tunisia belongs to ECA and several nonregional specialized agencies, such as the World Bank, the FAO, UNESCO, UNHCR, UNIDO, IAEA, and the WHO. The nation also participates in the African Development Bank, the Arab Bank for Economic Development in Africa, the Arab Fund for Economic and Social Development, the Islamic Development Bank, the Arab League, OAPEC, the Organization of the Islamic Conference (OIC), the New Partnership for Africa's Development (NEPAD), the Community of Sahel and Saharan States (CENSAD), G-77, the Arab Maghreb Union, and African Union. The nation has observer status in the OAS and Black Sea Economic Cooperation Zone. Tunisia was the site of the Palestine Liberation Organization (PLO) headquarters from 1982–93. Tunisia is part of the Nonaligned Movement.

In environmental cooperation, Tunisia is part of the Basel Convention, the Convention on Biological Diversity, Ramsar, CITES, the London Convention, the Kyoto Protocol, the Montréal Protocol, MARPOL, the Nuclear Test Ban Treaty, and the UN Conventions on the Law of the Sea, Climate Change, and Desertification.

¹⁹ECONOMY

Agriculture is still the mainstay of the Tunisian economy, although minerals (especially crude oil and phosphates), textiles, and tourism are the leading sources of foreign exchange. Industrial development has increased rapidly since the 1960s. Tunisians live a middle class lifestyle with almost 80% of household owning their own home. The GDP grew by 4.7% annually during 1961-70, by 7.3% during 1970-81, by only 2.9% during 1982-87, and by 4.6% during 1988-98. It stood at 4.8% in 2001. GDP growth slowed to a 15-year low of 1.9% in 2002 due to agricultural drought and sluggish tourism. Better rains between 2003-05 helped push GDP growth to around 5%. An association agreement with the European Union signed in 1998 was forecast to have negative short-term effects to the economy (due to the required drop of trade barriers), but positive long-term effects. Roughly 80% of foreign trade is carried out with Europe, and a free trade zone between Tunisia and the EU is to come into effect in 2010 as a result of the association agreement.

After a period of socialist economic policies Tunisia began a structural reform program with the IMF designed to encourage a

market-based economy. Privatization of state-owned enterprises began in 1987 with 67 of the government's 189 companies privatized through 1995. The privatization program, however, focused on smaller companies so as not to disrupt employment. Privatization of the energy, construction materials, and transport sectors, all of which contain unprofitable and overstaffed entities, has yet to occur. The reforms also decontrolled domestic prices and liberalized foreign trade. The private sector accounted for about 60% of output in 1999.

Tourism, increasing as a growth sector, experienced a decline in 2001 following the 11 September 2001 terrorist attacks on the United States: there were 13% fewer tourists arriving in Tunisia in the first half of 2002 than during the same period in 2001. However, the government doubled its expenditures on tourism promotion in 2002. A drought in 2001-02 caused a decrease in cereal production, as well as in the production of olive oil, but rains returned over the 2003-05 period. By 2006, industrial production, total exports, and the number of tourists had all increased. Overall total visitors to the country were approximately 5.1 million in 2003; goals were 2004, 5.5 million; 2005, 6 million, and 2006, 6.5 million. Half the number of visitors come from Maghreb countries such as Libya and Algeria. There was a marked increase in total visitors from European countries as France and Germany, despite a terrorist attack in early 2002 in which 21 people, mostly German tourists, were killed. The number of visitors from Eastern Europe also increased in the mid-2000s. Tourism contributes approximately 7% of GDP.

Unemployment remained high in 2005 (at an estimated 13.5%, but likely higher). In 2002, the banking and insurance sectors began to be privatized. Foreign trade, in terms both of imports and exports, increased markedly in 2001–02. The increases in exports during those years were due to the textile and clothing sector, leather and footwear sector, mechanical and electrical industries, and the agro-food, phosphates, and energy sectors.

Tunisia began to open its telecommunications sector to foreign business in 2002. Thirty-five companies were due to be privatized in 2003–04, including the national petroleum distribution company (SNDP), the state automobile manufacturer (STIA), and the joint Tunisian/Algerian white cement company (SOTACIB). Twelve hotels were also up for sale, and the sale of the government's share in the partially state-owned Banque du Sud was nearing completion.

In 2001, Egypt, Jordan, Morocco, and Tunisia agreed to set up a free trade zone ahead of the 2010 target for trade barriers to end in the Euro-Mediterranean area. The Great Arab Free Trade Zone was eventually expected to encompass 10 Arab nations.

²⁰INCOME

The US Central Intelligence Agency (CIA) reports that in 2005 Tunisia's gross domestic product (GDP) was estimated at \$76.9 billion. The CIA defines GDP as the value of all final goods and services produced within a nation in a given year and computed on the basis of purchasing power parity (PPP) rather than value as measured on the basis of the rate of exchange based on current dollars. The per capita GDP was estimated at \$7,600. The annual growth rate of GDP was estimated at 4.9%. The average inflation

rate in 2005 was 2%. It was estimated that agriculture accounted for 13.8% of GDP, industry 30.7%, and services 55.6%.

According to the World Bank, in 2003 remittances from citizens working abroad totaled \$1.250 billion or about \$126 per capita and accounted for approximately 5.0% of GDP. Foreign aid receipts amounted to \$306 million or about \$31 per capita and accounted for approximately 1.3% of the gross national income (GNI).

The World Bank reports that in 2003 household consumption in Tunisia totaled \$15.62 billion or about \$1,578 per capita based on a GDP of \$25.0 billion, measured in current dollars rather than PPP. Household consumption includes expenditures of individuals, households, and nongovernmental organizations on goods and services, excluding purchases of dwellings. It was estimated that for the period 1990 to 2003 household consumption grew at an average annual rate of 4.5%. In 2001 it was estimated that approximately 28% of household consumption was spent on food, 8% on fuel, 3% on health care, and 12% on education. It was estimated that in 2001 about 7.6% of the population had incomes below the poverty line.

²¹LABOR

Tunisia's labor force was estimated at 3.41 million in 2005. In 1995 (the latest year for which data was available), estimated employment by sector was as follows: services 55%, industry 23%, and agriculture 22%. Since 1958, regional workshops to combat underemployment have provided jobs in land development, reforestation, terracing, and drainage. Full employment has been a goal of successive development plans; however, rates of unemployment and underemployment have remained high. The estimated unemployment rate in 2005 was 13.5%.

The only trade federation is the General Union of Tunisian Workers (Union Générale des Travailleurs Tunisiens—UGTT). In 2002, about 15% of the workforce belonged to the UGTT. Unions have the right to strike after a mandatory notice period of ten days. Regional labor councils seek to foster cooperation between management and labor. Collective bargaining contracts cover 80% of the private workforce.

The labor code sets the regular workweek at 48 hours with one 24-hour rest period for most sectors. If the workday exceeds 10 hours, overtime rates must be paid. All workers are entitled to annual paid leave of up to 18 working days. All nonagricultural employers with over 40 workers are required to have a medical facility available. In 2002, the minimum wage was \$138 per month in industry and \$4.27 per day in agriculture.

The minimum age for agricultural work is 13 years and the minimum age for manufacturing is 16. Children must attend school until 16 and have restricted working hours until the age of 18. The laws are somewhat effectively enforced but children can still be seen performing agricultural work in rural areas and working as vendors in urban areas.

²²AGRICULTURE

In 2003, about 25% of the labor force engaged in agriculture, which accounted for about 14% of GDP. Fertile land is generally limited to the north, where cereals, olives, fruits, grapes, and vegetables are produced. In the southern desert and plateau, desert farming is precarious, but barley is produced in quantity. About 4,900,000 hectares (12,108,000 acres) are arable. Cereals account

for 1,347,000 hectares (3,328,000 acres), while tree crops utilized 2,000,000 hectares (4,492,000 acres).

Harvests have traditionally yielded sizable surpluses for export, chiefly to France. Tunisia's early growing season allows the nation to profit from exporting fresh produce to Europe before European crops ripen. Crops fluctuate greatly in size, however, depending upon the weather. In very poor years, wheat and barley must be imported to satisfy local food requirements.

Chief grain crops in 2004 were wheat, 1,722,000 tons, and barley, 395,000 tons. Olive trees number some 55 million; output of olives in 2004 comprised 650,000 tons, with 130,000 tons of olive oil produced in 2004/05. Other important commodities (with 2004 production estimates, in thousands of tons) were tomatoes, 970; oranges, 106; potatoes, 375; peppers, 255; dates, 122; and grapes, 122.

The government has undertaken irrigation and soil conservation projects to improve agricultural production and raise the living standard of rural areas. The 1962-71 plan aimed at constructing 40 dams, mostly in the Medjerda River system, plus opening over 1,000 new wells, particularly in the southern regions. In the period 1962-64, the government initiated a program to help the new cooperative farm system, with a total investment of d150.5 million; remaining European-owned farms were nationalized as part of the program. In 1969, however, the development of cooperatives was halted, and appropriated land was redistributed to individual Tunisian owners. Irrigation and flood-control projects, many undertaken with foreign aid, were under way in Bizerte, the Medjerda River basin, and other locales in the early 1980s. To increase and direct the flow of capital to this sector, the government has established the Agricultural Investment Promotion Agency and the National Agricultural Development Bank.

²³ANIMAL HUSBANDRY

Although animal breeding is a major occupation in the central plateau and southern region, the largest herds are in the well-watered north. In 2005 there were an estimated 6,700,000 sheep, 1,400,000 goats, 750,000 head of cattle, 231,000 camels, 230,000 asses, 81,000 mules, 57,000 horses, 6,000 pigs, and 64 million chickens. Meat production in 2005 consisted of 120,600 tons of poultry, 55,000 tons of beef, 55,000 tons of mutton, and 9,500 tons of goat meat. Milk production in 2005 was 60,500 tons; cheese, 3,800 tons.

Since 1970, a great effort has been undertaken to develop the livestock sector to meet increased demands created by Tunisia's improved standard of living and expanding tourism. Poultry farming is being encouraged to provide farmers with an additional resource and to increase protein in the local diet.

²⁴FISHING

Commercial fishing takes place along the Mediterranean coast and in the Lake of Tunis and Lake Achkel. Small quantities of tuna, sardines, shrimp, and lobsters are exported. Except for some trawler and sponge fishing, most activity is on a limited scale; the 2003 catch was 92,507 tons. In 2003, fish and fishery products ex-

ports exceeded \$105 million. The National Fisheries Office owns part of the trawler fleet.

²⁵FORESTRY

Forested lands cover about 510,000 hectares (1,260,000 acres), a large proportion of which was state owned. The oak and pine forests of the northern highlands provide cork for export (some 9,000 tons produced annually) and firewood for local use. Estimated forestry output in 2004 included wood for fuel, 2,137,000 cu m (75.4 million cu ft); wood-based panels, 104,000 cu m (3.67 million cu ft); paper and paperboard, 94,000 tons; and sawn wood, 20,400 cu m (720,419 cu ft).

²⁶MINING

In 2004, Tunisia's mineral production included barite, clay, gypsum, iron ore, lead, phosphate rock, silver, zinc and salt. Washed phosphate rock production in 2004 totaled 7,954 metric tons (gross weight). (12.9 million tons in 2000; 90% from open-pit mining) was entirely controlled by the government-owned Compagnie des Phophates de Gafsa (CPG), founded in 1896. CPG was the largest company in Tunisia, both in terms of employees and capital investment, directly employing 9,000 people and indirectly employing over 200,000. The Kef Eschfair Mine accounted for 29.5% of total ore volume; the Kef Eddour Mine, 19.6%; and the Jallabia Mine, 18.2%. The underground M'rata Mine was closed in 2000. Known reserves of crude phosphate, in the south, amounted to 100 million tons (5% of world reserves). High-grade iron ore was found in the north, while lead and zinc, mined intermittently since Roman times, were widely dispersed. International interest in developing Tunisia's lead-zinc deposits continued to grow. High-quality marine salt was exploited along the coast. Uranium was discovered in 1965. In 2004, preliminary mineral production included: washed phosphate rock, 7,954,000 metric tons (gross weight); iron ore (metal content), 128,000 metric tons, up from 97,000 metric tons in 2003; zinc concentrate (gross weight), 52,747 metric tons; mined lead, 5,500 metric tons (estimated); cement (hydraulic and white), 7.124 million metric tons; marine salt, 608,000 metric tons; and gypsum, 130,000 metric tons (estimated). Barite, clays, fertilizers (triple-superphosphate, phosphoric acid, diammonium-phosphate, and ammonium nitrate), gravel, lime, sand, and stone were also produced. No fluorspar was mined during 2000-04.

²⁷ENERGY AND POWER

Tunisia has only modest reserves of oil, no known reserves of coal, but fairly robust reserves of natural gas.

As of 1 January 2005, Tunisia's reserves of crude oil totaled 308 million barrels. Petroleum output in 2004 was estimated at 79,800 barrels per day, of which almost all of it was crude oil. In 2000 Tunisia became a net importer of oil. In 2002, production of refined oil products averaged 37,360 barrels per day, while demand for refined oil products that year averaged 87,860 barrels per day. Imports of all petroleum products in 2002 averaged 86,630 barrels per day, with crude oil imports accounting for 23,280 barrels per day. Exports of crude oil in 2002 averaged 60,820 barrels per day. Nearly 75% of Tunisia's oil production comes from the El Borma (the country's largest) and the Ashtart fields. Tunisia has a single

oil refinery at Bizerte, which as of 1 January 2005, had a crude oil refining capacity of 34,000 barrels per day.

Tunisia's proven reserves of natural gas as of 1 January 2005, totaled 2,750 billion cu ft, of which around two-thirds of it is located offshore. In 2003, natural gas production totaled 100 billion cu ft, up from 88 billion cu ft in 2002 and 79 billion cu ft in 2001. Tunisia's consumption of natural gas is also increasing. According to Tunisia's state-owned electric and gas company, Societé Tunisienne de l'Electrcité et du Gaz (STEG), natural gas accounted for 44% of all energy consumed in 2005, up from 14% in 2003. The Miskar gas field, located about 130 km (80 mi) into the Gulf of Gabes, produces the majority of the country's natural gas.

In 2002, Tunisia's electric power generating capacity was 2.894 million kW, of which 2.894 million kW of capacity was dedicated to conventional thermal fuel plants. Hydroelectric capacity that year came to 0.054 million kW, followed by geothermal/other sources at 0.020 million kW. Electric power output that same year totaled 11.140 billion kWh, of which 11.044 billion was produced by fossil fuel burning facilities. Hydropower produced 0.066 billion kWh, followed by geothermal/other at 0.030 billion kWh. Demand for electric power in 2002 totaled 10.301 billion kWh. In 1999 more than 94% of Tunisian households had access to electrical power.

²⁸INDUSTRY

Tunisia has a relatively diversified economy, with agricultural, mining, energy, and manufacturing production. Manufacturing industries, particularly those producing for export, have fueled Tunisia's growth for many years. They contribute one-fifth of total GDP, three-quarters of export earnings, and employ more than one-fifth of the labor force. The manufacturing industry is dominated by textile and leathers operations, followed by the electrical and mechanical industries, chemical exports (mainly phosphate by-products), and agribusiness. Agribusiness includes flour milling; fish, fruit, and vegetable canning; olive oil processing; and sugar refining. As one of the world's largest sources of phosphates, the country's mineral-processing industries are dominated by the manufacture of phosphate fertilizers. Handicrafts industries produce clothing, rugs, pottery, and copper and leather goods for both local and export markets.

The skills of the Tunisian work force and their relatively low wages have led an increasing number of European clothing firms to subcontract their work to Tunisian factories, thereby causing a sharp increase in Tunisia's exports of clothing. Textiles are the primary source of foreign currency revenue, with more than 90% of production being exported. The electrical power industry in Tunisia increased dramatically in the early 2000s, with the state supporting major renovations in existing plants, and the construction of new power plants. Tunisia has approximately 60 automotive assembly plants.

An oil refinery at Bizerte has a production capacity of 34,000 barrels per day. In December 2005, the Ministry of Industry and Energy opened bidding to build a new \$150 million refinery at La Skhirra; the Ministry planned to finalize the contract by 2007.

In 2005, the industrial production growth rate was estimated at 3.8%.

²⁹SCIENCE AND TECHNOLOGY

The Pasteur Institute, founded in 1893, conducts medical research in Tunis. That city is also home to institutes for the study of veterinary science (1897) and geology (1962). There are research centers for agronomy (founded in 1914) and forestry (1967) in Ariana. Science and engineering students account for about one-third of college and university enrollments. The University of Sciences, Technologies, and Medicine of Tunis (Tunis II, founded 1988) maintains a comprehensive science program, including faculties of medicine and mathematics, physics, and natural sciences and schools of veterinary medicine, health sciences and technology, engineering, computer science, and agriculture. The University of Sfax (founded in 1988) has faculties of medicine and science.

In 2002, Tunisia had 1,013 scientists and engineers, and 34 technicians engaged in research and development per million people. In that same year, Tunisia's expenditures on research and development totaled \$416.080 million, or 0.63% of GDP. Of that amount, 51.1% came from government sources, followed by higher education at 35.1%. Business provided 8% and 5.9% came from foreign sources. High technology exports in 2002 totaled \$177 million, or 4% of the country's manufactured exports.

³⁰DOMESTIC TRADE

Rades/Tunis is the principal commercial, industrial, and distribution center; most of the import and export houses, banks, and mining firms have their central offices in the city. Other commercial and distribution centers are Sfax, noted for olive oil and phosphate shipments, and Bizerte, known for grain and olive oil. Fairs are held at various times of the year in Sfax, Sousse, Tunis, and other towns. Most businesses are family-owned and operated. The government has posed some resistance to the establishment of foreign firms, particularly foreign franchises. An extensive system of price controls was for the most part eliminated in 1998, but the government still exerts pressure on private firms to show restraint in price increases. The chief advertising media are daily newspapers, outdoor displays, and motion picture theaters. The first private radio station started broadcasting in November 2003, and a private satellite television channel started broadcasting in February 2005. Other private television and radio stations are expected in the future. Arabic is the language of sales promotion, French the language of commercial correspondence.

Normal business hours in winter are from 8:30 AM to 1 PM and 3 to 5:45 PM, Monday–Friday. Summer business hours are from 8:30 AM to 1 PM Monday through Saturday.

³¹FOREIGN TRADE

Tunisia's foreign trade is based upon the export of mineral and agricultural products, textiles, and chemicals in exchange for consumer goods, raw and processed materials, and agricultural and industrial equipment. Apparel, textiles, and leather are now the major exports. By 2000 their share of exports amounted to nearly half of total export value. The petroleum industry's share in Tunisian foreign trade dropped from a peak of 44% of the total in 1984 to only 12% in 2000.

Garments make up a large portion of Tunisia's export commodities. Other exports include crude petroleum, chemicals, manufactured fertilizers, and vegetable oils. In 2000 Tunisia's im-

Principal Trading Partners – Tunisia (2003)

(In millions of US dollars)

Country	Exports	Imports	Balance
World	7,354.4	10,146.7	-2,792.3
France-Monaco	2,462.1	2,768.2	-306.1
Italy-San Marino-Holy See	1,538.3	1,895.5	-357.2
Germany	739.9	913.0	-173.1
Libya	352.2	130.8	221.4
Belgium	315.0	321.6	-6.6
Spain	276.7	581.9	-305.2
Areas nes	274.2	107.2	167.0
United Kingdom	261.8	244.1	17.7
Netherlands	185.6	221.7	-36.1
Algeria	103.5	58.3	45.2

(...) data not available or not significant.

SOURCE: 2003 International Trade Statistics Yearbook, New York: United Nations, 2004.

ports were distributed among the following categories: consumer goods. 12.0%; food, 5.9%; fuels, 10.6%; industrial supplies, 39.4%; machinery, 20.8%; and transportation, 11.4%.

The EU is the focus of Tunisia's foreign trade, accounting for an estimated 80% of exports and 71% of imports in 2000. France is by far Tunisia's largest trading partner, being the market for 33.1% of Tunisia's exports in 2004 and the source of 25.2% of its imports. The next three largest trading partners in 2004 were Italy, Germany, and Spain. Tunisia's main non-EU trading partner is Libya.

Overall, Tunisia's export revenue grew 12% year-on-year in 2005, led by olive oil exports. Tunisia in 2005 was the world's leading exporter of olive oil in bulk, alongside Turkey. Most of the exports go to Italy and Spain, where the oil is blended with local product for the internal market, freeing up local oils for export.

³²BALANCE OF PAYMENTS

Since 1960, Tunisia has experienced perennial trade deficits. These have been partly covered by tourist income, by remittances from Tunisian workers abroad, and by foreign investment and assistance. The 8th Development Plan (1992-96) aimed at improving the balance of payments deficit from 4.2% of GDP in 1991 to 2% by 1996 by encouraging free trade, foreign direct investments, and elimination of exchange restrictions. The budget deficit declined from 4.0% of GDP in 1997, to 1.7% of GDP in 1998, due to the privatization of two cement plants. The country's trade deficit rose substantially in 2000, by nearly 20%. Imports rose 16.5%, and exports climbed 14.9%. Food exports decreased, driven by weak olive oil sales. Although textile exports still remain the country's leading source of hard currency, ready-to-wear apparel sales have fallen off in recent years. Nevertheless, high petroleum product prices made up the difference for the decline in lower-performing export sectors in the early 2000s.

In 2005, exports were estimated at \$10.3 billion, and imports were valued at \$12.86 billion. The current-account balance stood at -\$492 million.

33BANKING AND SECURITIES

The Central Bank of Tunisia (Banque Centrale de Tunisie-BCT), established in September 1958, is the sole bank of issue. The Tuni-

sian Banking Co. (Société Tunisienne de Banque-STB) was established in 1957; it is the leading commercial and investment bank; the state holds 52% of the STB's capital.

The banking system is a mixture of state-owned and private institutions which offer a variety of financial instruments and services. There are 13 commercial banks; eight development banks; eight leasing companies; eight offshore banks; a savings bank; five portfolio management institutions; two merchant banks. Commercial banks include Citibank, Amen Bank, Banque International Arabe de Tunisie (BIAT), Banque Nationale Agricole (BNA); and one merchant bank is International Maghreb.

Of the 12 commercial banks, one is fully state-owned and four others are part-owned by the state. These five banks control 70% of total bank assets. Total estimated assets of these banks amounted to \$8.9 billion in 1997. In 1999, the World Bank approved a \$159 million loan to support banking reform efforts in Tunisia. The weak banking system is under government duress and has a low average credit line. Commitments under the WTO and EU free trade agreement will begin to liberalize the banking sector.

The International Monetary Fund reports that in 2001, currency and demand deposits—an aggregate commonly known as M1—were equal to \$4.8 billion. In that same year, M2—an aggregate equal to M1 plus savings deposits, small time deposits, and money market mutual funds—was \$11.3 billion. The money market rate, the rate at which financial institutions lend to one another in the short term, was 6.04%.

A stock exchange began operations in Tunis in May 1970. While its activities have been expanding steadily, they remain limited to transactions in securities issued by the state and the stocks of a few private or government-owned firms, including 46 companies, 13 of them banks. Between 2000 and 2001, the Tunisian stock exchange reported a 30% loss. As of 2004, a total of 44 companies ware listed on the Tunis Stock Exchange, which had a market capitalization of \$2.641 billion. In 2004, BVM General index rose 3.7%

(In millions of US dollars)				
Current Account		-730.0		
Balance on goods	-2,269.0			
Imports	-10,297.0			
Exports	8,027.0			
Balance on services	1,325.0			
Balance on income	-1,632.0			
Current transfers	1,307.0			
Capital Account		59.0		
Financial Account		1,110.0		
Direct investment abroad	-2.0			
Direct investment in Tunisia	541.0			
Portfolio investment assets				
Portfolio investment liabilities	14.0			
Financial derivatives				
Other investment assets	-428.0			
Other investment liabilities	-428.0			
Net Errors and Omissions		-58.0		
Reserves and Related Items		-380.0		
() data not available or not significa	nnt .			

from the previous year to 974.8. The exchange completed a shift to fully electronic trading, but remains under the government eye.

³⁴INSURANCE

Although Tunisians have traditionally resisted taking out insurance, the insurance market has begun to grow rapidly, with turnover growing by 24% in 1994. Vehicle insurance is the biggest category. There are 22 companies in all, 15 of which are Tunisian and seven foreign, including firms from France and Italy. Four of the Tunisian companies are state-owned including the biggest, STAR, founded in 1958. The insurance business is shared roughly equally between state-owned and private companies. In 2003, the value of all direct insurance premiums written totaled \$456 million, of which nonlife premiums accounted for \$416 million. Star was Tunisia's top nonlife insurer in 2003, with gross written nonlife premiums of \$137.6 million, while HAYETT was the leading life insurer that year, with gross written life insurance premiums of \$7.1 million.

³⁵PUBLIC FINANCE

Each year, an administrative budget and a development budget are submitted to the National Assembly. Levies on imports provide the major sources of current revenue, but trade agreements with the WTO and the EU will disturb this pattern. Government spending amounted to about half of GDP in 1999, 60% of which was spent on social projects. The Tunisian government's economic reform programs are lauded as some of the best in the world by international financial institutions. Reforms included liberalized prices, reduced tariffs, and lowered debt-to-GDP ratios. Since the privatization program was launched in 1987, about 140 state-owned enterprises had been fully or partially privatized as of 2002.

The US Central Intelligence Agency (CIA) estimated that in 2005 Tunisia's central government took in revenues of approximately \$7.3 billion and had expenditures of \$8.3 billion. Revenues minus expenditures totaled approximately -\$982 million. Public

D 11:			/000 as\
Public	Finance –	lunisia	(20041)

(In millions of dinars, central government figures)

Revenue and Grants	10,296	100.0%
Tax revenue	7,303	70.9%
Social contributions	1,954	19.0%
Grants	86	0.8%
Other revenue	953	9.3%
Expenditures	11,091	100.0%
General public services	1,861	16.8%
Defense	540	4.9%
Public order and safety	855	7.7%
Economic affairs	1,648	14.9%
Environmental protection		
Housing and community amenities	568	5.1%
Health	611	5.5%
Recreational, culture, and religion	356	3.2%
Education	2,230	20.1%
Social protection	2,425	21.9%

(...) data not available or not significant. f = forecasted or projected data.

 ${\bf SOURCE:}\ Government\ Finance\ Statistics\ Yearbook\ 2004,\ Washington,\ DC:\ International\ Monetary\ Fund,\ 2004.$

debt in 2005 amounted to 58.7% of GDP. Total external debt was \$18.91 billion.

The International Monetary Fund (IMF) reported that in 2004, the most recent year for which it had data, central government revenues were D10,296 million and expenditures were D11,091 million. The value of revenues in US dollars was us\$8,267 million and expenditures us\$8,907 million, based on a market exchange rate for 2004 of us\$1 = D1.2455 as reported by the IMF. Government outlays by function were as follows: general public services, 16.8%; defense, 4.9%; public order and safety, 7.7%; economic affairs, 14.9%; housing and community amenities, 5.1%; health, 5.5%; recreation, culture, and religion, 3.2%; education, 20.1%; and social protection, 21.9%.

³⁶TAXATION

The standard corporate tax rate was 35% in 2005. Exporting resident companies are exempt from most taxes. However, all companies are liable to a minimum tax of 0.5% of turnover, with a ceiling of D2,000 (about us\$1,470). There is also a 0.2% turnover tax on industrial and commercial establishments. Capital gains are taxed at 35%. Dividend income is not taxed, but income from royalties is subject to a 15% withholding tax if made to nonresidents.

Personal taxes include a progressive income tax and a benefits tax levied on gross salaries and paid quarterly by the employer to the National Social Security Fund. The inheritance (succession) tax is 6%

The main indirect tax is Tunisia's value-added tax (VAT), with a standard rate of 18%, a reduced rate of 6% and a top rate of 29%. The VAT is assed on all transactions and on imports.

³⁷CUSTOMS AND DUTIES

Tunisia's import duties, as of 2005, range from 10% to more than 200%. Most goods do not need import licenses. Exceptions include textiles and automobiles. There is a 3% customs formality fee based on the total duties paid on the import. Certain luxury goods are assessed a consumption tax as high as 700%. Most goods entering Tunisia are subject to an 18% value-added tax (VAT). However, some goods are subject to VAT rates of 6%, 10%, and 29%. As of 1999, all cotton imports were duty-free. The import of weapons and health care products is strictly controlled, while imports that go against health, morality, or cultural heritage are prohibited.

In 1969, Tunisia was granted associate membership in the European Community. Under the accord, which was renewed in 1976 and 1983, the EC countries removed customs duties and quotas on nearly all of Tunisia's industrial exports. In 1995, Tunisia signed a free trade accord with the renamed European Union that will remove tariff and other trade barriers on most nonagricultural goods, services, and capital by 2008. Tunisia is also a member of the World Trade Organization.

³⁸FOREIGN INVESTMENT

In 1972, an investment law provided special benefits to companies manufacturing commodities for export, a regulation that stimulated some foreign involvement, particularly in the textile industry. Incentives consisted of partial or total tax exemption for periods of 10–20 years, as well as exemption from customs and import duties on raw materials and equipment. A similar law that encouraged investment in industries producing for local markets was en-

acted in 1974 and amended in 1981; the statute required that such firms exhibit partial (in many cases majority) Tunisian ownership. A 1981 law offered incentives for investment in less-developed regions. Kuwait, Saudi Arabia, Qatar, the United Arab Emirates, and Algeria participated with Tunisia in development banks to channel Arab investment funds.

Tunisia's severe balance of payments crisis forced the government to reverse many of its protectionist and socialist policies under structural adjustment programs supervised by the IMF and World Bank. A new investment code was passed in 1989 offering further tax and customs concessions to local as well as foreign investors, particularly in export-oriented enterprises. Tunisian law still prohibits ownership of land by non-Tunisians, although a special 40-year land lease system permits agricultural development by foreign companies. In January 1994 the government adopted an investment incentives law that, in conjunction with added provisions, offers tax reductions on reinvested profits and revenues, and optional depreciation schedules for production equipment. For companies that export at least 80% of their output, the incentives include a 10-year profits tax holiday, with a 50% reduction thereafter; full tax and duty exemptions on materials and services used in production; full tax exemption on reinvested profits and revenue; and duty-free import of capital goods that have no local equivalent. Large investments with high job creation may qualify to use state land virtually rent-free.

Foreign property is still at risk of expropriation by the Tunisian government and in 1995 an American company had property taken without compensation. The government also reserves the right to take property by eminent domain, in which case just compensation is offered. There remain many restrictions on foreign investment as the government pursues a gradualist approach, caught between pressure to liberalize from the IMF and the WTO, and a fear of igniting a popular uprising. Under the terms of its accession to the WTO (29 March 1995), Tunisia was obligated to relax restrictions on foreign participation in its information, telecommunications, and financial services industries by 2003.

The annual inflow of foreign direct investment (FDI) in Tunisia peaked at \$778.8 million in 2000, up from \$368 million in 1999. The annual inflow has fallen since, caught in the global economic slowdown of 2001 and, in particular, the decline in FDI flows worldwide following the 11 September 2001 terrorist attacks in the United States. FDI inflow in Tunisia was \$486 million in 2001 and \$402 million in 2002. Tunisia attracted FDI totaling \$626 million in 2003. Total FDI in Tunisia by 2004 was estimated at \$14.3 billion. FDI in manufacturing industries, the main generator of jobs and exports and the real indicator of the investment climate, totaled \$216 million in 2003 compared with \$180 million in 2002.

As much as 75% of FDI in Tunisia has been in the petroleum sector. Other important sectors are textiles, and mechanical and electrical industries. The telecommunications industry is ready for substantial growth. France is the largest investor, followed by Italy, Germany, Belgium, Switzerland, and the United Kingdom.

As of 2004, 2,600 companies had established operations in Tunisia as a result of FDI. About 85% are totally exporting operations, the vast majority in the textile and footwear industries.

³⁹ECONOMIC DEVELOPMENT

The plan for 1973–76 proposed increasing investments by 75% over the previous ten-year plan. An annual growth rate of 6.6% was targeted for the period. Fully 75% of the plan's investments were to be financed with international aid. Manufacturing industries received the largest single allocation of total investment under the 1977–81 plan. Once again, the burden of financing the program fell on external sources, with Arab funds accounting for 30% of the anticipated foreign capital. Actual growth came close to the target of 7.5% a year in real terms. The development plan for 1982–86 set forth three main goals: employment growth, regional development, and balance of payments equilibrium. Some 33% of the total expenditure was to be invested in labor-intensive industries. Performance fell far short of the goal of 6% a year in real growth.

The inauguration of the 1987–94 development plan followed the foreign exchange crisis of 1986, and the adoption of an International Monetary Fund (IMF) sponsored economic rehabilitation scheme. Services were to receive 39%, agriculture 19%, and manufacturing 16%. This plan was successfully completed, winning the country accolades from investment institutions. The 1994–96 development plan was based on strong expansion in the manufacturing industry (8.7%) and tourism (22%). The plan called for further cuts in consumer subsidies and the privatization of many state assets. The economic development plan of 1997–2001 called for investment in telecommunications infrastructure, continued privatization of industry, and lowering of trade barriers.

The 10th economic development plan of 2002–06 aimed at improving the competitiveness of the economy; increasing the private sector's share in investment; setting up a knowledge economy; and securing sustainable economic and social development and a creation of new jobs while maintaining global balances. Targets set for economic development included: an average economic growth of 5.7% a year; an increase in private sector investment to 60% (the total investment rate would be brought to 26.6% by 2006); and the consolidation of the national savings rate to reach 26% of GNP by 2006, allowing for the financing of 91% of projected investment.

As of 2006, the tourism industry was growing. A surge in demand for new housing and luxury units and a series of plans to expand transportation infrastructure and develop Tunis's growth corridors combined to improve conditions for both the construction industry and foreign investors. Challenges for the economy remaining are high unemployment, the existence of the "gray" economy, the continued dominance of the public sector, and masses of bureaucratic red tape that increase the cost of doing business in the country.

⁴⁰SOCIAL DEVELOPMENT

A social insurance system provides benefits including maternity payments, family allowances, disability and life insurance, and old age insurance. The system covers private-sector employees and some categories of fishermen. There are special systems for government workers, agricultural workers, the self-employed, fishermen, artists and intellectuals. Pensions normally are provided at age 60, and benefits are equal to 40% of average earnings, plus 0.5% for each 3 months of contributions above 120. Work inju-

ry insurance is compulsory for employers and covers all salaried workers including domestic servants. Unemployment benefits are provided for all salaried nonagricultural workers and payable for six months.

Tunisian women enjoy full civil and political rights under the law. Educational and employment opportunities are growing steadily. The law specifically requires equal pay for equal work and this is generally respected. Inheritance laws, based on Muslim tenets, discriminate against women. Domestic violence occurs but the police and courts regard the issue as a family matter. In 2004 the government launched a morality campaign, which penalized women deemed immodest in dress or behavior. The rights of children are protected.

Human rights organizations are permitted to operate in Tunisia, but may be subject to some government restrictions and harassment. Continuing human rights abuses include arbitrary arrest and detention and abuse of prisoners, including torture.

⁴¹HEALTH

Free health services are available to about 70% of the population, with about 90% of the population having access to health care services. As of 2004, there were an estimated 70 physicians, 287 nurses, 13 dentists, and 17 pharmacists per 100,000 people. Total health care expenditure was estimated at 5.1% of GDP.

Health conditions improved significantly in the 1990s and early 2000s, although diet and sanitation remain deficient. Epidemics have virtually disappeared and the incidence of contagious diseases has been considerably reduced. Immunization rates for children up to one year old were: tuberculosis, 75%; diphtheria, pertussis, and tetanus, 90%; polio, 90%; and measles, 89%.

The government supports a family planning program. As of 2002, the crude birth rate and overall mortality rate were estimated at, respectively, 16.8 and 5 per 1,000 people. About 60% of married women (ages 15 to 49) used contraception. The fertility rate in 2000 was 2.1 children per woman surviving her childbearing years. Infant mortality was 24.77 per 1,000 live births in 2005 and average life expectancy was 74.89 years. Maternal mortality was 70 per 100,000 live births.

The HIV/AIDS prevalence was 0.10 per 100 adults in 2003. As of 2004, there were approximately 1,000 people living with HIV/AIDS in the country. There were an estimated 200 deaths from AIDS in 2003.

⁴²HOUSING

The government has spent well over D1 billion on workers' housing. Since the mid-1960s, trade unions have provided new housing for members. Financial assistance to needy homeowners is provided by a national housing fund.

In 2000, the housing stock stood at about 2,501,000 serving about 1,999,200 households, with an average of 4.78 people per household. By 2003, the number of households had increased to 2,137,600 with an average of 4.61 people per household. About 45% of all housing was considered to be of modern construction, including detached apartment complexes and villas. About 54% of all housing was of traditional construction, such as an Arabic-style home.

In 2001, the Ministry of Housing announced that the amount of available housing had exceeded the number of families by about

13% and that there had been a decrease in slums by about 1.2%. However, squatter communities, called *gourbvilles*, are still prevalent in urban regions.

⁴³EDUCATION

On becoming independent in 1956, Tunisia inherited a small but efficient educational system based on French and, to a lesser extent, Islamic influence. In 1958, the government nationalized most of the existing facilities; remaining private institutions were subject to government regulation. In the same year the government began a comprehensive plan for educational development to achieve universal, free, compulsory primary education and a significant expansion of the secondary school system.

Primary school covers nine years of study in two cycles of six plus three years. Secondary school covers an additional four years, with two years of general education plus two years of specialized education in arts, mathematics, experimental sciences, technology, or economy and management. Vocational studies are also available at the secondary level. The academic year runs from September to June.

In 2001, about 19% of children between the ages of three and five were enrolled in some type of preschool program. Primary school enrollment in 2003 was estimated at about 97% of age-eligible students. The same year, secondary school enrollment was about 64% of age-eligible students. It is estimated that nearly all students complete their primary education. The student-to-teacher ratio for primary school was at about 22:1 in 2003; the ratio for secondary school was about 20:1.

The University of Tunis was founded on 31 March 1960. In total there are 162 institutions of higher education, including 13 universities. In 2003, it was estimated that about 27% of the tertiary age population were enrolled in tertiary education programs. The adult literacy rate for 2004 was estimated at about 74.3%, with 83.4% for men and 65.3% for women.

As of 2003, public expenditure on education was estimated at 6.4% of GDP, or 18.2% of total government expenditures.

⁴⁴LIBRARIES AND MUSEUMS

The National Library (est. 1885) in Tunis contains a special collection of rare Arabic and Oriental manuscripts. The University of Tunis library has 220,000 volumes. The Arab League Documentation and Information Center, with 25,000 volumes, has been housed at Tunis since 1980. The collections of Tunisia's approximately 380 public libraries hold over 2.7 million volumes. There are also 23 regional libraries throughout the country.

The Bardo National Museum, founded in Tunis in 1888, has the largest collection of Roman mosaics in the world. Another fine collection is located at the museum in Sousse, which contains archaeological remains dating from the 6th century BC to the 6th century AD. The Raqqada Museum, housed in a former presidential palace near Kairouan, has the country's largest collection of Islamic art, including manuscripts of the Quran (Koran) from the Great Mosque of Kairouan. Other museums are in Monastir, Sfax, Qairouan, Maktar, Sbeitla, Sousse, and Carthage. The National Institute of Archaeology is located in Tunis, as is the Center of Living Arts and the Museum of Traditional and Popular Art.

⁴⁵MEDIA

Tunisia's well-developed postal, telephone, and telegraph system is government-operated and links all the important cities. A marine cable connects Tunisia with France, and a land cable links it with Algeria and Morocco. In 2003, there were an estimated 118 mainline telephones for every 1,000 people; about 108,700 people were on a waiting list for telephone service installation. The same year, there were approximately 192 mobile phones in use for every 1,000 people.

The government-owned Tunisian Radio-Television Broadcasting (ERTT) broadcasts in Arabic, French, and Italian over one national station, one international station, and five regional stations. Relay stations bring in programs from Italian television. In 2004, the government owned the two major television networks and all but one of the national radio stations. Egyptian and British channels are available via satellite. In 2003, there were an estimated 158 radios and 207 television sets for every 1,000 people. The same year, there were 40.5 personal computers for every 1,000 people and 64 of every 1,000 people had access to the Internet. There were 19 secure Internet servers in the country in 2004.

In 2004, there were over 250 newspapers and magazines in the country. There were eight major daily newspapers, including (with language of publication and 2002 circulation rates as available) *As-Sabah* (Arabic, 50,000), *Assahafa/La Presse* (Arabic), *Le Renouveau* (French, 23,000), *Al Amal* (Arabic, 50,000), *La Presse de Tunisie* (Arabic/French, 40,000), *L'Action* (French, 40,000), and *Errai El-Am* (Arabic). The Arabic *Ach Chourouk* (110,000) and the French *Le Temps* (42,000) are major weeklies.

The constitution provides for freedom of speech and of the press. However, the government is said to limit these freedoms significantly through economic control, confiscations, imprisonment, and detention. Government permits are required for distribution of publications. Criticism of high government officials or fundamental state institutions can result in seizure or suspension of the offending publication.

⁴⁶ORGANIZATIONS

There are chambers of commerce in Tunis, Sfax, Sousse, and Bizerte; the Tunisian Union of Industry, Commerce, and Crafts, a national association of trade federations and business interests, is in Tunis. The National Union of Tunisian Farmers is very active. There are professional associations for several different fields, particularly those involving medicine and healthcare.

The National Union of Tunisian Women promotes greater participation by women in economic, political, and cultural affairs. National youth organizations include the Tunisian General Union of Students, the Young Constitutional Democrats, the League of Arab States Youth and Sports Division, Junior Chamber, and Scouts of Tunisia. Kiwanis and Lions Clubs have active programs. There are several sports associations, including the multinational African Boxing Confederation, African Rugby Football Union, and the African Table Tennis Federation.

The multinational Arab League Educational, Cultural and Scientific Organization encourages cultural unity among Arab countries.

The Arab Institute for Human Rights and the Arab Medical Union, both based in Tunis, are multinational, social action orga-

nizations. Other international organizations with national chapters include Greenpeace, Amnesty International, Caritas, UNICEF, and the Red Crescent Society.

⁴⁷TOURISM, TRAVEL, AND RECREATION

Tunisia's cosmopolitan capital city, Tunis, the ruins of Carthage, the ancient Muslim and Jewish quarters of Jerba, and the modern coastal resorts in the vicinity of Monastir and Sousse are among the main tourist attractions. Recreations include hunting, hiking, golf, tennis, and other water sports.

Tunisia has been investing in the tourism industry since the late 1990s. In 2003, there were 5,114,303 foreign visitors. Tourist expenditures reached about \$1.9 billion that year, and hotel rooms numbered 110,009 with 222,018 beds and an occupancy rate of 42%. Visitors stayed in Tunisia an average of six nights.

According to 2005 US Department of State estimates, the daily cost of staying in Tunis or Carthage was \$165, and other areas about \$117.

⁴⁸FAMOUS TUNISIANS

Ancient Carthage was located near the site of modern Tunis. Its most famous leader was Hannibal (247–183 BC), the general who campaigned in Italy for several years (218–211 BC) but who was defeated by the Romans under Scipio Africanus at Zama in 202 BC. The dominant figure of modern Tunisia was Habib Bourguiba (Habib bin 'Ali ar-Rugaybah, 1903–2000); he led Tunisia to independence, formed its first government, and was president from 1957 to 1987. Mongi Slim (1908–69) served as president of the 16th session of the UN General Assembly (1961–62). Mohamed Mzali (b.1925) has served in numerous government posts, including prime minister in 1980–86. Gen. Zine el 'Abidine Ben 'Ali (b.1936) assumed the presidency in 1987.

Tunisia's noteworthy literary figures include Albert Memmi (b.1920), the author of *The Statue of Salt* (1957), who writes in French; and Mahmoud Messadi (1911–2004), who wrote in Arabic. Prominent Tunisian painters are Ammar Farhat (1911–86) and Jallah bin 'Abdallah (b.1921).

⁴⁹DEPENDENCIES

Tunisia has no territories or colonies.

⁵⁰BIBLIOGRAPHY

Borowiec, Andrew. *Modern Tunisia: A Democratic Apprenticeship*. Westport, Conn.: Praeger, 1998.

McDougall, James (ed.). *Nation, Society and Culture in North Africa*. London: Frank Cass Publishers, 2003.

Perkins, Kenneth J. *Historical Dictionary of Tunisia*. 2nd ed. Lanham, Md.: Scarecrow Press, 1997.

Zartman, I. William (ed.). *Tunisia: The Political Economy of Reform*. Boulder, Colo.: L. Rienner, 1991.

Zeilig, Leo and David Seddon. *A Political and Economic Dictionary of Africa*. Philadelphia: Routledge/Taylor and Francis, 2005.



UGANDA

Republic of Uganda



CAPITAL: Kampala

FLAG: The national flag consists of six equal horizontal stripes of black, yellow, red, black, yellow, and red (from top to bottom); at the center, within a white circle, is a crested crane, the national bird of Uganda.

ANTHEM: Begins "O Uganda! May God uphold thee."

MONETARY UNIT: The new Uganda shilling (NUSH) was introduced in May 1987 with a value equal to 100 old Uganda shillings. NUSH1 = \$0.00056 (or \$1 = NUSH1,776.68) as of 2005. There are coins of 1, 2, and 5 shillings, and notes of 10, 20, 50, 100, 200, 500, and 1,000 shillings.

WEIGHTS AND MEASURES: The metric system is now in use.

HOLIDAYS: New Year's Day, 1 January; Labor Day, 1 May; Martyrs' Day, 3 June; Independence Day, 9 October; Christmas Day, 25 December; Boxing Day, 26 December. Movable holidays include Good Friday, Easter Monday, 'Id al-Fitr, and 'Id al-'Adha'.

TIME: 3 PM = noon GMT.

¹LOCATION, SIZE, AND EXTENT

A landlocked country in east-central Africa, situated north and northwest of Lake Victoria, Uganda has a total area of 236,040 sq km (91,136 sq mi), of which 36,330 sq km (14,027 mi) is inland water. Comparatively, the area occupied by Uganda is slightly smaller than the state of Oregon. It extends 787 km (489 mi) NNE-ssw and 486 km (302 mi) ESE-WNW. Bounded on the N by Sudan, on the E by Kenya, on the s by Tanzania and Rwanda, and on the w by the Democratic Republic of the Congo (DROC). Uganda has a total boundary length of 2,698 km (1,676 mi).

²TOPOGRAPHY

The greater part of Uganda consists of a plateau 800 to 2,000 m (2,600–6,600 ft) in height. Along the western border, in the Ruwenzori Mountains, Margherita Peak reaches a height of 5,109 m (16,762 ft), while on the eastern frontier Mount Elgon rises to 4,321 m (14,178 ft). By contrast, the Western Rift Valley, which runs from north to south through the western half of the country, is below 910 m (3,000 ft) on the surface of Lake Edward and Lake George and 621 m (2,036 ft) on the surface of Lake Albert (L. Mobutu Sese Seko). The White Nile has its source in Lake Victoria; as the Victoria Nile, it runs northward through Lake Kyoga and then westward to Lake Albert, from which it emerges as the Albert Nile to resume its northward course to the Sudan. With 69 lakes, Uganda has the highest number of lakes in Africa.

³CLIMATE

Although Uganda is on the equator, its climate is warm rather than hot, and temperatures vary little throughout the year. Most of the territory receives an annual rainfall of at least 100 cm (40 in). At Entebbe, mean annual rainfall is 162 cm (64 in); in the northeast,

it is only 69 cm (27 in). Temperature generally varies by altitude; on Lake Albert, the mean annual maximum is 29°C (84°F) and the mean annual minimum 22°C (72°F). At Kabale in the southwest, 1,250 m (4,100 ft) higher, the mean annual maximum is 23°C (73°F), and the mean annual minimum 10°C (50°F). At Kampala, these extremes are 27°C (81°F) and 17°C (63°F).

⁴FLORA AND FAUNA

In the southern half of Uganda, the natural vegetation has been largely replaced by cultivated plots, in which plantain is the most prominent. There are, however, scattered patches of thick forest or of elephant grass and mvuli trees, providing excellent timber.

The cooler western highlands contain a higher proportion of long grass and forest. In the extreme southwest, however, cultivation is intensive even on the high mountain slopes. In the drier northern region, short grasses appear, and there are areas of open woodland; thorn trees and borassus palms also grow.

Elephant, hippopotamus, buffalo, cob, topi, and a variety of monkeys are all plentiful, while lion, giraffe, and rhinoceros also are seen. At least six mammal species are found only in Uganda.

The birds of Uganda include the crowned crane (the national emblem), bulbul, weaver, crow, shrike, heron, egret, ibis, guinea fowl, mouse bird, lourie, hornbill, pigeon, dove, bee-eater, hoopoe, darter, lily-trotter, marabou stork, kingfisher, fish eagle, and kite. As of 2002, there were at least 345 species of mammals, 243 species of birds, and over 4,900 species of plants throughout the country.

There are relatively few varieties of fish, but the lakes and rivers contain plentiful stocks of tilapia, Nile perch, catfish, lungfish, elephant snout fish, and other species. Crocodiles, too, are found in many areas and are particularly evident along the Nile between the Kabalega (Murchison) Falls and Lake Albert. There

is a wide variety of snakes, but the more dangerous varieties are rarely observed.

⁵ENVIRONMENT

Major environmental problems in Uganda include overgrazing, deforestation, and primitive agricultural methods, all of which lead to soil erosion. Attempts at controlling the propagation of tsetse flies have involved the use of hazardous chemicals. The nation's water supply is threatened by toxic industrial pollutants; mercury from mining activity is also found in the water supply.

Forests and woodlands were reduced by two-thirds between 1962 and 1977. By 1985, 193 square miles of forests were eliminated. Between 1990 and 2000, the annual rate of deforestation was about 2%. Wetlands have been drained for agricultural use. As of 2003, 24% of Uganda's total land area was protected, including two natural UNESCO World Heritage Sites and two Ramsar wetland sites.

In 1996, water hyacinth growth created a serious environmental and economic problem on Lake Victoria. By some estimates, the hyacinths covered 6,000 ha (14,820 acres) of water, still less than 0.1% of the lake. When the masses of hyacinths drifted into Uganda's ports and coves, they impaired the local fishing, trapped small boats in ports, and kept fish under the plants. The weed invasion had also been known to affect cargo boat and ferry transportation by fouling engines and propellers and making docking difficult. Environmentalists introduced different types of pests to control the weed growth, so that by 2001, much of the growth had diminished. Of more recent concern for Lake Victoria is the drop in water level that has occurred in from about 1995–2005. Some reports estimate that the water level had dropped by one meter in that decade.

According to a 2006 report issued by the International Union for Conservation of Nature and Natural Resources (IUCN), the number of threatened species included 29 types of mammals, 15 species of birds, 6 species of amphibians, 27 species of fish, 10 types of mollusks, 9 species of other invertebrates, and 38 species of plants. Threatened species include the mountain gorilla, northern white rhinoceros, black rhinoceros, and Nile crocodile. Poaching of protected animals is widespread.

⁶POPULATION

The population of Uganda in 2005 was estimated by the United Nations (UN) at 26,907,000, which placed it at number 41 in population among the 193 nations of the world. In 2005, approximately 2% of the population was over 65 years of age, with another 51% of the population under 15 years of age. There were 100 males for every 100 females in the country. According to the UN, the annual population rate of change for 2005–2010 was expected to be 3.2%. In response to this rate, which the government viewed as too high, the government revised its Population Policy in an attempt to slow population growth. As of 2006 Uganda had one of the fastest-growing populations in the world. The projected population for the year 2025 was 55,810,000.

The overall population density was 112 per sq km (289 per sq mi). However, density varied from 673 per sq km (260 per sq mi) in Kabale to 36 per sq km (14 per sq mi) in the dry Karamoja plains. The northern, eastern, and western regions are less densely populated than the region along the north shore of Lake Victoria.

The UN estimated that 12% of the population lived in urban areas in 2005, and that urban areas were growing at an annual rate of 4.67%. The capital city, Kampala, had a population of 1,246,000 in that year. Other major cities and their estimated populations were Jinja, 106,000; Mbale, 70,437; and Masaka, 61,300.

⁷MIGRATION

Expulsion of Asian noncitizens was decreed by the Amin government in 1972; almost all the nation's 74,000 Asians, both citizens and noncitizens, emigrated during the Amin regime. In 1982, the government enacted the Expropriated Properties Bill, which provided for the restoration of property to Asians expelled under Amin. About 6,000 Asians had returned by 1983.

After the fall of the Amin regime, as many as 240,000 people from Amin's West Nile district may have fled Zaire (now the Democratic Republic of the Congo) and the Sudan. Many of them returned to Uganda in 1983; government campaigns against guerrillas, however, displaced thousands more, and at the end of 1986 there were an estimated 170,000 Ugandan refugees in Sudan and 23,000 in Zaire. The refugee population in Zaire remained steady, but the number in the Sudan had dropped to 3,800 by the end of 1992.

As of 2004, Uganda had 250,482 refugees, 1,809 asylum seekers, and 91 returned refugees. According to the United Nations High Commissioner for Refugees (UNHCR), these refugees were primarily from Sudan (214,623), Rwanda (18,902), and the DROC (14,982), and other neighboring African nations. Asylum seekers were from Somalia, the DROC, Rwanda, Burundi and Ethiopia. In that same year some 16,000 Ugandans were refugees in the DROC and Sudan, and some 1,200 sought asylum in South Africa, the United Kingdom and Kenya. The net migration rate in 2005 was estimated as -1.49 migrants per 1,000 population. The government views the migration levels as satisfactory. Worker remittances in 2002 were \$365 million.

⁸ETHNIC GROUPS

Uganda's ethnic groups are most broadly distinguished by language. In southern Uganda, most of the population speak Bantu languages. Sudanic speakers inhabit the northwest; Nilotic speakers, principally the Acholi and Langi, live in the north; and the Iteso and Karamajong in the northeast. The Baganda, who populate the northern shore of Lake Victoria, constitute the largest single ethnic group in Uganda, making up about 17% of the total population. The Ankole account for about 8%, Basogo 8%, Iteso 8%, Bakiga 7%, and the Langi 6%. Perhaps 6% of the population (not counting refugees) is of Rwandan descent, either Tutsi or Hutu. Most of them live in the south. Bagisu constitute 5%; Acholi account for 4%; Lugbara another 4%; Bunyoro 3%; and Batoro 3%. The Karamajong account for 2%. The Bakonjo, Jopodhola, and Rundi groups each account for 2% of the population as well. About 1% is comprised of non-Africans, including Europeans, Asians, and Arabs. Other groups make up the remaining 8%.

⁹LANGUAGES

English is the official national language. It is taught in grade schools, used in courts of law, and by most newspapers and some radio broadcasts. Bantu languages, particularly Luganda (the language of the Baganda), are widespread in the southern, western,

and central areas. Luganda is the preferred language for native-language publications and may be taught in school. Nilotic languages are common in the north and northeast, and Central Sudani clusters exist in the northwest. Kiswahili (Swahili) and Arabic are also widely spoken.

¹⁰RELIGIONS

Christianity is the majority religion, practiced by about 75% of the population, with about 90% of all Christians fairly evenly split in membership as Roman Catholics or Anglicans. Other denominations include Seventh-Day Adventist, the Church of Jesus Christ of Latter-Day Saints, Jehovah's Witnesses, Baptists, the Orthodox Church, the Unification Church, and Pentecostal churches. Muslims account for about 15% of the population; most are of the Sunni sect. Others practice traditional African religions, which are more common in the north and west of Uganda. There are also small numbers of Hindus, Baha'is, and Jews. Traditional beliefs and customs are often practiced in conjunction with other established faiths.

Though freedom of religion is provided for in the constitution, local governments have placed restrictions on some religious groups that are considered to be cults. This has been particularly true since 2000, when it was discovered that members of a cult group had killed over 1,000 citizens. Some organizations are banned from evening meetings for what local authorities claim to be a matter of public safety. All religious organizations must register with the government; failure do so brings the threat of criminal prosecution for those who practice any religious activities. Several religious alliances have formed in cooperation for peace within the country. These include the Acholi Religious Leaders Peace Initiative, the Inter-Religious Council, Religious Efforts for Teso and Karamoja, and the Inter-Religious Program. Certain Muslim and Christian holidays are officially observed.

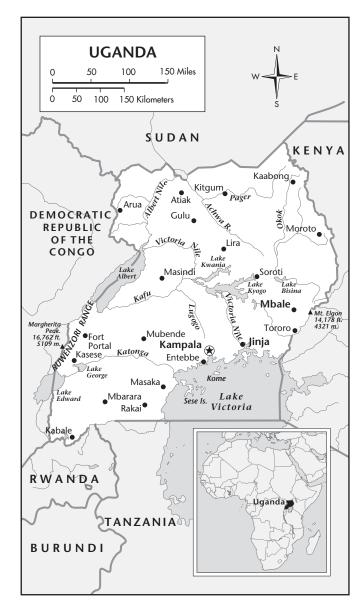
¹¹TRANSPORTATION

A landlocked country, Uganda depends on links with Tanzania and Kenya for access to the sea. The main rail line runs from Tororo in the east through Jinja and Kampala to the Kilembe copper mines near Kasese. The northwest line runs from Tororo to Pakwach. Eastward from Tororo, the line crosses into Kenya and runs to the port of Mombasa. As of 2004, the Ugandan railway system totaled 1,241 km (771 mi), all of it narrow gauge.

In 2002, there were 27,000 km (16,778 mi) of roads, 1,809 km (1,125 mi) of which were surfaced. In 2003, there were 51,010 passenger cars and 43,150 commercial vehicles registered in Uganda. However, many were not in service due to damage, shortages of fuel and spare parts, and closing of repair and maintenance facilities.

Steamships formerly carried cargo and passengers along the country's major lakes and navigable rivers, but there is no regular service on the Nile. Three Ugandan train ferries ply Lake Victoria, connecting at Kisumu, Kenya, and Mwanza, Tanzania. Important ports and harbors include Entebbe, Jinja, and Port Bell. As of 2004, Uganda had an estimated 300 km (187 mi) of navigable inland waterways. As of 2002, Uganda had a merchant fleet of three cargo ships totaling 5,091 GRT.

In 2004, airports numbered an estimated 29, only 4 of which had paved runways as of 2005. Uganda's international airport is at



LOCATION: 4°7′ N to 1°30′ s; 29°33′ to 35°20′ E. BOUNDARY LENGTHS: Sudan, 435 kilometers (271 miles); Kenya, 933 kilometers (578 miles); Tanzania, 396 kilometers (247 miles); Rwanda, 169 kilometers (105 miles); Democratic Republic of the Congo (DROC), 765 kilometers (475 miles).

Entebbe. In 2003, about 40,000 passengers were carried on scheduled domestic and international flights.

¹²HISTORY

San-like peoples were among the Uganda region's earliest inhabitants. Over the centuries, however, they were overcome by waves of migrants, beginning with the Cushitic speakers, who probably penetrated the area around 1000 BC. In the first millennium AD, Bantu-speaking peoples moved into the highland areas of East Africa, where they cultivated the banana as a food crop. After AD 1000, two other migrations filtered through the area: Nilotic-speaking Sudanic people and Luo speakers.

In the region south and west of the Nile, a number of polities formed, most of them strongly centralized. North and east of the Nile, political organization tended to be decentralized. In the

south, the kingdom of Bunyoro was the most powerful and extensive, but in the 18th century the neighboring kingdom of Buganda began to challenge its supremacy. The two states were engaged in a critical power struggle when the British explorers John Hanning Speke and J. A. Grant reached Buganda in 1862. They had been preceded some years earlier by Arab ivory and slave traders. Other foreigners soon followed. Sir Samuel Baker entered Uganda from the north shortly after Speke's departure. Baker described a body of water, which he named Lake Albert. Baker returned to Uganda in 1872–73 as a representative of the Egyptian government, which was pursuing a policy of expansion up the Nile. The first Christian missionaries, members of the Church Missionary Society of Great Britain, came to Buganda in 1877. They were followed in 1879 by the Roman Catholic White Fathers.

The missionaries were welcomed by the *kabaka* (ruler) of Buganda, Mutesa I, who hoped to gain their support or the support of their countrymen against the Egyptian threat from the north. When the missionaries displayed no interest in military matters and the Egyptian danger was removed by the Mahdist rising in the Sudan in the early 1880s, Mutesa became less amenable. His son, Mwanga, who succeeded Mutesa on the latter's death in 1884, was even more hostile, fearing the influence exerted over his subjects by both the missionaries and the Arab traders. The kabaka, therefore, began to persecute the Bagandan adherents of Christianity and Islam. Both sets of converts joined forces to drive the kabaka from his country in 1888. A few weeks later, the Christians were expelled by the Muslims. Mwanga then appealed to the Christians for help, and they finally succeeded in restoring him to power early in 1890.

In 1888, the Imperial British East African Co. was granted a charter and authorized to administer the British sphere of East Africa. The Anglo-German agreement of 1890 officially outlined imperial spheres of influence in East Africa. By that agreement, what is now Uganda and Kenya were to be considered British spheres and Tanganyika a German sphere. In 1890, Capt. F. D. Lugard was sent to Buganda to establish the company's influence there. Lugard obtained Mwanga's agreement to a treaty that placed Buganda under the company's protection. Shortly afterward, however, lack of funds compelled the company to withdraw its representatives from Buganda.

In 1894, the kingdom of Buganda became a British protectorate, which was extended in 1896 to cover Bunyoro and most of what is now Uganda. In 1897, Mwanga led a revolt against British encroachments; he was quickly defeated and deposed. His infant son, Daudi Chwa, succeeded him, and a regency was established to govern Buganda under British supervision. Under the Uganda Agreement of 1900, Buganda was ruled indirectly by the British, who in turn used the Baganda leadership as agents to extend British control indirectly throughout Uganda. The agreement confirmed the privileged position of Buganda in Uganda and of the traditional chiefs in Buganda. Subsequent treaties for indirect rule were concluded with the remaining kingdoms over a period of years.

Buganda's rebuff of British policies following World War II marked the beginning of a conflict over the place of Buganda within the future evolution of the territory. Kabaka Mutesa II was deposed in 1953 when he refused to force his chiefs to cooperate

with the British. He was restored to power in 1955 under a compromise agreement.

It was only at the constitutional conference convened in London in October 1961 that a place was agreed for Buganda in a federal relationship to central government. It was also decided at this conference that Uganda should obtain independence on 9 October 1962. At a second constitutional conference in June 1962, Buganda agreed to scale down its demands over financial matters and ended its threats of secession from the central government. In August, a federal relationship with the kingdom of Ankole was agreed upon, and the agreement used as a model for dealing with the remaining two kingdoms, Bunyoro and Toro.

On 9 October 1963, an amendment to the constitution abolished the post of governor-general and replaced it with that of president. Sir Edward Mutesa (Kabaka Mutesa II of Buganda) became Uganda's first president. In February 1966, the 1962 constitution was suspended and the prime minister, Milton Obote, assumed all powers of government. parliament formally abrogated the 1962 constitution on 15 April 1966 and adopted a new constitution, which created the post of president and commander-in-chief; Obote was elected to fill this position on the same day. Obote declared a state of emergency in Buganda following a clash between the police and dissident Baganda protesting the new constitution. On 24 May, Ugandan troops took control of the kabaka's palace, and the kabaka fled the country.

Further revisions to the constitution enacted in June 1967 abolished the federal relationship of Buganda and the other kingdoms, making Uganda a unitary state. Uganda became a republic with an executive president, who would be concurrently head of state and government.

Following a failed assassination attempt on Obote in December 1969, parliament declared a state of emergency on 22 December. Ten opposition leaders were arrested and all opposition parties were banned.

Amin Seizes Power

On 25 January 1971, while Obote was out of the country, Maj. Gen. Idi Amin led a successful military coup. Obote was received by Tanzania as a political exile. The Second Republic of Uganda was proclaimed on 17 March 1971, with Amin as president. In September 1972, Ugandans who had followed Obote into exile in Tanzania staged an abortive invasion. They were immediately overpowered, but tensions between Uganda and Tanzania remained high.

The expulsion of Asian noncitizens from Uganda in August 1972 also caused international tension, especially with the United Kingdom. Expulsion of numerous British nationals in 1973 and the nationalization of UK-owned enterprises beginning in December 1972, further aggravated relations with the United Kingdom. An Israeli commando raid on Entebbe Airport on 3–4 July 1976, which freed 91 Israeli passengers and 12 crew members held captive by pro-Palestinian radicals in a hijacked aircraft, was a severe blow to the prestige of Amin, who was suspected of collusion with the hijackers (20 Ugandan troops were killed during the raid).

Under Amin, Uganda suffered a reign of terror that had claimed 50,000 to 300,000 lives by 1977, according to Amnesty International. The expulsion of the Asians took a heavy toll on trade and

the economy. Agricultural and industrial production also fell, and educational and health facilities suffered from the loss of skilled personnel. The collapse in 1977, essentially because of political differences, of the 10-year-old East African Community (members—Kenya, Tanzania, and Uganda) also dealt a blow to Uganda's economy.

In late October 1978, Ugandan forces invaded Tanzanian territory, but Tanzanian forces, supported by anti-Amin rebels, struck back and by January 1979 had entered Ugandan territory. Kampala was taken on 11 April 1979, and all of Uganda was cleared of Amin's forces by the end of May; Amin fled first to Libya and later to Saudi Arabia. Yusuf K. Lule, an educator, formed a provisional government but was ousted on 20 June in favor of Godfrey Binaisa. On 13 May 1980, a military takeover ousted Binaisa and installed Paulo Muwanga. parliamentary elections administered by Muwanga and other supporters of Obote, who returned from exile in Tanzania, were held on 10 December 1980. The election results, which opponents claimed were fraudulent, gave Obote's Uganda People's Congress (UPC) a clear majority, and he was sworn in as president on 15 December 1980. A period of reconstruction followed, and Tanzanian troops left in mid-1981. Security remained precarious, however. An undisciplined soldiery committed many outrages, and antigovernment guerrilla groups, especially the National Resistance Army (NRA), which was supported from abroad by Lule and Binaisa, remained active.

Obote's second term in office was marked by continued fighting between the army and guerrilla factions. As many as 100,000 people may have died as a result of massacres, starvation, and hindrance of relief operations. International groups denounced the regime for human rights abuses. On 27 July 1985, Obote was overthrown in a military coup and Lt. Gen. Tito Okello, commander of the armed forces, was installed as president.

The NRA continued fighting, however, and on 26 January 1986 it occupied Kampala. Three days later, NRA leader Yoweri Museveni assumed the presidency. By April the National Resistance Movement (NRM) government was in control of most of the country, but armed supporters of the Obote, Amin, and Okello regimes remained active in northern and northeastern Uganda, as well as opposition from Karamojong separatists and prophetic religious movements, most notably the Holy Spirit rebels of Alice Lakwena in 1987.

After 1990, except for tiny groups of bandits, rebel military action was almost eliminated. However, Museveni resisted introducing a multiparty constitution advocating "no-party government" instead. In late August 1992, parliament formalized the ban on party politics which officials of the UPC and Democratic Party, DP (both abolished by Museveni in 1986) rejected at a press conference. Nonetheless, parties became more active, despite the ban and police action.

Although lauded by western countries as a new breed of African leader, and Uganda as a role model for African development, there was growing criticism of Museveni for his lack of democratic credentials. In July1993, parliament enacted Constituent Assembly Statute No. 6, the basis for nonparty elections to choose a constituent assembly, which would consider the draft constitution released in December 1992 by an appointed commission. In a secret ballot election on 28 March 1994, Ugandans elected 214 delegates to the 288-member assembly. Also included were 10 delegates ap-

pointed by the president, 56 representing interest groups, and 8 representing 4 parties that had contested the 1980 election.

In addition, the government introduced constitutional changes allowing the Baganda to restore their monarchy purely for ceremonial purposes. Ronald Mutebi, son of the former king, was installed as Kabaka on 31 July 1993. The monarchies had been abolished in the 1967 constitution. A second king was restored and a third was rejected by government.

In October of 1995, the new constitution was finally enacted. It replaced the interim National Resistance Council with a permanent parliament, and made minor changes in executive power, but its most noticed element was the prohibition of political party activity for five years.

The first popular elections for president since independence were held on 9 May 1996. Museveni won with 74% of the vote, Paul Ssemogerere got 24%, and Muhammad Mayanja 2%. Non-party parliamentary elections for the 276-member (214 elected, 62 nominated by special groups) house followed on 27 June 1999. The elections were peaceful and orderly, but election conditions, including restrictions on political party activities, resulted in flaws. Elections were held again in March 2001 with Museveni claiming victory with 69% of the vote to 28% for Kizza Besigye. The results were upheld despite objections by the opposition.

By June 2003, there was growing concern over the government's inability to build political consensus in the country and to maintain peace and security. In the north, the Lord's Resistance Army (LRA), a cult-like Christian rebel group operated from bases in southern Sudan, and in western Uganda, the Allied Democratic Forces (ADF) stepped up rebel attacks from the DROC. Other rebel groups included Rwanda Hutu rebels, Uganda National Rescue Front-II, and the Uganda National Front/Army. Members of these rebel groups murdered, raped, kidnapped, tortured, and abducted children using them as combatants, sex and labor slaves. UNICEF estimated that the LRA and ADF abducted over 4,900 men, women and children since 1987, most of whom remained missing.

Museveni has tried both diplomatic and military means to end the fighting. He reluctantly accepted an Amnesty Bill in January 2000, which provided for pardon to any rebels who surrendered their arms within six months. Three months later, no rebels had complied. A highly publicized all-out offensive in 2002 also failed to achieve its goals, and independent observers accused government troops of killing innocent civilians including women and children.

In 2004, three oppositions groups—Reform Agenda, the Parliamentary Advocacy Reform (PAFO), and the National Democratic Forum (NDF)—merged to form the FDC, which became the main challenger to Museveni's NRM party. In 2005, the parliament approved two constitutional amendments that restored a multiparty system and removed the two-term limit for the president. The elimination of the two-term limit, which opposition groups and donors stridently opposed, was significant in that it allowed Museveni to run for another term. Uganda had operated under a no-party system since 1980. Subsequently, some 50 parties formed and began to campaign in the run-up to the 2006 elections. In August, the parliament also approved additional changes to the constitution that increased the power of the executive visà-vis the legislature.

The February 2006 polls marked the first multiparty presidential and parliamentary elections in 26 years. In the run-up, three people were killed as a result of violent clashes between security personnel and opposition supporters. Voting day itself was mostly peaceful though many irregularities such as unsealed ballot boxes, under-age voting, and military patrols in the vicinity of polling stations were reported. Thousands of domestic and international observers from the EU, AU, United States and Commonwealth nations observed the polling. Some 80–90% of polling stations were monitored.

As the results were announced the following day, the FDC alleged voter-list tampering. International observer missions, though not uniform in their assessments, generally rated the exercise as short of free and fair. The main complaint by observers was that the playing field had been made extremely unlevel mostly because of the rape and treason charges leveled at Dr. Kizza Besigye, Museveni's opponent, by government agencies. In March 2006 the rape charges were dropped. However, the treason trial was due to begin on 15 March 2006. Ironically, Mr. Besigye, who had fled Uganda after losing the 2001 poll, had formerly been Museveni's personal doctor, and the two were allies in the guerrilla war. The official results gave Museveni the victory by a margin of 59.28% of the vote to Dr. Besigye's 37.36%. The FDC immediately challenged the results, but police surrounded FDC headquarters to prevent a mass protest. Voter turn-out was 68.6%.

In the 2006 parliamentary contest, the NRM ruling party took the majority of the seats with 202 to 40 for the FDC and 49 seats to other smaller opposition groups. This result assured the president's party of a two-thirds majority. In a hotly contested race in a district in southwest Uganda, the first lady, Janet Museveni, became a member of parliament by beating an FDC incumbent of ten years. Evidence that she used state resources during her campaign did not reverse the outcome. Although the FDC accused the NRM of having stolen the election, it vowed to pursue change through legal and constitutional means. A separate FDC tally showed Museveni winning 51% of the vote with enough votes to exceed a run-off by only 600,000—which the FDC claimed it could prove was rigged.

Internationally, a cease-fire with President Joseph Kabila of DROC signed in 2003 was threatened by alleged evidence of rebel ADF bases in neighboring Ituri province. Additionally, though most Ugandan troops were withdrawn from Congolese territory in early 2003, the Ugandan government was likely to send troops back in if Rwanda were to do the same. Relations with Sudan continued to be unsettled because of unanswered questions following the crash of John Garang's helicopter in July 2005. Garang, former leader of the SPLA, had been a long-time friend of Museveni, but speculation that Uganda was connected to the crash chilled relations with the South Sudan government. For Uganda, this meant that insecurity in the north would likely continue, especially with the rebel group, the Lord's Resistance Army (LRA) able to operate from Sudanese territory.

¹³GOVERNMENT

Following Gen. Amin's coup of 25 January 1971, provisions of the 1967 constitution dealing with the executive and legislature were suspended, and Amin ruled by decree. As commander-in-chief of

the armed forces and president of the military government, he exercised virtually all power.

Following Amin's defeat, the Uganda High Court in 1980 declared a modified version of the 1967 constitution to be the law of the land. The constitution was amended in May 1985, but it was suspended with the fall of the Obote government in July, when the National Assembly was dissolved. A 270-person National Resistance Council was established in 1986 to act as the nation's legislative body pending the holding of elections. Nonpartisan elections for the NRC were held in February 1989. There were 382 members, 216 elected and 166 appointed by the president. An appointed cabinet (including members of the banned opposition parties) advised the president. He also sought advice from and consensus with key interest groups and institutions on important policy issues, especially from the National Resistance Army.

The new constitution was enacted in October 1995, replacing the NRC with an elected parliament while leaving the power and structure of the executive largely unchanged. It provided for a 276-member body, with ensured representation for special interest groups (including 39 seats for women, 10 for the Army, 5 for the disabled, 5 for youth, and 3 for trade unions). By 2003, the number and proportion of appointed seats had been altered. In 2005, parliament voted two significant changes to the constitution that restored multipartyism and revoked the two-term limit for presidents.

Parliamentary elections were first held on 27 June 1996 and again on 26 June 2001. The parliamentary term is five years. The current eighth legislative body numbers 309 members up from 304 seats in the seventh parliament. Presidential elections were held on 9 May 1996, on 12 March 2001, and most recently (along with parliamentary elections) on 23 February 2006—the first multiparty elections in 26 years. Fresh elections were due in 2011. Suffrage is universal at age 18.

¹⁴POLITICAL PARTIES

The Uganda People's Congress (UPC), founded in 1959, was the leading political party of the pre-Amin era. At the time of independence it formed a ruling coalition with the Kabaka Yekka (The King Only), which drew its support from the Baganda. The opposition party was the Democratic Party (DP), founded in 1953.

The marriage of convenience between the UPC and the Kabaka Yekka deteriorated, and in February 1966, Prime Minister Milton Obote, who had been the head of the UPC, suspended the constitution, deposed the president and vice president, and began a move to power, which culminated in the proclamation of the Republic of Uganda under a new constitution adopted in September 1967. The political situation under Obote continued to deteriorate, and after an attempt on his life, Obote's government banned the opposition parties and arrested 10 of their leaders. Uganda was subsequently declared a one-party state in 1969, the UPC remaining as the only legal party. After the military overthrow of the Obote government on 25 January 1971, Maj. Gen. Amin outlawed all political parties.

After the overthrow of Amin, four political parties took part in the parliamentary elections held in December 1980. The UPC was declared to have won 74 seats in the National Assembly; the DP, 51; the Uganda Patriotic Movement, 1; and the Conservative Party, 0. These parties, as well as Yoweri Museveni's National Re-

sistance Movement and the Uganda Freedom Movement, were represented in the cabinet appointed in 1986. The government ordered all parties to suspend active operations, however, and mandated that elections would not be held before 1989.

By 1991, however, party activity, although banned, began to increase. Top officials of the DP and UPC were arrested in January 1992. Museveni insisted that no party activity could precede the new constitution. In August, the DP and UPC held a joint press conference to denounce parliament's formalization of the ban. President Museveni declared that parties were not allowed to participate in either the presidential election or the parliamentary elections held in May and June of 1996, respectively. Nonetheless, 156 of the 276 members of the parliament elected in 1996 were considered to be supporters of General Museveni. The UPC, DP, and CP remained the most important opposition parties.

In June 2000, the no-party system was subjected to a national referendum. Despite accusations of vote rigging and manipulation by the opposition, Ugandans approved it. They also reelected Museveni to a second five-year term in March 2001. In the 303-member National Assembly, 214 seats were directly elected by popular vote, and 81 were nominated by legally established special interest groups including women (56), army (10), disabled (5), youth (5), labor (5), and ex officio members (8). Campaigning by party was not allowed.

In May 2003, the National Executive Committee recommended that subject to another national referendum in 2004, parties be free to operate. Nonetheless, the United States was particularly concerned about the lack of political space and freedom of speech that Museveni's Movement has allowed other political forces. The United States also expressed its disapproval of any attempt by Museveni or his Movement to tamper with the constitution to legalize a run for a third term. Nevertheless, the February 2006 elections showed the grassroots strength of the reconstituted National Resistance Movement Organization (NRMO), which despite opposition (FDC) complaints, was confirmed in its victory by parallel vote tabulation. One deciding factor in the outcome, however, was a highly unlevel playing field characterized by the use of state resources, intimidation, and a smear campaign on FDC candidate, Dr. Besigye, launched by the ruling NRMO party.

¹⁵LOCAL GOVERNMENT

Until the adoption of the 1967 constitution, local government in Buganda was conducted on behalf of the kabaka by six ministers, advised by the *lukiko* (Buganda council) and by a hierarchy of chiefs. With the abolition of the federal system of government in 1967, Buganda was divided into four districts, and the kabaka's government was dissolved. The federal status of the kingdoms of Ankole, Bunyoro, and Toro was also abolished. Under that constitution, Uganda was divided into 18 districts.

In 1973, President Amin instituted a new system of provincial government establishing 10 provinces subdivided into 26 districts. Later Kampala became Central Province. In 1980 the number of districts increased to 33, and in March 2000, to 39. By 2002, there were 45 districts and by 2006, the number rose to 56.

Since 1986, National Resistance Movement committees have played leading roles in local and district affairs. In early March 1992, local council elections were held nationwide. Political parties were not allowed to campaign, although many candidates could be identified as members of particular parties.

There was disappointment on the part of donors with logistical delays, irregularities in distribution of electoral material and voting, confusion over electoral laws, and electoral violence during the 2002 local elections.

¹⁶JUDICIAL SYSTEM

In 1995, the government restored the legal system to one based on English common law and customary law. At the lowest level are three classes of courts presided over by magistrates. Above these is the chief magistrate's court, which hears appeals from magistrates. The High Court hears appeals and has full criminal and civil jurisdiction. It consists of a chief justice and a number of puisne justices. The three-member Court of Appeal hears appeals from the High Court. A military court system handles offenses involving military personnel. Village resistance councils (RCs) mediate disputes involving land ownership and creditor claims. These councils have at times overstepped their authority in order to hear criminal cases including murder and rape. RC decisions are appealable to magistrate's courts, but ignorance of the right to appeal and the time and cost involved make such appeals rare. In practice, a large backlog of cases delays access to a speedy trial.

Although the president retains some control of appointments to the judiciary, the courts appear to engage in independent decision-making and the government normally complies with court decisions. Uganda accepts the jurisdiction of the International Court of Justice with reservations.

¹⁷ARMED FORCES

After Amin's regime was overthrown, a Commonwealth training force was sent to reorganize the army, which proved difficult. In 1987, the National Resistance Army (NRA) was established as the national army in the wake of another civil war. Thousands of defeated guerillas were given amnesty and integrated into the NRA, swelling its ranks to as many as 70,000–100,000 men, armed with outdated US, UK, and Russian weapons.

The Ugandan People's Defense Force was estimated at 40,000–45,000 in 2005, and consisted of five divisions, one armored and one artillery brigade. Equipment included 152 main battle tanks and 20 light tanks. There was an air wing with 15 combat capable aircraft that included 11 fighters, in addition to six attack helicopters. Paramilitary forces consisted of a border defense unit of around 600, some 400 marines, a police air wing of around 800, and local defense units numbering up to 10,000. In 2005, the defense budget totaled \$196 million.

¹⁸INTERNATIONAL COOPERATION

On 25 October 1962, Uganda became the 110th member of the United Nations; it is a member of ECA and several nonregional specialized agencies, such as the World Bank, IAEA, the FAO, ILO, UNESCO, UNHCR, UNIDO, and the WHO. Uganda participated in the establishment of the African Development Bank. It is a member of the Commonwealth of Nations, the ACP Group, the WTO, the East African Development Bank, the Islamic Development Bank, the Organization of the Islamic Conference (OIC), COMESA, the New Partnership for Africa's Development (NE-PAD), and G-77. Kampala was the headquarters of the African

Union (formerly the Organization of African Unity) for the 1975 summit meeting, and then president Idi Amin was the OAU president for 1975–76.

Uganda generally supports peace efforts in neighboring countries. Relations with Rwanda, Congo and Sudan are sometimes tense, primarily due to unrest in those nations. Uganda fully supports the international war on terrorism. The country is part of the Nonaligned Movement. In environmental cooperation, Uganda is part of the Basel Convention, the Convention on Biological Diversity, Ramsar, CITES, the Kyoto Protocol, the Montréal Protocol, the Nuclear Test Ban Treaty, and the UN Conventions on the Law of the Sea, Climate Change, and Desertification.

¹⁹ECONOMY

Uganda's economy is agriculture based, with agriculture employing over 80% of the population and generating 90% of export earnings. Coffee is the main export crop, with tea and cotton other agricultural products. Uganda also has mineral deposits of copper and cobalt, which contributed 30% of export earnings during the 1960s, although the mining sector is now only a minor contributor to the economy.

The upheavals of the 1970s and the troubles of the 1980s left the economy in disarray. However, economic reforms begun in 1986 have resulted in important progress. The government made significant strides in liberalizing markets and releasing government influence during the 1990s, although some administrative controls remained in 2003. Monopolies were abolished in the coffee, cotton, power generation, and telecommunications sectors and restrictions on foreign exchange were removed. Reforms improved the economy and gained the confidence of international lending agencies.

The economy has posted growth rates in the GDP averaging 6.9% from 1988-98, and 5.8% from 2000-2005. Consequently, the economy has almost doubled. Still, Uganda is one of the poorest countries in the world heavily dependent on foreign aid (approximately 55% of government spending in 1998). High growth rates are necessary to balance the population growth rate of over 3%. The government in 2003 was known for its sound fiscal management. World coffee prices recovered in 2003, which brought in revenue. New property developments have been fueled by an influx of foreign investment, which has provided testimony of confidence in Uganda's economy. Ugandan Asians, who had been expelled by Idi Amin in 1972, have had their property restored and have brought business back into the country. One of the first African nations hit by HIV/AIDS, Uganda had by 2005 witnessed a drop in infection rates over the previous decade. However, Uganda's continued involvement in the civil war in the Democratic Republic of the Congo compromised the progress Uganda has made on many other fronts.

²⁰INCOME

The US Central Intelligence Agency (CIA) reports that in 2005 Uganda's gross domestic product (GDP) was estimated at \$46.0 billion. The CIA defines GDP as the value of all final goods and services produced within a nation in a given year and computed on the basis of purchasing power parity (PPP) rather than value as measured on the basis of the rate of exchange based on current dollars. The per capita GDP was estimated at \$1,700. The annual

growth rate of GDP was estimated at 9%. The average inflation rate in 2005 was 9.7%. It was estimated that agriculture accounted for 31.1% of GDP, industry 22.2%, and services 46.9%.

According to the World Bank, in 2003 remittances from citizens working abroad totaled \$295 million or about \$12 per capita and accounted for approximately 4.7% of GDP. Foreign aid receipts amounted to \$959 million or about \$38 per capita and accounted for approximately 15.6% of the gross national income (GNI).

The World Bank reports that in 2003 household consumption in Uganda totaled \$4.92 billion or about \$195 per capita based on a GDP of \$6.3 billion, measured in current dollars rather than PPP. Household consumption includes expenditures of individuals, households, and nongovernmental organizations on goods and services, excluding purchases of dwellings. It was estimated that for the period 1990 to 2003 household consumption grew at an average annual rate of 6.0%. It was estimated that in 2001 about 35% of the population had incomes below the poverty line.

²¹LABOR

Uganda's workforce in 2005 was estimated at 13.17 million. As of 2003, agriculture accounted for the majority of the country's workforce at 69.1%, followed by the services sector at 23.1%, industry at 7.6% and undefined occupations for the remainder. A 2003 survey of the Ugandan workforce gave an unemployment rate for that year of 3.2%.

The Uganda Trade Union Congress was dissolved in 1973 and replaced by the National Organization of Trade Unions, which remains the largest labor federation. NOTU is independent of the government but has little influence in the economy since it claims only about 5% of the workforce. Strikes are permitted by law but are greatly restricted by lengthy and complicated procedures.

The minimum working age is 18 but many children work out of economic necessity and because school fees are so high. A large percentage of under-18 children do not attend school. Most children work in the informal sector. In 2002, the legal minimum wage remained at a level set in the early 1960s, at \$3.50 per month. Wage earners are an extremely small percentage of the workforce. In this sector, the workweek is set at 40 hours. Most workers supplement their income with second jobs and family farming. Occupational safety regulations have existed since 1954 but the government lacks the resources to implement them.

²²AGRICULTURE

Uganda's economy is predominantly agrarian; 32% of the GDP, 70% of the employed labor force, and 40% of export earnings are derived from the agricultural sector. A total of 7,350,000 hectares (18,162,000 acres), or 37% of the land area, is under cultivation. Subsistence production remains the pattern; 70% of the area under cultivation is used to produce locally consumed food crops. Women provide over half of agricultural labor, traditionally focusing on food rather than cash crop production. The monetary value of market crops is exceeded by the estimated value of subsistence agriculture. Plantains, cassava, sweet potatoes, and bananas are the major food crops. In 2004, food production estimates included plantains, 9.9 million tons; cassava, 5.5 million tons; sweet potatoes, 2.6 million tons; bananas, 615,000 tons; millet, 700,000

tons; corn, 1,350,000 tons; sorghum, 420,000 tons; beans, 545,000 tons; and potatoes, 573,000 tons.

Coffee is still an important export earner for Uganda, with receipts in 2004 at \$124.2 million, 35% of agricultural exports. Production of robusta, which was cultivated by the Baganda before the arrival of the Arabs and British, and some arabica varieties of coffee provides the most important single source of income for more than one million Ugandan farmers and is the principal earner of foreign exchange. Export crop production reached a peak in 1969. Estimated production of major cash crops in 2004 included coffee, 186,000 tons; cotton (lint), 22,200 tons; tea, 36,000 tons; sugarcane, 1,600,000 tons; and tobacco, 33,000 tons. Roses and carnations are grown for export to Europe.

²³ANIMAL HUSBANDRY

Uganda had an estimated 6.1 million head of cattle; 7.7 million goats; 1.15 million sheep; and 1.3 million hogs in 2005, as well as about 33 million chickens. Meat production in 2005 was an estimated 256,000 tons, 23% pork. The tsetse fly, which infests about 30% of Uganda, limits livestock production, and cattle rustling remains a problem. The livestock sector had been disrupted by armed rebels, but the United Nations, the EU, Denmark, and several international development banks are contributing to its revitalization.

²⁴FISHING

Many persons find employment in fishing and the marketing of fish, and many fishermen sell their catch to the main distribution centers. Most fish are caught from dugouts or hand-propelled canoes. Lake Victoria and Lake Kyoga are the major commercial fishing areas; Nile perch and Nile tilapia are the most abundant species. In 2003, the total catch was estimated at 245,431 tons. The fishing industry has benefited from a large ice-making plant at Soroti.

²⁵FORESTRY

Forests cover 4,190,000 hectares (10,353,000 acres), or 21% of the land area. About half of the forested area is savanna woodland. In 2000, production of roundwood was estimated at 39.4 million cu m (139 billion cu ft). About 92% was used for fuel.

²⁶MINING

Mining and quarrying in fiscal year 2002/2003 accounted for 1% of Uganda's gross domestic product (GDP), which grew by 4.7% in 2002/2003 and 6.8% in 2002/2001. Gold accounted for 13% of Uganda's exports by value in 2002. In recent years, Uganda has been known to produce cobalt (95% of which was exported), limonite and other iron ore, niobium, steel, tantalum, tin, tungsten, apatite, gypsum, kaolin, brick clays and other clays, hydrated lime, quicklime, limestone, pozzolanic materials (used for pozzolanic cement), and salt (by evaporation of lakes and brine wells).

Mine gold output (metal content) in 2003 was estimated at 5 kg, up from 3 kg in 2002. Gold production began in 1992. Limestone output, in 2003 was estimated at 226,408 metric tons, up from 140,022 metric tons in 2002. Limestone resources at the largest deposits—Hima, Tororo Hill, and Bukiribo—totaled 46.1 million tons. Output of hydraulic cement in 2003 was estimated at 505,000 tons, down slightly from 505,959 metric tons in 2002; and colum-

bite-tantalite ore and concentrate (gross weight) was estimated at 7,200 kg. In addition, Uganda presumably produced copper content of slag, corundum, garnet, gemstones, gravel, marble, ruby, sand, and vermiculite. No wolfram was produced in 2003. Extraction of copper was halted in 1980.

The Namekhela high-quality vermiculite deposit had resources of 5 million tons. Pyrochlore resources amounted to 6 million tons. Iron ore resources in Sukulu were 45.7 million tons at an average grade of 62% iron; the Muko deposit, worked by artisanal miners, contained 30 million tons at a grade 61–67% iron; and there were additional resources at Kyanyamuzinda, Metuli, Mugabuzi, and Wambogwe. Inferred resources of wolframite were 20 million tons; gypsum deposits totaled 5.5 million tons; marble resources, 10 million tons; the Sukulu phosphate deposit had resources of 230 million tons; and there were occurrences of silica sand deposits. The abandoned Kilembe copper mine had proven reserves of 5 million tons, and its tailings contained 5.5 million tons. A pilot study in 1991 attempted to process the tailings for cobalt and copper, using a natural strain of bacteria to separate the cobalt metal.

The United Nations Security Council accused Ugandan government officials, military officers, and businessmen of illegally exploiting columbium, diamonds, gold, and tantalum from Democratic Republic of the Congo; the Ugandan government denied the accusations.

²⁷ENERGY AND POWER

Uganda has no known reserves of crude oil, natural gas or coal, nor any refining capacity.

Uganda must import all the petroleum products, natural gas or coal that it consumes. In 2002, demand and imports of refined petroleum products each averaged 9,920 barrels per day. There were no recorded imports of natural gas or coal, nor any demand for either in that year.

Uganda's electric power generating capacity is almost entirely hydroelectric. In 2002, electric generating capacity totaled 0.303 million kW, with conventional thermal capacity accounting for 0.003 million kW. Electric power output that year totaled 1.675 billion kWh, with 1.668 billion kWh from hydroelectric sources and 0.007 billion kWh from fossil fueled plants. Demand for electric power in 2002 totaled 1.413 billion kWh. Only an estimated 3–5% of the population has access to electricity. Fuel wood and charcoal supply 95% of required energy.

²⁸INDUSTRY

Production of most industrial products declined in 1973, largely because of the expulsion of skilled Asian personnel. A precipitous decline followed, with output in 1985 little more than a third of the postindependence peak levels of 1970–72. As of 2002, however, growth over the past decade had occurred in manufacturing and construction, among other sectors, and the size of the Ugandan economy had doubled. Industrial contribution to GDP was 21% in 2004. The agricultural industry produces cotton, coffee, tea, sugar, tobacco, edible oils, and dairy products. Ugandan industrial production also includes grain milling, brewing, vehicle assembly, textiles, steel, metal products, cement, soap, shoes, animal feed, fertilizers, paint, and matches.

The textile industry suffers from a lack of skilled labor but is being encouraged by funds from the EU and the Arab Develop-

ment Bank. General Motors is assembling vehicles in Uganda, and Lonrho has returned to manage its previously owned brewery, to build an oil pipeline, and to join in agricultural marketing efforts. Coca-Cola, Pepsi, and Schweppes are producing soft drinks. A tannery will make Uganda self-sufficient in leather products. Batteries, canned foods, pharmaceuticals, and salt are among the other products being produced in Uganda's industrial sector.

In 2002, the country planned to build from one to three hydroelectric projects along the Nile River, and this and other infrastructure projects fueled the construction industry.

²⁹SCIENCE AND TECHNOLOGY

Uganda has a medical association, a child malnutrition unit, an agriculture research institute, a forestry research center, and a cotton research station in Kampala. An animal health research center and the Geological Survey and Mines Department are in Entebbe. Makerere University (founded originally in 1922 as a technical school at Kampala) has faculties of science, agriculture and forestry, technology, medicine, and veterinary science. Uganda Polytechnic Kyambogo (founded in 1954 at Kampala) has 1,000 students. Mbarara University of Science and Technology (founded in 1989) has faculties of medicine and science education.

In 1987–97, science and engineering students accounted for 17% of college and university enrollments. In 2001 expenditures on research and development (R&D) totaled \$259.438 million, or 0.82% of GDP. In 2000 (the latest year for which data was available), foreign sources accounted for the overwhelming majority of R&D spending at 90.3%, followed by government sources at 6.6%, the domestic business sector at 2.2%, higher education at 0.6%, and private nonprofit organizations at 0.3%. As of 2001, there were 25 researchers and 15 technicians engaged in R&D per million people. High technology exports in 2002 totaled \$4 million, accounting for 12% of the country's manufactured exports.

³⁰DOMESTIC TRADE

Most retail trade is accomplished through small shops supplied by small distributors. Consumer products are priced based on what the market will bear. Kampala is Uganda's main commercial center, but many concerns have their headquarters or regional offices in Nairobi, Kenya. Bootlegging of cassettes and videos is common. The market for smuggled goods, including fuel, clothing, electronics and other consumer goods, is rather large. English is the business language, although Swahili is often spoken as well. Products are marketed through radio and television advertising.

Business hours are from 8 or 8:15 AM to 12:30 PM and from 2 to 5 PM. Shops close on Sundays. Banking hours are 8:30 AM to 12:30 PM, Monday–Friday.

³¹FOREIGN TRADE

Principal imports in 2005 included machinery equipment, iron, steel, vehicles and accessories, chemical and related products, medical supplies, petroleum and related products, vegetable products, animal fats and oil. Traditionally, coffee accounted for nearly a third (31%) of Uganda's export commodities. For example in 2005 the big four exports were coffee (41%), fish (34%), cotton (13%), and tea (12%). Other exports include gold and tobacco.

Uganda exports most of its goods to Belgium, Netherlands, the United States, Germany and Spain while most of its imports come

Principal Trading Partners – Uganda (2003)

(In millions of US dollars)

Country	Exports	Imports	Balance
World	164.6	1,375.1	-1,210.5
Switzerland-Liechtenstein	30.9	7.1	23.8
Kenya	17.7	357.3	-339.6
Netherlands	15.3	25.0	-9.7
United Kingdom	12.7	86.4	-73.7
Germany	7.4	39.2	-31.8
Belgium	7.1	23.1	-16.0
United Arab Emirates	6.6	80.4	-73.8
Congo (DROC)	6.3		6.3
France-Monaco	5.5	15.7	-10.2
Rwanda	5.2		5.2

(...) data not available or not significant.

SOURCE: 2003 International Trade Statistics Yearbook, New York: United Nations, 2004.

from Kenya, the United Kingdom, China and Japan. Principal trading partners for exports in 2004 as a percent of total exports were as follows: Netherlands (15.8%), Belgium (10.2%), the United States, (9.0%), Germany (7.8%), and Spain (6.6%). Principal trading partners for imports in 2004 as a percent of total imports were as follows: Kenya (44.6%), South Africa (6.6%), India (5.6%), the United Kingdom (5.3%), and China (4.5%).

³²BALANCE OF PAYMENTS

Uganda had a favorable balance of payments in the 1930s and throughout the postwar years—an unusual feature in an underdeveloped country. The favorable balance with the rest of the world, however, was diminished by deficits in trade with Kenya and Tanzania following independence. Uganda's payments position declined during the 1960s, and during the 1970s, years of deficit out-

In millions of US dollars)		
Current Account		-377.
Balance on goods	692.9	
Imports	-1,255.9	
Exports	563.0	
Balance on services	-214.3	
Balance on income	-175.5	
Current transfers	705.3	
Capital Account		
Financial Account		421.
Direct investment abroad		
Direct investment in Uganda	194.2	
Portfolio investment assets		
Portfolio investment liabilities	20.8	
Financial derivatives		
Other investment assets	-39.7	
Other investment liabilities	246.0	
Net Errors and Omissions		-10.
Reserves and Related Items		-33.0
) data not available or not significa	ant.	

numbered those of surplus; moreover, the deficits were larger than the surpluses. Poor trade performances and mounting debt service led to a loss of reserves in the 1980s. From 1986 to 1990, merchandise exports fell by 56% (due largely to plummeting coffee prices), while merchandise imports increased by 30%, so that the trade deficit widened rapidly from \$69 million to \$440 million in just a few years. Trade deficits continued through the 1990s. Low levels of foreign investment, coupled with weak coffee exports, led to a decline in foreign exchange reserves and a deteriorating balance of payments position in the early 2000s.

The Economist Intelligence Unit reported that in 2005 the purchasing power parity of Uganda's exports was \$791.1 million while imports totaled \$1.608 billion resulting in a trade deficit of \$816.9 million.

33BANKING AND SECURITIES

The Bank of Uganda was established on 16 May 1966 as the bank of issue, undertaking the function previously served by the East African Currency Board in Nairobi. The government-owned Uganda Commercial Bank (UCB) provided a full commercial banking service, complementary to and in competition with other commercial banks in the country. Uganda was rocked by a banking scandal in 1989. Lack of public confidence in the system was compounded by a prolonged period of high inflation, which caused rapid erosion in the value of money, and by the liquidity and insolvency problems of some banks. These problems remained unresolved through the 1990s.

In 1998, the financial sector included the Bank of Uganda together with 18 commercial banks and 2 development banks. In addition to the UCB, major commercial banks included Crane Bank Limited, Stanbic, Bank of Baroda, Standard Chartered Bank, Nile Bank, and Barclays Bank. The Uganda Development Bank is a government bank that channels long-term loans from foreign sources to Ugandan businesses. The East African Development Bank, the last remnant of the defunct East African Community, obtains funds from abroad for Kenya, Tanzania, and Uganda.

The International Monetary Fund reports that in 2001, currency and demand deposits—an aggregate commonly known as M1—were equal to \$517.6 million. In that same year, M2—an aggregate equal to M1 plus savings deposits, small time deposits, and money market mutual funds—was \$938.8 million. The discount rate, the interest rate at which the central bank lends to financial institutions in the short term, was 9%.

The government supported the establishment of a stock exchange in Kampala, and it inaugurated the Capital Markets Authority in 1995/96. The initial stage of capital market development concentrated on the interbank market and the sale of treasury bills, which the Bank of Uganda started selling in 1992 at weekly auctions. The exchange was officially opened in 1997, but in 1999, had not been active since inception.

³⁴INSURANCE

As of 1997, the government-owned National Insurance Corp. of Uganda, the Uganda American Insurance Co., and the East Africa General Insurance Co. were doing business in Uganda. Some 27 insurance companies were operating in Uganda in 1998.

(In billions of shillings, budgetary central government figures)		
Revenue and Grants	2,014.8	100.0%
Tax revenue	1,212.3	60.2%
Social contributions		
Grants	761	37.8%
Other revenue	41.4	2.1%
Expenditures	2,483.2	100.0%
General public services		
Defense		
Public order and safety		
Economic affairs		
Environmental protection		
Housing and community amenities		
Health		
Recreational, culture, and religion		
Education		
Social protection	***	
() data not available or not significant.		

³⁵PUBLIC FINANCE

The fiscal year runs from 1 July to 30 June. The main sources of government revenue are the export duties on coffee and cotton, import duties, income and profit taxes, excise taxes, and sales taxes. Deficits are chronic. Over half of public monies comes from foreign aid.

The US Central Intelligence Agency (CIA) estimated that in 2005 Uganda's central government took in revenues of approximately \$1.8 billion and had expenditures of \$1.9 billion. Revenues minus expenditures totaled approximately -\$59 million. Public debt in 2005 amounted to 62.8% of GDP. Total external debt was \$4.949 billion.

The International Monetary Fund (IMF) reported that in 2002, the most recent year for which it had data, budgetary central government revenues were NUSH2,014.8 billion and expenditures were NUSH2,483.2 billion. The value of revenues in US dollars was us\$1.12 million and expenditures us\$1.38 million, based on a principal exchange rate for 2002 of us\$1 = NUSH1,797.6 as reported by the IMF.

³⁶TAXATION

Individual income is taxed progressively at rates ranging from 4–15% for residents, and 15–20% for nonresidents. For the year ending 30 June 2005, corporate income was taxed at 30%, while mining companies were subject to a tax rate ranging from 25–45%, based on the level of profits. Capital gains are taxed at the corporate rate and are applied only to business assets. Generally, dividends, interest income, royalties and management fees are subject to a 15% withholding tax. Social security taxes are paid by both employers and employees.

A value-added tax (VAT) is set at 17%. The tax holiday for foreign investments was eliminated in 1997, replaced with accelerated appreciation schedules.

³⁷CUSTOMS AND DUTIES

All imports and exports require licenses. As a party to the Lomé Convention, Uganda benefits from EU tariff preferences for its goods. Import duties are levied at 15%. Excise surcharges are set at 10%. Reductions were planned for 1999 to 2000.

Items that cannot be exported without permission from Uganda include scrap iron, wood charcoal, timber, coffee husks, fresh fish, and game trophies. Other restrictions exist when importing medications, firearms, live animals, endangered species, second-hand clothing, explosives, and plants; and when exporting minerals, fruit, and hides and skins. Prohibited imports include pornographic materials and used tires.

³⁸ FOREIGN INVESTMENT

A large number of Asian Ugandan companies were expropriated in 1972. A 1982 law provided for restoration of expropriated property to Asians who returned and for compensation to those who did not; a number of large Asian-owned enterprises resumed operations in 1986 as joint ventures, in which the government held 51% ownership. The United Kingdom group Mitchell Cotts also regained its nationalized property by participating in a similar joint venture. Further measures were taken in 1991 to recompense Asian Ugandans, and a new investment code designed to protect foreigners was issued in 1990. Ugandan law still allows for expropriation for public purposes, but investors are guaranteed compensation within 12 months. The Ugandan government has made attracting foreign investment a central part of its policy, and the Uganda Investment Authority has reported that the country has moved from 161 to 82 on a world ranking of average FDI per capita in the period 1990 to 2000. Most FDI inflows have come from expatriate Asians investing in repatriated property. Other investors are deterred by pervasive corruption. On Transparency International's 2002 listing of countries according to its Corruption Perception Index (CPI), Uganda was ninth from the bottom of 102 countries, scoring 2.1 on the 10-point index. Corruption infected the privatization process, which had greatly slowed in 2002 due to a lack of transparency, rampant asset stripping, and the failures of a number of negotiations.

From 1998 to 2001, the average annual inflow of foreign direct investment (FDI) held rather steady at approximately \$229 million a year, peaking in 2000 at \$275 million. From 2000–2004 FDI averaged \$231 million with the year 2004 registering \$237 million.

Foreign investors include those from the United Kingdom, India, Kenya and South Africa. Foreign companies operating in Uganda in 2005 included Pepsi, Coca-Cola, Caltex, Sheraton, Starcom, Citibank, Xerox, Cargill, AES, Colgate Palmolive, Swift Global, IBM, Hewlett-Packard, GM, Ford, Ernst and Young, Price-Waterhouse-Coopers, Deloitte and Touche, and Caterpillar.

³⁹ECONOMIC DEVELOPMENT

Uganda's economic development policy for the early 1990s was outlined in the Economic Recovery Program for 1988–92. State investment was lowered by 42% from the previous plan and the export sector was to be revived, particularly the nontraditional export sector. The investment budget was divided equally among the

transport and communications sector, social infrastructure, agriculture, and the industry and tourism sector.

Inflation, which ran at 240% in 1987 and 42% in mid-1992, was under 5% for 1998. This was further reduced to -0.3% in 2002 but was estimated to have risen to 9.7% in 2005. Nevertheless, a slow-down in privatization, low interest in foreign investment, and sustained but limited growth dimmed the prospects for economic development.

In 2000, Uganda became eligible for \$1.3 billion in debt service relief under the International Monetary Fund (IMF)/World Bank Heavily Indebted Poor Countries (HIPC) initiative. In 2002, the IMF approved a three-year \$17.8 million Poverty Reduction and Growth Facility (PRGF) Arrangement for Uganda, which was due to expire in September 2005. Political instability and poor economic management have stinted economic development, although gross domestic product (GDP) growth stood at 5.5% in 2005. The government was implementing a Poverty Eradication Action Plan (PEAP) in 2003, with the goal of reducing the incidence of poverty to less than 10% of the population by 2017. The Economist Intelligence Unit reported that the latest IMF review in 2005 of Uganda's poverty reduction and growth facility (PRGF) was broadly positive. The government has published a new poverty eradication and action plan (PEAP). There were, however, a number of weaknesses in the PEAP, such as how high levels of donor inflows could be better managed.

⁴⁰SOCIAL DEVELOPMENT

A social security system was introduced in 1967 and amended in 1985. This program provides old-age and disability pensions for employees of firms with five or more workers. Voluntary coverage is available. Retirement benefits amount to total employee and employer contributions plus interest, payable in a lump sum. Work injury benefits are provided for all workers and is funded by the employer.

Women are accorded equal rights by law, but tradition limits their exercise of them. Under customary law, women may not own or inherit property and are not entitled to custody of their children after divorce. The children of Ugandan women married to foreigners are not entitled to Ugandan citizenship. This stipulation does not apply to Ugandan men married to foreigners. Domestic abuse and violence against women is common. According to a 2003 study, one in three women were victims of domestic abuse. There are still reports of abduction and rape to obtain wives, and in 2004, thousands of women were raped by rebel forces. Female genital mutilation is practiced by several ethnic groups. Child labor is common.

The human rights situation in Uganda has improved in a few areas, but serious violations persisted, including excessive force by security forces, incommunicado detention, and prolonged pretrial detention. Prison conditions are very poor.

⁴¹HEALTH

Although medical treatment in government hospitals and dispensaries is free, facilities deteriorated greatly under Amin's rule. Following the 1978–79 war of liberation, many hospitals were left without medicine or beds. A new government health care policy in 1993 outlined goals for restoration of a cohesive network of health care services. As of 2000, however, Uganda's health indica-

tors were still poor, even in comparison with those of other African countries. Containment of serious diseases, such as cholera, dysentery, tuberculosis, malaria, schistosomiasis, sleeping sickness, typhus, and leprosy, has been made difficult by poor sanitation and unclean water. Other barriers to health care access for the rural poor were distance from providers, cost of services, and inadequate quality of health care. Less than half the population lives within 5 km (3 mi) of a health care facility. An estimated 71% of the population had access to health care services. The most serious obstacle to health has arisen from nutritional deficiencies, particularly among children. The goiter rate was 75 per 100 school-age children. Approximately 50% of the population had access to safe drinking water and 75% had adequate sanitation. As of 2004, it was estimated that there were fewer than 5 physicians per 100,000 people. There were fewer than 6 nurses per 100,000 population, and even fewer midwives. Total health care expenditure was estimated at 5.9% of GDP.

Planned health care projects in the 1990s included: rehabilitation of buildings, equipment, fittings, and services; institutional support and training; designs for five district hospitals and 10 rural centers; and a mental health rehabilitation study. Malaria remains the country's most serious health threat, even more so than AIDS. Venereal disease continues to be a problem in the adult population and AIDS became a severe problem in the 1980s, with an estimated 800,000 Ugandans HIV-positive in 1989. The country plans to focus on health care awareness and education—in particular, family planning and AIDS. Prevention strategies that change high-risk sexual behavior have had a direct impact on HIV infection rates in Uganda. The HIV/AIDS prevalence was 4.10 per 100 adults in 2003. As of 2004, there were approximately 530,000 people living with HIV/AIDS in the country. There were an estimated 78,000 deaths from AIDS in 2003.

The life expectancy was only 51.59 years in 2005. The infant mortality rate that year was 67.83 per 1,000 live births. Only 15% of married women ages 15–44 used any form of contraception. As of 2002, the crude birth rate and overall mortality rate were estimated at, respectively, 47.2 and 17.5 per 1,000 people. Immunization rates for children up to one year old were high: tuberculosis, 84%; diphtheria, pertussis, and tetanus, 58%; polio, 59%; and measles, 60%. Commonly reported diseases were guinea worm, measles, and tuberculosis.

⁴²HOUSING

Most of the inhabitants live in thatched huts with mud and wattle walls, but styles of building vary from group to group. Even in rural areas, however, corrugated iron is used extensively as a roofing material. In urban centers, sun-baked mud bricks, concrete blocks, and even fired bricks were encouraged by the government, which was responsible for a number of housing schemes prior to the Amin era. In that period, housing was neglected and there was considerable damage to the nation's housing stock during the 1978–79 war.

The National Housing and Construction Corp., a government agency founded in 1964, builds residential housing and has sponsored a number of developments in recent years. One of its newest projects is called the Growing House. The Growing House is a basic, one-bedroom detached house that is ready for immediate oc-

cupation but is designed for easy expansion by the owner, as their own financial situation allows.

For 1980–88, the total number of housing units was 3.1 million with 5.1 people per dwelling. At the 2002 census, there were 5,126,558 housing units nationwide. At least 71% of all units were considered to be temporary structures. Another 11% were semipermanent structures. About 78% of all housing was owner occupied. Only 11% of all houses had access to piped drinking water. Only 5.7% had a water source on the premises; 21.9% of the population relied on water sources that are 1 km (0.62 miles) or further from their home. Only 1.7% of all dwellings had flush toilets; 63.6% of all households used pit latrines. The average household had 4.7 members.

⁴³EDUCATION

The school system generally comprises a seven-year primary course, a four-year junior secondary course, and a two-year senior secondary course for those who qualify. Those who do not choose to attend general secondary schools may attend technical schools for three years. Agricultural studies are compulsory in all secondary programs. Many of the senior schools are boarding establishments, and bursaries are available from local authorities and various groups for qualified candidates unable to pay the fees. Primary schools are financed from central government grants, local government funds, and fees from pupils. In 1997, the government eliminated fees for education and introduced universal primary education made possible by IMF debt relief. All senior secondary schools, technical schools, and training colleges receive direct grants-in-aid. The academic year runs from October to July.

In 2001, about 4% of children between the ages of four and five were enrolled in some type of preschool program. Primary school enrollment in 1995 was estimated at about 87% of age-eligible students. In 2003, secondary school enrollment was about 16% of age-eligible students. It is estimated that about 63.4% of all students complete their primary education. The student-to-teacher ratio for primary school was at about 59:1 in 2000; the ratio for secondary school was about 18:1.

The University College of East Africa (founded 1921), became Makerere University in 1970. Situated on the outskirts of Kampala, it prepares students for degrees in the arts, sciences, and agriculture and for advanced diplomas in medicine, education, engineering, law, and veterinary science. Other universities include Mbale Islamic University and the Mbarara University of Science and Technology. There are also a number of religious colleges, 5 commercial colleges, 52 technical schools, and 71 colleges for teachers. In 2003, it was estimated that about 3% of the tertiary age population were enrolled in tertiary education programs. The adult literacy rate for 2004 was estimated at about 68.9%, with 78.8% for men and 59.2% for women.

As of 2003, public expenditure on education was estimated at 2.5% of GDP.

⁴⁴LIBRARIES AND MUSEUMS

Makerere University has the largest and most comprehensive library in East Africa. It consists of a central library with over 566,000 volumes, which functions as the National Reference Library, and the Albert Cook Library of Medicine with over 55,000 volumes, which functions as the National Library of Medicine.

The university also has specialized libraries in the fields of technology, education, social sciences, and farm management. The Public Libraries Board, founded in 1964, administers the Uganda Library Service, with 20 branches and 160,000 volumes.

The Uganda Museum, founded in 1908 on the outskirts of Kampala, contains an excellent anthropological collection. The museum conducts a regular education service in collaboration with the Uganda Society. It has a fine collection of East African musical instruments and a growing collection of archaeological specimens. The Zoological Museum at Makerere University has a collection of rock fossils, birds, and mammals indigenous to Uganda, and the university's geology department has natural history collections. Entebbe has botanical gardens, a zoo, an aquarium, and a game and fisheries museum. There are also two fine arts museums in Kampala, regional folk museums at Kabale, Mbarara, and Soroti, a variety of agricultural and forestry collections, and three national park museums.

⁴⁵MEDIA

In 2003, there were an estimated two mainline telephones for every 1,000 people. The same year, there were approximately 30 mobile phones in use for every 1,000 people.

Radio Uganda, founded in 1954, controls the only national radio broadcasting station in the country, broadcasting daily in 22 languages, including English, French, Swahili, and local languages. In 2004, there were about 60 local and regional radio stations that were privately owned. Uganda television sponsors a public broadcasting station with programming in English, Swahili, and Luganda. In 2001, there were about eight television stations. In 2003, there were an estimated 122 radios and 18 television sets for every 1,000 people. The same year, there were four personal computers for every 1,000 people and five of every 1,000 people had access to the Internet. There were two secure Internet servers in the country in 2004.

The government-operated *New Vision*, with a 2002 circulation of 40,000 is published in English in Kampala. Two other major dailies published in Kampala are *The Monitor* (in English, 34,000) and *Munno* (in Luganda, 15,000).

The constitution provides for free speech and a free press; however, the government is said at times to restrict these rights in practice. The occasional use of sedition laws and imprisonment of some members of the media lead to the general practice of self-censorship.

⁴⁶ORGANIZATIONS

There is a National Chamber of Commerce and Industry and an employers' federation. The cooperative movement is extensive. The Uganda Manufacturers Association sponsors an annual international trade fair in Kampala held in early October.

The Uganda Society is the oldest and most prominent cultural organization. The Uganda National Council for Science and Technology was established in 1990 to promote interest, education, and research in various branches of science. There are several professional organizations that also promote education and research in specialized fields of science and technology, such as the Uganda Medical Association.

There are a number of women's rights groups, including the Committee for the Advancement of Women of the Bahai's of Uganda, the National Association of Women Organizations of Uganda, the Uganda Association of University Women, and the multinational African Women's Leadership Institute. National youth organizations include Boy's Brigade of Uganda, the Uganda Scouts Association, Uganda Girl Guides, Junior Chamber, and YMCA/YWCA. The Mukono Multi-Purpose Youth Organization promotes programs for the health and well-being of youth, particularly those in rural areas. The National Council of Sports is active in promoting amateur athletics programs.

The African Medical and Research Foundation is dedicated to public health issues. The Minsaki Katende Foundation, founded in 2003, serves as a national HIV/AIDS support organization and provides programs for orphans and the disabled. There are national chapters of the Red Cross Society, UNICEF, Habitat for Humanity, and Caritas.

⁴⁷TOURISM, TRAVEL, AND RECREATION

Wildlife, the major tourist attraction, includes the endangered mountain gorilla as well as many other animal species. There are 10 national parks that spread across Uganda and both sides of the equator, all rich in biodiversity. Tourism facilities are adequate in Kampala but limited in other areas. Hiking in the Virunga Mountains is popular along with white-water rafting, and mountain biking. Tourists require a passport and visa. A vaccination against yellow fever is required to enter Uganda.

In 2003, about 305,000 tourists visited Uganda, the vast majority from African countries. That same year, tourism expenditure receipts totaled \$221 million. There were 19,385 hotel rooms in 2002, with 29,295 beds.

According to 2004 US Department of State estimates, the daily cost of staying in Kampala was \$293; in Entebbe, \$164; and in other areas, considerably lower.

⁴⁸FAMOUS UGANDANS

Kabaka Mutesa I (r.1856-84) contributed to Uganda's modern development. Sir Apollo Kagwa, chief minister (1890-1926) to Kabaka Mwanga and his successor, Kabaka Daudi Chwa, was one of the dominant figures in Uganda's history. Mukama Kabarega of Bunyoro (r.1896-99) led his people against British and Buganda forces until captured and exiled in 1899; he died in exile in 1923. Apollo Milton Obote (1924–2005), founder of the UPC and prime minister from 1962 to 1966, overthrew the first president, Sir Edward Frederick Mutesa (Kabaka Mutesa II of Buganda, 1924-69), and was himself president of Uganda from 1966 to 1971 and from 1980 to 1985. Maj. Gen. Idi Amin Dada (1925-2003) overthrew Obote in 1971 and led a military government until he was ousted in 1979 by Tanzanian forces and Ugandan rebels. Yoweri Museveni (b.1944), leader of the National Resistance Movement, became president in 1986 with the help of about 2,000 guerrillas recruited among Tutsi refugee families who had fled Rwanda.

⁴⁹DEPENDENCIES

Uganda has no territories or colonies.

⁵⁰BIBLIOGRAPHY

Apter, David Ernest. *The Political Kingdom in Uganda: A Study of Bureaucratic Nationalism*. Portland, Ore.: Frank Cass, 1997.

- Bigsten, Arne and Steve Kayizzi-Mugerwa. *Crisis, Adjustment and Growth in Uganda: A Study of Adaptation in an African Economy.* New York: St. Martin's, 1999.
- Byrnes, Rita M. (ed.). *Uganda: A Country Study*. 2nd ed. Washington, D.C.: Library of Congress, 1992.
- Chrétien, Jean-Pierre. *The Great Lakes of Africa: Two Thousand Years of History*. New York: Zone Books, 2003.
- Guest, Emma. *Children of AIDS: Africa's Orphan Crisis*. Sterling, Va.: Pluto Press, 2001.
- Hansen, Holger Bernt, and Michael Twaddle (eds.). *Developing Uganda*. Athens: Ohio University Press, 1998.

Kaberuka, Will. The Political Economy of Uganda, 1890–1979: A Case Study of Colonialism and Underdevelopment. New York: Vantage Press, 1990.

- McElrath, Karen (ed.). *HIV and AIDS: A Global View*. Westport, Conn.: Greenwood Press, 2002.
- Ofcansky, Thomas P. *Uganda: Tarnished Pearl of Africa*. Boulder, Colo.: Westview, 1996.
- Pirouet, Louise. *Historical Dictionary of Uganda*. Metuchen, N.J.: Scarecrow, 1995.
- Twaddle, Michael. *Kakungulu and the Creation of Uganda*, 1868–1928. Athens: Ohio University Press, 1993.

UNITED KINGDOM AFRICAN DEPENDENCIES

BRITISH INDIAN OCEAN TERRITORY

In November 1965, the United Kingdom created a new colony, the British Indian Ocean Territory, from three island groups (Aldabra, Farquhar, and Des Roches) and the Chagos Archipelago (formerly a dependency of Mauritius). Aldabra, Farquhar, and Des Roches became part of independent Seychelles in 1976.

The chief island of the Chagos Archipelago is Diego Garcia, on which the United States maintains a naval base under an agreement with the British. The expressed intent of the United States to expand its naval base in order to strengthen the US military presence in the Indian Ocean and thereby secure the oil routes from the Persian Gulf was a sensitive international question in the late 1970s and early 1980s.

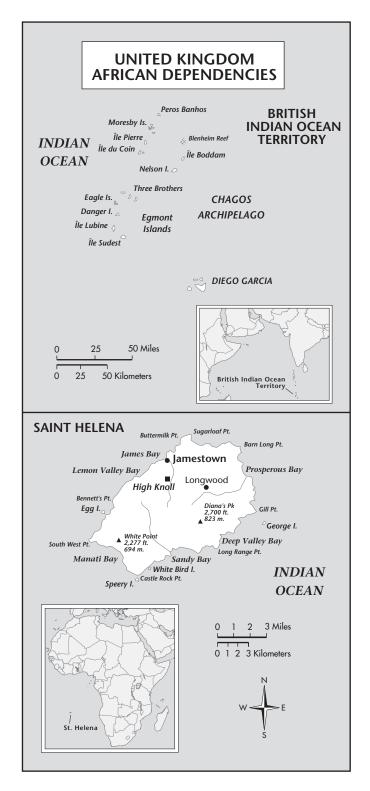
The Chagos Archipelago is located at 6° s and 72° E and covers a total area of 54,400 sq km (21,000 sq mi), although the land area is only 60 sq km (23 sq mi). Diego Garcia is both the largest island (44 sq km/17 sq mi) and the most southerly, lying nearly 1,770 km (1,100 mi) east of Mahé, the main island of the Seychelles; it is also the only populated island in the territory. The military installation there has military personnel and civilian contract employees from the United Kingdom, Mauritius, the Philippines, and the United States. The average temperature on Diego Garcia is 27° c (81° F); annual rainfall ranges from 230–255 cm (90–100 in).

France took possession of the Chagos Archipelago during the 18th century but ceded it to the United Kingdom in 1814. It was administered as a dependency of Mauritius until 1965. Initially the archipelago was exploited for copra by slave laborers from Mauritius; after emancipation in the 19th century, they became contract employees. Some of them, now known as Ilois, stayed on and became permanent residents. The United Kingdom bought the copra plantations from the private owners in 1967 and decided to close them down; some 1,200 Ilois were removed to Mauritius during 1967–73. In 1982, after prolonged negotiation, the United Kingdom granted £4 million to the Ilois on Mauritius, whose government agreed to provide land worth £1 million for their permanent resettlement.

In 1980, the government of Mauritius demanded that Diego Garcia revert to its control, arguing that the United Kingdom had violated an understanding allegedly given in 1967 that the island would not be used as a military base. The UK government denied giving any such assurance. As of 1999, a military installation on Diego Garcia was under joint jurisdiction by the United States and the United Kingdom. In 2000, a British High Court upheld the military status of Diego Garcia. In 2005 there were 1,500 military personnel and 2,000 civilians living on Diego Garcia.

ST. HELENA

St. Helena, a British colony 122 sq km (47 sq mi) in area, is a mountainous island in the South Atlantic Ocean at approximately 16° s and $5^{\circ}45'$ w, about 1,930 km (1,200 mi) from the west coast of Af-



rica. The maximum elevation, at Diana's Peak, is 828 m (2,717 ft). Southeast trade winds give the island a pleasant climate, despite its tropical location. The temperature at Jamestown, the capital, on the north coast, ranges from $18^{\circ}-29^{\circ}$ c (65–85° F); inland, as the elevation rises, temperatures are somewhat cooler. Rainfall ranges to an annual maximum of about 100 cm (40 in). The population, of mixed origin, was estimated at 7,460 in mid-2005; approximately 25% of the population lives in Jamestown. The language is English, and the majority of people are Anglicans.

Jamestown has open anchorages but no port facilities. The St. Helena Shipping Co. provides passenger and cargo service from the United Kingdom and South Africa. As of 2004, there was one airport on the island. St. Helena has 198 km (123 mi) of all-weather roads, 168 km (104 mi) of which have been paved.

Uninhabited when first sighted by the Portuguese navigator João da Nova Castella in 1502, and claimed by the Dutch in 1633, the island was garrisoned in 1659 by the British East India Company, captured by the Dutch in 1673, and retaken that same year by the English. It became famous as the place of Napoleon's exile, from 1815 until his death in 1821, and passed to the crown in 1834.

The island is administered by a governor, with the aid of a Legislative Council that includes, in addition to the governor, the speaker, 3 ex-officio, and 12 elected members. General elections were held in August 2005; Council committees, a majority of whose members belong to the Legislative Council, are appointed by the governor and charged with executive powers and general supervision of government departments. The Supreme Court of St. Helena, headed by a chief justice, has full criminal and civil jurisdiction. Other judicial institutions include a magistrate's court, a small claims court, and a juvenile court.

St. Helena coins of 1, 2, 5, 10, and 50 pence and 1 pound and notes of 5 and 10 pounds are legal tender; their value is on a par with their UK equivalents.

The domestic economy is based on agriculture. The main crops are potatoes, sweet potatoes, corn, and vegetables. St. Helenians also are employed on Ascension and the Falkland Islands. Fish, especially skipjack and tuna, are among St. Helena's primary exports. There are no exploitable minerals, and virtually all timber is imported. St. Helena also imports all of its consumer and capital goods. The United Kingdom, the United States, Tanzania, and South Africa are St. Helena's main trading partners. In 2004, imports were valued at us\$45 million, and exports at us\$19 million; British aid amounted to us\$5.3 million in 1997; total foreign aid in 1995 amounted to us\$12.6 million.

There is an unemployment relief system, and workers' compensation is paid for death or disablement. There is one labor union, the St. Helena General Workers' Union; approximately two-thirds of the labor force works for the government. Health facilities include a hospital of 58 beds as well as facilities for the elderly and the physically and mentally disabled.

The population is entirely literate. Education is free and compulsory between the ages of 5 and 15. A free public library is located in Jamestown, and there are branch libraries in several rural districts. Longwood House, Napoleon's home in exile, is now

French property and a museum. The colony had 2,200 main telephone lines in use in 2002. Cable and Wireless Ltd. provides telegraph communications between St. Helena, Cape Town, and Ascension Island. Radio receivers in use numbered about 3,000 in 1997. The government maintains a radio broadcasting station, a weekly newspaper, and monthly film shows in each district. Television programs are received via satellite and distributed by cable. There were 500 Internet users in 2002.

Dependencies of St. Helena are Tristan da Cunha and Ascension, which are inhabited, and Gough Island, the three Nightingale Islands, and Inaccessible Island, which are not. Tristan da Cunha, at 37°15′ s and 12°30′ w, approximately 2,400 km (1,500 mi) sw of St. Helena, is a partly wooded volcanic island, with an area of 98 sq km (38 sq mi), reaching a maximum elevation of 2,060 m (6,760 ft). Annual rainfall averages 168 cm (66 in) on the coast. The population numbers around 300, nearly all of whom traced their ancestry to members of an English garrison sent to the island in 1816. Communications are limited to a few calls by ships each year and to a wireless station in daily contact with Cape Town. There is also a local broadcasting and radiotelephone service.

A South African rock lobster (crayfish) company operates a fish-freezing factory on the island. This facility replaced a cannery that was destroyed by a volcanic eruption in October 1961 that forced the inhabitants to evacuate the island. They were resettled near Southampton, England, in January 1962. Owing to their previous isolation, however, the islanders were particularly vulnerable to respiratory diseases, and many of them became ill because of the English climate. In March 1963, an advance group returned to Tristan da Cunha to repair some of the damaged property and to plant potatoes, the staple subsistence crop; the remaining islanders returned by the end of the year. With the construction of a harbor, shore fishing has also developed.

An island council consists of an administrator (who also serves as a magistrate), three appointed members, and eight elected members. Considerable revenue is derived from the sale of stamps; however, the fishing industry provides the chief source of livelihood. Development aid ended in 1980, and since then the island has financed its own projects.

Ascension, at 7°56′ s and 14°25′ w, about 1,131 km (703 mi) NW of St. Helena, is a bleak volcanic island with an area of 88 sq km (34 sq mi). The island's highest peak, Green Mountain, is 859 m (2,817 ft) above sea level. Ascension became a dependency of St. Helena in 1922 and is an important telecommunications station. In 1942, during World War II, the United States established an air base on the island. A US National Aeronautics and Space Administration (NASA) tracking station and a British Broadcasting Corp. (BBC) relay station were established in 1966. British forces used the island in 1982 as a staging area for the recovery of the Falkland Islands from Argentine occupation, and a new Royal Air Force camp was completed in 1984. The population of Ascension, excluding British military personnel, totals around 1,100.

Sea turtles come to the island between December and May to lay their eggs. Wild goats and partridges abound. Ascension is the breeding ground of the sooty tern, the "wide-awake bird."



ZAMBIA

Republic of Zambia



CAPITAL: Lusaka

FLAG: The flag is green, with a tricolor of dark red, black, and orange vertical stripes at the lower corner of the fly, topped by a golden flying eagle.

ANTHEM: Stand and Sing for Zambia.

MONETARY UNIT: The kwacha (κ) of 100 ngwee replaced the Zambian pound ($z\epsilon$) on 15 January 1968. There are coins of 1, 2, 5, 10, 20, and 50 ngwee, and notes of 1, 2, 5, 10, 20, 50, 100, and 500 kwacha. κ 1 = \$0.00022 (or \$1 = κ 4,549.58) as of 2005.

WEIGHTS AND MEASURES: The metric system is used.

HOLIDAYS: New Year's Day, 1 January; Youth Day, 11 March; Labor Day, 1 May; African Freedom Day, 24 May; Heroes' Day, 1st Monday after 1st weekend in July; Unity Day, Tuesday after Heroes' Day; Farmers' Day, 5 August; Independence Day, 24 October; Christmas, 25 December. Movable religious holidays include Good Friday and Easter Monday.

TIME: 2 PM = noon GMT.

¹LOCATION, SIZE, AND EXTENT

A landlocked country in south central Africa, Zambia has an area of 752,614 sq km (290,586 sq mi), with a maximum length of 1,206 km (749 mi) E–w and a maximum width of 815 km (506 mi) N–s. Comparatively, the area occupied by Zambia is slightly larger than the state of Texas. Bounded on the NE by Tanzania, on the E by Malawi, on the SE by Mozambique and Zimbabwe, on the s by Zimbabwe, Botswana, and Namibia (South West Africa), on the w by Angola, and on the w and N by the Democratic Republic of the Congo (DROC), Zambia has a total boundary length of 5,664 km (3,519 mi).

Zambia's capital city, Lusaka, is located in the south central part of the country.

²TOPOGRAPHY

Most of the landmass in Zambia is a high plateau lying between 910 and 1,370 m (3,000–4,500 ft) above sea level. In the northeast, the Muchinga Mountains exceed 1,800 m (5,900 ft) in height. Elevations below 610 m (2,000 ft) are encountered in the valleys of the major river systems. Plateau land in the northeastern and eastern parts of the country is broken by the low-lying Luangwa River, and in the western half by the Kafue River. Both rivers are tributaries of the upper Zambezi, the major waterway of the area. The frequent occurrence of rapids and falls prevents through navigation of the Zambezi.

There are three large natural lakes—Bangweulu, Mweru, and Tanganyika—all in the northern area. Lake Tanganyika is the largest with an area of about 12,770 sq km (32,893 sq mi). Lake Bangweulu and the swamps at its southern end cover about 9,840 sq km (3,799 sq mi) and are drained by the Luapula River. Kariba, one of the world's largest manmade lakes, is on the southern bor-

der; it was formed by the impoundment of the Zambezi by the construction of the Kariba Dam.

³CLIMATE

Although Zambia lies within the tropics, much of it has a pleasant climate because of the altitude. Temperatures are highest in the valleys of the Zambezi, Luangwa, and Kafue and by the shores of Lakes Tanganyika, Mweru, and Bangweulu.

There are wide seasonal variations in temperature and rainfall. October is the hottest month. The main rainy season starts in mid-November, with heavy tropical storms lasting well into April. The northern and northwestern provinces have an annual rainfall of about 125 cm (50 in), while areas in the far south have as little as 75 cm (30 in). May to mid-August is the cool season, after which temperatures rise rapidly. September is very dry.

Daytime temperatures may range from 23° to 31° c (73–88°F), dropping at night to as low as 5°C (41°F) in June and July. Lusaka, at 1,250 m (4,100 ft), has an average minimum of 9°C (48°F) and an average maximum of 23°C (73°F) in July, with averages of 17°C (63°F) and 26°C (79°F), respectively, in January; normal annual rainfall is 81 cm (32 in).

⁴FLORA AND FAUNA

Most of the territory is plateau and the prevailing type of vegetation is open woodland or savanna. Acacia and baobab trees, thorn trees and bushes, and tall perennial grasses are widespread, becoming coarser and sparser in the drier areas to the south. To the north and east grows a thin forest. The southwest has forests of Zambian teak (Baikiaea plurijuga).

The national parks and game reserves, such as the Kafue National Park, conserve the wildlife threatened by settlement. The Cookson's wildebeest, Senga Kob, Thornicroft giraffe, and red

lechwe are unique to Zambia. The many varieties of buck include kudu, impala, duiker, and sten. In Luangwa Valley can be found giraffe, zebra, rhinoceros, elephant, baboon, monkey, hyena, wolf, and lion. Among the nocturnal animals are serval and civet cat, genet, and jackal. Other mammals include the honey badger, ant bear, rock rabbit, wart hog, and bush pig.

Zambia has a wealth of bird life, including the eagle, gull, tern, kingfisher, swift, redwing, lark, babbler, sunbird, weaver, red-billed quelea (in Luangwa Valley), stork, goose, plover, skimmer, bee-eater, wagtail, sparrow, swallow, thrush, shrike, nightingale, dove, nightjar, and an occasional ostrich. White pelican, flamingo, heron, ibis, and the crowned crane are found in the game reserves. As of 2002, there were at least 233 species of mammals, 252 species of birds, and over 4,700 species of plants throughout the country.

There are more than 150 recorded species of reptiles, including 78 species of snakes and 66 of lizards. Among them are the crocodile, tortoise, turtle, terrapin, gecko, agama, nonvenomous python, mamba, viper, and adder. The range of species of fish is also wide and includes bream, snoutfish, butterfish, tigerfish, bottlenose, gorgefish, mudfish, catfish, barbel, "vundu," squeaker, whitebait, perch, carp, bass, and "utaka" (of the sardine type). Insect types number in the thousands, and many are peculiar to the area. The Copperbelt region and the swamps of Lake Bangweulu are especially rich in insect life.

⁵ENVIRONMENT

Both traditional and modern farming methods in Zambia involve clearing large areas of forest. As of 1985, the nation had lost 699 sq km (270 sq mi) of forestland, mainly to slash-and-burn agriculture but also to firewood gathering and charcoal production. Consequent erosion results in the loss of up to 3 million tons of topsoil annually. The exclusive cultivation of a single crop on agricultural land and the use of fertilizers threaten the soil and contribute to acidification. The Copperbelt region, Zambia's mineral-extraction and refining center has been polluted by contaminants including acid rain. The buildup of toxins in the soil near many smelters poses a threat to food crops.

Air pollution is caused by vehicle emissions and coal-powered industrial plants. Lack of adequate water-treatment facilities contributes to the prevalence of bilharziasis and other parasitic infections. Water pollution arises from contamination by sewage and toxic industrial chemicals. The nation has 80 cu km of renewable water sources, of which 77% of annual withdrawals is used for farming and 7% for industry. Roughly 90% of Zambia's city dwellers and 36% of the people living in rural areas have access to improved water sources.

Wildlife is endangered in some areas by hunting and poaching, although the National Parks and Wildlife Act (1982) mandates automatic imprisonment for trading illicitly in elephant tusks and rhinoceros horns. According to a 2006 report issued by the International Union for Conservation of Nature and Natural Resources (IUCN), the number of threatened species included 11 types of mammals, 12 species of birds, 1 species of amphibian, 4 types of mollusks, 3 species of other invertebrates, and 8 species of plants. Threatened species include the African wild dog, the black rhinoceros, the Madagascar pond heron, and white-winged crake.

⁶POPULATION

The population of Zambia in 2005 was estimated by the United Nations (UN) at 11,227,000, which placed it at number 73 in population among the 193 nations of the world. In 2005, approximately 3% of the population was over 65 years of age, with another 45% of the population under 15 years of age. There were 100 males for every 100 females in the country. According to the UN, the annual population rate of change for 2005–2010 was expected to be 1.9%, a rate the government viewed as too high. With support from international organizations, the country sought to reduce its fertility rate, which stood at 5.8 births per woman in 2005. The projected population for the year 2025 was 15,798,000. The population density was 15 per sq km (39 per sq mi).

The UN estimated that 35% of the population lived in urban areas in 2005, and that urban areas were growing at an annual rate of 2.32%. The capital city, Lusaka, had a population of 1,394,000 in that year. Population estimates for other cities included Ndola (374,757), Kitwe (363,734), Kabwe (219,600), Chingola (211,755), and Mufulira (204,104). The main urban concentrations were in the Copperbelt mining complex.

The prevalence of HIV/AIDS has had a significant impact on the population of Zambia. The UN estimated that 17% of adults between the ages of 15–49 were living with HIV/AIDS in 2005. The AIDS epidemic causes higher death and infant mortality rates, and lowers life expectancy.

⁷MIGRATION

Before independence, the size of the European population waxed and waned with the fortunes of the mining industry. During the political upheavals of the mid-1960s, many Europeans in the mining industries left Zambia. As of 1999, there were nearly 200,000 refugees in Zambia. Most were from Angola; the rest were from the DROC, Rwanda, Burundi, and other African countries. There were 377,000 migrants living in Zambia in 2000, including refugees. By the end of 2004 there were 17,307 refugees and 84 asylum seekers in Zambia. However, in that same year over 39,000 Angolan refugees had been assisted by the United Nations High Commissioner for Refugees (UNHCR) in Zambia, as well as, over 49,000 refugees from the DROC, and over 3,000 refugees from Rwanda. Also in 2004, 111 Zambians sought asylum in South Africa. The net migration rate in 2005 was estimated as zero migrants per 1,000 population. The government views the migration levels as satisfactory.

⁸ETHNIC GROUPS

The African community, close to 99% of Zambia's total population, is composed of various Bantu groups. (The term "Bantu" refers roughly to all peoples in whose language the root *ntu* means "man.") The Bemba group—37% of the African population—inhabits the Northern and Copperbelt provinces. Other African societies include the Tonga (19%), Lunda (12%), Nyanja (11%), Mambwe (8%), and Lozi or Barotse (7%). In all, there are at least 73 different African societal classifications.

The Europeans, accounting for about 1% of the population, are mainly of British stock, either immigrants or their descen-



LOCATION: 9° to 18° s; 23° to 34° E. BOUNDARY LENGTHS: Tanzania, 338 kilometers (210 miles); Malawi, 837 kilometers (523 miles); Mozambique, 419 kilometers (260 miles); Zimbabwe, 797 kilometers (498 miles); Namibia (Caprivi Strip), 233 kilometers (145 miles); Angola, 1,110 kilometers (690 miles); Democratic Republic of the Congo (DROC), 1,930 kilometers (1,193 miles).

dants from the United Kingdom or South Africa. Other European groups include those of Dutch, Italian, and Greek descent. Counting Asians, mainly migrants from the Indian subcontinent, and people of mixed race, other non-Africans constitute only about 0.2% of the population.

⁹LANGUAGES

Some 80 different languages have been identified, most of them of the Bantu family. For educational and administrative purposes, seven main languages are recognized: Bemba, Lozi, Lunda, Kaonda, Luvale, Tonga, and Nyanja. Bemba, with its various dialects, is widely spoken in northern Zambia and is the lingua franca in the Copperbelt. The Ila and Tonga tongues predominate in the Southern Province. English is the official language.

¹⁰RELIGIONS

An estimated 87% of the population professes some form of Christianity. Another 1% are either Muslim or Hindu. The majority of Christians are either Roman Catholics or Protestants. There has also been a surge in new Pentecostal churches, which have attracted many young followers. Muslims tend to be concentrated in parts of the country where Asians have settled—along the railroad line from Lusaka to Livingstone and in the eastern province.

A 1996 amendment to the constitution declared the country a Christian nation while providing for freedom of religion in practice. Some members of the Muslim community have complained of discrimination since the country was declared a Christian nation. They claim they cannot freely teach and practice Islam; how-

ever, other Muslim organizations state they have not experienced any restrictions on their activities. Religious groups must register with the government in order to operate legally; however, all applications for registration are reportedly approved without discrimination. Various ecumenical groups have formed to promote interfaith dialogue and to discuss national political concerns. These include the Zambia Episcopal Conference, the Christian Council of Zambia, and the Evangelical Fellowship of Zambia.

¹¹TRANSPORTATION

Almost all of Zambia's industries, commercial agriculture, and major cities are located along the rail lines, which are often paralleled by highways. The Zambia Railways system consists of 2,173 km (1,349 mi) of track, all of it narrow gauge. The rail link with the Atlantic via the Katanga and Benguela railways to Lobito Bay in Angola has been affected by instability in Angola since the mid-1970s. Construction began in October 1970 on the Tazara railway, a 1,860-km (1,156-mi) line linking Dar es Salaam in Tanzania with Kapiri Mposhi, north of Lusaka; intended to lessen Zambian dependence on the former white-minority regimes of South Africa and the former Rhodesia (presently Zimbabwe), the line (890 km/553 mi of which is in Zambia) was completed and commissioned in July 1976. Equipment and operational problems have kept the railway from reaching its full potential, however, and rail cargo links with South Africa and Mozambique ports, passing through Zimbabwe, remain important for Zambian commerce.

Zambia had 66,781 km (41,498 mi) of roadway in 2002. The principal routes were: the Great North Road (809 km/503 mi), running from Kapiri Mposhi through Tanzania to Dar es Salaam, with a connecting road in Zambia from Kapiri Mposhi south to Livingstone (Maramba); the Great East Road (586 km/364 mi), from Lusaka to Chipata and thence to the Malawi border, with a connecting road (583 km/362 mi) from Mongu to Lusaka; the Zaire Border Road, from Kapiri Mposhi on the Great North Road through the Copperbelt region to Katanga, DROC; and the Kafue-Harare (Zimbabwe) road. Road services continue to play an important role in transporting copper and general cargo to and from Dar es Salaam. Transport services on the main routes also are provided by the National Transport Corp. of Zambia, the stateowned freight and passenger transport service. The United Bus Co. of Zambia is the largest passenger carrier. In 2003, there were 114,300 registered motor vehicles, including 68,500 passenger

In 2004, there were an estimated 109 airports, but only 10 of which had paved runways as of 2005. Lusaka International is the principal airport. State-owned Zambia Airways is the national airline. Zambia Airways provides international service from Lusaka to several African and European countries, as well as domestic service to 17 Zambian centers. In 2003, about 51,000 passengers were carried on scheduled domestic and international flights.

There are 2,250 km (1,398 mi) of waterways, including Lake Tanganyika, and the Zambezi and Luapula rivers. Mpulungu on Lake Tanganyika is Zambia's only port and receives goods supplied through Tanzania. There are several fishing harbors on Kariba Lake.

¹²HISTORY

The history of Zambia before the 19th century can be studied only through archaeology and oral traditions. Iron working and agriculture were practiced in some parts of Zambia by about AD 100. By AD 900, mining and trading were evident in southern Zambia. Between the 15th century (or possibly earlier) and the 18th century, various groups of Bantu migrants from the southern Congo settled in Zambia. By the beginning of the 19th century, three large-scale political units existed in Zambia, in three different types of geographic environment. On the northeast plateau between the valleys of the Luapula and Luangwa, the Bemba had established a system of chieftainships; the Lunda kingdom of Kazembe was in the Luapula Valley; and the kingdom of the Lozi was in the far west, in the floodplain of the upper Zambezi.

Zambia was affected by two "invasions" in the mid-19th century. Shaka's Zulu empire in South Africa set in motion a series of migrations, commonly referred to as the mfecane; groups of peoples, including the Ngoni, were forced to migrate north across the Zambezi in order to avoid the Zulu raids and conquests. The other invasion came in the form of traders from the north—Nyamwezi, Arabs, and Swahili—drawing Zambia into long-distance trading systems.

The first significant European contact was through Christian missionaries. David Livingstone explored the region near Lake Bangweulu extensively from 1851 to his death in 1873. In 1884, François Coillard, a French Protestant missionary, settled in Barotseland (now the Western Province).

In the 1890s, Cecil Rhodes' British South Africa Company, which had already established itself to the south, extended its charter to the lands north of the Zambezi. From 1891 to the end of 1923, the territory—known as Northern Rhodesia—was ruled by this private company. Efforts to stimulate European settlement were disappointing, since anticipated discoveries of mineral wealth failed to materialize.

In the 1920s, new methods of exploiting the extensive mineral deposits in the Copperbelt region transformed the economic life of the territory. Development of these ore bodies, although hampered by the Great Depression, reversed the roles of the two Rhodesias. Northern Rhodesia, formerly viewed as an economic liability in any projected merger with Southern Rhodesia, now was seen as a source of wealth. European settlements rose rapidly, spurred directly by the requirements of the mining industry and indirectly by the subsequent expansion of the economy.

Before federation in 1953, the political development of the territory focused on two relationships: that of the European settlers with the colonial authorities on the one hand, and that between the settlers and the Africans on the other. The European settler community pressed for a greater voice in the colony's affairs. The major political issue involving the relations between Europeans and Africans concerned the allocation of land. Commissions on land policy designated the areas adjacent to the railway line as crown land. Although there was no legal bar to the acquisition of crown land by Africans, the effect of the arrangement was to exclude them from the commercially most attractive acreage.

In 1953, Northern Rhodesia became a member of the Federation of Rhodesia and Nyasaland. Even though the overwhelming majority of Africans in the territory was opposed to the federal arrangement, the British government decided that Northern Rho-

desia would participate in the federation. In 1960, a royal commission reported that, despite clear economic benefits, the majority of Africans in both Northern Rhodesia and Nyasaland was opposed to the continuance of federation in its present form. In early 1962, Nyasaland's desire to secede from the federation was acknowledged by the British government.

Following its initiation into the federation, the government of Northern Rhodesia underwent constitutional changes, with a growing emphasis on African representation. Africans had not been represented on the Legislative Council until 1948, when two were named to that body. An enlarged Legislative Council, convened in 1954 just after the formation of the federation, included four Africans selected by the African Representative Council. A new constitution, introduced in January 1959, aimed at replacing the council with a political system based on a greater degree of cooperation between the races.

Discussions on a revision of this constitution began in December 1960 but were brought to an early close by disagreement between the European-dominated United Federal Party and the United National Independence Party (UNIP). But agreement was finally reached, and a new constitution came into effect in September 1962. Elections later that year produced an African majority in the Legislative Council, which then called for secession from the federation, full internal self-government under a new constitution, and a new National Assembly based on a broader, more democratic franchise.

The Republic of Zambia is Born

On 31 December 1963, the Federation of Rhodesia and Nyasaland was formally dissolved. On 24 October 1964, Northern Rhodesia became an independent republic, and its name was changed to Zambia. Kenneth Kaunda, the leader of the ruling UNIP, became the nation's first president. Kaunda was reelected in 1969, 1973, 1978, and 1983, surviving a series of coup attempts during 1980–81.

During the 1970s, Zambia played a key role in the movement toward black majority rule in Rhodesia. Zambia's border with Rhodesia was closed from 1973 to 1978 by Kaunda in retaliation for Rhodesian raids into Zambia; the raids were intended to impede the infiltration of Patriotic Front guerrillas into Rhodesia from their Zambian bases. The emergence of independent, black-ruled Zimbabwe eased the political pressure, but a drastic decline of world copper prices in the early 1980s, coupled with a severe drought, left Zambia in a perilous economic position. The continuing civil war in Angola also had repercussions in Zambia, bringing disruption of Zambian trade routes and casualties among Zambians along the border.

A South African air raid near Lusaka on 19 May 1986 was aimed at curbing Zambia's support for black nationalist groups in exile there. Later in the year, Kaunda supported Commonwealth sanctions against South Africa but did not take action himself, since Zambia was heavily dependent on imports from South Africa.

Riots, the worst since independence, broke out on 9 December 1986 in protest against the removal of subsidies for cornmeal, which had caused the price to rise by 120%; 15 people were killed, hundreds were injured, and hundreds of shops were looted. Peace returned two days later when Kaunda restored the subsidy and nationalized the grain-milling industry. He also ruled thenceforth

with state of emergency powers. Reduction in government spending in order to reduce the deficit had been demanded by the International Monetary Fund, along with the devaluation of the currency, as a condition for extending new loans to enable Zambia to pay for essential imports. On 1 May 1987, Kaunda rejected the IMF conditions for a new financing package of about \$300 million. He limited payments on the foreign debt to well under 10% of export earnings and established a new fixed currency rate of eight kwacha to the dollar. This did little to improve the economy or the popularity of Kaunda and UNIP.

By early 1989, Zambia, in consultation with the IMF and the World Bank, developed a new economic reform plan. In early 1991, Zambia qualified for World Bank assistance for the first time since 1987, although this was later suspended. By 1990, a growing opposition to UNIP's monopoly of power had coalesced in the Movement for Multiparty Democracy (MMD). A number of UNIP defectors and major labor leaders came together to pressure Kaunda to hold multiparty elections. In December 1990, after a tumultuous year that included riots in Lusaka and a coup attempt, Kaunda signed legislation ending UNIP's legal monopoly of power.

After difficult negotiations between the government and opposition groups, Zambia enacted a new constitution in August 1991. It enlarged the National Assembly, established an electoral commission, and allowed for more than one presidential candidate. Candidates no longer were required to be UNIP members. In September, Kaunda announced the date for Zambia's first multiparty parliamentary and presidential elections in 19 years. On 31 October and 1 November 1991, the 27-year long state of emergency was terminated. Frederick J. T. Chiluba (MMD) defeated Kaunda, 81% to 15%. The MMD won over 125 of the 150 elected seats in the Assembly. UNIP won 25 seats, although UNIP swept the Eastern Province, winning 19 seats there.

Despite the change of government, the economy still sputtered. Chiluba's austerity measures may have been popular with Zambia's creditors, but not with its people. Likewise, his privatization plans alarmed the unions, his original base of support. Chiluba's MMD in power became autocratic and corrupt. Kaunda, his family, and UNIP officials were harassed. The press began to criticize Chiluba's government and Chiluba lashed back. An Anticorruption Commission investigated three senior cabinet ministers suspected of abuse of office.

UNIP remained the principal target of Chiluba's wrath. In February 1993, a document known as "Operation Zero Option" was leaked to the press. Allegedly written by Kaunda loyalists, it called for a campaign of strikes, riots and crime to destabilize the government. On 4 March 1993, government declared a three-month state of emergency and detained 26 UNIP members, including three of Kaunda's sons. Chiluba lifted the state of emergency on May 25 and released all but eight of the detainees, whom he charged with offenses from treason to possession of seditious documents.

Throughout the 1990s, Zambia continued to face troubles in its attempts to modernize its economy and to reform its political system. Despite liquidation of the government's huge stake in the nation's industrial sector, and implementing a drastic austerity program to reduce its budget deficit, the country saw only marginal growth. Further, despite the promise of fresh beginnings in 1991, the country momentarily reverted to one-party rule under

Chiluba as the MMD fraudulently won huge victories in the November 1996 elections prompting foreign donors to suspend aid payments briefly in early 1997. Subsequently, a campaign mounted by Chiluba and his party to amend the constitution to allow a third term was defeated. In the election of 27 December 2001, Chiluba's handpicked candidate Levy Mwanawasa was elected president with 29% of the vote; the MMD picked up 68 of 150 seats in the National Assembly. The vote was ruled flawed by international and local poll monitors—mainly on grounds of misuse of state funds and vote buying. An opposition petition to the Supreme Court alleged that the elections were rigged.

In an overture for national unity, or perhaps a bid to save his presidency, Mwanawasa named nine opposition members of parliament to his cabinet in February 2003. The move provoked a constitutional crisis when Mwanawasa refused to back down against a High Court ruling that the appointments were unconstitutional. Opposition parties expelled the members of parliament from the National Assembly. Later that month the Supreme Court declined a petition by former president Chiluba seeking immunity from prosecution under the government's anticorruption drive. Chiluba was accused of abuse of office and 60 counts of theft during his ten-years in office. In May 2003, under pressure from church, women's and other civil society groups, Mwanawasa conceded to the formation of a constituent assembly to review the constitution. Civic groups contended that the current document grants the executive far-reaching powers, which groups say is at odds with their vision for a people-driven constitution. Activist opponents of the president's vision for the constitutional review process took to wearing green ribbons and honking their horns on Fridays.

Levy Mwanawasa attempted to root out corruption in Zambia unlike the increasingly apparent corruption of the later years of Frederick Chiluba's time in office. Chiluba was arrested by Mwanawasa's government and charged with several counts of embezzlement and corruption, firmly quashing initial fears that President Mwanawasa would turn a blind eye to the allegations of his predecessor's corrupt practices. However, his early zeal to root out corruption waned, with key witnesses in the Chiluba trial leaving the country. The Constitutional Review Commission set up by Mwanawasa also hit some turbulence, with arguments as to where its findings should be submitted leading to suspicions that he has been trying to manipulate the outcome. Nevertheless, Zambian people view Mwanawasa's rule as a great improvement on Chiluba's corrupt regime.

In recent years, the government has considered participation in a future free trade area as part of the Southern Africa Development Community (SADC) arrangement. Food security and care for AIDS orphans and vulnerable children were also on the policy agenda. The government had also commenced the repatriation of some 5,000 Rwandan refugees. An estimated 1.2 million Zambians are HIV positive, with 21.5% of adults aged between 15 and 49 years infected with the virus. Around 86% of Zambians are classified as poor, which impacts nutritional status. Lingering fallout from crop failures and drought in the sub-region in 2001-2002 required targeted food aid for some 60,000 persons, down from a high of 2.7 million in 2002.

¹³GOVERNMENT

From 1953 to 1963, Northern Rhodesia was a protectorate under the jurisdiction of the British crown, within the Federation of Rhodesia and Nyasaland. On 24 October 1964, it became an independent republic. The constitution of January 1964 was amended in 1968 and in 1972, when it was officially announced that Zambia would become a one-party "participatory democracy," with the sole party the ruling United National Independence Party. A new constitution was drafted and received presidential assent in August 1973.

Under the 1973 constitution, the president of the Republic of Zambia was head of state, commander-in-chief of the armed forces, and president of the UNIP. Once chosen by the ruling party, the president had to be confirmed by a majority of the electorate, but there was no limitation on the length of the president's tenure in office. The prime minister was the leader of government business and an ex officio member of the UNIP Central Committee. As provided in the constitution, the Central Committee consisted of not more than 25 members, 20 to be elected at the party's general conference held every 5 years, and 3 to be nominated by the president, who was also a member. Cabinet decisions were subordinate to those of the UNIP Central Committee. The parliament consisted of the president and a National Assembly of 125 elected members, but all Assembly members had to be UNIP members, and their candidacy had to be approved by the party's Central Committee. The constitution also provided for a House of Chiefs of 27 members. A Bill of Rights guaranteed the fundamental freedom and rights of the individual, but if at any time the president felt the security of the state threatened, he had the power to proclaim a state of emergency. Indeed, Zambians lived under a state of emergency for 27 years.

In August 1991, a new constitution was promulgated. The president is now elected directly by universal suffrage and may serve a maximum of two five-year terms. The National Assembly has 150 directly elected members with up to eight appointed by the president, also for five-year terms. Since 2 January 2002, President Levy Mwanawasa served as head of state with Vice President Enoch Kavindele (4 May 2001) and on 4 October 2004 a new vice president was appointed, Lupando Mwape. The next presidential elections were scheduled for December 2006.

¹⁴POLITICAL PARTIES

African nationalism began to rise in Northern Rhodesia after World War II. African welfare associations, founded before the war, developed rapidly into political organizations. In 1946, representatives from 14 welfare societies formed the Federation of Welfare Societies. In 1948, the federation was reconstituted as the Northern Rhodesia Congress. It became the North Rhodesian African National Congress (ANC) in 1951 under the leadership of Harry Nkumbula. In 1958, dissatisfaction with Nkumbula's leadership gave rise to a breakaway movement led by the party's secretary-general, Kenneth Kaunda. Kaunda formed the Zambia African National Congress, which was declared illegal the following year. In 1960, the United National Independence Party (UNIP) was formed under Kaunda's leadership. UNIP received a majority of the popular votes in the 1962 elections and formed the first

government after independence. The ANC became the chief opposition party.

In 1967, the United Party (UP) was formed by Nalumino Mundia, a Lozi who had been dismissed from the cabinet in 1966. Its support came mainly from Barotseland in the southwest, where the UP promised to restore the power of the chiefs. After violence erupted in the Copperbelt, Kaunda banned the UP as a "threat to public security and peace," and Mundia and his principal officers were arrested. In August 1968, the UP was declared illegal. Mundia was released in 1969, joined the UNIP in 1974, and was named prime minister in 1981.

In the general elections of December 1969, the UNIP won 81 seats in the National Assembly, the ANC 23, and independents 1. Kaunda was reelected president. The elections were followed by violence and political unrest. At the opening of the new Assembly, the speaker refused to recognize the ANC as the official opposition. With the proclamation of a one-party state in December 1972, UNIP became the only legal party in Zambia. The ANC was assimilated into UNIP; the United Progressive Party, formed in August 1971, was summarily disbanded by the government, and its founder, Simon Kapwepwe, briefly arrested.

On 5 December 1973, the first presidential elections held under the new constitution brought the reelection of Kaunda to a third term with 85% of the vote. Voters also filled the 125 elective seats in the National Assembly. In 1975, the UNIP declared its ranks open to former followers of banned parties, but in 1978 candidacy was restricted to those with five years' continuous UNIP membership. National Assembly and presidential elections were held in December 1978, with Kaunda, again unopposed, receiving 80.5% of the vote. In the elections of October 1983, Kaunda's share of the total rose to 93%. A total of 766 candidates ran for the 125 Assembly seats.

After considerable social unrest in 1986 and again in 1990, the Kaunda government came under domestic and international pressure to end UNIP's monopoly in legitimate partisan activity. A Movement for Multiparty Democracy (MMD) was formed and led by trade unionists and defectors from UNIP. Finally, in December 1990, Kaunda signed into law a bill legalizing opposition political parties. In the new constitution adopted in August 1991, candidates are no longer required to belong to UNIP.

These changes paved the way to multiparty presidential and parliamentary elections on 31 October and 1 November 1991, the first in 19 years. The MMD's leader, Frederick Chiluba, easily won the presidency, 81% to 15% for Kaunda. The MMD got 125 seats to 15 for UNIP in the National Assembly. Kaunda and his family were harassed by the MMD, which forced Kaunda to step down as UNIP leader in August 1992. However, he returned a few years later to reclaim UNIP leadership. He briefly considered running on the UNIP ticket in the national presidential elections in 2001.

Since the legalization of multiparty competition, more than 30 parties have operated in the country. Parties include Agenda for Zambia (AZ), Forum for Democracy and Development (FDD), Heritage Party (HP), Progressive Front (PF), Movement for Multiparty Democracy (MMD), National Citizens Coalition (NCC), National Leadership for Development (NLD), National Party (NP), Patriotic Front (PF), Zambian Republican Party (ZRP), Social Democratic Party (SDP), United National Independence Party (UNIP), United Party for National Development (UPND), and

the National Democratic Alliance (NADA). The United Democratic Party and the United Democratic Congress Party are headed by former top UNIP leaders. The National Party (also with prominent ex-MMD figures) was created in August 1993 and won four seats in the Assembly in 1993–94 by-elections. Within the MMD there is a breakaway group, the Caucus for National Unity, to root out corruption in government.

In elections held on 20 November 1996, President Frederick Chiluba and the MMD won over 85% of the available seats in the National Assembly. However, independent observers condemned the election as being rigged by the MMD.

In the election of 27 December 2001, Levy Mwanawasa was elected president with 29% of the vote to 27% for Anderson Mazoka, 13% for Christon Tembo, 10% for Tilyenji Kaunda, 8% for Godfrey Miyanda, 5% for Benjamin Mwila, and 3% for Michael Sata. In the legislative contest held the same date, eight parties won seats in the National Assembly. The MMD claimed 45.9% of the vote winning 68 seats, followed by the UPND with 32.4% and 48 seats, the UNIP with 8.8% and 13 seats, the FDD with 8.1% and 12 seats, the HP with 2.7% and 4 seats, the PF with 0.7% and one seat, the ZRP with 0.7% and one seat, and independents with 0.7% and one seat. Two seats were not determined. The next elections were due in December 2006.

¹⁵LOCAL GOVERNMENT

Zambia is divided into nine provinces (including the special province of Lusaka), administered by officials appointed by the central government. Each province is further divided into districts, presided over by district secretaries. Around 55% of Zambians live in towns and cities, giving Zambia one of the highest urbanization rates in Africa. Lusaka has a city council, and the other large towns have councils or town management boards; most townships, however, are directly administered by government officers. Local elections in urban areas are organized on a ward system with universal adult suffrage. Local urban authorities can levy taxes, borrow money, and own and manage housing projects. They control roads, water, power, town planning, health facilities, and other public services within their areas.

Administrative districts lying outside municipal and township areas are governed by rural councils, consisting of members elected by universal adult suffrage and a minority of nominated members, mainly chiefs, appointed by the under minister of the interior. Councils have evolved from the former native authorities, which were constituted on a tribal basis. The rural councils have frequently cut across African societal boundaries in order to establish larger and more viable units. The functions and powers of rural councils are similar to those of the urban local authorities.

¹⁶JUDICIAL SYSTEM

The judicial system is based on English common law and customary law. Common law is administered by several High Courts, which have authority to hear criminal and civil cases and appeals from lower courts. Resident magistrate's courts are also established at various centers. Local courts mainly administer customary law, especially cases relating to marriage, property, and inheritance.

Under the constitution of 1991, the Supreme Court is the highest court in Zambia and serves as the final court of appeal. The chief justice and other eight judges are appointed by the president.

In consultation with the prime minister, the president also appoints the director of public prosecution and the attorney general, the latter being the principal legal adviser to the government. The independence of the judiciary has been respected by the government. Trials in magistrate courts are public.

¹⁷ARMED FORCES

As of 2005, the strength of the armed forces was 15,100 active personnel, supported by 3,000 reservists and paramilitary forces that consisted of two police battalions, totaling 1,400 members. The Army had 13,500 personnel, whose equipment included 30 main battle tanks and 30 light tanks. The Air Force had 1,600 personnel operating 33 combat capable aircraft, that included 14 fighters and 12 fighter ground attack aircraft. In 2005, the defense budget totaled \$48.1 million.

¹⁸INTERNATIONAL COOPERATION

Zambia joined the United Nations on 1 December 1964 and participates in ECA and several nonregional specialized agencies, such as the FAO, UNESCO, UNHCR, UNIDO, the FAO, the World Bank, IAEA, and the WHO. It belongs to the African Development Bank, the ACP Group, the Commonwealth of Nations, G-77, the WTO, COMESA, and the African Union. Located in Zambia are the headquarters of the International Red Locust Control Organization for Central and Southern Africa, as well as COMESA headquarters, an office of the UN High Commissioner of Refugees, and a regional office of the UN Institute for Namibia, established to provide training for future administrators of an independent Namibian state. Zambia belongs to the Southern African Development Community (SADC) and the Preferential Trade Area for Eastern and Southern Africa.

Zambia has played an important role in peace negotiation efforts for neighboring states, particularly the DROC. The country has also supported UN operations and missions in Kosovo (est. 1999), Ethiopia and Eritrea (est. 2000), Liberia (est. 2003), Sierra Leone (est. 1999), Burundi (est. 2004), and Côte d'Ivoire (est. 2004). Zambia is part of the Nonaligned Movement.

In environmental cooperation, Zambia is part of the Basel Convention, the Convention on Biological Diversity, Ramsar, CITES, the Montréal Protocol, the Nuclear Test Ban Treaty, and the UN Conventions on the Law of the Sea, Climate Change, and Desertification.

¹⁹ECONOMY

The Zambian economy was in a precarious state during the 1990s. High inflation, severe drought, declining export prices, and failed economic policies all took their toll. Four of the nation's 20 banks failed and total debt stood at \$7 billion in 1999. Divided into the population, that was \$700 of debt per capita, compared with a GDP per capita of only \$380. After steady declines in per capita GDP, Zambia was redesignated a least developed country by the United Nations. The impact of inflation on the poor, the middle class, and business eroded public support for the government's reform policies. Economic reforms aimed at privatizing the economy succeeded in selling approximately 85% of 330 parastatal com-

panies, including the main copper mining conglomerate Zambia Consolidated Copper Mines (ZCCM) in 2000.

The first sign that tight monetary and fiscal policies were beginning to have an effect, was a rapid drop in the inflation rate, but by 1998, the rate had increased from 19% in 1997 to 31% in 2001. It was forecast to remain at around 20% in 2002. After the drought of 1992, agricultural production rebounded with record harvests of many crops, but the government's tight cash budget policy limited its capacity to purchase the crops. The key copper industry (which took in 80% of export revenues in 1999), maintained production levels, but depressed world prices kept revenues at lower levels. However, in 2000, copper export earnings reached \$800 million, a 5.4% increase over 1999, but declined to \$595 million in 2003. As of 2003, there was growing interest in developing coffee and tobacco as cash crops, but the main agricultural product is maize, a noncash crop necessary for domestic consumption. The tourism industry is growing. In 2000 Zambia became eligible for \$3.8 billion in debt relief under the IMF/World Bank Heavily Indebted Poor Countries (HIPC) initiative.

In 2005, the kwacha had gained some ground and remained strong, but falling copper prices and the need for maize imports will put downward pressure on it. Furthermore, the only oil refinery in Zambia was shut down in 2005 bringing the country into a fuel crisis that is likely to wreck havoc on an already weak economy. The fuel crisis has adversely affected the mining sector. It is estimated that about 1.7 million Zambians do not have adequate food due to a prolonged drought.

²⁰INCOME

The US Central Intelligence Agency (CIA) reports that in 2005 Zambia's gross domestic product (GDP) was estimated at \$10.3 billion. The CIA defines GDP as the value of all final goods and services produced within a nation in a given year and computed on the basis of purchasing power parity (PPP) rather than value as measured on the basis of the rate of exchange based on current dollars. The per capita GDP was estimated at \$900. The annual growth rate of GDP was estimated at 5.8%. The average inflation rate in 2005 was 19%. It was estimated that agriculture accounted for 21.7% of GDP, industry 29.5%, and services 48.8%.

Foreign aid receipts amounted to \$560 million or about \$54 per capita and accounted for approximately 13.4% of the gross national income (GNI).

The World Bank reports that in 2003 household consumption in Zambia totaled \$2.89 billion or about \$278 per capita based on a GDP of \$4.3 billion, measured in current dollars rather than PPP. Household consumption includes expenditures of individuals, households, and nongovernmental organizations on goods and services, excluding purchases of dwellings. It was estimated that for the period 1990 to 2003 household consumption grew at an average annual rate of -2.6%. Approximately 52% of household consumption was spent on food, 8% on fuel, 2% on health care, and 11% on education. It was estimated that in 1993 about 86% of the population had incomes below the poverty line.

²¹LABOR

In 2005, the labor force in Zambia was estimated at 4.8 million persons. Agriculture accounts for 85% of the country's workforce, with industry accounting for only 6% and the services sec-

tor only 9%. In 2000 it was estimated that 50% of the workforce was unemployed.

The Labor Department is responsible for employment exchange services and for enforcing protective labor legislation. In 2002, about 60% of the country's 300,000 formal wage earners were unionized. There were about 19 large national labor unions, all but one of them affiliated with the Zambia Congress of Trade Unions (ZCTU). With the exception of essential services, all workers have the right to strike.

The minimum wage was \$0.07 per hour in 2002. The maximum regular workweek is 48 hours, but most wage earners work 40-hour weeks. The minimum working age is 16 years. This is enforced in the industrial sector but not in subsistence agriculture, domestic services, or the informal economy where children are more likely to work. The law also regulates minimum health and safety standards in industry but staffing problems at the Ministry of Labor chronically limit enforcement effectiveness.

²²AGRICULTURE

The development of commercial farming followed the construction of the railroad in the early 20th century, but the main stimulus did not come until World War II (1939–45), when it was necessary to ensure a maximum output of copper and to minimize the shipping space required for food imports. Food production continued to expand as the copper industry helped raise living standards. Additional European immigration in the 1950s, as well as programs to diversify the economy, gave rise to the production for export of tobacco, cotton, and peanuts. However, partly because of the rapidly rising population, agricultural output never reached the point of meeting domestic food requirements. Only 5% of the land area is cultivated at any time, although a much larger area is potentially arable.

The majority of Zambia's population engages in subsistence farming. The principal subsistence crops are corn, sorghum, and cassava, while the main cash crops are tobacco, corn, sugarcane, peanuts, and cotton. In 1992, liberalized marketing began for most crops, but because of the 1991/92 drought, corn marketing remained under government control. A bountiful 1993 harvest made a solid recovery from the drought. In 2003, agriculture accounted for 23% of total GDP.

Production of tobacco, the most important export crop, was estimated at 4,800 tons in 2004. Marketed corn production in 2004 was 1,161,000 tons. Cotton production reached 22,000 tons of fiber. Also marketed in 2004 were 1,800,000 tons of sugarcane, 10,000 tons of sunflowers, 42,000 tons of peanuts, and 135,000 tons of wheat.

²³ANIMAL HUSBANDRY

The estimated livestock population in 2005 included 2,600,000 head of cattle, 1,270,000 goats, 340,000 hogs, and 150,000 sheep. Cattle production in certain regions is limited by sleeping sickness, carried by the tsetse fly. During 2005, beef production was 40,800 tons; poultry, 36,500 tons. Meat production in 2005 was estimated at 127,000 tons.

²⁴FISHING

Because Zambia's inland waters are a valuable source of food and employment, the fishing industry plays an important part in the

rural economy. Large quantities of fish, most of which are transported by rail to processing centers, are frozen or dried. Major quantities are obtained from Bangweulu, Tanganyika, and Mweru lakes, and from the Kafue and Luapula rivers. The catch in 2003 was 69,500 tons.

²⁵FORESTRY

About 42% of Zambia is covered by forest; commercial exploitation is concentrated in the southwest and in the Copperbelt. Roundwood production was about 8.05 million cu m (284 million cu ft) in 2004, 90% of it for fuel needs.

²⁶MINING

Zambia's mining sector in 2003 was dominated by the production of copper and cobalt, for which the country ranks 11th and second in the world, respectively. The country was also a leading producer of gem quality emeralds. However, mining and quarrying as a whole, accounted for only 2.8% of Zambia's gross domestic product (GDP) in 2003, although employment in that industry rose to 53,900, from 39,900 in 2002. Gemstones, mined mostly by small-scale and artisanal miners, also recorded significant earnings; earnings from this segment may amount to as much as \$250 million per year, since much of the output bypassed official counts. Construction was another leading industry, along with the production of chemicals and fertilizers. By 2000, privatization of most of the major mines, including copper, had been completed, and efforts were ongoing to privatize the gemstone and other small mines sectors, and to attract foreign investors to develop other known metallic and industrial mineral resources. Among the difficulties faced by landlocked Zambia were high transportation costs, the threat posed by HIV/AIDS to the labor force, cyclical world commodity prices, and the impact of civil wars in Angola and Democratic Republic of the Congo on foreign investment.

In 2003, total copper mine output (by concentration, cementation, and leaching; metal content) was 349,000 metric tons, up from 330,000 metric tons in 2002. The output of cobalt (metal content), as a by-product of copper mining and processing, was 6,550 metric tons, up from 6,144 metric tons in 2002. The mining industry has been effected by declining world copper demand, slow global economic growth, labor unrest, transportation difficulties, including port and rail congestion, and shortages of spare parts, raw materials, and fuel. Most of Zambia's major mines had been privatized by 2000. However, investment reversals in 2002 involved the Konkola Mines and the Baluba-Luanshya Mines. As a result, the government was forced to reopen privatization bids.

Among the largest copper mines were the Nkana (5.5 million tons ore per year capacity), the Nchanga and Chingola open-pits (4.5 million tons ore per year), the Nchanga underground (2.8 million tons), the Mufalira (2.8 million tons), the Konkola underground (2.2 million tons), the Luanshya underground (1.7 million tons), and the Baluba underground (1.4 million tons). The country's total mineral resources exceeded 2,580 million tons, with ore reserves of 728 million tons. Equinox Resources Ltd.'s Lumwana project, with two large copper-cobalt-gold-uranium deposits (Chimiwunga and Malundwe), had resources of 1 billion tons that contained 0.67% copper, and 481 million tons of ore (1% copper). The Kalimba Group's Nama and Ngosa areas had a resource of 950 million tons.

Zambia also produced gold, refined selenium, silver, cement, clays (including brick, china, and ball), gemstones (amethyst, beryl, emerald, red garnet, and tourmaline), calcined lime, limestone, sand and gravel, and sulfur. No iron ore, tin, aquamarine, citrine, feldspar, magnetite, or nitrogen has been produced for several years. Exploration was being carried out for zinc, and for diamonds in western Zambia.

²⁷ENERGY AND POWER

Zambia is self-sufficient in electricity. The country's output of electric power in 2002 totaled 9.015 billion kWh, of which nearly 100% was from hydropower. Consumption of electricity in that year totaled 5.684 billion kWh. Total electric power generating capacity in 2002 was 1.8 million kW. Zambia exports almost 30% of its production to Zimbabwe.

Zambia relies almost entirely on imports to meet its hydrocarbon needs. In 2002, imports of all petroleum products averaged 12,240 barrels per day, of which crude oil accounted for 9,500 barrels per day. Refined oil product output in 2002 averaged 9,800 barrels per day. Refined petroleum consumption that year averaged 12,190 barrels per day. Crude oil is imported by means of a pipeline from Tanzania.

Coal production in 2002 totaled 231,000 short tons, all of which was bituminous. Demand for coal that year totaled 150,000 short tons.

²⁸INDUSTRY

Industry accounted for 28% of GDP in 2001. Apart from copper refining, the most important industries are those connected with the manufacture of sulfuric acid, fertilizer, compressor lubricants, electrical appliances and parts, glass, batteries, cigarettes, textiles, yarn, glycerine, vehicle and tractor assembling, sawmilling, wood and joinery manufacture, tire retreading, processing of food and drink, and the manufacture of cement and cement products. Nitrogen Chemicals of Zambia, which produces fertilizer, is the largest nonmining enterprise. Since tariff barriers for imports have been lifted, many manufacturing facilities have closed, especially in the clothing industry.

To assist in the establishment of manufacturing and processing industries, the government has formed the Industrial Development Corp. of Zambia (INDECO). It has developed a number of enterprises, including a chemical-fertilizers plant, an explosives plant, a glass bottle factory, and a battery factory; these projects were joint ventures with foreign companies. The country has one oil refinery, at Ndola, with a production capacity of 24,000 barrels per day.

²⁹SCIENCE AND TECHNOLOGY

The National Council for Scientific Research, founded in 1967 at Lusaka, advises the government on scientific matters and coordinates and disseminates the results of the Zambian research effort. Scientific learned societies include the Engineering Institution of Zambia, founded in 1955 at Lusaka. Research institutes specialize in fisheries, veterinary science, geology, agriculture, forestry and forest products, tropical diseases, pneumoconiosis, and red locust control. The University of Zambia, founded in 1965 at Lusaka, has departments of natural sciences, engineering, medicine, agricultural sciences, veterinary sciences, and mines. Copperbelt

University, founded in 1979 at Kitwe, has schools of environmental studies and technology. Three other colleges offer courses in agriculture and engineering. In 1987–97, science and engineering students accounted for 16% of college and university enrollments. In 1999 (the latest year for which data is available, there were 55 researchers and 17 technicians engaged in research and development per million people. In 2002, high technology exports totaled \$2 million, or 2% of the country's manufactured exports.

³⁰DOMESTIC TRADE

Since independence, trading activity has increased in both rural and urban areas, especially in Lusaka. The Zambian Privatization Agency was in the process of privatizing parastatals that controlled large wholesale and retail chains. Centers of trading activity are the main towns along the rail line. Wholesale outlets are prevalent in larger towns and cities, while individually owned vendors and smaller retail shops are common in smaller communities and remote areas.

Normal business hours are from 8 AM to 5 PM, Monday–Friday, and 8 AM to 12:30 PM on Saturday. Banks are open from 8:15 AM to 12:45 PM on most weekdays, but close at noon on Thursdays and 11 AM on Saturdays.

³¹FOREIGN TRADE

Mineral commodities account for about 90% of exports, led by copper and cobalt. Other export commodities include zinc, lead, and tobacco. Leading imports are machinery, transportation equipment, foodstuffs, fuels, petroleum products, electricity, and fertilizer.

³²BALANCE OF PAYMENTS

Zambian trade is normally in rough balance. However, a heavy debt burden gives the country a current account deficit, and hard currency is often in short supply. Total debt service payments in 1997 equaled \$277 million, or about 21% of export earnings.

In the early 2000s, the trade deficit worsened due to miningrelated imports needed to reform the privatized copper industry. Nonetheless, an improvement in official and commercial inflows,

Principal Trading Partners – Zambia (2002)

(In millions of US dollars)

Country	Exports	Imports	Balance
World	929.5	1,252.7	-323.2
United Kingdom	393.6	153.6	240.0
South Africa	214.0	641.7	-427.7
Tanzania	71.1	14.9	56.2
Switzerland-Liechtenstein	57.1	6.9	50.2
Congo (DROC)	39.8		39.8
Malawi	19.4	3.8	15.6
Belgium	17.3	7.8	9.5
India	17.0	45.5	-28.5
Zimbabwe	14.1	97.9	-83.8
Netherlands	11.3	6.6	4.7

(...) data not available or not significant.

SOURCE: 2003 International Trade Statistics Yearbook, New York: United Nations, 2004.

(In millions of US dollars)		
Current Account		-584.
Balance on goods	-221.0	
Imports	-978.0	
Exports	757.0	
Balance on services	-226.0	
Balance on income	-120.0	
Current transfers	-18.0	
Capital Account		153.
Financial Account		-274.
Direct investment abroad		
Direct investment in Zambia	122.0	
Portfolio investment assets		
Portfolio investment liabilities	-1.0	
Financial derivatives		
Other investment assets	-85.0	
Other investment liabilities	-309.0	
Net Errors and Omissions		185.
Reserves and Related Items		520.
() data not available or not significant	t.	

supported by a resumption of concessional donor support, was expected to prompt a recovery.

The Economist Intelligence Unit reported that in 2005 the purchasing power parity of Zambia's exports was \$1.947 billion while imports totaled \$1.934 billion resulting in a trade deficit of 13 million.

33BANKING AND SECURITIES

In November 1970, the Zambian government announced that it would take a majority interest in all banks operating in Zambia; however, the banking proposals were later modified so that the government became majority shareholder through the State Finance and Development Corp. of the already state-owned Zambia National Commercial Bank Ltd. (ZNCB) and the Commercial Bank of Zambia. The state-owned Bank of Zambia (BOZ), the central bank founded in 1964, sets and controls all currency and banking activities in the country.

In 2002, the leading commercial banks were subsidiaries of Barclays, Citibank, Equator Bank, Standard Chartered, First Alliance, and Stanbic. There are two development banks: the Development Bank of Zambia and the Lima Bank. Other state-owned financial institutions include the Zambia National Building Society, and the Import Export Bank of Zambia, launched in early 1988 to promote trade generally and nontraditional exports in particular. In 1985, the first locally and privately owned bank was formed, the African Commercial Bank. Its success led to the establishment of several more, including Cavmont Merchant Bank, making Zambia one of Africa's most "overcrowded" countries in terms of banking, with 28 registered commercial banks at the end of December 1994. This number had dropped to twelve, however, by 2002.

The International Monetary Fund reports that in 2001, currency and demand deposits—an aggregate commonly known as M1—were equal to \$288.4 million. In that same year, M2—an ag-

gregate equal to M1 plus savings deposits, small time deposits, and money market mutual funds—was \$764.3 million.

In 1997, things were looking up for the Lusaka Stock Exchange (LuSE), which has in the past struggled to attract new listings and improve its frequently thin trading volumes.

³⁴INSURANCE

On 1 January 1972, the Zambia State Insurance Corp. (ZSIC) took over all insurance transactions in Zambia. The operations of ZSIC cover fire, marine, aviation, accident, motor vehicle, and life insurance. All imports must be insured with this agency.

³⁵PUBLIC FINANCE

With its heavy dependency on copper, Zambia is able to show comfortable surpluses in its public accounts only when the mining industry is prosperous. From 1985 to 1987, Zambia attempted to implement a structural reform program, sponsored by the IBRD and IMF. In 1987, however, the government stopped the program and reverted to deficit spending and monetary creation. By 1992, a new government was committed to curtailing public expenditures through privatization and decreasing the civil service. By 1998, more than 85% of parastatals were privatized. In early 2000, the giant parastatal mining company, Zambian Consolidated Copper Mines (ZCCM) was completely privatized; that transaction helped Zambia satisfy the conditions for balance of payment support.

The US Central Intelligence Agency (CIA) estimated that in 2005 Zambia's central government took in revenues of approximately \$1.6 billion and had expenditures of \$1.8 billion. Revenues minus expenditures totaled approximately -\$178 million. Public debt in 2005 amounted to 104.2% of GDP. Total external debt was \$5.866 billion.

The International Monetary Fund (IMF) reported that in 1999, the most recent year for which it had data, budgetary central government revenues were κ 1,844.4 billion and expenditures were

Public Finance – Zambia (1999f)			
(In billions of kwacha, budgetary central government figures)			
Revenue and Grants	1,844.4	100.0%	
Tax revenue	1,378.3	74.7%	
Social contributions			
Grants	414.2	22.5%	
Other revenue	51.9	2.8%	
Expenditures	1,874.3	100.0%	
General public services	758.9	40.5%	
Defense	73.7	3.9%	
Public order and safety	61.4	3.3%	
Economic affairs	383.4	20.5%	
Environmental protection			

(...) data not available or not significant. f = forecasted or projected data.

Housing and community amenities

Recreational, culture, and religion

Education

Social protection

43.3

248

10.5

270.8

2.3%

13.2%

0.6%

14.4%

 ${\bf SOURCE:}\ Government\ Finance\ Statistics\ Yearbook\ 2004,\ Washington,\ DC:\ International\ Monetary\ Fund,\ 2004.$

 κ 1,874.3 billion. The value of revenues in US dollars was us\$770 million and expenditures us\$780 million, based on a official exchange rate for 1999 of us\$1 = κ 2,388.02 as reported by the IMF. Government outlays by function were as follows: general public services, 40.5%; defense, 3.9%; public order and safety, 3.3%; economic affairs, 20.5%; housing and community amenities, 2.3%; health, 13.2%; recreation, culture, and religion, 0.6%; education, 14.4%; and social protection, 1.3%.

³⁶TAXATION

As of 2005, Zambia's corporate tax rate ranged from 15% up to 45%, depending upon the type of business. Generally, dividends, interest, royalties and management fees are each subject to a 15% withholding tax. There is also a mineral royalty tax and a property transfer tax.

Income taxes include a 1% charge by local Councils on the gross salaries of employees after a deduction of 300,000 Kwacha (about \$66.55) and a 1.015% property tax. Individual income is taxed according to a progressive schedule with four bands: 0% on the first 600,000 Kwacha (about \$133) of annual income; 10% on the next 600,000 Kwacha; 20% on the next 600,000 Kwacha, and 30% on the increment of annual income above 1,800,000 Kwacha (about \$400).

A value-added tax (VAT) with a standard rate of 20% replaced the sales tax in 1995. The standard rate was subsequently reduced to 17.5%, where it stands as of 2005. Items exempted from VAT include insurance transactions, mosquito nets and insecticides, and exports.

³⁷CUSTOMS AND DUTIES

Tariff schedules give preferential treatment to imports from the United Kingdom and other Commonwealth countries. Zambia belongs to the Common Market of Eastern and Southern Africa (COMESA) and the Southern African Development Community (SADC), both committed to free trade. Rebates are allowed on certain capital goods and on most materials used in local manufacturing industries. Tariff protection also is accorded to selected new industries. Most imports require licenses. Import duties ranged from 5% for raw materials and capital equipment, 15% for intermediate goods, and 25% on final products as of 2005. Selected items, such as soaps and vegetable cooking oils, carry special protective tariffs. There are no free trade zones.

³⁸FOREIGN INVESTMENT

In the past, the heaviest concentrations of foreign private capital in Zambia were in the mining enterprises of the Copperbelt. Anglo-American holds only a 27% interest in the national mining company ZCCM, a company that was privatized in 2000. Most investment is from the United Kingdom or South Africa. Although tax holidays have been offered as incentives, Zambia's highly socialized economy has not been conducive to private foreign investment, and exchange controls have made the repatriation of profits and dividends difficult.

Laws concerning retention of foreign exchange have been consistent, achieving full liberalization only recently. In 1983, exporters of nontraditional items could keep 50% of earned foreign exchange to finance imported inputs. This resulted in a fivefold increase in nonmetal exports. This provision was revoked in 1987.

The Investment Act of 1991 provided for a 70% foreign exchange retention during the first three years of a license, 60% in the next two years, and 50% for the rest of the license's term. This act was subsequently revised to allow for full retention of foreign exchange earnings.

Annual foreign direct investment (FDI) flow into Zambia reached \$207 million in 1997, after which it steadily declined, from \$198 million in 1998 to \$72 million in 2001. Zambia's success in attracting FDI declined from 1990 to 2000. The FDI flow increased steadily from \$82 million in 2002 to \$334 million in 2004. For the period 1988 to 1999, Zambia's share of world FDI inflows was more than four times its share in world GDP. For the period 1998 to 2000, its share of world inward FDI was less than twice its share of world GDP.

³⁹ECONOMIC DEVELOPMENT

Controlling inflation is a development priority, followed by faster implementation of social sector programs, legal and civil service reform, and privatization. New investment has been slow to form as investors await anticipated lower inflation rates. The lack of administrative capacity lies at the heart of the delays. Various debt cancellations and loans have been prescribed by the World Bank (loan of \$170 million), Paris Club (aid of \$630 million), and the United States (aid of \$20 million). Inflation stood at 26.7% in 2002 and at 18.5% in 2004.

The public sector in 2003 represented some 44% of total formal employment. In 2000, Zambia became eligible for \$3.8 billion in debt service relief under the International Monetary Fund (IMF)/World Bank Heavily Indebted Poor Countries (HIPC) initiative. In July 2005, the world's eight leading industrialized nations (G8) agreed to provide further debt relief for poor countries including Zambia. The additional relief for Zambia would cut around \$2.8 billion and combining this with the \$3.9 billion debt write-off package agreed under the heavily indebted poor countries (HIPC) initiative, Zambia's debt burden would decline to just \$300 million by mid-2006. This comes as a direct result of the government's fiscal austerity measures which had finally paid off through the two debt cancellations which is likely to renew confidence of donors and investors in the country's economic policies.

In 2003, the government indicated it would take measures to privatize the Zambia National Commercial Bank and the national telephone and electricity utilities. In 2005, the Zambia Privatisation Agency (ZPA) invited bids for 49% government shareholding in the Zambia National Commercial Bank with management rights. The closing date for submission of bids was 13 September 2005 with bids received from three entities. In addition to undertaking a relatively ambitious privatization program, Zambia in the early 2000s was implementing trade and exchange liberalization, and the liberalization of agricultural policies.

⁴⁰SOCIAL DEVELOPMENT

A social insurance system provides benefits to most employed persons. Coverage includes old age pensions, permanent disability benefits, and survivorship payments. Medical care is available to all citizens in government facilities. Workers' compensation is funded totally by the employer. A funeral grant is also provided.

A national provident fund requires employers and employees to make contributions toward a worker's retirement at ages 50–55.

This program covers employed persons, including domestic servants in urban areas, and agricultural workers. The lump sum payment is equivalent to contributions plus interest. Maternity leave of 90 days plus a maternity grant for each birth are provided to working women. Medical benefits are available to all citizens in government run facilities and rural health clinics. Employers are required to fund work injury insurance for all employees.

Domestic violence against women is a widespread problem. Police are hesitant to interfere, although in 2004 the government formed a sex crimes unit to address the issue. Women have full legal rights under law, but customs discriminate against women in areas of inheritance, property ownership, and marriage. Sex-based discrimination in education and employment is pervasive. Women are underrepresented in senior management positions in the private sector and in high-level government positions. However, a growing number of women can be found in local government. Child welfare is a serious concern; there were approximately one million orphans under the age of 15 in 2004, mostly attributable to the deaths of parents from AIDS.

Human rights abuses, including beatings and even the killing of persons in police custody, continue to be reported. A government-created commission is investigating past human rights abuses and some offenders have been punished. However, human rights organizations operate freely in Zambia.

⁴¹HEALTH

In 1964, responsibility for public health was transferred from the federation to Zambian authorities. Since then, the government has developed a health plan centered on specialist hospitals, with general and regional hospitals dealing with less complicated cases. At a lower level, district hospitals treat common medical and surgical cases. Rural health centers and clinics with outpatient facilities have been established throughout the country. Services to Zambian nationals are free at the rural health centers and clinics and at hospitals at the large urban centers. Due to government spending restrictions, the public health care sector has suffered from a severe shortage of doctors, medicine, and medical equipment and supplies. Health indicators have suffered since the advent of the AIDS epidemic, with earlier improvements reversed. For example, average life expectancy, which has been declining since 1984, was down to 39.70 years in 2005.

The government records indicated nine hospitals and a few small outpatient clinics. Zambia produces locally 25% of the pharmaceuticals it consumes. As of 2004, there were an estimated 7 physicians and 113 nurses per 100,000 people. Total health care expenditure was estimated at 6.9% of GDP.

Malaria and tuberculosis are major health problems, and hookworm and schistosomiasis afflict a large proportion of the population. Cholera remains prevalent. In addition, the HIV/AIDS epidemic has increased the incidence of tuberculosis. Other commonly reported diseases in Zambia were diarrheal diseases, leprosy, and measles.

Zambia has one of the highest rates of HIV infection, even in hard-hit sub-Saharan Africa. The HIV/AIDS prevalence was 16.50 per 100 adults in 2003. As of 2004, there were approximately 920,000 people living with HIV/AIDS in the country. There were an estimated 89,000 deaths from AIDS in 2003. It has been esti-

mated that 500,000–1,000,000 Zambian children have lost both parents to AIDS.

As of 2002, the crude birth rate and overall mortality rate were estimated at, respectively, 41 and 21.9 per 1,000 people. About 26% of Zambian married women used contraceptives. The maternal mortality rate was 649 per 100,000 live births. It was estimated that 32 of every 100 school-age children suffered from goiter. Children up to one year old were immunized against tuberculosis, 81%; diphtheria, pertussis, and tetanus, 70%; polio, 70%; and measles, 69%. The infant mortality rate in 2005 was 88.29 per 1,000 live births. In the same year, 42% of the all children under five were malnourished.

⁴²HOUSING

Widespread instances of overcrowding and slum growth have for many years focused government attention on urban housing problems. Local authorities have statutory responsibility for housing and housing management. The Zambia National Building Society makes loans to local agencies for the financing of approved schemes and the National Housing Authority established a special fund to support self-help projects for low-income earners. One program gives land ownership to certain residents in recognized informal settlements, thus giving them legal status to build more permanent structures. Mining companies have constructed townships for the families of African workers in the Copperbelt.

The 2000 census counted 1,768,287 housing units nationwide. A 2002/2003 housing survey stated that 66% of all dwellings were defined as traditional structures; these use mud bricks, thatch, straw, and grass as primary building materials. Traditional dwellings accounted for 91% of the housing stock in rural areas and 16% in urban areas. About 34% of the population lived in modern or conventional housing structures. Conventional structures accounted for 86% of the housing stock in Lusaka province and 72% of housing in Copperbelt. About 78% of all dwellings were owner occupied. About 54% of all households lived in units of only one bedroom. Only 50% of all households had access to a source of clean drinking water, 18% had electricity for lighting, and over 50% of all households used pit latrines. The average household size was about five members.

⁴³EDUCATION

Most of the nation's schools are operated by local authorities or by missions and are aided by the central government. A small number of schools are directly administered by the government. Primary education lasts for seven years and is compulsory. Secondary education lasts for five years: two years of junior and three years of senior school. Students must pass an entrance exam to enter senior secondary school.

Primary school enrollment in 2003 was estimated at about 68% of age-eligible students. The same year, secondary school enrollment was about 23% of age-eligible students. It is estimated that about 69% of all students complete their primary education. The student-to-teacher ratio for primary school was at about 43:1 in 2003; the ratio for secondary school was about 34:1.

The University of Zambia was established in 1965, and the Copperbelt University opened in 1986. Other institutions of higher learning include technical colleges and a two-year college of agriculture. In 2001, it was estimated that about 2% of the tertia-

ry age population were enrolled in tertiary education programs. The adult literacy rate for 2004 was estimated at about 67.9%, with 76.1% for men and 59.7% for women.

As of 2003, public expenditure on education was estimated at 2% of GDP, or 17.6% of total government expenditures.

⁴⁴LIBRARIES AND MUSEUMS

The Zambia Library Service maintains 900 library centers, six regional libraries, six branch libraries, and a central library with 500,000 volumes. The Lusaka Urban District Libraries has 145,000 volumes, and the Zambesi District Library has 120,000. The National Archives of Zambia maintains a library of about 70,000 volumes. The University of Zambia has holdings of more than 2.5 million books.

Zambia's museums include the National Museum, located in Livingstone. It has displays on natural history, archaeology, ethnography, recent history, African art, metallurgy, and memorabilia relating to David Livingstone. The Eastern Cataract Field Museum near Victoria Falls concentrates on archaeology and geology, including illustrations of the formation of the falls and the Stone Age sequence in the area. Lusaka has the Art Center and the Military and Police Museum of Zambia. The Moto Moto Museum in Mbala (founded in 1974) exhibits ethnography and history materials. The Copperbelt Museum at Ndola exhibits geological and historical items as well as ethnic art.

⁴⁵MEDIA

The central government is responsible for postal and telecommunication services. A direct radiotelegraph circuit has been established between Lusaka and London, and direct telephone links are in operation to all neighboring countries. In 2003, there were an estimated eight mainline telephones for every 1,000 people; about 11,600 people were on a waiting list for telephone service installation. The same year, there were approximately 22 mobile phones in use for every 1,000 people.

The Zambia Broadcasting Service, which provides radio programs in English and seven local languages, and Zambian Television are government owned and operated. As of 2001, there were also several church-sponsored radio stations, two private commercial stations and three community stations. The same year there were 19 AM and 5 FM radio stations. There were nine television stations in 2002. In 2003, there were an estimated 179 radios and 51 television sets for every 1,000 people. The same year, there were 8.5 personal computers for every 1,000 people and six of every 1,000 people had access to the Internet. There were two secure Internet servers in the country in 2004.

There are a number of privately-owned newspapers in the country. However, the publications with the largest circulations tend to be politically affiliated. There are three major daily newspapers: the UNIP-owned *Times of Zambia*, founded in Ndola in 1943 and with an estimated 2002 daily circulation of 32,100; the government-owned *Zambia Daily Mail*, published in Lusaka, with a circulation of 40,000; and *The Post*, an independent English-language paper founded in 1991, with a circulation of 40,000.

The constitution provides for free expression, including a free press; however the penal code lists several exceptions and justifies government restrictions and censorship.

⁴⁶ORGANIZATIONS

Professional and learned societies include the Wildlife Conservation Society of Zambia, the Zambia Library Association, and the Zambia Medical Association, all in Lusaka. Business groups include chambers of commerce in the major towns. The Zambia Association of Chambers of Commerce and Industry is located in Lusaka. The Consumer Protective Association of Zambia is also active.

National youth organizations include the Catholic Agricultural and Rural Youth Movement, Girl Guides Association of Zambia, YMCA/YWCA, United National Independence Party Youth League, Zambian Youth League, Girl Guides, and the Zambia Scouts Association. There are sports associations promoting amateur competition for athletes of all ages in a wide variety of pastimes, including softball, baseball, squash, lawn tennis, badminton, and weightlifting.

National women's organizations include the National Women's Lobby Group, the Society For Women and AIDS in Zambia, Women for Change, and the Women in Development Department. Among service organizations are the Lions, Rotary, Junior Chamber of Commerce (Jaycees), Professional Women's Club, and Women's Institute. There are national chapters of the Red Cross Society, Habitat for Humanity, the Society of St. Vincent de Paul, UNICEF, and Amnesty International.

⁴⁷TOURISM, TRAVEL, AND RECREATION

One of the most impressive tourist attractions in Zambia is Mosioa-Tunya ("the smoke that thunders")—Victoria Falls. In 1972, a national park system created 17 parks covering 8% of the entire country. The Kafue National Park, one of the largest in Africa, with 22,500 sq km (8,700 sq mi) of bush, forest, and plain, is well-served with tourist facilities. South Luangwa National Park is another outstanding wildlife area. Tourism in Zambia has maintained a steady increase since the mid-1970s. A valid passport is required to enter Zambia. Most travelers need a visa. Proof of vaccination against yellow fever is required if traveling from an infected country.

In 2003, about 578,000 visitors arrived in Zambia, mostly from other African countries. There were 5,202 hotel rooms with 8,774 beds and an occupancy rate of 53%. Tourism expenditure receipts totaled \$149 million that year.

According to 2005 US Department of State estimates, the cost of staying in Lusaka was \$171 per day. Expenses in other areas ranged from \$51 to \$213 per day.

⁴⁸FAMOUS ZAMBIANS

Kenneth David Kaunda (b.1924) was Zambia's president from independence in 1964 until 1991. Frederick J.T. Chiluba (b.1943) ousted Kaunda in 1991 in Zambia's first free elections and was re-

elected in 1996; he served until 2002. Levy Patrick Mwanawasa (b.1948) is the third president of Zambia (since 2002).

Nalumino Mundia (1927–88), long prominent in Zambian political affairs, was prime minister 1981–85, when he became ambassador to the United States.

⁴⁹DEPENDENCIES

Zambia has no territories or colonies.

⁵⁰BIBLIOGRAPHY

Grotpeter, John J. *Historical Dictionary of Zambia*. 2nd ed. Lanham, Md.: Scarecrow, 1995.

Guest, Emma. *Children of AIDS: Africa's Orphan Crisis*. Sterling, Va.: Pluto Press, 2001.

Hope, Kempe R. *AIDS and Development in Africa: A Social Science Perspective.* New York: Haworth Press, 1999.

Kaunda, Kenneth. Letter to My Children. London: Longman, 1963.

McElrath, Karen (ed.). *HIV and AIDS: A Global View.* Westport, Conn.: Greenwood Press, 2002.

Mutale, Emmanuel. *The Management of Urban Development in Zambia*. Burlington, Vt.: Ashgate, 2004.

Posner, Daniel N. *Institutions and Ethnic Politics in Africa*. New York: Cambridge University Press, 2005.

Rotberg, Robert I. Ending Autocracy, Enabling Democracy: The Tribulations of Southern Africa, 1960–2000. Cambridge, Mass.: World Peace Foundation, 2002.


Zambian Women Entrepreneurs: Going for Growth. Lusaka, Zambia: ILO Office: Gender in Development Division (GIDD), International Labour Office, 2003.

Zeilig, Leo and David Seddon. *A Political and Economic Dictionary of Africa*. Philadelphia: Routledge/Taylor and Francis, 2005.



ZIMBABWE

Republic of Zimbabwe



CAPITAL: Harare

FLAG: The flag has seven equal horizontal stripes of green, yellow, red, black, red, yellow, and green. At the hoist is a white triangle, which contains a representation in yellow of the bird of Zimbabwe superimposed on a red star.

ANTHEM: God Bless Africa.

MONETARY UNIT: The Zimbabwe dollar (z\$) is a paper currency of 100 cents. There are coins of 1, 5, 10, 20, and 50 cents and 1 dollar, and notes of 2, 5, 10, and 20 dollars. z\$1 = u\$0.00007 (or u\$1 = z\$15190.8) as of 2005. These are official exchange rates, non-official rates vary significantly

WEIGHTS AND MEASURES: The metric system is used.

HOLIDAYS: New Year's Day, 1 January; Independence Day, 18 April; Workers' Day, 1 May; Africa Day, 25 May; Heroes' Days, 11–13 August; Christmas Day, 25 December; Boxing Day, 26 December. Movable holidays are Good Friday, Holy Saturday, Easter Monday, and Whitmonday.

TIME: 2 PM = noon GMT.

¹LOCATION, SIZE, AND EXTENT

A landlocked country of south central Africa, Zimbabwe (formerly Rhodesia) lies between the Zambezi River on the N and the Limpopo River on the s. It has an area of 390,580 sq km (150,804 sq mi), with a length of 852 km (529 mi) wNW-ESE and a width of 710 km (441 mi) NNE-SSW. Comparatively, the area occupied by Zimbabwe is slightly larger than the state of Montana. Bounded on the N and E by Mozambique, on the S by the Republic of South Africa, on the SW by Botswana, and on the NW and N by Zambia, Zimbabwe has a total boundary length of 3,066 km (1,905 mi). Zimbabwe's capital city, Harare, is located in the northeast part of the country.

²TOPOGRAPHY

Most of Zimbabwe is rolling plateau, with over 75% of it lying between 600 and 1,500 m (2,000–5,000 ft) above sea level, and almost all of it over 300 m (1,000 ft). The area of high plateau, known as the highveld, is some 650 km (400 mi) long by 80 km (50 mi) wide, and stretches northeast to southwest at 1,200–1,675 m (4,000–5,500 ft). This culminates in the northeast in the Inyanga mountains, reaching the country's highest point at Mt. Inyangani, 2,592 m (8,504 ft). On either side of the highveld is the middleveld, a plateau ranging from about 600–1,200 m (2,000–4,000 ft) in height. Below 610 m (2,000 ft) are areas making up the lowveld, wide and grassy plains in the basins of the Zambezi and the Limpopo.

The highveld is a central ridge forming the country's watershed, with streams flowing southeast to the Limpopo and Sabi rivers and northwest into the Zambezi. Only the largest of the many rivers have an all-year-round flow of water.

³CLIMATE

Altitude and relief greatly affect both temperature and rainfall in Zimbabwe. The higher areas in the east and the highveld receive more rainfall and are cooler than the lower areas. Temperatures on the highveld vary from 12–13°C (54–55°F) in winter to 24°C (75°F) in summer. On the lowveld the temperatures are usually 6°C (11°F) higher, and summer temperatures in the Zambezi and Limpopo valleys average between 32–38°C (90–100°F). Rainfall decreases from east to west. The eastern mountains receive more than 100 cm (40 in) annually, while Harare has 81 cm (32 in) and Bulawayo 61 cm (24 in). The south and southwest receive little rainfall. Seasonal shortages of water are common.

The summer rainy season lasts from November to March. It is followed by a transitional season, during which both rainfall and temperatures decrease. The cool, dry season follows, lasting from mid-May to mid-August. Finally, there is the warm, dry season, which lasts until the onset of the rains.

⁴FLORA AND FAUNA

The country is mostly savanna, although the moist and mountainous east supports tropical evergreen and hardwood forests. Trees include teak and mahogany, knobthorn, msasa, and baobab. Among the numerous flowers and shrubs are hibiscus, spider lily, leonotus, cassia, tree wisteria, and dombeya. There are over 4,400 species of plants throughout the country.

Mammals include elephant, lion, buffalo, hippopotamus, rhinoceros, gorilla, chimpanzee, baboon, okapi, giraffe, kudu, duiker, eland, sable, gemsbok, waterbuck, zebra, warthog, lynx, aardvark, porcupine, fox, badger, otter, hare, bat, shrew, and scaly anteater. There are at least 270 species of mammal in the country.

Snakes and lizards abound. The largest lizard, the water monitor, is found in many rivers, as are several species of crocodile.

About 500 species of birds include the ant-thrush, barbet, bee-eater, bishop bird, bulbul, bush-warbler, drongo, emerald cuckoo, grouse, gray lourie, and pheasant.

⁵ENVIRONMENT

Among the most serious of Zimbabwe's environmental problems is erosion of its agricultural lands and deforestation. By 1992, deforestation was progressing at the rate of 70,000–100,000 ha per year, or about 1.5% of the nation's forestland. This same rate of deforestation was reported to the year 2000. The confinement of large segments of the population to relatively unproductive lands before independence put severe pressure on these lands, a substantial portion of which may have been irreversibly damaged.

Zimbabwe's air is polluted by vehicle and industrial emissions, while water pollution results from mining and the use of fertilizers. Zimbabwe's cities produce 0.5 million tons of solid waste per year. The nation has been estimated to have the highest DDT concentrations in the world in its agricultural produce.

According to a 2006 report issued by the International Union for Conservation of Nature and Natural Resources (IUCN), the number of threatened species included 8 types of mammals, 10 species of birds, 6 species of amphibians, 2 species of invertebrates, and 17 species of plants. Zimbabwe has about half of the world's population of black rhinoceroses, an endangered species. Rare or threatened species include the cape vulture, black-cheeked lovebird, and brown hyena. For protection, the government has adopted a policy of shooting poachers on sight.

⁶POPULATION

The population of Zimbabwe in 2005 was estimated by the United Nations (UN) at 13,010,000, which placed it at number 68 in population among the 193 nations of the world. In 2005, approximately 3% of the population was over 65 years of age, with another 40% of the population under 15 years of age. There were 98 males for every 100 females in the country. According to the UN, the annual population rate of change for 2005–2010 was expected to be 1.1%. The projected population for the year 2025 was 14,430,000. The population density was 33 per sq km (86 per sq mi).

The UN estimated that 34% of the population lived in urban areas in 2005, and that urban areas were growing at an annual rate of 1.48%. The capital city, Harare, had a population of 1,469,000 in that year. Other large cities and their estimated populations included Bulawayo, 676,000; Chitungwiza, 321,782; Gweru, 137,000; Kwekwe, 88,000; Kadoma, 67,750; and Masvingo, 60,000.

The prevalence of HIV/AIDS has had a significant impact on the population of Zimbabwe. The UN estimated that 33.9% of adults between the ages of 15–49 were living with HIV/AIDS in 2001. The AIDS epidemic causes higher death and infant mortality rates, and lowers life expectancy.

⁷MIGRATION

By early 1987, about 110,000 whites were estimated to have remained in Zimbabwe, about half the number since independence in 1980. There were also about 25,000 Coloured (of mixed race) and 10,000 Asians. Some 1.5 million people who had left for neighboring states during the civil war returned after independence, putting considerable strain on the new nation. In addition, by the end of 1992, famine and civil war in Mozambique had driven an

estimated 136,600 Mozambicans into Zimbabwe. Between 1992 and 1996, 241,000 Mozambican refugees repatriated from Zimbabwe. As of 1999, Zimbabwe was hosting some 1,200 refugees, the majority of whom were from Somalia, Ethiopia, and countries in the Great Lakes region.

In the early 1990s, there were about 25,000 Zimbabwe-born whites and 14,000 Zimbabwe-born blacks living in South Africa. As of 1999, there was still a small but steady flow of Zimbabweans into South Africa and Botswana in search of better paid employment.

In 2000 there were 656,000 migrants living in Zimbabwe, including refugees. By 2004, there were 6,884 refugees and no asylum seekers. In that same year over 7,000 Zimbabweans sought asylum in South Africa, the United Kingdom, Germany, and the United States. The net migration rate in 2005 was estimated as zero migrants per 1,000 population. The government views the migration levels as satisfactory.

⁸ETHNIC GROUPS

Africans make up 98% of the total population in Zimbabwe and are mainly related to the two major Bantu-speaking groups, the Shona (about 82% of the population) and the Ndebele (about 14%). Of the former group, the Korekore predominate in the north; the Zezuru are in the center around Harare; the Karanga are in the south; the Ndau and Manyika in the east; the Kalanga in the west; the Rozwi are spread throughout the country. The various clans of the Ndebele, more recent immigrants from the south, occupy the area around Bulawayo and Gwanda. Other groups account for 11% of the African populace and include the Tonga near Kariba Lake, and the Sotho, Venda, and Hlengwe along the southern border.

Whites make up 1% of the non-African population. Europeans are almost entirely either immigrants from the United Kingdom or South Africa or their descendants; those from South Africa include a substantial number of South African Dutch (Afrikaner) descent. There are small groups of Portuguese, Italians, and other Europeans. Asians and peoples of mixed ancestry make up the remaining 1%.

9LANGUAGES

The Shona speak dialects of the same Bantu language, Shona. There are six major dialects: Karanga, Zezuru, Korekore, Manyika, Ndau, and Kalanga. The Ndebele speak modified versions of Ndebele (or Sindebele), which belongs to the Nguni group of southeast Bantu languages.

English, the official language, is spoken by most Europeans and by an increasing number of Africans.

¹⁰RELIGIONS

Historically, Christianity, brought into the region by Portuguese traders and Jesuit priests in the late 1500s, has been the dominant religion of the nation. About 60–70% of the total population belong to various Christian denominations, with the largest being Roman Catholic (between 17–27% of the population). Certain regions of the country have traditional links to specific denominations, based on "areas of interest," which were created by missionaries from groups such as the Catholics, Methodists, Anglicans,



LOCATION: 15°37′ to 22°25′ s; 25°14′ to 33°4′ E. BOUNDARY LENGTHS: Mozambique, 1,231 kilometers (762 miles); South Africa, 225 kilometers (140 miles); Botswana, 813 kilometers (505 miles); Zambia, 797 kilometers (498 miles).

Dutch Reformed, and the Salvation Army. As a result, individuals will often claim adherence to their local denomination.

There is a small Muslim community, estimated at less than 1% of the population. They are primarily immigrants from South Asia, the Middle East, and North Africa. There are also small numbers of Greek Orthodox, Jews, Hindus, Buddhists, and atheists.

A good number of indigenous churches have developed from the mainstream Christian churches. The Zimbabwe Assembly of God, a branch of the Assemblies of God Church, adheres strictly to Christian tenets and opposes incorporation of traditional practices and beliefs. Other groups such as the Seven Apostles, provide a mixture of traditional religious practices with Christianity. An organization known as Fambidzano formed in the mid-1970s to serve as a support coalition of indigenous churches. One of the goals of the organization is to provide continuing theological and biblical education for church leaders.

Belief in and practice of traditional religions is thought to be quite widespread, as it is sometimes practiced in conjunction with other established belief systems. The belief in and respect for traditional healers resulted in the organization of the Zimbabwe National African Traditional Healers' Association (ZINATHA), which provides licensing and regulation of healers.

In response to widespread belief in and fear of witchcraft, the government has initiated the Witchcraft Suppression Act (WSA), which prohibits the practice of witchcraft, but also calls for prosecution of those falsely accusing others of the practice or engaging in witch hunts. The act has helped protect those, particularly women, who have been falsely accused of witchcraft. However, members of ZINATHA are seeking an amendment to the law that would redefine certain terms. The Act defines witchcraft as "the use of charms and any other means or devices adopted in the practice of sorcery." The proposed amendment would refocus the law to prohibit any practices that are intended to cause harm.

Though relations between religious groups are generally amicable, some tensions exist between Christians and practitioners of traditional religions. In particular, Christian churches oppose traditional practices that allow polygamy and refuse the use of modern medicine. Some tension exists between the government and indigenous religions which refuse to participate in public health and vaccination programs because of religious beliefs in healing through prayer alone. The Zimbabwe Council of Churches, the Heads of Denominations, and the Evangelical Fellowship of Zimbabwe are ecumenical groups that promote interfaith dialogue and cooperation, while offering forums for discussion of social and political issues.

¹¹TRANSPORTATION

In 2004, the National Railways of Zimbabwe, a public corporation, operated 3,077 km (1,912 mi) of rail lines (all of it narrow gauge), of which 313 km (194 mi) were electrified. Rail links exist with Zambia, Mozambique, Botswana, and the Republic of South Africa. Electrification of the railroads was begun following independence. There were 18,338 km (11,395 mi) of road in 2002, of which 8,692 km (5,401 mi) were classified as paved. In 2003, there were 401,007 registered motor vehicles, including 347,007 passenger cars and 54,000 commercial vehicles.

The Mazoe and Zambezi rivers are used for transporting chrome ore from Harare to Mozambique. Important ports and harbors are at Binga and Kariba.

In 2004, there were an estimated 404 airports, but only 17 of which had paved runways as of 2005. Zimbabwe operates domestic, regional, and European flights. Harare and Bulawayo are the principal airports. In 1997, total scheduled traffic included 938 million passenger-km (583 million passenger-mi) and 153 million freight ton-km (95 million freight ton-mi) of flight. Zimbabwe's passenger airline is Air Zimbabwe, and its international cargo airline is Affretair. In 2003, about 201,000 passengers were carried on scheduled domestic and international airline flights.

¹²HISTORY

Evidence of Stone Age cultures dating back 100,000 years has been found, and it is thought that the San people, now living mostly in the Kalahari Desert, are the descendants of Zimbabwe's original inhabitants. The remains of ironworking cultures that date back to AD 300 have been discovered. Little is known of the early ironworkers, but it is believed that they were farmers, herdsmen, and hunters who lived in small groups. They put pressure on the San by gradually taking over the land. With the arrival of the Bantuspeaking Shona from the north between the 10th and 11th centuries AD, the San were driven out or killed, and the early ironworkers were incorporated into the invading groups. The Shona gradually developed gold and ivory trade with the coast, and by the mid-15th century had established a strong empire, with its capital at the ancient city of Zimbabwe. This empire, known as Munhumutapa, split by the end of the century, the southern part becoming the Urozwi Empire, which flourished for two centuries.

By the time the British began arriving in the mid-19th century, the Shona people had long been subjected to slave raids. The once-powerful Urozwi Empire had been destroyed in the 1830s by the Ndebele, who, under Mzilikaze, had fled from the Zulus in South Africa. David Livingstone, a Scottish missionary and explorer, was

chiefly responsible for opening the whole region to European penetration. His explorations in the 1850s focused public attention on Central Africa, and his reports on the slave trade stimulated missionary activity. In 1858, after visiting Mzilikaze, Robert Moffat, Livingstone's father-in-law, established Inyati Mission, the first permanent European settlement in what is now Zimbabwe.

To forestall Portuguese and Boer expansion, both the British government and Cecil Rhodes actively sought to acquire territory. Rhodes, whose fortune had been made through diamond mining in South Africa, became especially active in gaining mineral rights and in sending settlers into Matabeleland (the area occupied by the Ndebele people) and Mashonaland (the area occupied by the Shona people). In 1888, Lobengula, king of the Ndebele, accepted a treaty with Great Britain and granted to Charles Rudd, one of Rhodes's agents, exclusive mineral rights to the lands he controlled. Gold was already known to exist in Mashonaland, so, with the grant of rights, Rhodes was able to obtain a royal charter for his British South Africa Company (BSAC) in 1889. The BSAC sent a group of settlers with a force of European police into Mashonaland, where they founded the town of Salisbury (now Harare). Rhodes gained the right to dispose of land to settlers (a right he was already exercising de facto). With the defeat of the Ndebele and the Shona between 1893 and 1897, Europeans were guaranteed unimpeded settlement. The name Rhodesia was common usage by 1895.

Under BSAC administration, British settlement continued, but conflicts arose between the settlers and the company. In 1923, Southern Rhodesia was annexed to the crown; its African inhabitants thereby became British subjects, and the colony received its basic constitution. Ten years later, the BSAC ceded its mineral rights to the territory's government for £2 million.

After the onset of self-government, the major issue in Southern Rhodesia was the relationship between the European settlers and the African population. The British government, besides controlling the colony's foreign affairs, retained certain powers to safeguard the rights of Africans. In 1930, however, Southern Rhodesia adopted a land apportionment act that was accepted by the British government. Under this measure, about half the total land area, including all the mining and industrial regions and all the areas served by railroads or roads, was reserved for Europeans. Most of the rest was designated as Tribal Trust Land, native purchase land, or unassigned land. Later acts firmly entrenched the policy of dividing land on a racial basis.

In 1953, the Central African Federation was formed, consisting of the three British territories of Northern Rhodesia (now Zambia), Nyasaland (now Malawi), and Southern Rhodesia, with each territory retaining its original constitutional status. In 1962, in spite of the opposition of the federal prime minister, Sir Roy Welensky, Nyasaland and Northern Rhodesia withdrew from the federation with British approval. The federation disbanded in 1963. Southern Rhodesia, although legally still a colony, sought an independent course under the name of Rhodesia.

Political agitation in Rhodesia increased after the United Kingdom's granting of independence to Malawi and Zambia. The white-settler government demanded formalization of independence, which it claimed had been in effect since 1923. The African nationalists also demanded independence, but under conditions of universal franchise and African majority rule. The British gov-

ernment refused to yield to settler demands without amendments to the colony's constitution, including a graduated extension of the franchise leading to eventual African rule. Negotiations repeatedly broke down, and on 5 November 1965, Rhodesian Prime Minister Ian Smith declared a state of emergency. On 11 November, the Smith government issued a unilateral declaration of independence (since known as UDI). The British government viewed UDI as illegal and imposed limited economic sanctions, but these measures did not bring about the desired results. In December, the UN Security Council passed a resolution calling for selective mandatory sanctions against Rhodesia. Further attempts at a negotiated settlement ended in failure. In a referendum held on 20 June 1969, the Rhodesian electorate—92% white—approved the establishment of a republic.

The British governor-general, Sir Humphrey Gibbs, resigned on 24 June 1969. The Legislative Council passed the constitution bill in November, and Rhodesia declared itself a republic on 2 March 1970. The United Kingdom called the declaration illegal, and 11 countries closed their consulates in Rhodesia. The UN Security Council called on member states not to recognize any acts by the illegal regime and condemned Portugal and South Africa for maintaining relations with Rhodesia.

Problems in Rhodesia deepened after UDI, largely as a result of regional and international political pressure, African nationalist demands, and African guerrilla activities. Members of the African National Council (ANC), an African nationalist group, were increasingly subjected to persecution and arrest. Nevertheless, guerrilla activity continued. The principal African nationalist groups, besides the ANC, were the Zimbabwe African People's Union (ZAPU), and the Zimbabwe African National Union (ZANU).

A meeting took place in Geneva in October 1976 between the British and Smith governments and four African nationalist groups. Prominent at the meeting were Joshua Nkomo, the leader of ZAPU; Robert Mugabe, leader of ZANU; Bishop Abel Muzorewa of the ANC; and the Reverend Ndabaningi Sithole, former leader of ZANU. Nkomo and Mugabe had previously formed an alliance, the Patriotic Front. The conference was unable to find the basis for a national settlement; but on 3 March 1978, the Smith regime signed an internal agreement with Muzorewa, Sithole, and other leaders, providing for qualified majority rule and universal suffrage. Although Bishop Muzorewa, whose party won a majority in the elections of April 1979, became the first black prime minister of the country (now renamed Zimbabwe-Rhodesia), the Patriotic Front continued fighting.

Meanwhile, the British government had begun new consultations on the conflict, and at the Commonwealth of Nations Conference in Lusaka, Zambia, in August 1979, committed itself to seeking a settlement. Negotiations that began at Lancaster House, in England, on 10 September resulted in an agreement, by 21 December, on a new, democratic constitution, democratic elections, and independence. On 10 December, the Zimbabwe-Rhodesian parliament had dissolved itself, and the country reverted to formal colonial status during the transition period before independence. That month, sanctions were lifted and a cease-fire declared. Following elections held in February, Robert Mugabe became the first prime minister and formed a coalition government that included Joshua Nkomo. The independent nation of Zimbabwe was

proclaimed on 18 April 1980, and the new parliament opened on 14 May 1980.

Independence and Factionalism

Following independence, Zimbabwe initially made significant economic and social progress, but internal dissent became increasingly evident. The long-simmering rivalry erupted between Mugabe's dominant ZANU-Patriotic Front Party, which represented the majority Shona ethnic groups, and Nkomo's ZAPU, which had the support of the minority Ndebele. A major point of contention was Mugabe's intention to make Zimbabwe a one-party state. Mugabe ousted Nkomo from the cabinet in February 1982 after the discovery of arms caches that were alleged to be part of a ZAPU-led coup attempt. On 8 March 1983, Nkomo went into exile, but returned to Parliament in August.

Meanwhile, internal security worsened, especially in Matabeleland, where Nkomo supporters resorted to terrorism. The government responded by jailing suspected dissidents, using emergency powers dating from the period of white rule, and by military campaigns against the terrorists. The government's Fifth Brigade, trained by the Democratic People's Republic of Korea and loyal to Mugabe, was accused of numerous atrocities against civilians in Matabeleland during 1983. By early 1984, it was reported that many residents in Matabeleland were starving as a result of the military's interruption of food supplies to the area.

Armed dissidents continued to operate in Matabeleland until 1987, and food supplies in the area continued to be inadequate. A round of particularly brutal killings—men, women, and children—occurred late in the year. The violence abated after the two largest political parties, ZANU and ZAPU, agreed to merge in December 1987.

A growing problem, however, was the political instability of Zimbabwe's neighbors to the south and east. In 1986, South African forces raided the premises of the South African black-liberation African National Congress in Harare, and 10,000 Zimbabwean troops were deployed in Mozambique, seeking to keep antigovernment forces in that country from severing Zimbabwe's rail, road, and oil-pipeline links with the port of Beira in Mozambique. Although Beira is the closest port to landlocked Zimbabwe, because of the guerrilla war in Mozambique about 85% of Zimbabwe's foreign trade was passing through South Africa instead.

Despite its reputed commitment to socialism, the Mugabe government was slow to dismantle the socioeconomic structures of the old Rhodesia. Until 1990, the government's hands were tied by the Lancaster House accords. Private property, most particularly large white-owned estates, could not be confiscated without fair market compensation. Nevertheless, economic progress was solid and Zimbabwe seemed to have come to terms with its settler minority. There was only modest resettlement of the landless (52,000 out of 162,000 landless families from 1980 to 1990) and when white farmers were bought out, black politicians often benefited. Some 4,000 white farmers owned more than one-third of the best land.

In March 1992, a controversial Land Acquisition Act was passed calling for the government to purchase half of the mostly white-owned commercial farming land at below-market prices, without the right of appeal, in order to redistribute land to black peasants. However, the government continued to move slowly and not until

April 1993 was it announced that 70 farms, totaling 470,000 acres, would be purchased. Unease among whites grew, as did fear of unemployment, already at around 40%. Economic conditions also threatened to derail the Economic Structural Adjustment Program (ESAP) designed by the IMF and the World Bank. ESAP pressed for a market-driven economy, reduction of the civil service, and an end to price controls and commodity subsidies.

Meanwhile, in the March 1990 elections, Mugabe was reelected with 78.3% of the vote. The Zimbabwe Unity Movement (ZUM) candidate, Tekere, received about 21.7% of the vote. For parliament, ZANU-PF got 117 seats; ZUM, 2 seats; and ZANU-Ndonga, 1 seat. There was a sharp drop in voter participation, and the election was marred by restrictions on opposition activity and open intimidation of opposition voters. At first, Mugabe insisted that the results were a mandate to establish a one-party state. In 1991, however, growing opposition abroad and domestically, even within ZANU-PF, forced him to postpone his plans. Sensing an erosion of political support, Mugabe restricted human and political rights, weakened the Bill of Rights, placed checks on the judiciary, and tampered with voters' rolls and opposition party financing. The government also suspended the investigation into the 1982-87 Matabeleland Crisis, a decision that prompted a November 1993 reprimand by the Organization of African Unity (OAU)'s Human Rights Commission.

As the economy sputtered, political opposition grew. In January 1992, Sithole returned from seven years of self-imposed exile in the United States. In July, Ian Smith chaired a meeting of Rhodesian-era parties seeking to form a coalition in opposition to Mugabe. Sithole and his ZANU-Ndonga Party, the United African National Congress, the largely white Conservative Alliance, and Edgar Tekere's ZUM were included. Students, church leaders, trade unionists, and the media began to speak out. In May 1992 a new pressure group, the Forum for Democratic Reform, was launched in preparation for the 1995 elections. Parliamentary and presidential elections in 1995 and 1996 though officially won by ZANU-PF, were discredited by opposition boycotts and low voter turnout. Then in 1997, a homegrown pro-democracy coalition was launched from the constituency for constitutional reform—the National Constitutional Assembly (NCA). The birth of the NCA dovetailed with the growing radicalization of the Zimbabwe Confederation of Trade Unions (ZCTU) and its transformation from a collective bargaining agent for organized urban industrial labor into a broad-based political opposition movement representing a wide spectrum of civil society, the Movement for Democratic Change (MDC). The official launch of the MDC at Rufaro Stadium on 11 September 1999 was followed by the first Congress at which Morgan Tsvangirai was elected president, and Gibson Sibanda his deputy. NCA supporters embraced the MDC as a vehicle for implementing the new constitution should the government be amenable to it.

The MDC's first test came in February 2000 at a national referendum for constitutional changes strongly pro-regime. On 12–13 February, voters soundly rejected the proposals much to the chagrin of the ruling party. The results signaled that ZANU-PF was not invincible, and they catapulted Morgan Tsvangirai and the MDC into a leading position heading into the 24–25 June parliamentary elections. Again threatened, Mugabe cracked down on the opposition. In the run-up to and aftermath of the elections, 34

people were killed, including Tsvangirai's driver and a poll worker who were killed in a gasoline-bomb attack. Officially, but without the sanction of international observers, ZANU-PF claimed 62 of 120 elective seats in the House of Assembly, with the MDC taking 57 seats with a turnout of 60% of eligible voters.

The credibility the regime was further damaged in the 9–11 March 2002 presidential polls, the conduct of which was declared fraudulent by the opposition and—with the exception of the African Union (AU) and Southern African Development Community (SADC)—by the international community. Officially, Mugabe garnered 53.8% of the vote to 40.2% for Tsvangirai while others claimed 6.0%. The government prevented as many voters as possible in urban districts favorable to the MDC from registering, reduced the number of urban polling stations by 50% over the 2000 elections, added 664 rural polling stations, conducted a state media barrage, and intimidated the opposition. By some reports, 31 people were killed in January and February and 366 tortured. The opposition mounted a legal challenge to the results while the Commonwealth suspended Zimbabwe for one year.

By 2003, the country faced multiple crises. Owing to negative impacts of land grabbing, squatting, and repossessions of large white farms under the government's fast-track land reform program, some 400,000 jobs had been lost in commercial agriculture. Combined with a 90% loss in productivity in large-scale farming since the 1990s, some 5.5 million people in a population of 11.6 million were in need of food aid. Inflation had reached 228% and a fuel crisis threatened the nation. Strikes crippled production, prompting ever more severe repression by the government. More than 30% of the adult population was infected with the AIDS virus.

Given the devastating social impact of these issues, internal and diplomatic pressures were mounting for Mugabe to abandon his survival strategy in favor of a quick and clean exit strategy. One such move afoot was to offer the MDC a form of transitional government in exchange for cooperation in amending the constitution to allow a managed presidential succession and immunity from prosecution for the president and his followers in their retirement. However, there was a reluctance on the part of Tsvangirai's supporters to offer amnesty to a regime that had committed in excess of 550,000 cases of human rights violations ranging from murder, abduction, and rape to arson.

Tsvangirai was arrested and charged with treason in June 2003; he already had an outstanding treason charge from 2002 for attempting to assassinate Mugabe. In October 2004, Tsvangirai was acquitted of the 2002 treason charge. In August 2005, prosecutors dropped the remaining treason charges against Tsvangirai.

In a parliamentary election held in March 2005, the ZANU-PF party won two-thirds of the vote. The opposition claimed the election was rigged, but the MDC won almost all urban seats in the second election in a row. From May to July of that year, tens of thousands of shanty dwellings and illegal street stalls were destroyed as part of a government clean-up program ("Operation Murambatsvina"—"Drive Out Rubbish"). In some cases the police forced people to knock down their own homes. In other cases, trucks and bulldozers moved in. The United Nations estimated the program left approximately 700,000 people homeless. The government's policy of moving city dwellers to rural areas only worsened

the already dire consequences of food shortages. The main opposition to Mugabe's rule came from urban areas.

¹³GOVERNMENT

Under the constitution of 18 April 1980, independent Zimbabwe had a bicameral parliament consisting of a house of assembly with 100 members, 20 of whom were elected by white voters, and 80 by persons on the common voters' roll, which included all voters except whites. The upper house, or senate, had 40 members, 14 of whom were chosen by the 80 assembly members elected from the common roll, 10 by the 20 white assembly members, 10 by the council of chiefs, and 6 nominated by the president on the advice of the prime minister. The racial basis of parliament could not be amended until 1987 unless by unanimous vote of parliament; amendment afterward needed only a 70% vote of the assembly. During the first 10 years of independence, the declaration of rights in the constitution could be amended only by a unanimous vote of the assembly; amendment of other clauses required a 70% majority. In August 1987, as soon as the constitution allowed, the separate representation for whites in parliament was abolished and the 20 seats were temporarily filled by representatives selected by the other 80 members.

After the 1990 elections, the two houses of parliament were merged into a single chamber of 150 members—120 elected by popular vote serving for five years, 10 traditional chiefs, 8 provincial governors, and 12 members appointed by the president. A constitutional change created an executive presidency and abolished the office of prime minister. ZANU leader Robert Mugabe assumed the presidency on 1 December 1987. Amidst controversy, he was reelected in March 1990, March 1996, and March 2002.

There is universal suffrage from age 18. The next presidential elections were scheduled for March 2008.

¹⁴POLITICAL PARTIES

The Rhodesian Front Party, which dominated politics from its formation in March 1962 until the establishment of majority rule in 1979, advocated racial separation, division of land on a racial basis, and the protection of the Rhodesian whites. The party won all 20 Assembly seats reserved for whites in both the 1979 and 1980 elections, and in 1981, it changed its name to the Republican Front Party (RFP). Ian Smith, who served (1964–79) as prime minister, remained as party leader until his suspension from parliament in 1987. He was succeeded by Mark Partridge. The name of the party had previously been changed again to the Conservative Alliance Zimbabwe (CAZ). The CAZ won 15 of the 20 seats allotted to whites in the 1985 elections.

The principal black parties in Zimbabwean politics originated in the struggle for independence along ethnic lines. The Zimbabwe African People's Union (ZAPU) was formed in December 1961 and led by Joshua Nkomo. It was split in July 1963 by the creation of the Zimbabwe African National Union (ZANU), led by the Reverend Ndabaningi Sithole, and later by Robert Mugabe. ZAPU's constituency was eventually reduced to the Ndebele minority, while ZANU gained wide support among the Shona ethnic group. Both ZAPU and ZANU took up arms against the government and in 1976 allied themselves in the Patriotic Front (PF).

After Bishop Abel Muzorewa accepted the Smith government's proposal for an internal constitutional settlement in 1978, his

followers, now known as the United African National Council (UANC), emerged as the major party. In elections on 17–21 April 1979, the UANC captured a majority of 51 seats in the new Assembly, and Muzorewa became the nation's first black prime minister. The elections, however, were boycotted by the PF, which continued its armed opposition to the government.

Under British auspices, a new constitutional settlement obtained PF approval in 1979, and the elections of 27–29 February 1980 were contested by nine parties, including ZANU-Patriotic Front, led by Robert Mugabe, and ZAPU (which registered under the name Popular Front). Of the 80 Assembly seats elected from the common rolls, ZANU-Patriotic Front took 57, Popular Front (or ZAPU) 20, and UNAC 3. In the July 1985 elections, ZANU-PF won 63 seats, PF-ZAPU, 15. After much enmity and bitterness during most of the 1980s, ZAPU and ZANU finally agreed to merge in late 1987 under the name of ZANU-PF and the merger was consummated in December 1989.

President Mugabe declared his intention to make Zimbabwe a one-party state by 1990. He regarded his party's victory in the 1990 elections as a mandate to proceed with his plans to establish ZANU-PF as the only legal party. He was soon turned away from that scheme by strong pressure from creditor governments abroad and a chorus of opposition domestically, including from within ZANU-PF. Zimbabwe got caught up in the general press throughout tropical Africa for greater decentralization of power and competitive party politics.

New parties began to emerge in the late 1980s and early 1990s in preparation for the expected elections in 1995. Tekere's Zimbabwe Unity Movement (ZUM) contested the 1990 elections with some success. The UANC merged with ZUM in January 1994. In January, longtime Mugabe rival Sithole returned from exile and created his own party, also using the ZANU rubric of ZANU-Ndonga or sometimes ZANU-Sithole.

In March 1993, former Chief Justice Enoch Dumbutshena launched the Forum Party, an outgrowth of the pressure group, Forum for Democratic Reform. The Democratic Party emerged from a split within ZUM.

In 1996 elections for Executive President, Robert Mugabe, the longtime ruler of Zimbabwe, won 93% of the vote, while his party, the Zimbabwe African National Union-Patriotic Front, won 98% of the available seats in elections held a year earlier. However, in both elections it was widely accepted that the result had been predetermined. The Zimbabwe government made little pretense of conducting a free and fair election.

Parliamentary elections were scheduled for April 2000, but were postponed until June. Two new strong political parties were formed to challenge Mugabe's ZANU-PF. The United Democratic Front (UDF) party was launched by Lupi Mushayakarara, former Rhodesian leader Ian Smith, Abel Muzorewa, and Ndabaningi Sithole, a pack of leaders that Mugabe dismissed as "ghosts of the past." A more formidable opponent emerged in the form of the Movement for Democratic Change (MDC) led by Morgan Tsvangirai. The MDC successfully campaigned against a government-sponsored draft constitution in the national referendum held in February 2000 with the government securing 45% of the national referendum votes against 55% for the opposition. The opposition argued that the draft constitution further entrenched executive rule allowing Mugabe to dissolve cabinet and parliament,

and to rule by decree. Led by the MDC, opposition parties won nearly half of the seats in the House of Assembly in the June 2000 elections.

Parliamentary elections were held on 31 March 2005. ZANU-PF won 78 of 150 seats, or 59.6% of the vote. The MDC won 41 seats, or 39.5% of the vote. One seat was secured by an independent candidate. The elections were not marked by violence as in the past, but the opposition claimed the elections were fraudulent. Human rights groups said that hundreds of thousands of "ghost voters" appeared on the electoral role. Other parties functioning in Zimbabwe were the National Alliance for Good Government (NAGG), the International Socialist Organization, the Shalom Reform Zimbabwe Party, and the Zimbabwe Labour Party. The next parliamentary elections were scheduled for 2010.

Challenges to the continued success of the MDC included leadership, credibility on the streets, articulation of position on contentious issues, and resource base. It remained to be seen whether the MDC could transform itself in a sustainable way from a broad-based civic movement opposed to Mugabe into an organized political entity representing and voicing the interests of a defined constituency all the while contesting power.

¹⁵LOCAL GOVERNMENT

Each of the eight provinces of Zimbabwe is administered by a provincial commissioner appointed by the central government. Local services are provided by city, town, and rural councils. The Ministry of Local Government, Rural and Urban Planning is charged with ensuring the establishment of local authorities where necessary and local adherence to legislation. In addition to the eight provinces, two cities have provincial status: Harare and Bulawayo.

¹⁶JUDICIAL SYSTEM

The legal system is based on Roman-Dutch law and has been influenced by the system of South Africa. A four-member Supreme Court, headed by the chief justice, has original jurisdiction over alleged violations of fundamental rights guaranteed in the constitution and appellate jurisdiction over other matters. There is a High Court consisting of general and appellate divisions. Below the High Court are regional magistrate's courts with civil jurisdiction and magistrate's courts with both civil and criminal jurisdiction. Before independence, separate African courts had jurisdiction over cases involving traditional law and custom. Beginning in 1981, these courts were integrated into the national system.

The chief justice of the High Court is appointed by the president upon recommendation of the Judicial Service Commission. The Commission also advises the president on the appointment of the other judges.

In 1990 the Customary Law and Local Courts Act established a unitary court system made up of headmen's courts, chiefs' courts, magisterial courts, the High Court, and the Supreme Court. Under this system, customary law cases can be appealed through all levels to the Supreme Court.

The constitution provides for the right to a fair trial and the judiciary rigorously enforces this right. However, under Mugabe, the judiciary's reputation for independence from the executive branch has been compromised as the executive has refashioned the courts to conform with its dictates. Nevertheless, the High

Court has ruled in favor in several of the MDC's elections petitions alleging violence and intimidation that obstructed the election process.

¹⁷ARMED FORCES

Regular armed forces numbered 29,000 active personnel in 2005. The Army had an estimated 25,000 troops including a Presidential Guard. Armaments included 40 main battle tanks, most of which were listed as nonoperational, and 242 artillery pieces. The Air Force had 4,000 personnel with 50 combat capable aircraft, that included 13 fighters and 1 fighter ground attack aircraft. The service also had six attack helicopters. Paramilitary forces included the Zimbabwe Republic Police Force, with 19,500 members, and the Police Support Unit with 2,300 members. In 2005, the defense budget totaled \$255 million.

¹⁸INTERNATIONAL COOPERATION

Zimbabwe became a United Nations member on 25 August 1980 and belongs to ECA and several nonregional specialized agencies, such as the World Bank, the FAO, IAEA, UNESCO, UNIDO, and the WHO. It is also a member of the African Development Bank, the Commonwealth of Nations, the ACP Group, G-15, G-77, the African Union, the WTO, COMESA, the Southern African Development Community (SADC), and the Preferential Trade Association (PTA) for eastern and southern Africa. Zimbabwe is part of the Nonaligned Movement.

In environmental cooperation, Zimbabwe is part of the Convention on Biological Diversity, CITES, the Montréal Protocol, and the UN Conventions on the Law of the Sea, Climate Change, and Desertification.

¹⁹ECONOMY

Zimbabwe has developed one of the most diverse economies in Africa. It has abundant agricultural and mineral resources and a well-developed industrial sector and infrastructure. Average annual growth during the first postindependence decade was 2.9%, but grew at an annual negative growth rate (i.e. declined) of 7.2% between 2001 and 2005 with a peak of -10.6% in 2003. Problems abound, with an annual average inflation rate of 246% between 2001 and 2005 and the unemployment rate above 70% in 2002. It is estimated that over 70% of Zimbabwe's population currently lives below the poverty line. A small white elite continues to dominate economic resources, but repatriation of white farms caused the flight of white capital in 2000, and by 2003, the land reform program had created chaos and violence. Inflation seriously threatened the gold mining and tobacco industries.

The government remained committed to the 1991–95 Economic Structural Adjustment Program (ESAP), despite severe hardships the Program caused average Zimbabweans. Central to this program was the reduction of the civil service by 25% with some 32,000 jobs eliminated by 1994. Although Zimbabwe recovered from the effects of the devastating 1991–92 drought, which caused a decline of between 8% and 9% in the GDP, thousands remained chronically dependent on food support. During 2000–05 period, many of Zimbabwe's population struggled to afford basic commodities as inflation rose. The African Development Bank and the IMF granted loans to Zimbabwe in 1999 and 2000, but Zimbabwe's external debt had already risen to \$5 billion in 2001 and

is currently estimated to be \$5.2 billion. Civil unrest threatens the ruling government of Robert Mugabe. High budget deficits, inflation, and the HIV/AIDS pandemic prevent economic stability. As of 2002, the IMF's program with Zimbabwe remained suspended because the country was not complying with the IMF's conditions, and Zimbabwe had not made payments to the IMF since 2001. The World Bank also suspended programs in 2000 due to Zimbabwe's falling into arrears on payments. Mugabe's greater exercise of control over the economy did not portend well for the future. In its April 2005 World Economic Outlook, the IMF projected that real GDP in Zimbabwe would contract by 1.6% in 2005 and that growth would be stagnant in 2006. The fall in GDP in 2005 represented the seventh consecutive year of decline. GDP in 2005 was 40% lower than in 1998 and it is projected that in 2010 it will be 57% lower than in 1998.

²⁰INCOME

The US Central Intelligence Agency (CIA) reports that in 2005 Zimbabwe's gross domestic product (GDP) was estimated at \$28.4 billion. The CIA defines GDP as the value of all final goods and services produced within a nation in a given year and computed on the basis of purchasing power parity (PPP) rather than value as measured on the basis of the rate of exchange based on current dollars. The per capita GDP was estimated at \$1,900. The annual growth rate of GDP was estimated at -4%. The average inflation rate in 2005 was 266.8%. It was estimated that agriculture accounted for 17.9% of GDP, industry 24.3%, and services 57.9%.

Foreign aid receipts amounted to \$186 million or about \$14 per capita.

The World Bank reports that in 2003 household consumption in Zimbabwe totaled \$12.87 billion or about \$982 per capita based on a GDP of \$17.8 billion, measured in current dollars rather than PPP. Household consumption includes expenditures of individuals, households, and nongovernmental organizations on goods and services, excluding purchases of dwellings. It was estimated that for the period 1990 to 2003 household consumption grew at an average annual rate of 0.4%. Approximately 20% of household consumption was spent on food, 21% on fuel, 3% on health care, and 15% on education. It was estimated that in 2004 about 80% of the population had incomes below the poverty line.

²¹LABOR

In 2005, Zimbabwe's labor force was estimated at 3.94 million. As of 1996 (the latest year for which data was available), 66% of the workforce was engaged in agriculture, 24% in services, and 10% in industry. Growing unemployment remains a serious problem as new jobs fail to keep pace with the number of new job seekers. The unemployment rate in 2004 was estimated at 60%.

In 1981, the Zimbabwe Congress of Trade Unions (ZCTU) was formed as an umbrella organization for all trade unions and to promote the formation of a single trade union for each industry. As of 2002, about 25% of the salaried workforce were members of the 31 unions which formed the ZCTU. Spontaneous strikes and lockouts are banned. Government-mandated worker committees carry out many functions performed by unions elsewhere, and annual wage increases are mandated for all workers.

Since independence, a priority of the government's wage policy has been reduction of the huge variation in earnings among work-

ers, partly by increasing minimum wages and by controlling increases in higher wage brackets. The monthly minimum wage in 2002 ranged from about Us\$14 for agricultural workers to Us\$30 in the manufacturing sector. Although children under the age of 15 are legally banned from employment, child labor is widespread in all aspects of the economy. Workplace safety and health continue to be problems. There are no general standards for the safety of the work environment. The government sets standards and enforces them on an inconsistent basis.

²²AGRICULTURE

In 2003, Zimbabwe had 3.3 million hectares (8.3 million acres) of arable land, covering 8.7% of the country's total land area. Most of what is now central Zimbabwe was sparsely populated when Europeans first settled into the region, gradually transforming the bush into fertile farmland. Since 2000, government policy changes have led to the seizure of 4,000 white-owned farms, and many who lost land have emigrated elsewhere in Africa or overseas. In 2003, agriculture accounted for 17% of GDP and 23% of exports.

In April 2000, some 35,000 guerilla veterans of Mugabe's Bush War revolution began expropriating hundreds of white-owned farms, frequently assaulting and occasionally murdering farmers. The farmland occupation cost millions of dollars in crop damage. Mugabe had promised to give each landless veteran z\$50,000 as well as a monthly pension, but there was no money in the budget for it. Zimbabwe's High Court ordered police to evict the squatters from white farms, but the order was not enforced. Mugabe gave an implied approval of the confiscation by publicly declaring all white Zimbabweans as enemies of the state. The mainly white Commercial Farmers Union of Zimbabwe had been willing to negotiate redistribution of much of the farmland owned by whites, but Mugabe and the ruling ZANU-PF party were reluctant to settle. Previous land confiscations ordered by Mugabe have typically resulted in farmland left fallow or under the control of corrupt government officials. Crop production during 2002-04 fell by almost 25% compared with 1999-2001.

Since 1991, Zimbabwean agriculture has undergone a fundamental transition away from artificial producer and consumer prices, which were set far below world market levels. Many commercial farms changed from corn, cotton, and oilseed production to tobacco and horticultural activities because the government refused to permit producer prices to keep pace with rising input prices. About 63% of the economically active population was engaged in agriculture in 2000.

In the early 1990s, drought severely affected the output of every crop except tobacco. Corn, wheat, cotton, oilseed, coffee, and sugar outputs all declined by at least 75%. Tobacco production in 2004 was 80,000 tons. Corn production in 2004 totaled only 1,000,000 tons, down from 2,609,200 tons in 1996. In 2004, cotton production totaled 100,000 tons. Marketed production figures of other crops in 2004 were wheat, 80,000; sorghum, 80,000; soybeans, 93,000; peanuts, 150,000; coffee, 9,000; and sunflower seeds, 5,000. Rice, potatoes, tea, and pyrethrum are also grown.

²³ANIMAL HUSBANDRY

In 2005, some 5,400,000 head of cattle, 2,970,000 goats, 610,000 sheep, 610,000 hogs, 112,000 donkeys, and 28,000 horses were held. Chickens numbered about 23 million. Livestock raising is

an important industry, which has been helped by increased diversification initiated after 1965. In 2005, beef production totaled 96,700 tons; pork, 27,500 tons; and goat meat, 12,800 tons. Fresh milk production from cows totaled 248,000 tons.

²⁴FISHING

There is some commercial fishing on Kariba Lake. Rural Zimbabweans fish the smaller lakes and rivers. The total catch in 2003 was estimated at 15,600 tons, with dagaas accounting for 67%.

²⁵FORESTRY

About 49% of Zimbabwe's land area is estimated to be forest, but this classification included scattered tree savanna and considerable areas of grassland likely to be reforested in the foreseeable future. Forestry is gaining importance in Zimbabwe. There are hardwood forests in the western part of the country and in the Victoria Falls area. About 100,000 tons of teak, mahogany, and mukwa (kiaat) are cut annually. Roundwood production totaled 9.1 million cu m (321 million cu ft) in 2004, with about 89% used as fuel wood. Sawn wood production that year was 397,000 cu m (14 million cu ft). Softwood afforestation projects have been undertaken in the eastern districts to supply local needs heretofore met by imports; however, the loss of woodlands may be as high as 1.5% per year.

²⁶MINING

Zimbabwe's chief minerals were coal, gold, copper, nickel and clays. Zimbabwe was a world leader in the production of lithium minerals, chrysotile asbestos, and ferrochromium, with more than half of the world's known chromium reserves. Zimbabwe was self-sufficient in most minerals, producing 35 commodities mainly from small-scale mines. The total value of mineral production totaled \$804.3 million in 2003. Employment however in the mining and quarrying sector has declined between 1998 and 2002, dropping from 61,000 to 43,000 in 2002. The fall may be attributed to economic conditions that have forced many smaller mining operations to shutdown between 2000 and 2003. However, another 100,000 to 300,000 were thought to be employed in the panning for gold. Of total exports of \$1.23 billion in 2003, mineral and manufactured metal exports accounted for \$492.3 million, up from \$426.6 million in 2002.

Gold production peaked in 1999 at 27,666 kg, but government policies caused a more than 50% drop to 12,564 kg in 2003. As a result, gold exports also fell, from \$236.1 million in 1998 to \$137.4 million in 2003. Gold historically had been a major export.

Although several major metals saw production increases in 2003, most of the other minerals saw production declines ranging from 5% to more than 60% in 2003. Among the reasons for the decline were: general domestic economic conditions compounded by the state-sanctioned expropriation of commercial farmlands which threatened to spill over to the mining sector, and the high incidence of HIV/AIDS—25% of the 15–49-year-old population was infected—added substantially to the mining sector's labor costs, through absenteeism, lost productivity, medical treatment, and skill replacement.

Output of other major minerals in 2003 included chromite (gross weight), 637,099 metric tons, down from 749,339 metric tons; asbestos, 147,000 tons, down from 168,000 in 2002; mine

copper concentrate (metal content), 2,767 metric tons, up from 2,502 metric tons in 2002; mined nickel, 11,600 metric tons (estimated), up from 8,092 metric tons; lithium minerals (gross weight), 12,131 metric tons, down from 33,172 metric tons in 2002; black granite, 47,007 metric tons, down from 408,550 metric tons in 2002; iron ore (metal content), 184,000 tons, up from 136,000 in 2002; and marketable phosphate rock concentrate, 95,496 metric tons, down from 107,854 metric tons in 2002. The Madziwa nickel mine was closed down in 2000, the Mhangura Copper Mines were near depletion, and Munyati Copper Mines Ltd. suspended operations in 2000, following its abandoned sale. In the late 1960s and early 1970s, copper replaced gold and asbestos as the most valuable mineral, but its production has not kept pace with other minerals. Zimbabwe in 2003 also produced palladium, platinum, rhodium, selenium, silver, barite, hydraulic cement, clays (including montmorillonite bentonite and fire clay), emerald, feldspar, graphite, kyanite, limestone, magnesite, mica, nitrogen, rough quartz, sulfur, talc, and vermiculite. National PGM metal production grew in 2003 to an estimated 8,418 kg, up from 4,729 kg in 2002. No antimony, lead, zinc, diamonds, or iron oxide pigments were produced in 2003.

Gold panning was legal, but, by the Gold Trade Act, the Reserve Bank of Zimbabwe had a monopoly on purchasing and exporting of all gold and silver produced in the country. The revised code also permitted unlimited foreign exchange to companies that exported more than 75% of their production, and mining companies were allowed to keep 5% of their export earnings, to buy imported raw materials. Coal deposits in the Hwange area were substantial.

Excess government intervention in the economy and in staterun industries has been a major contributor to the growing number of closed mines and suspended projects, undermining the ability of the mining sector to generate more than 25% of export earnings. The government has been making efforts to privatize its interests in the energy, mining, and rail sectors, and to loosen its foreign exchange rules. Although the short-term outlook was not favorable, the natural resource endowment and a well-developed infrastructure remained in place.

²⁷ENERGY AND POWER

Zimbabwe relies heavily on hydroelectricity and coal for its energy needs. Wood is also important.

With no proven oil reserves or refining capacity, the country's demand for refined oil is met by imports. In 2002, imports of refined petroleum products averaged 21,560 barrels per day, of which distillates accounted for 11,490 barrels per day and gasoline 5,680 barrels per day. Demand for refined products averaged 22,330 barrels per day in that same year. A pipeline from the Mozambique port of Beira to Mutare provides the majority of Zimbabwe's refined petroleum and diesel oil; the rest comes from South Africa.

Coal reserves in Zimbabwe were estimated at about 809 million tons at the beginning of 1998. Production in 2002 totaled 4,068,000 short million tons, with much of that amount going to the coal-fired Hwange plant for electricity production. Imports of coal totaled 43,000 short tons that year.

Electrical production is shared with Zambia. In 2002, Zimbabwe produced 8.279 billion kWh of electricity, of which 54% was from fossil fuels and 46% from hydropower. Consumption of elec-

tricity in 2002 was 11.394 billion kWh. Installed capacity in 2002 was 1.961 million kW, of which 61.5% of capacity came from conventional thermal plants.

²⁸INDUSTRY

Zimbabwe has a substantial and diverse manufacturing base, which is partly a legacy of the international sanctions imposed over the five years prior to independence. Industry accounted for only 14% of GDP in 2001, however. Manufacturing was at its lowest level in 15 years in 2001 due to civil unrest. Food and beverages, minerals processing, chemical and petroleum products, and textiles account for the majority of the value added by manufacturing. Lower levels of consumer demand because of high prices have affected producers of many household goods, clothing, footwear, drink, and tobacco products.

The Zimbabwe Iron and Steel Corporation (ZISCO) was operating at 30% in 1996, and supplied 60% of local need. The Zimchem chemical refinery processes a range of chemical products. Cement is produced in large quantities. Zimbabwe also has a substantial cotton and textile industry. The textiles industry has lost some 17,000 jobs in recent years to foreign competition from South Africa, which used subsidies, export incentives, and tariff protection to support its textiles industry. The gold mining industry faced collapse and closure in 2000 because of a lack of foreign exchange. Gold output dropped by half in that year, and 46,000 jobs were in peril. The tobacco industry was also in danger of foreclosure due to farm repatriation. As of 2005, the dire condition of the economy (a severely problematic balance of payments situation, devaluation of the currency, desperate foreign currency shortage, high inflation, very high interest rates, a fall in exports, and fuel shortages) was damaging the operations and viability of the manufacturing, construction, and mining sectors, in addition to agriculture.

²⁹SCIENCE AND TECHNOLOGY

Much of Zimbabwe's research effort is directed at improvements in agriculture. The government's budget for agricultural research is administered by the Agricultural Research Council which is headquartered in Harare and operates seven research institutes, eight research and experiment stations, and the National Herbarium and Botanic Garden. In Harare, at the Blair Research Laboratory, simple, innovative technologies are being developed to improve Zimbabwe's water supply and sewage disposal. Other research organizations, all in Harare, include the Geological Survey of Zimbabwe, the Institute of Mining and Metallurgy, and the Public Health Laboratory. The National University of Science and Technology, founded in 1990 at Bulawayo, has faculties of industrial technology and applied sciences. The University of Zimbabwe, founded in 1955 at Harare, has faculties of agriculture, engineering, medicine, science, and veterinary science. Degrees in agriculture and polytechnic studies are offered by seven colleges. In 1987-97, science and engineering students accounted for 24% of college and university enrollments. In 2002, high technology exports were valued at \$21 million, or 3% of all manufactured exports.

³⁰DOMESTIC TRADE

Harare and Bulawayo are the country's principal distribution centers. They are linked by rail and road to smaller towns that serve

as centers for their immediate rural areas. Head offices of most of the large companies are in one or the other of the two cities. There are supermarkets and department stores in Harare as well as few newer shopping centers offering a wider variety of goods. Many products are locally produced. Kwe Kwe serves as a processing and distribution center for livestock, tobacco, steel, and chrome. Mutare is a regional trading center. A chaotic, controversial land reform program and uncontrolled inflation have hindered the domestic trade and economy.

Business hours are generally from 8 AM to 5 PM Monday through Saturday. Banks are open from 8:30 AM to 2 PM Monday through Friday, except on Wednesday, when they close at noon. Saturday banking hours are from 8:30 to 11 AM.

³¹FOREIGN TRADE

Due to violence in 2000, the annual tobacco auction that usually provides 30% of Zimbabwe's foreign exchange earnings had less than 20% of its normal sales volume and sold bales at prices 15% lower than usual. Unmanufactured tobacco from Zimbabwe (30% of total exports) typically accounts for about 11% of the world's export market in that category.

Gold had been the second-largest export commodity, but gold revenues were down by almost 50% in 2000 due to high inflation rates in Zimbabwe and low world market prices for gold. Other important exports include cotton (9.2%), iron and steel (9.2%), sugar (4.7%), and nickel (4.4%).

In 2005 the principal exports in terms of monetary revenues were as follows: gold (\$366 million), tobacco (\$227 million), ferro-alloys (\$185 million), and platinum (\$121 million). During the same year the principal imports were as follows: fuels (\$413 million), chemicals (\$401.3 million), machinery (\$271.4 million), and manufactured goods (\$268.7 million).

³²BALANCE OF PAYMENTS

Nations, 2004.

Zimbabwe's imports grew by an average of 11% between 1988 and 1998, reflecting a relaxation of import controls and the inflow of capital goods needed for investment, but declined rapidly after 1998. The rapid rise of the current account deficit since 1989 was caused primarily by the surge in imports from the creation of the

(In millions of US dollars)			
Country	Exports	Imports	Balance
World	2,327.4	2,466.7	-139.3
South Africa	431.4	1,297.8	-866.4
Switzerland-Liechtenstein	303.7	19.5	284.
Zambia	215.6	21.5	194.
United Kingdom	140.4	120.7	19.7
Japan	122.3	72.5	49.8
Malawi	120.1		120.
Germany	109.6	134.3	-24.7
United States	104.7	87.0	17.3
Netherlands	89.8	21.4	68.4
Spain	70.5	10.0	60.

157.6 -328.5 -293.7 39.6	-424. 284. -25.
-328.5 -293.7 39.6	
-328.5 -293.7 39.6	
-328.5 -293.7 39.6	
-293.7 39.6	
39.6	
	-25.
	80.
	85.
	 004, Washingtor

Open General Import License (OGIL) list of items possible for importation without first obtaining a foreign exchange allocation from the government. With huge pent-up demand and future uncertainty about the program, importers rushed to take advantage of the opportunity, often hoarding several years' supply of items, which caused the trade deficit to balloon. After 1997, the amount of imports leveled off, and dropped rapidly in 1998. Due to the government's disastrous land reform programs, the commercial sector, as the traditional source of exports and foreign exchange, has suffered considerably.

The Economist Intelligence Unit reported that in 2005 the purchasing power parity of Zimbabwe's exports was \$1.686 billion while imports totaled \$2.053 billion resulting in a trade surplus of \$367 million.

³³BANKING AND SECURITIES

Zimbabwe has a relatively well-developed financial sector, in sub-Saharan Africa, second only to that of South Africa. The Reserve Bank of Zimbabwe (RBZ) administers all monetary and exchange controls and is the sole bank of issue. The Zimbabwe Development Bank was established in 1983 as a development finance institution.

Five commercial banks and 10 merchant banks operate in Zimbabwe. Commercial banks include Barclays, Standard Chartered, Stanbic, the Zimbabwe Banking Corporation, and the Commercial Bank of Zimbabwe. Merchant banks include the Merchant bank of Central Africa, First Merchant Bank, Standard Chartered Merchant Bank, Syfrets Merchant Bank, National Merchant Bank of Zimbabwe. Commercial banks are obliged to maintain a statutory deposit ratio of 20%. The Post Office Savings Bank is an important savings institution. High inflation rates in the late 1990s prompted the government to print \$250 million worth of Zimbabwean dollars in order to keep the state running, instead of depreciating the currency itself.

The International Monetary Fund reports that in 2001, currency and demand deposits—an aggregate commonly known as M1—were equal to \$2.4 billion. In that same year, M2—an aggregate equal to M1 plus savings deposits, small time deposits, and money market mutual funds—was \$3.3 billion. The money market rate, the rate at which financial institutions lend to one another in the short term, was 21.52%. The discount rate, the interest rate at which the central bank lends to financial institutions in the short term, was 57.2%.

The Zimbabwe Stock Exchange (ZSE), with floors in Harare, deals in government securities and the securities of many privately owned companies. The stock exchange opened in 1946. Until 1993, it was insignificant as a source of new capital, but the government allowed foreign investment through the ZSE, and by September 1995 the net foreign inflow exceeded us\$125 million. In 1997, the value of shares traded more than doubled, but in 1998, there was an 88% decline in the value of shares traded because of social unrest and high interest rates. 2001 proved to be a banner year, however, with market capitalization at a soaring all-time high of just under \$8 billion, and trading valued at \$1.5 billion. The ZSE Industrial Index was up 158% for the year, at 46,351.9, despite the severe economic slowdown caused by President Robert Mugabe's policies. As of 2004, a total of 79 companies were listed on the ZSE, which had a market capitalization of \$1.941 billion. In that same year, the ZSE Industrial index rose 173.3% from the previous year to 1,097,492.5. Trading value in 2004 totaled \$136 million.

³⁴INSURANCE

Insurance companies must be registered with and licensed by the Registrar of Insurance, make security deposits with the treasury, file annual financial reports, and observe other government regulations. Principal types of insurance written are life, fire, automobile, employers' liability, and accident. Automobile third-party liability is compulsory. There were some 50 insurance companies doing business in Zimbabwe in the mid-1980s.

In 1996, insurance companies continued to complain about the persistence of regulations that they considered to be inappropriate in the liberalized environment. Two foreign-owned insurance companies were reported to be holding out against government localization requirements against which a deadline of 1 August 1993, for 51% local shareholding had been set. The requirement on insurance companies and pension funds to invest 55% in government securities was also felt to be too high. In 2003, the value of all direct insurance premiums written totaled \$482 million, of which life insurance premiums accounted for \$277 million. NicozDiamond was the country's top nonlife insurer in 2003, with gross written nonlife premiums of \$195 million. In 2002, Old Mutual was the leading life insurer, with gross written life insurance premiums of \$144.3 million.

³⁵PUBLIC FINANCE

Zimbabwe derives its principal revenues from income taxes, sales tax, customs and excise duties, and interest, dividends, and profits. Principal categories of expenditure are education, defense, debt service, and agriculture. Budgets for the 1970s and the 1980s were generally in deficit. Escalating fiscal deficits in the 1980s led to the implementation early in 1991 of an extensive reform program, which focused on fiscal deficit reduction and monetary reforms. A

Public Finance - Zimbabwe (1997)

(In millions of Zimbabwe dollars, central government figures)

Revenue and Grants	30,539.8	100.0%
Tax revenue	26,913.9	88.1%
Social contributions	839	2.7%
Grants	456	1.5%
Other revenue	2,330.9	7.6%
Expenditures	36,454.4	100.0%
General public services	9,118.7	25.0%
Defense	2,584.4	7.1%
Public order and safety	2,249	6.2%
Economic affairs	2,462.4	6.8%
Environmental protection		
Housing and community amenities	1,591.1	4.4%
Health	2,957.4	8.1%
Recreational, culture, and religion	25.2	0.1%
Education	8,820.3	24.2%
Social protection	6,645.9	18.2%

(...) data not available or not significant.

SOURCE: Government Finance Statistics Yearbook 2004, Washington, DC: International Monetary Fund, 2004.

severe drought in 1992, however, set back the program; the deficit rose to more than 10% of GDP in 1993, and 15% of GDP in 2000. In 1999, an estimated one-third of the total budget was spent on troops sent to the Congo. Pay raises from 60% up to 90% were given to the civil service and the army.

The US Central Intelligence Agency (CIA) estimated that in 2005 Zimbabwe's central government took in revenues of approximately us\$1.4 billion and had expenditures of us\$1.9 billion. Revenues minus expenditures totaled approximately -us\$496 million. Public debt in 2005 amounted to 30.1% of GDP. Total external debt was us\$5.17 billion.

The International Monetary Fund (IMF) reported that in 1997, the most recent year for which it had data, central government revenues were z\$30,539.8 million and expenditures were z\$36,454.4 million. The value of revenues in US dollars was us\$36,314 million and expenditures us\$43,346 million, based on a official exchange rate for 1997 of us\$1 = z\$0.841 as reported by the IMF. Government outlays by function were as follows: general public services, 25.0%; defense, 7.1%; public order and safety, 6.2%; economic affairs, 6.8%; housing and community amenities, 4.4%; health, 8.1%; recreation, culture, and religion, 0.1%; education, 24.2%; and social protection, 18.2%.

³⁶TAXATION

The corporate tax rate as of 2005 was 30% plus a 3% AIDS levy, down from a flat rate of 36.8%. A 5% levy is imposed on the net profits of banking institutions. New projects or enterprises in designated growth point area are taxed at 15% for five years. Other tax concessions are available for export manufacturers. Dividends paid to a Zimbabwean company are not taxable, but dividends paid to a foreign company are subject to 15% withholding if the company is stock exchange-listed, and 20% otherwise. Listed securities are exempt from capital gains tax, which is otherwise 20%. Withholding rates may be reduced or eliminated in double taxation agreements. Zimbabwe has tax treaties with at least 12

countries, including the United Kingdom, France, Germany, the Netherlands, Sweden, Canada, South Africa, Poland, Malaysia, Bulgaria, and Mauritius.

The primary tax on individuals is an income tax, which is based on a graduated scale of rates: 0%, 20%, 25%, 30%, 35%, and 40%.

As of 2005, Zimbabwe had a value-added tax (VAT) with a standard rate of 15%, which was applied to most goods and services. Exempt from the VAT were rail or road passenger transport, financial, medical, educational and training services, long-term residential leases, tobacco, and fuel. Exports are zero-rated, as are prescribed drugs and tourist services. Tobacco sold on the auction floor is subject to a 1.5% levy. There are excise duties on alcoholic beverages, cigarettes, and tobacco. Other taxes include a betting tax, and stamp, transfer, and estate duties.

³⁷CUSTOMS AND DUTIES

Zimbabwe uses the GATT system of tariff codes. Imports are subject to duty, import tax, and surtax. Capital goods are exempt from all three. Duties mostly range between 15% and 20% but can go as high as 60%. The surtax is 10% and sales tax is charged to the importer as the end-user. The customs duty for textiles is 5% and the duty for clothes is 15%.

Zimbabwe is a member of the 14-nation Southern African Development Community (SADC), which was formed to promote "regional integration," and the 22-nation Preferential Trade Area (PTA) of Eastern and Southern Africa, which provides reduced duties on trade between member countries.

³⁸FOREIGN INVESTMENT

From independence in 1980 until 1991, the government was very defensive toward foreign investment, subjecting each proposal to careful scrutiny and requiring foreign investors to get permission from the Foreign Investment Center for the development of any new enterprise in Zimbabwe. Enterprises could be 100% foreign owned, especially in priority areas, but there was (and is) in effect a strong preference for joint ventures with at least 30% local participation.

In 1991 there was some revision of the regulations but the emphasis on indigenization remained at least as strong as the emphasis on the need to attract foreign investment. There is a long list of reserved sectors, but priority areas are offered a schedule of tax and tariff exemptions and incentives. Incentives are aimed at encouraging capital investments, the transfer of technology, the utilization of local raw materials, the development of rural areas, the use of labor-intensive methods, and the hiring of local personnel. Industries geared toward exporting that meet EPZ requirements receive tax holidays and customs free trade. In 1992, as part of a structural reform program under the IMF's Enhanced Structural Adjustment Facility (ESAF), the Zimbabwe Investment Centre (ZIC) was established as a one-stop shop for investment approval. In 1995, disbursements under the ESAF program were suspended for failure to meet IMF targets, and in 1996, the government substituted a second plan, the Zimbabwe Program for Economic and Social Transformation (ZIMPREST), whose operations investors have found much less satisfactory. By the late 1990s, political turbulence and the government's defiance of the IMF had greatly increased investor risk, and brought foreign direct investment flows to a standstill.

Foreign investment has played a crucial role in Zimbabwe's development. In 1998, foreign direct investment (FDI) in Zimbabwe totaled over \$444 million; by 2001, FDI in-flow had fallen to \$5.4 million. In the last three years (2003–05) FDI has all but dried up, as the government's focus on political objectives at substantial cost to the economy continue and a return to better policies and practices seems no closer. At the end of the 1970s, foreigners owned an estimated 70–80% of listed corporations. Today, offshore ownership of shares on the Zimbabwe Stock Exchange has fallen to approximately 25%.

There has been a comparable decline in foreign portfolio investment, reflected in the transformation of Zimbabwe's capital account balance, from a surplus in 1995 equal to 7.1% of GDP to a deficit in 2002 equal to 6.5% of GDP. The lack of foreign currency in the country has made investment even less attractive because of the near-impossibility of converting earnings out of the rapidly depreciating local currency, which the government in many cases restricts. The suspension of IMF funding, with its negative implications about the credit-worthiness of the country, has limited most business transactions to a cash basis. The situation was worsened in June 2003, when the IMF suspended Zimbabwe's voting rights in the organization for failure to make effective efforts to repay arrears of about \$305 million to the fund. Zimbabwe's total arrears increased from \$700 million at the end of 2001 to \$1.5 billion at the end of 2002. Somewhat ironically, the Zimbabwe Stock Exchange (ZSE), founded in 1896 and open to foreign investment since 1993, has been the best- or second-best-performing emerging market stock exchange since 1999, propelled by inflation rates that in 2003 were reaching 300%.

Most foreign investment in Zimbabwe has roots in the colonial era, such as the mining conglomerate Anglo-American of Zimbabwe (AMZIM), and the timber company Lonrho, long the country's two largest investors. In 2001 Lonrho sold its timber holdings in Zimbabwe to Brotherhood Holdings Ltd. for a cash payment of \$275 million. AMZIM, after selling off a number of subsidiaries, announced in June 2003 that it was relocating its headquarters to South Africa. Government policy allows squatters to take over, at times forcefully, white-owned commercial farms. When Zimbabwe was Rhodesia, white farmers, constituting less than 1% of the population, controlled over one-third of the land. Under Zimbabwe's investment regime investments in agriculture were discouraged and underutilized land was subject to fair-value purchase by the government for redistribution to family farmers. This policy primarily affected the 50% of the 11 million ha of agricultural estates created prior to independence. The United States provided some funding for a land-for-purchase program from 1980 to 1997, but by 1998 the government had rejected this gradualist approach as too slow. By 2003, over 4,000 white-owned farms had been taken against the will of the owners.

³⁹ECONOMIC DEVELOPMENT

A three-year transitional development plan was adopted for 1982–85. It called for investments in the public sector and assumed an average net growth rate of 8% per year. Manufacturing was to receive 23% of total investment, transport 14%, and agriculture 13%. Total investment fell 30% short of this goal. The Five-Year Development Plan for 1986–90 called for an annual growth rate of 5.1%, some 60% from public-sector investment and 40% from

foreign sources. Education, defense, and debt service were the largest categories of government spending. During the 1990s, the International Monetary Fund (IMF) supported Zimbabwe's balance of payments, but in 1999 President Robert Mugabe declared that he would sever ties with the development fund. The president was not willing to "save" the economy under a structural adjustment plan because it would have effectively bankrupted the government. In 2000, economic development slid backwards as inflation spiraled, industries died, and agricultural production fell; but in terms of leveling the distribution of wealth between blacks and whites, it was a red-letter year.

Mugabe's radical land reform program, poor management of the economy, and interference with the judiciary have combined to prevent further investment and development. Shortages of food, fuel, and foreign exchange marked the early 2000s. The IMF adopted a declaration of noncooperation for Zimbabwe in 2002 and suspended its technical assistance to the country, due to the nonpayment of arrears. In 2003, the IMF suspended Zimbabwe's voting and related rights. That year, inflation stood at 385%, and economic and social conditions had deteriorated, including a rise in unemployment and poverty, and a worsening of the HIV/ AIDS pandemic in the country. In February 2003, the government launched a National Economic Revival Program (NERP) designed to stabilize the economy. The Economist Intelligence Unit notes that since no fundamental changes in economic policy are expected, the economic collapse of recent years is expected to continue and real GDP is forecast to contract by 4.2% in 2006 and 1.5% in 2007. Inflation is forecast to remain firmly in triple digits as monetary policy will remain loose and the government will struggle to rein in spending, and because of ongoing food and foreign-exchange shortages and high world oil prices.

⁴⁰SOCIAL DEVELOPMENT

The social insurance system, instituted in 1993, has been updated in 2001, 2002, and 2003. All employed persons between the ages of 16 and 64 who are citizens or residents of Zimbabwe are covered. Old age pensions, disability, and survivorship benefits are provided under the program. Workers' compensation is available to all private-sector employees except domestic workers; government employees are covered under a state plan.

In 1993, a social security system was introduced providing old age, disability, and survivor's pensions. The program covers all employees between the ages of 16 and 65. Retirement is normally allowed at age 60. Free health care is provided for low-income families (about 75% of the population). Maternity benefits provide 70% of regular earnings for 90 days. Workers compensation insurance is provided for private sector employees. The State Disability Act provides coverage to public sector employees.

Domestic violence and abuse is common, and is on the rise due to economic stress and high unemployment. As of 2004, there was no legislation addressing domestic abuse, and officials often condone wife beating. Despite some legislative advances, women are bound by traditional customs which are discriminatory in areas of property ownership and inheritance. Sexual harassment in the workplace is prevalent. Rape, including politically motivated assaults, remain a huge and underreported problem. There are hundreds of thousands of orphans due to the large number of deaths

from HIV/AIDS. Education is not compulsory, and schooling is not free.

There are numerous reports of human rights violations. Abuses included police killings, beatings, and torture, violation of privacy rights, and persecution of journalists. The government has generally failed to take action against those responsible for human rights abuses.

⁴¹HEALTH

All health services are the responsibility of the Ministry of Health, which covers 50% of total health care expenditures provided by local authorities (with Ministry of Health grants), mission churches (also with grants), and industrial organizations and private services. The government has declared its intention to provide free medical services for all. Prior to independence, facilities for Africans were free, but these were greatly inferior to those available to Europeans. Zimbabwe has been focusing on building and/or upgrading rural health care centers and district hospitals and expanding rural health programs, such as immunization, control of diarrheal diseases, training of health care workers, and improving the supply and affordability of essential drugs. The local pharmaceutical industry is well developed. The Ministry of National Supplies operates the Government Medical Stores, which procures goods on behalf of the Ministry of Health. There were four tiers of health care delivery in Zimbabwe: 56 rural hospitals and 927 health centers (public and private) providing preventive and curative services; 55 district hospitals; 8 provincial and 4 general hospitals; and 5 central hospitals located in major cities. As of 2004, there were an estimated 6 physicians and 54 nurses per 100,000 people. About 85% of the population had access to health care services. An estimated 85% of the population had access to safe drinking water and 68% had adequate sanitation.

As of 2002, the crude birth rate and overall mortality rate were estimated at, respectively, 24.6 and 24 per 1,000 people. About 54% of married women (ages 15 to 49) were using contraception. The fertility rate was 3.8 births per woman. Infant mortality was 52.34 per 1,000 live births in the same year, and life expectancy was only 39.13 years in 2005. Maternal mortality rates were high with an estimated 695 per 100,000 live births and the disease pattern for mothers and children was one of mainly preventable diseases. The government of Zimbabwe paid for 80% of the routine immunizations. The immunization rates for children under five were as follows: diphtheria, pertussis, and tetanus, 78%; polio, 79%; measles, 73%; and tuberculosis, 82% in 1994.

Guinea worm incidence has decreased from 1,570 cases in 1991 to 257 in 1995. Commonly reported diseases were malaria and measles. Tuberculosis continues to be a major health problem. Local campaigns are under way to control schistosomiasis, which affects a large percentage of the African population. An estimated 16% of children under five years old were considered malnourished.

The AIDS epidemic is among the worst in the world. The HIV/AIDS prevalence was 24.60 per 100 adults in 2003, the fourth highest in the world. As of 2004, there were approximately 1,800,000 people living with HIV/AIDS in the country. There were an estimated 170,000 deaths from AIDS in 2003. Demographic surveys project that AIDS may increase child mortality rates nearly three-fold by the year 2010 in Zimbabwe.

⁴²HOUSING

In rural areas, Africans live in villages and on farms in housing that is mainly of brick or mud and stick construction with thatch or metal roofs. The villages are usually small (except for the massive protected villages), with fewer than 100 inhabitants. Urban housing is generally of brick. According to the latest available information for 1980–88, total housing units numbered two million, with 4.2 people per dwelling. In 2000, the housing deficit was estimated at over one million units. In 2001, about 3.4% of the urban population lived in slums.

The Zimbabwe National Association of Housing Cooperatives (ZINAHCO) is an umbrella organization of over 1,000 national housing cooperatives. The organization was established as a means of providing advice to member groups on dealing with local and national authorities and to offer training in building techniques. In 2003, ZINAHCO was working to change urban building standards which dictate that hook-ups to public services must be in place before an owner may begin to build a home. The Cooperatives argue that for many of the urban poor living in slum shacks, it is more appropriate to first allow for the construction of permanent structures with communal utility services. Residents can then install utilities at a later date, as they can afford to do so.

⁴³EDUCATION

A unitary system of education under the Ministry of Education has replaced the dual system of separate educational facilities for Africans and non-Africans formerly maintained by the Rhodesian government. Education is free and compulsory for seven years between the ages of 6 and 13. Secondary education lasts for six years (four years lower and two years upper). The government has developed a strong vocational school and apprenticeship system.

Primary school enrollment in 2003 was estimated at about 80% of age-eligible students. The same year, secondary school enrollment was about 38% of age-eligible students. It is estimated that about 80.6% of all students complete their primary education. The student-to-teacher ratio for primary school was at about 39:1 in 2003; the ratio for secondary school was about 22:1. In 2003, private schools accounted for about 86.9% of primary school enrollment and 71.3% of secondary enrollment.

The University of Zimbabwe provides higher education on a multiracial basis. Other universities include the National University of Science and Technology and the Africa University, which is sponsored by the United Methodist church. In 2003, it was estimated that about 4% of the tertiary age population were enrolled in tertiary education programs. The adult literacy rate for 2004 was estimated at about 90%, with 93.8% for men and 86.3% for women.

As of 2003, public expenditure on education was estimated at 4.7% of GDP.

⁴⁴LIBRARIES AND MUSEUMS

The National Free Library of Zimbabwe was founded in 1943 in Bulawayo as a national lending library and center for interlibrary loans. It has over 100,000 volumes. The Bulawayo Public Library holds about 100,000 volumes and operates a mobile library service. Other libraries include the Harare City Library, with 200,000 volumes and the Turner Memorial Library in Mutare. The Na-

tional Archives of Zimbabwe, located in Harare, receives a copy of every book published in Zimbabwe, as does the Bulawayo Public Library. The library at the University of Zimbabwe is the largest in the country, with 500,000 volumes in the main library and branches. The Parliament of Zimbabwe holds a collection of 115,000 volumes.

The Zimbabwe Museum of Natural History (1901) at Bulawayo has geologic, ethnographic, historical, and zoological collections. A Railway Museum is also located in Bulawayo. Located in Harare are the Zimbabwe Museum of Human Sciences, with archaeological, historical, zoological, and other collections, the National Gallery of Zimbabwe, which displays works of national, regional, and European art, and the Queen Victoria Museum. There is a military museum in Gweru and a children's museum in Marondera.

⁴⁵MEDIA

The Ministry of Information, Posts, and Telecommunications provides telephone, telegraph, and postal services. In 2003, there were an estimated 26 mainline telephones for every 1,000 people; about 131,000 people were on a waiting list for telephone service installation. The same year, there were approximately 32 mobile phones in use for every 1,000 people.

The state-owned Zimbabwe Broadcasting Corporation controls all domestic broadcasting of television and radio. In total there were 7 AM and 20 FM radio stations in 1998. In 1997, there were 16 television stations. In 2003, there were an estimated 362 radios and 56 television sets for every 1,000 people. The same year, there were 52.7 personal computers for every 1,000 people and 43 of every 1,000 people had access to the Internet. There were seven secure Internet servers in the country in 2004.

There are a number of independent and government-owned newspapers in the country. The *Herald* (2002 circulation, 122,166) and the *Chronicle* (74,032) are owned by the Mass Media Trust (MMT), a holding company affiliated with the ZANU-PF. Though circulation figures were not available at this printing, *The Daily News*, an independent publication, is reported to have the largest circulation in the country. Major independent weeklies include *The Financial Gazette*, *The Independent*, and *The Standard*.

The constitution provides for free expression, but allows for legal limitations in the name of defense, public safety, public order, state economic interest, public morality, and public health. There is said to be a high degree of self-censorship employed by the media, though an increasingly independent press is sometimes critical of the government.

⁴⁶ORGANIZATIONS

The government encourages the development of agricultural and other cooperatives, which are seen as a means of improving the subsistence economy. The Zimbabwe National Chamber of Commerce has many branches. The Consumer Council of Zimbabwe is located in Harare. The Africa regional office of Consumers International is in Harare.

The National Arts Council of Zimbabwe is based in Harare. The Zimbabwe Medical Association and the Zimbabwe Scientific Association serve as both professional associations and educational/research organizations. The Wildlife Society of Zimbabwe is an

educational and activist group for conservation and environmental issues

National youth organizations include Youth for Christ, Junior Chamber, the Zimbabwe National Students Union, Zimbabwe Student Christian Movement, the Boy Scouts Association of Zimbabwe, The Girl Guides Association of Zimbabwe, and YMCA/YWCA. There are sports associations promoting amateur competition for athletes of all ages in a wide variety of pastimes, including softball, baseball, badminton, and track and field.

The Zimbabwe Association for Human Rights was established in 1994. Active groups for women's rights and social development include the Kunwana Women Association, the Musasa Project, the Zimbabwe Association of University Women, and the Zimbabwe Women's Bureau. Amnesty International, Habitat for Humanity, the Society of St. Vincent de Paul, UNICEF, and the Red Cross have national chapters.

⁴⁷TOURISM, TRAVEL, AND RECREATION

Tourist attractions include Victoria Falls and the Kariba Dam on the Zambezi River, numerous wildlife sanctuaries and game reserves, including Hwange National Park, the eastern highlands, the Matobo Hills, and the Zimbabwe ruins near Masvingo. There are safari areas in the Zambezi Valley below the Kariba Dam and at Tuli. Resort, camping, and fishing facilities are also available. South African visitors still account for the largest share of the tourist trade. Political progress in South Africa brightens the outlook for tourism in Zimbabwe. A passport, visa, onward/return ticket, and sufficient funds are required for travel to Zimbabwe. Precautions against typhoid, malaria, and hepatitis are recommended.

In 2001, approximately 2,067,864 tourists visited Zimbabwe. Tourism receipts for 2003 totaled us\$44 million. In that year there were 5,766 hotel rooms with 12,053 beds and a 38% occupancy rate. The average length of stay was three nights.

According to 2005 US Department of State estimates, the cost of staying in Harare was us\$301 per day, and at Victoria Falls, us\$411 per day.

⁴⁸FAMOUS ZIMBABWEANS

The country's former name, Rhodesia, was derived from Cecil John Rhodes (1853–1902), whose company administered the area during the late 19th and early 20th centuries.

Lobengula (1833–94), king of the Ndebele, whose grant of the minerals concession in his territory to Rhodes in 1888 led to European settlement, headed an unsuccessful rebellion of his people against the settlers in 1893. Prominent African nationalist leaders are Joshua Nkomo (1917–99), leader of ZAPU; Bishop Abel Muzorewa (b.1925) of the United Methodist Church, who became the nation's first black prime minister in 1979; and ZANU leader Robert Gabriel Mugabe (b.1924), who became prime minister after independence and later first executive president; he has been head of state since 1980. Ian Smith (b.1919) was prime minister from 1964 to 1979. Many of the early works of the British novelist Doris Lessing (b.1919) are set in the Rhodesia where she grew up.

⁴⁹DEPENDENCIES

Zimbabwe has no territories or colonies.

⁵⁰BIBLIOGRAPHY

Harmon, Daniel E. Southeast Africa: 1880 to the Present: Reclaiming a Region of Natural Wealth. Philadelphia, Penn.: Chelsea House Publishers, 2002.

Masters, William A. Government and Agriculture in Zimbabwe. Westport, Conn.: Praeger, 1994.

Meldrum, Andrew. *Where We Have Hope: A Memoir of Zimbabwe*. London, Eng.: John Murray, 2004.

Owomoyela, Oyekan. *Culture and Customs of Zimbabwe*. Westport, Conn.: Greenwood Press, 2002.

Renwick, Robin. *Unconventional Diplomacy in Southern Africa*. New York: St. Martin's, 1997.

Rotberg, Robert I. Ending Autocracy, Enabling Democracy: The Tribulations of Southern Africa, 1960–2000. Cambridge, Mass.: World Peace Foundation, 2002.

Rubert, Steven C. and R. Kent Rasmussen. *Historical Dictionary of Zimbabwe*. Lanham, Md.: Scarecrow, 2001.

Sheehan, Sean. *Zimbabwe*. 2nd ed. Tarrytown, N.Y.: Benchmark Books/Marshall Cavendish, 2004.

Zeilig, Leo and David Seddon. *A Political and Economic Dictionary of Africa*. Philadelphia: Routledge/Taylor and Francis, 2005.

INDEX TO COUNTRIES AND TERRITORIES

This alphabetical list includes countries and dependencies (colonies, protectorates, and other territories) described in the encyclopedia. Countries and territories described in their own articles are followed by the continental volume (printed in *italics*) in which each appears. Country articles are arranged alphabetically in each volume. For example, Argentina, which appears in *Americas*, is listed this way: Argentina—*Americas*. Dependencies are listed here with the title of the volume in which they are treated, followed by the name of the article in which they are dealt with. In a few cases, an alternative name for the same place is given in parentheses at the end of the entry. The name of the volume *Asia and Oceania* is abbreviated in this list to *Asia*.

Adélie Land—Asia: French Pacific Dependencies: French

Southern and Antarctic Territories

Afars and the Issas, Territory of the—Africa: Djibouti

Afghanistan—*Asia* Albania—*Europe* Algeria—*Africa*

American Samoa—Asia: US Pacific Dependencies

Andaman Islands—Asia: India

Andorra—Europe Angola—Africa

Anguilla—Americas: UK American Dependencies: Leeward

Islands

Antarctica—United Nations: Polar Regions

Antigua and Barbuda—*Americas*Arctic—*United Nations*: Polar Regions

Argentina—*Americas* Armenia—*Europe*

Aruba—Americas: Netherlands American Dependencies: Aruba

Ashmore and Cartier Islands—Asia: Australia

Australia—*Asia* Austria—*Europe* Azerbaijan—*Asia*

Azores—Europe: Portugal

Bahamas—Americas
Bahrain—Asia
Bangladesh—Asia
Barbados—Americas
Basutoland—Africa: Lesotho
Bechuanaland—Africa: Botswana

Belarus—Europe Belau—Asia: Palau Belgium—Europe Belize—Americas Benin—Africa

Bermuda—Americas: UK American Dependencies

Bhutan—*Asia* Bolivia—*Americas*

Bonin Islands—Asia: Japan (Ogasawara Islands)

Borneo, North—*Asia:* Malaysia Bosnia and Herzegovina—*Europe*

Botswana—Africa

Bouvet Island—Europe: Norway

Brazil—*Americas*

British Antarctic Territory—Americas: UK American

Dependencies

British Guiana—*Americas*: Guyana British Honduras—*Americas*: Belize

British Indian Ocean Territory—Africa: UK African

Dependencies

British Virgin Islands—Americas: UK American Dependencies

Brunei Darussalam—Asia

Bulgaria—*Europe* Burkina Faso—*Africa* Burma—*Asia*: Myanmar Burundi—*Africa*

Caicos Islands—Americas: UK American Dependencies

Cambodia—*Asia* Cameroon—*Africa* Canada—*Americas*

Canary Islands—Europe: Spain

Cape Verde—Africa

Caroline Islands—Asia: Federated States of Micronesia; Palau

Carriacou—Americas: Grenada

Cayman Islands—Americas: UK American Dependencies

Central African Republic—Africa

Ceuta—*Europe*: Spain Ceylon—*Asia*: Sri Lanka

Chad—*Africa*Chile—*Americas*

Chilean Antarctic Territory—Americas: Chile

China—Asia

Christmas Island (Indian Ocean)—*Asia*: Australia Christmas Island (Pacific Ocean)—*Asia*: Kiribati

Cocos Islands—*Americas*: Costa Rica Cocos (Keeling) Islands—*Asia*: Australia

Colombia—Americas

Columbus, Archipelago of—Americas: Ecuador (Galapagos

Islands)

Comoros—*Africa*Congo—*Africa*

Congo, Democratic Republic of (former Zaire)—Africa

Cook Islands-Asia: New Zealand

Coral Sea Islands—*Asia:* Australia Corn Islands—*Americas:* Nicaragua Costa Rica—*Americas*

Côte d'Ivoire—Africa Croatia—Europe Cuba—Americas

Curação—Americas: Netherlands American Dependencies:

Netherlands Antilles

Cyprus—Asia

Czech Republic—Europe

Czechoslovakia—Europe: Czech Republic; Slovakia

Democratic Republic of Congo (former Zaire)—Africa

Denmark—Europe

Diego Garcia—Africa: UK African Dependencies: British Indian

Ocean Territory

Diego Ramirez Island—Americas: Chile

Djibouti—*Africa* Dominica—*Americas*

Dominican Republic—*Americas*Dubai—*Asia:* United Arab Emirates
Dutch Guiana—*Americas:* Suriname

Easter Island—Americas: Chile

East Germany—Europe: German Democratic Republic

East Timor—*Asia*Ecuador—*Americas*Egypt—*Africa*

El Salvador—Americas

England—Europe: United Kingdom

Equatorial Guinea—Africa

Eritrea—*Africa*Estonia—*Europe*Ethiopia—*Africa*

Falkland Islands—Americas: UK American Dependencies

(Malvinas)

Faroe Islands—*Europe*: Denmark Federated States of Micronesia—*Asia*

Fiji—*Asia* Finland—*Europe*

Former Yugoslav Republic of Macedonia—Europe

Formosa—*Asia:* Taiwan France—*Europe*

French African Dependencies—Africa French American Dependencies—Americas

French Guiana—Americas: French American Dependencies

French Pacific Dependencies—Asia

French Polynesia—Asia: French Pacific Dependencies

French Somaliland—*Africa*: Djibouti

French Southern and Antarctic Lands—Asia: French Pacific

Dependencies

Fujairah—Asia: United Arab Emirates

Gabon—Africa

Galapagos Islands—Americas: Ecuador

Gambia—Africa

Georgia—Europe

German Democratic Republic (GDR)—Europe: Germany

Germany—Europe

Germany, East—Europe: Germany

Germany, Federal Republic of (FRG)—Europe: Germany

Germany, West—Europe: Germany

Ghana—Africa

Gibraltar—*Europe*: United Kingdom Gilbert Islands—*Asia*: Kiribati

Graham Land—Americas: UK American Dependencies: British

Antarctic Territory

Great Britain—Europe: United Kingdom

Greece—Europe

Greenland—Europe: Denmark

Grenada—Americas

Grenadines—Americas: Grenada; St. Vincent and the Grenadines

Guadeloupe—Americas: French American Dependencies

Guam—Asia: US Pacific Dependencies

Guatemala—Americas

Guiana, British—*Americas:* Guyana Guiana, Dutch—*Americas:* Suriname

Guiana, French—Americas: French American Dependencies

Guinea—*Africa* Guinea-Bissau—*Africa*

Guinea, Portuguese—Africa: Guinea-Bissau

Guyana—Americas

Haiti—Americas

Heard and McDonald Islands—Asia: Australia

Honduras—Americas

Honduras, British—Americas: Belize

Hong Kong—Asia: China

Howland, Baker, and Jarvis Islands-Asia: US Pacific

Dependencies Hungary—*Europe*

Iceland—*Europe* Ifni—*Africa*: Morocco

India—Asia

Indochina—Asia: Cambodia; Laos; Vietnam

Indonesia—Asia

Inner Mongolia—Asia: China

Iran—*Asia* Iraq—*Asia* Ireland—*Europe*

Ireland, Northern—Europe: United Kingdom

Irian Jaya—Asia: Indonesia

Israel—*Asia* Italy—*Europe*

Ivory Coast—Africa: Côte D'Ivoire

Jamaica—Americas

Jammu and Kashmir—*Asia:* India; Pakistan Jan Mayen Island—*Europe:* Norway

Japan—Asia

Johnston Atoll—Asia: US Pacific Dependencies

Jordan—Asia

Juan Fernandez Island—Americas: Chile Mayotte—Africa: French African Dependencies Melilla—*Europe*: Spain Kampuchea—Asia: Cambodia Mexico—Americas Kashmir—Asia: India; Pakistan Micronesia, Federated States of-Asia: Federated States of Kazakhstan—Asia Kazan Islands—Asia: Japan (Volcano Islands) Midway—Asia: US Pacific Dependencies Kenya—Africa Moldova—Europe Khmer Republic—Asia: Cambodia Monaco—Europe Kiribati—Asia Mongolia—Asia Korea, Democratic People's Republic of (DPRK)—Asia Montenegro—Europe Korea, North—Asia: Korea, Democratic People's Republic of Montserrat—Americas: UK American Dependencies: Leeward Korea, Republic of (ROK)—Asia Islands Korea, South-Asia: Korea, Republic of Morocco—Africa Kuwait—Asia Mozambique—Africa Kyrgyzstan—Asia Muscat and Oman-Asia: Oman Myanmar—Asia Laccadive, Minicoy, and Amindivi Islands—Asia: India: Lakshadweep Namibia—Africa Lakshadweep—Asia: India Nauru—Asia Lao People's Democratic Republic—Asia Navassa—Americas: US Laos—Asia: Lao People's Democratic Republic Nepal—Asia Latvia—Europe Netherlands—Europe Lebanon—Asia Netherlands American Dependencies—Americas Netherlands Antilles—Americas: Netherlands American Leeward Islands—Americas: UK American Dependencies; Antigua and Barbuda; St. Kitts and Nevis Dependencies Lesotho—Africa Nevis—Americas: St. Kitts and Nevis Liberia—Africa New Caledonia—Asia: French Pacific Dependencies Libya—*Africa* New Guinea—Asia: Papua New Guinea Liechtenstein—Europe New Hebrides—Asia: Vanuatu Line Islands—Asia: Kiribati New Zealand—Asia Lithuania—Europe Nicaragua—Americas Luxembourg-Europe Nicobar Islands—Asia: India Niger—Africa Nigeria—Africa Macau—Asia: China Macedonia, Former Yugoslav Republic of-Europe Niue-Asia: New Zealand Macquarie Island—Asia: Australia Norfolk Island—Asia: Australia Madagascar—Africa North Borneo—Asia: Malaysia Madeira—*Europe*: Portugal Northern Ireland—Europe: United Kingdom Malagasy Republic—Africa: Madagascar Northern Mariana Islands—Asia: US Pacific Dependencies Malawi—Africa Northern Rhodesia—Africa: Zambia Malaya—Asia: Malaysia North Korea—Asia: Korea, Democratic People's Republic of Malaysia—Asia North Vietnam—Asia: Vietnam Malden and Starbuck Islands—Asia: Kiribati Northwest Territories—Americas: Canada Maldive Islands—Asia: Maldives Norway—Europe Nosy Boraha and Nosy Be-Africa: Madagascar Maldives—Asia Nyasaland—Africa: Malawi Mali—Africa Malta—Europe Malvinas—Americas: UK American Dependencies (Falkland Ocean Island—Asia: Kiribati (Banaba) Ogasawara Islands—Asia: Japan (Bonin Islands) Mariana Islands—Asia: US Pacific Dependencies Okinawa—Asia: Japan Marquesas Islands—Asia: French Pacific Dependencies: French Oman—Asia

Outer Mongolia—Asia: Mongolia

Pacific Islands, Trust Territory of the—Asia: Federated States of Micronesia; Marshall Islands; Palau; US Pacific Dependencies Pakistan—Asia

Pakistan, East—Asia: Bangladesh

Marshall Islands—Asia

Polynesia

Martinique—Americas: French American Dependencies

Matsu Islands—Asia: Taiwan

Mauritania—Africa Mauritius—Africa

Palau—*Asia*Palmyra Atoll

Palmyra Atoll—Asia: US Pacific Dependencies

Panama—Americas Papua New Guinea—Asia

Paracel Islands—Asia: China (Xisha Islands)

Paraguay—Americas Peru—Americas

Peter I Island—*Europe:* Norway Petit Martinique—*Americas:* Grenada

Philippines—Asia

Phoenix Islands—Asia: Kiribati

Pitcairn Island—Europe: United Kingdom

Poland—Europe

Polar Regions—United Nations

Portugal—Europe

Portuguese Timor—*Asia:* East Timor Puerto Rico—*Americas:* United States

Qatar—Asia

Queen Maud Land—*Europe:* Norway Quemoy Islands—*Asia:* Taiwan

Ras al-Khaimah—*Asia:* United Arab Emirates Réunion—*Africa:* French African Dependencies

Rhodesia—*Africa*: Zimbabwe R'o Muni—*Africa*: Equatorial Guinea

Romania—Europe

Ross Dependency—Asia: New Zealand Ruanda-Urundi—Africa: Burundi; Rwanda

Russia—*Europe* Rwanda—*Africa*

Ryukyu Islands—Asia: Japan

Sabah—Asia: Malaysia

St. Christopher—Americas: St. Kitts and Nevis

St. Christopher and Nevis—Americas: St. Kitts and Nevis

St. Helena—*Africa:* UK African Dependencies St. Kitts—*Americas:* St. Kitts and Nevis

St. Kitts and Nevis—Americas

St. Kitts and Nevis—America

St. Lucia—*Americas*

St. Pierre and Miquelon—Americas: French American

Dependencies

St. Vincent and the Grenadines—*Americas* Sala y Gómez Island—*Americas*: Chile

Samoa—Asia

Samoa, American—Asia: US Pacific Dependencies

Samoa, Western—Asia: Samoa

San Ambrosio Island—Americas: Chile

San Andrés and Providentia—Americas: Colombia

San Felix Island—Americas: Chile

San Marino—Europe

São Tomé and Príncipe—*Africa* Sarawak—*Asia:* Malaysia

Saudi Arabia—Asia

Scotland—Europe: United Kingdom

Senegal—*Africa* Serbia—*Europe* Seychelles—Africa

Sharjah—Asia: United Arab Emirates

Sierra Leone—Africa Sikkim—Asia: India Singapore—Asia Slovakia—Europe Slovenia—Europe

Society Islands—Asia: French Pacific Dependencies: French

Polynesia

Solomon Islands—Asia

Somalia—Africa

Somaliland, French—Africa: Djibouti

South Africa—Africa

South Arabia, Federation of—*Asia:* Yemen Southern Rhodesia—*Africa:* Zimbabwe Southern Yemen—*Asia:* Yemen

South Georgia—Americas: UK American Dependencies:

Falkland Islands

South Korea—Asia: Korea, Republic of South Vietnam—Asia: Vietnam South West Africa—Africa: Namibia

Spain—*Europe*

Spanish Guinea—Africa: Equatorial Guinea

Spanish Sahara—*Africa:* Morocco Spratly Islands—*Asia:* Vietnam

Sri Lanka—Asia Sudan—Africa Suriname—Americas Svalbard—Europe: Norway Swan Islands—Americas: US

Swaziland—*Africa* Sweden—*Europe* Switzerland—*Europe*

Syria—Asia

Tahiti—Asia: French Pacific Dependencies: French Polynesia

Taiwan—*Asia* Tajikistan—*Asia*

Tanganyika—Africa: Tanzania

Tanzania—Africa
Thailand—Asia
Tibet—Asia: China
Timor, East—Asia

Tobago—Americas: Trinidad and Tobago

Togo—Africa

Tokelau Islands—Asia: New Zealand

Tonga—Asia

Transkei—Africa: South African Homelands

Trinidad and Tobago—Americas

Tristan da Cunha—*Africa:* UK African Dependencies: St. Helena Trust Territory of the Pacific Islands—*Asia:* Federated States of Micronesia; Marshall Islands; Palau; US Pacific Dependencies Tuamotu Islands—*Asia:* French Asian Dependencies: French

Polynesia Tunisia—*Africa* Turkey—*Asia* Turkmenistan—*Asia* Turks and Caicos Islands—*Americas*: United Kingdom American Dependencies

Tuvalu—Asia

Uganda—*Africa*Ukraine—*Europe*

Umm al-Qaiwain—Asia: United Arab Emirates

Union of Soviet Socialist Republics (USSR)—*Asia:* Azerbaijan; Kazakhstan; Kyrgzstan; Tajikistan; Turkmenistan; Uzbekistan; *Europe:* Armenia; Belarus; Estonia; Georgia; Latvia; Lithuania; Moldova; Russia; Ukraine

United Arab Emirates (UAE)—*Asia*United Arab Republic—*Africa*: Egypt
United Kingdom (UK)—*Europe*

United Kingdom African Dependencies—Africa

United Kingdom American Dependencies—*Americas*United Kingdom Asian and Pacific Dependencies—*Europe*:

United Kingdom

United States of America (US)—*Americas* United States Pacific Dependencies—*Asia* Upper Volta—*Africa:* Burkina Faso

Uruguay—*Americas*Uzbekistan—*Asia*

Vanuatu—*Asia*Vatican—*Europe*Venezuela—*Americas*Vietnam—*Asia*

Vietnam, North—*Asia:* Vietnam Vietnam, South—*Asia:* Vietnam

Virgin Islands, British—Americas: UK American Dependencies

Virgin Islands of the US—*Americas*: United States Volcano Islands—*Asia*: Japan (Kazan Islands)

Wake Island—Asia: US Pacific Dependencies

Wales—Europe: United Kingdom

Wallis and Futuna—Asia: French Asian Dependencies

Western Sahara—*Africa*: Morocco Western Samoa—*Asia*: Samoa

West Germany—Europe: Germany, Federal Republic of

West Irian—Asia: Indonesia

Windward Islands—Americas: Dominica; St. Lucia; St. Vincent

and the Grenadines

Xisha Islands—Asia: China (Paracel Islands)

Yemen, People's Democratic Republic of (PDRY)—Asia: Yemen Yemen, Republic of—Asia
Yemen Arab Republic (YAR)—Asia: Yemen
Yugoslavia—Europe: Serbia and Montenegro
Yukon Territory—Americas: Canada

Zaire—Africa: Congo, Democratic Republic of Zambia—Africa
Zimbabwe—Africa